Appendix 3.44.1 Air Quality-Transport Separation Corridor Overlay

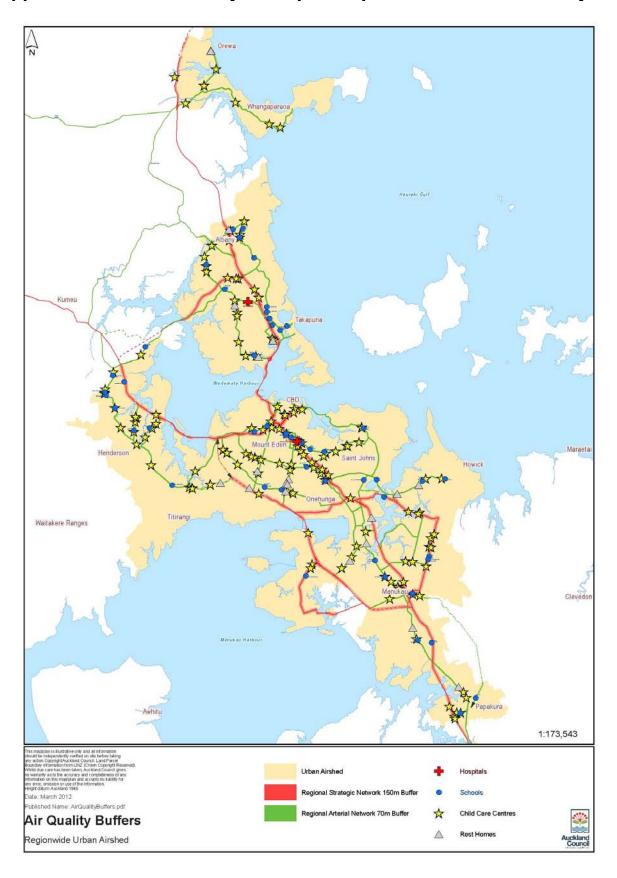


Figure 1 Proposed Separation Distances for Motorways, Strategic & Primary Arterial Routes in Auckland

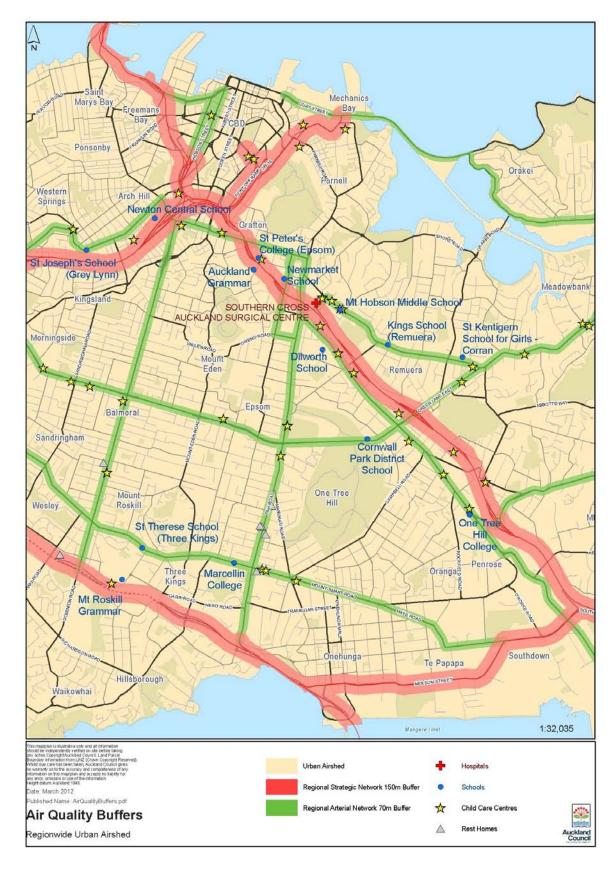


Figure 2 Proposed Separation Distances for Motorways, Strategic & Primary Arterial Routes – Auckland Central

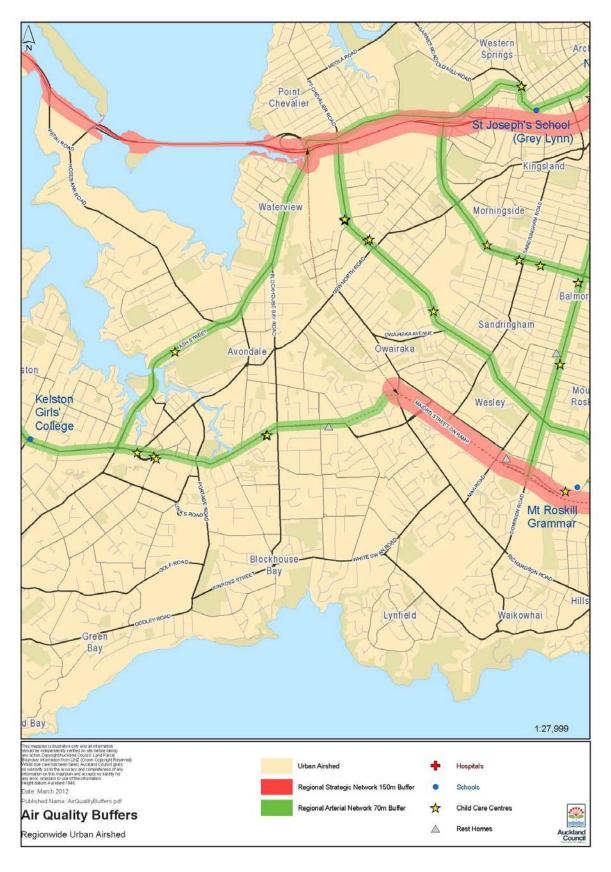


Figure 3 Proposed Separation Distances for Motorways, Strategic & Primary Arterial Routes – Auckland Inner West

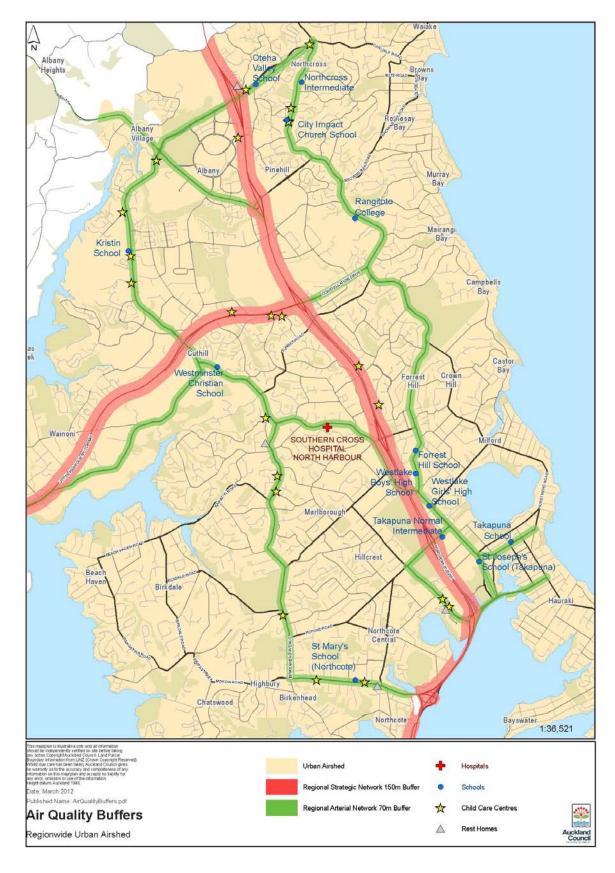


Figure 4 Proposed Separation Distances for Motorways, Strategic & Primary Arterial Routes – Auckland North

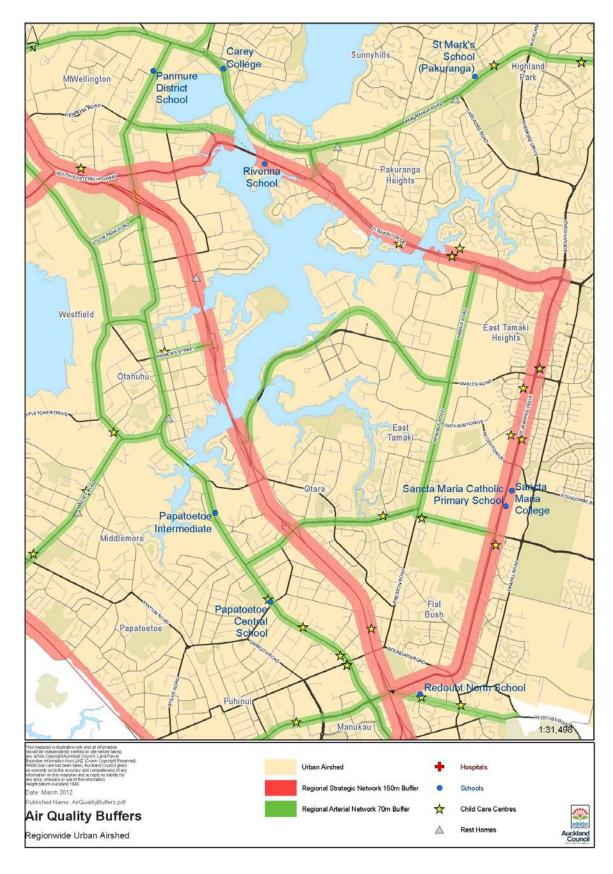


Figure 5 Proposed Separation Distances for Motorways, Strategic & Primary Arterial Routes – Auckland East



Figure 6 Proposed Separation Distances for Motorways, Strategic & Primary Arterial Routes – Auckland West

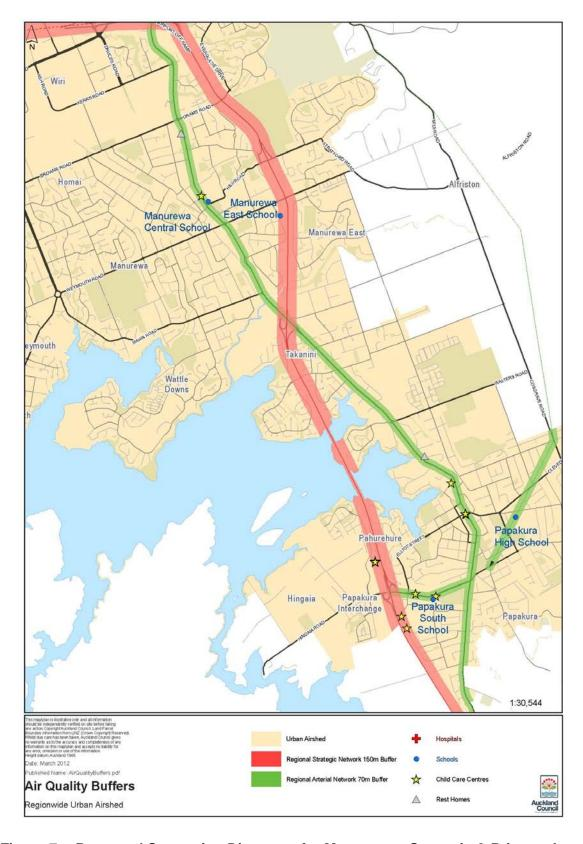


Figure 7 Proposed Separation Distances for Motorways, Strategic & Primary Arterial Routes – Auckland South