

I hereby give notice that a hearing by commissioners will be held on:

## **Date and Venues:**

Monday 18, Tuesday 19 and Friday 22 October 2021 Council Chamber, Ground Floor, Auckland Town Hall 301-303 Queen Street, Auckland

Wednesday 20 and Thursday 21 October 2021 Totara Room, Level 2, Manukau Civic Building 31-33 Manukau Station Road, Auckland

Start Time: 9.30am

# **HEARING REPORT**

# DRURY ARTERIALS NETWORK NOTICE OF REQUIREMENTS (D2 – D5)

# **VOLUME TWO**

# **AUCKLAND TRANSPORT**

COMMISSIONERS

Chairperson Commissioners Dave Serjeant Basil Morrison Nigel Mark-Brown

> Bevan Donovan KAITOHUTOHU WHAKAWĀTANGA/ HEARINGS ADVISOR

> > Telephone: 09 890 8056 or 021 325 837 Email: bevan.donovan@aucklandcouncil.govt.nz Website: www.aucklandcouncil.govt.nz

**Note:** The reports contained within this document are for consideration and should not be construed as a decision of Council. Should commissioners require further information relating to any reports, please contact the hearings advisor.

#### WHAT HAPPENS AT A HEARING

#### Te Reo Māori and Sign Language Interpretation

Any party intending to give evidence in Māori or NZ sign language should advise the hearings advisor at least ten working days before the hearing so a qualified interpreter can be arranged.

#### **Hearing Schedule**

If you would like to appear at the hearing please return the appearance form to the hearings advisor by the date requested. A schedule will be prepared approximately one week before the hearing with speaking slots for those who have returned the appearance form. If changes need to be made to the schedule the hearings advisor will advise you of the changes.

Please note: during the course of the hearing changing circumstances may mean the proposed schedule may run ahead or behind time.

#### **Cross Examination**

No cross examination by the applicant or submitters is allowed at the hearing. Only the hearing commissioners are able to ask questions of the applicant or submitters. Attendees may suggest questions to the commissioners and they will decide whether or not to ask them.

#### **The Hearing Procedure**

The usual procedure for a hearing is:

- **the chairperson** will introduce the commissioners and will briefly outline the hearing procedure. The Chairperson may then call upon the parties present to introduce themselves. The Chairperson is addressed as Madam Chair or Mr Chairman.
- The Requiring Authority (the applicant) will be called upon to present their case. The Requiring Authority may be represented by legal counsel or consultants and may call witnesses in support of the application. After the Requiring Authority has presented their case, members of the hearing panel may ask questions to clarify the information presented.
- **Submitters** (for and against the application) are then called upon to speak. Submitters' active participation in the hearing process is completed after the presentation of their evidence so ensure you tell the hearing panel everything you want them to know during your presentation time. Submitters may be represented by legal counsel or consultants and may call witnesses on their behalf. The hearing panel may then question each speaker.
  - Late submissions: The council officer's report will identify submissions received outside of the submission period. At the hearing, late submitters may be asked to address the panel on why their submission should be accepted. Late submitters can speak only if the hearing panel accepts the late submission.
  - Should you wish to present written evidence in support of your submission please ensure you provide the number of copies indicated in the notification letter.
- **Council Officers** will then have the opportunity to clarify their position and provide any comments based on what they have heard at the hearing.
- The **requiring authority** or their representative then has the right to summarise the application and reply to matters raised. Hearing panel members may further question the applicant. The applicants reply may be provided in writing after the hearing has adjourned.
- The chairperson will outline the next steps in the process and adjourn or close the hearing.
- The hearing panel will make a recommendation to the Requiring Authority. The Requiring Authority then has 30 working days to make a decision and inform council of that decision. You will be informed in writing of the Requiring Authority's decision, the reasons for it and what your appeal rights are.



## A NOTIFIED NOTICE OF REQUIREMENT TO THE AUCKLAND COUNCIL UNITARY PLAN BY AUCKLAND TRANSPORT AND WAKA KOTAHI

TABLE OF CONTENTS PAGE		
	VOLUME ONE: D1	
The application material has not been reproduced here and can be found on the Auckland Council website <u>https://www.aucklandcouncil.govt.nz/have-your-say/hearings/find-hearing/Pages/Hearing-documents.aspx?HearingId=485</u>		
Reporting Officers Report7 - 52		
Appendix One	Auckland Council Specialist Reviews	53 - 236
Appendix Two	Section 92 Requests and Responses	237 - 316
Appendix Three	Summary of Submissions	317 - 320
Appendix Four	Copies of Submissions and Local Board Views	321 - 386
Appendix Five	Proposed Notice of Requirement Conditions	387 - 418

## VOLUME TWO: D2 – D5

The application material has not been reproduced here and can be found on the Auckland Council website <u>https://www.aucklandcouncil.govt.nz/have-your-say/hearings/find-hearing/Pages/Hearing-documents.aspx?HearingId=485</u>		
Reporting Officers Rep	ort	427 - 532
Appendix One	Auckland Council Specialist Reviews	533 - 716
Appendix Two	Section 92 Requests and Responses	717 - 796
Appendix Three	Summary of Submissions	797 - 814
Appendix Four	Copies of Submissions and Local Board Views	815 - 1174
Appendix Five	Proposed Notice of Requirement Conditions	1175 - 1308



#### Sanjay Bangs & Nic Lau, Planners

Reporting on five proposed Notice of Requirements to plan and deliver the future road and rail requirements to support expected growth in the Drury-Ōpāheke area over the next 10-30 years being:

- D1 Alteration to Designation 6707 State Highway 22 Update (Waka Kotahi)
- D2 Jesmond to Waihoehoe West FTN Upgrade (Auckland Transport)
- D3 Waihoehoe Road East Upgrade (Auckland Transport)
- D4 Ōpāheke North-South FTN Arterial (Auckland Transport)
- D5 Ponga Road and Opāheke Road Upgrade (Auckland Transport)

SUBMITTERS: D2 – D5		
D2		
Page 819	Robert Sun	
Page 821	Stelchip Limited	
Page 823	Bruce Stuart-MenTeath	
Page 825	Ischtar Toomey	
Page 826	Nerac Limited and Bremner Road Investments Limited	
Page 830	Kiwi Property No. 2 Limited	
Page 842	Oyster Capital	
Page 855	Collins Saggs Trust Partnership	
Page 859	Lynette Erceg	
Page 861	Gleeson Contractor Limited	
Page 868	Lomai Properties Limited	
Page 872	Fletcher Residential Limited	
Page 886	Lyndsay Sutton	
Page 893	Howard Sutton	
Page 899	Soco Homes Limited	
Page 901	Firstgas Limited	
Page 907	Elly S Pan and Benjamin Ban Chong Bong and The P & C Family Trust	
Page 925	The Drury and Districts Rugby Football and Recreation Club	
Page 928	Jessie Annamay Barriball	
Page 930	Karaka and Drury Limited	
Page 934	Harnett Orchards Limited	

#### REQUIRING AUTHORITIES: Auckland Transport and Waka Kotahi NZ Agency



#### Drury Arterials Network Notice of Requirements – D2 Jesmond to Waihoehoe West Upgrade, D3 Waihoehoe Road East Upgrade, D4 Ōpāheke North-South Arterial and D5 Ponga Road and Ōpāheke upgrade Monday 18, Tuesday 19, Wednesday 20, Thursday 21 and Friday 22 October 2021

Page 936	Katherine de Courcy, Greg Smith & Robert Smith
Page 938	Josephine Kleinsman
Page 943	Kāinga Ora Homes and Communities
Page 951	Ministry of Education Te Tāhuhu O Te Mātauranga
Page 958	Heritage New Zealand Pouhere Taonga
D3	
Page 967	Godfrey and Ana White
Page 970	Kiwi Property No. 2 Limited
Page 976	Oyster Capital
Page 982	Gail Spencer
Page 985	Lynette Erceg
Page 987	Jason Charles William Simcox and Gloria Maria Castro James
Page 989	Kiwon and Kihae Pak
Page 992	Fletcher Residential Limited
Page 998	Fulton Hogan Land Development
Page 1007	Firstgas Limited
Page 1013	Kāinga Ora Homes and Communities
Page 1021	Heritage New Zealand Pouhere Taonga
D4	
Page 1029	Kiwi Property No. 2 Limited
Page 1035	Oyster Capital
Page 1048	Drury South Limited
Page 1050	Lynette Erceg
Page 1052	Brian Park
Page 1059	Jessie Annamay Barriball
Page 1066	Fletcher Residential Limited
Page 1080	Asahi Beverages (NZ) Limited
Page 1083	Firstgas Limited
Page 1089	Ken and Aaron Davidson
Page 1103	Kāinga Ora Homes and Communities
Page 1111	Heritage New Zealand Pouhere Taonga



#### Drury Arterials Network Notice of Requirements – D2 Jesmond to Waihoehoe West Upgrade, D3 Waihoehoe Road East Upgrade, D4 Ōpāheke North-South Arterial and D5 Ponga Road and Ōpāheke upgrade Monday 18, Tuesday 19, Wednesday 20, Thursday 21 and Friday 22 October 2021

D5	
Page 1118	Cynthia Kathleen Paterson
Page 1120	Harvey Ronald Joshua Paltridge
Page 1123	Kiwi Property No. 2 Limited
Page 1129	Oyster Capital
Page 1134	Lynette Erceg
Page 1136	Hayes Family Trust
Page 1142	Mr A F McMaster and Mrs K P McMaster
Page 1145	Fletcher Residential Limited
Page 1150	Bellfield Estate Limited
Page 1152	Firstgas Limited
Page 1158	Gordon MacKay
Page 1159	Kāinga Ora Homes and Communities
Page 1167	Heritage New Zealand Pouhere Taonga

Notice of requirement under section 168 of the RMA by Auckland Transport for new designations for the Drury Arterial Network (NoRs D2 – D5)



To: Hearing Commissioners

From: Nicholas Lau and Sanjay Bangs

Senior Policy Planners, Central and South Planning, Plans and Places

Report date: 3 September 2021

Scheduled hearing date: 18 - 22 October

#### Notes:

This report sets out the advice of the reporting planners.

This report has yet to be considered by the Hearing Commissioners delegated by Auckland Council (the council) to make a recommendation to the requiring authority.

The recommendations in this report are not the decisions on the notices of requirement.

A decision on the notices of requirement will be made by the requiring authority after it has considered the Hearing Commissioners' recommendations, subsequent to the Hearing Commissioners having considered the notice of requirement and heard the requiring authority and submitters.

This report is intended to be read in conjunction with the hearing report for the 'Notice of requirement under section 181(2) of the RMA by Waka Kotahi NZ Transport Agency for an alteration to Designation 6707 for the Drury Arterial Network.'

For clarity, matters that relate to the NoRs as a whole are addressed in this report.

#### Contents

Summa	ary	4
Abbrev	iations	5
1	Introduction	5
1.1	The notices of requirement	5
1.2	Locality plan	7
1.3	Notice of requirement documents	7
1.4	Section 92 requests and responses	8
1.5	Specialist reviews	9
2	Notice of requirement description	10
2.1	Background	10
2.1.1	Context	10
2.1.2	Lapse dates	12
2.1.3	Future resource consents	13
2.1.4	Other matters	13
2.2	Proposal	13
2.2.1	Jesmond to Waihoehoe Road FTN Upgrade (NoR D2)	13
2.2.2	Waihoehoe Road East Upgrade (NoR D3)	15
2.2.3	Opāheke North-South FTN Arterial (NoR D4)	16
2.2.4	Ponga Road and Opāheke Road Upgrade (NoR D5)	17
2.3	Affected land	19
2.4	Site, locality, catchment and environment description	19
2.5	Other designations and notices of requirement	19
3	Notification, submissions and local board views	20
3.1	Notification	20
3.2	Submissions	20
3.3	Local Board views	21
4	Consideration of the notice of requirement	21
4.1	Designations under the Resource Management Act 1991	21
4.2	Effects on the environment	23
4.3	Positive effects	23
4.4	Adverse effects	24
4.4.1	Transport effects	24
4.4.2	Noise and vibration effects	37
4.4.3	Urban design effects	49
4.4.4	Landscape and visual effects	54
4.4.5	Flooding and stormwater effects	57
4.4.6	Ecology effects	62
4.4.7	Historic heritage and archaeological effects	69
		2

4.4.8		ural effects	76	
4.4.9	Open spa	ce and community facilities effects	79	
4.4.10	Air quality	reffects	82	
4.4.11	Property,	land use, business and other effects	84	
4.4.12	Effects co	nclusion	95	
4.5	National p	policy statements	95	
4.5.1	National F	Policy Statement on Urban Development 2020 ('NPSUD')	95	
4.5.2	National F	Policy Statement on Freshwater Management 2020	96	
4.5.3	National F	Policy Statement on Electricity Transmission ('NPSET')	98	
4.5.4	New Zeal	and Coastal Policy Statement ('NZCPS')	98	
4.6	Regional	Policy Statement (Chapter B of the AUP) (RPS)	99	
4.7	Auckland	Unitary Plan district plan provisions	100	
4.8	Alternative	e sites, routes or methods – section 171(1)(b)	100	
4.9	Reasonat	ble necessity for work and designation – section 171(1)(c)	101	
4.10	Any other	matter – section 171(1)(d)	101	
4.11	Designation	on lapse period extension – section 184(1)(c)	101	
4.12	Part 2 of t	he Resource Management Act 1991	102	
4.12.1	Section 5	of the RMA	102	
4.12.2	Section 6	of the RMA	103	
4.12.3	Section 7	of the RMA	104	
4.12.4	Section 8	of the RMA	104	
5 C	Conclusior	IS	104	
6 F	Recommendation and conditions		104	
6.1	6.1 Recommendation			
6.2 Recommended conditions			105	
Append	pendix 1: AUCKLAND COUNCIL SPECIALIST REVIEWS			
Append	ndix 2: SECTION 92 REQUESTS AND RESPONSES		106	
Append	dix 3:	SUMMARY OF SUBMISSIONS	106	
Append	dix 4:	COPIES OF SUBMISSIONS AND LOCAL BOARD VIEWS	106	
Appendix 5: PROPOSED NOTICE OF		PROPOSED NOTICE OF REQUIREMENT CONDITIONS	106	

# Summary

Requiring authorities	Auckland Transport		
Notices of requirement references	<ul> <li>NoR D2: Jesmond to Waihoehoe West FTN Upgrade</li> <li>NoR D3: Waihoehoe Road East Upgrade</li> <li>NoR D4: Opāheke North-South FTN Arterial</li> <li>NoR D5: Ponga Road and Opāheke Road Upgrade</li> </ul>		
Resource consent applications	No resource consent applications ha requiring authority for this project.	ave been lodged by the	
Reporting planners	Nicholas Lau, Senior Policy Planner, Central and South Planning Sanjay Bangs, Senior Policy Planner, Central and South Planning		
Site address	Refer to Attachment B to the Form 18 documents.		
Lodgement date	28 January 2021		
Notification date	22 April 2021		
Submissions close date	21 May 2021		
	NoR	Submissions	
	NoR D2 Jesmond to Waihoehoe West FTN Upgrade	27	
Number of submissions received	NoR D3 Waihoehoe Road East Upgrade	12	
	NoR D4 Opāheke North-South FTN Arterial	12	
	NoR D5 Ponga Road and Opāheke Road Upgrade	13	

Report prepared by:

mh l

Nicholas Lau

Sanjay Bangs

Date:

3 September 2021

Reviewed and approved for release by:



Craig Cairncross

Date:

3 September 2021

# Abbreviations

AEEDrury Arterial Network Assessment of Effects on the Environment prepared by Supporting Growth Alliance and dated January 2021ATAuckland TransportWKWaka Kotahi NZ Transport AgencySGASupporting Growth AllianceRARequiring AuthorityAUPAuckland Unitary Plan (Operative in Part)NoRsNotices of RequirementOPWOutline plan of worksRMAResource Management Act 1991 and all amendmentsthe councilAuckland CouncilProjectThe Drury Arterial Network project authorised by these NoRs and the alteration to Designation 6707 - State Highway 22 Upgrade (NoR D1)FTNFrequent Transit NetworkBPOBest Practicable OptionCEMPConstruction Environmental Management PlanCTMPConstruction Noise and Vibration Management PlanCTMPNetwork Utilities Management PlanNUMPNetwork Utilities Management PlanNUMPStakeholder and Communication Management PlanTMPTree Management PlanULDMPUrban Landscape Design Management Plan			
ATAuckland TransportWKWaka Kotahi NZ Transport AgencySGASupporting Growth AllianceRARequiring AuthorityAUPAuckland Unitary Plan (Operative in Part)NoRsNotices of RequirementOPWOutline plan of worksRMAResource Management Act 1991 and all amendmentsthe councilAuckland CouncilProjectThe Drury Arterial Network project authorised by these NoRs and the alteration to Designation 6707 – State Highway 22 Upgrade (NoR D1)FTNFrequent Transit NetworkBPOBest Practicable OptionCEMPConstruction Environmental Management PlanCTMPConstruction Traffic Management PlanCTMPConstruction Traffic Management PlanNUMPNetwork Utilities Management PlanNUMPNetwork Utilities Management PlanTMPTree Management PlanTMPTree Management Plan	AEE		
WKWaka Kotahi NZ Transport AgencySGASupporting Growth AllianceRARequiring AuthorityAUPAuckland Unitary Plan (Operative in Part)NoRsNotices of RequirementOPWOutline plan of worksRMAResource Management Act 1991 and all amendmentsthe councilAuckland CouncilProjectThe Drury Arterial Network project authorised by these NoRs and the alteration to Designation 6707 – State Highway 22 Upgrade (NoR D1)FTNFrequent Transit NetworkBPOBest Practicable OptionCEMPConstruction Environmental Management PlanCTMPConstruction Traffic Management PlanCTMPHeritage and Archaeology Management PlanNUMPNetwork Utilities Management PlanNUMPStakeholder and Communication Management PlanTMPTree Management Plan		Supporting Growth Alliance and dated January 2021	
SGASupporting Growth AllianceRARequiring AuthorityAUPAuckland Unitary Plan (Operative in Part)NoRsNotices of RequirementOPWOutline plan of worksRMAResource Management Act 1991 and all amendmentsthe councilAuckland CouncilProjectThe Drury Arterial Network project authorised by these NoRs and the alteration to Designation 6707 – State Highway 22 Upgrade (NoR D1)FTNFrequent Transit NetworkBPOBest Practicable OptionCEMPConstruction Environmental Management PlanCNVMPConstruction Noise and Vibration Management PlanCTMPHeritage and Archaeology Management PlanNUMPNetwork Utilities Management PlanNUMPStakeholder and Communication Management PlanTMPTree Management Plan	AT	Auckland Transport	
RARequiring AuthorityAUPAuckland Unitary Plan (Operative in Part)NoRsNotices of RequirementOPWOutline plan of worksRMAResource Management Act 1991 and all amendmentsthe councilAuckland CouncilProjectThe Drury Arterial Network project authorised by these NoRs and the alteration to Designation 6707 – State Highway 22 Upgrade (NoR D1)FTNFrequent Transit NetworkBPOBest Practicable OptionCEMPConstruction Environmental Management PlanCNVMPConstruction Noise and Vibration Management PlanCTMPHeritage and Archaeology Management PlanNUMPNetwork Utilities Management PlanNUMPStakeholder and Communication Management PlanTMPTree Management Plan	WK	Waka Kotahi NZ Transport Agency	
AUPAuckland Unitary Plan (Operative in Part)NoRsNotices of RequirementOPWOutline plan of worksRMAResource Management Act 1991 and all amendmentsthe councilAuckland CouncilProjectThe Drury Arterial Network project authorised by these NoRs and the alteration to Designation 6707 – State Highway 22 Upgrade (NoR D1)FTNFrequent Transit NetworkBPOBest Practicable OptionCEMPConstruction Environmental Management PlanCNVMPConstruction Noise and Vibration Management PlanCTMPHeritage and Archaeology Management PlanNUMPNetwork Utilities Management PlanSCMPStakeholder and Communication Management PlanTMPTree Management Plan	SGA	Supporting Growth Alliance	
NoRsNotices of RequirementOPWOutline plan of worksRMAResource Management Act 1991 and all amendmentsthe councilAuckland CouncilProjectThe Drury Arterial Network project authorised by these NoRs and the alteration to Designation 6707 – State Highway 22 Upgrade (NoR D1)FTNFrequent Transit NetworkBPOBest Practicable OptionCEMPConstruction Environmental Management PlanCNVMPConstruction Traffic Management PlanCTMPHeritage and Archaeology Management PlanNUMPNetwork Utilities Management PlanSCMPStakeholder and Communication Management PlanTMPTree Management Plan	RA	Requiring Authority	
OPWOutline plan of worksRMAResource Management Act 1991 and all amendmentsthe councilAuckland CouncilProjectThe Drury Arterial Network project authorised by these NoRs and the alteration to Designation 6707 – State Highway 22 Upgrade (NoR D1)FTNFrequent Transit NetworkBPOBest Practicable OptionCEMPConstruction Environmental Management PlanCNVMPConstruction Noise and Vibration Management PlanCTMPConstruction Traffic Management PlanHAMPHeritage and Archaeology Management PlanNUMPNetwork Utilities Management PlanSCMPStakeholder and Communication Management PlanTMPTree Management Plan	AUP	Auckland Unitary Plan (Operative in Part)	
RMAResource Management Act 1991 and all amendmentsthe councilAuckland CouncilProjectThe Drury Arterial Network project authorised by these NoRs and the alteration to Designation 6707 – State Highway 22 Upgrade (NoR D1)FTNFrequent Transit NetworkBPOBest Practicable OptionCEMPConstruction Environmental Management PlanCNVMPConstruction Noise and Vibration Management PlanCTMPConstruction Traffic Management PlanHAMPHeritage and Archaeology Management PlanNUMPNetwork Utilities Management PlanSCMPStakeholder and Communication Management PlanTMPTree Management Plan	NoRs	Notices of Requirement	
the councilAuckland CouncilProjectThe Drury Arterial Network project authorised by these NoRs and the alteration to Designation 6707 – State Highway 22 Upgrade (NoR D1)FTNFrequent Transit NetworkBPOBest Practicable OptionCEMPConstruction Environmental Management PlanCNVMPConstruction Noise and Vibration Management PlanCTMPConstruction Traffic Management PlanHAMPHeritage and Archaeology Management PlanNUMPNetwork Utilities Management PlanSCMPStakeholder and Communication Management PlanTMPTree Management Plan	OPW	Outline plan of works	
ProjectThe Drury Arterial Network project authorised by these NoRs and the alteration to Designation 6707 – State Highway 22 Upgrade (NoR D1)FTNFrequent Transit NetworkBPOBest Practicable OptionCEMPConstruction Environmental Management PlanCNVMPConstruction Noise and Vibration Management PlanCTMPConstruction Traffic Management PlanHAMPHeritage and Archaeology Management PlanNUMPNetwork Utilities Management PlanSCMPStakeholder and Communication Management PlanTMPTree Management Plan	RMA	Resource Management Act 1991 and all amendments	
to Designation 6707 – State Highway 22 Upgrade (NoR D1)FTNFrequent Transit NetworkBPOBest Practicable OptionCEMPConstruction Environmental Management PlanCNVMPConstruction Noise and Vibration Management PlanCTMPConstruction Traffic Management PlanHAMPHeritage and Archaeology Management PlanNUMPNetwork Utilities Management PlanSCMPStakeholder and Communication Management PlanTMPTree Management Plan	the council	Auckland Council	
FTNFrequent Transit NetworkBPOBest Practicable OptionCEMPConstruction Environmental Management PlanCNVMPConstruction Noise and Vibration Management PlanCTMPConstruction Traffic Management PlanHAMPHeritage and Archaeology Management PlanNUMPNetwork Utilities Management PlanSCMPStakeholder and Communication Management PlanTMPTree Management Plan	Project	The Drury Arterial Network project authorised by these NoRs and the alteration	
BPOBest Practicable OptionCEMPConstruction Environmental Management PlanCNVMPConstruction Noise and Vibration Management PlanCTMPConstruction Traffic Management PlanHAMPHeritage and Archaeology Management PlanNUMPNetwork Utilities Management PlanSCMPStakeholder and Communication Management PlanTMPTree Management Plan		to Designation 6707 – State Highway 22 Upgrade (NoR D1)	
CEMPConstruction Environmental Management PlanCNVMPConstruction Noise and Vibration Management PlanCTMPConstruction Traffic Management PlanHAMPHeritage and Archaeology Management PlanNUMPNetwork Utilities Management PlanSCMPStakeholder and Communication Management PlanTMPTree Management Plan	FTN	Frequent Transit Network	
CNVMPConstruction Noise and Vibration Management PlanCTMPConstruction Traffic Management PlanHAMPHeritage and Archaeology Management PlanNUMPNetwork Utilities Management PlanSCMPStakeholder and Communication Management PlanTMPTree Management Plan	BPO	Best Practicable Option	
CTMPConstruction Traffic Management PlanHAMPHeritage and Archaeology Management PlanNUMPNetwork Utilities Management PlanSCMPStakeholder and Communication Management PlanTMPTree Management Plan	CEMP	Construction Environmental Management Plan	
HAMPHeritage and Archaeology Management PlanNUMPNetwork Utilities Management PlanSCMPStakeholder and Communication Management PlanTMPTree Management Plan	CNVMP	Construction Noise and Vibration Management Plan	
NUMPNetwork Utilities Management PlanSCMPStakeholder and Communication Management PlanTMPTree Management Plan	CTMP	Construction Traffic Management Plan	
SCMPStakeholder and Communication Management PlanTMPTree Management Plan	HAMP	Heritage and Archaeology Management Plan	
TMP Tree Management Plan	NUMP	Network Utilities Management Plan	
·····	SCMP	Stakeholder and Communication Management Plan	
ULDMP Urban Landscape Design Management Plan	TMP	Tree Management Plan	
	ULDMP	Urban Landscape Design Management Plan	

## 1 Introduction

## 1.1 The notices of requirement

Pursuant to section 168 of the RMA, Auckland Transport ('**AT**') as the requiring authority, has lodged notices of requirement (**NoRs**) for four new designations in the Auckland Unitary Plan (Operative in Part) (**AUP**) for the Drury Arterial Network.

The NoRs are part of a wider package of notices of requirement sought by the Supporting Growth Alliance (**'SGA**') on behalf of Waka Kotahi NZ Transport Agency and Auckland Transport for the Drury Arterial Network. The Drury Arterial Network NoRs seek to route protect for strategic transport corridors to support planned urban growth in Drury and Opāheke.

The Drury Arterial Network NoRs (also collectively referred to as '**the Project**') are described in Table 1 below.

Notice	Project Name	Description	Requiring Authority
D1 (addressed in a separate report)	Alteration to Designation 6707 – State Highway 22 Upgrade	<ul> <li>Widening of existing state highway from the Drury Interchange at State Highway 1 (SH1) to Oira Creek to a four-lane urban arterial with separated active transport facilities.</li> </ul>	Waka Kotahi NZ Transport Agency
D2	Jesmond to Waihoehoe West FTN Upgrade	<ul> <li>Widening of the existing Jesmond Road from SH22 to near 256 Jesmond Road to a four-lane FTN urban arterial with separated active transport facilities.</li> <li>A four-lane FTN urban arterial with separated active transport facilities from Jesmond Road to Norrie Road. It includes upgrading existing and constructing new transport corridors.</li> <li>Widening of Waihoehoe Road from the Norrie Road/Great South Road intersection to Fitzgerald Road to a four-lane FTN urban arterial with separated active transport facilities.</li> </ul>	Auckland Transport
D3	Waihoehoe Road East Upgrade	<ul> <li>Widening of Waihoehoe Road east of Fitzgerald Road to Drury Hills Road to a two-lane urban arterial with separated active transport facilities.</li> </ul>	Auckland Transport
D4	Opāheke North- South FTN Arterial	<ul> <li>A new four-lane FTN urban arterial with separated active transport facilities from Hunua Road in the north to Waihoehoe Road in the south.</li> </ul>	Auckland Transport
D5	Ponga Road and Opāheke Road Upgrade	<ul> <li>Widening of Ponga Road from Opāheke Road to Jack Paterson Road to a two- lane urban arterial with separated active transport facilities.</li> <li>Widening of Opāheke Road from the extent of the FUZ in the north to Ponga Road in the south to a two-lane urban arterial with separated active transport facilities</li> </ul>	Auckland Transport

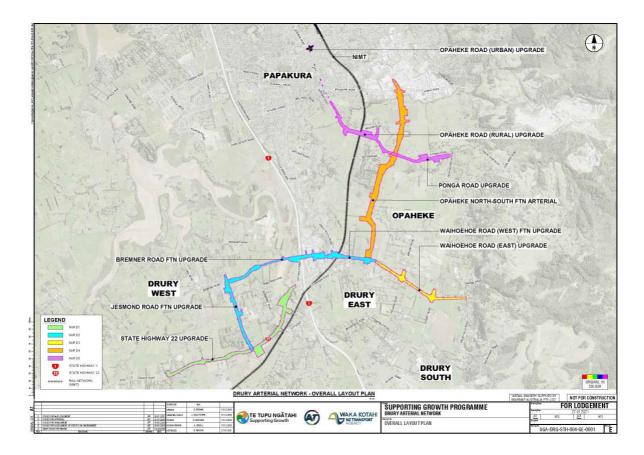
Table 1: Description of Drury Arterial Network package of NoRs

<ul> <li>Upgrade of the Opāheke Road /</li> </ul>
Settlement Road intersection to a
roundabout with active transport
facilities, including crossing facilities
and re-grading of nine driveways.

## 1.2 Locality plan

The general location of the Drury Arterial Network NoRs is shown on **Figure 1** below. The reader is also referred to the indicative design drawings supporting the NoR which outlines the extent of the existing designations and the extent of the NoR. The plan set is contained within Volume 3 - Indicative Design Drawings to the lodged NoRs.

## Figure 1: Location of Drury Arterial Network NoRs



## **1.3 Notice of requirement documents**

The lodged NoRs consist of the following documents:

#### Volume 1 – Forms

• Form 18 for NoRs D2 – D5

#### Volume 2 – Assessment of Effects on the Environment and appendices

• SGA-004-AEE-RPT-Assessment of Effects on the Environment

- SGA-004-AEE-RPT-Appendix A-Assessment of Alternatives
- SGA-004-AEE-RPT-Appendix B-Relevant Statutory and Strategic Planning Documents

#### Volume 3 – Indicative Design Drawings

- NoR D1 TO NoR D5\_OVERALL LAYOUT PLAN\_27.01.2021
- NoR D2 JESMOND RD FTN UPGRADE , BREMNER RD FTN UPGRADE \_ WAIHOEHOE RD (WEST) FTN UPGRADE\_27.01.2021
- NoR D3 WAIHOEHOE RD (EAST) UPGRADE\_27.01.2021
- NoR D4 OPAHEKE NORTH-SOUTH FTN ARTERIAL\_27.01.2021 (1)
- NoR D5 PONGA RD UPGRADE \_ OPAHEKE RD (URBAN) UPGRADE \_ OPAHEKE RD (RURAL) UPGRADE\_27.01.2021

#### Volume 4 – Supporting Technical Reports

- SGA-004-AEE-RPT-Assessment of Arboricultural Effects
- SGA-004-AEE-RPT-Assessment of Construction Noise and Vibration Effects
- SGA-004-AEE-RPT-Assessment of Ecological Effects
- SGA-004-AEE-RPT-Assessment of Effects on Historic Heritage
- SGA-004-AEE-RPT-Assessment of Flooding Effects
- SGA-004-AEE-RPT-Assessment of Landscape and Visual Effects
- SGA-004-AEE-RPT-Assessment of Traffic Noise and Vibration Effects
- SGA-004-AEE-RPT-Assessment of Transport Effects, prepared by Siân Spear, Connell Pham, Subha Nair, Werner Pretorius, dated January 2021.
- SGA-004-AEE-RPT-Ngati Tamaoho Historic Summary Drury NoR
- SGA-004-AEE-RPT-Urban Design Framework and Evaluation

Given the large quantum of information supporting the NoRs, it has not been attached to this report. Instead, the information can be found on the Auckland Council website: Notices of Requirement to designate land web page:

https://www.aucklandcouncil.govt.nz/plans-projects-policies-reports-bylaws/our-plansstrategies/unitary-plan/auckland-unitary-plan-modifications/notices-of-requirement-to-designateland/Pages/default.aspx

#### **1.4 Section 92 requests and responses**

Section 92 of the RMA allows councils to request further information from a requiring authority and/or commission a report, at any reasonable time before the hearing.

The council made further information requests and received responses on the dates in the following table.

Section 92 request	Date of section 92 response
First request for notification assessment made on 22 March 2021	First section 92 response on 7 April 2021
Informal request made in relation to matters raised in submissions on 25 June 2021	Draft section 92 response on 6 July 2021.

The council's section 92 requests and the requiring authority's responses are provided in Appendix 2 to this report.

#### 1.5 Specialist reviews

The assessment in this report takes into account reviews and advice from the technical specialists listed in Table 2 below.

#### Table 2: Technical specialists assisting the council

Specialist	Specialty
Terry Church, Senior Associate, and Mat Collins, Associate, Flow Transportation Consultants Limited	Transport effects
Rhys Hegley, Partner, Hegley Acoustic Consultants	Noise and vibration effects
Rebecca Skidmore, R A Skidmore Urban Design Ltd	Urban design and landscape and visual effects
Trent Sunich, Consultant Stormwater Technical Specialist, 4Sight Consulting Danny Curtis, Principal – Catchment Planning,	Flooding and stormwater effects
Healthy Waters, Auckland Council	
Carl Tutt, Ecologist, Auckland Council	Ecology effects
Cara Francesco, Principal Specialist Built Heritage, Auckland Council	Built heritage effects
Robert Brassey, Principal Specialist Cultural Heritage, Auckland Council	Cultural heritage effects
Gavin Donaldson, Senior Arborist, Auckland Council	Arboricultural effects
James Hendra, Consultant Parks Planner, Hendra Planning	Open space effects

Paul Crimmins, Sen	ior Specialist, Auckland	Air quality effects
Council		

The specialist reviews are provided in Appendix 1 to this report.

## 2 Notice of requirement description

#### 2.1 Background

#### 2.1.1 Context

The background and context to the NoRs is outlined in section 2 of the Assessment of Effects on the Environment ('**AEE**') prepared by Supporting Growth Alliance. This is summarised below.

The Auckland Plan 2050 signals that Auckland could grow by 720,000 people over the next 30 years, generating demand for more than 400,000 additional homes and requiring land for 270,000 more jobs. Around a third of this growth is expected to occur in Future Urban zoned areas identified within the AUP The Future Urban Land Supply Strategy ('**FULSS**') was prepared in 2017 to determine how future urban growth could be sequenced to align with the investment and delivery of infrastructure. The FULSS identifies Drury West as being development-ready by 2023 – 2027, and Opāheke/Drury (east of SH1) development ready by 2028 – 2032.

The Supporting Growth Programme has been prepared to investigate, plan and deliver the key components of the future transport network necessary to support greenfield growth in Auckland's future urban areas. SGA is a collaboration between Auckland Transport and Waka Kotahi NZ Transport Agency<sup>1</sup> created to undertake necessary planning for this work. SGA advise that the early protection of critical transport routes is necessary to provide certainty for all stakeholders as to the alignment, nature and timing of the future transport network.

In 2019, Auckland Council prepared the Drury-Opāheke Structure Plan, which outlines how future growth within the Drury and Opāheke areas will be achieved, including the pattern of land uses, infrastructure networks, constraints and values to be protected. The Drury-Opāheke Structure Plan area is estimated to provide approximately 22,000 houses, 12,000 jobs and increase from a current population of just over 3,300 to a population of about 60,000.

Since the preparation of the Drury-Opāheke Structure Plan, the council has received requests for private plan changes from private landowners and developers to urbanise the Drury-Opāheke area. This includes private plan changes in Drury West (west of the SH1 corridor) which are broadly consistent with the FULSS staging, and private plan changes in Drury East (east of the SH1 corridor), which seek to rezone land ahead of the FULSS sequencing. These plan changes are summarised in Table 3 below.

#### Table 3: Private plan changes lodged with Auckland Council for the Drury-Opāheke area

<sup>&</sup>lt;sup>1</sup> In partnership with Auckland Council, Mana Whenua and Kiwirail Holdings Limited

Plan Change No.	Plan Change	Area	Description
	name		
PC48	Drury Centre Precinct	95ha	<ul> <li>Rezone 95 hectares of land in the area generally bounded by Great South Road, Waihoehoe Road, Fitzgerald Road and the Hingaia Stream, from Future Urban to</li> <li>approximately 35 hectares of Business: Metropolitan Centre zone,</li> <li>approximately 51.5 ha of Business: Mixed Use zone surrounding the Metropolitan Centre and</li> <li>approximately 8.5ha Open Space: Informal Recreation zone adjoining the Hingaia Stream</li> </ul>
PC49	Drury East Precinct	184ha	<ul> <li>Rezone 184 hectares of land in the area generally bounded by Waihoehoe Road, Drury Hills Road and Fitzgerald Road, from Future Urban to <ul> <li>2 hectares of Business: Mixed Use zone,</li> <li>22 hectares of Residential: Terrace Housing and Apartment Buildings zoning;</li> <li>65 hectares of Residential: Mixed Housing Urban zoning and</li> <li>95 hectares of Residential: Mixed Housing Suburban zoned land</li> </ul> </li> </ul>
PC50	Waihoehoe Precinct	48.9ha	Rezone 48.9 hectares of land located to the north of Waihoehoe Road and east of the North Island Main Trunk Railway, from Future Urban to Residential: Terrace Housing and Apartment Buildings zone
PC51	Drury 2 Precinct	33.65ha	<ul> <li>Rezone 33.65 hectares of land in Drury West in the area generally bounded by Drury Creek to the east, Future Urban Zoned land to the west and Karaka Road/State Highway 22 to the south and south east, from Future Urban zone to: <ul> <li>Business – Town Centre (15.3ha)</li> <li>Residential – Terrace Housing and Apartment Buildings (13.8ha)</li> <li>Residential – Mixed Housing Urban (4.6ha)</li> </ul> </li> </ul>
PC52	520 Great South Road, Papakura	4.6ha	Rezone 4.6ha of land in Papakura from Future Urban zone to Residential – Mixed Housing Urban.
PC58	470 and 476 Great South Road and 2 and 8 Gatland Road, Papakura	6.1ha	Rezone 6.1ha of land in Papakura from Future Urban zone to Residential – Mixed Housing Urban and Business – Neighbourhood Centre.
PC61	Waipupuke Precinct	56ha	Rezone 56 hectares of Future Urban Zoned land in Drury West in the area generally bounded by Jesmond Road and Future Urban Zoned land to the east, Oira Road to the west, Future Urban Zoned land to the north and Karaka Road/State Highway 22 to the south. The proposed zoning includes

<ul> <li>2.02 hectares of Business: Neighbourhood Centre zone,</li> <li>27.52 hectares of Residential: Terrace Housing and Apartment Buildings zone,</li> <li>21.2 hectares of Residential: Mixed Housing Urban zone and</li> <li>4.79 hectares for the development of an open</li> </ul>
space network

The SGA on page 14 of the AEE identifies potential issues that are likely to arise if the Drury Arterial Network is not able to be implemented. Critically, the SGA notes that "If the transport corridors are not protected soon, ahead of the development, this may result in a lack of certainty around private development investment, disruption to future communities (e.g. if the infrastructure is developed following urbanisation) and / or a loss in ability to influence good urban form." The project-specific reasons for each NoR are outlined on page 15 of the AEE.

#### 2.1.2 Lapse dates

The proposed lapse periods for the NoRs are outlined in Table 4 below.

#### **Table 4: Summary of Proposed Lapse Periods**

Notice	Lapse Period
D2, D3	15 years
D4, D5	20 years

The SGA advises that the lapse periods have been selected as:

The purpose of the Supporting Growth Programme is to route protect land for future implementation of the required strategic transport corridors and infrastructure. Therefore, there is a need for long term route protection to recognise the uncertain timing of the adjoining urban development areas and maintain the opportunity to enable integration with land use as it changes, to provide certainty and access, and to protect the corridor from inappropriate development until such time as the arterial transport corridors are required to support and facilitate the planned urban growth.

The SGA advise that shorter lapse times of 15 years (until 2036) are proposed for NoR D2 and D3 as they are predicted to be implemented in the FULSS first decade of development, by 2028. This aligns with the earlier FULSS sequencing of Drury West, which is to be development ready by between 2023-2027.

The SGA advise that longer lapse times of 20 years (until 2041) are sought for NoR D4 and D5 as they are predicted to be implemented within the second decade (2028 to 2038) or third decade (2038 to 2048) of development.

The appropriateness of the proposed lapse dates are assessed in section 4.11 of this report.

#### 2.1.3 Future resource consents

The SGA advises in Section 3.7 of the AEE that in the future, prior to construction, the Project will require NES approvals and resource consents for a number of activities to enable the proposed works. The SGA notes that "these resource consents are not sought at this time, but will be sought when detailed design for each of the Projects is completed".

#### 2.1.4 Other matters

Other relevant contextual information outlined the SGA's AEE is:

- The extent of the proposed designations includes land for both temporary (construction) and permanent occupation. As such, once construction is completed, AT will remove the parts of the designations no longer required under section 182 of the RMA
- Under section 176(1)(b) of the RMA, requiring authorities must provide written consent for works within the designation boundaries. As the proposed designations cover rural land zoned for future urban development, AT will where necessary work with landowners and developers under section 176(1)(b) to provide written consent for works, provided that these works will not prevent or hinder the works authorised by the designation. This is discussed further in section 4.4.3 of this report in relation to urban design effects.
- Some of the land subject to the proposed designation is subject to existing designations, outlined in Table 3-3, page 19 of the AEE. SGA propose that written approval to undertake works within these will be obtained by AT at a later date during detailed design of the project under section 177(1)(a) of the RMA, and note that approval under section 177(1)(a) is not required to designate the land.

#### 2.2 Proposal

The NoRs are described in sections 2.2.1 - 2.2.4 below. In addition to the specific elements of each project, the following components are universal to all four NoRs:

- Batter slopes and retaining to enable construction of the corridor, and associated cut and fill activities;
- Vegetation removal; and
- Areas for construction related activities including site compounds, construction laydown, bridge works area, the re-grade of driveways and construction traffic manoeuvring.

#### 2.2.1 Jesmond to Waihoehoe Road FTN Upgrade (NoR D2)

The Jesmond to Waihoehoe West FTN Project (NoR D2) is described in section 13, Part E (p.137) of the AEE, and summarised below.

NoR D2 seeks to designate land for a 4.1km long four lane FTN arterial route extending along Jesmond Road (from the Jesmond Road / State Highway 22 intersection), a new 'Auranga Road 1' (within the Drury 1 Precinct), Bremner Road, Norrie Road and Waihoehoe Road West. This comprises the following components:

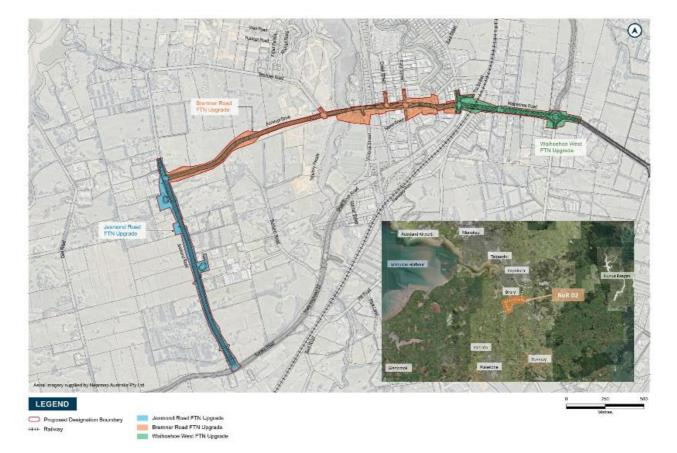
• Jesmond Road FTN Upgrade;

- Bremner Road FTN Upgrade; and
- Waihoehoe Road West FTN Upgrade.

The purpose of NoR D2 is to provide an urban arterial connecting the growth areas of Drury West and East to the wider network and centres, including providing a frequent transport bus network. The key aspects and components of NoR D2 are:

- A typically 28m or 30m wide road with four lanes and separated active transport facilities. This includes two general traffic lanes, two bus lanes and separated activity transport facilities on both sides of the road;
- Upgrading and widening existing roads, with the exception of a new link between Jesmond Road and Bremner Road (Auranga Road 1);
- New bridge connection over Hingaia Stream; and
- Localised widening around the existing intersections to accommodate for vehicle queuing and tie-ins and active transport facilities/crossings.

#### Figure 2: NoR D2 Project Map (p. 139 AEE)



A lapse date of 15 years is proposed for NoR D2 (until 2036). The estimated construction timeframe and implementation dates are:

 Jesmond Road FTN Upgrade is estimated to take 1 to 1.5 years to construct, and implemented by approximately 2028;

- Bremner Road FTN Upgrade is estimated to take 3 to 3.5 years to construct, and implemented by approximately 2028; and
- Waihoehoe Road West FTN Upgrade is estimated to take 2 to 2.5 years, and implemented by approximately 2028.

#### 2.2.2 Waihoehoe Road East Upgrade (NoR D3)

The Waihoehoe Road East Upgrade Project (NoR D3) is described in section 20, Part F (p.271) of the AEE, and summarised below.

NoR D3 seeks to designate land to undertake widening of an approximately 1.8km section of Waihoehoe Road to a two-lane arterial with active transport facilities. The project extends from the proposed intersection with Opāheke North-South FTN Arterial and Fitzgerald Road in the west, to Drury Hills Road in the east. The functional intent of NoR D3 is:

The functional intent of the Project is to provide strategic east-west connectivity between the strategic north-south corridors (Great South Road, the Opāheke N-S FTN Upgrade (NoR D4) and Mill Road), providing multi-modal access to the wider network for the planned growth area as well as providing access to the existing Drury township and proposed rail station.

The key aspects of NoR D3 are:

- Widening of Waihoehoe Road from its current general width of 20m to enable a 24m wide two-lane cross-section including separated active transport facilities;
- Localised widening around the existing intersections to accommodate for the two proposed roundabouts;
- Batter slopes to enable widening of the corridor, and associated cut and fill activities;
- Vegetation removal along the existing road corridor; and
- Areas for construction related activities including site compounds, construction laydown, the regrade of driveways and construction traffic manoeuvring.

A lapse date of 15 years is proposed for NoR D3 (until 2036). The project is estimated to take 2 to 2.5 years to construct, and will be implemented by approximately 2028.





#### 2.2.3 Opāheke North-South FTN Arterial (NoR D4)

The Opāheke North-South FTN Arterial (NoR D4) is described in section 27, Part F (p.331) of the AEE, and summarised below.

NoR D4 seeks to designate land for a new 3.5km long, four-lane FTN arterial with separated active transport facilities between Hunua Road in the north and Waihoehoe Road in the south. The SGA advise that the functional intent of the Project from a transport perspective is to increase connectivity and provide for good people-movement and public transport function through the planned growth area.

The key aspects of NoR D4 are:

- A new transport corridor to provide for 30m wide four-lane cross section including bus lanes and separate active transport facilities;
- New signalised intersection with Hunua Road and Boundary Road;
- New culverts;
- Four proposed stormwater wetlands; and
- Two proposed bridges over Waipokapū Stream (approximately 120m) and Waihoehoe Stream and floodplain (approximately 265m).

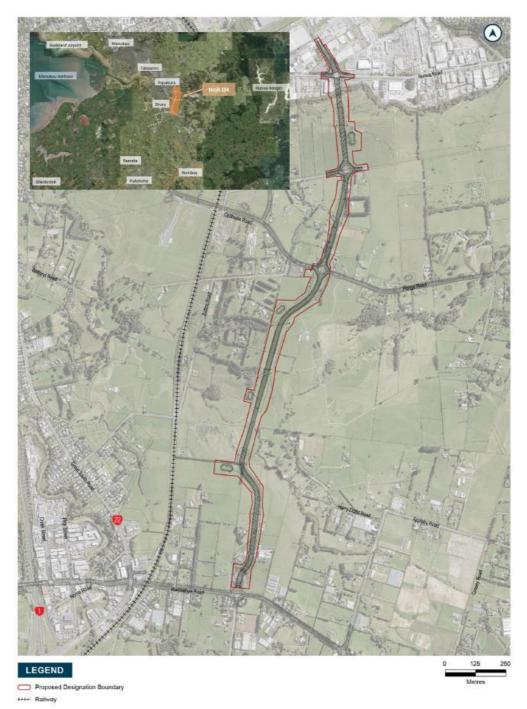


Figure 4: NoR D4 Project Map (p. 333 AEE)

A lapse date of 20 years is proposed for NoR D4 (until 2041). The project is estimated to take 3.5 to 4 years to construct, and will be implemented by approximately 2038. However, the implementation timeframe is yet to be confirmed, and SGA advise that the NoR will respond to the timing of urban development as well as funding availability.

#### 2.2.4 Ponga Road and Opāheke Road Upgrade (NoR D5)

The Ponga Road and Opāheke Road Upgrade (NoR D5) is described in section 34, Part G (p.410) of the AEE, and summarised below.

NoR D5 seeks to designate land to upgrade a 4.15km section of Ponga Road and Opāheke Road, from Great South Road in the north, to Jack Paterson Road and the future Mill Road corridor in the southeast, to a two-lane arterial with separated active transport facilities. The SGA advise that the functional intent of the Project is a multimodal corridor that provides access to the proposed Mill Road corridor, FUZ in Papakura and employment areas to the north.

SGA identify three sections that comprise NoR D5:

- Ponga Road Upgrade: from Opāheke Road to Jack Paterson Road;
- Opāheke Road Rural Upgrade: from the northern extent of the FUZ to Ponga Road; and
- Opāheke Road Urban Upgrade: north of the FUZ.

The key aspects of NoR D5 are:

- For the Ponga Road and Opāheke Road Rural upgrades, a typically 24m wide road with two lanes and separated active transport facilities;
- For the Opāheke Road Urban Upgrade, a typically 20m two land urban arterial with separated active transport facilities. The SGA note that the Opāheke Road Urban Upgrade can generally fit within the existing road reserve, therefore only the areas affecting land outside the existing road reserve are proposed to be designated; and
- Localised widening around the existing intersections to accommodate for vehicle queuing and tie-ins and active transport facilities/crossings.

Figure 5: NoR D5 Project Map (p. 411 AEE)





Opåheke Road Urban Upgrade Opåheke Road Rural Upgrade Ponga Road Upgrade Works shown for the Öpäheke Road Urban Upgrade outside of the proposed designation boundary are indicative and will be subject to a separate statutory approvals process (if required) in the future. Only those works within the designation boundary are assessed. A lapse date of 20 years is proposed for NoR D5 (until 2041). The Project is expected to be implemented by 2038. However, the implementation timeframe is yet to be confirmed, and SGA advise that the project will respond to the timing of urban development as well as funding availability. The estimated construction timeframes are:

- The Ponga Road Upgrade is estimated to take 2 to 2.5 years to construct
- The Opāheke Road Rural Upgrade is estimated to take 2 to 2.5 years to construct
- the Opāheke Road Urban Upgrade is estimated to take 1 to 1.5 years to construct

#### 2.3 Affected land

Land requirement plans provided as Attachment B to the Form 18 documents of the NoRs together with the schedule provided as Attachment C to the relevant Form 18 documents describes the land that will be directly affected and required for the project and associated works.

#### 2.4 Site, locality, catchment and environment description

This report relies on the site and environment descriptions provided by the requiring authority as set out in the following sections of the AEE supporting the NoR:

- NoR D2: section 14 (p.162)
- NoR D3: section 21 (p.279)
- NoR D4: section 28 (p.345)
- NoR D5: section 35 (p.428)

Section 4.1 of the AEE sets out the SGA's approach to defining the existing and likely future environment. In essence, the NoRs are to route protect necessary strategic transport corridors in urban environments and primarily in rural environments, that are planned to be urbanised within the next 30 years. As such, the SGA has undertaken their assessment of effects based on the likely future environment at the time of construction.

## 2.5 Other designations and notices of requirement

The land within or adjoining the NoR is subject to existing designations as summarised in section 3.5 of the AEE and reproduced below. As stated in section 2.1.4 of this report, SGA propose that written approval to undertake works within these will be obtained by AT at a later date during detailed design of the project under section 177(1)(a) of the RMA, and note that approval under section 177(1)(a) is not required to designate the land.

#### Table 5: Approvals required under section 177(1)(a) (taken from Table 3-3 in the AEE)

Project and Requiring Authority	Requiring Authority -S177(1)(a) Approval Required
Jesmond to Waihoehoe West FTN Arterial - AT	Waka Kotahi (SH1) – 6706 Kiwi Rail (North Island Main Trunk (NIMT)) - 6302

Waihoehoe Road East Upgrade - AT	First Gas (Pukekohe to East Tamaki Gas Pipeline) - 9104
Opāheke North South FTN Arterial - AT	First Gas (Pukekohe to East Tamaki Gas Pipeline) - 9104
Ponga and Opāheke Road Upgrade - AT	First Gas (Pukekohe to East Tamaki Gas Pipeline) - 9104

# 3 Notification, submissions and local board views

#### 3.1 Notification

The NoRs were publicly notified on 22 April 2021.

The closing date for submissions was 21 May 2021.

#### 3.2 Submissions

64 submissions were received across the four NoRs, as summarised in Table 6 below.

#### Table 6: Submissions received on NoRs D2 – D5

NoR	Submissions
NoR D2 Jesmond to Waihoehoe West FTN Upgrade	27
NoR D3 Waihoehoe Road East Upgrade	12
NoR D4 Opāheke North-South FTN Arterial	12
NoR D5 Ponga Road and Opāheke Road Upgrade	13

The following persons/organisations have submitted on all four NoRs:

- Oyster Capital
- Kiwi Property No.2 Limited
- Fletcher Residential Limited
- Firstgas Limited
- Karaka and Drury Limited
- Kāinga Ora Homes and Communities
- Heritage New Zealand Pouhere Taonga

Copies of submissions are provided in Appendix 4 to this report. Submissions are referenced by NoR and submission number (e.g. D2.1 refers to NoR D2 submission 1).

A summary of submissions are provided in Appendix 3 to this report. The issues raised in submissions include:

- Spatial extent and timely uplift/removal of the designation;
- Transport network form and function;
- Vehicle access effects;
- Pedestrian and cycling connectivity;
- Urban design interface effects;
- Construction and operational noise and vibration;
- Stormwater and flooding;
- Historic Heritage;
- Consultation and engagement; and
- Other matters and general objections.

The submissions do not raise any trade competition issues. One submission (D4.6 from Jessie Barriball) was made against NoR D4, but refers only to land adjacent to NoR D1. This is referenced separately in the hearing report for NoR D1.

The issues raised in submissions are addressed in section 4.4 of this report alongside an assessment of adverse effects.

#### 3.3 Local Board views

Views were sought from the Franklin and Papakura Local Boards following the close of submissions. The Franklin Local Board provided their views at a local board meeting on 22 June 2021. The Papakura Local Board provided their views at a local board meeting on 23 June 2021. These views are discussed in section 4.4 of this report in relation to an assessment of adverse effects. Both Local Boards have resolved to speak to their views at the hearing.

Local Board views are provided in Appendix 4 to this report.

## 4 Consideration of the notice of requirement

## 4.1 Designations under the Resource Management Act 1991

The RMA provides that the procedures adopted in processing a notice of requirement are generally those adopted for processing a resource consent application. This includes lodgement, requiring further information, notification, receiving and hearing of submissions. In respect of this NoR, all of those procedures have been followed.

The procedure differs from the resource consent process in respect of the council consideration of the NoR. Section 171(1) of the RMA states:

- (1) When considering a requirement and any submissions received, a territorial authority must, subject to Part 2, consider the effects on the environment of allowing the requirement, having particular regard to—
  - (a) any relevant provisions of—
    - (i) a national policy statement:
    - (ii) a New Zealand coastal policy statement:
    - (iii) a regional policy statement or proposed regional policy statement:
    - (iv) a plan or proposed plan; and
  - (b) whether adequate consideration has been given to alternative sites, routes, or methods of undertaking the work if—
    - (i) the requiring authority does not have an interest in the land sufficient for undertaking the work; or
    - (ii) it is likely that the work will have a significant adverse effect on the environment; and
  - (c) whether the work and designation are reasonably necessary for achieving the objectives of the requiring authority for which the designation is sought; and
  - (d) any other matter the territorial authority considers reasonably necessary in order to make a recommendation on the requirement.

Section 171(1)(a) is addressed in section 4.5 - 4.7 below. Section 171(1)(b) is addressed in section 4.8 below. Section 171(1)(c) is addressed in section 4.9 below. Section 171(1)(d) is addressed in section 4.10 below.

Section 171(1) is subject to Part 2 of the RMA. Part 2 contains the purpose and principles of the RMA. It has been confirmed by the Environment Court that, in relation to a designation matter:

...all considerations, whether favouring or negating the designation, are secondary to the requirement that the provisions of Part II of the RMA must be fulfilled by the proposal.<sup>2</sup>

After considering these matters, the council needs to make a recommendation to the requiring authority under section 171(2) of the RMA which states:

- (2) The territorial authority may recommend to the requiring authority that it
  - (a) confirm the requirement:
  - (b) modify the requirement:

<sup>&</sup>lt;sup>2</sup> See Estate of P.A. Moran and Others v Transit NZ (W55/99)

- (c) impose conditions:
- (d) withdraw the requirement.

Reasons must be given for the recommendation under section 171(3) of the RMA. Refer to section 6 below for our recommendation.

#### 4.2 Effects on the environment

The SGA's approach to the environment is set out in section 4.1 of the AEE. In essence, the corridors will not be constructed and operational until urbanisation of Drury-Opāheke is confirmed or under development. Therefore, the SGA considers that an assessment of effects against the existing environment will not provide an accurate reflection of the future environment in which effects of the NoRs will be experienced. Table 4-1 in the AEE sets out what are termed the existing and likely future environments and highlights the likelihood of change in the environment based on zoning and policy direction. We concur with the approach taken by the SGA, and our assessment of effects has regard to these existing and likely future environments.

The assessment of effects in this report considers the effects on the environment of allowing the requirement, having particular regard to the matters set out in 171(1)(a) to (d) of the RMA.

#### 4.3 Positive effects

The AEE lists the positive effects of the respective NoRs within the Project in sections 16.1, 23.1, 30.1 and 37.1. The positive effects that apply to all NoRs are identified as being:

- Providing transport infrastructure necessary to support and integrate with the planned urban growth in Drury-Opāheke;
- Providing a safe, reliable arterial corridor network that enables sustainable travel choice, addresses safety concerns and significantly improves access to employment and social amenities;
- Net increase in green infrastructure within the Project area associated with street trees, berm and stormwater plantings and planted stormwater wetlands;
- For upgrades to existing roads (NoR D2, D3 and D5), slower speed limits adjacent to existing dwellings and commercial activities and an improved streetscape will improve the experiential qualities of the corridor for users and private properties adjacent to the road corridor; and
- Positive health and wellbeing effects arising from new active mode and public transport choices as an alternative to the existing network.

The report planners agree with this assessment and acknowledge the positive effects of the NoRs as described above.

## 4.4 Adverse effects

Effects on the environment are addressed in sections 16, 23, 30 and 37 of the AEE. The following discussion addresses the adverse effects of NoR D2 – D5. The relevant specialists' reports are referred to and are provided in Appendix 1. Submissions have also been considered and are referred to where relevant.

Subsequent to notification of the NoRs, the SGA and council officers have met to discuss the matters raised by the council's technical specialists in information requests to SGA, and matters raised in submissions. As a result of these discussions, the SGA has provided draft revised conditions to the council. We have had regard to the SGA's draft revised conditions in our assessment of adverse effects and given them due consideration when recommending conditions for the NoRs, although we acknowledge that these conditions have not been formally adopted by the RA.

#### 4.4.1 Transport effects

#### **Application**

Transport effects are addressed in sections 16.2, 23.2, 30.2 and 37.2 of the AEE, and in the Assessment of Transport Effects ('**ATE**') prepared by Siân Spear and Werner Pretorius, AECOM, and Connell Pham and Subha Nair, AT, dated January 2021.

The AEE and ATE identify a number of positive operational transport effects arising from the NoRs related to traffic movement, safety, walking and cycling, public transport, freight movement and access. The ATE notes that the existing strategic transport corridors of SH1, SH22 and Great South Road are operating near or at capacity, with limited opportunities to accommodate the growth planned in the wider Drury, Opāheke, Pukekohe and Paerata areas.

The AEE and ATE state that the NoRs will improve transport facilities for all modes through the implementation of additional traffic lanes, intersection improvements, dedicated FTN facilities, and segregated walking and cycling facilities.

The assessments identify only limited adverse operational effects arising from the Project. These effects are limited primarily to impacts on access for some properties adjacent to NoR D2, which will be limited to left-in and left-out access.

The greatest extent of adverse effects is anticipated to relate to construction effects. A number of potential temporary adverse construction effects are identified by the SGA, including effects relating to construction traffic routes, partial or full road closure, construction traffic, speed limit, vulnerable road users, driveways and property access.

The SGA propose to remedy or mitigate potential adverse construction effects through conditions requiring the preparation of a Construction Traffic Management Plan ('**CTMP**') to be prepared once the detailed design of network is known. The SGA propose that the CTMP is submitted to the council for information ten working days prior to the start of works, which will outline methods to address matters including road safety for all users, scale/intensity of traffic movements and timing of movements, site access routes for heavy vehicles, maintaining vehicle access to properties and/or private roads, and communication of traffic management measures to affected road users.

#### Submissions and local board views

Submissions have been received in relation to the following matters:

- Use of multi-lane roundabouts at intersections, with submitters seeking signalised intersections (Project-wide);
- Realignment of Tui Street, including effects on the Drury Rugby Fields, and the potential for Tui Street to continue northwards to intersect with Sutton Street (NoR D2);
- Place based considerations, including providing connections to local roads within the Drury 1 precinct, right turn facilities from Waihoehoe Road West into the Plan Change 48 land (Project-wide);
- Function, scope and alignment of the network (NoR D4 and D5);
- Effects on vehicle access and on-site car parking during construction and operation of the Project (NoR D2 – D4); and
- Pedestrian and cycling connectivity/access across the NoRs (Project-wide).

Submissions D2.3, D3.2, D4.1 and D5.3 from Kiwi Property No.2 Limited, D2.7, D3.3, D4.2 and D5.4 Oyster Capital, D3.9 from Fulton Hogan Land Development and D2.12, D3.8, D4.7 and D5.8 from Fletcher Residential Limited oppose the proposed roundabouts shown in the detailed design drawings for the Project. In particular:

- Kiwi Property in general oppose the use of multi-lane roundabouts, and consider that signalised intersections are a better option in terms of road safety;
- Kiwi Property, Oyster Capital and Fletcher Residential Limited oppose the roundabout at the Waihoehoe Road, Fitzgerald Road and Opāheke N-S Arterial intersection, and instead seek that the designation extent is amended to reflect a signalised intersection in this location (NoR D2); and
- Fulton Hogan seek to the amend proposed design of the Waihoehoe Road, Appleby Road and Fielding Road roundabout and the Waihoehoe Road and Cossey Road roundabout to signalised intersections;(NoR D3).

**Submission D2.6 from Kiwi Property No.2 Limited** seeks to amend the extent of the NoR D2 designation boundary to align with the location of the Drury Central train station.

**Submission D4.2 from Oyster Capital** seeks to reduce the road cross section for the Opāheke North-South FTN Arterial from 30m wide to 27m wide, as shown in attachment 2 to their submission.

Submission D2.13 from Lyndsay Sutton and D2.18 from The Drury and Districts Rugby Football and Recreation Club relate to the realignment of Tui Street. Lyndsay Sutton seeks to have Tui Street meet up with Sutton Road and run parallel with the railway track. The Drury and Districts Rugby Football and Recreation Club seeks a decision that improves access and provision of parking Tui Street, and clearly defines how north and south bound access will be provided to Tui Street. **Submissions D3.4 from Gail Spencer and D3.7 from Kiwon and Kihae Pak** relate to the alignment of the proposed roundabout at the Waihoehoe Road East / Appleby Road / Fielding Road intersection. Both submissions seek to shift the roundabout and associated widening of Waihoehoe Road to the northern side to reduce impacts on their properties.

Submissions D2.17 from Elly S Pan, D2.23 from Josephine Kleinsman, D3.4 from Gail Spencer and D3.7 from Kiwon and Kihae Pak relate to other localised transport network design.

- Submission D2.17 seeks that the Project makes provision for local road connections to NoR D2 (Auranga Drive) as indicated by Precinct Plan 2 in the Drury 1 Precinct, and to confirm the location of the local road on the submitter's site connecting with the NoR D2 road.
- Submission D2.23 raises concerns on the right turn facilities from eastbound Waihoehoe Road West south to PC48 land benefits the PC48 site.
- Submissions D3.4 and D3.7 relate to the alignment of the proposed roundabout at the Waihoehoe Road East / Appleby Road / Fielding Road intersection. Both submissions seek to shift the roundabout and associated widening of Waihoehoe Road to the northern side to reduce impacts on their properties.

Submissions D2.4 from Ischtar Toomey, D4.3 from Drury South Limited, D4.5 from Brian Park and D5.11 from Gordon Mackay relate to the wider form, function and alignment of the NoRs.

- Submission D2.4 seeks to 'abandon this insane proposal', in part because it does not resolve the ongoing transport issues and will only create further congestion.
- Submission D4.3 from Drury South Limited seeks confirmation that NoR D4 is wellintegrated with wider transport network, sufficient to accommodate future traffic demand, and that implementation responds appropriately to the timing, scale and form of urban development in the area.
- Submission D4.5 seeks that the NoRs D4 and D5 be expanded in scope, so that NoR D4 is
  extended northwards into urban Papakura and southwards to intersect with SH1, and that
  NoR D5 is extended eastwards. The submitter considers that this revised alignment of D4
  will achieve the objectives of the Mill Road Corridor project, thus bringing this connection
  forward, and that it avoids congestion and traffic conflicts in Drury by extending this corridor
  to SH1. Submission D5.11 opposes any Project that directs large volumes of traffic to
  residential streets in Papakura. Mr Mackay notes the large volumes of heavy vehicles
  through Papakura accessing the motorway, and that new development in Drury should have
  their own access roads to the motorway rather than through Papakura.

Submissions D2.5 from Melanie and Kerry Hendricksen and Warwick Bremner, D2.8 from David Bratton Saggs, D3.1 from Godfrey and Ana White, D4.8 from Asahi Beverages (NZ) Ltd and D4.10 from Mr Ken and Mr Aaron Davidson relate to localised effects on vehicle access.

• Submission D2.5 R relates to land bordered by Creek Street, Bremner Road and Firth Street, Drury (primarily Lot 1 DP 495426). The submitter seeks to remove the dogleg in the proposed designation boundary where it extends through this land.

- Submission D2.8 relates to land at 7 Norrie Road and 239-245 Great South Road. The submitter seeks maintenance of transport access to their properties throughout the works, additional access by completing formation of Cameron Road, and compensation for development costs.
- Submission D3.1 relates to land at 432 Waihoehoe Road, Drury. The submitter seeks to have the existing concrete drive that services their dwelling preserved, or alternatively modified to provide a practical alternative access to the existing dwelling
- Submission D4.8 relates to land at 35 Hunua Road, Papakura. The submitter owns and operates a large industrial site in this location, and is concerned with effects of the Project on site access, on-site carparking, potential relocation and regrading of driveways and effects on boundary landscaping and fencing.
- Submission D4.10 relates to land at 168 Walker Road, Opāheke and 70 Hunua Road, Papakura. In relation to 168 Walker Road, the submitter notes that 'it is acknowledged that there may be no access to the site during brief periods of road construction, as cited on page 340 of the AEE'. The submitter requests that this be limited to the hours of 5:00 pm to 6:00 am on weekdays. In relation to 70 Hunua Road the submitter seeks:
  - A realignment of NoR D4 so that it is located further away from a consented commercial building on the site
  - Retaining walls rather than batter slopes at the site boundaries in order to retain onsite car parking spaces at the site
  - That a flush median is included adjacent to the site, noting that a raised median would weaken the opportunity to potentially vest the existing right of way on-site with Auckland Transport as part of a future subdivision proposal
  - That loss of access be limited to the hours of 5:00 pm to 6:00 am on Weekdays

Submissions D2.24, D3.11, D4.11 and D5.12 from Kāinga Ora Homes and Communities are concerned that the indicative designs do not include frequent crossing points for pedestrians and/or cyclists across each arterial road. In Kāinga Ora's view, there is potential for the proposed arterial roads to create severance effects. Kāinga Ora seek that either the indicative design drawings are updated to confirm access across the designated routes is provided for, or that a pedestrian and cycling access be provided through a condition of the designations.

The Papakura Local Board views raise the following concerns that relate to transport effects:

- If four lane arterials are proposed, plans should be put in place now for the designation to include slip roads for future developments similar to that on Te Irirangi Drive.
- In relation to the proposal to change the currently signalised Opāheke Road and Settlement Road intersection into a roundabout, the board believes the volumes of traffic on Settlement Road will not allow the Opāheke Road traffic to cross the intersection and vice versa once development occurs in Opāheke.

 The board has concerns about the proposed left only turn when travelling south into Tui Street and left only out of Tui Street as many users of the Domain come from different directions. The board questions how these people will easily and safely access Tui Street. This would force people to do a u-turn manoeuvre if wishing to head north coming out of Tui Street.

**The Franklin Local Board views** seek that 'The requirement area on State Highway 22 should include sufficient land area to facilitate future treatment of critical intersections including at Great South Road, the intersection of Burberry Road, Jesmond Road and Oira Road.'

#### Specialist assessment

Transport effects have been reviewed by Mr Mat Collins, Associate, Flow Transport Consultants Limited in a memo dated 30 August 2021, which is included in Appendix 1 to this report. Mr Collins' review is categorised into the following key matters, which are discussed in further detail in the following sections:

- Construction traffic effects and certification of the CTMP (Project-wide);
- Mill Road dependencies, including tie-in between NoR D3 and Drury Hills Road (Projectwide/NoR D3);
- Effects on existing vehicle accesses (Project-wide);
- Closure of the Waihoehoe Road/Flanagan Road intersection (NoR D2);
- Closure of the Bremner Road/Creek Street intersection (NoR D2);
- Safety effects at the Great South Road/Tui Street intersection (NoR D2);
- Tie-in between NoR D5 and Jack Paterson Road (NoR D5);
- Application of the Auckland Unitary Plan Arterial Road control (Project-wide); and
- Matters where no further modifications are proposed:
  - Opāheke Road localised improvements (NoR D5);
  - Effects on the change in road level relative to adjacent land (Project-wide);
  - Matters relevant to effects within the boundaries of the NoRs (Project-wide).
- Submissions

Construction traffic effects and certification of the CTMP (Project-wide)

Mr Collins in his review notes that the assessment of construction effects on the ATE is undertaken at a high level, as the level of actual effects on the network cannot be predicted at this stage. Mr Collins considers that the construction effects should be further investigated as part of a future CTMP, provided for in Condition 17 (as notified). However, the SGA's proposed Condition 17 only requires it to submit the CTMP to the council for information. In Mr Collins' view, there is insufficient detail in the NoRs to enable the council to understand the access, safety and efficiency effects to users of the transport network during the construction period, nor does Condition 17 proposed by the SGA provide the council with the opportunity to certify or approve a CTMP at a future stage.

In addition, Mr Collins is concerned that the Stakeholder and Communication Management Plan ('**SCMP**'), does not require consultation with affected parties.

Mr Collins recommends that:

- the Outline Plan and Management Plan conditions proposed for each NoR be amended to require the CTMP to be submitted to the council for certification with the Outline Plan of Works ('OPW'), or a Stage of Work of the Project; and
- the SCMP and/or CTMP conditions proposed for each NoR be amended to ensure consultation with affected landowners during construction works to manage localised traffic effects.

#### Mill Road dependencies and tie-in between NoR D3 and Drury Hills Road (Project-wide)

Mr Collins reports that "At the time SG lodged the application documents for the NoRs, the Mill Road corridor, between Drury South Interchange and Manukau was included in the New Zealand Upgrade Programme (NZUP) and was therefore considered to be funded and expected to be operational by 2028", and that "the Government announced on 4th June 2021 that the funding for the Mill Road project and elements of the Papakura to Bombay Project, being the widening of the Southern Motorway (SH1) between Drury Interchange and a new Drury South Interchange (Stage 2) which connects to Mill Road has been deferred."

Based on Mr Collins' advice, we have queried whether the deferral of funding had a material effect on the assumptions contained within the NoR applications, particularly in relation to construction traffic effects. SGA in its response considered that no material changes were required to the transport effects assessments of the NoRs, given that the Mill Road corridor remains a part of the Supporting Growth South Indicative Transport Network, like several other unfunded projects included in potential future-year scenarios used in the assessments such as Pukekohe Expressway. The SGA view is that the amount of growth within the Drury area should be integrated with the infrastructure capacity that is available, and that these NoR corridors would not change to replace the function of Mill Road. Mr Collins agrees with the SGA's view that the release of Future Urban Zone land in Drury needs to be integrated with transport infrastructure, and that the lack of implementation of Mill Road may result in a decrease in development in Drury rather than a change to the form and function of the Project. While Mr Collins considers that the Mill Road route is likely to have a significant effect on network efficiency during construction of the NoRs, in his view these effects can be mitigated through the CTMP and SCMP conditions (subject to the reporting planners' recommended amendments). Overall, Mr Collins considers the deferral of funding for the Mill Road will not have a significant impact on the operation of the Project as a whole.

However, Mr Collins is concerned with the transition between the NoR D3 corridor and Drury Hills Road. The Mill Road project is expected to be aligned along Drury Hills Road for its southernmost section. In the potential absence of Mill Road being implemented, Mr Collins considers that D3 should provide for an appropriate transition between the rural road environment of Drury Hills Road, and the urban road environment of Waihoehoe Road East. Mr Collins recommends that NoR D3 be modified to accommodate a roading design that allows all road users to safely transition between a rural and urbanised intersection at this intersection, in the event that Mill Road is not implemented.

#### Effects on existing vehicle access and consultation with directly affected parties (Project-wide)

Mr Collins notes that the NoRs may restrict existing vehicle accesses through design aspects such as medians preventing right turns into and out of properties, changes to relative road levels including 1 in 3 batter slopes, and temporary access restrictions or damage caused during the construction phase. The SGA has noted that the detailed design has not yet occurred, and therefore potential effects on existing vehicle accesses needs to be assessed at the time of implementation of the projects.

Mr Collins supports an outcome-based condition to address potential effects on existing vehicle accesses, requiring the requiring authority to:

- consult with affected landowners, where changes to the accessibility, location and/or design
  of vehicle access (including vehicle crossings and accessways), on-site parking and
  manoeuvring areas will result from the projects; and
- as far as practicable, identify how the affected areas will be relocated or reinstated to achieve compliance with relevant AUP standards (or any subsequent standards) or to similar standards to that existing.

#### Closure of the Waihoehoe Road/Flanagan Road intersection (NoR D2)

NoR D2 proposes to close the intersection between Waihoehoe Road/Flanagan Road, and identifies this intersection as being re-established through the designation and development of the Drury Central Railway station under the NZUP programme. Mr Collins in his further information review queried how vehicle access to properties on Flanagan Road will be provided for. In response, the SGA notes that the construction of this segment of NoR D2 and the Drury Central Railway station is expected to be coordinated. However, in the instance that the works under NoR D2 follow development of the railway station, the SGA has offered a condition requiring the project to provide alternative access to Flanagan Road (Condition 13 to NoR D2 as notified).

Since the NoRs were notified, the SGA has proposed a further amendment to this condition to clarify that the Project is not required to provide an alternative connection to Flanagan Road if it has already been provided. The notified condition is shown below, with the amendments recorded in underline:

# 13. Closure of Flanagan Road Intersection with Waihoehoe Road

If the Flanagan Road intersection with Waihoehoe Road requires closure, <u>and no</u> <u>alternative connection has been provided for Flanagan Road</u>, the project shall be designed to provide an alternative connection for Flanagan Road. Where this outcome cannot be achieved within the designation, the Outline Plan shall include confirmation that any necessary landowner and statutory approvals have been obtained for that work.

Mr Collins supports this condition and has no concerns with the proposed further amendment.

## Closure of Bremner Road/Creek Street intersection (NoR D2)

NoR D2 proposes to close the southern leg of the Bremner Road/Creek Street intersection. Mr Collins is concerned with the operational capacity of this intersection to accommodate an appropriate turning head within the proposed designation boundary or existing legal road boundary to provide for heavy vehicle movements. Creek Street is zoned Light Industry and accommodates existing industrial activities that generate a high proportion of heavy vehicle movements on Creek Street. To address this, Mr Collins proposes a condition requiring a permanent turning head for heavy vehicles to be provided at the end of Creek Street, prior to closure of the Creek Street/Bremner Road intersection.

As a result of discussions between the council and SGA following notification of the NoRs, the following performance-based condition has been agreed in principle:

# **Closure of Creek Street Intersection with Bremner Road**

The Outline Plan shall demonstrate how the closure of the Creek Street intersection with Bremner Road provides for adequate turning movements for heavy vehicles.

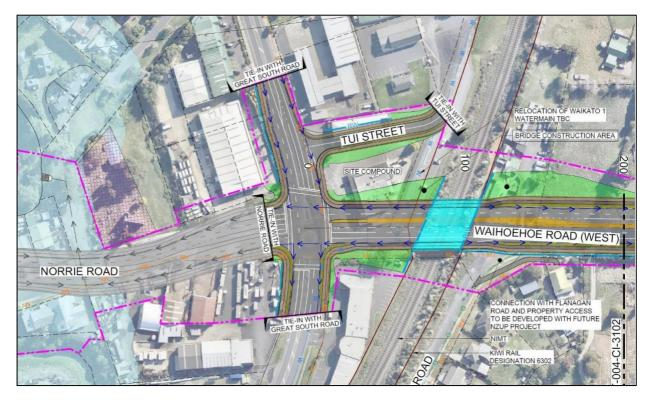
Mr Collins supports this performance based condition.

# Great South Road/Tui Street Intersection

NoR D2 proposes to form a bridge on Waihoehoe Road West over the NIMT. As a result of the increased road elevation on Waihoehoe Road associated with the lead-ins to this bridge, the existing access to Tui Street from Waihoehoe Road will not be possible to maintain. As a result, NoR D2 proposes to realign Tui Street to form a new intersection with Great South Road (refer to Figure 6 below). Due to its proximity to the Great South Road/Waihoehoe Road West intersection, SGA propose to limit this intersection to left-in and left-out movements only.

# Figure 6: Excerpt from indicative design drawings<sup>3</sup> showing proposed realignment of Tui Street

<sup>&</sup>lt;sup>3</sup> SGA-DRG-STH-04-CI-3101, NoR D2, Volume 3 – Indicative Design Drawings



Mr Collins supports this intersection being limited to left-in and left-out movements. However, Mr Collins has, in conjunction to Mr Hendra on parks planning matters, raised concerns at several points through the NoR process on the proposed Great South Road/Tui Street intersection. Tui Street currently provides vehicle access to the Drury & District Rugby Football & Recreation Club as well as the Drury Hall, Drury Community Library and War Memorial.

While Mr Collins agrees that enabling right turns in/out of Tui Street would create safety effects, Mr Collins is concerned that the proposed intersection arrangement (left-in/out) would result in potentially unsafe u-turn manoeuvres being undertaken by drivers using these facilities arriving from the south and/or departing to the north.

Mr Collins notes that the SGA has indicated that a left turn into Tui Street could be provided from Waihoehoe Road, which might mitigate effects from limiting movements from Great South Road to left-in/out only. This option is still under investigation by the SGA. Mr Collins supports this approach and recommends that NoR D2 be modified to accommodate a design that enables a left turn from Waihoehoe Road into Tui Street.

Mr Collins also recommends that a safety audit be prepared by the SGA and submitted to the council at the time of implementation. Mr Collins recommends the following condition be incorporated into NoR D2 requiring this to occur:

# Realignment of Tui Street

The Outline Plan shall demonstrate how the realignment of Tui Street provides for safe and legible access for the Drury and Districts Rugby Football and Recreation Club and community facilities and the use of the Drury Domain from Tui Street and Great South Road. This shall include the Outline Plan making provision for permanent left turn access from Waihoehoe Road to the realigned Tui Street unless alternative access can be provided and a road safety audit being submitted with the Outline Plan, The road safety audit shall assess the access and safety effects of turning restrictions at the Great South Road/Tui Street intersection, including likely rerouting and potential u-turning movements, and recommend mitigation measures where required, including measures to be implemented as part of the detailed design of the Project.

## Tie-in between NoR D5 and Jack Paterson Road (NoR D5)

Mr Collins in his further information review queried whether a safe transition between an urbanised arterial (NoR D5) and a rural local road (Ponga Road and Jack Paterson Road), could be accommodated within the proposed designation boundary and/or the existing local road. In response the SGA confirmed that the existing legal road boundary/ proposed designation boundary provide a sufficient footprint to enable a tie-in to be formed.

## Submissions

- In relation to submissions on intersection form, Mr Collins considers that multi-lane roundabouts shown in the indicative design drawings are appropriate and consistent with applicable standard and guidelines. Whilst Mr Collins acknowledges that signalised intersections may also be appropriate, he considers that this can be determined at the detailed design stage, and that the NoRs as proposed do not preclude signalised intersections being implemented.
- In relation to the spatial extent of the designation, Mr Collins considers that the designation footprint is a matter for the RA to determine as it relates to the constructability of the designation.
- In relation to the proposed realignment of Tui Street, Mr Collins supports in part submissions D.13 (Lyndsay Sutton) and D2.18 (Drury rugby football club). As discussed above, Mr Collins considers that this can be addressed by the proposed conditions.
- In relation to submissions on effects on existing vehicle access, Mr Collins supports the requests of submitters, and considers that the conditions should provide opportunity for input from affected parties during the detailed design stage. This, in Mr Collins' view, is particularly relevant where existing, planned or consented vehicle accesses might be affected by turning restrictions. This is discussed above in relation to effects on vehicle accesses.
- In relation to other place-based considerations:
  - Realignment of NoR D2 to align with the Drury Central train station location (Kiwi (D2.6)): Mr Collins notes that the train station and closure of Fitzgerald Road will be the subject of a future NoR, and the integration of transport networks will be achieved through this NoR and through Plan Change 48;

- Access to Drury 1 Precinct local roads (Elly Pan (D2.17)): Mr Collins considers that NoR D2 does not preclude connections to local roads, and that it would be premature to include local roads in the NoR.
- Location of land take for Waihoehoe Road East / Appleby Road / Fielding Road intersection (D3.4, D3.8): Mr Collins considers realignment of the intersection would create a less efficient long term layout
- In relation to pedestrian and cycling access/connectivity, Mr Collins agrees that the indicative design lacks pedestrian/cyclist crossing points, but notes that specifying these requires an understanding of surrounding land uses, which are yet to be determined. Mr Collins considers that the proposed ULDMP condition included for each NoR is sufficient to ensure that pedestrian and cycle facilities will be considered and provided at the OPW stage.
- In relation to submissions on the form, function and alignment of the NoRs, Mr Collins notes that
  - On submission D2.3, D2.4, and D4.5 the Drury-Opāheke Structure Plan ITA provides the background evidence for the need for the arterial roads included in NoR D2.
  - On submission D4.3, Mr Collins has advised that the Project is not significantly affected by the deferral of funding for Mill Road, except for the transition between the NoR D3 corridor and Drury Hills Road.

# Planning assessment

The following matters are agreed between SGA and the council:

- Extent to which the Project relies on Mill Road being funded, except where it relates to a tiein between Waihoehoe Road East and Drury Hills Road (NoR D3);
- Closure of the Waihoehoe Road/Flanagan Road intersection condition (NoR D2)
- Closure of Bremner Road/Creek Street intersection condition (NoR D2)

We understand the key points of difference between SGA, submitters and/or the council to be:

- Construction traffic effects and certification of the CTMP;
- Effects on existing vehicle access and consultation with directly affected parties;
- Drafting of the Great South Road / Tui Street intersection condition;
- Spatial extent of the designation;
- Intersection form; and
- Transition between the NoR D3 corridor and Drury Hills Road.

#### Construction traffic effects and approval of the CTMP

Based on Mr Collins' advice, we consider that the conditions should require the CTMP to be approved by the council, rather than simply provided for information. We note that the designations are intended to have very long lapse periods so they will be authorising works where the environment (and affected communities) is likely to change significantly from what exists (or could be reasonably predicted) now. Accordingly, the management plans will need to ensure that effects are avoided, remedied or mitigated appropriately in the context of the receiving environment that exists at that time. It is important, in our view that there is thorough oversight and a check (by the council) to ensure that the plans do manage effects appropriately.

To this effect, we recommend that Condition 6 (Outline Plan(s)) to NoR D2 – D5 be amended to reference the CTMP as a management plan to be submitted alongside an OPW for the relevant stage of work.

## Effects on existing vehicle access and consultation with directly affected parties;

In terms of effects on existing vehicle accesses, based on Mr Collins advice, we support requirements in the conditions across the Project for the RA to consult with directly affected landowners and demonstrate how affected vehicle access, on-site parking and manoeuvring areas will be relocated or reinstated.

Following conferencing between SGA and the council, SGA has proposed the following condition to NoR D2 – D5 to address these potential effects:

## Existing Property Access

Where existing property vehicle access which exists at the time the Outline Plan is submitted is altered by the project, the requiring authority shall consult with the directly affected landowner regarding the required changes, and the Outline Plan shall demonstrate how safe alternate access will be provided, unless otherwise agreed with the affected landowner.

The SGA considers that this condition is not required to apply to NoR D1 as submitters for the SH22 did not raise this concern, and because SH22 is already a limited access road. We support the condition proposed by the SGA, but consider that it should be applied to NoR D1 to mitigate effects on the remaining vehicle accesses to SH22. In addition, we consider that the condition should also require consultation and mitigation where existing on-site parking and manoeuvring areas are affected, and that any reinstatement of access, parking or manoeuvring areas should be in accordance with the relevant AUP standards. To this effect we recommend the following condition be introduced :

#### Existing property access, on-site parking and manoeuvring areas

Where the accessibility, location and/or design of property vehicle access (including vehicle crossings and accessways), on-site parking and manoeuvring areas which exist at the time the Outline Plan is submitted are altered by the project, the requiring authority shall consult with the directly affected landowner regarding the required changes at least 6 months prior to the Start of Construction, and the Outline Plan shall demonstrate how the affected areas will be relocated or reinstated to achieve compliance with relevant AUP standards (or any subsequent standards) or to a similar location and standard to that existing, unless otherwise agreed with the affected landowner.

# Tui Street access condition

Maintaining safe access to/from Tui Street has been raised in submissions and in views from the Papakura Local Board. Based on Mr Collins' advice, we support amendments to the conditions requiring a road safety audit to be prepared as part of the detailed design for NoR D2, in order to demonstrate that safe and legible access will be provided to Tui Street.

Following conferencing between the SGA and the council, the SGA has proposed the following condition

# Realignment of Tui Street

<u>The Outline Plan shall demonstrate how the realignment of Tui Street provides for safe</u> and legible access for the Drury and Districts Rugby Football and Recreation Club and community facilities using Tui Street and the use of the Drury Domain. This shall include consideration of a left in turn at Waihoehoe Road and confirmation of completion of a safety audit.

We support the performance-based nature of the condition put forth by the SGA. However, in our view the safety audit, once prepared, needs to be independently peer reviewed and thus we support requiring this safety audit to be approved by the council. We also consider that the condition should provide greater direction as to the objective and content of the road safety audit. To this effect, support the condition recommended by Mr Collins.

## Spatial extent of the designation.

In relation to the spatial extent of the designation, we have discussed this in section 4.4.3 and 4.4.11 of this report.

#### Intersection form

Intersection form has been raised in submissions and through local board views, from both the Papakura and Franklin Local Boards. Based on Mr Collins' advice we are satisfied that the NoRs provide sufficient scope for appropriate intersection designs to be determined as part of future detailed design of the Project. We do however consider that the ULDMP conditions should have more explicit reference to intersection design in outlining how the Project twill integrate into its surrounding context. This is discussed further in section 4.4.3 of this report.

#### Transition between the NoR D3 corridor and Drury Hills Road

Based on Mr Collins' advice, we consider that NoR D3 should provide an appropriate tie-in with between Waihoehoe Road East and Drury Hills Road, in the event that Mill Road is not implemented.

#### Other matters raised in submissions

In relation to other place-based submissions, we rely on the advice of Mr Collins, and consider that no changes are required to NoRs.

In relation to pedestrian and cycling connectivity, based on the advice of Mr Collins and Ms Skidmore we are satisfied that severance effects on access/connectivity for active modes can be managed through the proposed ULDMP conditions.

#### **Conclusion**

Based on the advice provided by Mr Collins, the reporting planners consider that the adverse traffic effects can be avoided, remedied or mitigated, subject to an amended set of conditions being imposed for NoR D2 – D5. The amendments associated with this recommendation are set out in Appendix to this report.

# 4.4.2 Noise and vibration effects

## **Application**

## Construction noise and vibration

Construction noise and vibration effects are addressed in sections 16.9, 23.9, 30.9 and 37.9 of the AEE and in the Assessment of Construction Noise and Vibration Effects (**'CNVE**'), prepared by Sharon Yung, Tonkin & Taylor, and dated January 2021.

The CNVE reports that construction noise effects have been assessed using the methods recommended in NZS 6803 in accordance with the AUP(OP), using modelling inputs based on a reasonable worst case scenario. The predicted effects are based on indicative information for the Project, and therefore the CNVE considers that the effects will need to be reassessed at the time of construction.

Table 7 below provides a summary of the noise levels and affected receivers for both noise and vibration for each NoR.

NoR	Highest unmitigated noise level	Mitigation measures (indicative)	Properties wi criteria (NZ exceeded	here noise 2S 6803)	Properties where vibration	Mitigation measures
			Unmitigated	Mitigated	criteria (DIN) exceeded	
D2	80 -85 dB LAeq	1.8m high	55	35	23	To be
D3	75 -80 dB LAeq	barriers	16	7	5	determined
D4	70 - 75 dB LAeq		11	8		through future
D5	75 - 80 dB LAeq	]	72	57	45	CNVMP

#### Table 7: Summary of noise and vibration levels and affected receivers from CNVE

The CNVE and AEE propose to manage noise and vibration effects through a suite of conditions<sup>4</sup> to the NoRs:

<sup>&</sup>lt;sup>4</sup> By way of reference, NoR D2 conditions 19 – 22, as notified

- Specifying noise and vibration standards for the Project;
- Requiring a Construction Noise and Vibration Management Plan ('**CNVMP**') to provide a framework for developing and implementing the Best Practicable Option ('**BPO**') for preventing and minimising construction noise and vibration effects, in order to achieve the proposed standard noise and vibration standards;and
- Requiring a Schedule to the CNVMP to be prepared where construction noise or vibration is anticipated to exceed the proposed standards, in order to set out the BPO for managing noise and/or vibration effects beyond the measures set out in the CNVMP.

# Operational noise and vibration

Operational traffic noise and vibration effects are addressed in sections 16.9, 23.9, 30.9 and 37.9 of the AEE and in the Assessment of Traffic Noise and Vibration Effects (**'TNVE'**), prepared by Sharon Yung, Tonkin & Taylor, and dated January 2021.

The TNVE advises that a two-fold assessment of effects was undertaken. Predictions of road traffic noise were carried out using the method recommended in NZS 6806 in accordance with rule E25.6.33 of AUP(OP). In addition, the predicted noise level changes comparing the future traffic noise levels with and without the Project:

- Do Nothing scenario represents the current road network with future traffic volumes, assuming a full build out of the area
- The Do Minimum scenario represents the proposed future road network, incorporating NoRs D1 to D5 and other transport projects in the area

The TNVE also advises that NoR D5 is considered an 'Altered Road' under NZS 6806, whilst NoRs D2 and D4 contain both 'New' and 'Altered' road sections. Whilst NoR D3 does not fall under the provisions of NZS 6806 as the predicted nose levels are not anticipated to meet the NZS 6806 criteria, the operational traffic noise from this project has been assessed regardless. The TNVE then assesses potentially sensitive receivers within a 200m radius of the rural Project areas and 100m for the urban areas against the criteria set out in NZS 6806. These are further categorised into Category A, B and C with Category A being the preferred category and Category C the least preferred. Mitigation and BPO is then proposed to be based on the category of the receiving activity.

The SGA proposes that operational traffic noise be reassessed at the detailed design stage to determine the most appropriate BPO based on the receiving environment at that time.

The results of this assessment are summarised in Table 8 below:

NoR	Receivers experiencing noise decrease (9dB)	Receivers outside NZS 6806 Category A after mitigation	Mitigation measures
D2	22	2	Low-noise road surfaces (asphalted
			concrete)
D3	1	3	No mitigation required as the difference
			in scenarios is less than 1dB

D4	-	Altered Road sections: 6	Low-noise road surfaces (asphalted
		(Category B: 4, Category C:	concrete) for the Opāheke Road Urban
		2)	Upgrade section
		New Road: 2 (Category B)	
D5	-	10	Low-noise road surfaces (asphalted
			concrete) for the Opāheke Road Urban
			Upgrade section

A suite of conditions is proposed across all NoRs<sup>5</sup> as a framework for applying noise criteria, and demonstrating how operational noise effects will be mitigated where they exceed the relevant criteria thresholds. The key aspects of these conditions are:

- Application of Noise Criteria Categories outlined in NZS 6806 for operational road noise, as it applies to existing identified PPF's attached as Schedule 4 to the conditions;
- Development of mitigation options through the detailed design, to be undertaken by a Suitable Qualified and Experienced Person.
- Implementation of mitigation measures prior to completion or construction of the project, except for low-noise road surfaces which must be implemented within 12 months of completion of construction.
- For Category C receivers, provision for internal inspections of buildings to determine the building's noise reduction capability, including outlining a process where access to buildings is not possible, and outlining a process for consultation / negotiations between the RA and the landowner on necessary modifications to the building.
- Provision for a post-construction review.

# **Submissions**

Submissions have been received in relation to the following matters:

- Restricting construction works from occurring on Sundays or public holidays (NoR D2 D4); and
- Noise and vibration mitigation measures in relation to 223 Opāheke Road, Opāheke (NoR D5)
- Applying the World Health Organisations community noise standards (Project-wide);
- Applying the operational noise conditions to manage traffic noise effects on any buildings in place prior to construction of the NoRs (NoR D3, D4);
- Support for the operational noise conditions (NoR D2); and

<sup>&</sup>lt;sup>5</sup> By way of reference NoR D2 Conditions 28 – 42

• Replacement of road boundary hedge to manage operational traffic noise at 432 Waihoehoe Road, Drury (NoR D3).

Submissions from Oyster Capital, Fulton Hogan Land Development Limited and Fletcher Residential Limited for all NoRs<sup>6</sup> seek to amend the Construction Noise Standards conditions for NoRs D2 – D5<sup>7</sup> so that construction works cannot occur on Sundays or public holidays.

**Submission D5.7 from A F McMaster & K P McMaster** relates to land at 223 Opāheke Road, Opāheke, and seeks that: "the council either declines the proposal in its current form, or imposes conditions which will specifically require noise and vibration protection measures for our property at 223 Opāheke Road, dust and pollution control and requires the design to ensure suitable and safe clearance distances between the proposed road boundary and our existing dwelling".

Submissions D2.24, D3.11, D4.11 and D5.12 from Kāinga Ora Homes and Communities considers that 'the applicant should be complying with the World Health Organisation's community noise standards report in relation to Operational Noise Limits. It is unclear as to whether the NZS noise standards incorporated into the proposed designation conditions comply with these limits'.

Submissions D2.7, D3.3, D4.2 and D5.4 from Oyster Capital and D3.9 from Fulton Hogan Land Development Limited seek to amend the proposed operational traffic noise conditions to manage traffic noise effects on both existing and new buildings that are in place prior to construction of the NoRs.

**Submission D2.25 from the Ministry of Education ('MoE')** supports proposed operational traffic noise conditions 29 to 42 in relation to land designated by the MoE for a primary school at 41 Burberry Road, Drury<sup>8</sup> and a secondary school at 401, 281 and (in part) 341 Jesmond Road, Drury. The MoE notes that these conditions 'will be particularly relevant where the school(s) are operational before the new road is constructed'.

**Submission D3.1 from Godfrey and Ana White** relates to land at 432 Waihoehoe Road, Drury, and seeks 'the replacement of the existing road boundary hedge or alternative provisions to preserve our existing privacy and noise reduction from Waihoehoe Road users'.

# Specialist assessment

Noise and vibration effects have been assessed by Mr Rhys Hegley, Consultant Acoustic Specialist, Hegley Acoustic Consultants in a memo dated July 2021, which is contained in Appendix 1 to this report.

<sup>&</sup>lt;sup>6</sup> D2.7, D3.3, D4.2, D5.2 (Oyster Capital), D3.9 (Fulton Hogan), D4.7, D5.8 (Fletcher Residential)

<sup>&</sup>lt;sup>7</sup> By way of reference NoR D2 condition 19, as notified

<sup>&</sup>lt;sup>8</sup> Designation 5062

# Construction noise

In relation to construction noise, Mr Hegley raises two primary concerns in his review, being the extent of night time construction works, and the lack of detail in the CNVE on the effects of the Project given the nature of the NoRs being for long-term route-protection.

Firstly, Mr Hegley notes that the assessment undertaken in the CNVE relates to daytime activities only. Section 5.6.6 of the CNVE advises that night works are likely for each zone of the project, but does not report on noise levels arising from night works or assess the effects of these noise levels. In response to further information requests on this topic, the SGA has advised that night works are expected to be rare and limited, and can be managed by an appropriate Schedule to the CNVMP setting out the BPO for the management of noise and vibration exceeding the proposed standards...

Mr Hegley remains concerned that the CNVE provides 'no indication of what night works may be necessary, who might be affected and to what degree (level and duration)'. To this extent, Mr Hegley considers that at a minimum a further condition be applied limiting night works to those which cannot be undertaken during the daytime:

# <u>Night work that will result in noise levels in excess of those described in Table 18.1 shall</u> <u>be limited to activities where it can be demonstrated that, for traffic safety reasons, cannot</u> <u>be undertaken during the daytime</u>

Secondly, Mr Hegley considers that there is 'very little detail on how the Project will actually be constructed, and therefore, correspondingly little information on the resultant adverse effects'. Mr Hegley observes that this is common to most assessments of construction effects given that the consenting phase typically precedes the detailed design phase. This is particularly true for this Project given it is for route protection only.

Mr Hegley considers that the approach undertaken by the SGA, which is to provide a general understanding of the effects rather than a detailed assessment, can only be appropriate where well-defined conditions are applied. Mr Hegley considers that the regime outlined in the CNVMP conditions does not provide sufficient certainty. In particular, Mr Hegley is concerned where noise and vibration exceed the proposed standards, the CNVMP Schedule conditions do not require an assessment of effects, nor is the Schedule required to be approved by the council.

Mr Hegley considers that, when read together, the conditions do not provide a test for whether compliance can be considered practicable, who decides whether compliance is practicable and, where higher effects are envisaged through the Schedule, whether those effects are considered reasonable. In particular, Mr Hegley highlights section 5.6.3 of the CNVE which advises that a robust review of the CNVMP by the council through the OPW process will occur, yet this is not reflected by the proposed conditions set, which:

- Does not require the CNVMP or CNVMP Schedule to be certified by the council; and
- Exempts the CNVMP and CNVMP Schedule from being submitted to the council as part of the OPW.

# Construction vibration

In relation to construction vibration Mr Hegley advises that the CNVE identifies a total of 83 sites where the damage protection threshold of DIN 4150 is anticipated to be exceeded. Mr Hegley shares the same concerns raised on construction noise, which is that the assessments do not provide a reasonable level of certainty, either through a detailed assessment of likely effects on neighbours, or through appropriate conditions. Mr Hegley raises three further concerns with the proposed conditions:

- Condition 19 (as notified) contains two sets of vibration standards (Category A and B), but does not specify how they should be applied. As a result, the condition authorises vibration of up to the more permissive standard, being 5mm/s, to occupied residential dwellings;
- Condition 19 (as notified) allows exceedance of the stated vibration levels if compliance is considered impracticable or if exempted by the CNVMP, however an assessment of whether compliance is practicable is not subject to any oversight by the council; and
- Condition 20(c)(xii) (as notified) requires pre and post condition surveys of buildings that could be affected by vibration but does not specify on whom the obligations to remediate any damage fall.

# Operational noise and vibration

Mr Hegley's fundamental query with the operational noise assessment is whether the NZS 6806 criteria is appropriate to apply in a greenfield context planned to change from rural to urban. This is because an assessment under NZS 6806 is confined to dwellings that are either already built or which have building consent but are not yet built. The SGA's assessment does not extend to operational traffic noise on future receivers. In addition, the proposed conditions do not require reassessment of future receivers existing when NoRs are implemented. The SGA in their further information responses have considered this approach to be appropriate as those moving next to the future roads will be aware of the road and will design the dwellings for the expected level of noise.

In consideration, of the SGA response, Mr Hegley proposes that road noise be controlled through a combination of mitigation measures, being controlling the road noise at source through low road noise surfaces and acoustic barriers, façade mitigation to address residual noise effects, and ventilation.

Firstly, Mr Hegley recommends controlling road noise at source primarily through low road noise surfaces and acoustic barriers. Low-noise road surfaces are already proposed by the SGA as a potential to achieve structural mitigation in accordance with NZS 6806 for the altered road for NoR D2, the new road for NoR D4 and a section of the altered road for NoR D5. The SGA have advised<sup>9</sup> that whilst acoustic barriers can be considered to be a potential BPO for these road sections under NZS 6806, their performance can be adversely affected by topography, and that they may not be provide for appropriate urban design outcomes or vehicle access requirements for future residential development.

<sup>&</sup>lt;sup>9</sup> In a further information response dated 7 April 2021

Mr Hegley supports the approach of requiring structural mitigation under NZS 6806 through lownoise road surfaces. In relation to acoustic barriers, whilst Mr Hegley agrees with the SGA in relation to their performance being limited by topography, he does not consider this a reason to rule out the use barriers where practicable. In addition, Mr Hegley considers that these mitigation measures should extend to sections of the NoR corridors where NZS 6806 does not require structural mitigation (Sections of NoR D2, NoR D3, and sections of NoR D5), where such measures are identified as being practicable at the detailed design stage as the BPO. This in Mr Hegley's view, is important when considering effects on sensitive activities yet to be established. Mr Hegley considers this approach is appropriate in the context of s16 of the RMA, which establishes a duty for every occupier of land to adopt the bast practicable option to ensure that the emission of noise does not exceed a reasonable level.

Secondly, Mr Hegley recommends façade mitigation to control residual noise effects that cannot be remedied by at-source measures, in order to achieve the NZS 6806 criteria adopted by SGA. There appears to be agreement between Mr Hegley and the SGA that the requiring authority is responsible for implementing façade treatment for existing dwellings. However, Mr Hegley is concerned with residual effects on future dwellings constructed after the designation is confirmed, but prior to the works occurring. Specifically, Mr Hegley considers that TNVE does not provide sufficient information or detail to provide confidence that any dwellings built between designation and construction would achieve the agreed internal levels. This is because the noise contours reported in Appendix 4 of the TNVE are based on broad 5dB bandwidths. As such, Mr Hegley supports the responsibility of providing façade treatment falling on the requiring authority.

Finally, Mr Hegley recommends ventilation requirements in accordance with the building code. The TNVE identifies that some dwellings will require building modification mitigation to control the effects of traffic noise internally. Mr Hegley considers that this will require closed windows, which under Clause 8.3.3 of NZS 6806 requires alternative ventilation in accordance with Clause G4 of the Building Code.

#### Submission assessment

- In relation to submissions seeking to prohibit works on Sundays and Public Holidays (Oyster, Fletcher, Fulton Hogan), Mr Hegley does not support the relief sought. Mr Hegley considers that the levels permitted by the proposed conditions are 'relatively low and would essentially stop intensive construction works', and would only enable quiet work such as administrative activities;
- In relation to the Kāinga Ora submission on applying WHO standards, Mr Hegley considers that the WHO community noise standards are generally lower than NZS6806, and would make road building particularly difficult. Mr Hegley favours the NZS6806 standards which SGA propose to apply, noting that these provide a reasonable balance between the necessity of the work and its resulting effects;
- In relation to submissions seeking to extend the operational noise conditions to future receivers established prior to Project works being undertaken (Oyster, Fulton Hogan), Mr Hegley shares the submitters' concerns, and considers that dwellings constructed between confirmation of the designation and implementation of the NoRs should also be addressed by the requiring authority. This has been addressed in his discussion above.

• In relation to D3.1, Mr Hegley advises that the reinstatement of a hedge on the submitter's property is unlikely to have a noticeable effect on road traffic noise.

#### Recommended conditions

Mr Hegley proposes a number of changes to the notified conditions set for NoRs D2 – D5 on construction and operational noise and vibration. These are outlined in his specialist report, and summarised below.

In relation to construction noise and vibration, Mr Hegley recommends the following amendments the construction noise and vibration conditions proposed by the SGA in all NoR  $D2 - D5^{10}$ 

- Construction Noise and Vibration Standards Conditions: Removal of reference to the CNVMP providing for non-compliance with standards as the CNVMP is not authorised to provide for such approvals
- Construction Noise and Vibration Standards Conditions: Inclusion of footnotes to the describing Category A and B criteria so that affected landowners/occupiers are aware of the criteria and basis for their inclusion in the criteria
- CNVMP Conditions: Including a reference to 'management and mitigation options' to achieve consistency with section 5.6.43 of the CNVE and section 5 of the Waka Kotahi State Highway construction noise and vibration guide
- CNVMP Conditions: Reference the specific management controls applicable where Category A and B criteria are exceeded
- CNVMP Conditions: Require building condition surveys to include how remedial works will be undertaken, should they be required as a result of the surveys being undertaken
- CNVMP Schedule Conditions: Clarify when the Schedules will be prepared and by whom, and amend the objective to confirm the BPO measures will be implemented for the duration of the construction activity to which they relate
- CNVMP Schedule Conditions: Require consultation with owners and occupiers of sites subject to the Schedule and how consultation has or has not been taken into account, rather than proposed communication with neighbours as proposed by SGA. Where changes are made by the Requiring Authority to the certified Schedule, require consultation with owners/occupiers of sites subject to the Schedule.
- CNVMP Schedule Conditions: Require pre-construction building construction surveys to be undertaken at all buildings where the Category B criteria in the proposed Construction Vibration Standards Conditions are exceeded, and the minimum requirements it will address
- CNVMP Schedule Conditions: Confirm ongoing monitoring of vibration throughout the construction activity covered by the schedule

<sup>&</sup>lt;sup>10</sup> By way of reference, NoR D2 conditions 19 – 22, as notified

• CNVMP Schedule Conditions: That the Schedules be subject to certification and this be reflected in the condition

In relation to operational traffic noise and vibration, Mr Hegley recommends the following amendments to the Traffic Noise conditions proposed by SGA in all NoR D2 – D5<sup>11</sup>.

- Amend the definitions within the Traffic Noise condition to delete reference to 'mitigation', as this is not defined within NZS 6806, define the term 'noise assessment' to refer to the TNVE, and define the 'design year' as 2048<sup>12</sup>
- Clarify that the BPO for mitigating effects on identified sensitive receivers:
  - will be assessed against a traffic forecast for a high growth scenario in the design year, as confirmed in the TNVE;
  - will be determined from the Selected Mitigation Options in the TNVE. Including noise barriers and low noise road surfaces on the carriageways of the Project, except where not practicable for engineering or safety reasons<sup>13</sup>;
- Amend the noise mitigation plan conditions<sup>14</sup> to:
  - $\circ$  clarify when the plans will be prepared and by whom;
  - specify a purpose for the plans which includes confirming that the Detailed Mitigation Options meet the requirements outlined in the proposed operational traffic noise conditions; and
  - confirm that consultation has been undertaken with affected property owners for site specific design requirements and the implementation programme
- Amend the conditions that refer to the implementation of Detailed Mitigation Options prior to completion of construction of the Projects<sup>15</sup>, so that the 12-month exemption provided for the implementation of low-noise road surfaces be subject to the Identified Noise Criteria Category at any relevant PPF remaining the same prior to implementation

<sup>&</sup>lt;sup>11</sup> By way of reference, NoR D2 conditions 28 – 42, as notified

<sup>&</sup>lt;sup>12</sup> By way of reference, NoR D2 condition 28 as notified

<sup>&</sup>lt;sup>13</sup> By way of reference, NoR D2 condition 29 as notified

<sup>&</sup>lt;sup>14</sup> By way of reference, NoR D2 condition 33 as notified

<sup>&</sup>lt;sup>15</sup> By way of reference, NoR D2 condition 34 as notified

- Amend the conditions that relate to identification of sensitive receivers that require acoustic façade mitigation to achieve 40 dB L<sub>Aeq(24h)</sub> inside habitable spaces<sup>16</sup>, to require mechanical ventilation where this noise limit can only be achieved where windows of habitable spaces remain shut. This is consistent with the mitigation measures detailed in section 5 of the Waka Kotahi State highway construction noise and vibration guide and section 5.3.3 of the Noise Assessment.
- Amend the condition requiring a post-construction review report within 12 months after completion of the works<sup>17</sup>, to require the report to be prepared by a Suitably Qualified and Experienced Person; to be the council for certification; and to be undertaken in accordance with NZS 6806. In addition, require the post-construction review report to address the scenario where the sound levels exceed the relevant criteria for any relevant receiver, including mitigation to reduce levels to meet this criteria in consultation with the owners and occupiers of sites subject to the exceedance, and providing details of mitigation to the council for certification.
- Introduce a new condition to manage operational road traffic vibration, so that vibration meets the Class C vibration criteria in NZS8176E.

## Planning assessment

We have focussed our assessment on primary matters of difference between the SGA, submitters and the council, which are:

- Certification of the CNVMP and CNVMP Schedule;
- Assessment of effects on future receivers and consideration of structural mitigation under NZS6806;
- Night-time construction works;
- Remainder of construction noise and vibration conditions;
- Remainder of operational noise and vibration conditions; and
- Other submissions not otherwise assessed.

Since the NoRs were notified, discussions between SGA and the council officers has been undertaken to narrow the points of difference. This is recorded below in relation to the relevant matter.

<sup>&</sup>lt;sup>16</sup> By way of reference, NoR D2 condition 35 as notified

<sup>&</sup>lt;sup>17</sup> By way of reference, NoR D2 condition 41 as notified

In relation to the assessment and certification of the CNVMP Schedule, based on Mr Hegley's advice we support the preparation of the CNVMP Schedule being subject to a robust assessment process. We note that the notified conditions for NoR D2 – D5 require the CNVMP Schedule to be submitted to the council at least 5 working days in advance of the relevant construction works. This approach in our view provides an appropriate framework by which construction noise and vibration exceeding the relevant standards can be re-assessed by the council once the detailed design of the Project is confirmed.

## Assessment of effects on future receivers and consideration of structural mitigation under NZS6806

Based on Mr Hegley's advice, we agree with submitters that the assessment of operational traffic noise at the detailed design stage of the Project should address effects on sensitive receivers established between confirmation of the designations and implementation of the Project works.

We consider that the application of structural mitigation in NZS6806, including low road noise surfaces and acoustic barriers, should be applied to all sections of road corridors in the Project. In doing so we rely on the duty avoid unreasonable levels of noise established in s16 of the RMA. Section 16 establishes that the BPO shall be adopted. The BPO is defined under section 2 of the RMA, and requires regard to be had to:

- (a) The nature of the discharge or emission and the sensitivity of the receiving environment to adverse effects; and
- (b) The financial implications, and the effects on the environment, of that option when compared with other options; and
- (c) The current state of technical knowledge and the likelihood that the option can be successfully applied:

We understand that case law has established that section 16 is relevant to the consideration of designations<sup>18</sup>, but is not to be applied as an additional criteria alongside the matters in section 171(2)(a)-(d)<sup>19</sup>. Rather, it is relevant within the context of considering adverse effects. In light of the wording of sections 2 and 16 of the RMA and the direction provided by case law, we consider that structural mitigations can be required for all road corridors in the Project, but only if these mitigations are determined to be the BPO. Based on Mr Hegley's advice, we understand that these mitigations meet the RMA's criteria for the BPO.

Consequently, amendments have been recommended to the notified operational road traffic noise conditions for NoRs D2-D5 which seek to achieve this outcome, particularly in relation to determining the BPO from the Selected Mitigation Options and making provision for noise barriers where practicable and low noise road surfaces on the carriageways of the Projects for NoRs D2-D5, except where not practicable for engineering or safety reasons.

Night-time construction works

<sup>&</sup>lt;sup>18</sup> Ngataringa 2000 Inc v Attorney General Decision A16/94 (PT) and Re Queenstown Airport Corp Ltd [2012] NZEnvC 206

<sup>&</sup>lt;sup>19</sup> Re Queenstown Airport Corp Ltd [2012] NZEnvC 206

Based on Mr Hegley's advice, we support changes to conditions requiring the CNVMP conditions to prioritise avoiding construction works during the night and other sensitive times, as part of a consideration of management and mitigation options. Our proposed amendments are set out below:

(c)(v) a hierarchy of management and mitigation options, including prioritising the management of construction activities to avoid night works and other sensitive times;

As a result of discussion between SGA and the council officers, SGA have proposed a different amendments to this condition:

<u>a hierarchy of</u> management and mitigation options <u>including the necessity for night works</u>

Whilst there are only minor differences in the two texts, we prefer our proposed amendments rather than SGA's. In our view, these amendments are directive in terms of avoiding night works, which we understand to be a potentially significant source of noise and vibration effects.

## Remainder of construction noise and vibration conditions

Based on the advice of Mr Hegley, we support a number of changes to the construction noise and vibration conditions<sup>20</sup>. As a result of discussion between the SGA and the council officers, areas of difference on these conditions have narrowed. We understand the following to be the key remaining matters of difference:

- CNVMP: We support amending the objective of the CNVMP and the Schedule to preventing or minimising, rather than managing, construction noise and vibration effects (D2 Condition 23(c) and 24(c)). We note that the terminology or 'preventing or minimising' is consistent with the definition of BPO in the RMA<sup>21</sup>.
- CNVMP: We support requiring the CNVMP identify how remedial works will be undertaken, should they be required where cosmetic or structural damaged has occurred as a result of construction vibration (D2 Condition 23(d)(xii);
- CNVMP: We support deletion of (xi) to delete reference to the scenario where there is insufficient information;
- CNVMP Schedule: We support requirements for a building condition survey to be prepared where construction vibration is predicted or measured to exceed Category B. This includes conditions requiring a building condition survey be prepared by a suitably qualified and experienced person (D2 Condition 24(c)), requiring the survey to be prepared in consultation with affected owners/occupiers (24(d)), and requiring ongoing vibration monitoring (24(e)). In our view this provides a significantly more robust framework for mitigating vibration effects (where they exceed the specified standards), once these specific effects can be identified at the detailed design stage, and provides for ongoing monitoring of such effects.

<sup>&</sup>lt;sup>20</sup> By way of reference, NoR D2 conditions 22 – 24 as set out in Appendix 5

<sup>&</sup>lt;sup>21</sup> Section 2, RMA 1991

 CNVMP Schedule: We propose a new condition outlining a process for certification by the council where material changes are made to the certified CNVMP Schedule (D2 Condition 24(f));

# Operational noise and vibration conditions

Based on the advice of Mr Hegley, we support a number of amendments to the operational Traffic Noise conditions. These are outlined above in relation to Mr Hegley's review, although these have been refined through meetings with the reporting planners and discussions with the SGA. Some of the key changes relate to:

- Specifying that mitigation options will be determined from the selected mitigation options outlined in the TNVE, including noise barriers and low road noise surfaces;
- Better clarifying the purposes of a Noise Mitigation Plan, and requiring such a plan to be prepared in consultation with affected property owners;
- Requiring mechanical ventilation to be provided where windows must be closed to achieve the habitable noise level of 40dB L<sub>Aeg (24h)</sub>;
- Where the post construction reports identifies sound levels exceeding the relevant noise criteria for any particular receiver, outlining process for providing further noise mitigation to reduce levels to such criteria, in consultation with the affected owners and occupiers.

The SGA did not address operational conditions in their draft revised conditions following discussions with the council officers.

#### **Conclusion**

Based on the advice provided by Mr Hegley, the reporting planners consider that the adverse noise and vibration effects can be avoided, remedied or mitigated, subject to an amended set of conditions being imposed for NoR D2 – D5. The amendments associated with this recommendation are set out in Appendix 5 to this report.

#### 4.4.3 Urban design effects

#### **Application**

Urban design effects are addressed in sections 16.13, 23.13, 30.13 and 37.13 of the AEE and in the Urban Design Framework and Evaluation report ('**UDFE'**), prepared by Elaine Chen, Beca, and dated January 2021.

The UDFE recommends that an Urban and Landscape Design Management Plan ('**ULDMP**') be prepared in future delivery stages of the project, and outlines the urban design outcomes to be addressed by an ULDMP for each NoR. The outcomes common to NoRs D2 – D5 include:

- Permeability of the corridors for active modes;
- Legibility, modal priority for active modes and connectivity demands are addressed at intersections;

- An urban interface approach recognises the transition in land use zonings (for example between residential, industrial and commercial) and transition in densities; and
- Measures to demonstrate that the project has adapted to the changing climate such as reducing urban heat island effects in future urbanised areas, supporting modal shift and accounting for flood hazard risks.

However, a number of recommendations are specific to a particular NoR. For example:

- NoR D2: The identification of urban and landscape design drivers related to the Ngakoroa Stream, Ngakoroa Reserve, the Drury Sports Complex and the Drury Domain and how the corridor has responded to and integrated with these character drivers; and
- NoR D2: An urban interface provides an appropriate interface to the proposed Main Centre and responds to the spatial character of the town centre environment.

## **Submissions**

Submissions have been received in relation to the following matters:

- Spatial extent of the designation and timely removal (Project-wide);
- Effects of applying AUP front yard standard from the designation boundary (Project-wide);
- Gradient of land and batter slopes adjoining the road corridors (Project-wide);
- Alignment of NoR D2 with Drury Central train station (NoR D2);
- Ensuring a high quality interface at the Jesmond Road frontage (NoR D2); and
- Project objective of NoR D3.

Submissions D2.6, D3.2, D4.2 and D5.3 from Kiwi Property No.2 Limited, D2.7, D3.3, D4.2 and D5.4 from Oyster Capital D2.24, D3.11, D4.11 and D5.12 from Kainga Ora Homes and Communities, D2.7 from Elly S Pan, D3.9 from Fulton Hogan Land Development and D2.12, D3.8, D4.7 and D5.8 from Fletcher Residential Limited seek that the spatial extent of the NoRs be reviewed and refined/reduced to minimise the extent of affected land.

Submissions D2.24, D3.11, D4.11 and D5.12 from Kāinga Ora Homes and Communities and D2.25 the Ministry of Education seek that the designation extent be rolled back or removed once the designation is no longer required. Kāinga Ora seek that Condition 3 across all NoRs be amended to include a timeframe for when the extent of designation will be removed, and when the RA will give notice under s182 to remove the parts of the designation no longer required. The Ministry of Education seek that Condition 3 be amended to require the extent of the designation to be rolled back post-construction at the earliest opportunity.

Submissions D2.24, D3.11, D4.11 and D5.12 from Kāinga Ora Homes and Communities are also concerned with the application of the AUP front yard standard in conjunction with the designation extent. Kāinga Ora note that under the AUP definitions, a front yard setback is 'a line parallel to that front boundary, restriction or designation'. As such, on sites adjoining the designation, development will be set back in accordance with the front yard standard, leading to large areas of land being inefficiently utilised for urban development.

Submission D2.17 from Elly S Pan and D2.24, D3.11, D4.11 and D5.12 from Kāinga Ora Homes and Communities are concerned with the gradient of the proposed batter slopes adjoining the road corridors.

Elly S Pan and Benjamin Bong are the landowners of 38 Burberry Road, Drury. They are concerned with the proposed elevation of the proposed Bremner Road FTN (NoR D2), which they note is elevated by up to 1.3m compared with surrounding land from Chainage 320 to 520 as shown on Drawing No. SGA-DRG-STH-004-CI-2201 F. The submitter considers that this elevation of the road will prevent the intended urban interface proposed by the AUP(OP) being established between the residential land and this section of NoR D2.

Kāinga Ora consider that the batter slopes on either side of the road corridors for NoRs D2 – D5 is likely to result in adverse effects to adjoining property owners as it is too steep for safe vehicular access to the site.

**Submission D2.11 from Lomai Properties Limited** supports NoR D2, but seeks that seeks to ensure a high-quality interface between the frontage of its landholdings and Jesmond Road is achieved, in order to ensure a positive urban design outcome. Submission D4.3 from Drury South Limited seeks that confirmation that NoR D4 is well integrated with surrounding land uses and the wider transport network.

**Submission D3.9 from Fulton Hogan Land Development** seeks that the project objective for NoR D3 be amended to 'identify the 'key destinations' which are being connected by NOR D3, and provided direct access to'.

# Specialist assessment

Urban design effects have been assessed by Ms Rebecca Skidmore, Consultant Urban Design and Landscape Specialist, RA Skidmore Urban Design Limited, in a memo dated 30 August 2021, which is contained in Appendix 1 to this report.

Ms Skidmore supports the methodology of the UDFE, noting that it "sets out a clear and detailed analysis that, in my opinion, follows an appropriate methodology". Ms Skidmore's principal concerns with the Project from an urban design perspective are:

- The spatial extent of the designation and its resultant integration with adjacent land uses;
- Intersection design, principally the effects of implementing roundabouts compared with signalised intersections;
- Lack of detail within the proposed ULDMP conditions;

Ms Skidmore is concerned that the spatial extent of the designation extends beyond the finished road corridor, and could present challenges to integrating with adjacent land uses in a manner that promotes a compact urban form. Whilst Ms Skidmore understands the reasons for proposed designation extent (primarily to accommodate the construction process and provide flexibility in achieving outcomes for the future corridors), she foresees challenges where future development adjacent to the corridors precedes the Project works. This could, in Ms Skidmore's opinion, lead to 'a disconnect between the street and adjacent site development where the designation corridor is considerably wider than the final street'. Ms Skidmore notes that this outcome could conflict with the observations of the UDFE in this regard.

In relation to intersection design, Ms Skidmore is concerned with the Project's preference for roundabout treatments rather than signalised intersections. Whilst the intersection treatments are indicative at this stage, they inform the spatial extent of the designations in these particular locations. Ms Skidmore advises how the AEE and further information responses have established that roundabouts are the first choice for at-grade intersections due to their safety benefits arising from slowing vehicular traffic down and reducing points of conflict.

However, Ms Skidmore is concerned with effects on pedestrian amenity, arising from the spatial requirements of roundabouts which 'tend to result in expansive intersections with angled or curved property boundaries around their periphery'. In Ms Skidmore's view, roundabout treatments diminish they way development can engage with and create enclosure to the street environment, thus resulting in poor outcomes for pedestrian amenity. Mr Skidmore is particularly concerned with such intersection treatments in town centre environments, and highlights the Fitzgerald Road – Opāheke North-South FTN intersection (NoR D2) as potentially creating severance effects due to the width of the intersection.

In relation to the proposed ULDMP conditions, Ms Skidmore has expressed concerned that the uniform nature to the ULDMP condition, which is identical across the five NoRs. Ms Skidmore's initial concern was that the requirements set out by these conditions do not give effect to the placebased recommendation of the UDFE. However, upon further consideration, Ms Skidmore is satisfied that the ULDMP condition does require the UDFE matters to be considered, whilst providing the appropriate flexibility required for a long-term route-protection project. Therefore, Ms Skidmore considers the generic nature of the ULDMP conditions to be appropriate.

#### **Submissions**

Ms Skidmore has considered and responded to the matters raised in submissions in her assessment above.

#### Planning assessment

We understand the key matters to be:

- Effect of the spatial extent of the designations, including the front yard setback, on the urban interface with adjacent land;
- Timely removal of the designations following completion of construction; and
- Effects of intersection form/design on pedestrian amenity and connectivity.

In relation to the spatial extent of the designations, based on Ms Skidmore's assessment, we consider that the NoRs may give rise to effects on the urban interface with adjacent land where development precedes construction works for the Project. This could lead to poor outcomes for pedestrian amenity as development is set back from the eventual road corridor. In this respect, the SGA has advised<sup>22</sup> that in the scenario where urban development precedes the Project works, the requiring authority:

will work with land owners and developers under the process in section 176(1)(b) to provide written consent for earthworks, interim road upgrades (or new roads), integrated stormwater solutions and development within the proposed designations – provided those works will not prevent or hinder the work authorised by AT's and the Waka Kotahi designations for the Drury Package.<sup>23</sup>

However, as discussed in relation to an assessment of submissions, we consider that the NoR conditions should require the designation to be removed within a given timeframe of 6 months following completion of the Project works. In our view, this will provide greater clarity and certainty for urban development occurring after the Project works are completed, and reduce any risks that development does not encroach within the designation boundary and therefore does not provide an appropriate interface with the proposed corridors.

In relation to the application of the front yard standard requiring an additional setback from the designation boundary, the AUP definition of front yard<sup>24</sup> is set out below:

# Front yard

The area along the full length of a front boundary of a site that is between:

- the front boundary of that site;
- a building line restriction or a designation for road widening purposes; and
- a line parallel to that front boundary, restriction or designation.

Based on this definition, a front yard would apply to development on sites adjacent to NoR D2, D3 and D5, which are for road widening purposes, alongside other purposes. However, we consider that the additional setback requirement caused by the application of the front yard rule is a matter of consideration for future resource consent applications for development adjacent to the corridor. There is an opportunity for these resource consent processes to consider the future form and design of the relevant road corridor.

<sup>&</sup>lt;sup>22</sup> In their response to the additional information request, dated 25 June 2021

<sup>&</sup>lt;sup>23</sup> Section 3.3 (p.18) AEE

<sup>&</sup>lt;sup>24</sup> Chapter J - Definitions

In relation to intersection form/design, based on Ms Skidmore's assessment, we recommend that the ULDMP conditions be amended to require specific consideration of the intersection form. We have recommended an amendment to ULDMP condition for NoR D2 –  $D5^{25}$  requiring that the ULDMP provide details on intersection form as part of commentary on road design. This has been raised with the SGA in discussions with the council officers. We understand that the SGA support this amendment.

Based on the advice provided by Ms Skidmore, the reporting planners consider that the adverse urban design effects avoided, remedied or mitigated, subject to an amended set of conditions being imposed for NoR D2 – D5. The amendments associated with this recommendation are set out in Appendix 5 to this report.

# 4.4.4 Landscape and visual effects

# **Application**

Landscape and visual effects are addressed in sections 16.5, 23.5, 30.5, and 37.5 of the AEE, and in the Assessment of Landscape and Visual Effects ('**ALVE**') prepared by Kathryn Holyoake, KHLA Ltd, and dated January 2021.

The ALVE assess both temporary effects arising from construction of the Project and permanent effects arising from the completed works and operation of the transport corridors. The assessment finds the existing Drury-Opāheke area to be highly modified in terms of land modification, existing urban uses, realignment of watercourses and removal of vegetation. The ALVE does however identify areas of higher natural character and landscape value; primarily:

- Ngākoroa Stream and associated marine and terrestrial SEAs surrounding the existing Ngākoroa Stream Bridge (NoR D2 Bremner Road section);
- the eastern extent of the Ponga Road section of NoR D5, where indigenous vegetation (including remnant kahikatea forest) and mature exotic trees generate a locally distinct landscape character, at the transition between the FUZ and rural zone

The ALVE notes that land adjacent to the Project areas will undergo significant change from rural to urban land uses over the next 30 years, but that particular elements of the landscape will "endure if not define the pattern of future development"<sup>26</sup>. These are primarily riparian and wetland environments, existing open spaces and features scheduled in the AUP(OP) such as SEA's of Ngākoroa Stream and protected trees in the Drury Sports Complex.

The ALVE finds that localised landscape and visual effects are anticipated to be generally consistent across the Project, and comprise:

<sup>&</sup>lt;sup>25</sup> Condition 10(iii)(A) to NoR D2 for reference

<sup>&</sup>lt;sup>26</sup> p. 1, ALVE

- Impacts on the physical landscape resource during construction such as vegetation clearance (within the road reserve and private property boundaries), operation of construction areas, earthworks within existing road corridors and adjacent land and construction of bridge structures within wetland and stream environments (subject to regional consent approvals).
- Potential impacts on private properties including removal and reinstatement of boundary fences, garden plantings and driveway regrades.
- Potential adverse natural character effects arising from earthworks and vegetation impacts within water bodies including within the general coastal environment (Ngakoroa Stream NoR D2), subject to regional consents.
- Potential adverse landscape character effects arising from permanent landscape change within an emerging urban landscape. Consideration of impacts on urban amenity, neighbourhood character and sense of place, generated by the principle elements of the Project.

Consistent with the UDFE, the ALVE recommends that such a ULDMP be prepared to demonstrate how these effects will be remedied. The ALVE finds it appropriate to require planting under the ULDMP to integrate with any future planting required by regional resource consents.

A summary of the project-specific effects is contained on pages 3 – 11 of the ALVE. These assessments generally find that:

- Physical Landscape Effects of construction<sup>27</sup> will be either Low or Low-Moderate Low for public viewing audiences, and Moderate-low (NoRs D2 – D4) and Moderate (NoR D5) of private viewing audiences;
- Temporary Visual Effects of construction vary across the NoRs. Effects on public viewing audiences are generally Very Low or Low, except for the NoR D2 Bremner Road Upgrade Section and D4 Ponga Road Upgrade Section which are identified as Moderate-low. Effects on private viewing audiences are Moderate-low across the Project, except for the NoR D5 Opāheke Road Rural Upgrade, which is identified as Low.
- Operational effects from permanent elements on natural character values, visual amenity and landscape character range from very low to moderate-low across the NoRs;

# Submissions

Submissions have been received in relation to the following matters:

 Replacement of road boundary hedge to maintain privacy at 432 Waihoehoe Road, Drury (NoR D3); and

<sup>&</sup>lt;sup>27</sup> Site enabling works, project formation works and finishing works

• Removal of land used for temporary works from the designation being addressed by the ULDMP (Project-wide).

**Submission D3.1 from Godfrey and Ana White** relates to land at 432 Waihoehoe Road, Drury, and seeks "the replacement of the existing road boundary hedge or alternative provisions to preserve our existing privacy and noise reduction from Waihoehoe Road users".

Submissions D2.11, D3.11, D4.11 and D5,12 from Kāinga Ora Homes and Communities seek that 'the preparation of the Urban and Landscape Design Management Plan (ULDMP') will specifically address and account for land that will be used for temporary works and subsequently removed from the designation upon completion of construction works, so as to ensure an efficient land use outcome is achieved'.

#### Specialist assessment

Landscape and visual effects have been assessed by Ms Rebecca Skidmore, Consultant Urban Design and Landscape Specialist, RA Skidmore Urban Design Limited, in a memo dated 30 August 2021, which is contained in Appendix 1 to this report.

Ms Skidmore considers that the ALVE provides a 'provides a clear and detailed analysis' and utilises an appropriate methodology. In relation to the proposed ULDMP condition, consistent with her perspective on urban design matters, Ms Skidmore is satisfied that the generic nature of the conditions can appropriately give effect to place-based recommendations in the ALVE whilst providing flexibility for the requiring authority. However, Ms Skidmore recommends strengthening the ULDMP condition as follows:

- Amend Condition 10(a)(iii) for each NoR to include a requirement for details of any visual screening of temporary construction and site compound areas adjacent to residential properties. Ms Skidmore notes that the ALVE does not consider visual screening of construction sites to be necessary. However, Ms Skidmore considers a specific condition requiring these mitigations is appropriate given the uncertainty about the future land-use patterns adjoining the street corridors.
- Expand Condition 9 for NoRs D2 D5 to reference the Waka Kotahi design guidance documents referenced in Condition 9(c) of NoR D1. These documents are:
  - Waka Kotahi Urban Design Guidelines: Bridging the Gap or any subsequent updated version;
  - Waka Kotahi Landscape Guidelines (2013) or any subsequent updated version; and
  - Waka Kotahi P39 Standard Specification for Highway Landscape Treatments (2013) or any subsequent updated version

Ms Skidmore considers that whilst NoRs D2 – D5 do not relate to the state highway network, these guidance provide helpful design and landscape design guidance for urban arterial streets. In Ms Skidmore's view, reference to these documents would better provide for effects to be managed in accordance with the NoR specific recommendations of the ALVE.

# Planning assessment

We understand the key matters to be:

- Visual screening of construction laydown areas adjacent to residential properties;
- Reference to Waka Kotahi design guidance documents; and
- Other matters raised in submissions.

Based on Ms Skidmore's advice, we support amending the ULDMP conditions to require visual screening of construction areas adjacent from adjacent residential properties. We agree with Ms Skidmore that there is uncertainty about future land use patterns, and we note that the Project should be required to respond to this changing context. To this effect, we propose the following be included as a detail required in the ULDMP (NoR D2 Condition 10((a)(iii)(K))

# K. visual screening of temporary construction areas and site compound areas adjacent to urban properties.

In respect of Waka Kotahi design guidance documents, we support Ms Skidmore's recommendation to reference these for NoR D2 – D5. We understand that SGA support referencing these documents, although SGA only seek reference to the urban design/urban road design guidance, rather than landscape design documents proposed by Ms Skidmore.

In response to the Kāinga Ora submission, we consider that there is sufficient detail in the ULDMP conditions to require consideration of future pedestrian and cycle connectivity. In particular, the ULDMP is required to consider 'pedestrian and cycle facilities including paths, road crossings and dedicated pedestrian/ cycle bridges or underpasses'<sup>28</sup>.

In response to submission D3.1, we have addressed this in section 4.4.11 of this report in relation to effects on property, land use, business and other effects.

Based on the advice provided by Ms Skidmore, the reporting planners consider that the adverse landscape and visual effects avoided, remedied or mitigated, subject to an amended set of conditions being imposed for NoR D2 – D5. The amendments associated with this recommendation are set out in Appendix 5 to this report.

# 4.4.5 Flooding and stormwater effects

# Application

Flooding and stormwater effects are addressed in sections 16.6, 23.6, 30.6, and 37.6 of the AEE and in the Assessment of Flooding Effects ('**AFE**') prepared by Loudene Marais, AECOM, and dated January 2021.

<sup>&</sup>lt;sup>28</sup> NoR D2 Condition 10(a)(iii)(G))

The AFE assesses the potential flooding effects of the Project, which are identified as including "the flood freeboard to habitable buildings, overland flow paths, the ability to access property by residents and emergency vehicles, the depth of flooding to roads and flooding arising from the blockage of stormwater drainage". The effects considered relate to existing habitable buildings / infrastructure and potential future effects on upstream and downstream properties. The assessment acknowledges that subsequent regional consent processes will need to be undertaken to assess potential stormwater quantity and quality effects.

The AFE anticipates some adverse effects during the construction phase for each NoR associated with the construction of culverts, bridges (including temporary staging platforms) and stormwater infrastructure. However, the AFE considers that the works can be carried out in a way that appropriately manage the risk, and this can be defined through flood risk mitigation measures captured in the relevant conditions requiring a Construction Environmental Management Plan ('**CEMP**').

Operational effects on flood vary between the NoRs. For NoR D2, the AFE identifies the following potential adverse effects and mitigations:

- The Jesmond Road FTN Upgrade could increase operational phase flood levels and create flood prone areas upstream of the sag points where overland flow crosses the transport corridor. This could have effects on future urban development upstream. With careful design of road levels, upsizing of culverts and providing inlet protection, flood levels can be appropriately managed to pre-Project levels.
- There is potential a potential increase in flood levels greater than 0.5m and creation of a flood prone area if a culvert was used for a stream crossing of the proposed transport corridor at chainage 600 on Bremner Road
- The replacement of the Bremner Road Bridge over the Ngākoroa Stream is part of the SH1 Papakura to Drury South project, but is proposed to be upgraded in the future through the works authorised by NoR D2 (Jesmond to Waihoehoe Road West FTN component). Whilst the Project will raise the height of the bridge, this is constrained by existing Transpower overhead 220kv lines, which limit how much the bridge can be raised. Whilst the future bridge will be higher than the current facility, it will still be partly submerged at times.
- The AFE recommends a condition requiring removal of the existing Norrie Road Bridge once construction is complete and the new bridge over Hingaia Stream is operational, so that the reduction in upstream flooding is realised

For NoR D3, the AFE reports that Project has been design so that potential flooding effects can be appropriately managed and will be less than minor, subject to the recommended design outcomes outlined in the report.

For NoR D4, the AFE identifies the following potential adverse effects and mitigation measures:

• In terms of existing properties, there are potential increases in flood levels identified for properties at 105 Walker Road and Harry Dodd Road. The AFE advises that these increases are less than 50mm and therefore within an acceptable level of effects

- The Project results in changes in upstream flood levels within the Future Urban Zone, thereby affecting the level at which future habitable floor levels are set, and the creation of flood prone land. However, the AFE considers that if development is provided for in these areas, habitable buildings would not be allowed current floodplain extents, earthworks within/adjacent the flood plain would be undertaken to form development sites and building floor levels would be constructed above the existing floodplain with appropriate freeboard.
- Most of the land identified for future stormwater management wetlands is outside flood plains. Wetlands 3 and 4 are constrained and have had to be placed downstream of the bridge in the edge of floodplains in low water velocity areas. This is considered low risk with further assessment of the risk of scour and overtopping and mitigation recommended for the detailed design phase.

For NoR D5, the AFE identifies the following potential adverse effects and mitigations

The proposed cycle and pedestrian bridges at Opāheke Road over the Ōtūwairoa Stream could increase flood levels upstream, including at a house at 156 Opāheke Road. It is recommended that the magnitude of the effect is confirmed at the detailed design phase and, for existing authorised habitable floors with more than a 10% reduction in freeboard, mitigation is provided so that there is no more than a 10% reduction in freeboard. Mitigation could consist of increasing the span of the existing bridge to achieve freeboard

The SGA have proposed Flood Risk conditions<sup>29</sup> that require the Project to be designed to achieve a number of flood risk outcomes, including:

- no increase to flood levels for existing authorised that are already subject to flooding;
- no more than a 10% reduction in freeboard for existing authorised floors;
- no increase of more than 50mm in flood levels for urban or future urban zoned land where there is no exiting dwelling;
- no new flood prone areas; and
- no more than a 10% average increase of flood hazard for main access to authorised habitable dwellings.

#### **Submissions**

Submissions have been received in relation to the following matters:

- Integration of stormwater infrastructure with future development on land adjoining NoR D2 (Drury 1 Precinct) (NoR D2);
- Reference to the term 'existing authorised habitable floors' in the proposed conditions (Project-wide);

<sup>&</sup>lt;sup>29</sup> Condition 12 to NoR D2 – D5, as notified

- Imposition of stormwater infrastructure on 224 Jesmond Road, Drury (NoR D2) and 168 Walker Road, Opāheke (NoR D4);
- Flood hazard effects from new bridge on 38 Burberry Road, Drury (NoR D2); and
- Integration with other authorised works on Opāheke Reserve and effects on the Bellfield SHA (NoR D5).

**Submission D2.9 from Anthony and Jennifer Joyce** relates to land at 15 Burberry Road, and is concerned with the lack of integration between the Project and the Auranga B2 area (Drury 1 Precinct), particularly in terms of co-location and use of stormwater infrastructure. The submitter considers that an integrated approach could reduce land requirements on their site for such infrastructure, and considers that alternative locations for pond/wetland treatment devices (such as south of SH22 which are already the council owned) have not been considered.

The submitter also considers that Condition 12 (Flood Hazard) is inappropriate for the developing urban context as it only requires flood risks to be managed on "existing authorised habitable floors". Existing authorised habitable floors is not a defined term and it is unclear if this refers to "existing" at the time of the NoR being confirmed or at the time of the outline pan of works

**Submission D2.15 from Soco Homes Limited** relates to land at 224 Jesmond Road, Drury, and opposes the extent of the designation at 224 Jesmond Road, where a stormwater pond is proposed. The submitter seeks the relocation of the pond to an alternative location or larger landholding.

**Submission D2.17 from Elly S Pan** relates to land at 38 Burberry Road, Drury, and seeks to ensure that the design of the bridge crossing over no name street will have no increased upstream flooding effects.

**Submission D4.10 from Mr Ken Davidson and Mr Aaron Davidson** relates to 168 Walker Road, Opāheke, and seeks that adverse effects of Wetland 1 are mitigated by changing the orientation from north-south to a more east-west orientation (as indicated in submission); or alternatively that the balance of Lot 4 Deposited Plan 136369 be exchanged in return for lost land from the pond and the roundabout frontage; or consider relocating the wetland to the following sites:

- the site to the south, being 140 Walker Road, being Lot 2 Deposited Plan 136369 OR
- 174 Walker Road being Lot 6 Deposited Plan 136369.

**Submission D5.9 from Aaron Abercrombie** relates to land within the Bellfield SHA, and seeks to fully understand the effects of NoR D5 on their land zoned Neighbourhood Centre in the AUP. They also note that the Project needs to take into account proposed works to be carried out within Opāheke Reserve. The submitter has a development agreement with the council in relation to these works.

# Specialist assessment

Flooding and stormwater effects have been assessed for the council by Mr Trent Sunich, Consultant Stormwater Technical Specialist, 4Sight Consulting, in a memo dated 18 August 2021, which is provided in Appendix 1 to this report.

Mr Sunich finds that the methodology used in the AFE is appropriate. This includes implementing the Auckland Council Modelling Specification, which is an implementation guide for all green field and brown field development in the Auckland Region, and taking into account the influence of climate change using Ministry for the Environment guidance, along with applying the Maximum Probable Development scenario to account for impervious area associated withfuture changes in land use. Mr Sunich notes that the deferment of further flood analysis to the detailed design stage is consistent with the approach taken for other similar scale motorway/arterial routes in the region, such as Penlink and the northern motorway (SH1) improvements.

In relation to flood hazards effects during construction, Mr Sunich supports the approach of using a CEMP condition to require flood hazard assessment during construction, including proposed mitigation. Mr Sunich notes that 'due to the dynamic nature of construction staging it is not typical practice to assess potential flood hazard in the manner that has been completed for the permanent operational phase of the arterial routes'.

With respect to operational effects, based on the AFE, Mr Sunich is able to conclude that the potential flood hazard effects post development are understood and there is a provision for mitigation through the performance-based requirements stipulated in the respective NoR consent conditions.

In respect of submissions:

 D2.9 Anthony and Jennifer Joyce (15 Burberry Road): Mr Sunich advises that 'Healthy Waters does not have a view on the exact location of the ponds/wetland and is a matter to be addressed through detailed design of the route and requirements to manage stormwater runoff'. Mr Sunich notes there may be a functional requirement for the wetland to be constructed at the proposed location, such as being located outside of the floodplain, which Mr Sunich notes is typical practice to avoid inundation or damage and mobilisation of contaminants. Mr Sunich advises that land on the southern side of SH22 appears to be in the flood plain.

However, Mr Sunich agrees with the submitter in respect of the term 'existing authorised habitable floors' used in the proposed conditions, noting that it presents complexities in its implementation and interpretation. Mr Sunich proposes to delete reference to 'existing authorised habitable floors' within the conditions across the NoRs, an instead simply refer to 'habitable floors'.

- **D2.15 Soco Homes Limited (224 Jesmond Road)**: Mr Sunich advises that Healthy Waters supports retaining the size of the pond. Mr Sunich notes that the exact location of the ponds/wetland can be determined at the detailed design through regional consenting requirements to authorise stormwater discharges.
- D2.17 Elly S Pan (341 Jesmond Road, 38 Burberry Road): Mr Sunich notes that potential increases in upstream flooding can potentially be mitigated as outlined in the AFE, and such effects and mitigations can be assessed through the proposed performance-based condition to avoid increases in flood levels greater than 50mm from urban or future urban zoned land.
- **D4.10:** Mr Sunich considers that the effects of NoR D4 alignment can be addressed at the detailed design phase of the route and stormwater management system.

• **D5.9:** Mr Sunich notes that this matter is being considered by Healthy Waters and the related Development Agreement referenced by the submitter.

#### Planning assessment

Based on the advice provided by Mr Sunich, the reporting planners consider that the adverse flooding and stormwater effects can generally be adequately mitigated by the implementation of conditions recommended for NoRs D2 - D5.

We understand the key matters to be:

- Reference to existing authorised habitable floors (Project-wide);
- Requiring no increase in the number of habitable floors subject to flooding (Project-wide); and
- Other matters raised in submissions (Project-wide).

In relation to existing authorised habitable floors, based on Mr Sunich's advice, we support amendments to the conditions to better define at what point such habitable floors are determined. We support changes to the definitions and the Flood Hazard condition to delete references to the terms 'existing authorised' and instead amending the definition a habitable floor as being

Any room (floor) in an authorised building <u>existing at the start of detailed design for a Stage</u> of Work which is used for residential living activity, excluding a laundry, bathroom, toilet or any room used solely as an entrancehall, passageway or garage.

In response to submission D2.9, we support the amendments proposed by Mr Sunich to the Flood Hazard conditions across NoRs D2 – D5 to delete reference to 'existing authorised' in relation to habitable floors. We agree with the submitter that 'existing authorised' habitable floors is not a defined term, and does not adequately specify at what point *existing* habitable floors are identified.

In response to submissions, D2.15, D2.17 and D5.9, based on the advice of Mr Sunich we consider no amendments to the designation conditions or spatial extent are required. In relation to submission D4.10, we discuss this in detail in relation to ecological effects.

Based on the advice provided by Mr Sunich, the reporting planners consider that the adverse flooding and stormwater effects can be avoided, remedied or mitigated, subject to an amended set of conditions being imposed for NoR D2 – D5, in conjunction with regional consents being obtained during detailed design of the Project. The amendments associated with this recommendation are set out in Appendix 5 to this report.

# 4.4.6 Ecology effects

# **Application**

Effects on ecology are addressed in sections 16.8, 23.8, 30.8, and 37.8 of the AEE and in the Assessment of Ecology Effects ('**Ecology Report**') prepared by Kate Feickert, Conor Reid and Michiel Jonker, AECOM, and dated January 2021.

The existing environment is highly modified for agriculture and the development of private properties. Streams within the catchment have been highly modified by previous road construction and agricultural practices. In the future, it is assumed that vegetated stream corridors will be retained, and as the remainder of the environment is urbanised and ecological connections across this environment lost, stream corridors will be become increasingly valuable for supporting native wildlife.

The Ecological Report finds that the majority of habitats within the Project Area are of low ecological value, as they are generally modified, exotic, and are likely to support 'Not Threatened' native species of birds and lizards. However, the Ecological Report states that the Ngākoroa Stream corridor, proximate to the NoR D2 designation extent is of high ecological value, and is anticipated to potentially experience a moderate level of ecological effect from the Project due to the disturbance of coastal wetland birds. In particular, the AEE notes that the construction of a bridge over the Ngākoroa Stream is anticipated to result in adverse effects arising from:

- Temporary staging encroaching into high value habitat
- Disturbance caused by construction noise, vibration and lighting directly adjacent to breeding habitat
- Location of proposed bridge site lay-down areas proximate to the habitat

As such, a Bird Management Plan is recommended to reduce the potential adverse effects of construction from Moderate to Low through measures including:

- Programming noisy works to avoid the bird breeding season (September February) where practicable;
- Preconstruction nesting bird surveys;
- Mitigating construction lighting and noise/vibration disturbance.

The Ecological Report also observes that the habitat value for the Ngakaroa Stream could change in the future, as urbanisation results in both adverse effects due to landscape modification, but also positive effects such as riparian buffer planting along stream corridors. The report therefore recommends that this location be resurveyed at the same time as resource consent approvals are sought in order to confirm the ecological value identified has been retained.

In addition to Ngākoroa Stream the Ecological Report identifies a pond on Burberry Road of high ecological value. However, the Project is anticipated to have only a low ecological effect on the pond on Burberry Road, and therefore no impact management/mitigation measures are proposed for this habitat.

The proposed conditions for NoR D2 include a Bird Management Plan ('**BMP**') condition (NoR D2 condition 25), requiring the preparation of a BMP to set out how effects of construction activities on Threatened or At-Risk wetland birds in the Ngākoroa Stream Wetlands will be avoided and/or minimised.

# Submissions

Submissions have been received in relation to the following matters:

- Effects of NoR D4 alignment on NPSFM qualifying wetlands (NoR D4); and
- Imposition of stormwater infrastructure on 168 Walker Road, Opāheke (NoR D4).

**Submissions D4.2 from Oyster Capital and D4.7 from Fletcher Residential Limited** seek to amend the alignment of the Opāheke North-South Road to avoid the National Policy Statement on Freshwater Management (**'NPSFM**') wetlands at 76 and 113 Waihoehoe Road and amend the extent of the proposed designation boundary accordingly.

**Submission D4.10 from Mr Ken and Mr Aaron Davidson** relates to land at 168 Walker Road, Opāheke, and seeks that adverse effects of Wetland 1 are mitigated by changing the orientation from north-south to a more east-west orientation (as indicated in submission); or alternatively that the balance of Lot 4 Deposited Plan 136369 be exchanged in return for lost land from the pond and the roundabout frontage; or consider relocating the wetland to the following sites:

- the site to the south, being 140 Walker Road, being Lot 2 Deposited Plan 136369 OR
- 174 Walker Road being Lot 6 Deposited Plan 136369.

# Specialist assessment

Effects on ecology have been assessed for the council by Mr Carl Tutt, Ecologist, Auckland Council in a memo dated 1 September 2021, which is provided in Appendix 1 to this report. Mr Tutt's memo focusses on the following matters:

- Wetlands, with a particular focus on the wetland affected by NoR D4 reported by Oyster be a qualifying wetland under the NPSFM
- Aquatic ecology
- Terrestrial ecology
- Assessment of submissions
- Recommendations on conditions

Mr Tutt's primary concern is the potential adverse effects of the Project on existing wetlands. Mr Tutt advises that the NPSFM sets a strong direction on wetlands. In particular, a key consideration is functional versus operational need when it comes to impacts on wetlands from specified infrastructure. Mr Tutt notes that section 13.3.3.2 of the Assessment of Alternatives provides comment on the NPSFM in relation to the requirement to avoid or minimise impacts on inland wetlands unless there is a functional need. The Assessment of Alternatives finds there will be opportunities to minimise impacts at the detailed design stage of the Project. Mr Tutt disagrees with the findings of this assessment, noting that 'final designation alignment should make the avoidance of wetlands a priority so as to not pre-emptively dictate the outcomes of future consents'.

Mr Tutt considers that where functional need and operational need are concerned, there is a difference between road-widening projects where the corridor has been built and alternatives are limited to widening on the other side of the road to the wetland, and new corridors (such as NoR D4) which have more flexibility in their alignment. Mr Tutt is of the view that there is no apparent functional requirement to have the road in this exact alignment, nor any requirement to reclaim or drain existing wetlands.

D2W4 at 260 Bremner Road, D4W1 at 136 Waihoehoe Road, D4W2-D4W3 at 116 Waihoehoe Road, D4W4 at 76 Waihoehoe Road, D4W5 at 61 Ponga Road, D4W6 at 68 Ponga Road and D4W7 at 158 and 174 Walker Road.

Mr Tutt assesses the effects of the Project on specific wetlands, and outlines potential mitigation options. These are summarised in Table 9 below:

Wetland	Description, Project works and effects	Potential mitigation measures discussed
		by Mr Tutt
D2W4 (260 Bremner Road)	This wetland will be partially bridged. A section of it is purposed to be reclaimed and the main flow path through this area will be diverted. Bremner Road upgrade alignment will connect to a new road as part of the Auranga development. It is understood that this road alignment was agreed through mediation as part or Private Plan Change 6	While the road alignment was agreed through discussion with landowners, there is an alternative option which avoids diverting the stream and wetland which does not appear to have been discussed. The proposed bridge in this location can be extended west to approximately chainage 550. This maintains the agreed road alignment and avoids direct impacts on the
-		wetland D2W4.
D4W1 (136 Waihoehoe Road)	This wetland is present immediately upstream of a pond and it is likely that the presence of this wetland is dependent on the pond. Design drawings indicate that this pond will be piped which and surrounding land filled will alter the hydrology of the area and potentially drain the wetland depending on final contours.	There are ponded areas downstream of wetlands D4W1, D4W4 and D4W7. It is unknown how the removal and piping of these ponds will impact the wetlands immediately upstream. If at the regional consenting stage, it is determined that removal of the ponded areas downstream of the wetlands will lead to partial or full drainage of the wetlands the alternatives such as increasing bridge spans or the inclusion of additional bridged sections of road would need to be explored. D4W1 and D4W7 could also be completely avoided by bridging the ponded areas immediately downstream.
D4W2* (116 Waihoehoe Road)	This wetland is partially within the proposed designation at the head of a stream. The upper portion of this wetland is proposed to be reclaimed as it is under the new road and fill batters	Some wetlands along this alignment are able to be avoided by refining the designation boundaries to ensure the entire wetland are located outside of the designation (D4W2, D4W3, D4W6).

 Table 9: Summary of Project effects on wetlands and potential mitigation measures

D 4) A/Ot		
D4W3*	This wetland is similar to D4W2 above in	
(116	that it is along the boundary of the proposed	
Waihoehoe	designation at the head of a stream. The	
Road)	indicative design drawings show the road	
	alignment and fill batters avoiding this	
	wetland, chainage 3000-3200	
D4W4*	This wetland is within the floodplain of the	Refer to the D4W1 discussion on removal of
(76	Waihoehoe stream. The presence of	ponded areas downstream.
Waihoehoe	kahikatea forest (MF4) <sup>30</sup> , a critically	
Road)	endangered ecosystem immediately	D4W4 could be avoided entirely by
	downstream indicates that this area was	extending the bridge span north to
	likely part of a larger wetland sequence.	approximately chainage 2550.
	This wetland is also depicted at different	
	extents in different sections of the	
	application material. The section of this	
	wetland east of the MF4 is proposed to be	
	reclaimed by the road and fill batters. While	
	there are direct impacts on this wetland	
	shown there could be indirect impacts on	
	the kahikatea forest from alterations to the	
	upstream hydrology.	
D4W5	A narrow linear wetland which is appears to	-
(61 Ponga	have been channelised in the past, limiting	
Road)	the wetland extent. This one originates from	
	within the proposed designation, extends	
	east outside of the designation before	
	bending to the south and west, entering and	
	crossing the designation. While parts of this	
	wetland will be directly reclaimed, the entire	
	wetland both inside and outside the	
	designation will likely be impacted by the	
	road construction due to alterations to the	
	hydrological regime.	
D4W6	This wetland is partially within the	Some wetlands along this alignment are able
(68 Ponga	designation and appears to have been	to be avoided by refining the designation
Road)	influenced by the construction of farm ponds	boundaries to ensure the entire wetland are
1.000	which have altered the surrounding	located outside of the designation (D4W2,
	hydrology. The largest of these ponds,	D4W3, D4W6).
	downstream of the wetland is proposed to	
	be piped. This could lead to the drainage of	
	the wetland, a similar situation to D4W1.	

 $<sup>^{\</sup>rm 30}$  Refer to drawing SGA-EC-DL-008.08 on p.337 of the Ecological Report

D4W7	This wetland is associated with a steam	Refer to the D4W1 discussion on removal of
(158 and	D4S12 and has been influenced by the	ponded areas downstream.
174 Walker	construction of farm dams/weirs which have	
Road)	increased water retention in some locations.	D4W1 and D4W7 could also be completely
	This wetland traverses the proposed	avoided by bridging the ponded areas
	designation in a generally east-west	immediately downstream.
	orientation. Plans indicate that a section of	
	this wetland within the designation will be	
	reclaimed by construction of the road and	
	batters.	

\*referenced in Oyster and Fletcher submissions

Mr Tutt considers that conditions should be recommended for NoRs D2 and D4 to avoid adverse ecological effects on wetlands protected under the NPSFM and AUP.

In relation to aquatic ecology, Mr Tutt notes that a high level assessment has been undertaken which fed into the MCA process. Mr Tutt's only concern on this matter is that the Ecology Report has used a speculative ratio for offsetting wetland loss, even though there is not a widely tested and adopted model available.

In relation to terrestrial ecology, Mr Tutt notes that the potential effects from riparian vegetation removal, SEA vegetation removal and wetland buffer vegetation removal are regional considerations and will be addressed at the regional consenting stage.

In addition, Mr Tutt considers that the 'current designation conditions are missing some key information in regard to restoration planting and current best practice, including requirements around eco-sourcing native species and replacement planting of failed plants'. Mr Tutt recommends the following amendments to the ULDMP planting/landscaping condition<sup>31</sup>.

- (iii). Detailed specifications relating to the following:
  - A. weed control and clearance;
  - B. pest animal management (to support plant establishment);
  - C. ground preparation (topsoiling and decompaction);
  - D. mulching;
  - *E.* plant sourcing and planting, including hydroseeding and grassing, <u>and use of</u> <u>eco-sourced species for restoration purposes; and</u>
  - <u>F.</u> restoration planting which remedies the loss of ecosystem services provided by vegetation identified for removal, including the replacement of planting which fails to establish.

Submissions assessment

<sup>&</sup>lt;sup>31</sup> Condition 11 to NoR D2 – D5

In respect of submissions on the alignment of NoR D4, Mr Tutt has addressed these in the body of his report. Mr Tutt also supports the aspects of submissions D4.2 and D4.7 seeking relocation of Wetland D4W4, noting that Wetland D4W4 could be shifted further north or designed in a way that it is integrated into the surrounding wetland where stormwater and ecological outcomes are achieved.

## Planning assessment

We understand the key matters to be:

- Alignment of NoR D2 in relation to wetland (D2W4) at 260 Bremner Road
- Alignment of NoR D4 in relation to wetlands at 76, 116 and 136 Waihoehoe Road;
- Remediation of loss of ecosystem services through replanting;
- Matters raised in other submissions

In relation to the alignment of NoRs D2 and D4 over natural wetlands identified by Mr Tutt and Oyster and Fletcher, we agree that it is necessary to maintain and protect NPSFM qualifying matters through this NoR process. We note that the SGA reporting raises this as a matter requiring consideration in their reporting<sup>32</sup>. In this regard, we acknowledge that the reclamation and drainage of wetlands requires resource consent under regional plan provisions in the AUP, and the National Environment Standards for Freshwater. Therefore, such activities would not be authorised by confirming NoRs D2 and D4. However, we note that the presence of wetlands and other resources subject to protection under the AUP regional plan (or national policy statement) have affected the route and design choices made by the SGA to date. We consider that the presence of natural wetlands protected under the regional plan or NPSFM is a relevant consideration in decision-making on the NoRs, including NoRs D2 and D4.

Mr Tutt has outlined in Table 9 above the practicality of future detailed designs for NoRs D2 and D4 avoiding adverse effects on the identified wetlands identified in Table 9. Consequently, based on Mr Tutt's advice which we concur with, the following conditions are recommended to avoid adverse effects on Wetland D2W4 within the proposed alignment for NoR D2 and wetlands identified as being affected by the proposed alignment for NoR D4 (Condition 17 for NoR D2 and Condition 13 for NoR D4):

## 17. Design response to wetland within designation

<u>The Outline Plan shall demonstrate how the Project and associated Construction Works will</u> <u>avoid adverse effects on wetland D2W4 within the designation (as shown on Drawing No.</u> <u>SGA-EC-DL-010.08 submitted with the application and included in Schedule 2), particularly</u> <u>in relation to the proposed design of the road carriageway and bridge referred to in Condition</u> <u>12(a)(i).</u>

13. Design response to wetlands within designation

68

<sup>&</sup>lt;sup>32</sup> p. 360 AEE

The Outline Plan shall demonstrate how the Project and associated Construction Works will avoid adverse effects on wetlands within the designation, particularly in relation to the proposed alignment and design of the road carriageway, including the provision of bridges within the carriageway design.

In relation to the potential loss of ecosystem services through restoration planting, based on Mr Tutt's advice we support amendments to the ULDMP condition to remediate potential effects on ecology that may arise from replanting. This is outlined in our recommended condition in Appendix 5 to this report.

Based on the advice provided by Mr Tutt, the reporting planners consider that the adverse effects on ecology can be avoided, remedied or mitigated, subject to an amended set of conditions being imposed for NoR D2 – D5, in conjunction with regional consents being obtained during detailed design of the Project. The amendments associated with this recommendation are set out in Appendix 5 to this report.

# 4.4.7 Historic heritage and archaeological effects

## **Application**

Historic heritage and archaeological effects are addressed in sections 16.4, 23.4, 30.4, and 37.4 of the AEE and in the Assessment of Effects on Historic Heritage ('**AEHH**') prepared by Danielle Trilford, CFG Heritage, dated January 2021.

The AEHH outlines the general methodology and project approach. This methodology includes assessing all historic heritage sites (archaeological sites, CHI items and HHEP) within 200m of any of the designation boundaries, noting that a 200m buffer has been selected based on historical mapping accuracy. Once the location is verified, the value of all sites within the designation boundaries has been assessed against the AUP RPS criterion for assessing historic heritage sites.

The AEHH advises that impacts on known heritage sites were minimised where possible through the alternatives' assessment for the Project. However, the assessment finds seventeen recorded heritage sites within the designation footprint that are likely to be damaged or destroyed by the Project, and that the extent of this potential damage cannot be determined until further investigation is undertaken at the detailed design stage. In addition to known heritage sites, potential unrecorded sites are likely to be present within the Project footprint and could be exposed during construction.

In order to manage effects on heritage items, the AEHH recommends that a Heritage and Archaeology Management Plan ("**HAMP**') is prepared during detailed design of the Projects before construction commences and that this is included as a condition on the proposed designations. A HAMP condition is proposed for each of the four NoRs<sup>33</sup>.

## **Submissions**

Submissions have been received in relation to the following matters:

<sup>&</sup>lt;sup>33</sup> NoR D2 Condition 23, NoR D3 – D5 Condition 22

- Heritage New Zealand amendments to conditions to account for potential historic places, combination (Project-wide);
- Protection of sensitive items buried on submitter's land (NoR D2); and
- Extend the Aroha Cottage Historic Heritage Extent of Place at 201 Jesmond Road is extended, and provide for caretaker access (NoR D2).

Submissions D2.26, D3.12, D4.12 and D5.13 from Heritage New Zealand Pouhere Taonga ('HNZPT') relate to the HAMP conditions, and seeks the following:

- Supports the proposed NoR D2 conditions<sup>34</sup> requiring a built assessment of the Former Drury Creamery and Casein Factory. However HNZPT seek that if found to have sufficient heritage values, the conditions direct that the place be relocated, or where this is not possible, require a suitably qualified and experienced buildings archaeologist to undertake demolition of the building and to archaeologically record and further investigate the building;
- Supports the proposed NoR D4 condition<sup>35</sup> requiring a built heritage assessment of the Brick Utility Building at 31 Ponga Road, and further that it is relocated to an appropriate site within the locality.
- Supports the specific recommendations in the AEHH to avoid known historic heritage sites, and where archaeological sites are suspected of extending into the Project works area, further research should be undertaken in accordance with NZHPT guidelines;
- Seeks minor amendments to the conditions to achieve consistency with the RMA definition of historic heritage, and that archaeological resource are not split out as a separate consideration from built heritage;
- Seeks that the conditions provide for mitigation of the adverse effects on historic heritage through interpretation of lost heritage sites and landscapes (including via incorporation into detailed design), to enable increased public awareness and amenity of the historic heritage in the area. HNZPT note that this opportunity to present historic information is listed in the AEE as a positive effect of the Project. HNZPT consider that this interpretation should be undertaken in accordance with the ICOMOS charter<sup>36</sup>.
- Supports the conditions providing for ongoing Mana Whenua engagement into the Project, including in the preparation of a Cultural Advisory Report<sup>37</sup>, and in the preparation of other management plans.

<sup>&</sup>lt;sup>34</sup> NoR D2 Condition 23(b)(vi)

<sup>&</sup>lt;sup>35</sup> NoR D4 Condition 22(b)(vi)

<sup>&</sup>lt;sup>36</sup> ICOMOS New Zealand Charter for the Conservation of Places of Cultural Heritage Value, 2010, specifically Principle 2. 'Understanding cultural heritage value'

<sup>&</sup>lt;sup>37</sup> Required by condition 8 for NoRs D2 – D5

• Note that whilst the Historic Summary prepared by Ngāti Tamaoho outlines that consultation has been undertaken, HNZPT considers that the delivery of roading projects should be informed by Cultural Impact Assessments.

HNZPT's submissions are supported by proposed amendments the HAMP conditions.

Submission D2.19 from Jessie Annamay Barriball advises that "We have placental from our mokos buried on our land. This is not to be uplifted. We want our complete property to be left as is."

**Submission D2.22 from Katherine de Courcy, Greg Smith and Robert Smith** seeks that the Aroha Cottage Historic Heritage Extent of Place at 201 Jesmond Road is extended. The submitter considers that the extent of place is not 'extensive enough relative to the changes for the general area which will be facilitated by the new road designation'. The submitter also seeks that the driveway on the northern boundary of the property used to access the Cottage is included in the extent of place.

#### Specialist assessment – built heritage

Effects on built historic heritage have been assessed by Cara Francesco, Principal Specialist Built Heritage, Auckland Council in a memo dated 3 August 2021, which is provided in Appendix 1 to this report. The memo is supported by a proposed conditions set prepared jointly with Mr Robert Brassey

Ms Francesco focusses her report on the built heritage sites identified by SGA in their assessment. All except one site relate to NoR D2. These built heritage sites are:

- Drury Creamery and Casein Factory, (NoR D2)
- Aroha Cottage (NoR D2)
- St John's Church and Graveyard (NoR D2)
- Buildings to be demolished at 18 Waihoehoe Road, Drury and 31 Ponga Road, subject to further built heritage assessments.

The former Drury Creamery and Casein Factory at 12 Norrie Road, Drury is identified in the AUP HHEP Overlay, and is located within the designation footprint for NoR D2. SGA note that effects on this site are likely to be unavoidable, as the proposed alignment of Bremner Road over this site is necessary to avoid bisecting St John's Church and Graveyard, a site of high historic heritage value. Ms Francesco generally agrees with the AEHH's findings, which are that the site is of moderate overall value, and supports the AEHH recommendations to re-assess this site at the detailed design stage<sup>38</sup>, and to only demolish the building if it cannot be relocated in Drury. However, Ms Francesco considers that an additional mitigation option of relocating historic portions of the site should be considered prior to demolition, should it not be feasible for the entire structure to be relocated.

<sup>&</sup>lt;sup>38</sup> Required through NoR D2 Condition 23(a)(vi).A as notified

The Aroha Cottage, located at 201 Jesmond Road, Drury is identified within in the AUP HHEP Overlay<sup>39</sup>. The site is mostly adjacent to but also a small corner of the property bisected by the proposed NoR D2 designation footprint. Given the NoR D2 alignment avoids most of this site, the AEHH's recommendations are primarily those standard HAMP conditions recommended for all heritage items. In addition, the CNVE identifies Aroha Cottage as potentially experiencing vibration levels above 2.5mm/s PPV, which exceeds the building damage criteria for historic sensitive properties<sup>40</sup>, and recommends the use of smaller or low vibration equipment as part of mitigation measures.. Ms Francesco considers that this recommendation needs to be considers as part of the CNVMP condition (Condition 21) or NoR D2, and that a suitably qualified specialist heritage conservator be engaged to provide recommendations on vibration effects on the Aroha Cottage. Currently, the NoR D2 conditions only make explicit reference to the St Johns Anglican Church and Cemetery site<sup>41</sup>, which Ms Francesco considers should extend to Aroha Cottage.

The St John's Church and Graveyard at 9 Cameron Place, Drury is identified within the AUP HHEP<sup>42</sup>. The site immediately adjoins the NOR D2 designation footprint. As with Aroha Cottage, the CNVE identifies this site as potentially experiencing vibration at levels beyond 2.5mm/s PPV. In response to concerns raised through the council's section 92 request relating to the fragile nature of elements of the site<sup>43</sup>, SGA has proposed that the HAMP require that a specialist heritage conservator be engaged to provide pre-construction advice. Ms Francisco supports this conditions, but considers that the wording needs expanding, and that the grave markers within the site may need to moved off-site during construction.

A former railway worker's residence at 18 Waihoehoe Road, Drury and a brick utility building at 31 Ponga Road sit within proposed designations NoR D2 and D4 respectively. SGA propose to demolish these buildings, subject to built heritage assessments being undertaken in accordance with the Heritage NZ guidelines. This is supported by Ms Francesco.

## Specialist assessment – archaeology

Effects on archaeology have been assessed by Mr Robert Brassey, Principal Specialist Cultural Heritage, Auckland Council in a memo dated 3 August 2021, which is provided in Appendix 1 to this report. The memo is supported by a proposed conditions set prepared jointly with Ms Francesco. Mr Brassey's memo focusses on the following matters:

• Application of the AUP historic heritage criteria,

<sup>&</sup>lt;sup>39</sup> ID 7704

<sup>&</sup>lt;sup>40</sup> Para 46, Assessment of Construction Noise and Vibration Effects

<sup>&</sup>lt;sup>41</sup> NoR D2 Condition 23(b)(viii)

<sup>&</sup>lt;sup>42</sup> ID 7707

<sup>&</sup>lt;sup>43</sup> Particularly the stained-glass windows of the church, and unreinforced stone and masonry grave markers, tablets and obelisks.

- Assessment of the Commissariat Redoubt and Runciman house/farm buildings sites and mitigation measures;
- Replacement of Ngākoroa bridge; and
- Approach to unidentified archaeological sites.

Mr Brassey is concerned with the methodology of the AEHH, which he considers has misinterpreted or misread the Auckland Council non-statutory methodology and guidance for evaluating Auckland's historic heritage. Specifically, Mr Brassey advises that the inclusion and exclusion indicators have been treated as criteria, when in fact the relevant criteria are set out in the AUP Regional Policy Statement<sup>44</sup>. As a result, Mr Brassey reports that some indicators have been applied to places for which they are not relevant, and that guidance on intangible heritage values has not been followed.

As a result of the methodology used, Mr Brassey considers that the AEHH understates the significance of two heritage sites, being the Commissariat Redoubt<sup>45</sup> and Runciman house/farm buildings site. Mr Brassey reports that as a result of its significance assessment, the AEHH does not recommend any special protections against these sites. Mr Brassey considers that the setting of the place, including the (since-reclaimed) embayment identified as a tauranga waka (canoe landing site), should be protected from further avoidable modification wherever possible, and the laydown area reinstated after construction has been completed to the extent practical.

In relation to the Ngākoroa Bridge<sup>46</sup>, proposed to be demolished and reconstructed as part of NoR D2, Mr Brassey notes that that the bridge was used extensively during the New Zealand Wars. As such, Mr Brassey considers that it is likely that there are artefacts or features associated with the bridge or the Commissariat redoubt and wharves, in waterlogged environments or on the stream beds. As such, Mr Brassey recommends that works required within the vicinity of the site should utilise bespoke methodologies and equipment to recover information and finds, prior to construction.

In relation to unrecorded archaeological sites, Mr Brassey supports the AEHH approach of preparing a HAMP, undertaking further research and field surveys and obtaining a precautionary HNZPT authority for the work. Mr Brassey however seeks amendments to the HAMP conditions to include specific reference to the likely archaeological items.

#### Planning assessment

We understand the key matters to be:

- Effects on the identified historic heritage sites;
- Effects on unrecorded archaeological sites; and

<sup>44</sup> Policies B2.5.2(1) to (4)

<sup>&</sup>lt;sup>45</sup> CHI reference R12/756

<sup>&</sup>lt;sup>46</sup> CHI reference R12/1171

- Amendments to conditions, including those arising from the HNZPT submission; and
- Matters raised in other submissions.

In relation to effects on identified historic heritage sites, based on the advice of Ms Francesco and Mr Brassey, we support amendments to the conditions to provide a more appropriate framework for managing adverse effects. This include the following:

Further assessment and field survey of specific historic heritage sites

- Specifying a process in the scenario that the removal of the former Drury Creamery and Casein factory cannot be avoided as part of the detailed design of NoR D2. This includes requiring relocation of parts of all the building to be explored, and if not, requiring removal to be undertaken by a suitably experienced and qualified person in accordance with relevant HNZPT guidelines<sup>47</sup>;
- Ensuring construction vibration effects are adequately addressed in relation to the Aroha Cottage/paymaster's house and St Johns Anglican Church and graveyard, including requiring the council and descendants of the individuals interred to be advised in writing 10 days prior to removal of the grave markets or building fabric from the St John's Anglican Church and graveyard where this is necessitated by anticipated adverse construction vibration effects<sup>48</sup>;
- Specifying a process in the scenario that the removal of the brick utility building at 31 Ponga cannot be avoided as part of the detailed design of NoR D4. This includes requiring removal to be undertaken by a suitably experienced and qualified person in accordance with relevant HNZPT guidelines<sup>49</sup>; and
- Requiring the NoRs Historic Heritage Management Plan (refer below) to identify and further assess (including through field surveys) specific historic heritage sites and all scheduled historic heritage items<sup>50</sup> in the relevant conditions set;

<sup>&</sup>lt;sup>47</sup> NoR D2 Condition 28(c)(iv), as set out in Appendix 5 to this report.

<sup>&</sup>lt;sup>48</sup> NoR D2 Condition 28(e), as set out in Appendix 5 to this report

<sup>&</sup>lt;sup>49</sup> NoR D4 Condition 25(c)(iv), as set out in Appendix 5 to this report

<sup>&</sup>lt;sup>50</sup> Including those identified in the New Zealand Archaeological Association, in the Auckland Council Cultural Heritage Inventory, and in the AUP

In relation to effects on unrecorded archaeology, we support conditions requiring that an Accidental Discovery Protocol be prepared as part of the detailed design prior to construction, rather than cross-referencing the AUP accidental discovery protocol as proposed by the SGA. This revised condition includes requiring the Accidental Discovery Protocol to be prepared in engagement with Mana Whenua, the council and HNZPT, and is required to be consistent with<sup>54</sup>, the AUP accidental discovery rule<sup>52</sup>.

In addition to the above, we concur with the advice of Ms Francesco and Mr Brassey in recommending a number of further amendments to the proposed historic heritage conditions for the NoRs with some of the key amendments being listed below which mostly relate to content and reporting requirements for the NoRs HHMPs:

- Introducing a Historic Heritage Outcomes condition to outline in greater detail the objectives and outcomes sought for the Project in respect of historic heritage effects;
- Renaming the HAMP the Historic Heritage Management Plan ('**HHMP**') to better reflect its purpose and scope
- Requiring the HHMP to be provided to the council for certification;
- Requiring the HHMP to contain up-to date information in terms of archaeological assessments, heritage impacts, cultural assessments, granted authorities, final archaeological repots and updated site record forms;
- Requiring the HNZPT Archaeological Guidelines Series No. 1 (AGS 1): Investigation and Recording of buildings and standing structures (November 2018) and International Council on Monuments and Sites New Zealand Charter 2010 guidelines to be applied when developing a methodology for destroying, demolishing or relocating post-1900 historic heritage places.
- Requiring the HHMP to identify measures to achieve positive historic heritage outcomes such as increased public awareness and amenity of historic heritage sites and places;
- Requiring the HHMP to include reporting requirements throughout the construction process;
- Requiring any material changes to the HHMP to be submitted to the council.

In relation to submission D.19, the NoR D2 footprint adjoins rather than extends over submitter's property at 160 Karaka Road, Drury. However, NoR D1 does extend over the property, and therefore the submitter's concerns are addressed in the hearing report for NoR D1.

In relation to the submission D2.22 relating to the Aroha Cottage Historic Heritage Extent of Place Overlay, we note that amendments to the extent of the overlay is beyond the scope of this process.

<sup>&</sup>lt;sup>51</sup> Waka Kotahi NZ Transport Agency Minimum Standard P45 Accidental Archaeological Discovery Specification, or any subsequent version

<sup>&</sup>lt;sup>52</sup> E11 Land disturbance regional – E11.6.1 or any amended version of this rule

Based on the advice provided by Ms Francesco and Mr Brassey, the reporting planners consider that the adverse effects on historic heritage can be adequately avoided, remedied or mitigated, subject to an amended set of conditions being imposed for NoR D2 – D5. The amendments associated with this recommendation are set out in Appendix 5 to this report.

## 4.4.8 Arboricultural effects

# **Application**

Arboricultural effects are addressed in sections 16.7, 23.7, 30.7, and 37.7 of the AEE and in the Assessment of Arboricultural Effects ('**Arborist Report**') prepared by Craig Webb and dated January 2021.

The Arborist Report has assessed all relevant trees that may be affected by the NoRs, and is principally focussed on trees subject to protection through the AUP(OP) district plan provisions. The Arborist Report generally observes the existing environment to be primarily rural, with tree cover associated with rural and lifestyle block holdings including planting of amenity trees, linear plantings of shelter and screening, mixed hedgerows and farm forestry woodlots. However, the Arborist Report acknowledges that this environment is likely to change significantly in the next 10 - 30 years as a result of urbanisation in the future urban zones.

The Arborist Report advises that removals of protected trees associated with the NoRs will be relatively few, and that trees that make significant contributions to the environment will be designed around where practicable to avoid removal or significant effects on tree health. The Arborist Report recommends that Tree Management Plans are prepared to manage construction work impacts on protected trees and groups of trees. It also recommends that a detailed re-assessment of protected trees and their status under the AUP(OP) is undertaken closer to the time of construction.

In terms of the specific effects associated with each NoR, this is broadly summarised in Table 8 below:

NoR	Protected Trees likely to be affected	Reason for effects	Mitigations and comments
D2	Two historic place overlays adjacent	Project works	The potential for adverse
	to the designation	occurring in the	effects on these
		rootzone	trees can be avoided through
			implementation of tree
			protection measures that
			seek to ensure
			AUPOIP permitted activity
			standards are me
	Protected trees at the northern end of	Removal	These trees have a low
	the Drury Sports Complex	necessary for	arboricultural value generally
		earthworks for	and can be mitigated b
		construction of the	planting new trees in
		Ngākoroa Stream	accordance with the
		bridge	proposed ULDMP condition.

Table 8: Summary	of arboricultura	I effects and mitigations p	roposed
------------------	------------------	-----------------------------	---------

	Protected trees on the road reserve at Waihoehoe Road West and on the corner of Great South Road	Reconstruction of bridge over the NIMT rail crossing	To be re-assessed at detail design stage, and if retained application of tree protection measures
D3	No trees protected by the district plan identified	-	-
D4	No trees protected by the district plan identified	-	-
D5	Trees outside the Opāheke Sports Park at the western end of the rural road upgrade	Installation of a new stormwater wetland as part of the Project.	The adverse effects of tree removal may be significant due to the size and quality of the trees. Planting new trees as part of the UDLMP recommended as a condition on the designation will however mitigate the effects of this tree removal
	Trees in the road reserve adjacent to Ponga Road	-	Planting within new roadside berms within the new road layout.

The AEE advises that Tree Management Plans will be prepared for NoRs D1, D2 and D5, in order to "*identify the existing trees protected under the District Plan, confirm the construction methods and impacts on each tree and detail methods for all work within the rootzone of trees that will be retained*". To this effect, SGA proposed conditions for NoRs D2 and D5 requiring a Tree Management Plan to be prepared and submitted to the council alongside an OPW<sup>53</sup>.

The AEE advises that a "Tree Management Plan will be developed prior to construction to identify the existing trees protected under the District Plan, confirm the construction methods and impacts on each tree and detail methods for all work within the rootzone of trees that will be retained". This is proposed within the conditions set put forth by SGA for NoRs D2 and D5.

## Submissions and local board views

No submissions were received relating to arboricultural effects.

**The Papakura Local Board view** seek that 'the applicant be required to replace or replant any existing vegetation removed to align with the board's Urban Ngahere project'.

#### Specialist Assessment

Arboricultural effects have been assessed by Mr Gavin Donaldson, Senior Arborist, Auckland Council, in a memo dated 9<sup>th</sup> June 2021, which is provided in Appendix 1 to this report.

<sup>&</sup>lt;sup>53</sup> NoR D2 conditions 6 and 26 and Nor D5 conditions 6 and 23, as notified

Mr Donaldson advises that whilst the RA has offered to undertake replanting as mitigation through the ULDMP, an approach to remediate the impacts of tree removals is preferred. Mr Donaldson is concerned with the potential residual adverse effects from a mitigation approach which would result in lost potential environmental benefits relating to eco-system services of less soil-erosion protection, stormwater reduction, wildlife habitat and sequestered carbon.

In particular, Mr Donaldson considers that the remedial planting undertaken for the Project needs to "match or exceed the value of total stored carbon' provided by existing tree assets. Mr Donaldson considers this outcome to align with the following documents, which seek to achieve carbon neutrality by 2050:

- Low Carbon Strategic Action Plan prepared by Auckland Council
- Climate Change Response (Zero Carbon) Amendment Act 2019

These concerns were put to SGA in the council's first further information request, specifically whether proposed replanting will include a calculation for replacing the ecosystem services including sequestered carbon loss that will result from the proposed tree removals. In response, SGA advised that rather than being calculated at this time, this would be considered at the detailed design stage (10 - 20 years from now) when regional resource consents are sought for replanting works. To this effect, SGA have proposed an additional Tree Management Plan condition:

c) The Tree Management Plan shall:

(iii) demonstrate how the tree management measures (outlined in A - C above) are consistent with conditions of any resource consents granted for the project in relation to managing construction effects on trees.

Mr Donaldson does not support the proposed amendment put forth by the SGA. In Mr Donaldson's view, the condition as the effect of specifically excluding the need for a future TMP and OPW to address future environmental benefits that trees provide. In addition, Mr Donaldson notes that in 10 - 20 years' time, the loss of ecosystem services and sequestered carbon will be a more pressing concern and/or legal requirement.

## Planning assessment

We understanding the key matters to be:

- Provision for the TMP to remedy or mitigate effects on trees;
- Carbon sequestration effects through construction and replanting;
- Timing of preparation of the TMP; and
- Replace/replant any vegetation removed, to align with the Papakura Local Board's Urban Ngahere project.

We have reviewed the application and Mr Donaldson's specialist assessment. We agree with Mr Donaldson insofar as that the Project should seek to remediate any adverse effects associated with tree removals. However, we note that the TMP is required to demonstrate how the design and location of the Project works has avoided, remedied or mitigated any effects on trees listed in Schedules <del>3</del> to the conditions. We consider that this will provide an appropriate framework requiring effects to be remediated or avoided where possible.

In respect of carbon sequestration, we agree that the Project should make specific reference to environmental benefits of carbon being stored or sequestered in trees, and the need to avoid, remedy or mitigate such effects through replacement planting for the Project. To this effect we support the following amendment to the ULDMP condition relating to replacement planting:

# Restoration planting which remedies the loss of ecosystem services provided by vegetation identified for removal, including the replacement of planting that fails to establish.

In respect of the timing of a Tree Management Plan at the time of detailed design rather than alongside the NoRs before, we agree with the approach put forth by the SGA. The preparation of a TMP at the time of detailed design enables tree the holistic consideration of tree removal effects of those trees protected under the district plan, and those protected under the regional plan that require regional consents for their removal.

In relation to Papakura Local Board views, we support the SGA approach, which is to replace/replant vegetation protected or scheduled by the AUP district plan provisions. However, we consider that restoration planting should remedy any lost ecosystem services provided by vegetation identified for removal (discussed in section 4.4.6 in relation to ecological effects). In addition, we note SGA's assessment of the Project against the Auckland's Urban Ngahere (Forest) Strategy in section 41.4 of the AEE. This finds that the Project will result in an increase in vegetation, arising from street tree planting. We agree with this assessment.

Based on the advice provided by Mr Donaldson, the reporting planners consider that the adverse effects on arboriculture can be adequately remedied or mitigated, subject to an amended set of conditions being imposed for NoR D2 – D5, in conjunction with regional consents being obtained during detailed design of the Project. The amendments associated with this recommendation are set out in Appendix 5 to this report.

## 4.4.9 Open space and community facilities effects

## **Application**

Effects on public open spaces are addressed at various points of the AEE, particularly in sections 16.11, 23.11, 30.11 and 37.22 of the AEE which relate to community effects.

## **Submissions**

Submissions have been received in relation to the following matters:

• Access to the Drury and District Rugby Football and Recreational club facilities at Tui Street (NoR D2).

Submission D2.18 from The Drury and Districts Rugby Football and Recreation Club seeks a decision that improves access and provision of parking Tui Street, and clearly defines how north and south bound access will be provided to Tui Street.

#### Specialist assessment

Effects on open spaces have been assessed by Mr James Hendra, Consultant Parks Planner, Hendra Planning Limited. Mr Hendra's assessment focusses on the key public open spaces that are potentially affected by the Project.

Mr Hendra raises concerns on the following matters in particular:

- Opāheke Reserve: vehicle access during construction
- Drury Domain: Left in and left out vehicle access;
- Blue-Green Network more specificity in the conditions
- Pre-construction conditions / communication with the council

In relation to Opāheke reserve, Mr Hendra is primarily concerned with maintaining adequate vehicle access to/from Opāheke Road during construction and operation. Mr Hendra considers that the Project could affect vehicle access by:

- The Concept Plan prepared for Opāheke Reserve identifies two vehicle access points into the reserve, being the existing access and a new access point further north to support development of the northern section of the reserve. The indicative design drawings for the Project do not identify a tie-in to support the northern vehicle crossing sought in the Concept Plan. Mr Hendra recommends a condition requiring this vehicle crossing to be provided for in the design of Opāheke Road.
- Construction of Opāheke Road may affect access into Opāheke Reserve. In Mr Hendra's view, this would have 'significant community and recreational effects if full access during times of peak demand (weekend sports and weeknight training) is not provided'. The CTMP condition<sup>54</sup> requires methods to be identified to maintain vehicle access to property where practicable, or to be provide alternative access arrangements when it will not be. However, Mr Hendra considers that given the importance of access to Opāheke Reserve (and public open spaces generally) for recreational and community functions, the CTMP should make specific reference to maintaining access to open space during construction. Mr Collins supports this recommendation from a transport perspective.

<sup>&</sup>lt;sup>54</sup> NoR D5 condition 17, as notified

In relation to the Drury Domain, Mr Hendra is concerned with the construction and operational effects on vehicle access to/from the Drury Domain from Tui Street. As outlined in section 4.3.5.1 of this report in relation to transport effects, access to Tui Street is proposed to be relocated to Great South Road and limited to left turn in/out movements. Mr Hendra recommends a condition requiring right-hand turning into Drury Domain to be considered in consultation with council In addition to operational effects, Mr Hendra is concerned with maintaining vehicle access to the Drury Domain during construction of the Project, in order to manage effects on existing recreational and community facilities. As with NoR D5 in relation to Opāheke Reserve, Mr Hendra recommends that the CTMP condition for NoR D2<sup>55</sup> make specific reference to open space.

The Blue-Green Network is identified in the Drury-Opāheke Structure Plan to encompass the natural elements of the area including rivers, floodplains, the coastal environment, areas of indigenous biodiversity and ecological significant and the parks and reserved. Mr Hendra highlights that the Blue-Green Network is referenced frequently in the AEE, ALVE and UDFE, and Ecology Report, but is not referenced in the ULDMP conditions across the NoRs. SGA in the further information response consider that the elements of the Blue-Green Network are indirectly referenced in the ULDMP conditions. However, whilst Mr Hendra considers that the ULDMP does not make sufficient regard to the 'proposed natural environment' envisaged by the Blue-Green Network, and considers that condition (c)(i) of the ULDMP conditions be amended to include reference to the proposed natural environment.

In relation to consultation with the council, Mr Hendra notes that the pre-construction conditions proposed across the Project do not require consultation with Auckland Council (Parks) in respect of parks. Mr Hendra notes that involvement of Auckland Council (Parks) is important to ensure that matters which directly affect access, operational matters and environmental effects at Parks land are appropriately considered prior to design and construction decisions being finalised and the project proceeding to OPW and construction stages. Mr Hendra recommends that the SCMP conditions across the NoRs requires the SCMP prepare for each stage of work to be submitted to Auckland Council (Parks) forty working days prior to the start of construction for a stage of works.

## Planning Assessment

We understand the key matters to be:

- Opāheke Reserve: vehicle access during construction;
- Drury Domain: Left in and left out vehicle access; and
- Blue-Green Network more specificity in the conditions.

<sup>&</sup>lt;sup>55</sup> NoR D2 condition 17, as notified

In relation to vehicle access Opāheke Reserve, based on the advice of Mr Hendra and Mr Collins, we consider that this matter should be addressed by the CTMP conditions. Whilst we acknowledge that the CTMP condition<sup>56</sup> is required to identify methods to maintained vehicle access to property where practicable (and provide alternative access when it will not be), we consider that this could be strengthened by referencing 'public and private' vehicle access<sup>57</sup>, and requiring a consideration of effects on vehicular and pedestrian traffic near open spaces<sup>58</sup>.

In relation to access to the Drury Domain through Tui Street, we have addressed this in section 4.4.1 of this report in relation to transport effects.

In relation to the Blue-Green Network, we consider that the ULDMP conditions as notified provide for most of the elements identified in this network in the Drury Opāheke Structure Plan. However, we recommend that the ULDMP conditions are strengthened by making specific references to ecological linkages identified in Drury Opāheke Structure Plan.

Based on the advice provided by Mr Hendra, the reporting planners consider that the adverse effects of the Project on open spaces and community facilities avoided, remedied or mitigated, subject to an amended set of conditions being imposed for NoR D2 – D5. The amendments associated with this recommendation are set out in Appendix 5 to this report.

#### 4.4.10 Air quality effects

#### **Application**

Air quality effects arising from construction are addressed generally in relation to the construction methodology in section 4.4.5 of the AEE. The AEE advises that suitable dust management measures will be implemented in accordance with the 'Construction Environmental Management Plan' ('**CEMP**') for each Project and are anticipated to include:

- Water carts to minimise dust during earthworks
- Covered trucks hauling material onto and off site
- Mulching and top soiling of exposed earthworks

The requirement for a CEMP to be prepared prior to construction for any stage of the project is outlined in the conditions set proposed by SGA for each NoR<sup>59</sup>. Within these conditions, clause (a)(b) requires the CEMP to set out management methods for avoiding, remedying or mitigating adverse effects from dust.

Operational air quality effects arising from the ongoing use of the roads following construction are not addressed in the AEE.

<sup>&</sup>lt;sup>56</sup> NoR D2 Condition 18, NoR D3 – D5 Condition 17, as notified

<sup>&</sup>lt;sup>57</sup> CTMP condition clause (c)(vi) in our recommended conditions.

<sup>&</sup>lt;sup>58</sup> CTMP condition clause (c)(iii)

<sup>&</sup>lt;sup>59</sup> NoR D2 Condition 14, NoR D3 – D5 condition 13

# Submissions

**Submission D3.7 from Kiwon and Kihae Pak** relates to land at 26A Fielding Road, Drury, and seeks compensation for the noise and dust from earthworks associated with construction of NoR D3.

**Submission D5.7 from A F McMaster & K P McMaster** relates to land at 223 Opāheke Road, Opāheke and seeks that the council impose conditions on NoR D5 requiring dust and pollution control. The submitter considers that they will experience significant disturbance during construction phase works from noise including from dust, and increased pollution from airborne dust road pollutants during operation of NoR D5.

## Specialist Assessment

Air quality effects have been assessed by Mr Paul Crimmins, Senior Specialist - Contamination, Air & Noise, Auckland Council in a memo dated 26 July 2021, which is provided in as Appendix 1 to this report.

Mr Crimmins is supportive of the approach and conditions to construction air quality outlined by SGA. Mr Crimmins advises that the Good Practice Guide for Assessing and Managing Dust (Ministry for the Environment, 2016) outlines that dust from construction activities is predominantly of a larger particle size that is likely to cause nuisance effects such as soiling surfaces. Mr Crimmins considers that potential dust-related effects arising from construction can be appropriately managed through:

- The measures required to be undertaken in the CEMP to ensure that dust is controlled
- The ongoing application of Standards E14.6.1.1 within Chapter 14 Air Quality of the AUP(OP). In particular, Mr Crimmins highlights Standard E14.6.1.1(2), which requires that there is 'no offensive or objectionable' dust effects beyond the works boundaries. Mr Crimmins notes that the AUP(OP) text here is consistent with Ministry for the Environment's practice guide discussed above.

In relation to operational air quality, Mr Crimmins has provided comment in relation to submission D5.7, which raises concerns regarding emissions from the upgraded Opāheke Road (NoR D5). Mr Crimmins considers that the vehicle exhaust emissions from vehicles using the proposed new and upgraded roads are not likely to lead to human health effects. Mr Crimmins also notes that vehicle exhaust emissions from the AUP<sup>60</sup> and only regulated at a national level.

No amendments to the conditions or modifications to the designation are sought by Mr Crimmins.

<sup>&</sup>lt;sup>60</sup> Under Rule R14.4.1(A114)

# Planning Assessment

Based on the advice of Mr Crimmins, the reporting planners consider that the adverse effects on air quality arising from the Project can be adequately avoided, remedied or mitigated through the following framework of provisions:

- Condition 13(b)(v)<sup>61</sup> requiring the CEMP to be prepared to set out how effects associated with dust will be avoided, remedied or mitigated; and
- The provisions of Chapter E14 Air Quality in respect of both construction and operational air quality effects. We note that Chapter E14 provisions are drafted in respect of the council's regional functions under s31 RMA and regional plan under s77 RMA, and as such will continue to apply to the Project as and when the NoRs are confirmed.

No modifications to the to the designation conditions or spatial extent are proposed in relation to air quality effects.

## 4.4.11 Property, land use, business and other effects

## **Application**

Property, land use and business effects are addressed in sections 16.12, 23.12, 30.12 and 37.12 of the AEE. The AEE notes that the NoRs have sought to 'reduce potential adverse effects on existing private properties and businesses through alignment and project design, where practicable'. However, the Project will result in impacts on private properties, which are summarised in Table 10 below.

NoR	No.	of	properties	Land uses affected
	directly affected		ected	
D2	60			Private farmland
				Rural based businesses on Jesmond Road
				Drury Sports Complex
				Light industrial and commercial business within the Drury industrial area
				and Drury Village
				Auranga Development, currently under construction
				Land subject to private plan changes – PC48, PC49, PC50 and PC61 –
				currently before the council
D3	33			Majority is private farmland.
				Includes horticultural land uses and a business, with frontage to
				Waihoehoe Road
				Land subject to private plan changes – PC48, PC49 and PC50 – currently
				before the council
D4	30			Rural residential land uses, with the majority of land within the proposed
				designation boundary being private farmland
				Rural and industrial businesses

## Table 10: Summary of land uses affected by the NoRs, as set out in the AEE

<sup>&</sup>lt;sup>61</sup> NoR D2 reference

		The Waipokapu Stream esplanade reserve
		Land subject to private plan change PC50, currently before the council
D5	60	Private farmland within the proposed designation boundary of the Ponga
		and Opāheke Road Rural Upgrade sections
		Urban residential sites within the Opāheke Road Urban Upgrade section
		Opāheke Reserve passive recreation area
		Rural based businesses at 201 and 22 Opāheke Road
		Counties Power Substation at 9 Ponga Road

The AEE identifies pre-construction, construction and post construction effects for each NoR. These are relatively uniform across the NoRs, and are therefore summarised generally below:

 Pre-construction effects: Prior to Project works, the proposed designation will not preclude the continued use of any directly affected properties. However, any work within designated land is restricted under s176(1)(b) RMA. It is likely urban development will occur in greenfield areas adjacent to or within the proposed designation before the future arterials are required. AT has sought to work with landowners and developers through the Project development, and will continue to do so under the process in section 176(1)(b).

As a mitigation measure, the SGA propose that a Project website (or equivalent virtual information source) will be set up with information on the Project.

Construction effects: the SGA advise that if private property is only required for temporary
occupation, it will be leased. This may lead to effects including 'disruption to farm activities
and business, temporary loss of grazing pasture, stock-proof fencing, disruption to access,
changes to driveway gradient, loss of vegetation and temporarily affected amenity'.

A number of mitigation measures are proposed by the SGA through the proposed conditions to the NoRs:

- Implementation of a SCMP to identify how the public and stakeholders will be communicated with through the construction works, including determining adequate notice periods for construction, informing parties of the expected timing duration and stating of works and regular updating or progress, and providing feedback, inquiries and complaints during the construction process;
- Implementation of a CTMP to manage construction traffic, including methods to maintain vehicle access to property and/or private roads where practicable, or to provide alternative access arrangements, and to communicate traffic management measures to affected parties;
- Implementation of a CNVMP to provide a framework for developing and implementing the BPO to prevent and minimise effects of noise and vibration. This includes methods to communicate and engage with nearby residents and stakeholders, and minimise construction disruption for affected parties.
- Implementation of an overall CEMP to manage potential construction effects.

- Post-construction effects: the SGA advise that 'land required for the permanent work will be purchased and following the review of the designation boundary on completion of the works'. Land no longer required for permanent works will be reinstated in coordination with directly affected landowners or occupiers. This includes:
  - Reinstatement of construction areas and reintegrating with the surrounding landform;
  - · Reinstatement of driveways, accessways, fences and gardens; and
  - Integration of batters and cut/fill slopes with the landscape.

## Submissions

Submissions have been received on the following matters:

- General relief to decline the NoRs, and compensation requests (Project-wide);
- Further information, engagement and consultation on the Project (Project-wide);
- Effects on specific properties identified by submitters (Project-wide);
- Impose shorter lapse dates for the Project (NoR D2 and D3); and
- Effects on infrastructure (Project-wide)

Where submissions have raised matter specific to a topic area, such as transport (e.g. vehicle access or construction noise and vibration), these have been assessed in relation to the relevant topic area above. These are:

- Spatial extent and timely removal of the designation (refer section 4.4.4 Urban design effects)
- Effects on vehicle access (refer section 4.4.1 Transport effects)
- Construction noise and vibration effects (refer section 4.4.2 Construction noise and vibration effects)

**Submissions D2.1 from Robert Sun and D2.2 from Clive Mackay** seek compensation from AT for the loss of land subject to the proposed designation NoR D2. Submission D2.1 relates to 141 Jesmond Road, and notes that the property is very small and therefore any loss in land will make it difficult to use. Submission D2.2 relates to land at 27 and 2/27 Norrie Road, Drury, currently used for a commercial purpose, and seeks to explore opportunities to negotiate to swap/trade land alongside Norrie Road (outside of the designation) as compensation.

Submissions D2.3 from Bruce Stuart-Menteath, D2.9, D3.5, D4.4 and D5.5 from Lynette Erceg, D2.14 from Howard Sutton, D2.10 from Gleeson Contractors Limited, D2.21 from Harnett Orchards Ltd, D3.6 from Jason Simcox, D4.10 from Ken and Aaron Davidson, D5.1 from Cynthia Paterson, D5.2 from Harvey Paltridge, D5.6 from Hayes Family Trust, D5.7 from A F and K P McMaster and D5.9 from Aaron Abercrombie are concerned generally with the effect of the NoRs on their respective properties:

- Submission D2.3 relates to a landholding on Jesmond Road (not specified). The submitter considers that State Highway 22 should be the natural option for an arterial route through the area, and therefore the scale of the Jesmond Road corridor is unnecessary. The submitter considers that the proposed works will devalue the properties of existing residents, and that compulsory acquisition of private property may not result in fair compensation. The submitter also notes that the Project results in the loss of quality rural soils for agricultural and horticultural purposes, and that the proposed works are contrary to the council's policies on climate change.
- Submissions D2.9, D3.5, D4.9 and D5.5 relate to 198 Ponga Road, and seek to 'decline the application or approve it in a modified form that would avoid adverse effects on' their property.
- Submission D2.10 relates to land at 69 Creek Road. The submitter is concerned with extent
  of NoR D2, they advise applies to ½ of the property, and the effect of this extent on long
  term development plans. The submitter is also concerned with disruption and disturbance
  during construction, and potential noise, vibration, light spill and traffic effects during
  operation of the NoR.
- Submission D2.14 relates to land at 232 Great South Road, Drury. The submitter seeks
  that any land not used should be returned to the present owner, and notes that the property
  has been in the submitter's family for generations. The entirety of this site (bounded by
  Great South Road, Waihoehoe Road and Tui Street) is proposed to be designated, with a
  substantial proportion required for permanent elements of the designation, including the
  realigned Tui Street, the widened Waihoehoe Road (West) corridor, and associated fill
  batter.
- Submission D2.21 relates to land at 64 Jesmond Road, Drury, and is concerned with the
  extent of consultation undertaken to date. The submitter cites disruptions and costs to their
  existing business, café and garden centre and dwellings on the site, including vehicle
  access, protection of existing mature trees, security of the property, stormwater
  management, effects on utilities including plans for future utilised, and compensation for
  loss of amenity and costs incurred.
- Submission D3.6 relates to land at 168 Waihoehoe Road, and seeks to change the designation area so it won't disrupt the family living and building structure on the site.
- Submission D4.10 relates to two sites; 168 Walker Road, Opāheke and 70 Hunua Road, Papakura. NoR D4 applies in part to both properties. The submitter advises that 168 Walker Road is in agricultural pastoral use, whilst 70 Hunua Road accommodates 13,000m<sup>2</sup> of industrial buildings, accommodating 4 businesses and 80 staff. For both sites, the submitter is concerned with loss of land:
  - For 168 Walker Road, the submitter seeks an equitable land take on either side of the future arterial, and are also concerned that the AEE indicates a Light Industrial zone for this site (at page 349).

- For 70 Hunua Road, they seek confirmation of the footprint of any land take from the site. This is because the proposed designation boundary currently abuts parking spaces on the site approved through resource consent<sup>62</sup>. The submitter is concerned that as a result of the designation they will lose access, parking and manoeuvring areas on the site. The submitter seeks that NoR D4 be realigned away from their site offices, and notes that the opposite site, being Lot 1 Deposited Plan 204170, contains landscaped areas, and therefore could accommodate the designation extent with less impacts.
- Submission D5.1 relates to land at 215A Ponga Road, Opāheke. The submitter seeks that consideration is given to not acquiring the full amount of land. The indicative design drawings for NoR D5 indicate a wetland (Ponga Wetland 2) over this site. In the event that the land subject to the proposed designation is taken, the submitter seeks full market compensation for the value of the land being acquired, the project loss of income from the rental property on their site, and costs associated with redesigning a consented building platform on their site (or costs of having to relocate to another dwelling).
- Submission D5.2 relates to land at 56 Opāheke Road, Opāheke. The submitter seeks that AT refrain from any use of their property prior to, during and after the proposed period of construction. If the property is used, the submitter seeks compensation for loss of rental income, and the repair of any damage to stormwater pipes or outlets, driveway, retention tanks, landscaping, water pipes and other such elements within the site. The submitter notes that the Project would inhibit the use of their property for securely parking their personal and trade vehicle.
- Submission D5.6 relates to land at 174 Opāheke Road, Opāheke, and seeks that their land be excluded from the NoR and an alternative route identified. The submitter considers the NoR together with the additional setback required imposes an unjustified planning blight on their property.
- Submission D5.7 relates to land at 223 Opāheke Road. The submitter seeks that council either declines the proposal in its current form, or imposes conditions in relation to noise protection, dust and pollution control, suitable and safe clearance distances, and requiring any land taken to be at fair market value and allow for any loss in land value, amenity and long-term development potential of the property.
- Submission D5.9 relates to land at 131 Opāheke Road, Opāheke. This land located within the Bellfield SHA and is zoned Business – Neighbourhood Centre. The submitter is concerned about the effects of the proposed roundabout on their site, noting the importance of the future Neighbourhood Centre on their site in providing amenity to the Bellfield Estate subdivision.

**Submission D2.11 from Lomai Properties Ltd** supports the NoR and seeks ongoing engagement with the RA throughout the project, and at OPW stage, particularly for traffic noise and vibration.

88

<sup>62</sup> R/LUC/2013/4289

Submissions D2.10 from Gleeson Contractors Limited, D2.22 from Katherine de Courcy, Greg Smith and Robert Smith, D3.4 from Gail Spencer and D5.6 from Hayes Family Trust seek shorter lapse dates for the Project. Submission D2.22 seeks that the 15 year lapse date for NoR D2 be shortened, and considers that upgrades to Jesmond Road should be done before any more development occurs. Submission D3.4 relates to land at 272 Waihoehoe Road, Drury, and seeks that the NoR D3 lapse date be shortened from 15 to 5 years. The submitters consider that lapse date would result in significant uncertainty and associated personal and economic strain. Submission D5.6 notes that the extended date of 20 years for NoR D5 imposes significant, and unjustified uncertainty, and compromises the submitter's ability to develop or subdivide their property now and for a considerable period in the future.

**Submissions D2.16, D3.10, D4.9 and D5.10 from Firstgas Limited** seek that 'if approved, a framework for both enabling and protecting the gas transmission network (including ancillary equipment) is established. Firstgas notes such a framework is generally provided for in the Application'.

#### Specialist Assessment

No specialist assessment has been sought for property, land use, business and other effects.

#### Planning Assessment

Our planning assessment is focussed on the following matters:

- Spatial extent of the designations;
- General relief to decline the NoRs, and compensation requests;
- Ongoing consultation and engagement with affected parties;
- Lapse dates;
- Effects on specific properties identified by submitters; and
- Effects on network utilities (Firstgas submission).

## Spatial extent of the designation

The spatial extent of the designation has been discussed in section 4.4.3 of this report. It is further discussed in relation to the designation extents over specific properties below.

## General relief to decline the NoR

In relation to submissions requesting to decline the NoRs, we consider that SGA has adequately demonstrated the need for the Project and in particular NoR D2 to which the submissions relate to in particular. This is outlined generally in section 4.10 of this report and explored more specifically in in section 41.3 (p. 539) of the AEE. In relation to compensation requests, we note that this is a matter for AT to address during the detailed design of the NoRs, in accordance with processes under the Public Works Act 1981. In our view, the amendments to the SCMP conditions we have proposed below will enable affected parties to have meaningful input into the detailed design of the Project.

In relation to submissions on consultation and engagement on the Project, we note that the SGA proposes conditions requiring a SCMP to be prepared prior to Project works commencing. Whilst we consider this goes some way to mitigating the effects on affected landowners and occupiers, in our view the SCMP does not provide for meaningful consultation with such parties. Rather, the SCMP has the express purpose of informing the public and stakeholders:

The objective of the SCMP is to identify how the public and stakeholders (including directly affected and adjacent owners and occupiers of land) will be communicated with throughout the Construction Works.<sup>63</sup>

Given the level of uncertainty on the detailed design of the Project, and therefore the potential effects on affected landowners or occupiers, we consider that the SCMP provide for consultation and engagement, rather than communication, with the public and stakeholders. To this effect, we support amending the conditions to instead require a Stakeholder Engagement and Communications Management Plan ('**SECMP**'), outlining how the public and stakeholders will be engaged and communicated with. We also support greater detail in the SECMP as to what stakeholders should be consulted with for the Project.

#### Lapse dates

In relation to the lapse date, we have assessed the reasons given by SGA in support of the proposed extended lapse dates as follows. A lapse period of 15 years until 2036 is proposed by the SGA for NoR D2 and D3 as they are predicted to be implemented in the FULSS first decade of development, by 2028. We agree with this assessment, and consider a 15 year lapse date for NoR D2 and D3 to be appropriate.

A lapse date of 20 years until 2041 is proposed by the SGA for NoR D4 and D5, as they are predicted to be implemented within the second decade (2028 – 2038) or third decade (2038 – 2048) of development. We do not agree with a 20 years lapse date, as the current FULSS sequencing provides for the release of the land serviced by NoR D4 and D5 by between 2028 – 2032. In addition, some land within this sequencing is subject to private plan changes PC48, PC49 and PC50, which seek to undertake and complete land development earlier than the FULSS sequencing.

Having considered the reasons provided by SGA for the lapse periods and balancing them against the potential prejudicial effects to directly affected property owners, we support a shorter lapse date of 15 years for NoR D4 and D5. We consider that a longer (20 year) lapse period for NoR D4 and D5 introduces greater uncertainty for affected landowners and occupiers, and is not necessary in order to implement the NoRs in concert with the anticipated urban development under the current FULSS sequencing. We note that should AT require additional time to implement the NoRs, s184(2) of the RMA provides RA's with the opportunity to apply for an extension to the lapse period. This would be granted by council if it was satisfied that substantial progress or effort had been made towards giving effect to the designation and was continuing to be made.

<sup>&</sup>lt;sup>63</sup> NoR D2 Condition 15, NoR D3 – D5 Condition 14

Our conclusion on the appropriateness of the lapse date for NoR D4 and D5 is subject to the requiring authority providing further information at the hearing to support the reasons why an additional 5 years is required.

#### Effects on specific properties identified in submissions

In relation to effects on specific properties, we generally consider that SGA has demonstrated reasonable necessity for the Project and that adequate consideration has been given to alternative sites, routes or methods (refer to sections 4.8 and 4.9 of this report). However the exception is in relation to NoR D4, where we consider the designation boundaries should be refined to avoid effects on identified wetlands.

In addition, we consider that the CEMP, CTMP, CNVMP and SECMP conditions, as proposed to be amended in Appendix 5 to this report, provide a robust framework for mitigation of adverse effects and consultation with directly affected parties when the detailed design of the Project has been confirmed. Table 11 below records the position of the reporting planners on these submissions. Unless specified in Table 11, we consider that effects on landowners can be appropriately managed through the conditions, subject to amendments recommended by the reporting planners set out in Appendix 5 to this report.

Sub #	Property	Effect of designation	Reporting planners' assessment
D2.3	Jesmond Road (not specified) 69 Creek Street	- NoR D2 extends over a large section of this site. The indicative	Refer to our comments on 64 Jesmond Road below. In our view the SGA has demonstrated that there is reasonable need for the Bremner
		design drawings <sup>64</sup> identify a site compound and bridge construction area (for the Bremner Road bridge over SH1) in this location.	Road FTN Upgrade and sufficiently considered alternative routes. However, we note that the site compound and bridge construction area has not been specifically addressed in the AEE or assessment of alternatives. We suggest that the SGA provide further information on this matter. The construction and operational effects on the balance of the property can in our view be managed through our amended set of conditions.
D2.14	232 Great South Road	NoR D2 extends over the entire property. The indicative design drawings <sup>65</sup> show permanent aspects of the designation on this site.	The SGA has adequately explored alternatives, and that the designation extent in this location is necessary to achieve the Project objectives and to manage adverse effects.

<sup>&</sup>lt;sup>64</sup> SGA-DRG-STH-004-CI-2103, NoR D2, Volume 3 – Indicative Design Drawings

<sup>&</sup>lt;sup>65</sup> SGA-DRG-STH-004-CI-3101, NoR D2, Volume 3 – Indicative Design Drawings

Sub #	Property	Effect of designation	Reporting planners' assessment
D2.14	64 Jesmond	The indicative design drawings <sup>66</sup>	In our view, the Jesmond Road FTN
	Road	show that permanent elements of	Upgrade Section is required and that the
		NoR D2 on this property are limited	SGA has sufficiently considered
		to cut and fill batter	alternative routes for this corridor. This is
			outlined section 15.1 of the AEE.
			Construction effects can be managed
			through the preparation of relevant
			management plans.
D3.6	168	NoR D3 extends over the frontage	In our view, the SGA has sufficiently
	Waihoehoe	of the site. The indicative design	demonstrated the need for NoR D3 and
	Road	drawings <sup>67</sup> show part of the road	that alternative routes have been
		corridor, as well as cut and fill batter	considered. There is some flexibility in the
		within the property boundaries.	proposed NoR, and therefore the detailed
			design could avoid effects on the recent
			improvements to the property raised by the
			submitter. In the event that implementing
			the NoR requires the demolition of these
			improvements, compensation can be
			determined under the Public Works Act
<b>D</b> 0.0	400 Damas	NoD D2 automate areas that for stars	1981.
D2.9,	168 Ponga Road <sup>68</sup>	NoR D3 extends over the frontage	In our the SGA has sufficiently demonstrated the need for NoR D4 in this
D3.5,	Road	of this property. The indicative	
D4.5, D5.5		design drawings <sup>69</sup> identify a small	location, and that alternative routes have been considered. The actual intrusion of
D5.5		amount of fill batter on the property.	
			the indicative works on the property is small, and can be refined through the
			detailed design of the corridor.
D4.10	168 Walker	NoR D3 extends over this property.	In our view, the majority of the designation
104.10	Road	The indicative design drawings <sup>70</sup>	extent over this site is to accommodate the
		show a wetland in addition to the	proposed wetland. It is unlikely that an
		road corridor as permanent	equal land take could be achieved whilst
		elements on this property.	providing for a wetland in this general
			location.
	1		

<sup>&</sup>lt;sup>66</sup> SGA-DRG-STH-04-CI-1101 and SGA-DRG-STH-04-CI-1102, NoR D2, Volume 3 – Indicative Design Drawings

<sup>&</sup>lt;sup>67</sup> SGA-DRG-STH-004-CI-4101, NoR D3, Volume 3 – Indicative Design Drawings

<sup>&</sup>lt;sup>68</sup> Identified as 174 Ponga Road on the AUP maps

<sup>&</sup>lt;sup>69</sup> SGA-DRG-STH-004-CI-8102, NoR D5, Volume 3 – Indicative Design Drawings

<sup>&</sup>lt;sup>70</sup> SGA-DRG-STH-004-CI-5102, NoR D4, Volume 3 – Indicative Design Drawings

D4.1070HunuaNoR D4 extends over the front of the site. The indicative design drawings <sup>71</sup> show permanent elements of NoR D4, which includeThe Drury-Opāheke Structure Plan identifies this land as being Heavy Industry, consistent with the zoning sought by the submitter. However the rezoning of land is beyond the scope of this Project, and will occur through future plan change processesD4.1070Hunua RoadNoR D4 extends over the front of the site. The indicative design drawings <sup>71</sup> show permanent elements of NoR D4, which includeWe agree with the submitter's concerns, and have recommended a condition to all NoRs requiring consultation with directly affected landowners to mitigate effects on	Sub #	Property	Effect of designation	Reporting planners' assessment
D4.1070HunuaNoR D4 extends over the front of the site. The indicative design drawings71 show permanent elements of NoR D4, which include the road corridor (including approach lanes to the Hunua RoadWe agree with the submitter's concerns, we argore with the submitter's concerns, and have recommended a condition to all of changes to the alignment to be explored during detailed design.D5.1215A Ponga RoadNoR D5 extends over the site's frontage to Ponga Road. The indicative design drawings72 show fill batter.We consider the designation extent to be necessary to construct the permanent indicative design drawings72 show fill batter close to/over the existing house at the Ponga Road / Jack Paterson Road intersection, a bridge over the Mangapu Stream and a wetland (Ponga Wetland 2).The NoR D4 footprint extends beyond permanent works to apply to the entirety of the house referenced by the submitter. This appears to provide for the land containing the dwelling to be taken at the detailed design at a ransparent approach to this future land containing the dwelling to be taken at the detailed design stage. We support this as a transparent approach to this future land containing the dwelling to be taken at the detailed design stage. We support this as a transparent approach to this future land containing the dwelling to be taken at the detailed design stage. We support this as a transparent approach to this future land compensation matters raised by the submitter can be determined at the detailed design stage in accordance with				In relation to the future zoning of this site,
D4.1070Hunua RoadNoR D4 extends over the front of the site. The indicative design drawings <sup>71</sup> show permanent elements of NoR D4, which include approach lanes to the Hunua Road/Boundary Road intersection and fill batter.We agree with the submitter's concerns, and have recommended a condition to all NoRs requiring consultation with directly affected landowners to mitigate effects on vehicle access, parking and manoeuvring. The NoR footprint is flexible enough to allow for changes to the alignment to be explored during detailed design.D5.1215A Ponga RoadNoR D5 extends over the site's fontage to Ponga Road. The indicative design drawings <sup>72</sup> show fill batter close to/over the existing house at the Ponga Road / Jack Paterson Road intersection, and a wetland (Ponga Wetland 2).We consider the design drawings.D5.256 Opäheke RoadNoR D5 extends over the frontage of this property. Indicative design of this property. Indicative design				The Drury-Opāheke Structure Plan
D4.1070Hunua RoadNoR D4 extends over the front of the site. The indicative design drawings <sup>71</sup> show permanent elements of NoR D4, which include approach lanes to the Hunua Road/Boundary Road intersection and fill batter.We agree with the submitter's concerns, and have recommended a condition to all NoRs requiring consultation with directly affected landowners to mitigate effects on vehicle access, parking and manoeuvring. The NoR footprint is flexible enough to allow for changes to the alignment to be explored during detailed design.D5.1215A Ponga RoadNoR D5 extends over the site's frontage to Ponga Road. The nouse at the Ponga Road / Jack Paterson Road intersection, a bridge over the Mangapu Stream and a wetland (Ponga Wetland 2).The NoR D4 footprint extends beyond the house referenced by the submitter. This appears to provide for the land containing the dwelling to be taken at the detailed design stage. We support this as a transparent approach to this future land requirement.D5.256 Opāheke RoadNoR D5 extends over the frontage of this property. Indicative design of this property. Indicative design drawings <sup>73</sup> show that this is for the replacement and regarding of vehicle access to Opāheke Road.The SGA has demonstrated the need for NoR D5 and has adequately considered atternative routes, sites and methods. Compensation matters raised by the submitter can be determined at the detailed design stage in accordance with				identifies this land as being Heavy
D4.1070Hunua RoadNoR D4 extends over the front of the site. The indicative design drawings <sup>71</sup> show permanent elements of NoR D4, which include the road corridor (including approach lanes to the Hunua Road/Boundary Road intersection) and fill batter.We agree with the submitter's concerns, and have recommended a condition to all Wes requiring consultation with directly affected landowners to mitigate effects on vehicle access, parking and manoeuvring. The NoR footprint is flexible enough to allow for changes to the alignment to be explored during detailed design.D5.1215A Ponga RoadNoR D5 extends over the site's frontage to Ponga Road. The indicative design drawings <sup>72</sup> show fill batter close to/over the existing house at the Ponga Road / Jack Paterson Road intersection, and a wetland (Ponga Wetland 2).The NoR D4 footprint extends beyond permanent works to apply to the entirety of the house referenced by the submitter. This appears to provide for the land containing the dwelling to be taken at the detailed design stage. We support this as a transparent approach to this future land requirement.D5.256 Opāheke RoadNoR D5 extends over the frontage of this property. Indicative design drawings <sup>73</sup> show that this is for the replacement and regarding of vehicle access to Opāheke Road.The SGA has demonstrated the need for NoR D5 and has adequately considered alternative routes, sites and methods. Compensation matters raised by the edtailed design stage in accordance with				Industry, consistent with the zoning sought
D4.1070Hunua RoadNoR D4 extends over the front of the site. The indicative design drawings71 show permanent elements of NoR D4, which include the road corridor (including approach lanes to the Hunua Road/Boundary Road intersection) and fill batter.We agree with the submitter's concerns, and have recommended a condition to all we requiring consultation with directly affected landowners to mitigate effects on vehicle access, parking and manoeuvring. The NoR footprint is flexible enough to allow for changes to the alignment to be explored during detailed design.D5.1215A Ponga RoadNoR D5 extends over the site's frontage to Ponga Road. The indicative design drawings72 show fill batter close to/over the existing house at the Ponga Road / Jack Paterson Road intersection, and a wetland (Ponga Wetland 2).The NoR D4 footprint extends beyond permanent works to apply to the entirety of the house referenced by the submitter. This appears to provide for the land containing the dwelling to be taken at the detailed design stage. We support this as a transparent approach to this future land requirement.D5.256 Opāheke RoadNoR D5 extends over the frontage of this property. Indicative design drawings73 show that this is for the widened road corridor and the replacement and regarding of vehicle access to Opāheke Road.The SGA has demonstrated the need for NoR D5 and has adequately considered alternative routes, sites and methods. Compensation matters raised by the submitter can be determined at the detailed design stage in accordance with				by the submitter. However the rezoning of
D4.1070 RoadHunua RoadNoR D4 extends over the front of the site. The indicative design drawings <sup>71</sup> show permanent elements of NoR D4, which include the road corridor (including approach lanes to the Hunua Road/Boundary Road intersection) and fill batter.We agree with the submitter's concerns, and have recommended a condition to all NoRs requiring consultation with directly affected landowners to mitigate effects on vehicle access, parking and manoeuvring. The NoR footprint is flexible enough to allow for changes to the alignment to be explored during detailed design.D5.1215A Ponga RoadNoR D5 extends over the site's frontage to Ponga Road. The indicative design drawings <sup>72</sup> show fill batter close to/over the existing house at the Ponga Road / Jack Paterson Road intersection, a bridge over the Mangapu Stream and a wetland (Ponga Wetland 2).We consider the design tawings.D5.256 Opäheke RoadNoR D5 extends over the frontage of this property. Indicative design of this property. Indicative design drawings <sup>73</sup> show that this is for the widened road corridor and the replacement and regarding of vehicle access to Opäheke Road.The SGA has demonstrated the need for NoR D5 and has adequately considered alternative routes, sites and methods. Compensation matters raised by the submitter can be determined at the detailed design stage in accordance with				land is beyond the scope of this Project,
D4.1070HunuaNoR D4 extends over the front of the site. The indicative design drawings <sup>71</sup> show permanent elements of NoR D4, which include the road corridor (including approach lanes to the Hunua Road/Boundary Road intersection) and fill batter.We agree with the submitter's concerns, and have recommended a condition to all NoRs requiring consultation with directly affected landowners to mitigate effects on vehicle access, parking and manoeuvring. The NoR footprint is flexible enough to allow for changes to the alignment to be explored during detailed design.D5.1215A Ponga RoadNoR D5 extends over the site's frontage to Ponga Road. The indicative design drawings <sup>72</sup> show fill batter close to/over the existing house at the Ponga Road / Jack Paterson Road intersection, a and a wetland (Ponga Wetland 2).We consider the designation extent to be indicative design drawings.D5.256 Opäheke RoadNoR D5 extends over the frontage of this property. Indicative design drawings <sup>73</sup> show that this is for the widened road corridor and the replacement and regarding of vehicle access to Opäheke Road.The SGA has demonstrated the need for NoR D5 and has adequately considered alternative routes, sites and methods. Compensation matters raised by the submitter can be determined at the detailed design stage in accordance with				and will occur through future plan change
Roadthe site. The indicative design drawings <sup>71</sup> show permanent elements of NoR D4, which include the road corridor (including approach lanes to the Hunua Road/Boundary Road intersection) and fill batter.and have recommended a condition to all NoRs requiring consultation with directly affected landowners to mitigate effects on vehicle access, parking and manoeuvring. The NoR footprint is flexible enough to be allow for changes to the alignment to be explored during detailed design.D5.1215A Ponga RoadNoR D5 extends over the site's frontage to Ponga Road. The indicative design drawings <sup>72</sup> show fill batter close to/over the existing house at the Ponga Road / Jack Paterson Road intersection, a and a wetland (Ponga Wetland 2).We consider the designation extent to be necessary to construct the permanent bridge and wetland elements shown in the indicative design drawings.D5.256 Opāheke RoadNoR D5 extends over the frontage of this property. Indicative design drawings <sup>73</sup> show that this is for the widened road corridor and the replacement and regarding of vehicle access to Opāheke Road.The SGA has dequately considered alternative routes, sites and methods. Compensation matters raised by the submitter can be determined at the detailed design stage in accordance with				processes
D5.1215A Ponga RoadNoR D5 extends over the site's fill batter close to/over the existing and a wetland (Ponga Wetland 2).NoR D4 (avwings 71) and a wetland (Ponga Wetland 2).NoR D4 (avwings 71) affected landowners to mitigate effects on vehicle access, parking and manoeuvring. The NoR footprint is flexible enough to allow for changes to the alignment to be explored during detailed design.D5.1215A Ponga RoadNoR D5 extends over the site's fintage to Ponga Road. The indicative design drawings 72 show fill batter close to/over the existing and a wetland (Ponga Wetland 2).We consider the designation extent to be necessary to construct the permanent bridge and wetland elements shown in the indicative design drawings.D5.256 Opāheke RoadNoR D5 extends over the frontage of this property. Indicative design of this property. Indicati	D4.10	70 Hunua	NoR D4 extends over the front of	We agree with the submitter's concerns,
D5.1215A Ponga RoadNoR D5 extends over the site's frontage to Ponga Road.We consider the designation extent to be explored during detailed design.D5.1215A Ponga RoadNoR D5 extends over the site's frontage to Ponga Road.We consider the designation extent to be necessary to construct the permanent bridge and wetland elements shown in the indicative design drawings <sup>72</sup> show fill batter close to/over the existing house at the Ponga Road / Jack Paterson Road intersection, and a wetland (Ponga Wetland 2).The NoR D4 footprint extends beyond permanent works to apply to the entirety of the house referenced by the submitter. This appears to provide for the land containing the dwelling to be taken at the detailed design stage. We support this as a transparent approach to this fruture land requirement.D5.256 Opāheke RoadNoR D5 extends over the frontage of this property. Indicative design drawings <sup>73</sup> show that this is for the widened road corridor and the replacement and regarding of vehicle access to Opāheke Road.The SGA has adequately considered alternative routes, sites and methods. Compensation matters raised by the submitter can be determined at the detailed design stage in accordance with		Road	the site. The indicative design	and have recommended a condition to all
bitthe road corridor (including approach lanes to the Hunua Road/Boundary Road intersection) and fill batter.vehicle access, parking and manoeuvring. The NoR footprint is flexible enough to allow for changes to the alignment to be explored during detailed design.D5.1215A Ponga RoadNoR D5 extends over the site's frontage to Ponga Road. The indicative design drawings <sup>72</sup> show fill batter close to/over the existing house at the Ponga Road / Jack Paterson Road intersection, a bridge over the Mangapu Stream and a wetland (Ponga Wetland 2).We consider the designation extent to be necessary to construct the permanent bridge and wetland elements shown in the indicative design drawings.D5.256 Opäheke RoadNoR D5 extends over the frontage of this property. Indicative design drawings <sup>73</sup> show that this is for the widened road corridor and the replacement and regarding of vehicle access to Opäheke Road.The SGA has demonstrated the need for NoR D5 and has adequately considered alternative routes, sites and methods. Compensation matters raised by the submitter can be determined at the detailed design stage in accordance with			drawings <sup>71</sup> show permanent	NoRs requiring consultation with directly
D5.1215A Ponga RoadNoR D5 extends over the site's frontage to Ponga Road. The indicative design drawings <sup>72</sup> show fill batter close to/over the existing house at the Ponga Road / Jack Paterson Road intersection, a bridge over the Mangapu Stream and a wetland (Ponga Wetland 2).The NoR footprint is flexible enough to allow for changes to the alignment to be explored during detailed design.D5.256 Opāheke RoadNoR D5 extends over the frontage of this property. Indicative design drawings <sup>73</sup> show that this is for the widened road corridor and the replacement and regarding of vehicle access to Opāheke Road.The SGA has demonstrated the need for NoR D5 and has adequately considered alternative routes, sites and methods. Compensation matters raised by the submitter can be determined at the detailed design stage in accordance with			elements of NoR D4, which include	affected landowners to mitigate effects on
D5.1Road/Boundary Road intersection) and fill batter.allow for changes to the alignment to be explored during detailed design.D5.1215A Ponga RoadNoR D5 extends over the site's frontage to Ponga Road. The indicative design drawings <sup>72</sup> show fill batter close to/over the existing house at the Ponga Road / Jack Paterson Road intersection, a bridge over the Mangapu Stream and a wetland (Ponga Wetland 2).We consider the designation extent to be necessary to construct the permanent bridge and wetland elements shown in the indicative design drawings.D5.256 Opāheke RoadNoR D5 extends over the frontage of this property. Indicative design drawings <sup>73</sup> show that this is for the widened road corridor and the replacement and regarding of vehicle access to Opāheke Road.NoR D5 extends over the frontage of this property. Indicative design drawings <sup>73</sup> show that this is for the widened road corridor and the replacement and regarding of vehicle access to Opāheke Road.The SGA has demonstrated the need for NoR D5 and has adequately considered alternative routes, sites and methods. Compensation matters raised by the submitter can be determined at the detailed design stage in accordance with			、 <b>3</b>	vehicle access, parking and manoeuvring.
D5.1215A Ponga RoadNoR D5 extends over the site's frontage to Ponga Road. The indicative design drawings <sup>72</sup> show fill batter close to/over the existing house at the Ponga Road / Jack Paterson Road intersection, a bridge over the Mangapu Stream and a wetland (Ponga Wetland 2).We consider the designation extent to be necessary to construct the permanent bridge and wetland elements shown in the indicative design drawings.D5.256 Opāheke RoadNoR D5 extends over the frontage of this property. Indicative design drawings <sup>73</sup> show that this is for the widened road corridor and the replacement and regarding of vehicle access to Opāheke Road.NoR D5 extends over the frontage of this property. Indicative design of the gaacement and regarding of vehicle access to Opāheke Road.The SGA has demonstrated the need for NoR D5 and has adequately considered alternative routes, sites and methods. Compensation matters raised by the submitter can be determined at the detailed design stage in accordance with				
D5.1215A Ponga RoadNoR D5 extends over the site's frontage to Ponga Road. The indicative design drawings <sup>72</sup> show fill batter close to/over the existing house at the Ponga Road / Jack Paterson Road intersection, a bridge over the Mangapu Stream and a wetland (Ponga Wetland 2).We consider the designation extent to be necessary to construct the permanent bridge and wetland elements shown in the indicative design drawings.D5.256 Opäheke RoadNoR D5 extends over the frontage of this property. Indicative design drawings <sup>73</sup> show that this is for the widened road corridor and the replacement and regarding of vehicle access to Opäheke Road.NoR D5 extends over the frontage of this property. Indicative design of the submitter can be determined at the detailed design stage in accordance with				
Roadfrontage to Ponga Road. The indicative design drawings <sup>72</sup> show fill batter close to/over the existing house at the Ponga Road / Jack Paterson Road intersection, a bridge over the Mangapu Stream and a wetland (Ponga Wetland 2).necessary to construct the permanent bridge and wetland elements shown in the indicative design drawings.D5.256 Opāheke RoadNoR D5 extends over the frontage of this property. Indicative design drawings <sup>73</sup> show that this is for the widened road corridor and the replacement and regarding of vehicle access to Opāheke Road.NoR D5 extends over the frontage othe kersend the submitter can be determined at the detailed design stage in accordance with				
D5.256 Opāheke RoadNoR D5 extends over the frontage of this property. Indicative design drawings <sup>73</sup> show that this is for the widened road corridor and the replacement and regarding of vehicle access to Opāheke Road.NoR D5 extends over the frontage of this property. Indicative design the submitter can be determined at the detailed design stage in accordance with	D5.1	-		Ū Ū
fill batter close to/over the existing house at the Ponga Road / Jack Paterson Road intersection, a bridge over the Mangapu Stream and a wetland (Ponga Wetland 2).indicative design drawings.D5.256 Opāheke RoadNoR D5 extends over the frontage of this property. Indicative design drawings <sup>73</sup> show that this is for the widened road corridor and the replacement and regarding of vehicle access to Opāheke Road.The NoR D4 footprint extends beyond permanent works to apply to the entirety of the house referenced by the submitter. This appears to provide for the land containing the dwelling to be taken at the detailed design stage. We support this as a transparent approach to this future land requirement.D5.256 Opāheke RoadNoR D5 extends over the frontage of this property. Indicative design drawings <sup>73</sup> show that this is for the widened road corridor and the replacement and regarding of vehicle access to Opāheke Road.The SGA has demonstrated the need for NoR D5 and has adequately considered alternative routes, sites and methods. Compensation matters raised by the submitter can be determined at the detailed design stage in accordance with		Road	5 5	
bouse at the Ponga Road / Jack Paterson Road intersection, a bridge over the Mangapu Stream and a wetland (Ponga Wetland 2).The NoR D4 footprint extends beyond permanent works to apply to the entirety of the house referenced by the submitter. This appears to provide for the land containing the dwelling to be taken at the detailed design stage. We support this as a transparent approach to this future land requirement.D5.256 Opāheke RoadNoR D5 extends over the frontage of this property. Indicative design drawings <sup>73</sup> show that this is for the widened road corridor and the replacement and regarding of vehicle access to Opāheke Road.The SGA has demonstrated the need for NoR D5 and has adequately considered alternative routes, sites and methods. Compensation matters raised by the submitter can be determined at the detailed design stage in accordance with				0
D5.256 Opāheke RoadNoR D5 extends over the frontage drawings <sup>73</sup> show that this is for the widened road corridor and the replacement and regarding of vehicle access to Opāheke Road.NoR D5 extends over the frontage the house referenced by the submitter. This appears to provide for the land containing the dwelling to be taken at the detailed design stage. We support this as a transparent approach to this future land requirement.D5.256 Opāheke RoadNoR D5 extends over the frontage of this property. Indicative design drawings <sup>73</sup> show that this is for the widened road corridor and the replacement and regarding of vehicle access to Opāheke Road.The SGA has demonstrated the need for NoR D5 and has adequately considered alternative routes, sites and methods. Compensation matters raised by the submitter can be determined at the detailed design stage in accordance with			5	indicative design drawings.
bridge over the Mangapu Stream and a wetland (Ponga Wetland 2).permanent works to apply to the entirety of the house referenced by the submitter. This appears to provide for the land containing the dwelling to be taken at the detailed design stage. We support this as a transparent approach to this future land requirement.D5.256 Opāheke RoadNoR D5 extends over the frontage of this property. Indicative design drawings <sup>73</sup> show that this is for the widened road corridor and the replacement and regarding of vehicle access to Opāheke Road.The SGA has demonstrated the need for NoR D5 and has adequately considered alternative routes, sites and methods. Compensation matters raised by the submitter can be determined at the detailed design stage in accordance with			•	
<ul> <li>and a wetland (Ponga Wetland 2).</li> <li>and a wetland (Ponga Wetland 2).</li> <li>the house referenced by the submitter. This appears to provide for the land containing the dwelling to be taken at the detailed design stage. We support this as a transparent approach to this future land requirement.</li> <li>D5.2 56 Opāheke Road</li> <li>NoR D5 extends over the frontage of this property. Indicative design drawings<sup>73</sup> show that this is for the widened road corridor and the replacement and regarding of vehicle access to Opāheke Road.</li> <li>the house referenced by the submitter. This appears to provide for the land containing the dwelling to be taken at the detailed design stage. We support this as a transparent approach to this future land requirement.</li> </ul>				
D5.256 Opāheke RoadNoR D5 extends over the frontage of this property. Indicative design drawings <sup>73</sup> show that this is for the widened road corridor and the replacement and regarding of vehicle access to Opāheke Road.This appears to provide for the land containing the dwelling to be taken at the detailed design stage. We support this as a transparent approach to this future land requirement.D5.256 Opāheke RoadNoR D5 extends over the frontage of this property. Indicative design drawings <sup>73</sup> show that this is for the widened road corridor and the replacement and regarding of vehicle access to Opāheke Road.The SGA has demonstrated the need for NoR D5 and has adequately considered alternative routes, sites and methods. Compensation matters raised by the submitter can be determined at the detailed design stage in accordance with				
D5.256 Opāheke RoadNoR D5 extends over the frontage of this property. Indicative design drawings <sup>73</sup> show that this is for the widened road corridor and the replacement and regarding of vehicle access to Opāheke Road.The SGA has demonstrated the need for NoR D5 and has adequately considered alternative routes, sites and methods. Compensation matters raised by the submitter can be determined at the detailed design stage in accordance with			and a wetland (Ponga Wetland 2).	-
D5.256 Opāheke RoadNoR D5 extends over the frontage of this property. Indicative design drawings <sup>73</sup> show that this is for the widened road corridor and the replacement and regarding of vehicle access to Opāheke Road.The SGA has demonstrated the need for NoR D5 and has adequately considered alternative routes, sites and methods. Compensation matters raised by the submitter can be determined at the detailed design stage in accordance with				
D5.256 Opāheke RoadNoR D5 extends over the frontage of this property. Indicative design drawings <sup>73</sup> show that this is for the widened road corridor and the replacement and regarding of vehicle access to Opāheke Road.The SGA has demonstrated the need for NoR D5 and has adequately considered alternative routes, sites and methods. Compensation matters raised by the submitter can be determined at the detailed design stage in accordance with				
D5.2       56 Opāheke Road       NoR D5 extends over the frontage of this property. Indicative design drawings <sup>73</sup> show that this is for the widened road corridor and the replacement and regarding of vehicle access to Opāheke Road.       The SGA has demonstrated the need for NoR D5 and has adequately considered alternative routes, sites and methods. Compensation matters raised by the submitter can be determined at the detailed design stage in accordance with				
D5.256 Opāheke RoadNoR D5 extends over the frontage of this property. Indicative design drawings <sup>73</sup> show that this is for the widened road corridor and the replacement and regarding of vehicle access to Opāheke Road.The SGA has demonstrated the need for NoR D5 and has adequately considered alternative routes, sites and methods. Compensation matters raised by the submitter can be determined at the detailed design stage in accordance with				
Road of this property. Indicative design drawings <sup>73</sup> show that this is for the widened road corridor and the replacement and regarding of vehicle access to Opāheke Road. NoR D5 and has adequately considered alternative routes, sites and methods. Compensation matters raised by the submitter can be determined at the detailed design stage in accordance with	D5 2	56 Opābaka	NoP D5 extends over the frontege	-
drawings <sup>73</sup> show that this is for the videned road corridor and the replacement and regarding of vehicle access to Opāheke Road.	D0.Z	•	-	
widened road corridor and the Compensation matters raised by the replacement and regarding of submitter can be determined at the vehicle access to Opāheke Road.		1.Udu		
replacement and regarding of submitter can be determined at the vehicle access to Opāheke Road.			-	
vehicle access to Opāheke Road. detailed design stage in accordance with				
1981.				

<sup>71</sup> SGA-DRG-STH-004-CI-5101

<sup>&</sup>lt;sup>72</sup> SGA-DRG-STH-004-CI-8102, NoR D5, Volume 3 – Indicative Design Drawings

<sup>&</sup>lt;sup>73</sup> SGA-DRG-STH-004-CI-9102, NoR D5, Volume 3 – Indicative Design Drawings

Sub #	Property	Effect of designation	Reporting planners' assessment
D5.6	174	NoR D5 extends over the southern	This was raised in the council's additional
	Opāheke	frontage of the property to Opāheke	further information request <sup>75</sup> by Mr Collins.
	Road	Road, as it has been aligned to	Mr Collins agrees with the SGA that
		avoid permanent effects on the	access can be maintained to the property
		Opāheke Reserve. The indicative	from Opāheke Road, and effects can be
		design drawings <sup>74</sup> show the road	addressed by the CTMP and SECMP
		corridor and fill batter on this site.	conditions. We agree with the submitter
			about the extended lapse date as recorded
			in the above discussion.
D5.7	223	NoR D5 extends bisects the	Noise and dust/pollution control have been
	Opāheke	northeast corner of the property.	assessed elsewhere in this report. In our
	Road	The indicative design drawings <sup>76</sup>	view, the increased vehicle and pedestrian
		show fill batter for the road corridor	effects are capable of being mitigated.
		on the property.	Compensation can be determined at the
			detailed design stage in accordance with
			processes under the Public Works Act
			1981
D5.9	131	The property is adjacent NoR D5,	We understand that the SGA has engaged
	Opāheke	and the indicative drawings77 show	with the submitter, and there is agreement
	Road	a roundabout providing a tie-in with	that the property is not affected by the
		the Bellfield development.	roundabout.

#### Effects on network utilities (Firstgas submission)

We agree with Firstgas in that the conditions should provide an appropriate framework to manage effects on network utilities, including the gas transmission network. We acknowledge the submitter's advice of potential issues with managing and operating high pressure transmission pipelines within the Project area, and the desire for ongoing consultation, particularly at the detailed design stage. We consider that that such concerns are addressed by the proposed Network Utility Management Plan ('**NUMP**') condition<sup>78</sup>, which requires a NUMP to be prepared in consultation with relevant network utility operators, to provide access to networks for utility providers and appropriately manage construction effects.

## **Conclusion**

<sup>&</sup>lt;sup>74</sup> SGA-DRG-STH-04-CI-9103, SGA-DRG-STH-04-CI-9104, NoR D5, Volume 3 – Indicative Design Drawings

<sup>&</sup>lt;sup>75</sup> Item 11 to the SGA's draft section 92 response on 6 July 2021.

<sup>&</sup>lt;sup>76</sup> SGA-DRG-STH-04-CI-9104, NoR D5, Volume 3 – Indicative Design Drawings

<sup>&</sup>lt;sup>77</sup> SGA-DRG-STH-04-CI-9103, NoR D5, Volume 3 – Indicative Design Drawings

<sup>&</sup>lt;sup>78</sup> NoR D2 condition 27, NoR D3 – D4 Condition 24, Nor D5 condition 25, as notified.

In conclusion, we propose amendments to the SCEMP conditions for all NoRs, and the lapse dates for NoR D4 and D5, as set out in Appendix 5 to this report. We consider that the amended conditions provide a more appropriate framework to avoid, remedy or mitigate the effects of the Project than that proposed by SGA.

#### 4.4.12 Effects conclusion

The reporting planners consider that subject to the further amendments to the conditions recommended above and included in Appendix 5 to this report, the potential adverse effects on the environment from the construction and operation of the Drury Arterial Network can be appropriately avoided, remedied or mitigated.

## 4.5 National policy statements

Section 171(1)(a)(ii) requires the council to, subject to Part 2, consider the effects on the environment of allowing the notice of requirement, having particular regard to any relevant provisions of a national policy statement.

#### 4.5.1 National Policy Statement on Urban Development 2020 ('NPSUD')

The SGA have assessed the Project against the relevant provisions of the NPSUD in Section 41.1 of the AEE. In summary, the SGA find that the Project will give effect to the NPSUD because:

- The Project is necessary to support growth and the establishment of necessary development in Drury-Opāheke, and will ensure that transport infrastructure is planned and integrated to meet feasible development capacity targets.
- Where necessary, the RA's will work with landowners and developers under the process in section 176(1)(b) to enable development within extent of the NoRs.
- The Project will enhance accessibility for all people between housing, jobs, community services, natural spaces, and open spaces, including by way of public or active transport.
- The Project supports reductions in greenhouses gas emissions by providing for public transport (through the FTN) and active transport thus reducing the reliance on low occupancy vehicles.
- The Project is resilient to the effects of climate change, as demonstrated to the flooding and inundation assessment provided in the AFE. The Project also will provide street tree planting that will contribute to reducing urban heat island effects.

Overall, the reporting planners consider that NoRs D2 – D5 are consistent with the NPSUD.

## 4.5.2 National Policy Statement on Freshwater Management 2020

The NPSFM seeks to implement Te Mana o te Wai<sup>79</sup> by prioritising first the the health and wellbeing of water bodies and freshwater ecosystems followed by the health needs of people and then the ability of people and communities to provide for their social, economic, and cultural well-being, now and in the future.

The SGA have assessed the Project against the NPSFM in section 41.1 of the AEE. In summary, the SGA find that the Project will give effect to the NPSFM because:

- 'Although resource consents (regional and NES Freshwater) are not being sought for the Drury Package at this time, ecological effects arising in respect of activities that require consents have been considered to inform alternatives assessment, Project design and the proposed designation . . . footprints'.
- The Project has sought to avoid or minimise impacts on streams and high value wetlands. Where the Project seeks to upgrade roads over existing stream crossings, effects on high value stream and wetland environments have been avoided or reduced where practicable (particularly for NoR D2);
- Some freshwater environments have been impacted where there is a functional and operational need to do so. Any potential effects of the Project on ecological features within or adjacent to the Project areas, can be adequately managed in any future consent processes. Additionally, there is flexibility in the proposed designation and the proposed alteration to the existing SH22 designation to further minimise impacts at detailed design.

We concur generally with SGA's assessment. However, as discussed in section 4.4.6 of this report, we consider that NoRs D2 and D4, as notified, does not adequately address adverse effects on existing inland wetlands that may qualify for protection under the NPSFM. These are wetlands D2W4 at 260 Bremner Road, D4W1 at 136 Waihoehoe Road, D4W2-D4W3 at 116 Waihoehoe Road, D4W4 at 76 Waihoehoe Road, D4W5 at 61 Ponga Road, D4W6 at 68 Ponga Road and D4W7 at 158 and 174 Walker Road. As such, we do not consider that the SGA has, at this stage, demonstrated that NoR will be consistent with the relevant provisions of the NPSFM, being:

• Objective 1:

(1) The objective of this National Policy Statement is to ensure that natural and physical resources are managed in a way that prioritises:

(a) first, the health and well-being of water bodies and freshwater ecosystems

(b) second, the health needs of people (such as drinking water)

(c) third, the ability of people and communities to provide for their social, economic, and cultural well-being, now and in the future [emphasis added]

<sup>&</sup>lt;sup>79</sup> A concept that seeks to recognise and protect the health of freshwater in order to protect the health and well-being of the wider environment

- Policy 6: There is no further loss of extent of natural inland wetlands, their values are protected, and their restoration is promoted.
- Clause 3.2.2 Natural inland wetlands, which requires regional plans to be updated to include a policy to avoid the loss of natural inland wetlands, except where the regional council is satisfied that:

*(i) the activity is necessary for the construction or upgrade of specified infrastructure*<sup>80</sup>*; and* 

(ii) the specified infrastructure will provide significant national or regional benefits; and

(iii) there is a functional need for the specified infrastructure in that location; and

(*iv*) the effects of the activity are managed through applying the effects management hierarchy<sup>81</sup>.

We consider that the SGA should demonstrate through evidence that there is a functional need for the specific alignment of NoR D2 and D4 over identified wetlands. Functional need is defined in the NPSFM as the 'the need for a proposal or activity to traverse, locate or operate in a particular environment because the activity can only occur in that environment<sup>82</sup>'.

If a functional need can be demonstrated by the SGA for the alignments of NoR D2 and D4 over the wetlands identified above, the NPSFM then directs decision-makers to apply the effects management hierarchy. The effects management hierarchy in Clause 3.2.1 establishes as a priority, avoiding adverse effects where practicable. We understand that case law on the term 'practicable'<sup>83</sup> finds that the term is dependent on the context in which it is used. In some contexts, the term refers to what can be done physically; in others, the focus is more on what can reasonable be done in the particular circumstances, taking a range of factors into account. The case law finds that an assessment of what is practicable must take into account the statutory context that produced it<sup>84</sup>.

<sup>84</sup> Para 65, Ibid

<sup>&</sup>lt;sup>80</sup> Defined in Clause 3.21 of the NPSFM

<sup>&</sup>lt;sup>81</sup> Ibid

<sup>&</sup>lt;sup>82</sup> Ibid

<sup>&</sup>lt;sup>83</sup> Wellington International Airport Ltd v New Zealand Air Line Pilots Assoc IUOW Inc, [2017] NZSC 199, [2018] 1 NZLR 780.

The statutory context of the NPSFM sets out clear direction for the health and well-being of freshwater ecosystems to be the first priority (Objective 1), and for no further loss of extent of natural inland wetlands (Policy 6). In the context of this framework, we consider that the 'practicability' of avoiding adverse effects on wetlands under the effects management hierarchy is more focussed on what is able to be done physically. We consider that if the costs of mitigation measures are relevant, an assessment of these costs holds negligible weight in determining what is practicable. As such, we understand that AT is prepared to bridge some wetlands, and therefore bridging all wetlands if potentially 'practicable'.

As such, and as outlined in section 4.4.6 and Appendix 5 to this report, we have recommended conditions for the future detailed designs of NoRs D2 and D4 to avoid adverse effects on existing inland wetlands. In our view, these conditions will ensure that NoRs D2 and D4 are consistent with the NPSFM.

## 4.5.3 National Policy Statement on Electricity Transmission ('NPSET')

The NPSET seeks to recognise and provide for the significance of the electricity transmission network, by facilitating the operation, maintenance and upgrade of the network whilst managing adverse effects of the network, and managing adverse effects of other activities on the network. The SGA have assessed the Project against the NPSET in section 41.1 of the AEE. In summary, the SGA find the NPSET is relevant to NoR D2, and that NoR D2 give effect to the NPSET because:

- Works associated with the upgrade of the Bremner Road bridge over the Ngakoroa Stream will be managed to reduce effects on the 220kV transmission lines overhead. Similarly, works at the Bremner Road SH1 bridge will be managed to reduce effects on the 110kV transmission lines;
- The Project development has been informed by engaged with Transpower, particularly in relation to providing adequate clearance over the Ngakoroa Stream bridge; and
- At detailed design, and through the implementation of the NUMP, ongoing engage will be undertaken with Transpower to ensure working room clearance around the 220kV lines (and 110kV lines if present) during construction.

Overall, the reporting planners consider that NoRs D2 – D5 are consistent with the NPSET.

#### 4.5.4 New Zealand Coastal Policy Statement ('NZCPS')

The NZCPS contains objectives and policies relating to the coastal environment. The SGA have assessed the Project against the NZCPS in section 41.1 of the AEE. In summary, the SGA advise that only NoR D2 relates to the coastal environment, and that this NoR is consistent with the NZCPS because:

 The upgrade to Ngakoroa Bridge has been widened to the south to avoid effects on the coastal environment. Whilst it remains in the coastal environment and therefore could alter the natural character of the waterbody, there are opportunities to design the bridge sympathetically with the coastal environment and recognise relationships with mana whenua;

- Effects of vegetation removal adjacent to Ngakoroa Stream can be mitigated through resource consent works to enhance ecological function and natural character values;
- The Project has also recognised and involved Mana Whenua throughout, providing for kaitiakitanga and recognising the special relationship Mana Whenua have with the coastal environment; and
- the Project is appropriately located, of an appropriate form and within will be developed within appropriate limits, taking into account the range of uses and values of the coastal environment.

Overall, the reporting planners consider that NoRs D2 – D5 are consistent with the NZCPS.

# 4.6 Regional Policy Statement (Chapter B of the AUP) (RPS)

The RPS sets the strategic direction for managing the use and development of natural and physical resources throughout Auckland. The SGA have assessed the Project against the relevant provisions of the RPS in Section 41.1 of the AEE. In summary, the SGA find that the Project will give effect to the RPS because:

- The Project supports urban growth and the establishment of development capacity as set out in relation to the NPSUD assessment (RPS B2.2 Urban growth);
- The Project provides a wide range of benefits<sup>85</sup> and will avoid, remedy or mitigate the effects of the infrastructure as outlined in the AEE<sup>86</sup> (RPS B3 Infrastructure)
- The Project will not compromise the National Grid, particularly in relation to Bremner Road bridge over the Ngakoroa Stream which has been design to manage potential effects from working underneath the 220kV transmission lines;
- The Project provides for the protection and enhancement of ecological values, noting that the alignments have sought to avoid or minimise impacts on high value ecological areas. NoR D2 has a functional need to locate within a Significant Ecological Area ('SEA')<sup>87</sup> identified in the AUP in order to widen the Bremner Road bridge over Ngakoroa Stream, and has sought to minimise impacts by widening to the south, opposite to a high value marine habitat, also identified as an SEA in the AUP<sup>88</sup> (RPS B7 Natural Resources);
- The Project has actively involved Mana Whenua throughout the Project preparation and recognises and provides for the principles of Te Tiritiri o Waitangi (RPS B6 Mana Whenua)

<sup>&</sup>lt;sup>85</sup> Refer to section 4.3 of this report in relation to positive effects

<sup>&</sup>lt;sup>86</sup> Sections 9, 16, 23, 30 and 37

<sup>&</sup>lt;sup>87</sup> SEA\_T\_530b

<sup>88</sup> SEA\_M1\_29b

• The Project is resilient to natural hazards, particularly by providing positive flood resilience effects that will avoid, remedy and mitigate potential adverse effects on people and property in areas subject to natural hazards and risk.

Overall, the reporting planners consider that NoRs D2 – D5 are consistent with the RPS.

# 4.7 Auckland Unitary Plan district plan provisions

Auckland Unitary Plan provisions are addressed in section 41.1 of the AEE. We concur with SGA's assessment of the Project against the AUP district plan provisions, except in relation to the following matters:

The SGA have assessed the Project against the relevant provisions of the AUP district plan in Section 41.1 of the AEE. The majority of district plan matters have been discussed in section 4.7 above in relation to the RPS. In addition to the RPS matters, we consider the NoRs to be consistent with the AUP district plan provisions because:

- In relation to Chapter E25 Noise and Vibration, subject to our recommended amendments to conditions, the NoR conditions provide an appropriate framework to protecting people from unreasonable levels of noise and vibration, and provide mechanisms for construction activities exceeding the relevant noise and vibration standards to be enabled whilst controlling their duration, frequency and timing by requiring the preparation of a CNVMP Schedule.
- In relation to Chapter H7 Open Space zones, the SGA report that the NoRs have sought to reduce impacts on open space zones, including by mostly avoiding direct permanent impacts on the Ngākoroa Reserve and Drury Sports Complex, mitigating construction effects through the preparation of relevant management plans, and replacing protected trees that cannot be retained; and
- In relation to Chapter H22.- Strategic Transport Corridor Zone, SGA report that the NoRs will have significant positive effects on the transport network, thus providing an integrated, safe effective and efficient transport corridor.

Overall, the reporting planners consider that NoRs D2 – D5 are consistent with the AUP district plan provisions.

# 4.8 Alternative sites, routes or methods – section 171(1)(b)

The requiring authority does not have an interest in all the land and the effects of the works are likely to be significant. Therefore an assessment of alternative sites, routes or methods is required. The requiring authority's assessment of alternatives is set out in sections 15, 22, 29, 39 and 41.2 of the AEE and in the Assessment of Alternatives provided as Appendix A to the AEE.

We agree with the assessment undertaken and conclusions reached by the AEE and Assessment of Alternatives, with the exception of the alignment of NoR D4 over identified wetlands. As outlined in section 4.4.6 of this report, we recommend refinements to the

In our opinion, aside from the alignment of NoR D4, we consider that the information supplied demonstrates that the RA has satisfied the requirements of section 171)(1)(b), in that adequate consideration has been given to alternative sites, routes, or methods of undertaking the work.

## 4.9 Reasonable necessity for work and designation – section 171(1)(c)

The requiring authority has set out its specific project objectives in the Form 18 documents and in section 41.3 of the AEE. The AEE concludes that the designations are reasonably necessary to achieve the project objectives. We agree with this assessment, and consider that consider that the works and designations are reasonably necessary to achieve the RA's objectives.

### 4.10 Any other matter – section 171(1)(d)

Section 171(1)(d) requires the council to have particular regard to any other matter the territorial authority considers reasonably necessary in order to make a recommendation on the requirement. In this case the non-RMA documents are considered relevant.

The requiring authority has provided an assessment against a range of central government and local government plans, strategies and policies in section 41.4 of the AEE. We concur with the assessments and conclusions of the AEE on any other matter, and add the following:

The Heritage New Zealand Pouhere Taonga Act 2014 promotes the identification, protection, preservation, and conservation of the historical and cultural heritage of New Zealand. The Project includes conditions that integrate with the process of obtaining an Archaeological Authority from NZHPT and complying with any statutory requirements of an such an authority under the HNZPT.

#### 4.11 Designation lapse period extension – section 184(1)(c)

Section 184 of the RMA states that designations lapse within five years, if not given effect to, or an extension has been obtained under section 184(1)(b), or unless the designation in the AUP sets a different lapse period under section 184(1)(c).

The requiring authority has requested a 15 year lapse period for NoR D2 and D3 and a 20 year lapse period for NoR D4 and D5. The requiring authorities reasons for this request are stated in Section 3.1 of the AEE.

Section 184 of the Act gives discretion to alter the lapse period for a designation from the default 5 years. The Environment Court decision in *Beda Family Trust v Transit* NZ A139/04 makes the following statement on the exercise of that discretion in considering a longer lapse period:

The decision has to be exercised in a principled manner, after considering all of the circumstances of the particular case. There may be circumstances where a longer period than the statutory 5 years is required to secure the route for a major roading project. Such circumstances need to be balanced against the prejudicial effects to directly affected property owners who are required to endure the blighting effects on their properties for an indeterminate period. The exercise of the discretion needs to be underlain by fairness.

Environment Court decisions on disputed designation lapse periods are noted in Table 12 below for reference purposes.

#### Table 12: Lapse periods noted in Environment Court decisions on designations

101

Case	Requiring authorities requested lapse period	Court decision lapse period
Beda Family Trust v Transit NZ	20 years	10 years
Meridian 37 Ltd v Waipa District the council	15 years	5 years
Hernon v Vector Gas Ltd	10 years	5 years
QueenstownAirportCorporation Ltd	10 years	5 years

The position of the reporting planners on the lapse dates proposed by SGA is set out in section 4.4.11 of this report. Having considered the reasons provided by SGA for the lapse periods and balancing them against the potential prejudicial effects to directly affected property owners, we:

- support the proposed 15 year lapse period for NoR D2 and D3; but
- do not support the proposed 20 year lapse period for NoR D4 and D5, and instead support a 15 year lapse period.

In our view, a 15 year lapse date for NoR D4 and D5 will better align with the current FULSS sequencing, which anticipates the adjacent Opāheke/Drury area being development-ready by between 2028 – 2032. Whilst we consider a 15 year lapse date (to 2036/7) to adequately provide for contingencies where the Project may be implemented later than expected, we also note that section 184(2) of the RMA provides the requiring authority with the opportunity to apply for an extension to the lapse period. This is likely to be granted by council if it was satisfied that substantial progress or effort had been made towards giving effect to the designation and was continuing to be made.

Our conclusion on the appropriateness of the lapse date for NoR D4 and D5 is subject to the requiring authority providing further information at the hearing to support the reasons why an additional 5 years is required.

## 4.12 Part 2 of the Resource Management Act 1991

#### 4.12.1 Section 5 of the RMA

The purpose of the RMA is set out in section 5(1) which is: to promote the sustainable management of natural and physical resources.

Sustainable management is defined in section 5(2) as:

...managing the use, development, and protection of natural and physical resources in a way, or at a rate, which enables people and communities to provide for their social, economic, and cultural wellbeing and for their health and safety while –

- (a) sustaining the potential of natural and physical resources (excluding minerals) to meet the reasonably foreseeable needs of future generations; and
- (b) safeguarding the life-supporting capacity of air, water, soil, and ecosystems; and

(c) avoiding, remedying, or mitigating any adverse effects of activities on the environment.

#### 4.12.2 Section 6 of the RMA

.

Section 6 of the RMA sets out the matters of national importance which must be recognised and provided for. An assessment of the NoR D2 – D5 against Section 6 is provided in Table 13 below.

Table 13: Assessment of NoR D2 – D5 against section 6 of the RMA

Matter of national importance	Assessment
(a) the preservation of the natural character of	The Bremner Road FTN Upgrade (NoR D2) involves
the coastal environment (including the coastal	reconstruction of the Ngākoroa Stream Bridge located in
marine area), wetlands, and lakes and rivers	the coastal environment. In our view, effects on the
and their margins, and the protection of them	natural character of the coastal environment can be
from inappropriate subdivision, use, and	addressed through the detailed design of the corridor.
development:	
	The NoR D2 and D4 alignments bisect natural wetlands.
	The reporting planners' recommended conditions, along
	with regional plan and NESFM resource consent
	processes, provides an appropriate framework to protect
	these wetlands, as well as lakes and rivers and their
	margins. The Project also provides opportunities for
	replacement landscaping and opportunities to integrate
	with the Blue-Green network identified in the Drury-
(b) the protection of outstanding activity	Opāheke Structure Plan.
(b) the protection of outstanding natural	There are no outstanding natural features or landscapes
features and landscapes from inappropriate subdivision, use, and development:	affected by the NoRs.
(c) the protection of areas of significant	The Project alignment and design has been developed to
indigenous vegetation and significant habitats	avoid areas of significant indigenous vegetation and
of indigenous fauna:	habitats. Where there is a functional need to locate within
	these areas, particularly Ngākoroa Stream which contains
	significant wetland bird habitat, the reporting planners'
	recommended conditions provide for the protection of
	significant habitats.
(d) the maintenance and enhancement of	The Project does not affect public access to or along the
public access to and along the coastal marine	coastal marine area, lakes or rivers.
area, lakes, and rivers:	
(e) the relationship of Maori and their culture	Mana Whenua have been engagement throughout the
and traditions with their ancestral lands, water,	development of the Project, and the conditions provide for
sites, waahi tapu, and other taonga:	this engagement to continue through the preparation of
	management plans at the detailed design stage. No sites
	of significance to Mana Whenua is identified within the
	Project area.
(f) the protection of historic heritage from	A detailed set out conditions are recommended in order to
inappropriate subdivision, use, and	protect identified and unidentified historic heritage within
development:	the Project area, by requiring the preparation of a HHMP
	and setting out accidental discovery protocols.

(g) the protection of protected customary rights:	None of the NoRs affect any protected customary rights.			
5				
(h) the management of significant risks from	Potential flood hazards will be managed through			
natural hazards.	construction under the CEMP, and during the operation of			
	the NoRs through the Flood Hazard conditions.			

#### 4.12.3 Section 7 of the RMA

Section 7 of the RMA sets out other matters which shall be given particular regard to. The SGA has assessed the Project against these matters in section 41.5.3 of the AEE. We agree with this assessment.

#### 4.12.4 Section 8 of the RMA

Section 8 of the RMA requires the principles of the Treaty of Waitangi to be taken into account. The SGA has assessed the Project against these matters in section 41.5.4 of the AEE. We agree with this assessment.

# 5 Conclusions

Auckland Transport as the Requiring Authority has lodged NoRs under section 168 of the RMA for projects D2 – D5 within the Drury Arterial Network.

We consider that the notices of requirement should be confirmed subject to conditions and with modifications, for the following reasons:

- The notices of requirement and associated works are reasonably necessary for achieving the objectives of the requiring authority.
- Adequate consideration has been given to alternative sites, routes or methods of undertaking the work identified in the notices of requirement.
- The notices of requirement are generally consistent with the relevant AUP provisions.
- The notices of requirement are generally in accordance with Part 2 of the RMA and; and relevant national environmental standards and national policy statements.
- Restrictions, by way of conditions, imposed on the designation can avoid, remedy or mitigate any potential adverse environmental effects.

# 6 Recommendation and conditions

#### 6.1 Recommendation

Subject to new or contrary evidence being presented at the hearing, it is recommended that the notices of requirement be confirmed, subject to the amended and additional conditions set out in Appendix 5 to this report.

That pursuant to section 171(3) of the RMA the reasons for the recommendation are as follows:

The notice of requirement are consistent with Part 2 of the RMA in that it enables people and communities to provide for their social, economic, and cultural wellbeing and for their health and safety.

The notices of requirement are consistent with and give effect to the relevant national environmental standards, national policy statements and the AUP.

In terms of section 171(1)(b) of the RMA, adequate consideration has been given to alternative sites, routes or methods for undertaking the work.

In terms of 171(1) of the RMA, the notices of requirement are reasonably necessary to achieve the requiring authority's objectives.

Restrictions, by way of conditions attached to the notices of requirement have been recommended to avoid, remedy or mitigate adverse environmental effects associated with the works.

#### 6.2 Recommended conditions

The conditions set recommended by the reporting planners for NoR D2 – D5 is set out in Appendix 5 to this report.

- Appendix 1: AUCKLAND COUNCIL SPECIALIST REVIEWS
- Appendix 2: SECTION 92 REQUESTS AND RESPONSES
- Appendix 3: SUMMARY OF SUBMISSIONS
- Appendix 4: COPIES OF SUBMISSIONS AND LOCAL BOARD VIEWS
- Appendix 5: PROPOSED NOTICE OF REQUIREMENT CONDITIONS

# **APPENDIX ONE**

# AUCKLAND COUNCIL SPECIALIST REVIEWS

# **Drury Arterial Network NoR**

Transportation Review Report

August 2021





Project:	Drury Arterial Network NoR
Title:	Transportation Hearing Report
<b>Document Reference:</b>	P:\ACXX\406 Supporting Growth Drury Local
	NORs\Reporting\R1C210830 - Hearing report.docx
Prepared by:	Mat Collins/Terry Church
Reviewed by:	Terry Church

#### **Revisions:**

Date	Status	Reference	Approved by	Initials
26 July 2021	For Council comment	R1A210726	T Church	PLL
18 August 2021	Final	R1B210818	T Church	10 0
30 August 2021	Update for revised conditions	R1C210830	M Collins	wall.

The drawings, information and data recorded in this document (the information) are the property of Flow Transportation Specialists Ltd. This document and the information are solely for the use of the authorised recipient and this document may not be used, copied or reproduced in whole or part for any purpose other than that for which it was supplied by Flow Transportation Specialists Ltd. Flow Transportation Specialists Ltd makes no representation, undertakes no duty and accepts no responsibility to any third party who may use or rely upon this document or the information.

# SUMMARY OF MY PEER REVIEW

Auckland Council (Council) has requested Flow Transportation Specialists (Flow) to review the transportation matters associated with five Notices of Requirement (NoRs), which have been prepared by Te Tupu Ngātahi Supporting Growth (SG) on behalf of Auckland Transport (AT) and Waka Kotahi New Zealand Transport Agency (Waka Kotahi). The NoRs seek to alter an existing designation and to introduce new designations for future strategic transport corridors to support the planned urban growth in the Drury-Opāheke area of South Auckland.

The five NoRs are outlined below

- D1 Alteration to Waka Kotahi designation 6707 SH22 (Waka Kotahi)
- D2 Jesmond to Waihoehoe West Frequent Transit Network (FTN) Upgrade (AT)
- D3 Waihoehoe Road East Upgrade (AT)
- D4 Opāheke North-South FTN Arterial (AT)
- D5 Ponga Road and Opāheke Road Upgrade (AT).

Key transport matters raised during my review

- Matters relevant to effects within the boundaries of the NoRs
- Mill Road dependencies
- Effect on existing vehicle accesses to private properties adjacent to the NoRs
- Effect of the change in road level relative to adjacent land/private property access
- Closure of the Waihoehoe Road/Flanagan Road intersection
- Closure of the Bremner Road/Creek Street intersection
- Safety effects on the proposed Great South Road/Tui Street intersection
- Opāheke Road localised improvements
- Lack of tie in details to the existing transport network at the Waihoehoe Road/Drury Hills Road intersection
- Lack of tie in details to the existing transport network at the Ponga Road/Jack Paterson Road intersection.
- Construction effects including staging.

Submissions that raised matters that I support and that were not already addressed as part of my review of the lodged application are

- NoR D2: Submission 5. Melanie Jane Hendricksen, Kerry Dean Hendricksen and Warwick Lyndon Bremner. This submission relates to private property access, specifically, access to a consented building.
- NoR D5: Submission 06. Hayes Family Trust. Again, related to property access. SG has confirmed that access to the property can be maintained from Opāheke Road, and I consider that the

"Existing Property Access" condition, discussed in Section 3.3, ensures that the submitter will be consulted as the project progresses.

#### In summary

- I consider that the deferral of funding for and therefore construction of Mill Road does not have a consequential impact on NoR D1 – D5
- I consider that potential effects on existing vehicle crossings adjoining the boundaries of NoR D1

   D5 can be assessed and addressed during the detailed design stage of the projects. I recommend that the "Existing Property Access" condition, offered by SG, is accepted with amendments as shown in red, and that this condition is applied to all NoRs in this package

#### Condition xx: Existing Property Access, on-site parking and manoeuvring areas

Where existing property vehicle access Where the accessibility, location and/or design of property vehicle access (including vehicle crossings and accessways), on-site parking and manoeuvring areas which exists at the time the Outline Plan is submitted is altered by the project, the Requiring Authority shall consult with the directly affected landowner regarding the required changes at least 6 months prior to the Start of Construction, and the Outline Plan shall demonstrate how safe alternate access will be provided the affected areas will be relocated or reinstated to achieve compliance with relevant AUP standards (or any subsequent standards) or to a similar location and standard to that existing, unless otherwise agreed with the affected landowner

- I consider that potential differences between the relative level of the road and adjoining land are unlikely to have a transport effect on future land development, however I recommend that Council's Urban Design expert comment on how this may affect built form outcomes
- I recommend that NoR D2 Condition 13: Closure of Flanagan Road Intersection with Waihoehoe Road, offered by the applicant should be adopted by Council
- I recommend that NoR D2 Condition 14: Closure of Creek Street Intersection with Bremner Road, offered by the applicant should be adopted by Council.
- I recommend that the "Realignment of Tui Street" condition for NoR D2, offered by SG, is accepted with amendments as shown in red

#### Condition xx: Realignment of Tui Street

The Outline Plan shall demonstrate how the realignment of Tui Street provides for safe and legible access for the Drury and Districts Rugby Football and Recreation Club and community facilities using and the use of the Drury Domain from Tui Street and Great South Road and the use of the Drury Domain. This shall include consideration of a left in turn at Waihoehoe Road and confirmation of completion of a safety audit. This shall include the Outline Plan making provision for permanent left turn access from Waihoehoe Road to the realigned Tui Street unless alternative access can be provided and a road safety audit being submitted with the Outline Plan, The road safety audit shall assess the access and safety effects of turning restrictions at the Great South Road/Tui Street intersection, including likely rerouting and potential u-turning movements, and recommend mitigation measures where required, including measures to be implemented as part of the detailed design of the Project

- I recommend that the Stakeholder and Communication Management Plan conditions proposed for each NoR be amended to ensure engagement is undertaken with affected parties
- I recommend that Council's Planner consider who is responsible for updating the Auckland Unitary Plan Arterial Road Control, and when this should occur

Should my recommendations be adopted, I consider, from a transportation perspective that the NoRs can be approved and that they will support a safe and efficient transport network.

# CONTENTS

1	INTRO	DDUCTION	1
2	SUM	MARY OF THE NORS	3
	2.1	NoR D1: State Highway 22	4
	2.2	NoR D2: Jesmond to Waihoehoe West	5
	2.3	NoR D3: Waihoehoe Road East	6
	2.4	NoR D4: Opāheke North-South FTN Arterial	7
	2.5	NoR D5: Ponga Road and Opāheke Road Upgrade	8
3	MY R	EVIEW OF TRANSPORT MATTERS	9
	3.1	Matters relevant to effects within the boundaries of the NoRs	9
	3.2	Mill Road dependencies	D
	3.3	Effects on existing vehicle accesses1	1
	3.4	Effect of the change in road level relative to adjacent land	2
	3.5	Closure of the Waihoehoe Road/Flanagan Road intersection1	2
	3.6	Closure of the Bremner Road/Creek Street intersection	3
	3.7	Safety effects at the Great South Road/Tui Street intersection	3
	3.8	Opāheke Road localised improvements1	5
	3.9	Lack of tie in details to the existing transport network – NoR D3 and Drury Hills Road 1	6
	3.10	Lack of tie in details to the existing transport network – NoR D5 and Jack Paterson Road 1	7
	3.11	Construction effects including staging 1	9
3	3.12	Auckland Unitary Plan: Arterial Road control1	9
4	MY R	EVIEW OF SUBMISSIONS	0
	4.1	Submissions	0
	4.2	Local board feedback 20	0
5	SUM	MARY AND CONCLUSION	1

# **APPENDICES**

APPENDIX A SECTION 92 REVIEW REPORT

APPENDIX B SUBMISSION SUMMARY

# **1 INTRODUCTION**

This report has been completed by Mat Collins (Associate) with assistance and review by Terry Church (Senior Associate). Both Terry and I are experts in the field of transport planning and engineering. We both have a sound knowledge of the Auckland Unitary Plan. Terry and I frequently attend Council and Environment Court mediation and hearings as transport experts for local government, road controlling authorities and private concerns.

In March 2020 Auckland Council (Council) requested Flow Transportation Specialists (Flow) to assist with the review of transportation matters associated with five Notices of Requirement (NoRs), which have been prepared by Te Tupu Ngātahi Supporting Growth (SG) on behalf of Auckland Transport (AT) and Waka Kotahi New Zealand Transport Agency (Waka Kotahi). Flow has been involved prior to the lodgement of the NoRs and has had multiple meetings with SG through the lodgement and notification periods.

The NoRs seek to alter an existing designation and to introduce new designations for future strategic transport corridors to support the planned urban growth in the Drury-Opāheke area of South Auckland.

The five NoRs are outlined below

- D1 Alteration to Waka Kotahi designation 6707 SH22 (Waka Kotahi)
- D2 Jesmond to Waihoehoe West Frequent Transit Network (FTN) Upgrade (AT)
- D3 Waihoehoe Road East Upgrade (AT)
- D4 Opāheke North-South FTN Arterial (AT)
- D5 Ponga Road and Opāheke Road Upgrade (AT).

The scope of this specialist transport report is to assist Council in determining the transport outcomes of the NoRs and includes the following

- A summary of the NoRs focusing on transport matters
- A review of the material provided to support the application for the NoRs
- Summary of submissions, relating to transport matters only
- My recommendations.

I have reviewed the following documents

- Drury Arterial Network Assessment of Effects on the Environment, prepared by Te Tupu Ngātahi Supporting Growth, dated January 2021
- NOR D1, D2, D3, D4, and D5 drawing packages, prepared by Te Tupu Ngātahi Supporting Growth, dated 27 January 2021
- Drury Arterial Network Assessment of Transport Effects, prepared by Te Tupu Ngātahi Supporting Growth, dated January 2021

- Traffic model files, provided via email<sup>1</sup>
- Response to s92 Further Information Request for the Drury Arterial Network, prepared by Te Tupu Ngātahi Supporting Growth, dated 7 April 2021
- Response to additional s92 Further Information Request for the Drury Arterial Network, prepared by Te Tupu Ngātahi Supporting Growth, dated 25 June 2021
- Further information, including
  - Indicative designs for the NoR D5/Ponga Road/Jack Paterson intersection and the NoR D3/Waihoehoe Road/Drury Hills Road intersection, provided by email<sup>2</sup>
  - Tui Street realignment, provided by email<sup>3</sup>.
- Submissions and Local Board resolutions relevant to transport matters, as outlined in Section 4.

 <sup>&</sup>lt;sup>1</sup> RE: Modelling files, received from Werner Pretorius <u>Werner.Pretorius@supportinggrowth.nz</u>, Tue 9/02/2021 3:51 PM
 <sup>2</sup> Drury Arterial NoRs: Safe Tie In at Rural Boundary (Jack Paterson and Drury Hills Roads), received from Helen Hicks <u>Helen.Hicks@supportinggrowth.nz</u>, Sat 31/07/2021 2:04 PM

<sup>&</sup>lt;sup>3</sup> Memo: Information after Council Workshop 15 July 2021, received from Helen Hicks <u>Helen.Hicks@supportinggrowth.nz</u>, Mon 26/07/2021 10:06 PM

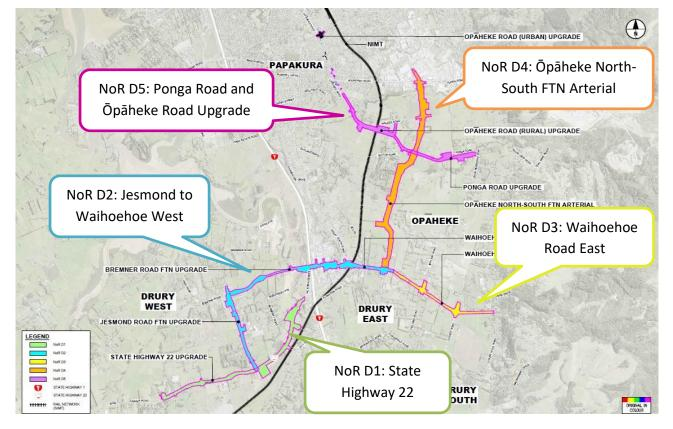
# **2 SUMMARY OF THE NORS**

The five NoRs are shown in Figure 1 and are briefly described in the following sub-sections. The construction timing for each the Drury Project is not certain, with the NoRs seeking designation to allow construction of the corridor interventions when considered appropriate, for example with development of adjacent land occurs or as programmed within the Regional Land Transport Plan (RLTP).

To enable an assessment of the potential effects of the Projects on the environment, SG has assumed that construction will commence

- NoR D1, D2 and D3: by approximately 2028
- NoR D4 and D5: from approximately 2028 to 2048.

#### Figure 1: Overview of the NoRs



# 2.1 NoR D1: State Highway 22

The land to be designated is an area of approximately 12.8ha located on either side of Karaka Road (State Highway 22 (SH22)) in Drury between State Highway 1 (SH1) Drury Interchange and Oira Creek, as shown in Figure 2. While a State Highway designation already exists along this section of corridor (New Zealand Transport Agency 6707), further widening is required to allow for the anticipated corridor improvements. The requirement encroaches on 42 land parcels.

The proposed work includes

 Widening Karaka Road (State Highway 22) from the Drury Interchange at State Highway 1 (SH1) to Oira Creek to a four-lane urban arterial with separated active transport facilities.



#### Figure 2: NoR D1 overview

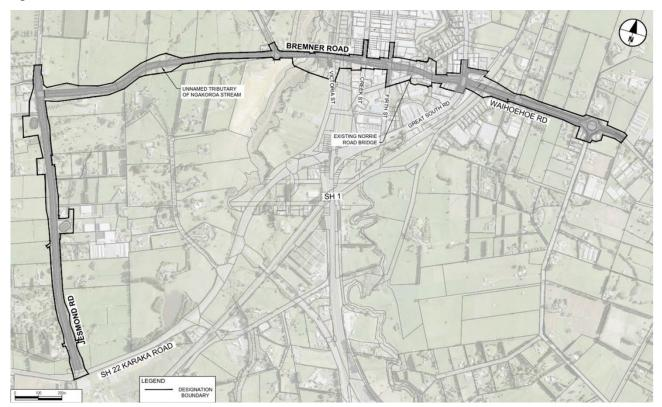
flow TRANSPORTATION SPECIALISTS LTD Level 1, 11 Blake Street, Ponsonby | PO Box 47497, Ponsonby, Auckland 1144 | p 09 970 3820 | f 09 970 3890 | www.fpwgz.com

# 2.2 NoR D2: Jesmond to Waihoehoe West

The land to be designated is located in Drury and includes Jesmond Road (from State Highway 22) and a new East-West link that connects through to Bremner Road through to Waihoehoe Road east of Fitzgerald Road, as shown in Figure 3. The requirement encroaches 111 land parcels (not including legal roads).

The proposed work includes

- Widening Jesmond Road between SH22 and 256 Jesmond Road to a four-lane FTN urban arterial with separated active transport facilities
- A four-lane FTN urban arterial with separated active transport facilities from Jesmond Road to Norrie Road. It includes upgrading existing and constructing new transport corridors
- Widening of Waihoehoe Road from the Norrie Road/Great South Road intersection to Fitzgerald Road to a four-lane FTN urban arterial with separated active transport facilities.



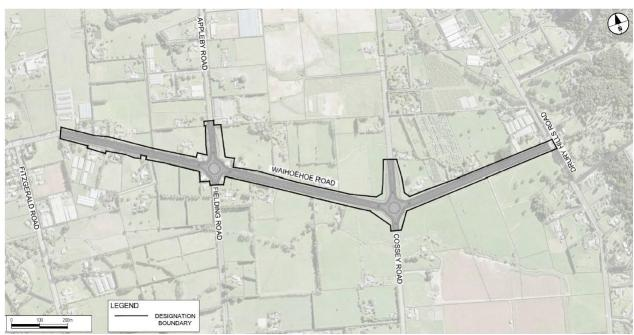
#### Figure 3: NoR D2 overview

# 2.3 NoR D3: Waihoehoe Road East

The land to be designated is located in Drury East between Fitzgerald Road (some 140m to the east) and Drury Hills Road, as shown in Figure 4. The requirement encroaches 33 land parcels (not including legal roads).

The proposed work includes

• Widening of Waihoehoe Road east of Fitzgerald Road to Drury Hills Road to a two-lane urban arterial with separated active transport facilities.



#### Figure 4: NoR D3 overview

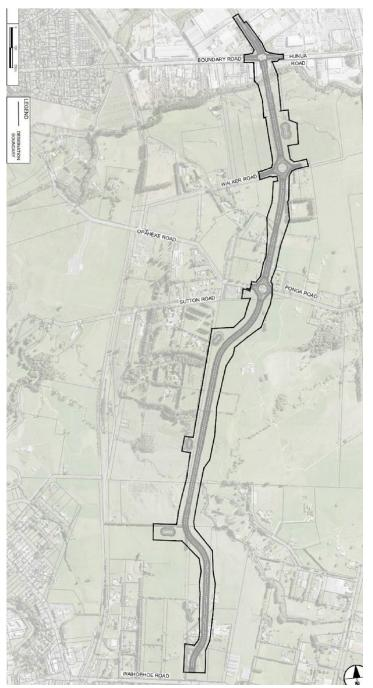
# 2.4 NoR D4: Opāheke North-South FTN Arterial

The land to be designated is located in the Drury-Opāheke area and sits between Waihoehoe Road and Hunua Road, as shown in Figure 5. The requirement applies to 35 land parcels (not including legal roads).

The proposed work includes

• A new four-lane FTN urban arterial with separated active transport facilities from Hunua Road in the north to Waihoehoe Road in the south.

#### Figure 5: NoR D4 overview



# 2.5 NoR D5: Ponga Road and Opāheke Road Upgrade

The land to be designated is in Opāheke along Ponga Road and Opāheke Road from Jack Paterson Road in Opāheke to Settlement Road in Papakura, as shown in Figure 6. The requirement encroaches 67 land parcels (not including legal roads).

The proposed work includes

- Widening of Ponga Road from Opāheke Road to Jack Paterson Road to a two-lane urban arterial with separated active transport facilities
- Widening of Opāheke Road from the extent of the Future Urban Zone (FUZ) in the north to Ponga Road in the south to a two-lane urban arterial with separated active transport facilities
- Upgrade of the Opāheke Road/Settlement Road intersection to a roundabout with active transport facilities, including crossing facilities and re-grading of nine private driveways.

# And a second sec

#### Figure 6: NoR D5 overview

#### 3 **MY REVIEW OF TRANSPORT MATTERS**

A summary of all the transportation matters raised throughout my review, including Section 92 information requests, is contained in Appendix A. The following subsections summarise the key transport matters raised during my review, which include

- Matters relevant to effects within the boundaries of the NoRs ٠
- Mill Road dependencies ٠
- Effect on existing vehicle accesses to private properties adjacent to the NoRs ٠
- Effect of the change in road level relative to adjacent land/private property access ٠
- ٠ Closure of the Waihoehoe Road/Flanagan Road intersection
- ٠ Closure of the Bremner Road/Creek Street intersection
- ٠ Safety effects on the proposed Great South Road/Tui Street intersection
- **Opāheke Road localised improvements** ٠
- Lack of tie in details to the existing transport network at the Waihoehoe Road/Drury Hills Road ٠ intersection
- Lack of tie in details to the existing transport network at the Ponga Road/Jack Paterson Road intersection.
- Construction effects including staging.

My position is provided for each transport matter.

# 3.1 Matters relevant to effects within the boundaries of the NoRs

As part of my review, I queried several matters that may be consequential to the boundaries of the NoRs, though the effects of these matters would be contained within the proposed designation boundary and/or the existing legal road. Therefore, they are a matter for the requiring authority to consider rather than the consenting authority. These matters included

- ٠ The Norrie Road realignment. I queried whether sufficient optioneering had been undertaken to support Option B1 rather than Option A<sup>4</sup> (NoR: D2)
- A direct road connection from Drury Interchange into Private Plan Change 48 (PPC48). I noted in my review that the traffic model used to support the NoRs included a direct road connection between Drury Interchange and the future Metropolitan Centre proposed as part of PPC48, despite this connection being opposed by Waka Kotahi in its submission on PPC48 and the uncertainty at this time as to the form and function of this link.
- A new road connection to Hunua Road through live zoned land. I noted in my review that the ٠ traffic model used to support the NoRs included a new road connection between Hunua Road and Walker Road. While this connection is consistent with the Drury-Opāheke Structure Plan, it would require the acquisition of developed industrial land which is not included through these NORs and

**flow** TRANSPORTATION SPECIALISTS LTD

<sup>&</sup>lt;sup>4</sup> Option A and Option B1 are detailed in Table 11-12 of Appendix A – Assessment of Alternatives of the application

therefore may be somewhat uncertain. As such, I queried whether it is reasonable to assume this traffic link in the assessment

- Public Transport effects. I queried whether there had been sufficient consideration of routing and frequency of future public transport services along the Opāheke North-South (NoR: D4)
- Opāheke Road/Liverpool Street intersection. I queried whether the access effects of closing the Opāheke Road/Liverpool Street intersection had been considered
- Pukekohe Expressway. I queried what effects a delay in the delivery of the Pukekohe Expressway might have on NoR: D1
- Hunua Road/Settlement Road intersection. I noted in my review that the traffic model used to support the NoRs included changes to the priority of this intersection, although these changes were not included within the NoRs
- Hunua Road/Croskery Road intersection. I noted in my review that the traffic model used to support the NoRs included changes to the form of this intersection to a roundabout, although these changes were not included within the NoRs
- Opāheke N-S arterial intersections with Walker Road and Ponga Road. I noted in my review that in the traffic model used to support the NoRs, the Opāheke N-S arterial intersections with Walker Road and Ponga Road are assumed to be signalised intersections. However, the designation layout includes roundabouts at both intersections
- Sutton Road at-grade rail crossing closure. I noted in my review that the traffic model used to support the NoRs included the closure of the Sutton Road at-grade rail crossing, although this change was not included within the NoRs.

# Outcome: Transport effects within the proposed designation boundaries are for the requiring authority to consider, I do not discuss them further in my report.

# 3.2 Mill Road dependencies

At the time SG lodged the application documents for the NoRs, the Mill Road corridor, between Drury South Interchange and Manukau was included in the New Zealand Upgrade Programme (NZUP) and was therefore considered to be funded and expected to be operational by 2028. However, the Government announced on 4th June 2021 that the funding for the Mill Road project and elements of the Papakura to Bombay Project, being the widening of the Southern Motorway (SH1) between Drury Interchange and a new Drury South Interchange (Stage 2) which connects to Mill Road has been deferred.

I queried whether the deferral of funding had a material effect on the assumptions contained within the NoR applications (particularly construction effects), or the indicative design drawings.

In their response, SG provided the view that no material changes were required to the transport effects assessment for the NoRs and that the Mill Road corridor remains a part of the Supporting Growth South Indicative Transport Network, like several other unfunded projects included in potential future-year scenarios used in the assessments such as Pukekohe Expressway. The SG view is that the amount of growth within the Drury area should be integrated with the infrastructure capacity that is available, and that these NoR corridors would not change to replace the function of Mill Road.

**flow** TRANSPORTATION SPECIALISTS LTD

Level 1, 11 Blake Street, Ponsonby | PO Box 47497, Ponsonby, Auckland 1144 | p 09 970 3820 | f 09 970 3890 | wm m m 2.com

I agree with SG's view that the release of any Future Urban Zone land in the Drury area for urbanisation needs to be integrated with the transport infrastructure that is planned and funded to support it. In the instance that Mill Road was not in place, the form and function of the NoR corridors would unlikely change, but the amount of development enabled within Drury may decrease.

However, I consider that NoR D3 should demonstrate an appropriate tie in between the upgraded Waihoehoe Road and Drury Hills Road (the assumed future route of Mill Road). I discuss this matter further in Section 3.9 of this report.

While the lodged NoR documents do not include traffic modelling to determine the potential effects on the transport network during the construction phase, in my opinion Mill Road is likely to have a significant influence on network efficiency effects during the construction of the NoR projects. This is consistent with SG's commentary on the closure of SH1 during NoR D2, as discussed in Section 7.3.3.2.1 temporary traffic management of the Assessment of Transport Effects. I discuss construction effects further in Section 3.11 of this report.

# *Outcome: I consider that the deferral of funding for and therefore construction of Mill Road does not have a consequential impact on NoR D1 – D5.*

# **3.3** Effects on existing vehicle accesses

As part of my review, I queried how existing vehicle accesses might be affected by the NoRs through design aspects such as

- proposed raised medians, which prevent right turns into and out of properties
- changes to the relative level of the road, including up to 1:3 batters, leading to changes to gradients for property accesses
- temporary access restrictions and/or damage caused during the construction phase.

Further, several submitters have raised concerns about how the project works might alter their existing private property accessways.

In their response, SG explained that the detailed design has not yet occurred, including detail regarding how individual vehicle access restrictions will be mitigated. SG consider that this should be assessed at the time of implementation of the projects, based on what vehicle accessways exist at the time and the movements required to operate both the transport corridors and property access safely and efficiently. SG suggested that this matter would be better addressed via an outcome-based condition, which it put forward to Council for consideration.

Following discussion with Council's Planner, I recommend that amendments are made to the condition offered by SG.

Outcome: I recommend that the "Existing Property Access" condition, offered by SG, is accepted with amendments as shown in red, and that this condition is applied to all NoRs in this package

#### Condition xx: Existing Property Access, on-site parking and manoeuvring areas

**flow** TRANSPORTATION SPECIALISTS LTD

Where existing property vehicle access Where the accessibility, location and/or design of property vehicle access (including vehicle crossings and accessways), on-site parking and manoeuvring areas which exists at the time the Outline Plan is submitted is altered by the project, the Requiring Authority shall consult with the directly affected landowner regarding the required changes at least 6 months prior to the Start of Construction, and the Outline Plan shall demonstrate how safe alternate access will be provided the affected areas will be relocated or reinstated to achieve compliance with relevant AUP standards (or any subsequent standards) or to a similar location and standard to that existing, unless otherwise agreed with the affected landowner.

# 3.4 change in road level relative to adjacent land

As part of my review, I queried how changes to the relative level of the road, including up to 1:3 batters, could affect the future development of adjacent land.

In its response, SG explained that

- no future direct vehicle accesses to the arterial roads were anticipated, as all future vehicle access would be via local roads and collector roads
- there was the opportunity to lower or raise the relative level of the road to match with the development plans of adjacent landowners during the detail design phase.

From a transport perspective I support SG's assumption that all future vehicle access to adjacent properties should be via local and collector roads, however I note that the Auckland Unitary Plan allows for vehicle crossings on Arterial Roads as a Restricted Discretionary Activity. As such, suggesting that no future direct vehicle accesses to arterial roads will occur would in my view be overly optimistic. However, I note that Council's Urban Design expert should comment on how the difference in relative level may affect built form outcomes.

Outcome: I consider that potential differences between the relative level of the road and adjoining land are unlikely to have a transport effect on future land development, however I recommend that Council's Urban Design expert comment on how this may affect built form outcomes.

# 3.5 Closure of the Waihoehoe Road/Flanagan Road intersection

In my review, I questioned how the closure of the Waihoehoe Road/Flanagan Road intersection would be managed, as it would require a new road to be constructed between Fitzgerald Road and Waihoehoe Road to allow continued access to properties on Fitzgerald Road, which is not provided for in NoR D2.

The applicant responded by explaining that alternative access would be included as part of the future NoR for the Drury Central Train Station and that construction works between the two projects is expected to be coordinated. However, to address the possibility that works under NoR D2 proceed the Drury Central Rail Station project, the applicant has offered Condition 13, which requires the project to provide alternative access to Flanagan Road if the closure of the intersection has not been progressed as part of the Drury Central Train Station project.

I recommend that Council adopt the offered condition.

Outcome: I recommend that NoR D2 Condition 13: Closure of Flanagan Road Intersection with Waihoehoe Road, offered by the applicant should be adopted by Council.

# 3.6 Closure of the Bremner Road/Creek Street intersection

Drawing SG-DRG-STH-04-CI-2103 shows the closure of the southern leg of the Bremner Road/Creek Street intersection. I noted during my review that the design does not demonstrate that a vehicle turning head can be accommodated within the proposed designation boundary and/or the existing legal road boundary. My concern is that heavy vehicles accessing Creek Street, an industrial area may not be able to turn around within the legal road. Given the surrounding land use is predominately light industrial, a high proportion of traffic movements on Creek Street can be expected to be heavy vehicles.

SG suggested that this matter could be addressed via a condition, which it put forward to Council for consideration.

Outcome: I recommend that NoR D2 Condition 14: Closure of Creek Street Intersection with Bremner Road, offered by the applicant should be adopted by Council.

# 3.7 Safety effects at the Great South Road/Tui Street intersection

NoR D2 shows the realignment of Tui Street, to form a new intersection with Great South Road as shown in Figure 7. I queried whether the proximity of the proposed intersection with the upgraded Great South Road/Waihoehoe Road intersection (to traffic signals) is likely to create safety issues for drivers turning right into and out of Tui Street. The applicant responded by stating that right turns into and out of Tui Street would be prohibited and that the Project will be subject to a detailed safety audit prior to construction.

I note that two land parcels gain access from Tui Street

- 232 Great South Road
- 8R and Lot 1 DP 41336, ALLOT 297 Parish OF OPAHEKE, Lot 3 DP 31548 (collectively known as Drury Domain).

Along with Council Community Facilities staff I investigated whether Tui Street could be closed, and alternative access to Drury Domain could be provided via Great South Road near the Cameron Place intersection with Great South Road, as shown in Figure 8. However, following discussions with Auckland Council Community Facilities staff I understand that relocating the access and parking for Drury Domain to the northern side of the Drury Domain Club Rooms may not be supported.

I further questioned SG on the access and safety effects of restricting right turns at the proposed Great South Road/Tui Street intersection, as this will result in detours and potentially unsafe u-turn manoeuvres, as drivers arrive from the south and/or depart to the north. In response, SG stated it was investigating whether a left turn into Tui Street could be provided from Waihoehoe Road, which would mitigate effects from prohibiting right turns in from Great South Road, however this would not be included within the NoR drawings. I have indicatively marked this in Figure 7. SG suggested that this matter could be addressed via a condition, which it put forward to Council for consideration.

**flow** TRANSPORTATION SPECIALISTS LTD

Level 1, 11 Blake Street, Ponsonby | PO Box 47497, Ponsonby, Auckland 1144 | p 09 970 3820 | f 09 970 3890 | wm mm 2.com

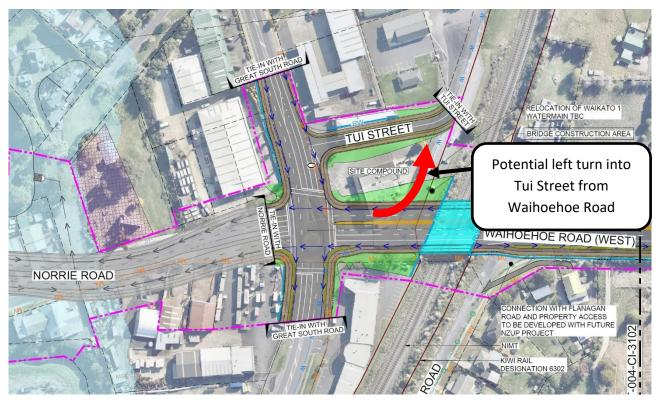
Following discussion with Council's Planner, I recommend that amendments are made to the condition offered by SG.

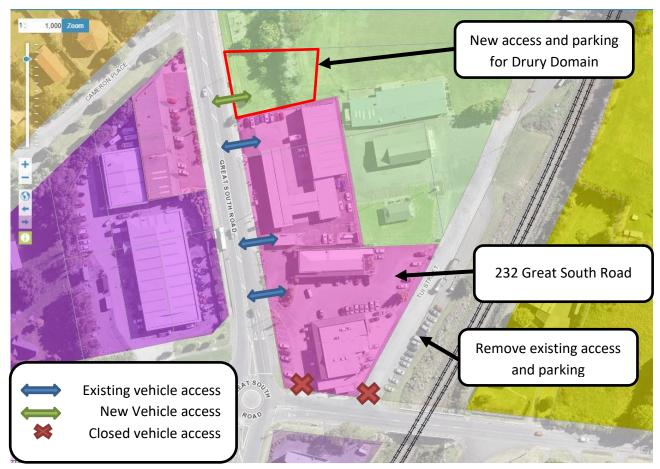
Outcome: I recommend that the "Realignment of Tui Street" condition for NoR D2, offered by SG, is accepted with amendments as shown in red

#### Condition xx: Realignment of Tui Street

The Outline Plan shall demonstrate how the realignment of Tui Street provides for safe and legible access for the Drury and Districts Rugby Football and Recreation Club and community facilities using and the use of the Drury Domain from Tui Street and Great South Road and the use of the Drury Domain. This shall include consideration of a left in turn at Waihoehoe Road and confirmation of completion of a safety audit. This shall include the Outline Plan making provision for permanent left turn access from Waihoehoe Road to the realigned Tui Street unless alternative access can be provided and a road safety audit being submitted with the Outline Plan, The road safety audit shall assess the access and safety effects of turning restrictions at the Great South Road/Tui Street intersection, including likely rerouting and potential u-turning movements, and recommend mitigation measures where required, including measures to be implemented as part of the detailed design of the Project.

Figure 7: Except from drawing SGA-DRG-STH-04-CI-3101, showing potential left turn access





#### Figure 8: Alternative location for Drury Domain access and parking

#### 3.8 Opāheke Road localised improvements

I noted in my review that the traffic model used to support the NoRs predicts a significant increase in traffic on Opāheke Road. For example, the base traffic model assumes some 150 vehicles northbound on Opāheke Road about Boundary Road during peak hours, with this predicted to increase to some 750 vehicles per hour as a result of the Drury Arterial network.

While the boundary of NoR D5 includes several existing vehicle crossings on Opāheke Road, where localised works are required, the NoR does not provide comment on the extent to which turning lanes and localised intersection improvements may be required. For example, right turning storage space will likely be required at local road intersections to ensure right turning vehicles can stack safely based on the increased demand predicted along this route.

The applicant considers that NoR D5 does not preclude future localised intersection improvements that might be needed in the future. I agree with this feedback and note that the width of the designation generally allows for designs to consider longer turning bays if needed through the detailed design phase.

Outcome: No further action is required as part of the NoR.

# 3.9 Lack of tie in details to the existing transport network – NoR D3 and Drury Hills Road

I queried with SG whether a safe transition between an urbanised arterial (NoR D3) and a rural local road (Drury Hills Road) could be accommodated within the proposed designation boundary and/or the existing legal road boundary. As shown in Figure 9, Drawing SGA-DRG-STH-004-CI-4103 does not include an appropriate tie in to Drury Hills Road. I consider that this is particularly relevant given the deferral of funding for Mill Road (which is assumed to be along Drury Hills Road for this section of the Mill Road project).

In response to my query, SG stated that the existing legal road boundary and the proposed designation boundary provide sufficient footprint to enable a tie in to be formed.

As the western side of Drury Hills Road is the current Rural Urban Boundary (RUB), it is possible that Drury Hills Road will not be urbanised in conjunction with adjacent land-use consent applications. It is therefore possible that the requiring authority will need to include the transition from a rural to urban road environment within its works for NoR D3.

In response to my further query, SG provided an indicative intersection design to demonstrate how the transition might be constructed (shown in Figure 10). I consider that this conceptual design demonstrates that there is sufficient space to accommodate the intersection and transition, and that the actual arrangement can be determined during the future OPW.

#### Outcome: No further action is required as part of the NoR.

Figure 9: Intersection of Drury Hills Road and Waihoehoe Road, from drawing SGA-DRG-STH-004-CI-4103





#### Figure 10: Indicative design for NoR D3/Waihoehoe Road/Drury Hills Road intersection<sup>6</sup>

# 3.10 Lack of tie in details to the existing transport network – NoR D5 and Jack **Paterson Road**

I queried with SG whether a safe transition between an urbanised arterial (NoR D5) and a rural local road (Ponga Road and Jack Paterson Road), could be accommodated within the proposed designation boundary and/or the existing legal road boundary. As shown in Figure 11, Drawing SGA-DRG-STH-004-CI-8102 does not include an appropriate tie in to Ponga Road.

In response to my query, SG stated that the existing legal road boundary and the proposed designation boundary provide sufficient footprint to enable a tie in to be formed.

As the southern side of Ponga Road is the current RUB, it is possible that Ponga Road will not be urbanised in conjunction with adjacent land-use consent applications. It is therefore possible that the requiring authority will need to include the transition from a rural to urban road environment within its works for NoR D5.

In response to my further query, SG provided an indicative intersection design to demonstrate how the transition might be constructed (shown in Figure 12). I consider that this conceptual design demonstrates that there is sufficient space to accommodate the intersection and transition, and that the actual arrangement can be determined during the future OPW.

**flow** TRANSPORTATION SPECIALISTS LTD

Level 1, 11 Blake Street, Ponsonby | PO Box 47497, Ponsonby, Auckland 1144 | p 09 970 3820 | f 09 970 3890 | www.fow z.com

<sup>&</sup>lt;sup>6</sup> Drawing SGA-004-NoR-PIV Waihoehoe Drury Hills Tie In Option, provided via email, Drury Arterial NoRs: Safe Tie In at Rural Boundary (Jack Paterson and Drury Hills Roads), received from Helen Hicks Helen. Hicks@supportinggrowth.nz, Sat 31/07/2021 2:04 PM

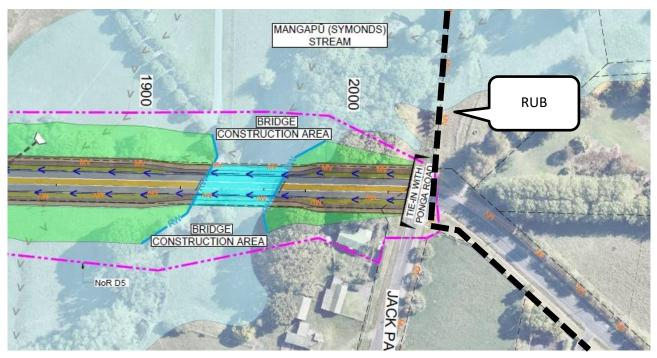
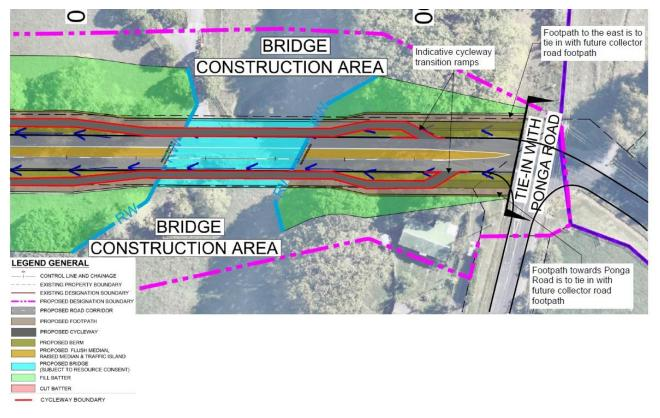


Figure 11: Intersection of Ponga Road and Jack Paterson Road, from drawing SGA-DRG-STH-04-CI-8102

Figure 12: Indicative design for NoR D5/Ponga Road/Jack Paterson Road intersection<sup>7</sup>



<sup>&</sup>lt;sup>7</sup> Drawing SGA-004-NoR-PIV Ponga Jack Paterson Tie In Option, provided via email, Drury Arterial NoRs: Safe Tie In at Rural Boundary (Jack Paterson and Drury Hills Roads), received from Helen Hicks <u>Helen.Hicks@supportinggrowth.nz</u>, Sat 31/07/2021 2:04 PM

# 3.11 Engagement and communication

Section 5.2 of the Assessment of Transport Effects identifies the methodology used to assess the potential construction traffic effects, including consideration of any works that should not occur at the same time. The assessment is high level out of necessity, as the actual effects on the transport network, including congestion effects, cannot be accurately predicted at this stage. In my view the construction effects should be further investigated as part of future Construction Traffic Management Plan (CTMP), as proposed by the applicant and provided for in Condition 17.

However, the applicant's CTMP condition only requires the requiring authority to submit the CTMP to Council for information. In my view there is insufficient detail in the NoRs to allow Council and other affected parties to fully understand the access, safety, and efficiency effects, nor does the CTMP condition provide Council with the opportunity to consider these effects at a future stage.

I accept that the future CTMPs will be subject to internal checks and balances within the respective Road Controlling Authorities, however I consider that the Requiring Authority should continue engagement with affected parties up to and including during the construction phase.

I consider that the Stakeholder and Communication Management Plan should be amended to require "engagement and communication" with affect parties rather than just "communication".

Outcome: I recommend that the Stakeholder and Communication Management Plan conditions proposed for each NoR be amended to ensure engagement is undertaken with affected parties.

# **3.12 Auckland Unitary Plan: Arterial Road control**

It is not clear when the Auckland Unitary Plan Arterial Road Control will be updated to reflect the future arterial roads, should the notices of requirements be approved, and who would be responsible for ensuring such an update.

Outcome: I recommend that Council's Planner consider who is responsible for updating the Auckland Unitary Plan Arterial Road Control, and when this should occur.

# 4 MY REVIEW OF SUBMISSIONS

# 4.1 Submissions

Multiple submissions related to transport matters were received. Some submitters made submissions on several NoRs, and some submitters made a submission on a single NoR but their submission was relevant to multiple NoRs.

Submissions that raised matters that I support and that were not already addressed as part of my review of the lodged application are

- NoR D2: Submission 5. Melanie Jane Hendricksen, Kerry Dean Hendricksen and Warwick Lyndon Bremner.
  - Relates to Lot 1 DP 495426
  - The submitters' request that the extent of the designation boundary be adjusted to enable an accessway from Creek Street to be reinstated.
  - I support the submitters request as it appears that this will not have a fundamental effect on the implementation of the NoR D2 project
- NoR D5: Submissions 06. Hayes Family Trust.
  - Relates to 174 Opāheke Road
  - Seeks that provision for access to the property to allow future subdivision be provided
  - I support the submitters' request in part. SG has confirmed that access to the property can be maintained from Opāheke Road<sup>8</sup>. I consider that the "Existing Property Access" condition, discussed in Section 3.3, ensures that the submitter will be consulted as the project progresses.

Details of the submissions and my comments are provided Table 1 in Appendix B.

## 4.2 Local board feedback

I have reviewed Local Board feedback from

- Franklin Local Board, minutes from Tuesday 22 June 2021 meeting
- Papakura Local Board, minutes from Wednesday 23 June 2021 meeting.

There were no matters raised by the Local Boards that I had not already considered as part of my review.

**flow** TRANSPORTATION SPECIALISTS LTD

<sup>&</sup>lt;sup>8</sup> Memo: Information after Council Workshop 15 July 2021, received from Helen Hicks <u>Helen.Hicks@supportinggrowth.nz</u>, Mon 26/07/2021 10:06 PM

# 5 SUMMARY AND CONCLUSION

I have reviewed the NoRs application documents, submissions, and further submissions. I consider that several changes to the NoR design, and several new and amended conditions are required to ensure the safe and efficient function of the existing and future transport network.

Submissions that raised matters that I support and that were not already addressed as part of my review of the lodged application are

- NoR D2: Submission 5. Melanie Jane Hendricksen, Kerry Dean Hendricksen and Warwick Lyndon Bremner.
  - Relates to Lot 1 DP 495426
  - The submitters' request that the extent of the designation boundary be adjusted to enable an accessway from Creek Street to be reinstated.
  - I support the submitters request as it appears that this will not have a fundamental effect on the implementation of the NoR D2 project
- NoR D5: Submissions 06. Hayes Family Trust.
  - Relates to 174 Opāheke Road
  - o Seeks that provision for access to the property to allow future subdivision be provided
  - I support the submitters' request in part. SG has confirmed that access to the property can be maintained from Opāheke Road, and I consider that the "Existing Property Access" condition, discussed in Section 3.3, ensures that the submitter will be consulted as the project progresses.

Details of the submissions and my comments are attached to this document.

In summary

- I consider that the deferral of funding for and therefore construction of Mill Road does not have a consequential impact on NoR D1 – D5
- I consider that potential effects on existing vehicle crossings adjoining the boundaries of NoR D1

   D5 can be assessed and addressed during the detailed design stage of the projects. I recommend that the "Existing Property Access" condition, offered by SG, is accepted with amendments as shown in red, and that this condition is applied to all NoRs in this package

#### Condition xx: Existing Property Access, on-site parking and manoeuvring areas

Where existing property vehicle access Where the accessibility, location and/or design of property vehicle access (including vehicle crossings and accessways), on-site parking and manoeuvring areas which exists at the time the Outline Plan is submitted is altered by the project, the Requiring Authority shall consult with the directly affected landowner regarding the required changes at least 6 months prior to the Start of Construction, and the Outline Plan shall demonstrate how safe alternate access will be provided the affected areas will be relocated or reinstated to achieve compliance with relevant AUP <u>standards (or any subsequent standards) or to a similar location and standard to that</u> <u>existing</u>, unless otherwise agreed with the affected landowner

- I consider that potential differences between the relative level of the road and adjoining land are unlikely to have a transport effect on future land development, however I recommend that Council's Urban Design expert comment on how this may affect built form outcomes
- I recommend that NoR D2 Condition 13: Closure of Flanagan Road Intersection with Waihoehoe Road, offered by the applicant should be adopted by Council
- I recommend that NoR D2 Condition 14: Closure of Creek Street Intersection with Bremner Road, offered by the applicant should be adopted by Council.
- I recommend that the "Realignment of Tui Street" condition for NoR D2, offered by SG, is accepted with amendments as shown in red

## Condition xx: Realignment of Tui Street

The Outline Plan shall demonstrate how the realignment of Tui Street provides for safe and legible access for the Drury and Districts Rugby Football and Recreation Club and community facilities using and the use of the Drury Domain from Tui Street and Great South Road and the use of the Drury Domain. This shall include consideration of a left in turn at Waihoehoe Road and confirmation of completion of a safety audit. This shall include the Outline Plan making provision for permanent left turn access from Waihoehoe Road to the realigned Tui Street unless alternative access can be provided and a road safety audit being submitted with the Outline Plan, The road safety audit shall assess the access and safety effects of turning restrictions at the Great South Road/Tui Street intersection, including likely rerouting and potential u-turning movements, and recommend mitigation measures where required, including measures to be implemented as part of the detailed design of the Project

- I recommend that the Stakeholder and Communication Management Plan conditions proposed for each NoR be amended to ensure engagement is undertaken with affected parties
- I recommend that Council's Planner consider who is responsible for updating the Auckland Unitary Plan Arterial Road Control, and when this should occur.

Should my recommendations be adopted, I consider, from a transportation perspective that the NoRs can be approved and that they will support a safe and efficient transport network.

**APPENDIX A** 

# **Section 92 review report**



# technical note

PROJECT	ACXX406: DRURY ARTERIAL NOTICES OF REQUIREMENT
SUBJECT	SECTION 92 INFORMATION REQUESTS
то	SANJAY BANGS
FROM	MAT COLLINS
<b>REVIEWED BY</b>	TERRY CHURCH
DATE	18 FEBRUARY 2021

### **SUMMARY**

Flow Transportation Specialists (Flow) has reviewed the transportation matters associated with five Notices of Requirement, which have been prepared by Te Tupu Ngātahi Supporting Growth on behalf of Auckland Transport and Waka Kotahi New Zealand Transport Agency for the "Drury Arterial Network".

We consider that further information is required to understand the potential transport effects of the projects, with our review placing the outcomes of our review into three categories

- Fundamental Gaps, discussed in Section 3
- Speculative Facts, discussed in Section 4 and
- Inadequate Level of Details, discussed in Section 5.

Section 6 identifies affected landowners/occupiers who may experience adverse operational transport effects. We note that we have not identified landowners/occupiers that may be impacted by construction transport effects, as we consider that it is more appropriate that this be undertaken as part of the Construction Traffic Management Plan that will be prepared as part of future works. A key component of the Construction Traffic Management Plan should be consultation with parties impacted.

Section 7 summarises all information requests contained within our technical note.

This technical note does not contain any recommendation on whether or not the proposal should be approved or declined by the decision-maker.

# **1 INTRODUCTION**

Auckland Council (Council) has requested Flow Transportation Specialists (Flow) to review the transportation matters associated with five Notices of Requirement (NoRs), which have been prepared by Te Tupu Ngātahi Supporting Growth (SGA) on behalf of Auckland Transport (AT) and Waka Kotahi New Zealand Transport Agency (Waka Kotahi). The NoRs seek to alter an existing designation and to introduce new designations for future strategic transport corridors to support the planned urban growth in the Drury-Ōpāheke area of Auckland.

The five NoRs are outlined below

- D1 Alteration to Waka Kotahi designation 6707 SH22 (Waka Kotahi)
- D2 Jesmond to Waihoehoe West Frequent Transit Network (FTN) Upgrade (AT)
- D3 Waihoehoe Road East Upgrade (AT)
- D4 Ōpāheke North-South FTN Arterial (AT)
- D5 Ponga Road and Opāheke Road Upgrade (AT).

This technical note has been requested to

- Confirm whether the submitted information is sufficient, or whether further information is required to understand the effects of the NoRs under section 92 of the Resource Management Act 1991 (RMA) in relation to transport matters
- Assist the Council officers in determining the extent of persons directly affected by the project that should be served notice of the NoRs, in relation to transport matters.

This report is intended to

- Assess the completeness and adequacy review of the information provided by the applicant in relation to transport matters. Specifically, the focus of this report is on
  - o identifying the fundamental gaps (refer Section 3)
  - checking the fundamental facts (refer Section 4)
  - confirming sufficient detail is provided (refer Section 5)
- Assess whether the effects of the proposal in relation to transport matters require the Council to serve notice of the NoRs on persons who are identified as being adversely affected by the applications (refer Section 6).

We have reviewed the following documents

- Drury Arterial Network Assessment of Effects on the Environment, prepared by Te Tupu Ngātahi Supporting Growth, dated January 2021
- NOR D1, D2, D3, D4, and D5 drawing packages, prepared by Te Tupu Ngātahi Supporting Growth, dated 27 January 2021
- Drury Arterial Network Assessment of Transport Effects, prepared by Te Tupu Ngātahi Supporting Growth, dated January 2021

• Traffic model files, provided via email<sup>1</sup>

We note that the traffic model files were received after the lodgement of the application, and that our review of the model is not complete. In relation to the traffic model, we will confirm whether the submitted information is sufficient or whether further information is required in due course.

This technical note does not contain any recommendation on whether or not the proposal should be approved or declined by the decision-maker.

<sup>&</sup>lt;sup>1</sup> RE: Modelling files, received from Werner Pretorius <u>Werner.Pretorius@supportinggrowth.nz</u>, Tue 9/02/2021 3:51 PM

# **2** SUMMARY OF THE NORS

The five NoRs are shown in Figure 1 and briefly described in the following sub-sections. The timing for construction of the Projects within the Drury Package is not certain, with the NoRs seeking designation to allow construction when considered appropriate, for example with development of adjacent land or as programmed within the Regional Land Transport Plan.

To enable an assessment of the potential effects of the Projects on the environment, SGA has assumed that construction will commence

- NoR D1, D2 and D3: by approximately 2028
- NoR D4 and D5: from approximately 2028 to 2048.

#### OPAHEKE ROAD (URBAN) UPGRADE NIMT PAPAKURA NoR D4: Öpäheke North-NoR D5: Ponga Road and South FTN Arterial **Ōpāheke Road Upgrade** OPAHEKE ROAD (RURAL) UPGRADE PONGA ROAD UPGRADE NoR D2: Jesmond to **OPAHEKE NORTH-SOUTH FTN ARTERIA** Waihoehoe West OPAHEKE NoR D3: Waihoehoe WAIHOE **Road East** WAIHOE BREMNER ROAD FTN UPGRADE DRURY WEST DRURY EAST JESMOND ROAD FTN UPGRADE LEGEND STATE HIGHWAY 22 UPGRAD NoR DS NoR D1: State NoR D4 AR DS RURY Highway 22 DUTH

#### Figure 1: NoRs overview

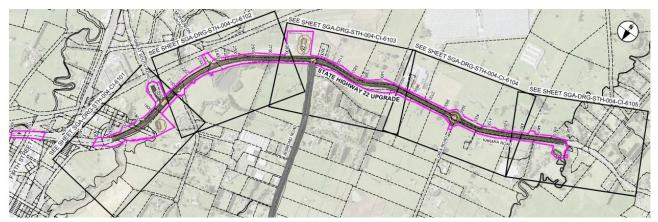
### 2.1 NoR D1: State Highway 22

The land to be designated is an area of approximately 12.8ha located on either side of the existing State Highway 22 (SH22) in Drury between State Highway 1 (SH1) Drury Interchange and Oira Creek, as shown in Figure 2. The requirement applies to 42 land parcels.

The proposed work includes

 Widening of existing state highway from the Drury Interchange at State Highway 1 (SH1) to Oira Creek to a four-lane urban arterial with separated active transport facilities.

#### Figure 2: NoR D1 overview

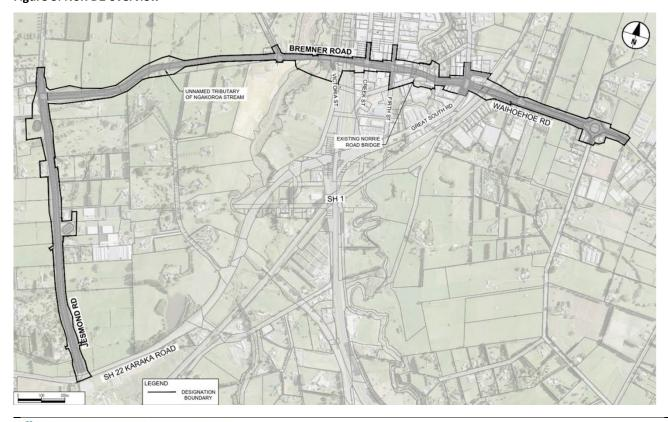


#### 2.2 NoR D2: Jesmond to Waihoehoe West

The land to be designated is located in Drury from Jesmond Road (from State Highway 22) to Waihoehoe Road east of Fitzgerald Road, as shown in Figure 3. The requirement applies to 111 land parcels (not including legal roads).

The proposed work includes

- Widening of the existing Jesmond Road from SH22 to near 256 Jesmond Road to a four-lane FTN urban arterial with separated active transport facilities
- A four-lane FTN urban arterial with separated active transport facilities from Jesmond Road to Norrie Road. It includes upgrading existing and constructing new transport corridors
- Widening of Waihoehoe Road from the Norrie Road/Great South Road intersection to Fitzgerald Road to a four-lane FTN urban arterial with separated active transport facilities.



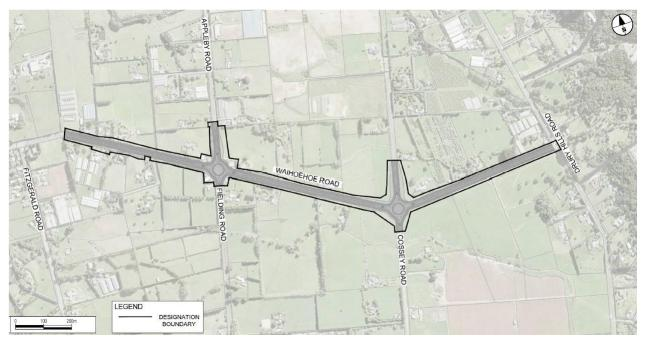
#### Figure 3: NoR D2 overview

#### 2.3 NoR D3: Waihoehoe Road East

The land to be designated is located in Drury East between east of Fitzgerald Road and Drury Hills Road, as shown in Figure 4. The requirement applies to 33 land parcels (not including legal roads).

The proposed work includes

• Widening of Waihoehoe Road east of Fitzgerald Road to Drury Hills Road to a two-lane urban arterial with separated active transport facilities.



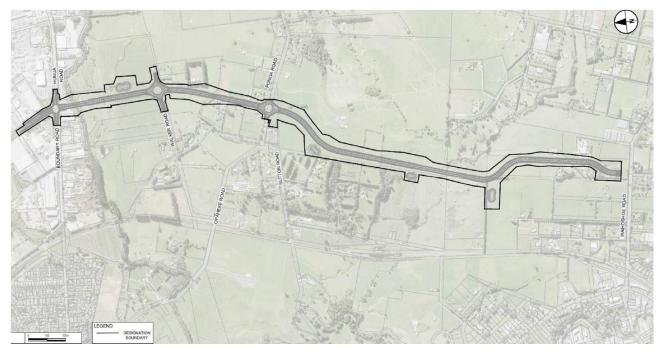
#### Figure 4: NoR D3 overview

### 2.4 NoR D4: Öpäheke North-South FTN Arterial

The land to be designated is located in Drury-Ōpāheke between Waihoehoe Road and Hunua Road, as shown in Figure 5. The requirement applies to 35 land parcels (not including legal roads).

The proposed work includes

• A new four-lane FTN urban arterial with separated active transport facilities from Hunua Road in the north to Waihoehoe Road in the south.



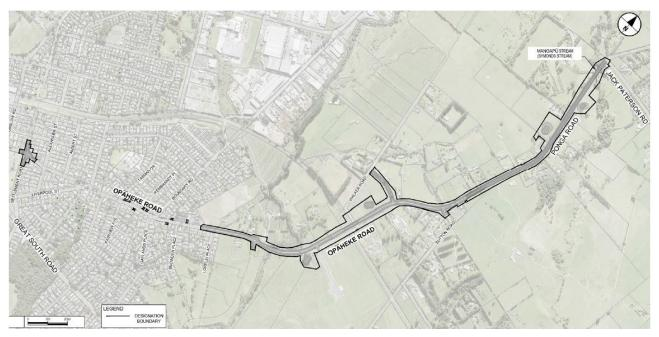
### 2.5 NoR D5: Ponga Road and Opaheke Road Upgrade

The land to be designated is located in Ōpāheke along Ponga Road and Ōpāheke Road from Jack Paterson Road in Ōpāheke to Settlement Road in Papakura, as shown in Figure 6. The requirement applies to 67 land parcels (not including legal roads).

The proposed work includes

- Widening of Ponga Road from Opāheke Road to Jack Paterson Road to a two-lane urban arterial with separated active transport facilities
- Widening of Opāheke Road from the extent of the Future Urban Zone (FUZ) in the north to Ponga Road in the south to a two-lane urban arterial with separated active transport facilities
- Upgrade of the Opāheke Road / Settlement Road intersection to a roundabout with active transport facilities, including crossing facilities and re-grading of nine driveways.

#### Figure 6: NoR D5 overview



## **3 FUNDAMENTAL GAPS IDENTIFIED IN OUR REVIEW**

The following subsections discuss fundamental gaps in the description and extent of the activity and the nature of its effects.

#### 3.1 Fundamental Gap 1: Effects on existing vehicle accesses

Several of the NoRs indicate that the future corridors will have raised central medians. Raised medians will affect existing access to some properties, preventing right turns into and out of existing vehicle crossings. While we appreciate the positive safety and efficiency effects that raised medians can provide for road users travelling along the corridor, we query how and when affected land owners will have the opportunity to have input into the design.

Fundamental gap 1: Please confirm how and when affected land owners will have the opportunity to review and comment on corridor designs that may affect existing access to their properties.

# **4** SPECULATIVE FACTS IDENTIFIED IN OUR REVIEW

The following subsections discuss facts included in the application which we considered to be speculative in nature and may not be based on sound predictions.

#### 4.1 Speculative fact 1: Norrie Road realignment

Section 11.2.4 of Appendix A – Assessment of Alternatives details several options that were considered for the alignment of the Bremner Road FTN through the existing urban area of Drury Village, with Option B1, which is shown in Figure 7, being carried through to NoR D2.

Option A, which is shown below in Figure 8, was discounted for a variety of reasons (detailed in Table 11-12 of Appendix A – Assessment of Alternatives), including perceived congestion effects and it having similar effects on existing businesses compared with Option B1.

A metrics-based comparison of the transport and property effects between options is not provided within the application documents. Without evidence of more rigorous assessment between options for the Norrie Road realignment, we consider that the assumption that Option A results in greater congestion effects while having a similar land take impact may be speculative. For example, intersection options at the intersection of Norrie Street/Firth Street and Bremner Road/Firth Street that maintain priority to east-west movements may be a means to reduce potential congestion effects of Option A.

# Speculative fact 1: the application documents do not provide sufficient evidence to support Norrie Road realignment Option B1 on the grounds of transport benefit and land take effects.



Figure 7: "Option B1" reproduced from Appendix A – Assessment of Alternatives – Figure 11.17

#### Figure 8: "Option A" reproduced from Appendix A – Assessment of Alternatives – Figure 11.10



#### 4.2 Speculative fact 2: Drury Interchange road connection to PPC48

The traffic model used to assess the appropriateness of the NoRs assumes that there is a direct connection between the Kiwi Development (Proposed Private Plan Change 48) and Drury Interchange. We note through the submissions received for PPC48 that Waka Kotahi do not support a direct connection between PPC48 and the Drury Interchange, and as such, the assumption of a connection being in place for the purposes of assessing the NoRs is questionable.

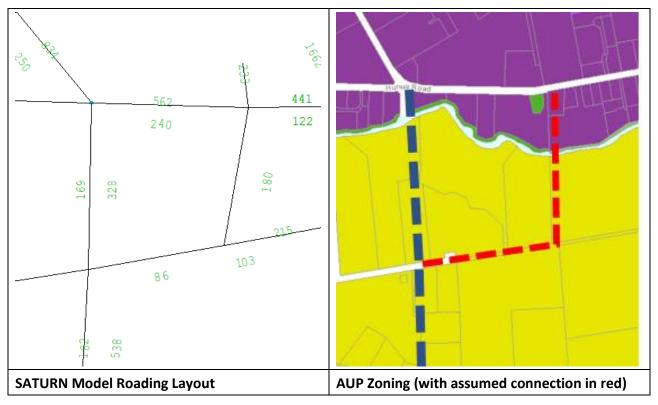
We query what the impacts are to the proposed designation when removing the direct connection, in particular the designation width on Waihoehoe Road (between Great South Road and the Ōpāheke N-S Arterial), and the footprint about the Great South Road/Waihoehoe Road intersection.

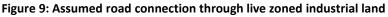
Speculative fact 2: the traffic model used to support the NoRs assumes a direct road connection between the Drury Interchange and PPC48. However, Waka Kotahi's submission on PPC48 opposes this connection. In our view the traffic modelling may underpredict traffic demands on Waihoehoe Road (between Great South Road and the Ōpāheke N-S Arterial), and the Great South Road/Waihoehoe Road intersection.

#### 4.3 Speculative fact 3: new road through live zoned land

The traffic model includes future roads which feature in the Drury-Ōpāheke Structure Plan. While new roads located within the Future Urban Zone can be considered likely, the traffic model includes a new road, south of Hunua Road which connects to NOR D4 (as shown in Figure 9).

We query whether it is feasible to include a future road that passes through live zoned industrial land that would require a designation to enable construction. The road carries some 200 vehicles per hour, which is a reasonable increase in demand. While the midblock design of NoR D4 (approaching Hunua Road) would allow for this increase in demand, we query whether the designation about the intersection of NOR D4/Hunua Road has a sufficient envelope to allow for what may be a slightly higher traffic demand when catering a higher flow should the road assumed through live zoned land not exist in the future.





Speculative fact 3: the traffic model used to support the NoRs assumes a new road connection between the  $\bar{O}p\bar{a}heke$  N-S arterial and Hunua Road, via live zoned industrial land. We query whether it is feasible to include a future road that passes through live zoned industrial land that would require a designation to enable construction. We query whether the designation about the intersection of NoR D4/Hunua Road has a sufficient envelope to allow for a higher traffic demand should the road assumed through live zoned land not exist in the future.

# 5 INADEQUATE LEVEL OF DETAIL IDENTIFIED IN OUR REVIEW

The following subsections discuss matters which we consider have been inadequately assessed in terms of their scale and intensity (significance) on the environment, impacts upon potentially affected persons and/or effectiveness of proposed mitigation measure.

#### 5.1 Inadequate level of detail 1: Public transport effects

Section 7.3.1.4 of the Assessment of Transport Effects report discusses the expected routing and frequency of future public transport services on Jesmond Road, Bremner Road, and Waihoehoe Road, and the modelled journey time savings that are predicted along these corridors. However, the Ōpāheke North-South arterial is not discussed, despite it being identified in NoR: D4 as a FTN arterial.

Inadequate level of detail 1: Please provide further information on the expected frequency of public transport services on the  $\bar{O}p\bar{a}heke$  North-South arterial, and what the anticipated travel time saving (based on ridership rather than vehicle time) will be due to the proposed bus lanes.

#### 5.2 Inadequate level of detail 2: Waihoehoe/Drury Hills intersection

Drawing SGA-DRG-STH-004-CI-4103 does not include an appropriate tie in to Drury Hills Road, as shown in Figure 10. We consider that NoR: D3 should demonstrate an appropriate design for the intersection can be accommodated within the proposed designation boundary and/or the existing legal road boundary.

Inadequate level of detail 2: Please demonstrate that an intersection that complies with relevant standards and guidelines can be formed within the proposed designation and/or existing legal road boundaries, between Drury Hills Road and Waihoehoe Road

Figure 10: Intersection of Drury Hills Road and Waihoehoe Road, from drawing SGA-DRG-STH-004-CI-4103



#### 5.3 Inadequate level of detail 3: Waihoehoe/Flanagan intersection

Drawing SGA-DRG-STH-04-CI-3101 identifies that the intersection between Waihoehoe Road and Flanagan Road will be closed and that:

*"CONNECTION WITH FLANAGAN ROAD AND PROPERTY ACCESS TO BE DEVELOPED WITH FUTURE NZUP PROJECT"* 

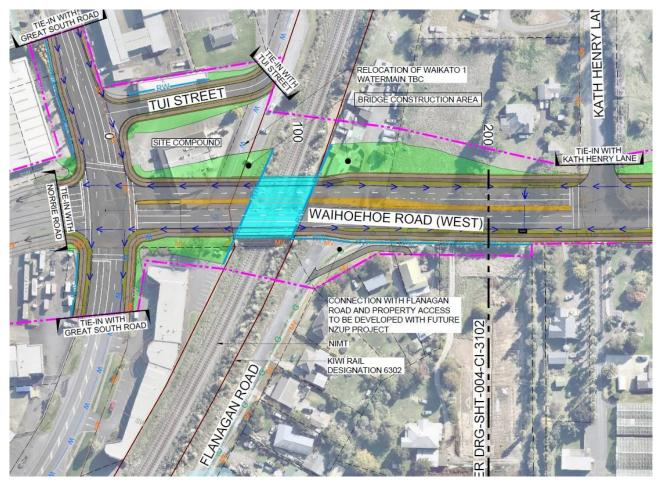
Further, Table 7-15 of the Assessment of Transport Effects states that

"The Flannagan Road intersection with Waihoehoe Road West is expected to be closed through NZUP as a result of the new Drury Central Rail station and park and ride facilities."

In our view NoR D2 should not include the closure of the Flanagan Road intersection, as currently shown in Drawing SGA-DRG-STH-04-CI-3101. If the closure of the intersection proceeds works under NZUP, this affect access to the future rail station and existing properties on Flanagan Road, noting there is currently no alternative access for Flanagan Road.

Inadequate level of detail 3: Please provide further detail on the proposed closure of the Waihoehoe/Flanagan intersection, including timing, co-ordination with any other works needed to maintain access to Flanagan Road, and consultation with affected parties. Alternatively, if the closure of the intersection is not proposed as part of the designation, drawing SGA-DRG-STH-04-CI-3101 should be updated.

#### Figure 11: Intersection of Waihoehoe Road and Flanagan Road, from drawing SGA-DRG-STH-04-CI-3101



#### 5.4 Inadequate level of detail 4: Construction staging

Section 5.2 of the Assessment of Transport Effects identifies the methodology used to assess the potential construction traffic effects, including consideration of any works that should not occur at the same time. The subsequent sections of the report do not identify any works that should not occur at the same time. It is unclear whether the author considers that all sections of all corridors could be constructed in parallel. While NoR D2 is assessed in sections, there is no detail on whether NoR D2 is likely constructed in sections, or as a single corridor of works. Should the Jesmond Road and Bremner Road sections be constructed in parallel, there may be significant effects on access as there are no alternative corridors to access existing and future development within the Auranga Precinct.

Inadequate level of detail 4: Please provide further detail on the effects on the transport network should the Jesmond Road and Bremner Road sections of NoR D2 be constructed in parallel.

#### 5.5 Inadequate level of detail 5: Bremner/Creek intersection

Drawing SGA-DRG-STH-04-CI-2103 shows the closure of the southern leg of the Bremner Road/Creek Street intersection. The design does not demonstrate that a compliant vehicle turning head can be accommodated within the proposed designation boundary and/or the existing legal road boundary.

# Inadequate level of detail 5: Please demonstrate that a turning head that complies with relevant standards and guidelines can be formed within the proposed designation and/or existing legal road

boundaries for the closure of the Bremner Road/Creek Street intersection, or otherwise assess the effects on the transport network should one not be provided.

#### 5.6 Inadequate level of detail 6: Great South Road/Tui Street intersection

Drawing SGA-DRG-STH-04-CI-3101 shows the realignment of Tui Street, to form a new intersection with Great South Road, as shown in Figure 11 above. We consider that the proximity of the proposed intersection with the upgraded Great South Road/Waihoehoe Road intersection is likely to create safety issues for drivers turning right into and out of Tui Street. Please provide further assessment of the proposed realignment of Tui Street, including safety and access effects, and comment on what means to mitigate potential safety effects were considered (such as an alternative access to the north of the Drury Rugby Clubrooms).

Inadequate level of detail 6: Please provide further assessment of the proposed realignment of Tui Street, including safety and access effects. Please comment on what, if any, alternatives have been considered to maintain access to properties on Tui Street.

#### 5.7 Inadequate level of detail 7: Opāheke/Liverpool intersection

Drawing SGA-DRG-STH-04-CI-9202 shows the closure of the Ōpāheke Road/Liverpool Street intersection, as shown in Figure 12. The design does not demonstrate that a compliant vehicle turning head can be accommodated within the proposed designation boundary and/or the existing legal road boundary.

Inadequate level of detail 7: Please demonstrate that a turning head that complies with relevant standards and guidelines can be formed within the proposed designation and/or existing legal road boundaries for the closure of the Ōpāheke Road/Liverpool Street intersection, or otherwise assess the effects on the transport network should one not be provided.

Figure 12: Intersection Ōpāheke Road and Liverpool Street, from drawing SGA-DRG-STH-04-CI-9202



#### 5.8 Inadequate level of detail 8: Ponga/Jack Paterson intersection

Drawing SGA-DRG-STH-04-CI-8102 does not include an appropriate tie in between NoR D5 and the Ponga Road/Jack Paterson Road intersection, as shown in Figure 13. We consider that NoR D5 should demonstrate than an appropriate design for the intersection can be accommodated within the proposed designation boundary and/or the existing legal road boundary. The design should demonstrate that safe intersection sight distances can be met, that the interface between a rural and urban road environment is appropriately managed, and appropriate vehicle tracking movements can be accommodated.

Inadequate level of detail 8: Please demonstrate that an intersection that complies with relevant standards and guidelines can be formed within the proposed designation and/or existing legal road boundaries, between Ponga Road and Jack Paterson Road. This should include an assessment of sight distances, management of the interface between a rural and urban road environment, and accommodation of vehicle tracking.

#### Figure 13: Intersection of Ponga Road and Jack Paterson Road, from drawing SGA-DRG-STH-04-CI-8102



#### 5.9 Inadequate level of detail 9: Pukekohe Expressway

We appreciate that the extent and impacts of the NoRs have been completed with the long term 2048 horizon in mind. With projects such as Mill Road (for example) having Government support and therefore potential for construction in the short/medium term, we query the reasonableness and impacts of including longer term infrastructure projects that don't have the same level of support and funding.

Should the Pukekohe Expressway not be in place for 20 to 30 years (or thereabouts) to what extent will the proposed designation for SH22 be sufficient to cater for flows associated with ongoing adjacent development, as well as the providing access to the wider Franklin area. To what extent should the proposed designation allow for localised widening, allowing for sufficient room to cater for its continuing role as a state highway route for the next 20 to 30 years, but also a transitioning corridor in response to adjacent land use development?

Inadequate level of detail 9: Please assess the required form and function of SH22, and confirm any widening that may be required, should Pukekohe Expressway not be constructed within a 30 year horizon.

#### 5.10 Inadequate level of detail 10: Hunua Road/Settlement Road intersection

In the traffic model, the Hunua Road/Settlement Road intersection has been altered to that which currently exists, with priority being given to Settlement Road (west) and Hunua Road (south). As a result of this change, an additional lane is placed on Settlement Road (east) in the modelling. While it appears that the lane can be provided for within the current designation, clarification is required on

- is the change in layout in response to NOR D4 or considered to be a separate business as usual project
- what are the implications if the intersection is not altered prior to implementing NOR D4
- whether any localised widening is required and whether it should be included in the NOR D4 designation.

Inadequate level of detail 10: Please confirm whether the arrangement of the Hunua Road/Settlement Road intersection, as assumed in the traffic model, can be accommodated within the existing legal road boundaries and/or NoR D4 boundary. Further, please confirm the timing of the alteration in priority (priority to Settlement Road west and Hunua Road south).

#### 5.11 Inadequate level of detail 11: Hunua Road/Croskery Road intersection

In the traffic model, the Hunua Road/Croskery Road intersection is assumed to be a roundabout, in both the future Do Minimum and NoR SATURN models. Clarification is required on

- is the change in layout in response to NOR D4 or considered to be a separate business as usual project
- what are the implications if the intersection is not altered prior to implementing NOR D4
- whether any localised widening is required and whether it should be included in the NOR D4 designation.

Inadequate level of detail 11: Please confirm whether the arrangement of the Hunua Road/Croskery Road intersection, as assumed in the traffic model, can be accommodated within the existing legal road boundaries and/or NoR D4 boundary. Further, please confirm the timing of the alteration in intersection form (conversion to a roundabout).

# 5.12 Inadequate level of detail 12: Opāheke N-S arterial intersections with Walker Road and Ponga Road

In the traffic model, the Ōpāheke N-S arterial intersections with Walker Road and Ponga Road are assumed to be signalised intersections. However, the designation layout includes roundabouts at both intersections. While we appreciate that the detail around intersection design and control will be dealt with through the design phase, the traffic modelling includes a sizeable delay at the Ponga Road intersection (more than 3 minutes).

Our concern here isn't related to the potential footprint at these particular intersections, as a roundabout presents a conservative approach, but the footprint about the upstream and downstream

signalised intersections may alter, as the level of delay included in the traffic model may be pushing demand away from the corridor and onto alternative routes.

Some feedback on possible impacts to the NOR D4 designation is worth teasing out should modelled constraints (high delays along the route) be reduced.

Inadequate level of detail 12: Please explain what effects on the transport network may be under or over stated in the NoR due to the difference between the traffic model and the NoR design for the  $\bar{O}p\bar{a}heke$  N-S arterial intersections with Walker Road and Ponga Road.

#### 5.13 Inadequate level of detail 13: Sutton Road at-grade rail crossing closure

The SATURN traffic model assumes that Sutton Road is closed when the  $\bar{O}p\bar{a}heke$  N-S arterial is operational. We support the closing of this level rail crossing, noting that it presents a safer outcome and aligns with the Vision Zero safety strategy. To what extent should this assumption be discussed in the reporting, noting that the closure of this connection places additional importance on adjacent sections of the NOR D4 corridor. That is, it is important that adjacent sections of NOR D4 are protected to allow for this network change.

Inadequate level of detail 13: We recommend that the NoR application be updated to emphasise that the closure of the Sutton Road at-grade rail crossing, as assumed in the traffic model, places additional importance on the Ōpāheke N-S arterial being protected to allow for this network change.

#### 5.14 Inadequate level of detail 14: Ōpāheke Road localised improvements

The traffic modelling suggests predicts a significant increase in traffic on Ōpāheke Road into the future. For example, the base traffic model assumes some 150 vehicles northbound about Boundary Road, with this predicted to increase to some 750 vehicles per hour. While the proposed designation includes several vehicle crossings, where localised works are required, we ask for clarification on the extent to which turning lanes and localised intersection improvements have been captured within the analysis. For example, right turning storage space will likely be required to ensure right turning vehicles can stack safely based on the increased demand predicted along this route.

Inadequate level of detail 14: Please provide clarification on whether turning lanes and/or intersection improvements along the urban section of  $\bar{O}p\bar{a}heke$  Road may be required due to the increase in vehicle movements resulting from NoR D5.

# 6 AFFECTED PERSONS ASSESSMENT

We consider that the following landowners/occupiers may experience adverse transport effects as a result of NoR D1 – NoR D5

- SH22, all properties with existing vehicle access onto SH22 within NoR D1
- Burberry Road, all properties with existing vehicle access onto Burberry Road
- Jesmond Road, all properties with existing vehicle access onto Jesmond Road within NoR D2
- Bremner Road, all properties with existing vehicle access onto Bremner Road within NoR D2
- Clark Street, all properties with existing vehicle access onto Clark Street south of Bremner Road
- Norrie Road, all properties with existing vehicle access onto Norrie Road west of Firth Street
- Norrie Road, all properties with existing vehicle access onto Norrie Road east of Firth Street
- Tui Street, all properties with existing vehicle access onto Tui Street
- Flanagan Road, all properties with existing vehicle access onto Flanagan Road
- Waihoehoe Road, all properties with existing vehicle access onto Waihoehoe Road
- Ponga Road, all properties with existing vehicle access onto Ponga Road within NoR D5
- Ōpāheke Road, all properties with existing vehicle access onto Ōpāheke Road within NoR D5
- Liverpool Street, all properties with existing vehicle access onto Liverpool Road
- Walker Road, all properties with existing vehicle access onto Walker Road, west of the proposed Ōpāheke North-South arterial

We note that we have not identified landowners/occupiers that may be affected by construction transport effects, as we consider that it is more appropriate that this be undertaken as part of the Construction Traffic Management Plan that will be prepared as part of future works.

# 7 ADDITIONAL INFORMATION REQUESTS

Having reviewed the relevant documents provided, we consider that additional information is required to better understand the transport effects and their management. Information requests are summarised below, with full discussion provided in Sections 3 to 5 above.

#### 7.1 Fundamental Gaps

**Fundamental gap 1:** Please confirm how and when affected land owners will have the opportunity to review and comment on corridor designs that may affect existing access to their properties.

#### 7.2 Speculative facts

**Speculative fact 1:** the application documents do not provide sufficient evidence to support Norrie Road realignment Option B1 on the grounds of transport benefit and land take effects.

**Speculative fact 2:** the traffic model used to support the NoRs assumes a direct road connection between the Drury Interchange and PPC48. However, Waka Kotahi's submission on PPC48 opposes this connection. In our view the traffic modelling may underpredict traffic demands on Waihoehoe Road (between Great South Road and the Ōpāheke N-S Arterial), and the Great South Road/Waihoehoe Road intersection.

**Speculative fact 3:** the traffic model used to support the NoRs assumes a new road connection between the Ōpāheke N-S arterial and Hunua Road, via live zoned industrial land. We query whether it is feasible to include a future road that passes through live zoned industrial land that would require a designation to enable construction. We query whether the designation about the intersection of NoR D4/Hunua Road has a sufficient envelope to allow for a higher traffic demand should the road assumed through live zoned land not exist in the future.

#### 7.3 Inadequate level of detail

**Inadequate level of detail 1:** Please provide further information on the expected frequency of public transport services on the  $\bar{O}p\bar{a}heke$  North-South arterial, and what the anticipated travel time saving (based on ridership rather than vehicle time) will be due to the proposed bus lanes.

**Inadequate level of detail 2:** Please demonstrate that an intersection that complies with relevant standards and guidelines can be formed within the proposed designation and/or existing legal road boundaries, between Drury Hills Road and Waihoehoe Road

**Inadequate level of detail 3:** Please provide further detail on the proposed closure of the Waihoehoe/Flanagan intersection, including timing, co-ordination with any other works needed to maintain access to Flanagan Road, and consultation with affected parties. Alternatively, if the closure of the intersection is not proposed as part of the designation, drawing SGA-DRG-STH-04-CI-3101 should be updated.

**Inadequate level of detail 4:** Please provide further detail on the effects on the transport network should the Jesmond Road and Bremner Road sections of NoR D2 be constructed in parallel.

**Inadequate level of detail 5:** Please demonstrate that a turning head that complies with relevant standards and guidelines can be formed within the proposed designation and/or existing legal road boundaries for the closure of the Bremner Road/Creek Street intersection, or otherwise assess the effects on the transport network should one not be provided.

**Inadequate level of detail 6:** Please provide further assessment of the proposed realignment of Tui Street, including safety and access effects. Please comment on what, if any, alternatives have been considered to maintain access to properties on Tui Street.

**Inadequate level of detail 7:** Please demonstrate that a turning head that complies with relevant standards and guidelines can be formed within the proposed designation and/or existing legal road boundaries for the closure of the  $\bar{O}p\bar{a}heke$  Road/Liverpool Street intersection, or otherwise assess the effects on the transport network should one not be provided.

**Inadequate level of detail 8:** Please demonstrate that an intersection that complies with relevant standards and guidelines can be formed within the proposed designation and/or existing legal road boundaries, between Ponga Road and Jack Paterson Road. This should include an assessment of sight distances, management of the interface between a rural and urban road environment, and accommodation of vehicle tracking.

**Inadequate level of detail 9:** Please assess the required form and function of SH22, and confirm any widening that may be required, should Pukekohe Expressway not be constructed within a 30 year horizon.

**Inadequate level of detail 10:** Please confirm whether the arrangement of the Hunua Road/Settlement Road intersection, as assumed in the traffic model, can be accommodated within the existing legal road boundaries and/or NoR D4 boundary. Further, please confirm the timing of the alteration in priority (priority to Settlement Road west and Hunua Road south).

**Inadequate level of detail 11:** Please confirm whether the arrangement of the Hunua Road/Croskery Road intersection, as assumed in the traffic model, can be accommodated within the existing legal road boundaries and/or NoR D4 boundary. Further, please confirm the timing of the alteration in intersection form (conversion to a roundabout).

**Inadequate level of detail 12:** Please explain what effects on the transport network may be under or over stated in the NoR due to the difference between the traffic model and the NoR design for the Ōpāheke N-S arterial intersections with Walker Road and Ponga Road.

**Inadequate level of detail 13:** We recommend that the NoR application be updated to emphasise that the closure of the Sutton Road at-grade rail crossing, as assumed in the traffic model, places additional importance on the  $\bar{O}p\bar{a}heke$  N-S arterial being protected to allow for this network change.

**Inadequate level of detail 14:** Please provide clarification on whether turning lanes and/or intersection improvements along the urban section of  $\bar{O}p\bar{a}heke$  Road may be required due to the increase in vehicle movements resulting from NoR D5.

Reference: P:\ACXX\406 Supporting Growth Drury Local NORs\Reporting\TN1B210218 - Transport Specialist Review (s92).docx - Mat Collins

# **APPENDIX B**

# **Submission summary**

NoR and submission No.	Submitter	Summary of submission	Flow comment	Status
NoR D1: State Hi	ighway 22 (Karaka Road)			
NoR D1: 02	Fire and Emergency New Zealand (FENZ)	Seeks direct access to SH22 for a fire station and regional headquarter for FENZ. Seeks that Waka Kotahi work collaboratively with submitter.	FENZ has interest in 67 Mercer St. Mercer St intersection with Karaka Rd/SH22 is outside of the NoR footprint. No further action or comment needed from Council.	I recommend that Waka Kotahi continue engagement with FENZ
NoR D1: 03	A multi-lane roundabout is proposed at Oira/Karaka Road. I consider         A multi-lane roundabout is proposed at Oira/Karaka Road. I consider         Limited         That the extent of the designation boundary of NOR D1 be reviewed and reduced.         That the extent of the designation boundary of NOR D1 be reviewed and reduced.         That the extent of the designation boundary of NOR D1 be reviewed and reduced.         That the extent of the designation boundary of NOR D1 be reviewed and reduced.         That the extent of the designation boundary of NOR D1 be reviewed and reduced.         That the extent of the designation boundary of NOR D1 be reviewed and reduced.         The designation form is appropriate and consistent with applicable         standards and guidelines, however a signalised intersection may also be         an appropriate design. I consider that the design of the intersection is a         matter for the Waka Kotahi to determine, and that the NoR does not         preclude a signalised intersection being constructed.         The designation footprint referred to by the submitter relates to         constructability. I consider that the extent of the designation boundary is a matter for the Applicant to determine.		No action for Council	
NoR D1: 04	Oyster Capital	Transport: Opposes the use of multi-lane roundabouts and instead prefers signalised intersections. Seeks that the designation boundary is reviewed and reduced.	Refer to my response to NoR D1: 03 Kiwi Property No. 2 Limited.	
NoR D1: 05	Drury South Limited	Confirm the designation subject to resolving DSL concerns, primarily ensuring that the SH22/Great South Road upgrades are sufficient to accommodate future traffic demands.	The submitter is concerned that the Karaka Road/Great South Road intersection may not accommodate traffic flows if Mill Road and/or the Pukekohe expressway are delayed. I raised similar concerns in my S92. The Applicant contends that this is a matter for the road controlling authority, and that the Applicant carries the risk should the designation not be sufficient. Refer to my discussion in Section 3.2.	No action for Council, refer to my discussion in Section 3.2
NoR D1: 07	Lomai Properties Ltd	Supports the NoR and seeks ongoing engagement with Waka Kotahi throughout the project, and at OPW stage, particularly for traffic, noise and vibration.	I agree that ongoing engagement with affected land owners is required. Refer to my discussion in Section 3.3.	Refer to my discussion in Section 3.3
NoR D1: 08	Fletcher Residential Limited	Opposes the use of multi-lane roundabouts and instead prefers signalised intersections. That the extent of the designation boundary of NOR D1 be reviewed and reduced.	Refer to my response to NoR D1: 03 Kiwi Property No. 2 Limited.	
NoR D1: 11	Karaka and Drury Limited	Supports the NoRs but concerned with the form and location of intersections and consistency with Plan Change 51 and structure plan	I am familiar with the Plan Change 51 application, as I am acting as Council's Transport expert. As Plan Change 51 has not been approved it carries no statutory weight. Therefore, the NoR is not required to allow for the intersections to SH22 that are proposed as part of Plan Change 51.	No action for Council, the submitter should liaise directly with the applicant

#### Table 1: Submission summary and commentary

NoR D1: 12	Kāinga Ora Homes and Communities	Seeks that the spatial extent of the NoR is reviewed and refined to minimise the extent of affected land. Seeks the provision of suitable pedestrian and/or cyclist access to avoid severance effects.	<ul> <li>The designation footprint referred to by the submitter relates to constructability. I consider that the extent of the designation boundary is a matter for the Waka Kotahi to determine.</li> <li>I agree with the submitter that the design for the designation lacks pedestrian/cyclist crossing points, however I consider that to do so requires an understanding of surrounding land uses, which are yet to be determined along the majority of the corridor.</li> <li>I consider that the Urban and Landscape Design Management Plan condition included within each NoR is sufficient to ensure that pedestrian and cycle facilities including paths, road crossings and dedicated pedestrian/ cycle bridges or underpasses will be considered and provided at OPW stage.</li> </ul>	No action for Council
NoR D2: Jesmor	id to Waihoehoe West			
NoR D2: 03	Bruce Stuart-Menteath	Concerned with scale of works, demand for Jesmond as an arterial road, loss of property value, impact on soils, consistency with Auckland Council policies on climate change	The Drury Opāheke Structure Plan ITA provides the background evidence for the need for the arterial roads included in NoR D2. I seek Council's Planner's view on whether property values, soils, and consistency with climate change policies have been adequately considered by the Applicant.	No action for Council on transport matters
NoR D2: 04	Ischtar Toomey	Seeks to 'abandon this insane proposal', in part because it does not resolve the ongoing transport issues and will only create further congestion.	The Drury Opāheke Structure Plan ITA provides the background evidence for the need for the arterial roads included in NoR D2.	No action for Council

NoR D2: 05

Melanie Jane

Hendricksen, Kerry

Warwick Lyndon

Bremner

Dean Hendricksen and

Remove the dogleg in the proposed designation boundary where it extends through the block of bordered by Creek Street, Bremner Road and Firth Street, Drury (primarily Lot 1 DP 495426), to enable an accessway from Creek Street to be reinstated.

of land I agree with the submitter that the designation will aff property. The design drawing provided by the Applica access to the northern roller door and western access Street may be able to be retained. I recommend that address access matters raised by the submitter.

> I support the Submitters request. During my review I about how affected land owners would have the opport once the designation was confirmed. Particularly when existing/planned/consented vehicle accesses might be turning restrictions.

> Submitters diagram showing access to the "Central Bu



Applicant's design for Bremner Road



fect access to their	Refer to my discussion in
ant indicates that	Section 3.3 and Section
sway to Creek	4.1.
the Applicant	
raised queries	
ortunity for input	
ere	
e affected by	
uilding"	
A A A A A A A A A A A A A A A A A A A	

NoR D2: 06	Kiwi Property No.2	Amend alignment to align with the location of the Drury Central train station.	NoR D2 does not provide for the Drury Train Station. SG has advised	No action for Council
	Limited	That the extent of the designation boundary of NOR D2 be reviewed and reduced. Reduce the northern extent of designation for the Waihoehoe Road West FTN, amend the design of the Waihoehoe Road, Fitzgerald Road and Opāheke N-S FTN from a roundabout to a signalised intersection and amend designation extent at this intersection.	that the rail station and Fitzgerald Rd closure will be covered by a future NoR. I do not consider the NoR D2 requires realignment to integrate with the Train Station. My expectation is that Plan Change 48 and the future NoR for the Train Station will address integration between the station and Waihoehoe Road. Regarding the extent of designation and the form of intersections, refer to my response to NoR D1: 03 Kiwi Property No. 2 Limited.	
NoR D2: 07	Oyster Capital	Reduce the northern extent of designation for the Waihoehoe Road West FTN Amend the design of the Waihoehoe Road, Fitzgerald Road and Opāheke N-S FTN from a roundabout to a signalised intersection and amend designation extent at this intersection. That the extent of the designation boundary of NOR D3 be reviewed; and Schedule 1 of the proposed conditions of NOR D3 be amended following review of the extent of the designation boundary, including whether additional land is required at the Waihoehoe Road and Drury Hills Road intersection.	Regarding the land take from the north vs a more even take from north and south, the Applicant addressed the optioneering for this in their application. No further comment needed from Council. Regarding the intersection design and extent of designation, refer to my response to NoR D1: 03 Kiwi Property No. 2 Limited. Regarding the Waihoehoe Road and Drury Hills Road intersection design, refer to my discussion in Section 3.9.	Refer to my discussion in Section 3.9
NoR D2: 08	David Bratton Saggs	Seeks maintenance of transport access to their properties throughout the works, additional access by completing formation of Cameron Road, compensation for development costs.	Landowners of 7 Norrie Road and 239-245 Great South Road. I support the Submitters request. During my review I raised queries about how affected land owners would have the opportunity for input once the designation was confirmed. Particularly where existing/planned/consented vehicle accesses might be affected by turning restrictions.	Refer to my discussion in Section 3.3
NoR D2: 10	Gleeson Contractors Ltd	Seeks that their property is excluded from the designation extent.	Transport evidence for the arterial road is provided in the Drury Opāheke Structure Plan ITA. The alignment and extent of footprint for the designation is a matter for the Applicant to consider.	No action for Council
NoR D2: 11	Lomai Properties Ltd	Supports the NoR and seeks ongoing engagement with Waka Kotahi throughout the project, and at OPW stage, particularly for traffic, noise and vibration.	Refer to my response to submissions NoR D1: 07 Lomai Properties	
NoR D2: 12	Fletcher Residential Limited	Reduce the northern extent of designation for the Waihoehoe Road West FTNAmend the design of the Waihoehoe Road, Fitzgerald Road and Opāheke N-S FTN from a roundabout to a signalised intersection and amend designation extent at this intersection.That the extent of the designation boundary of NOR D3 be reviewed; and Schedule 1 of the proposed conditions of NOR D3 be amended following review of the extent of the designation boundary, including whether additional land is required at the Waihoehoe Road and Drury Hills Road intersection.	Refer to my response to submission NoR D2: 07 Oyster Capital	
NoR D2: 13	Lyndsay Sutton	Have Tui Street meet up with Sutton Road and run parallel with the railway track.	Support in part, I raised concerns about the Tui St realignment as part of my review. The submitters proposed solution would require land take from AC (Drury Domain) plus others, and would require further assessment to determine feasibility. Refer to my discussion in Section 3.7.	Support in part. Refer to my discussion of Tui Street in Section 3.7 of this report

Drury Arterial N	letwork	NoR
Transportation	Review	Report

NoR D2: 17	Elly Pan and Benjamin	Make provision for local road connections to the Future Road as indicated by Precinct Plan 2 in the	I consider that NoR D2 does not preclude the local roads indicated by	Refer to my discussion in
	Bann Chong Bong	Drury 1 Precinct, and confirm the location of the local road on the submitter's site connecting with the Future Road.	the submitter. Given the location of these local roads is still to be confirmed, it would be premature to include them within the NoR.	Section 3.4 of this report
		Delete the proposed fill between Chainage 320 and 520 so that this section of road is the same level as the adjoining road.	I queried how the relative level of the future road could affect access/development of adjacent land, refer to my discussion in Section 3.4 of this report.	
NoR D2: 18	The Drury and Districts Rugby Football and Recreation Club	Seeks a decision that improves access and provision of parking Tui Street, and clearly defines how north and south bound access will be provided to Tui Street.	Support in part, I raised concerns about the Tui St realignment as part of my review.	Refer to my discussion of Tui Street in Section 3.7 of this report
NoR D2: 23	Josephine Kleinsman	Transport: Move the boundary of the proposed designation south to achieve an equal land take from both sides of the road reserve Unclear, but appears to be concerned that right turn facilities from eastbound Waihoehoe Road south to PC48 land benefits the PC48 site.	Regarding land take from the north vs a more even take from north and south, the Applicant addressed the optioneering for this in their application. No further comment needed from Council.	No action for Council
			Regarding the "flush median", this is more likely to be a raised median and is a standard feature of the downstream section of a right turn lane at a signalised intersection. No further comment needed from Council.	
NoR D2: 24	Kāinga Ora Homes and Communities	Seeks that the spatial extent of the NoR is reviewed and refined to minimise the extent of affected land. Seeks the provision of suitable pedestrian and/or cyclist access to avoid severance effects.	Refer to my response to submission NoR D1: 12 Kāinga Ora Homes and Communities.	
NoR D2: 25	Ministry of Education	Seeks changes to transport conditions to require an engagement process with affected landowners to provide opportunities for input into the management of localised traffic effects	I support the Submitters request. During my review I raised similar queries about how affected land owners would have the opportunity for input once the designation was confirmed. Particularly where existing/planned/consented vehicle accesses might be affected by turning restrictions.	Refer to my discussion in Section 3.3
NoR D3: Waiho	ehoe Road East		·	
NoR D3: 01	Godfrey and Ana White	We seek to have the existing concrete drive that services our home preserved, or alternatively modified to provide a practical alternative access to the existing dwelling. We seek to be able to continue to operate the existing detached garage as a fruit outlet shop with an appropriate in and out access together with existing on site parking.	I support the Submitters request. During my review I raised similar queries about how affected land owners would have the opportunity for input once the designation was confirmed. Particularly where existing/planned/consented vehicle accesses might be affected by turning restrictions.	Refer to my discussion in Section 3.3
NoR D3: 02	Kiwi Property No.2 Limited	That the extent of the designation boundary of NOR D3 be reviewed and reduced; and That Schedule 1 of the proposed conditions of NOR D3 be amended following review of the extent of the designation boundary.	Refer to my response to NoR D1: 03 Kiwi Property No. 2 Limited.	

NoR D3: 03	Oyster Capital	Confirmation that Waihoehoe Road (east of Fitzgerald Road) to Drury Hills Road will be a collector, or	I understand the Waihoehoe Road (east of Fitzgerald Roa
		if the arterial standard is retained, confirmation that vehicle access to properties will not be unduly restricted	arterial road. In Section 3.12 of this report I recommend Planner consider when and how the Auckland Unitary Pla
		That the design of the proposed Waihoehoe Road-Drury Hills Road intersection (including spatial	Control will be applied.
		extent within the proposed designation) be reviewed to confirm whether additional land may be required to accommodate corner rounding which is provided for in the design of all other intersections within NoR D3.	Regarding the Waihoehoe Road-Drury Hills Road intersec of the designation boundary, refer to my response to sub D2: 07 Oyster Capital.
		That the extent of the designation boundary of NOR D3 be reviewed; and Schedule 1 of the proposed conditions of NOR D3 be amended following review of the extent of the designation boundary, including whether additional land is required at the Waihoehoe Road and Drury Hills Road intersection.	
NoR D3: 04	Gail Spencer	That the proposed roundabout at the intersection of Waihoehoe Road (East)/Appleby Road/Fielding Road be moved to another location, such as further north, to reduce adverse effects on property at 272 Waihoehoe Road; and/or reduce the extent to which the designation's boundaries and spatial extent encroaches upon 272 Waihoehoe Road to accommodate construction and operational activities	In my view realigning the deviation of the Waihoehoe Ro would create a less efficient long term layout. I recomme Applicant respond to the submitter's request.
NoR D3: 07	Kiwon and Kihae Pak	Shift the roundabout and widening of Waihoehoe Rd towards the northern side of the road so that our house and land at 26A Fielding Road is not impacted (this follows in line with the proposed road upgrade which states the road widening will generally be on the northern side of the road).	Refer to my response to submission NoR D3: 04 Gail Sper
NoR D3: 08	Fletcher Residential Limited	As per relief thought by submission NoR D3: 03 Oyster Capital.	Refer to my response to submission NoR D3: 03 Oyster Ca
NoR D3: 09	Fulton Hogan Land Development	Amend and reduce the proposed designation boundary to minimise the required land take, and reflect the actual and reasonable area of land that is needed to accommodate the appropriate future	Regarding the extent of designation, refer to my response Kiwi Property No. 2 Limited.
		design for Waihoehoe Road. This must take into account of the final Mill Road alignment. Amend the designation boundary to specifically define the area of land that is required for the road,	Regarding the alignment of Mill Road, I understand that t subject of a future NoR, therefore the final alignment is y
		and separately define the area of land which is required only for temporary occupation for the	determined.
		construction of the road. Land not required for either of these purposes should be removed from the proposed NOR.	Regarding the Waihoehoe Road-Drury Hills Road intersec my response to submission NoR D2: 07 Oyster Capital.
		That the design of the proposed Waihoehoe Road-Drury Hills Road intersection (including spatial extent within the proposed designation) be reviewed to confirm whether additional land may be required to accommodate corner rounding which is provided for in the design of all other intersections within NoR D3.	Regarding the design of intersections as roundabouts or s intersections, refer to my response to NoR D1: 03 Kiwi Pr Limited.
		Amend the proposed design of the Waihoehoe Road, Appleby Road and Fielding Road roundabout and the Waihoehoe Road and Cossey Road roundabout to signalised intersections.	
NoR D3: 11	Kāinga Ora Homes and Communities	That the spatial extent of the NoR is reviewed so that it may be refined to minimise the extent of effected land, or methods are introduced to ensure that land set aside for construction staging does to compromise efficient land use development. in the meantime. Only the area of land required for construction and infrastructure should be included in the NoR	Refer to my response to submission NoR D1: 12 Kāinga O Communities.
		<ul> <li>That the gradient of land adjoining the road corridor should be reviewed and minimised to ensure:</li> <li>i. safe pedestrian and vehicular access can be provided to the adjoining sites, following the completion of construction; and</li> </ul>	
		ii. no adverse effects associated with potential stormwater runoff from roads to adjoining sites.	
		The provision of suitable pedestrian and/or cyclist access across the proposed arterial should be reviewed and included to avoid severance effects between land on either side of the arterial.	

d Road) will be an nend that Council's ry Plan Arterial Road	Refer to my discussion in Section 3.12 of this report
ersection and extent to submission NoR	
be Road alignment ommend that the	No action for Council
l Spencer.	
ter Capital	
ponse to NoR D1: 03	
that this will be the nt is yet to be	
ersection, refer to	
ts or signalised iwi Property No. 2	
nga Ora Homes and	

loR D4: 01	Kiwi Property No.2	That the use of multi-lane roundabouts within NOR D4 be reviewed, with signalised intersections	Refer to my response to NoR D1: 03 Kiwi Property No. 2 Limited.	
	Limited	considered to be a better option in terms of road safety		
		That the extent of the designation boundary of NOR D3 be reviewed; and Schedule 1 of the proposed		
		conditions of NOR D4 be amended following review of using multi-lane roundabouts and the extent		
		of the designation boundary		
loR D4: 02	Oyster Capital	Amend NOR D4 so that it does not apply to Oyster's land interest at 116, 136 and 140 Waihoehoe	As this is a design issue, the Applicant should consider the submitters	No action for Council
		Road. If this is not accepted, then amend NOR D4 as per submission points below Reduce the 30m wide road cross section to the 27m wide cross section shown in Attachment 2 to the	request rather than Council.	
		submission and only include land area necessary for the works.		
oR D4: 03	Drury South Limited	Seeks confirmation that the Notice of Requirement is:	Refer to my response to submission NoR D1: 05 Drury South Limited.	
		(a) well integrated with surrounding land uses and the wider transport network; and		
		(b) sufficient to accommodate future traffic demand, including its role within the regional freight		
		network, if the New Zealand Upgrade Programme projects (eg Mill Road Corridor) are delayed or do not go ahead; and		
		(c) implemented and responds appropriately to the timing, scale and form of urban development in		
		the area.		
oR D4: 05	Brian Park	The extent of the Opaheke North-South FTN Arterial is too limited. The alignment should be	Matter of scope – the extents of arterial roads are evidenced in Drury	No action for Council
		extended south along Fitzgerald Rd to SH1 and north to Dominion Road, as shown in submission i.e.	Opāheke Structure Plan.	
		this should be the Mill Road alignment		
loR D4: 08	Asahi Beverages (NZ)	That the NoR section shown on Sheet SGA DRG-STH-004 CI5101, Rev E, dated 27.1.2021, be refused	I support the Submitters request. During my review I raised similar	Refer to my discussion in
	Ltd	as there is insufficient information provided as part of NOR 04 to understand the nature and magnitude of potential effects on the Site.	queries about how affected land owners would have the opportunity for input once the designation was confirmed. Particularly where	Section 3.3
		The Site needs to be able to operate throughout the entirety of the construction of the Project, and	existing/planned/consented vehicle accesses might be affected by	
		there is no information as to how the applicant will address the construction effects so as to ensure	turning restrictions.	
		that can occur. There is no information available as to any carparks lost as part of any land take or		
		driveway and access reconfiguration will be provided.		
		There is no information about whether or not there will be any restrictions on right turns in or right turns out of the Site.		
		Based on the information available, it appears that there will direct impacts on site access, on-site		
		carparking, potential relocation and regrading of driveways, and effects on boundary landscaping and		
		fencing. There may be other effects that become evident as more information becomes available.		
		The effects have not been appropriately avoided, remedied or mitigated, and approving the NOR D4		
		will therefore not give effect to Part 2, Resource Management Act 1991.		
oR D4: 10	Mr Ken and Mr Aaron Davidson	Transport - Temporary access loss: it is acknowledged that there may be no access to the site during brief periods of road construction, as cited on page 340 of the AEE. Our clients request that this be	I support the Submitters request. During my review I raised similar queries about how affected land owners would have the opportunity for	Refer to my discussion Section 3.3
	Davidson	limited to the hours of 5:00 pm to 6:00 am on Weekdays days.	input once the designation was confirmed. Particularly where	30000013.3
			existing/planned/consented vehicle accesses might be affected by	
			turning restrictions.	
oR D4: 11	Kāinga Ora Homes and	As per relief sought for submission 11 on NoR D3	Refer to my response to submission NoR D3: 11 Kāinga Ora Homes and	
	Communities		Communities	

NoR D5: Ponga	Road and Opāheke Road	Upgrade	
NoR D5: 02	Mr Harvey Ronald Joshua Paltridge	Refrain from any use of my property, 56 Opāheke Road, prior to, during and after, the proposed period of construction. If it was to be used, driveway on council side to be repoured at project completion. Driveway within property to be repoured at project completion. A complete landscaping of the area under designation including leveling of lawns, all bare areas re top-soiled, re-seeded and watered at the cost of Auckland Council and/or Waka Kotahi NZ Transport Agency, to a design agreed to by myself [Mr Harvey Ronald Joshua Paltridge]. Full compensation for any damage to property including but not limited to; water pipes, storm water, house exterior and settling of land during this period, causing damage to house and/or property. Footing of house to be inspected prior to project commencement, and after completion of project. In which case, any damage, change, or settling in this period must be rectified and repaired at the cost of party/parties involved in co-coordinating the project, which for the purpose of this submission is Auckland Transport and Waka Kotahi NZ Transport Agency	Support in part, I consider that the Applicant should ensi accessways are reformed/regraded/reconstructed as ne provide a tie in to the project works.
NoR D5: 03	Kiwi Property No.2 Limited	That the extent of the designation boundary of NOR D5 be reviewed; and Schedule 1 of the proposed conditions of NOR D5 be amended following review of using multi-lane roundabouts and the extent of the designation boundary	Refer to my response to NoR D1: 03 Kiwi Property No. 2
NoR D5: 04	Oyster Captial	That the extent of the designation boundary of NOR D5 be reviewed; and Schedule 1 of the proposed conditions of NOR D5 be amended following review of using multi-lane roundabouts and the extent of the designation boundary	Refer to my response to NoR D1: 03 Kiwi Property No. 2
NoR D5: 06	Hayes Family Trust	"(a) That my property at 174 Opaheke Road be excluded from the Notice of Requirement and an alternative route identified; (b) That provision for access to my property, protecting my ability to subdivide now be identified; (c) That the Public Works Act acquisition process now be commenced; and (d) Such other consequential relief as may be necessary to recognise these concerns"	The transport evidence for the link alignment, including route options, is provided in the Drury Opāheke Structure Regarding property access, the Drury Opāheke Structure not indicate future collector roads in this location. The s property is largely locked from alternative access due to and rail line. Future access is limited to Opāheke Road, a affected by the change in the relative level of the road ac the rail overbridge. I queried whether future access to 174 Opāheke Road co achieved. SG responded that "The Project Team confirm that the existing access to 17 Road can be regraded on its current alignment and tie in Opaheke Road. Approach sight distance and safe interse distance can be achieved. We are preparing a new condi be on all of the proposed designations. The Outline Plan demonstrate that any access that is altered by the project access for those properties" <sup>9</sup> At the time of writing this report, a condition has not be SG.
NoR D5: 08	Fletcher Residential Limited	That the extent of the designation boundary of NOR D5 be reviewed; and Schedule 1 of the proposed conditions of NOR D5 be amended following review of using multi-lane roundabouts and the extent of the designation boundary	Refer to my response to NoR D1: 03 Kiwi Property No. 2

<sup>&</sup>lt;sup>9</sup> Memo: Information after Council Workshop 15 July 2021, received from Helen Hicks <u>Helen.Hicks@supportinggrowth.nz</u>, Mon 26/07/2021 10:06 PM

d ensure that existing as necessary to	Refer to my discussion in Section 3.3
No. 2 Limited.	
No. 2 Limited.	
uding alternative ructure Plan ITA. ucture Plan ITA does The submitters lue to the flood plain toad, and this may be oad as it approaches bad could be to 174 Ōpāheke I tie into the upgrade ntersection sight condition which will e Plan will need to project provides safe	Refer to my discussion in Section 3.3 and Section 4.1.
No. 2 Limited.	

NoR D5: 09	Aaron Abercrombie	The significant changes being made need to fully considered in relation to the approved	The designation boundary appears to be limited to the existing legal	Refer to my discussion in
		Masterplan Concept and our integrated development scheme. We specifically note that there is a proposed round-a-bout at the intersection of Bellfield Rd and the main entrance (Otuwairoa Esp) to our property at 131 Opāheke Road. We need to fully understand the design requirements of the proposal, impacts of timing of the works, construction methodology, ongoing accessibility the impact on our "Neighbourhood Centre" lot which boarders Bellfield Rd/Otuwairoa Esp. The Neighbourhood Centre is a critical element in providing amenity to the Bellfield Estate Subdivision and as such any impacts will need top be fully understood and mitigated Furthermore, we note that there are proposed works to be carried out within Opāheke Park, these appear to be related to storm water works. Bellfield Estate Ltd has a Development Agreement with Auckland Council and we need to ensure that nothing from your proposed works, impacts the current approved design or the contracted legal obligations under the agreement. These obligations have significant financial, timing and legal implications as between ourselves and Auckland Council therefore we need to be fully consulted in respect to any matters that impact Opāheke Park.	road, however it is not clear how the design might affect access to the retail centre. From discussions with SG I understand that they have had direct discussions with the submitter, and that access to the future "Neighbourhood Centre" is not affected by NoR D5. I Flow raised similar queries about how affected land owners would have the opportunity for input once the designation was confirmed. Particularly where existing/planned/consented vehicle accesses might be affected by turning restrictions. I understand that SG has since had discussions with the submitter and that the submitter considers that the neighbourhood centre is not affected by the roundabout <sup>10</sup> .	Section 3.3
NoR D5: 11	Gordon Mackay	I would object to any upgrade of Opāheke which purports to become a feeder road through Papakura residential areas for the benefit of the huge Drury/Ramarama developments. It would be inappropriate to denigrate the Papakura residential areas by directing large volumes of traffic through Papakura residential streets. The new developments should have their own access roads to the motorway and not through Papakura residential existing streets.	The Drury Opāheke Structure Plan ITA provides the background evidence for arterial roads.	No action for Council
NoR D5: 12	Kāinga Ora Homes and Communities	As per relief sought for submission 11 on NoR D3	Refer to my response to submission NoR D3: 11 Kāinga Ora Homes and Communities	
NoR D5: 14	Brian Park	As per relief sought for submission 05 on D4	Refer to my response to submission NoR D4: 05 Brian Park	

<sup>&</sup>lt;sup>10</sup> Memo: Information after Council Workshop 15 July 2021, received from Helen Hicks <u>Helen.Hicks@supportinggrowth.nz</u>, Mon 26/07/2021 10:06 PM

#### Table 2: Local Board feedback

Franklin Local Board feedback (Resolution number FR/2021/93)	Flow comment	Status
The requirement area on State Highway 22 should include sufficient land area to facilitate future treatment of critical intersections including at Great South Road, the intersection of Burberry Road, Jesmond Road and Oira Road	Drawing SGA-DRG-STH-004_CI-6101 allows for the upgrade of the SH22/Great South Road intersection to a multi-lane signalised intersection. I consider that this addresses the Local Board's feedback.	No action for Council
	Drawing SGA-DRG-STH-004_CI-6103 allows for the upgrade of the SH22/Jesmond Road intersection to a multi-lane signalised intersection. I consider that this addresses the Local Board's feedback.	
	Drawing SGA-DRG-STH-004_CI-6104 allows for the upgrade of the SH22/Oira Road intersection to a multi-lane roundabout. I consider that this addresses the Local Board's feedback.	
	Drawing SGA-DRG-STH-004_CI-6102 shows the existing intersection of SH22/Burberry Road intersection being maintained. Section 6.2.1.1 of the Assessment of Transport Effects identifies that this intersection has a poor safety record, with one fatal crash and one serious injury crash within the ten year period between 2010 and 2019, despite Burberry Road only having approximately 100 vehicle movements per day.	
	Plan Change 51 proposes to close Burberry Road intersection. As Plan Change 51 has not been approved it carries no statutory weight. Therefore, the NoR is not required to allow for the intersections to SH22 that are proposed as part of Plan Change 51.	
	Should the existing Burberry Road intersection with SH22 remain at the time of construction of NoR:D1, I anticipate that Waka Kotahi will undertake a road safety audit of the project (as is common practice) and address any safety issues at the existing intersection.	
Papakura Local Board feedback (Resolution number PPK/2021/112)	Flow comment	Status
The board believe if four lane arterials are proposed, plans should be put in place now for the designation to include slip roads for future developments similar to that on Te Irirangi Drive	I consider slip lanes do not need to be identified as part of the NoRs. Much of the future land uses adjacent to the NoR corridors are yet to undergo detailed planning, therefore access locations onto the corridors are yet to be determined. I consider that the NoRs do not preclude future access (refer to my discussion in Section 3.4). At the time of the future Outline Plan of Works, intersections to allow local access can be included where the location of these has been agreed between the requiring authority, Council and developers.	No action for Council
The board has concerns about the proposal to change the currently signalised Opāheke Road and Settlement Road intersection into a roundabout. The board believes the volumes of traffic on Settlement Road will not allow the Opāheke Road traffic to cross the intersection and vice versa once development occurs in Opāheke	My review of the traffic modelling used to support NoR D5 did not identify the issue raised by the Local Board. Further, the NoR does not lock in the final form of this intersection. I anticipate that Auckland Transport will further assess the appropriateness of a roundabout as part of the future Outline Plan of Works	No action for Council
The board requests Auckland Transport further investigate solutions for the Drury Domain car park. The board notes that the topography of this location is significantly higher than the rugby club, the library, the community hall and cenotaph. The board therefore requests that this also be taken into consideration at design stage in order to provide easy multi-modal access to these facilities	I support the Local Board's comments, refer to my discussion in Section 3.7.	Refer to my discussion in Section 3.7.
The board has concerns about the proposed left only turn when travelling south into Tui Street and left only out of Tui Street as many users of the Domain come from different directions and questions how these people will easily and safely access Tui Street. This would force people to do a u-turn manoeuvre if wishing to head north coming out of Tui Street.		
The board requests the Parks and Community Facilities staff explore potential mitigation options, taking into account that it would require relocating the existing playground to another location within the Drury Domain and that any costs for this relocation to be borne by the applicant		



1/355 Manukau Road Epsom, Auckland 1023 PO Box 26283 Epsom, Auckland 1344

T: 09 638 8414 E: hegley@acoustics.co.nz

# **Drury Arterial Network**

# Review of Construction and Operational Noise and Vibration Assessments

Report No 20057.4

Prepared for: Auckland Council

Prepared by: . **Rhys Hegley** 

September 2021

# CONTENTS

1.	Intro	Introduction3		
2.	Scope of Review			
3.	Revie	ew of Construction Noise Effects	4	
4.	Revie	ew of Construction Vibration Effects	9	
5.	Review of Operational Noise			
	5.1.	BPO		
	5.2.	Future Receiving Environment	13	
	5.3	Ventilation	15	
	5.4	Staged Construction		
	5.5	Do-nothing/ Do-minimum	17	
	5.6	Consideration of Effects		
	5.7	Conditions		
6.	Revie	ew of Operational Vibration	21	
7.	Subn	nissions	22	
	7.3	Lomai Submission	22	
	7.4	Joyce Submission	23	
	7.5	Karaka and Drury Limited Submission	23	
	7.6	Kaianga Ora Submission	23	
	7.7	Oyster Capital Submission	24	
	7.8	Fletcher Residential Limited	25	
	7.9	Fulton Hogan Land Development	25	
	7.10	White Submission	25	

`

#### 1. INTRODUCTION

Auckland Transport and Waka Kotahi New Zealand Transport Agency have lodged notices of requirements (NoRs) to alter an existing designation and to introduce new designations for future strategic transport corridors to support the planned urban growth in the Drury-Õpāheke area of Auckland. Cumulatively, the NoRs are referred to as the Project which is proposed by the Supporting Growth Alliance (SGA).

The NoRs are outlined below:

- a) D1 Alteration to Waka Kotahi designation 6707 SH22 (NZTA):
- b) D2 Jesmond to Waihoehoe West Frequent Transit Network (FTN) Upgrade (AT)
- c) D3 Waihoehoe Road East Upgrade (AT)
- d) D4 Ōpāheke North- South FTN Arterial (AT)
- e) D5 Ponga Road and Ōpāheke Road Upgrade (AT)

This report provides a technical review of the assessments that accompanied the NoRs for noise and vibration from the construction of the Project and its subsequent operation.

## 2. SCOPE OF REVIEW

This report provides a review of the noise and vibration assessments supplied by the applicant for the construction of, and subsequent operation of, each of the five proposed corridors. The review has considered:

 The Construction Assessment (CA) 'SGA-004-AEE-RPT- Assessment of Construction Noise and Vibration Effects';

- The Operational Assessment (OA) 'SGA-004-AEE-RPT- Assessment of Traffic Noise and Vibration Effects';
- 3. A virtual meeting with SGA to discuss the above two reports;
- A 'Completeness Review' of the above documents prepared by Hegley Acoustics, dated February 2021;
- 5. The 'SGA Review Response' to the above, SGA-004-NOR-LET-Drury Arterial Network s92 Response;
- 6. A virtual meeting with SGA addressing the response;
- The conditions proposed for the five designations, NOR D1 Form 18 through NOR D5 Form 18; and
- 8. A meeting with SGA to discuss the wording of conditions.

#### 3. REVIEW OF CONSTRUCTION NOISE EFFECTS

SGA have applied a broad-brush to assess construction noise effects. After providing a description of the anticipated construction activities and associated plant for each of the designations, the analysis focuses on a plate compactor operating at the designation boundary. The resulting noise levels to the existing houses were first calculated without any mitigation and then re-calculated on the basis that a boundary noise wall would offer a 10dB reduction in level. The number of houses that are predicted to exceed the 70dB L<sub>Aeq</sub> limit for construction noise were summed and the upper most level is also reported, as summarised below.

NoR	CA Report section	Dwellings where construction noise exceeds 70dB L <sub>Aeq</sub>	Upper Level of construction noise, dB L <sub>Aeq</sub>
D1	6.2.1.2	22	75 - 80
D2	7.2.1.2	35	80 - 85
D3	8.2.1.2	7	75 - 80
D4	9.2.1.2	8	70 – 75
D5	10.2.1.2	57	75 - 80

Table 1. Construction Noise Summary from the CA

`

Table 5-4 of the CA provides a description of noise effects that were prepared during mediation for the Northern Corridor Interchange. The relevant sections can be summarised as:

Table 2. Summ	ry of Construction	<b>Noise Effects</b>
---------------	--------------------	----------------------

Construction Noise	Effect	
Range, dB L <sub>Aeq</sub>		
70 to 75	Phone conversations would become difficult. Personal conversations would need slightly raised voices. Office work can generally continue, but 55 dB is considered by the experts to be a tipping point for offices. For residential activity, TV and radio sound levels would need to be raised.	
75 to 80	Continuing office work would be extremely difficult and become unproductive. In a residential context, people would actively seek respite.	

Construction Noise Range, dB L <sub>Aeq</sub>	Effect
80 to 90	Untenable for both office and residential environments.
	Unlikely to be tolerated for any extent of time.

From the above it can be concluded that, across the various designations, up to 129 dwellings would expect adverse effects to some degree and that of those, significant effects (75 – 80dB  $L_{Aeq}$ ) could be expected by the occupants of 86 dwellings with a further 35 dwellings experiencing levels that would be intolerable for any length of time (80 – 85dB  $L_{Aeq}$ ).

Through Item 28(c) of the SGA Review Response<sup>1</sup>, it is noted that no duration can be provided to these levels other than to note that each receiver would only be affected for part of the overall construction duration.

The above discussion relates to daytime activities only. Section 5.6.6 of the CA reports that night works are likely for each zone of the Project. However, no levels from this work are provided to neighbouring houses and, it follows, neither is an assessment of effects. In response to a Completeness Review query on this issue, SGA responded<sup>2</sup> that night works are expected to be rare and limited and that the majority of the works can take place during the daytime. It goes on to note that should night works be necessary they would be managed by an appropriate Schedule.

The CA provides no indication of what night works may be necessary, who might be affected and to what degree (level and duration). The approach being relied upon through the conditions is for the contractor to address later.

<sup>&</sup>lt;sup>1</sup> Dated 7 April 2021

<sup>&</sup>lt;sup>2</sup> Reference 16, SGA- 004-NOR-LET-Drury Arterial Network s92 Response Letter

As a minimum, I suggest a further condition that limits night work to that which cannot be undertaken during the daytime, to differentiate it from simply working at night. I suggest:

Night work that will result in noise levels in excess of those described in Table 18.1 shall be limited to activities where it can be demonstrated that, for traffic safety reasons, cannot be undertaken during the daytime.

In terms of assessing effects, it is necessary to understand the level of noise that those neighbouring the various designations could expect and the duration of those levels. SGA have, through the CA, the SGA Review Response and during our two meetings noted the difficulties in providing such detailed information due to the fact that the proposal is for the establishment of the designations rather than for the road construction. As a result, there is very little detail on how the Project will actually be constructed and, therefore, correspondingly little information on the resulting noise effects. In short, the noise effects from the construction of the Project have been assessed in general terms rather than in detail.

This issue is common to most assessments of construction effects as the noise effects are generally required during the consenting phase of the project and therefore precede the detailed design phase, which provides the information necessary for the assessment. It is reported that this Project suffers more than most, as it is for route protection only.

The CA satisfies its requirement to provide a general understanding of effects but does not provide the more detailed assessment that is needed to determine what the actual effects might be to neighbours. SGA are fully aware of this and throughout the CA, propose to address this matter by firstly reassessing the individual projects again at the time of construction (section 5 of the CA) and through the adoption of a Construction Noise and Vibration Management Plan (CNVMP). I have reservations regarding this approach, as it would provide the Project with a designation on the basis that any noise issues could be addressed later without confirmation that this was in fact, likely to be the case.

The only manner in which I can foresee such an approach being successful is through relatively well-defined conditions. In reviewing those proposed by SGA, I note that:

- 1. Proposed Construction Noise Standards Conditions for NoRs D1-D5:
  - a. provide objective limits for construction noise to comply with, unless it is not practicable to do so; and
  - b. state that where it is not practicable to comply with the stated limits and the exceedance is not permitted by a Construction Noise and Vibration Management Plan (CNVMP), a Schedule to the CNVMP is required.
- 2. The CNVMP Schedule Condition for NoR D1 describes the requirements of the Schedule, calling for it to provide a description of the activity including a prediction of levels. There is, however, no requirement to assess the resulting effects. Further, the Schedule is only provided to the Manager (Resource Consents of the Auckland Council, or authorised delegate) for information, rather than approval.

When read together, the above approach in relation to NoR D1 provides little certainty as to what is being consented as it largely leaves the assessment of construction noise to the CNVMP stage. I note that this approach would remove the input from submitters.

If the WK approach for NoR D1 is to be adopted, I support a change to the CNVMP Schedule Condition for NoR D1 requiring Council certification of CNVMP Schedules. On a separate matter, the proposed construction noise standards conditions for NoRs D1-D5 refer to 'activity sensitive to noise'. This term is not defined by NZS 6806 and have consequently included a definition at the beginning of the conditions which has been adopted in the Auckland Unitary Plan that states:

Any dwelling, visitor accommodation, boarding house, marae, papakāinga, integrated residential development, retirement village, supported residential care, care centres, lecture theatres in tertiary education facilities, classrooms in education facilities and healthcare facilities with an overnight stay facility.

#### 4. REVIEW OF CONSTRUCTION VIBRATION EFFECTS

The CA assessment of construction vibration follows the same general approach as construction noise and my comments are therefore similar.

In total, the assessment predicts exceedance of the damage protection threshold of DIN 4150 for 83 sites. In section 29 of the SGA Review Response, it is noted that exceedance of the DIN limits does not necessarily mean that damage will occur, which I agree. It is also noted that serious effects (structural damage) are not anticipated.

Without repeating my comments of section 3 above in detail my concern with construction vibration is that the CA does not provide a reasonable level of certainty, either through an explanation of the likely effects on neighbours or through appropriate conditions to address this issue.

With respect to the Construction Vibration Standards and CNVMP Conditions for NoRs D1-D5, they do not not make it clear how the two criteria (A and B) are to be applied and the path to be followed should they be exceeded. Consequently, amendments have been recommended to the aforementioned Conditions and associated CNVMP Schedule Conditions for NoRs D1-D5 to provide the clarity sought. The notified CNVMP Conditions for NoRs D1-D5 provided the requirement for pre and post condition surveys of buildings that could potentially be affected by vibration but there is no condition stating where the obligations to remediate any damage fall. I am unable to comment on the advice offer by SGA during a meeting on conditions that remediation was a civil matter rather than a RMA matter and therefore does not require conditioning.

#### 5. REVIEW OF OPERATIONAL NOISE

The assessment of operational road traffic noise has been undertaken in accordance with NZS 6806: 2010 'Acoustics – Road-traffic Noise – New and Altered Roads' (NZS 6806). My view is that this generally represents current best practice and I support its use. Through my Completeness Review and subsequent meeting, I raised several points, which I complete below.

#### 5.1 BPO

I queried SGA on their application of the Best Practical Option with regards to the mitigation of operational noise. The reason for this query was with respect to the reverse sensitivity issues that invariably arise between roads and the residential use that surrounding them which, for the Project is mainly an anticipated future use.

Reverse sensitivity in this case, has the potential to arise as a result of the difference between the criteria of NZS 6806 that SGA has adopted for its analysis and the levels that are generally considered to be appropriate for residential amenity. Section 4.1.2 of the OA sets of the criteria of NZS 6806 as follows. The criteria are graduated and NZS 6806 directs that where consistent with the BPO, that criteria be adopted.

#### Table 3. NZS 6806 Criteria (Measured at Dwelling Façade)

Category	Criterion	Altered Road	New Roads
A	Primary	64dB L <sub>Aeq(24h)</sub>	57dB L <sub>Aeq(24h)</sub>
В	Secondary	67dB L <sub>Aeq(24h)</sub>	64dB L <sub>Aeq(24h)</sub>
С	Internal	40dB L <sub>Aeq(24h)</sub>	40dB L <sub>Aeq(24h)</sub>

The reason for the altered road criteria being above those of new roads is given as existing roads were designed and constructed to the relevant standards of their time and there are often limited practicable opportunities to further mitigate adverse roar-traffic noise effects.

Recommended levels for residential amenity are provided within the NZTA 'Guide to management of effects on noise sensitive land use neat to the state highway network' as:

- Internal limit of 40dB L<sub>Aeq(24h)</sub> in residential dwellings; and
- 57dB L<sub>Aeq(24hr)</sub> outdoors.

It is generally accepted that a typical house façade with windows open for ventilation provides up to 17dB reduction on noise. An internal level of 40dB therefore equates to an external level of 57dB  $L_{Aeq(24h)}$ , which exceeds the 64 and 67dB external criteria of Table 3.

The difference between the potential level of road traffic noise and level desirable for residential amenity is relatively common around roads and with the accepted response being one of shared responsibility. The roading authority provides reasonable controls of noise at source while those moving into the area accept the remaining burden.

The Do-minimum noise contours provided within the OA for the various designations show noise levels in excess of 57dB L<sub>Aeq(24hr)</sub> extending well beyond

the road designation. There would be obvious benefit to the future residential environment from reducing road traffic noise (over and above the requirements of NZS 6806), which would be consistent with the requirements of Section16 of the RMA that:

Every occupier of land ... shall adopt the best practicable option to ensure that the emission of noise from that land ... does not exceed a reasonable level.

Road noise is typically controlled at source through the selection of a low noise road surface and the use of barriers. In terms of efficacy, section 5.3.1 notes that the use of a stone mastic asphalt surface instead of the two coat chip seal present on many of the existing roads will provide a 4dB reduction in noise. Reductions available from barriers vary considerably depending on their layout, but can be up to 10dB. When comparing changes in noise level, a 3dB change is typically considered the smallest that the average person can detect while a 5dB change is clearly noticeable. A 10dB change represents an apparent halving, or doubling, in level.

In their response to my initial review, SGA noted that low noise surfaces are already proposed for the majority of the arterial roads, which would satisfactorily address the BPO approach.

The SGA response to the use of barriers (section 34) notes that their performance can be adversely affected by topography and that barriers can conflict with urban design requirements. I agree with these comments but note that, by themselves, neither reason appears to rule out the use of barriers. SGA went on to note that the openings in a barrier for driveways reduce their efficacy. I also agree with this in principle but am not aware of the access requirements to the various proposed roads. I remain of the view that if barriers are both practicable and offer a noticeable level of mitigation, their use should be considered as part of the BPO and seek confirmation from SGA on the appropriateness of barrier mitigation across the NoRs.

It is my view that it is appropriate that the design of noise mitigation from the future roads takes into account the BPO, and I have recommended amendments to the relevant operational traffic noise BPO condition below which is common to all the NoRs.

#### 1.1. Future Receiving Environment

The OA adopts the NZS 6806 definition of PPFs (noise receivers), which limits assessment to dwellings that are either already built or which have building consent but are not yet built. In my Completeness Review, I noted that the proposed NoRs differ from most roading projects in that they are integral with the development of the land surrounding them (for which residential is the predominant intended use). I queried whether there was merit in deviating from NZS 6806 by considering noise to the future receiving environment given it will be residential if the road is to be developed. This query was integrated with that of whether the Project is satisfying the BPO, which is discussed above.

Sections 34 and 35 of the SGA Review provide a response. SGA favour the NZS 6806 approach by noting that those moving next to the future roads will be aware of the road and will design the dwellings for the expected level of noise. I note that the Auckland Unitary Plan would not require those building next to the road to design for traffic noise and that there is the potential for the subsequent Plan Changes to include such provisions.

An issue I see with the SGA approach is that the noise contours reported in Appendix 4 of the OA are limited to 5dB bandwidths making some form of estimation of traffic noise level necessary for any new dwelling built between designation and construction. Further, the last paragraph of the OA's executive summary for each of the NoRs notes that reassessment of the road traffic noise should be carried out nearer to the time of construction to determine the mitigation necessary to achieve the design criteria and any necessary BPO mitigation. This indicates that the current predicted noise levels may change between designation and construction.

Essentially, the designation's purpose of route protection does not provide sufficient information to allow confidence that the design of any dwellings built between designation and construction would achieve the agreed internal levels (without significant factors of safety added). It would therefore be useful for SGA to provide an explanation on how they expect such future dwellings to take account of traffic noise.

One option would be for the requiring authority to address all dwellings present at the time of the detailed design rather than the currently proposed time of designation. Adopting this approach would be unlikely to affect the viability of the route as NZS 6806 essentially limits itself to what is considered practicable for a residence meaning there is no hard limit whereby the road could not progress due to the inability to control noise levels at a particular house, or houses.

My query on the BPO was, however, wider than simply the houses that may be constructed between designation and construction. Given the influence that traffic noise is predicted to have on the surrounding environment (the noise contours of Appendix 4 of the OA), the expected residential use of that land and, as a consequence, the potential reverse sensitivity, I query whether it would be appropriate for the designation to include mitigation for the effects that appear inevitable. In their response to this query, SGA note that their approach is in accordance with the standard assessment methodology (NZS 6806) which, I can confirm, is correct. I am not, however, convinced that this approach is consistent with the BPO. My question that remains is that if road noise can be reduced, why would it not be?

As a conclusion to sections 5.1 and 5.2, I suggest the following changes to the relevant operational traffic noise BPO condition below which is common to all the NoRs.:

X. As part of the detailed design of the Project, a Suitably Qualified and Experienced Person shall determine develop the Selected Mitigation Options for the PPFs identified oin Schedule 4: Identified PPFs Noise Criteria Categories. <u>The Best Practicable Option shall</u> be determined from the Selected Mitigation Options, including noise barriers where practicable and low noise road surfaces on the carriageways of the Project, except where not practicable for engineering or safety reasons.

### 5.3 Ventilation

The OA identifies some dwellings as requiring building modification mitigation to control the effects of road traffic noise internally. This will necessitate closed windows which, in accordance with Clause 8.3.3 of NZS 6806, will require alternative ventilation in accordance with Clause G4 of the Building Code. Essentially, the fresh air that would otherwise be supplied via the open windows is to be supplied by some other means. The typical solution is to use a small fan to draw fresh air into the room and exhaust the stale air through the bathroom ventilation grilles.

WK's guidelines on mitigating operational noise effects through the acoustic treatment of buildings support the provision of mechanical ventilation for habitable rooms, and WK have usefully detailed their specific mechanical ventilation requirements in other statutory planning processes currently occurring in the Drury area (note that AT have also specified similar mechanical ventilation requirements during their participation in these statutory planning processes). These requirements are as follows:

#### Mechanical ventilation

If windows must be closed to achieve the design noise levels in clause 2(a), the building is designed, constructed and maintained with a mechanical ventilation system that:

- a. For habitable rooms for a residential activity, achieve the following requirements:
  - *i.* Provide mechanical ventilation to satisfy clause G4 of the New Zealand Building Code; and
  - *ii.* Is adjustable by the occupant to control the ventilation rate in increments up to a high air flow setting that provides at least 6 air changes per hour; and
  - iii. Provides relief for equivalent volumes of spill air; and
  - *iv.* Provides cooling and heating that is controllable by the occupant and can maintain the inside temperature between 18°C and 25°C; and
  - v. Does not generate more than 35dB L<sub>Aeq(30s)</sub> when measured 1 metre away from any grille of diffuser.
- b. For other spaces, is as determined by a suitably qualified and experienced person.

Consequently, these mechanical ventilation requirements have been reflected in recommended amendments to the operational road traffic noise conditions for NoRs D1-D5.

### 5.4 Staged Construction

As the overall Project consists of five separate NoRs I queried the effect on the reported noise levels should one, or more, of the NoRs not proceed on the basis that the traffic carried by the incomplete road would have to go elsewhere. The

SGA Review Response 37 notes that should traffic flows increase by one third, the corresponding increase in noise level would be an unnoticeable 1dB. In a subsequent virtual meeting, SGA confirmed that regardless of which roads were constructed, noise levels would be within 1dB of those reported. Based on this, I am comfortable that the OA provides a good understanding as to the likely effects of the proposal.

#### 5.5 Do-nothing/ Do-minimum

The approach of NZS 6806 is to, in part, compare the noise from the proposal with no mitigation (Do-minimum) to the noise from the current road alignment (Do-nothing) at the same future design year to determine the effect of the proposal.

My reading of section 4.1.4 of the OA was that the Do-nothing scenario represented full development of the area, that is with all the houses that are anticipated as a result of the development. In section 38 of the SGA Review Response, the clarification is made that it is the full residential development without the Project.

Both the OA and the SGA Review Response make the point that the Do-nothing scenario is theoretical only and could not happen in practice, as the current road network could not cope with the predicted traffic volumes. As such, I agree that the comparison between the Do-nothing and Do-minimum scenarios is in accordance with NZS 6806. I further note that no reliance should therefore be placed upon the comparison between the Do-nothing and 11-5, as the Do-nothing results could not eventuate in reality.

### 5.6 Consideration of Effects

Overall, I consider the OA shows that there are mitigation methods available to ensure that the noise from traffic using the proposed roads would be within appropriate limits to the existing dwellings.

### 5.7 Conditions

**N.B.** Condition numbers refer to those of NoR D1 with the intent that comments apply to the comparable conditions for NoRs D2-D5 (which sometimes have different numbers).

#### Condition 30

Condition 30 notes that 'Mitigation' has the same meaning as NZS 6806. NZS 6806 does not define the term meaning and has consequently been deleted from the condition.

#### Condition 34

Condition 34 allows the conditioned noise limits to be increased on the proviso that a suitably qualified and experienced person confirms with Council that the amended solution represents the BPO. Such a condition provides no certainty to stakeholders. I recommend that any such changes require certification by Council.

#### Condition 35

Condition 35 requires the Noise Mitigation Plan (which details the actual mitigation methods) be shown to Council for information. There is no reference of certification. I suggest:

**35**. Prior to the Start of Construction <u>for a Stage of Work</u>, a Noise Mitigation Plan <u>shall be prepared by a Suitably Qualified and</u> <u>Experienced Person written</u> in accordance with P40 <u>and</u> shall be provided to the Manager for <u>certification</u> <del>information</del>.

#### Condition 36

In situations where low road noise surfaces are proposed, Condition 36 allows the requiring authority to place chip seal down for the first year. This is acceptable, provided compliance with the noise limits are maintained. I therefore suggest:

**36.** The Detailed Mitigation Options shall be implemented prior to completion of construction of the Project, with the exception of any low-noise road surfaces, which shall be implemented within twelve months of completion of construction <u>and the Identified Noise Criteria Category</u> <u>at any relevant PPF shall remain the same prior to implementation.</u>

#### Condition 43

Condition 43 uses P40 Specification for Noise Mitigation 2014 (P40) to describe what is necessary for a post construction review. For P40 to be used, there are several issues that would need to be addressed.

- In section 8, P40 limits post construction review to projects with more than 50 PPFs, unless specified in the contract documents. As no specification exists in the conditions, there is the opportunity for no post construction review to be undertaken for Designations D1, D3 and D4, each of which has fewer than 50 PPFs.
- Section 8 defines the scope of the post construction review as being to confirm that the BPO was achieved rather than compliance with the designation conditions.
- 3. Section 8.1 describes the approach of the review as modelled noise levels using as built drawings. No noise level measurements are proposed. The

modelling requires a modelled scenario to be three to nine months after opening. Presumably, this would be for relatively low traffic flows and a chip seal road surface. Should modelling also include a design year scenario?

4. If it is found that the modelled scenario does not comply with the conditions, P40 requires either modification to achieve the conditions or written approval from the Principal for the exceedance.

While P40 may well be of use as an internal document for the design team, it does not fulfil the function of a compliance document. If this was its intent, it will require modification, if not, its deletion should be considered.

To address the above concerns, the following amendments are proposed to the condition:

- (a) Within twelve months of completion of construction of the Project, the Requiring Authority shall prepare and provide to the <u>Manager a post construction review</u> report written in\_accordance with, taking into account P40 Specification for Noise Mitigation 2014, shall be provided to the Manager, which demonstrates compliance with conditions 28-42. The report shall be prepared and certified by a Suitably Qualified and Experienced Person and shall include:
  - (i) a description of, and the results from, a computer noise model of the Project as constructed; and
  - (ii)results of field measurements undertaken in accordance with NZS 6806 at a minimum of six representative PPFs identified in Schedule 4 Identified PPFs Noise Criteria Categories to verify the computer noise model.
- (b) If the reports concludes that the sound levels exceed the Identified Noise Criteria Category at any relevant PPF, the Requiring Authority must, in consultation with the owners and occupiers of sites subject to the exceedance, provide further noise mitigation to reduce noise levels to meet the Identified

Noise Criteria Category (subject to reasonable access to allow any mitigation to be implemented), and the details of any mitigation shall be certified to the Manager.

### Condition 44

Condition 44 requires the mitigation to remain in place only so long as it is practicable. The following amendment is therefore proposed:

The Detailed Mitigation Options shall be maintained so they retain the noise reduction performance as far as practicable.

## 6. REVIEW OF OPERATIONAL VIBRATION

The OA approach to road traffic vibration is described in section 4.2 as:

Traffic vibration from new or upgraded roading projects is not generally expected to create issues. A key factor with new roads is the uniformity of the basecourse/pavement and the absence of near surface services. This is due to new or upgraded roads being designed to be smooth and even and avoiding vibration generated from passing traffic over uneven surfaces. Therefore, traffic vibration effects arising from operation of the Projects has not been assessed.

The key points from this are:

- 1. With properly constructed and maintained roads, vibration should not be an issue to neighbouring properties; and
- 2. If there are issues, they stem from the construction of the road.

I generally agree with OA and, in principle, agree with the SGA approach of neither assessing operational vibration nor proposing conditions.

It is also relevant to consider the WK reverse sensitivity guidelines which identifies that vibration from roads can result in amenity issues to neighbouring

residences. The guidelines go on to recommend vibration levels that are suitable for amenity. Given that any noticeable vibration from the road would likely be a defect in the road, it seems inappropriate to require the dwelling owners to provide a remedy. Even if they did, those owners have no control over what may happen to the road in the future (such as road works or resealing) meaning they have no knowledge of the incident levels they should design for. As with all other effects, the only logical approach to addressing this issue would appear to be a further condition to the designation limiting operational vibration in the same way as the conditions proposed for noise. In this way, adjoining landowners would know what to expect and would, realistically, be able to demonstrate compliance.

If a condition is to be added to the NoR it could only contain levels that were reasonable for residential amenity, which the WK guidelines provide as 0.3mm/s  $v_{w95}$ . I have consequently recommended that the conditions for NoR D1 include following condition (Condition 45):

## Vibration from road-traffic shall not exceed 0.3mm/s vw95 at any building.

## 7. SUBMISSIONS

The following addresses the various submissions that reference noise and/ or vibration.

## 7.1 Lomai Submission

The Lomai submission relates to NoR D1 with a same submission for NoR D2. It requests consultation with Waka Kotahi through the development of the Outline Plan of Works and the various construction management plans.

With respect to construction, the NoRs include a stakeholder engagement and communications management plan, the CNVMP conditions require consultation

with respect to developing the management plan and the CNVMP Schedule conditions require consultation with respect to developing the Schedules. This level of consultation should be ample for the submitter.

## 7.2 Joyce Submission

The Joyce submission relates to NoR D1. It makes the point that the construction noise and vibration conditions provide no certainty as to their outcome. I reached the same conclusion with respect to construction effects in my conclusion to section 3 above.

The submission goes on to note that, given the designation is to support residential growth, it is unrealistic to exclude the 'future potential environment'. It is assumed that this relates to operational noise. I discuss my views on this in section 5.2 above where, in principle, I agree with this approach. Based on the requiring authority developing the BPO, generally agree with the approach taken within the OA, noting that the purpose of the NoR is one of route protection.

## 7.3 Karaka and Drury Limited Submission

The submission by Karaka and Drury Limited (KDL) relates to NoR D1. It queries construction effects on the future environment, to which I have responded in 7.2 above.

## 7.4 Kāinga Ora Submission

Kāinga Ora have provided the same submission for all five designations. The submissions note that for the avoidance of doubt, the applicant should comply with the World Health Organisation's (WHO) community noise standards report in relation to Operational Noise Limits.

The WHO provide both internal and external limits for noise. Considering the internal levels first, the WHO Guidelines are generally lower than those of NZS 6806/ the proposed conditions. Regardless, I consider the proposed levels

reasonable as they provide a balance between the necessity of a roading network and its resulting effects.

The WHO set an external limit of 55dB L<sub>Aeq</sub> for controlling serious annoyance to the majority of people. My view is that such a low level would make road building particularly difficult and, instead, favour the NZS 6806 approach as adopted by the SGA. The WHO level is similar to the 57dB limit proposed within the WK submission on Plan Changes within the Drury area. There is an obvious inconsistency therefore, between what the requiring authority seeks and what WK believe appropriate.

### 7.5 Oyster Capital Submission

The Oyster Capital submission on NoR D2, D3 and D4 seek to amend the limit of construction noise limits to prohibit construction work on Sundays and Public Holidays, noting that the condition permits construction 24 hours per day, seven days per week for up 2.5 years.

I do not support this part of the submission. While the construction noise standards conditions allow for work on Sundays and Public Holidays, the permitted levels (55dB  $L_{Aeq}$  day time and 45dB  $L_{Aeq}$  night time) are relatively low and would essentially stop intensive construction works. The limits are intended to enable quiet work, such as administrative activities. As a comparison, the noise limits of the condition are what is generally considered to be the upper end of appropriate for residential amenity.

It is noted that through the proposed CNVMP schedule conditions, construction noise could exceed the limits set by the preceding construction noise standards conditions, including on Sundays and Public Holidays. Presumably, this would remain the case even if works on Sundays and Public Holidays were prohibited. The Oyster Capital submission on NoR D2 and D3 opposes the proposed operational noise conditions, noting it is unclear as to whether operational noise is to address dwellings built between the project being designated and the road being constructed. Oyster Capital make the same submission of NoR D3. For clarity, the application is limited to only those dwellings that currently exist and will exclude any dwellings built after the designation is gained. I respond to this issue in sections 5.1 and 5.2 above.

## 7.6 Fletcher Residential Limited

The Fletcher Residential submissions repeat those of Oyster Capital for NoR D2, D3 and D4, which I have addressed above.

## 7.7 Fulton Hogan Land Development

The Fulton Hogan Land Development submission on NoR D3 repeats that of Oyster Capital, which I have addressed above.

# 7.8 White Submission

The White submission seeks the reinstatement of the existing hedge on their road side boundary, or other provisions, for the control of noise. I note that a hedge is unlikely to have any noticeable effect on road traffic noise.

\*\*\*\*

# Memo

То:	Sanjay Bangs - Senior Policy Planner, Planning Central and South, Plans and Places, Auckland Council
CC:	Nicolas Lau - Senior Policy Planner, Planning Central and South, Plans and Places, Auckland Council
Date:	30 August 2021
Reference:	Drury Arterials NoRs – Urban Design, Landscape and Visual Effects Review

R . A . Skidmorel

urban design Itd

# 1 Introduction

- 1.1 I have undertaken a review of the Drury Arterials NoRs 1 5, on behalf of Auckland Council, in relation to urban design, landscape and visual effects.
- 1.2 I am an Urban Designer and Landscape Architect. I am a director of the consultancy RA Skidmore Urban Design Limited and have held this position for approximately seventeen years.
- 1.3 I hold a Bachelor of Science degree from Canterbury University (1987), a Bachelor of Landscape Architecture (Hons) degree from Lincoln University (1990), and a Master of Built Environment (Urban Design) degree from Queensland University of Technology in Brisbane (1995).
- 1.4 I have approximately 25 years professional experience, practising in both local government and the private sector. In these positions I have assisted with district plan preparation and I have assessed and reviewed a wide range of resource consent applications throughout the country. These assessments relate to a range of rural, residential and commercial proposals. I have also reviewed a broad range of transport related notices of requirement.
- 1.5 I regularly assist councils with policy and district plan development in relation to growth management, urban design, landscape, character and amenity matters. I am currently providing review advice to Auckland Council in relation to a number of private Plan Change requests in the Drury area (PPC 48, 49, 50, 51 and 61).



- 1.6 I am an accredited independent hearing commissioner. I also regularly provide expert evidence in the Environment Court and I have appeared as the Court's witness in the past.
- 1.7 In writing this memo, I have reviewed the following documents:
  - Urban Design Framework and Evaluation (January 2021) ("UDFE");
  - Assessment of Landscape and Visual Effects (January 2021) ("ALVE");
  - The proposed conditions for each NoR (as notified);
  - Submissions;
  - Responses to Section 92 requests for further information (dated 7<sup>th</sup> April 2021 and draft 25<sup>th</sup> June 2021)
- 1.8 My review has also been informed by reference to the AEE and indicative design drawings.
- I attended a project-wide site visit on the 11<sup>th</sup> March 2020. I also attended meetings with the Supporting Growth alliance team on the 15<sup>th</sup> July 2021 (to discuss the Section 92 response) and on the 27<sup>th</sup> July 2021 (to discuss conditions).

# 2 Technical Reports Overview

2.1 While some of the land subject to the NoRs is currently rural, the wider aera is earmarked for urbanisation. Section 4.1 of the AEE sets out the approach to assessing the NoRs in relation to the existing and likely future environment. Both the UDFE and the ALVE are appropriately made in the context of the anticipated urbanisation of these areas. This transformation from rural to urban has been signalled for some time and the project, led by the Supporting Growth alliance, is intended to support that transformation. While there are a number of factors that will determine the final zone distribution and ultimate pattern of urban development, Auckland Council's Drury-Opāheke Structure Plan (2019) provides a framework for broadly understanding the likely future pattern of urbanisation.

# Urban Design Framework and Evaluation

- 2.2 The UDFE report sets out a clear and detailed analysis that, in my opinion, follows an appropriate methodology.
- 2.3 Section 2 of the report provides an overview of the project background and sets out the purpose and scope of the report. Section 3 sets out a number of factors that have



contributed to the overall evaluation framework. It describes the guidance and principles that have been established for the Supporting Growth programme-wide Te Tupu Ngātahi Design Framework (Design Framework or Design Framework Principles) document. The report describes the framework as taking a systems approach, identifying a number of layers including: environmental, social, built form, movement and land use, with cultural and sustainability values underpinning and spanning across these. Twenty design principles are identified within these layers. The report notes that the Design Framework sits within the context of a range of established strategic plans, policies and design guidance at both national and local levels.

- 2.4 The following chapters of the report relate to each of the five NoRs. For each NoR the report sets out the following:
  - A description of the existing and likely future environment;
  - A description of the form and function of the transport corridor;
  - An evaluation against the Design Framework principles;
  - A summary of the urban design evaluation and recommendations; and
  - An annotated map spatially defining the design outcome recommendations made together with identified opportunities.

# Assessment of Landscape and Visual Effects

- 2.5 The ALVE report also provides a clear and detailed analysis. In my opinion the assessment utilises an appropriate methodology.
- 2.6 In a similar vein to the UDFE, Section 3 of the report provides an overview of the project background and sets out the purpose and scope of the report.
- 2.7 Section 4 sets out the statutory and non-statutory guidance that has informed the assessment. In terms of relevant statutory documents, the report identifies the Resource Management Act (the "RMA") and the New Zealand Coastal Policy Statement (2010). In my opinion, the policy framework of the Auckland Unitary Plan (the "AUP") is also relevant. I note that the body of the assessment makes reference to relevant provisions of the AUP. I note that the relevant provisions of RMA planning documents is set out in Appendix B to the AEE. In relation to the Regional Policy Statement (the "RPS") of the AUP, I consider Objectives B2.2.1(1), B3.2.1(3) and their supporting policies are of particular relevance. In Chapter E17 Trees in roads, Objectives E17.2(1) and (3) and supporting Policy (E17.3(1) are relevant. In relation to Chapter B8 Coastal environment, Objective B8.2.1(2), B8.3.1(1) and(2) and supporting policies are relevant. For Chapter E18 Natural Character of the Coastal Environment, Objective E18.2(1) and supporting Policy E18.3(3) are relevant. In



relation to Chapter E19 Natural Features and Natural Landscapes in the Coastal Environment Objective E19.2(1) and supporting Policy E19.3(2) are relevant. Chapter B4 Te tiaki taonga tuku iho – Natural heritage also includes relevant objective and policies.

- 2.8 Section 5 outlines the assessment methodology and notes that this is in accordance with the NZ Institute of Landscape Architects' 'Landscape Assessment and Sustainable Management Practice Note 10.1'. I agree. Project assumptions are clearly set out in Section 5.10.
- 2.9 The following chapters of the report set out the assessment of each of the five NoRs. For each NoR the report sets out the following:
  - A chapter summary;
  - A description of the project;
  - A description of the existing environment identifying defining characteristics of the project area and local landscape. This is followed by a description of the likely future environment, the viewing context, identification of landscape values and landscape sensitivity;
  - An assessment of landscape and visual effects including: positive effects; temporary effects; operational effects (natural character, visual amenity and landscape character effects) and recommendations to avoid remedy or mitigate identified effects; and
  - Conclusions.
- 2.10 Chapter 11 of the report identifies opportunities to enhance landscape character, natural character and visual amenity of the Project area and recommends that these are considered in future regional consent processes.
- 2.11 Appendix 1 to the report includes a number of helpful contextual maps and detailed aerial photographs with existing landscape features highlighted. The set of indicative design plans, annotated with recommended mitigation measures is also provided.
- 2.12 Appendices 2 6 contain photographs ('Streetview' generated) and accompanying descriptions of representative viewpoints that have informed the assessment.



# 3 Key Issues

3.1 As noted above, I generally consider the NoRs are supported by robust urban design, landscape and visual effects analysis. Having considered matters raised in submissions, I consider a limited number of matters require further consideration.

# Extent of Designation and Integration with Adjacent Land-use

- 3.2 The NoRs provide route protection for the intended upgrading of the arterial network. Actual works may not occur for some considerable time. While indicative designs have been prepared to inform the NoR and the accompanying assessments of effects, they do not necessarily represent the final design solution. The additional extent of the NoR enables flexibility to accommodate the outcomes sought for the road corridors and to accommodate the construction process. At Section 3.4 (p.19) of the AEE, it is noted that once construction is complete, the designation area will be reviewed and will be removed from areas that are not required for the operation of the transport corridors. Condition 4 of each of the NoRs requires the extent of the designation to be reviewed.
- 3.3 Given the extended timeframe for completion of works within the NoRs, this could present issues around the timing of development of adjacent land and achieving good integration between the upgraded streets and adjacent properties. Development of adjacent land may precede the street upgrades. The UDFE generally finds that the cross section of the corridors facilitates an appropriate interface between place and movement e.g., for D1 "the corridor cross section also provides flexibility in supporting appropriate public private interfaces and connectivity at a fine grain (pedestrian level), for example from THAB or other high-density living is accommodated and encouraged by placing pedestrian circulation closest to the corridor boundary"<sup>1</sup>
- 3.4 The UDFE report includes a number of indicative street cross sections that depict adjacent site development interfacing directly with the street corridor. This may be possible if development follows the amendment to the designation boundary. However, if development precedes this, there could well be a disconnect between the street and adjacent site development where the designation corridor is considerably wider than the final street. This would not deliver a compact, quality urban environment.
- 3.5 The designation does not preclude works occurring within its extent. The Supporting Growth alliance has noted Waka Kotahi (for NoR 1) and Auckland Transport's (for NoRs 2 5) commitment to working with landowners and developers around development options where development is undertaken prior to the implementation of the Drury Arterial Network designations. Their draft Section 92 response (dated 25<sup>th</sup> June 2021) highlights the purpose of the designations, being to support growth in the



<sup>&</sup>lt;sup>1</sup> NoR D1, p.18, UDFE

Drury - Opāheke Structure Plan area. However, I consider there remains some uncertainty that suitable urban interfaces will be created where development precedes the implementation of the street upgrades.

# Intersection Design

- 3.6 Section 4.2.3 (p. 28) of the AEE describes the process for determining the preferred intersection forms across the network. It notes that in response to guidance provided, roundabouts are recommended as the 'first choice' for at-grade intersections due to the safety benefits for vehicular traffic resulting from slowing down through traffic and reducing the number of conflict points. The indicative designs provided for each of the NoRs extensively use roundabouts at intersections and the designation boundary location reflects this intersection design typology.
- 3.7 In response to a request for further information, further detail around the intersection type selection adopted for a 'Safe System' approach was set out in a memo from the Supporting Growth Alliance (dated 26<sup>th</sup> July 2021). The memo sets out a number of New Zealand and Australian references that support roundabouts being the first choice. The memo also notes that urban design considerations were a part of the collective inputs that informed the form and function process to determine the intersection forms for the Drury Arterial Network. The memo notes that the configuration of intersection designs was addressed in the UDFE in the evaluation table and the 'Outcomes and Opportunities' map for each NoR.
- 3.8 In terms of urban design considerations, I note that roundabouts and signalised intersections have different spatial requirements (not necessarily less spatial requirements for signalised intersections). I note that roundabouts tend to result in expansive intersections with angled or curved property boundaries around their periphery. This places constraints on the configuration of development at its margins, diminishing the way development can engage with and create enclosure to the street environment. Street intersections and their relationship to land-use and built form are particularly important in creating vibrant urban environments and good pedestrian amenity. In my opinion, the use of roundabouts in high density residential and town centre environments, where pedestrian amenity is critical, is not appropriate and will not contribute to the creation of a compact, quality urban environment. For example, for The D2 NoR, the dimension of the NoR boundary at the Fitzgerald Road – Opāheke North-South FTN arterial intersection is very broad, exacerbating the potential severance effect created by the wide street and will result in a poor urban form outcome at its margins. I note that Waihoehoe Road will provide an important pedestrian route to the Drury Central metropolitan centre (being sought by PPC48) and Drury Central rail station. For this intersection the UDFE 'Outcomes and Opportunities' map notes opportunities including:





- Opportunity to further define spatial requirements of two-lane roundabouts through specimen design; and
- Opportunity for land integration post construction (applies to parcels within the final road alignment that are without road access or an inappropriate shape).
- 3.9 In my opinion, the specimen design depicted would create street environment that is challenging to enable an urban interface with buildings engaging with and providing suitable enclosure to the intersection.

# Conditions

- 3.10 A draft set of conditions has been proposed for each of the NoRs. Conditions 9 11 (the same condition numbers for each NoR) set out the requirements for the preparation of an Urban and Landscape Design Management Plan ("ULDMP"). The conditions clearly set out the objective of the ULDMP and sets out detailed requirements relating to its content. The conditions are identical for each of the NoRs 2 5. As NoR 1 relates to a state highway, Condition 9 for that designation includes an additional requirement for the ULDMP to be prepared in general accordance with a number of Waka Kotahi design guidance documents, including:
  - Urban Design Guidelines: Bridging the Gap (2013) or any subsequent updated version;
  - Landscape Guidelines (2013) or any subsequent updated version; and
  - P39 Standard Specification for Highway Landscape Treatment (2013) or any subsequent updated version.
- 3.11 It also includes different requirements for preparation of a maintenance plan (Condition 11(iv), with reference to the Waka Kotahi P39 Standard Specification for Highway Landscape Treatments (2013)(or any subsequent updated version). The other NoRs includes a requirement for a two year maintenance period in relation to the requirement for detailed planting specifications (Condition 11(iii)).
- 3.12 Section 2.1 of the UDFE sets out a summary of recommendations of what outcomes the ULDMP should achieve for each NoR. The main evaluation contained in Section 4.3 also includes a map for each NoR spatially defining the urban design outcomes and opportunities identified.
- 3.13 Chapters 6 10 of the ALVE sets out the assessment of each NoR. Following each assessment of construction effects and operational effects are a set of recommendations to ensure adverse landscape and visual effects are appropriately avoided, remedied or mitigated. These are also supported by a series of Landscape



Mitigation Plans contained in Appendix 1 of the report. I note that these plans are based on the specimen designs provided with the NoRs.

- 3.14 The NoRs are for route protection and the specimen designs are provided as an illustration of one design solution within the proposed corridor. The street upgrades may not be implemented for some time and elements of the surrounding context will change in that time. Therefore, the conditions requiring the preparation of ULDMPs are generic and do not reflect the detailed location-specific recommendations set out in the UDFE and ALVE reports. However, the matters addressed in the conditions do require a consideration of matters addressed by the recommendations, without the place-based specificity. Given the flexibility that is sought to be retained due to the potentially long timeframe of the upgrade projects, I consider the generic nature of the condition requirements is generally appropriate.
- 3.15 In response to concerns raised about the urban form design implications of roundabouts at major intersections, I understand that the Supporting Growth alliance proposes to expand Condition 10(a)(iii)A to include 'intersection design'. I agree that this enables the consideration of urban design implication of intersection designs.
- 3.16 The ALVE has not identified the need for visual screening of construction and site compound areas in relation to the existing land-use pattern. However, given the uncertainty about the future land-use patterns adjoining the street corridors, I consider it would be appropriate for Condition 10(a)(iii) for each of the NoRs to include a requirement for details of any visual screening of temporary construction and site compound areas adjacent to urban properties.
- 3.17 The Waka Kotahi design guidance documents referenced in proposed Condition 9(c) of NoR 1 provides helpful guidance about the process and design response in relation to a range of street design matters. While the other NoRs do note relate to the State Highway network, I consider these documents, as they relate to urban arterial streets, provide helpful guidance. In my opinion, Condition 9 of NoR 2 5 should be expanded to include a clause as follows:

The ULDMP shall be prepared with reference to the following documents as they relate to urban arterial streets:

- Waka Kotahi Urban Design Guidelines: Bridging the Gap or any subsequent updated version;
- Waka Kotahi Landscape Guidelines (2013) or any subsequent updated version; and
- Waka Kotahi P39 Standard Specification for Highway Landscape Treatments (2013) or any subsequent updated version.



- 3.18 In my opinion, for NoRs 2 5, the 2 year maintenance period specified in Condition 11(a)(iii) is not adequate to ensure planting is well established. In my opinion, it would be preferable to include the same requirement as set out for NoR 1 in Condition 11(a)(iv) which states:
  - A maintenance plan in accordance with Waka Kotahi P39 Standard Specification for Highway Landscape Treatments (2013) or any subsequent updated version.
- 3.19 The P39 Standard Specification provides considerable detail in relation to the implementation and maintenance of planting.

# 4 Conclusions

- 4.1 The 5 NoRs are proposed to enable the upgrading of the arterial network in order to support urban growth in the Drury area. In my opinion, the NoRs are supported by clear and detailed urban design, landscape and visual effects analysis.
- 4.2 While the extent of the proposed NoRs for the route protection enables flexibility for delivery of the upgrade works that may occur some considerable time in the future, it does result in some uncertainty about the successful integration between streets and adjacent land-uses where development precedes the street upgrade work. The Supporting Growth alliance has advised that they are actively engaging with adjacent land-owners to facilitate development within the designation boundary to ensure a suitable integration is achieved.
- 4.3 The proposed designation footprints enable the extensive use of roundabouts at street intersections with the specimen designs provided depicting a predominance of roundabouts. The documentation supporting the NoRs notes that roundabouts are recommended as the 'first choice' for at-grade intersections. In my opinion, in some instances a roundabout configuration will result in poor urban form outcomes. In particular, I consider a roundabout configuration at the Fitzgerald Road Opāheke North-South FTN arterial intersection would create a street environment that is challenging to enable an urban interface with buildings engaging with and providing suitable enclosure to the intersection. This would diminish the amenity and urban quality of the Waihoehoe Street corridor. This street will provide an important pedestrian route to the future metropolitan urban centre and Drury Central train station.
- 4.4 Given the route protection purpose of the NoRs for upgrading work that may not occur for some considerable time, I consider the generic nature of the conditions requiring the preparation of ULDMPs is generally appropriate. While not reflecting the specificity of the recommendations made the UDFE and ALVE reports, the requirements of the conditions enable the relevant matters to be addressed. I have recommended a





number of amendments to these conditions to ensure the ULDMPs are made in the context of suitable design guidance.

Reh Sonpo

Rebecca Skidmore Urban Designer/Landscape Architect 30 August 2021

Memorandum (technical specialist report to contribute towards Council's section 42A hearing report)

18 August 2021

То:	Sanjay Bangs, Senior Policy Planner, Plans and Places, Auckland Council
From:	Trent Sunich, Consultant Stormwater Technical Specialist
Cc:	Paula Vincent, Danny Curtis, Healthy Waters

# Subject: Drury Arterial Network Notices of Requirement – Stormwater Technical Assessment

#### 1.0 Introduction

This memorandum summarises the findings of my review on behalf of Healthy Waters for the Drury Arterial Network Notices of Requirement (the NoRs). I note the review focuses on the flood hazard effects assessment of the project reflecting the role of Healthy Waters in the region who are responsible for flood protection and control<sup>1</sup> and includes input from Healthy Waters specialists who have reviewed the flood hazard modelling undertaken by the applicant's engineering consultants. Notably my assessment considers flood hazard effects during construction as well as the long-term effects of operating the arterial routes.

Where appropriate I have also commented on management of operational stormwater discharges from the project, however this matter is largely out of scope currently and will be subject to future resource consent applications and assessment reflecting the stormwater management related rule sets in the Auckland Unitary Plan (AUP). Notwithstanding this it is important to consider that suitable land area will be available within the designation to construct and operate the stormwater management devices receiving runoff from the carriageway impervious surfaces.

My involvement in the project has been from July 2021 where I have was commissioned to review the relevant reports for the NoRs, any information requests/responses, and review/assess the relevant submissions culminating in the findings of this memorandum.

I hold a Bachelor of Technology (Environmental) which I obtained from the Unitec Institute of Technology in 2001. I have approximately 20 years' experience in the field of natural resource management and environmental engineering. My expertise is in integrated catchment management planning, stormwater quality management, and assessing associated development related stormwater effects where previously I have held roles with the Auckland Regional Council and URS New Zealand Limited. I am currently employed by 4Sight Consulting as a Senior Environmental Consultant. Recently I have reviewed and reported on the Warkworth to Wellsford motorway project Notice of Requirement on behalf of Healthy Waters who the Auckland Council's stormwater network operator. I have also been the reporting stormwater technical specialist to Plan and Places of the Auckland Council for the proposed private plan changes 48, 49, 50 and 50 which are all in and around the Drury area.

In writing this memo, I have reviewed the following documents:

- Drury Arterial Network Assessment of Flooding Effects January 2021, Version 1.
- Drury Arterial Network Assessment of Ecological Effects January 2021, Version 1.
- Drury Arterial Network Appendix B Relevant Statutory and Strategic Planning Documents, January 2021, Version 1.
- Drury Arterial Network Assessment of Effects on the Environment, Volume 2, January 2021, Version 1.
- NoR D1 D5 Conditions (notified).
- Letter: Response to s92 Further Information Request for the Drury Arterial Network, 7 April 2021.

<sup>&</sup>lt;sup>1</sup> Auckland Council Stormwater Asset Management Plan: 2015-2045

#### 2.0 Proposed Projects and Flood Hazard Assessment

As described by the applicant(Auckland Transport and Waka Kotahi), five separate notices of requirement are sought to designate land for the purposes of constructing and operating arterial routes in and around the Drury area to service projected growth in that part of the Auckland Region and will include provision for general traffic, walking and cycling, and frequent public transport. The NORs are:

- NoR D1: Alteration to NZ Transport Agency designation 6707 State Highway 22 (SH22) Upgrade.
- NoR D2: Jesmond to Waihoehoe West FTN Upgrade
- NoR D3: Waihoehoe Road East Upgrade
- NoR D4: Öpäheke North-South FTN Arterial
- NoR D5: Ponga Road and Opāheke Road Upgrade

Assessment of flood hazard during construction and post development for each of the NoRs has been documented in the report entitled 'Drury Arterial Network Assessment of Flooding Effects' ('the Flood Hazard Report'). A precis of the local receiving environments, flood hazard assessment methodology and findings documented by the applicant's engineering consultant is detailed in the following subsections.

#### Catchment Overview

The NoRs are situated within three major stormwater catchments being Ōtūwairoa Stream (Slippery Creek), Hingaia and Ngakoroa Streams where the collective receiving environment is the estuarine Drury Creek of the Manukau Harbour.

Ōtūwairoa Stream (Slippery Creek) is a stream network covering an area of 46.3 km<sup>2</sup>. The area is drained by four main watercourses, Ōtūwairoa Stream, Waipokapū (Hays) Stream, Mangapū (Symonds) Stream, and Waihoehoe Stream, with some having extensive flood plains like the one from Waihoehoe Stream which is ±690 m wide. The Hingaia Stream is a stream covering an area of 54.9 km<sup>2</sup> within the south-eastern corner of the Auckland region. The Hingaia catchment includes wide flood plains in Ramarama and Drury areas. The Ngakoroa Stream is a watercourse network covering an area of 40.15 km<sup>2</sup> in the south of the Auckland region with wide flood plains in Runciman and Karaka areas. Each of these streams have smaller streams and tributaries, and overland flow paths.

Catchment	NoR Route
Ōtūwairoa Stream (Slippery Creek)	<ul> <li>Waihoehoe Road West FTN Upgrade (NoR D2)</li> <li>Waihoehoe Road East Upgrade (NoR D3)</li> <li>Ōpāheke N-S FTN Arterial (NoR D4)</li> <li>Ponga Road and Ōpāheke Road Upgrade (NoR D5)</li> </ul>
Hingaia Stream	Bremner Road FTN Upgrade sections (NoR D2)
Ngakoroa Stream	<ul> <li>SH22 Upgrade (NoR D1)</li> <li>Jesmond Road and Bremner Road FTN Upgrade sections (NoR D2)</li> </ul>

The NoR routes and respective catchments are listed in the following table:

#### Flood Hazard Determination and Risk Assessment

In the context of constructing and operating each of the NoR routes, the applicant's engineering consultant has concluded that flood hazard effects may include changes to; the flood freeboard to habitable buildings, how overland flow paths operate, the ability to access property by residents and emergency vehicles, the depth of flooding to roads and flooding arising from the

blockage of stormwater drainage. The effects considered relate to existing habitable buildings / infrastructure and potential future effects on upstream and downstream properties.

In order to assess these flood hazard effects, a consistent methodology was applied for each NoR route where each step is summarised as follows:

- Desktop assessment to identify potential flooding locations from Auckland Council flood plains on Geomaps;
- Site visits with the project team and Auckland Council staff;
- Flood modelling of the pre-project development and post-project development terrain both applying Maximum Probable Development (MPD) with 100-year Average Recurrence Interval (ARI) plus climate change (CC) rainfall;
- Flood depth maps production for the pre-project development and post-project development terrain and flood difference maps were produced to show the change in flood levels and extents (greater than 50mm) following construction of each route:
- Inspection and review of flood difference maps. At key cross drainage locations such as bridges and where there are noticeable changes in flood extents or flood levels, consideration was given to flood hazard issues; and
- Additional site visits to those locations that were identified as having potential flooding effects arising from the projects

  – i.e. viewing the extent of estimated flooding and its potential effect on buildings, considering property access effects and potential increases to flow velocity/depth.

The following flood hazard model scenarios were run for each of the NoR routes. In each case Auckland Council flood hazard models were utilised for the assessment and were considered by the applicant's engineering consultant to be appropriate for assessment of the relative or overall effects flood hazard effects of the NoR routes:

- For the pre-project development (without the project in place) scenarios:
  - Model the 10-year ARI rainfall event + Climate Change (CC) event with future landuse without the design terrain in place;
  - Model the 100-year ARI rainfall event + CC event with future land-use without the design terrain in place;
- For the post-project development (with the project in place) scenarios:
  - Model the 10-year ARI rainfall event + CC event with future land-use with the design terrain in place; and
  - Model the 100-year ARI rainfall event + CC event with future land-use with the design terrain in place culverts.

Each of flood model scenarios have adopted culverts as they exist in the Auckland Council models - with the addition of some new culverts/bridges to convey flows at existing overland flow paths and some extensions to existing culverts to convey flows across the new corridor/route terrain.

Climate change has been accounted for in the model runs in accordance with the current Auckland Council flood hazard modelling specification which uses 2.1 degrees of warming and a 16% increase on rainfall. This was based on MfE's 2008<sup>2</sup> guidance. Sea level rise is also accounted for in the model in accordance with MfE 2008, that is a 0.5m increase with consideration of a 0.8m change. Additional allowance has been made for storm surge.

# Flood Hazard Model Outputs and Risk Assessment

The modelling output is used to identify flooding extents and areas where the post-project development terrain results in changes in flood levels and flooding extents. These are used as a guide to assessing flood hazards. Where it was considered there was a specific constriction effect due to the projects that might increase flood hazard, a review of water velocity was also carried out to identify if there an increased risk to the movement of people or vehicles through flood waters.

Flood hazard output maps were produced for:

<sup>&</sup>lt;sup>2</sup> Climate change effects and impacts assessment A Guidance Manual for Local Government

in New Zealand – 2nd Edition, Ministry for the Environment May 2008

- Flood levels for the 10-year ARI + CC rainfall event with future land use with existing terrain (10-year ARI pre-project development scenario);
- Flood levels for the 100-year ARI + CC rainfall event with future land use with existing terrain (100-year ARI pre-project development scenario);
- Flood levels for the 10-year ARI + CC rainfall event with future land use with design terrain (10-year ARI post-project development scenario);
- Flood levels for the 100-year ARI + CC rainfall event with future land use with design terrain (100-year ARI post-project development scenario);
- Flood level difference for the 10-year ARI + CC rainfall event with future land use (post minus pre-project development); and
- Flood level difference for the 100-year ARI + CC rainfall event flood level difference with future land use (post minus pre-project development).

In assessing the flood model results, the applicant's engineering consultant has developed a set of flooding effects assessment criteria using the terms positive, negligible, minor and moderate have been used for assessment by the applicant's engineering consultant. The table below copied from the Flood Hazard Report shows how these terms have been defined to relate to the flood model results. It is noted the assessment criteria is also used to define flood risk outcomes in the draft NoR conditions for each of the routes. This matter is discussed later in this report for each of the respective routes.

Effect	Change in depth of flooding on neighbouring property	Comment	Change in habitable building floor level freeboard and freeboard is still greater than 500mm	Change in habitable building floor level freeboard and freeboard is less than 500mm	Comment
Positive	A reduction in flood level		An increase in freeboard	An increase in freeboard	
Negligible	Less than 50mm	A change in depth of flooding	Less than 50mm	Not applicable	500 mm is the standard freeboard
Minor	50 to 500mm	on land (not considering a habitable	50 to 150mm	Less than 50mm	required for habitable floors. Where less than
Moderate	Greater than 500mm	building) usually relates to loss of use of the land and a reduction in the performance of drainage systems	Greater than 150mm	Greater than 50mm	this freeboard is available, effects are considered as a higher risk.

#### NoR D1: Alteration to Designation 6707 - State Highway 22 Upgrade

NoR D1 consists of the widening of SH22 to a four-lane arterial with separated walking and cycling facilities. The project extends approximately 3 km from the State Highway 1 (SH1) Drury Interchange in the east, and the extent of the future urban zone between Woodlyn Drive and slightly beyond Oira Road in the west. The intersections at Jesmond Road and Great South Road will be signalised and a roundabout is proposed at Oira Road.

Key features of the proposed upgrade include the following:

- Widening of SH22 from its current general width of 20m to enable a 30m wide four-lane road with separated walking and cycling facilities;
- Localised widening around the existing intersections to accommodate for vehicle stacking and tie-ins and walking and cycling facilities/crossings;
- Demolition and reconstruction of the existing Ngakoroa Stream Bridge;
- Proposed new and extended culverts;
- Three proposed stormwater wetlands;
- Batter slopes and retaining to enable widening of the corridor, and associated cut and fill

Activities;

- Vegetation removal along the existing road corridor; and
- Areas identified for construction related activities including site compounds, construction laydown, bridge works area, the re-grade of driveways and construction traffic manoeuvring.

Four stormwater sub-catchments are proposed to be created created along the transport corridor which are summarised as follows:

- Catchment 1 is to be treated within the corridor designation;
- Catchment 2A (between chainage 1740-2900) will flow to stormwater Wetland 1 with an outflow into a tributary of the Ngakoroa Stream;
- Catchment 2B between chainage 2900 and 3480 is treated and attenuated in Wetland 2;
- Catchment 3 is collected at a low point (chainage 3980m) and conveyed via a pipe system to join with the flow in catchment 4; and
- Catchment 4 discharges into Wetland 3 with an outflow into Oira Creek.

Where discharge points are north of SH22, there are no existing flooding issues identified in either the Ngakoroa Stream or Oira Creek and no flood attenuation is proposed. Where the discharge is to the Ngakoroa Stream upstream of the Ngakoroa Bridge, existing flooding issues may be present and the increased surface runoff generated by the additional impervious surface due to the wider transport corridor, requires flood storage (e.g. Wetland 2) to attenuate and discharge at the 100-year ARI pre project development peak flow.

The existing cross drainage for this transport corridor consists of the Ngakoroa Stream Bridge and two culvert crossings. The existing bridge is an obstruction to flood flows with overtopping occurring on the western approach. It is proposed to upgrade the existing bridge to a new structure and upgrade the existing culvert with new extensions.

# Flood Hazard Summary

In terms of flooding effects, the flood hazard model results consider the flooding extents at the existing and new culvert crossings, bridge structures and significant areas where the new road embankment encroaches existing flood plains. Pre and post development scenarios have been assessed for the 10-year and 100-year ARI rainfall events where the results are summarised as follows:

- The existing bridge over Ngakoroa Stream obstructs flow by 1.8m during a 100-year ARI rainfall event, i.e. the bridge has negative freeboard. The proposed SH22 upgrade concept has 1.08m freeboard between the 100-year flood level and bridge soffit which provides a significant increase to the bridge's resilience to flooding. Upstream of the bridge, the 100-year ARI flood difference shows there is a decrease in water levels. The likely future environment near the bridge crossing is urban and Open Space Active and Recreation Zone.
- Both existing culverts head up water in the 100-year ARI rainfall event which leads to overtopping the road at the nearby low point. At all culvert inlets there is a risk of flooding from blockage from upstream debris. These could be addressed through overland flow paths, upsizing culverts and secondary inlets and should be considered further at detailed design.
- No existing private property is considered to be affected in more than a minor way by the SH22 upgrade works. At the Ngakoroa Reserve, a water level increase of of 0.01 m was observed in the flood hazard modelling results. Based on the assessment criteria in the table above, this is considered a negligible effect.

#### **Recommended Consent Condition**

12 Flood Hazard

- (a) The Project shall be designed to achieve the following flood risk outcomes:
  - (i) no increase in flood levels for existing authorised habitable floors that are already subject o flooding;
  - (ii) no more than a 10% reduction in freeboard for existing authorised habitable floors;
  - (iii) no increase of more than 50mm in flood level on land zoned for urban or future urbandevelopment where there is no existing dwelling;

- (iv) no new flood prone areas; and
- (v) no more than a 10% average increase of flood hazard (defined as flow depth timesvelocity) for main access to authorised habitable dwellings.
- (b) Compliance with this condition shall be demonstrated in the Outline Plan, which shall include floodmodelling of the pre-Project and post-Project 100-year ARI flood levels (for Maximum Probable Development land use and including climate change).
- (c) Where the above outcomes can be achieved through alternative measures outside of the designation such as flood stop banks, flood walls, raising existing authorised habitable floor leveland new overland flow paths, the Outline Plan shall include confirmation that any necessary landowner and statutory approvals have been obtained for that work.

# NoR D2: Jesmond to Waihoehoe West FTN Upgrade

The Jesmond to Waihoehoe West Frequent Transport Network (FTN) Project (NoR D2) includes, an approximately 4.1 km long four lane FTN arterial route along Jesmond Road, through a new green field link between Jesmond Road and the existing Bremner Road, Bremner Road, Norrie Road and Waihoehoe Road West. It primarily involves upgrading and widening existing transport corridors with the exception of the new link between Jesmond Road and the existing Bremner Road and the existing Bremner Road and the new bridge connection over Hingaia Stream. The key features of this NoR route are as follows:

- A typically 30m wide road with four lanes and separated walking and cycling facilities;
- Localised widening around the existing intersections to accommodate for vehicle stacking and tie-ins and walking and cycling facilities/crossings;
- Batter slopes and retaining to enable widening of the corridor and/or wetland construction, and associated cut and fill activities;
- Vegetation removal along the existing road corridor; and
- Areas identified for construction related activities including site compounds, construction laydown, bridge works area, the re-grade of driveways and construction traffic manoeuvring.

The NoR D2 has been assessed in the Flood Hazard Report in three sections and the stormwater design, flood modelling results and proposed mitigation noted for each is discussed as follows:

#### Jesmond Road FTN Upgrade Section:

Stormwater from this section of the NoR is proposed to be managed in five sub catchments:

- Catchment 1 combines with flow from a catchment from the SH22 transport corridor, is treated and attenuated for 100-year ARI rainfall events the SH22 Wetland 2 and then discharges into an existing overland flow path south of SH22;
- Catchments 2 and 3 are treated and attenuated for 100-year ARI rainfall events in Wetland 1 and discharges into an existing overland flow path towards the un-named stream;
- Catchment 4 is treated, and if required, attenuated for 100-year ARI rainfall events in Wetland 2 into the un-named stream; and
- Catchment 5 is smaller than 5000 m<sup>2</sup> and it is proposed that the runoff discharges into the existing swales. There are no signs of existing flooding downstream therefore no flood mitigation was allowed for.

The existing cross drainage for this transport corridor consists of several culvert crossings. It is proposed that these will either be extended or be replaced with larger culverts for more flow capacity. The design of the drainage structures to be assessed through subsequent consenting and detailed design phases.

#### Bremner Road FTN Upgrade Section:

Four sub-catchments will be created. Runoff from Catchment 1 is collected at a low point (chainage 360m) and conveyed via a pipe system to discharge into the un-named stream at

chainage 560m. Runoff from the other three catchments are collected at their respective low points and discharged into either the Ngakoroa Stream or Hingaia Stream.

The transport corridor lies within the lower third of the stormwater catchment therefore no peak flow attenuation is proposed. Stormwater management devices within the corridor are proposed for retention/detention and water quality treatment. No wetlands are proposed this this section of NoR D2.

The Flood Hazard Report assess the potential flood effects of the new bridge structures over the Ngakoroa Stream and the new bridge over Hingaia Stream to replace the existing Norrie Road bridge. At chainage 600 both a bridge and a culvert were assessed. In all cases the type and size of cross drainage structures (culvers and bridges) is proposed to be assessed through subsequent consenting and design phases. It is noted culvert crossings at chainage 830 m and 980m are not shown as they are to be designed and constructed by the Auranga development prior to implementation of the NoR route design and construction.

#### Waihoehoe Road West FTN Upgrade Section:

Two road sub-catchments are proposed. The sub-catchment between chainage 0m-100m drains away from the project towards the Great South Road intersection and will connect to a stromwater network there. A sub catchment from Waihoehoe Road East (NoR D3) between chainage 620m - 960m drains towards, and combines with, Waihoehoe Road West Catchment 2 and discharges into an existing overland flow path. Further work is proposed to integrate the discharges from the two projects including consideration with the adjacent future urban development and Drury central rail station at the detailed design phase. Notably this section of the NoR lies on the ridge between the Ōtūwairoa and Hingaia catchments with no existing or proposed culverts or bridges.

#### **Flood Hazard Summary**

- Jesmond Road FTN Upgrade could have some effect on operational phase flood levels at the sag points where overland flow crosses the road transport corridor. With careful design of road levels and upsizing of culverts, flood levels can be managed to be no worse than they currently are and overland flow passed under the corridor. Construction of a formal overland flow path at 119, 125 and 131 Jesmond Road will direct overland flow away from the buildings on site, lower flood levels and could improve the existing situation.
- Both the Ngakoroa and Hingaia Stream bridges have improved freeboard with benefits to the safe passage of flow, and safety of those using the bridges and reduced flood levels upstream with improved safety for the public and properties.
- If a culvert is used, there is a potential increase in flood levels greater than 0.5m and creation of a flood prone area affecting future residential development upstream of the proposed transport corridor at chainage 600 m on Bremner Road. In addition, as the upstream catchment is 115 ha (generating large flows) and a culvert alternative would be long and large (with consequent ecological effects), a bridge is proposed. A stream diversion is required on the upstream side to keep the bridge length to a single span. With a bridge used, the effect on flood levels upstream will be less than minor and the risk of blockage mitigated.
- No specific measures are recommended for flood hazard mitigation during the operational phase. However, coordination is required to connect the proposed drainage system to the proposed stormwater network in the Drury Central Rail station area.

#### **Recommended Consent Condition**

12 Flood Hazard

- (a) Where relevant to the Stage of Work, the project shall be designed to demonstrate that:
  - the unnamed tributary of the Ngakoroa Stream generally located at NZTM 1772069,5891654 and shown in Schedule 1 is crossed by a bridge; and
  - (ii) the existing Norrie Road Bridge crossing the Hingaia Stream generally located at NZTM 1773201, 5891836 and shown in Schedule 1 is removed within 6 months of a new bridgecrossing the Hingaia Stream becoming operational.

- (b) The project shall be designed to achieve the following flood risk outcomes:
  - (i) no increase in flood levels for existing authorised habitable floors that are already subjectto flooding;
  - (ii) no more than a 10% reduction in freeboard for existing authorised habitable floors;
  - (iii) no increase of more than 50mm in flood level on land zoned for urban or future urbandevelopment where there is no existing dwelling;
  - (iv) no new flood prone areas; and
  - no more than a 10% average increase of flood hazard (defined as flow depth timesvelocity) for main access to authorised habitable dwellings.
- (c) Compliance with this condition shall be demonstrated in the Outline Plan, which shall include floodmodelling of the pre-project and post-project 100-year ARI flood levels (for Maximum Probable Development land use and including climate change).
- (d) Where the above outcomes can be achieved through alternative measures outside of the designation such as flood stop banks, flood walls, raising existing authorised habitable floor leveland new overland flow paths, the Outline Plan shall include confirmation that any necessary landowner and statutory approvals have been obtained for that work.

# NoR D3: Waihoehoe Road East Upgrade

The Waihoehoe Road East Upgrade (NoR D3) consists of the widening of Waihoehoe Road to a two-lane arterial with walking and cycling facilities from the proposed intersection with Ōpāheke North- South Arterial, to Drury Hills Road in the east. Key features of the proposed upgrade include the following:

- Widening of Waihoehoe Road from its current general width of 20m to enable a 24m wide two-lane cross-section including separated walking and cycling facilities;
- Localised widening around the existing intersections to accommodate the two proposed Roundabouts;
- Batter slopes to enable widening of the corridor, and associated cut and fill activities;
- Vegetation removal along the existing road corridor; and
- Areas identified for construction related activities including site compounds, construction laydown, the re-grading of driveways and construction traffic manoeuvring.

Four catchments are created along the transport corridor. Runoff from Catchment 1 drains west and combines with the Waihoehoe Road West (a section of NoR D2) and drains to the Hingaia Stream. Catchments 2, 3 and 4 are treated within the corridor and discharge into overland flow paths leading to the Hingaia Stream.

The discharges to the Hingaia Stream lie within the lower third of the stormwater catchment (with flows to be discharged prior to the main catchment peak arriving downstream) and therefore flood flow attenuation is not proposed consistent with a 'pass forward approach'.

Stormwater management such as swales or raingardens within the corridor is proposed for water quality treatment. Stormwater discharge locations from the proposed treatment devices will be decided at detailed design. Integration with future development plans with adjoining properties is required to coordinate the location of outfalls and construction.

#### Flood Hazard Summary

As was discussed in the Flood Hazard Report, no effects were identified with the applicant's engineering concluding flooding associated with the project works will be less than minor.

#### **Recommended Consent Condition**

12 Flood Hazard

- (a) The project shall be designed to achieve the following flood risk outcomes:
  - (i) no increase in flood levels for existing authorised habitable floors that are already subjectto flooding;
  - (ii) no more than a 10% reduction in freeboard for existing authorised habitable floors;
  - (iii) no increase of more than 50mm in flood level on land zoned for urban or
  - future urbandevelopment where there is no existing dwelling;
  - (iv) no new flood prone areas; and
- (b) no more than a 10% average increase of flood hazard (defined as flow depth times velocity) for main access to authorised habitable dwellings. Compliance with this condition shall be demonstrated in the Outline Plan, which shall include flood modelling of the pre-project and post-project 100-year ARI flood levels (for Maximum Probable Development land use and including climate change).
- (c) Where the above outcomes can be achieved through alternative measures outside of the designation such as flood stop banks, flood walls, raising existing authorised habitable floor level and new overland flow paths, the Outline Plan shall include confirmation that any necessary landowner and statutory approvals have been obtained for that work.

# NoR D4: Opaheke North-South FTN Arterial

The Ōpāheke North-South FTN Arterial is a new 30m four-lane FTN arterial with separated walking and cycling facilities between Hunua Road in the north and Waihoehoe Road in the south. The road traverses green field zoned FUZ, crossing approximately seven streams (or tributaries of streams) and areas of flood plain, providing a new north-south connection between Drury and Papakura.

Key features of the proposal include the following:

- A new road to enable a 30m wide four-lane cross section including bus lanes and separate walking and cycling facilities;
- Localised widening around intersections with existing roads to accommodate vehicle ;stacking and tie-ins and walking and cycling facilities/crossings;
- Proposed new culverts;
- Four proposed stormwater wetlands;
- Two proposed bridges over Waipokapū Stream (approximately 120m long) and Waihoehoe Stream and floodplain (approximately 265m long);
- Batter slopes and retaining to enable construction of the corridor, and associated cut and fill Activities;
- Vegetation removal; and
- Areas identified for construction related activities including site compounds, construction laydown, bridge works area, the re-grade of driveways and construction traffic manoeuvring.

The transport corridor has seven sub-catchments:

- Catchment 1 drains north west towards the low point on Hunua Road where it is proposed to be managed by devices such as raingardens and swales within the designation with an outlet connected to the existing stormwater network
- Catchment 2 will be collected and discharged into Wetland 1 for treatment and attenuation and will be discharged into the Waipokapū Stream tributary.
- Catchments 3 and 4 will be collected and discharged into Wetland 2 for treatment and attenuation and from there into a Waihoehoe Stream tributary.
- Catchments 4 and 5 will be collected and discharged into Wetland 3 for treatment, retention and flood attenuation and discharge into the main stem of the Waihoehoe Stream.
- Catchments 6 and 7 will be collected into Wetland 4 and discharge into a Waihoehoe Stream tributary.

A potential set of cross drainage structures for this transport corridor including bridges and culvert crossings over Waipokapū and Waihoehoe Streams, while culvert crossings could be

used for a Waipokapū Stream tributary and several overland flow paths. The type and size of cross drainage structures has not yet been determined and will continue to be assessed through subsequent consenting and design phases.

#### Flood Hazard Summary

The operational effects refer to the existing (pre-project development) and future (post-project development) flood model results and considers the flooding extents at new culvert crossings, bridge crossings over Waipokapū Stream and Waihoehoe Stream and the flooding extents on existing properties due to the new transport corridor.

With regard to existing habitable buildings where potential flood effects have been identified – with all, the Flood Hazard Report concludes all these potential effects are considered to be minor or negligible with flood level increases ranging from 0 m to 0.09 m. These increases have been checked in accordance with the assessment criteria outlined earlier in this report where one property requires mitigation in the form of a diversion drain (105 Walker Road, Drury). No mitigation is required for remaining properties assessed.

In terms of culvert operation, several locations were identified where the increase in flood water height was greater than 500 mm on other property and is therefore potentially moderate. However all of these increases were contained to existing pasture areas, did not affect existing buildings and are considered potential effects which can be mitigated by; diversion drains, increasing culvert sizes and/or managing the potential for inlet blockage within the proposed designation extent, or integrating corridor and upstream development design requirements (e.g. building platform and road levels).

The risk of culvert blockage and the potential effects will need to be considered further at detailed design stage, however, it is considered mitigation measures will be able to be implemented within the proposed designation extent.

# **Recommended Consent Condition**

# 12 Flood Hazard

- (a) Where relevant to the Stage of Work, the project shall be designed to demonstrate that the Mangapū Stream (Symonds Stream) generally located at NZTM 1775480, 5893662 and shown inSchedule 1 shall be crossed by a bridge.
- (b) The project shall be designed to achieve the following flood risk outcomes:
  - (i) no increase in flood levels for existing authorised habitable floors that are already subject o flooding;
  - (ii) no more than a 10% reduction in freeboard for existing authorised habitable floors;
  - (iii) no increase of more than 50mm in flood level on land zoned for urban or future urbandevelopment where there is no existing dwelling;
  - (iv) no new flood prone areas; and
  - (v) no more than a 10% average increase of flood hazard (defined as flow depth timesvelocity) for main access to authorised habitable dwellings.
- (c) Compliance with this condition shall be demonstrated in the Outline Plan, which shall include flood modelling of the pre-project and post-project 100-year ARI flood levels (for Maximum Probable Development land use and including climate change).
- (d) Where the above outcomes can be achieved through alternative measures outside of the designation such as flood stop banks, flood walls, raising existing authorised habitable floor level and new overland flow paths, the Outline Plan shall include confirmation that any necessary landowner and statutory approvals have been obtained for that work.

# NoR D5: Ponga Road and Opāheke Road Upgrade

The project proposes to upgrade a 4.15km section of Ponga Road and Ōpāheke Road, from Great South Road in the north, to Jack Paterson Road and the future Mill Road corridor (which forms a separate project) in the southeast, to a two-lane arterial with separated walking and cycling facilities. Key features of the proposed upgrade common to each Project section include the following:

- A typically 24m or 20m wide road with two lanes and separated walking and cycling facilities
- Likely posted speed of 50kph;
- Localised widening around the existing intersections to accommodate for vehicle stacking and tie-ins and walking and cycling facilities/crossings;
- Batter slopes and retaining to enable widening of the corridor and/or wetland construction, and associated cut and fill activities;
- Vegetation removal along the existing road corridor; and
- Areas identified for construction related activities including site compounds, construction laydown, bridge works area, the re-grade of driveways and construction traffic manoeuvring.

The NoR D5 has been assessed in the Flood Hazard Report in three sections and the stormwater design, flood modelling results and proposed mitigation noted for each discussed as follows:

# Ponga Road Upgrade Section

Three sub catchments are proposed for this section of the project. Runoff from catchment 1 drains into catchment 2 and discharges at chainage 1440m from Wetland 1 into an existing overland flow path leading to Waipokapū Stream. Runoff from catchment 3 is collected at a low point (chainage 860 m) and discharges from Wetland 2 into Mangapū Stream. In addition to providing water quality treatment and hydrology mitigation (retention and detention), each wetland will provide flood mitigation to attenuate the post development 100 ARI peak flows to pre-project development peak flow rates.

The proposed route crosses Mangapū Stream at twin culverts. These culverts are proposed to be upgraded to a new bridge incorporating the new walking and cycling paths. There are two existing culverts along the route alignment. These will be assessed further as the detailed design stages of the project progress.

# **Ōpāheke Road Rural Upgrade Section**

It is proposed to widen, and realign a portion of, the existing road within the Ōpāheke Road Rural Upgrade section to a 24m urban arterial. The Ōpāheke Road Rural Upgrade section extends 1.6km from the extent of the FUZ in the north to Ponga Road in the south.

Three sub-catchments are created along the transport corridor. It is proposed that the runoff from Catchment 1 discharges into Wetland 1 while Catchment 3 is diverted to join Catchment 2 and discharge into Wetland 2. The wetlands will discharge either directly or indirectly to the Ōtūwairoa Stream.

As is the case with the Ponga Road section, the wetlands will provide water quality treatment and hydrology mitigation (retention and detention), along with flood mitigation to attenuate the post development 100 ARI peak flows to pre-project development peak flow rates.

In terms of culverts and other structures, the existing Ōtūwairoa Stream Bridge is proposed to be replicated with active mode bridges, on either side of the existing bridge. There is also a single existing culvert and in both cases the design of the new and replacement structures will/may evolve as the designed design stages progress.

This section also includes a new road connection to Walker Road (and closure of a section of the existing Ōpāheke Road – replaced by the new North Island Main Trunk (NIMT) rail bridge).

#### **Ōpāheke Road Urban Upgrade Section**

This section of NoR D5 includes the regrading of nine driveways along Ōpāheke Road and the upgrade of the Ōpāheke Road / Settlement Road intersection to a roundabout. It is estimated that the upgrade of the intersection at Ōpāheke Road and Settlement Road increases the existing impervious area from approximately 2,880 m<sup>2</sup> to 3,600 m<sup>2</sup> due to the addition of the new cycle and pedestrian pathways on both sides of the corridor. Stormwater management, such as a raingarden, is proposed on the south eastern corner of the roundabout to attenuate and treat the surface runoff. Improved inlets are proposed north of the intersection to allow for overland flow to cross Settlement Road and not to increase the existing ponding and flood levels on the northern side of the road.

# Flood Hazard Summary

The proposed Ponga Road vertical alignment is required to tie in with the proposed Mill Road corridor. Raising the vertical alignment improves flood resilience of the corridor but potentially obstructs flow and a bridge is required to mitigate this effect. The potential bridge span and abutments should be considered further at detailed design with their shape and location optimised within its general location to minimise potential flooding effects. There are no existing houses within the flood plain upstream of Ponga Road. There are no significant flooding issues expected with the proposed culverts or wetlands at Ponga Road.

With regard to the Opaheke Road rural section, flooding areas upstream of Otuwairoa Stream crossing and the Opaheke Road over rail crossing were identified as a potential risk to increased flooding. Following the flood hazard modelling (and incorporating the new walking and cycling bridges at the same level as the existing Opaheke Road Bridge), it was evident current road bridge is submerged during a 100-year flood and the new bridges are therefore also within the flood flow. Subsequently an increase in the the upstream flood level of up to 0.11 m occurs which will potentially affect several upstream properties. The most significant effect is to Property H at 156 Opāheke Road where the lower floor at ground level would be subject to increased flooding (increase of 0.11 m) noting existing flooding in the pre project scenario is to a depth of 0.7m. The remaining properties which were assessed experienced flood level increases of 30mm (0.03 m) or less. The Flood Hazard Report indicates Property H requires further assessment to respond to the moderate level of affect (consistent with the assessment criteria) along with corresponding mitigation methods to be determined during detailed design. An option presented in the Flood Hazard report is to increase the bridge span for the Opaheke Road Bridge to reduce the flood level at Property H. This is in accordance with the recommended consent condition listed below for NoR 5 (sub cause (a)).

The proposed NIMT rail overbridge is sited to the north of the existing  $\bar{O}p\bar{a}heke$  Road and will obstruct an existing overland flow path to the north of the eastern rail bridge abutment. Provided the existing drain within the existing road reserve is maintained and a new overland flow path past wetland 2 is provided to divert flow around the north side of the approach embankment, the Flood Hazard Report assessed effects to be minor.

Regarding the Ōpāheke Road Urban Upgrade Section, intersection arrangement will affect an overland flow path to the east. It is recommended to provide stormwater treatment and attenuation to manage the effect of increasing impervious area, intercept the overland flow path and connect this directly back to the pipe system to the east. If levels allow it is recommended to intercept the overland flow path and direct it east along Settlement Road and avoid exacerbating flooding on low lying properties to the south east of the intersection.

#### **Recommended Consent Condition**

12 Flood Hazard

- (a) Where relevant to the Stage of Work, the project shall be designed to demonstrate that the Mangapū Stream (Symonds Stream) generally located at NZTM 1775480, 5893662 and shown inSchedule 1 shall be crossed by a bridge.
- (b) The project shall be designed to achieve the following flood risk outcomes:
  - (i) no increase in flood levels for existing authorised habitable floors that are

already subjectto flooding;

- (ii) no more than a 10% reduction in freeboard for existing authorised habitable floors;
- (iii) no increase of more than 50mm in flood level on land zoned for urban or future urbandevelopment where there is no existing dwelling;
- (iv) no new flood prone areas; and
- (v) no more than a 10% average increase of flood hazard (defined as flow depth timesvelocity) for main access to authorised habitable dwellings.
- (c) Compliance with this condition shall be demonstrated in the Outline Plan, which shall include floodmodelling of the pre-project and post-project 100-year ARI flood levels (for Maximum Probable Development land use and including climate change).
- (d) Where the above outcomes can be achieved through alternative measures outside of the designation such as flood stop banks, flood walls, raising existing authorised habitable floor leveland new overland flow paths, the Outline Plan shall include confirmation that any necessary landowner and statutory approvals have been obtained for that work.

# Flood Hazard Effects During Construction

In their Flood Hazard Report, the applicants acknowledge that there is the potential for construction phase flooding effects. Therefore for each NoR route an assessment of the potential flood hazard has been included based on the type of work that will be taking place (e.g. embankments, bridge and culvert construction) relative to the local flood characteristics. As detailed in the draft conditions of consent further detail is proposed to be provided in the Construction Environmental Management Plan (CEMP) for each NoR route including the form of any mitigation. Indicatively the issues that will be considered include the following:

- Siting construction yards and stockpiles outside the flood plain;
- Minimising the physical obstruction to flood flows at bridges due to temporary works;
- Diversion of overland flows away from any longer-term working areas within the flood plain;
- Staging and programming to carry out work when there is less risk of high flow events; and
- Methods to reduce the conveyance of sediment, or materials and plant that is considered necessary to be stored or sited within the flood plain (e.g. actions to take in response to the warning of heavy rainfall events).

#### **Recommended Condition**

The Construction Environmental Management Plan (CEMP) condition common to each NoR is as follows, including provision for flood hazard assessment:

- (a) A CEMP shall be prepared prior to the Start of Construction for a Stage of Work.
- (b) The objective of the CEMP is to set out the management procedures and construction methods to be undertaken to, avoid, remedy or mitigate any adverse effects associated with Construction Works as far as practicable. To achieve the objective, the CEMP shall include:
  - (i) the roles and responsibilities of staff and contractors;
  - (ii) details of the site or project manager and the project Liaison Person, including theircontact details (phone and email address);
  - (iii) the Construction Works programmes and the staging approach, and the proposedhours of work;
  - (iv) the proposed site layouts (including construction yards), locations of refuelling activities and construction lighting;
  - (v) methods for controlling dust and the removal of debris and demolition of constructionmaterials from public roads or places;
  - (vi) methods for providing for the health and safety of the general public;
  - (vii) measures to mitigate flood hazard effects such as siting stockpiles out of

floodplains, minimising obstruction to flood flows, actions to respond to warnings of heavy rain;

- (viii) procedures for incident management;
- (ix) procedures for the refuelling and maintenance of plant and equipment to avoid discharges of fuels or lubricants to Watercourses;
- (x) measures to address the storage of fuels, lubricants, hazardous and/or dangerous materials, along with contingency procedures to address emergency spill response(s)and clean up;
- (xi) procedures for responding to complaints about Construction Works; and
- (xii) methods for amending and updating the CEMP as required.
- (c) Any CEMP prepared for a Stage of Work shall be submitted to Council for information at least tenworking days before the Start of Construction for a Stage of Work.

#### 3.0 Assessment of Effects

The NoRs are proposed to be constructed and operated in the catchments of Ōtūwairoa Stream (Slippery Creek), Hingaia and Ngakoroa Streams where each is currently subject to varying degrees of flooding and in the case of Ōtūwairoa Stream operate extensive floodplain systems during the 100-year ARI rainfall event. In brief, each NoR proposes the construction of new or widening to existing carriageways and the inclusion of additional transport modes using cut and fill techniques and in several cases the construction of new bridges across stream systems. Each NoR will be served by drainage infrastructure owned and operated by each applicant (i.e. Waka Kotahi and Auckland Transport) generally comprising formed open drains culverts, bridges, swales, stream diversions, piped reticulation and stormwater management devices.

Was discussed earlier in this memorandum, this assessment focuses on the land use changes in flood hazard (positive and adverse) as a result of constructing and operating the arterial routes. The applicants have proposed a suite of stormwater management devices for each NoR route in line with current practice to address the effects of stormwater runoff from the impervious surfaces (e.g. contaminants, hydrology mitigation, flood peak flow attenuation). This has included provision within each designation boundary to construct and operate the management devices (e.g. treatment and attenuation wetlands). Effects assessment of the stormwater discharges will be assessed at a later date when regional consents are sought for each route and are therefore not assessed in further detail here.

#### Flood Hazard Assessment

As a result of constructing and operating each NoR route flood hazard effects may include changes to; the flood freeboard to habitable buildings, overland flow paths, the ability to access property by residents and emergency vehicles, the depth of flooding to roads and flooding arising from the blockage of stormwater drainage. In order to understand and assess the potential flood hazard effects, the applicants' engineering consultant applied a stepped assessment method using tools such as rapid flood hazard assessment (RFHA), verification site visits, pre and post development flood hazard modelling and mapping to gauge the difference in flood depth and extent post development.

This stepped approach has enabled a consistent and repeatable method for assessment of flood hazard risk, including implementation of the Auckland Council Modelling Specification ('Modelling Specification') which is an implementation guide for all green field and brown field development in the Auckland Region. The pre and post development flood hazard modelling has included current practice assumptions such as including Modelling Specification habitable floor freeboard assessment requirements, the influence of climate change using MfE guidance (rainfall frequency and intensity, sea level rise) along with allowance for future changes in land use within the catchments by applying maximum probable development (MPD) imperviousness. During project implementation the Flood Hazard Report also cites future coordination (in terms of adjacent/connecting stormwater infrastructure) with surrounding land use where development is occurring concurrently.

During the preliminary stages of the project, Healthy Waters specialists assessed the methods discussed in the Flood Hazard Report and determined there were no significant flaws in how the model results were derived or reported at this stage of the project design. Further, the findings for each NoR route are suitable to understand the quantum of flood hazard effects (adverse and positive), albeit being based on preliminary design and alignment of each route. This conclusion is reached on the basis that further detailed analysis would be carried out during the detailed design phase should the notices of requirement be approved. This is consistent with the approach taken for other similar scale motorway/arterial routes in the region (e.g. Penlink, northern motorway stages)

Working in combination the stepped assessment approach is the subsequent application of assessment criteria to the flood hazard modelling results to apply a classification of effects (positive, negligible, moderate, minor) to inform this current assessment on the context of the NoRs while also directing the requirement for future mitigation to be implemented during the detailed design phases for each stage of the NoRs. The assessment criteria has been reflected in each of the recommended consent conditions for the NoRs which has included input from Healthy Waters Specialists. Notably the classification of flood hazard risk and associated management through NoR/consent conditions for management of matters such as habitable floor flooding aligns with similar outcomes sought through recent projects such as the Warkworth to Wellsford motorway project.

#### Flood Hazard Assessment Results Summary and Proposed Mitigation

The above-mentioned steps to determine post development flood hazards and associated application of the assessment criteria has enabled results to be presented regarding flood freeboard to habitable buildings, overland flow paths, flood plain operations and current/future operation of structures such as culverts and bridges. For brevity, the summary of flood hazard effects discussed in Section 10 of the Flood Hazard Report is presented as follows.

Overall it is concluded that the potential flood hazard effects post development are understood and there is a provision for mitigation through the performance-based requirements stipulated in the respective NoR consent conditions. It is anticipated understanding of flood hazard effects will continue to be defined as detailed design progresses for each NoR and will include flexibility to capture the potential for the emergence of new flood hazards (e.g. due to concurrent land use change). Minor refinements to the NoR consent conditions are recommended in Section 5 of this memorandum.

# NoR D1: Alterations to NZ Transport Agency designation 6706 – State Highway 22 (SH22) Upgrade

Overall effect of the upgrade on operational phase flood hazards is positive due to the greater conveyance capacity of the new Ngakoroa Stream Bridge. This results in much improved freeboard to the bridge (with benefits to the safe passage of flow safety of those using the bridge) and reduced flood levels upstream with improved safety for the public and properties.

#### NoR D2: Jesmond to Waihoehoe West FTN Upgrade – Jesmond Road Section

The Jesmond Road FTN Upgrade could have some effect on operational phase flood levels at the sag points where overland flow crosses the transport corridor. With careful design of road levels and upsizing of culverts, flood levels can be managed to be no worse than they currently are. Construction of a diversion drain at 119, 125 and 131 Jesmond Road will direct/formalise overland flow away from the sag at the corridor around nearby buildings and wetland 2 to the open stream channel north of 131 Jesmond Road.

# NoR D2: Jesmond to Waihoehoe West FTN Upgrade – Bremner Road Section

The overall effect of the upgrade on operational phase flood hazards in the Hingaia Stream is positive due to the greater conveyance capacity of the new Hingaia Stream Bridge. This results in much improved freeboard to the bridge (with benefits to the safe passage of flow safety of those using the bridge) and reduced flood levels upstream with improved safety for the public and properties.

Using a culvert at the proposed crossing at chainage 600 on Bremner Road will cause an increase in flood levels upstream of the proposed transport corridor. The area of ponding upstream of the culvert would be relatively large and although the culvert is large, there is a risk of partial blockage which would increase flood hazards when future urban development is considered.

A bridge is proposed instead to mitigate the flooding upstream of the crossing. The flood effects at Ngakoroa Steam show an increase in flood levels upstream and due to the constraint of the overhead high voltage Transpower lines, the proposed bridge cannot achieve adequate freeboard and will continue to obstruct the flood flow. Ongoing coordination and integration with Waka Kotahi is required to set bridge levels to suit both the State Highway 1 Papakura to Drury South widening project and the Bremner Road FTN upgrade project.

#### NoR D2: Jesmond to Waihoehoe West FTN Upgrade – Waihoehoe Road West Section

No specific measures are recommended for flood hazard mitigation during the operational phase. Integration of the discharge points with adjoining development plans is needed.

# NoR D3: Waihoehoe Road East Upgrade

No specific measures are recommended for flood hazard mitigation during the operational phase. Integration of the discharge points with adjoining development plans is needed.

# NoR D4: Öpāheke N-S FTN Arterial

There are several locations along the route where diversion drains are required on the upstream side of the embankment to prevent increases in flood levels, prevent flood prone areas being formed and mitigate the risk of culvert blockage.

# NoR D5: Ponga Road and Opāheke Road Upgrade – Ponga Road Section

The height of Ponga Road at the new Mangapū Stream Bridge could cause flood waters upstream of the crossing to increase in depth and adversely affect access to a nearby property. The shape of abutments and span of the bridge should be shaped and optimised (within its general location) to minimise increases in flood levels approaching the bridge and changes to flood hazards.

The vertical alignment of Ponga Road over the Mangapū Stream increases to tie in with Mill Road. This will increase the resilience of the road to flooding as flows currently overtopping the road will be diverted under the new bridge.

# NoR D5: Ponga Road and Opāheke Road Upgrade – Opāheke Road Rural Section

During the operational phase, there is an increase in flood level to an existing upstream dwelling at 156 Ōpāheke Road.

The rail widening and rail over bridge geometry is located to the south of the existing road alignment. Diversion of the overland flow paths nearby and confirmation of the outlet channel path under the rail is required at the detailed design phase. The existing drain south of the corridor is potentially obstructed by the new upgrade and should be diverted to the south the enable flow conveyance towards Ōtūwairoa Stream.

# NoR D5: Ponga Road and Ōpāheke Road Upgrade – Ōpāheke Road Urban Section

Overland flows crossing Settlement Road should be improved by new inlets and discharged into the nearby underground stormwater network. There is an opportunity for stormwater treatment and flood attenuation to be provided within the south eastern corner of the designation sought.

#### Flood Hazard Effects During Construction

Throughout the Flood Hazard Report, the applicant's engineering consultant has discussed the potential location specific flood hazard effects associated with constructing the NoR sections. This is based on the type of type of work that is anticipated to be carried out (e.g. culvert and bridge abutment construction, cut and fill activities, diversions). Due to the dynamic nature of

construction staging it is not typical practice to assess potential flood hazard in the manner that has been completed for the permanent operational phase of the arterial routes. Therefore a consent condition has been recommended by the applicants requiring flood hazard assessment during construction (and associated mitigation) is addressed as part of the Construction Environmental Management Plan (CEMP). This preposed approach is considered satisfactory to assess and or mitigate any temporary flood hazard effects associated with the construction activities. No edits are recommended to the CEMP conditions.

#### 4.0 Submissions

#### D1 NoR

# 9 - Anthony and Jennifer Joyce, 15 Burberry Road

#### Submission:

- The Submitter is concerned at the lack of integration with the Auranga B2 area including the potential co-location (and use of) of stormwater infrastructure which may have the potential to reduce land requirements on the Submitters land.
- Furthermore, the Submitter does not consider that appropriate alternatives for location of pond/wetland treatment devices (or the option to utilise less land intensive options) have been considered.
- For example, there are large areas of land located on the southern side of SH22 which are already "Council owned" which would be better suited to be set aside for treatment of stormwater runoff.
- Condition 12 is also considered to be inappropriate for the developing urban context as it only requires flood risks to be managed on "existing authorised habitable floors". Existing authorised habitable floors is not a defined term and it is unclear if this refers to "existing" at the time of the NoR being confirmed or at the time of the outline pan of works.
- The uncertainty around this condition means that there is a potential for future development on the Submitters land being placed at risk of being inundated to an unknown degree by the future works to implement the designation.

#### Relief sought:

The NoR be updated to take into account the urbanisation of the Drury West area, and necessary changes to address the concerns of the submitter raised above.

#### Assessment:

- Healthy Waters does not have a view on the exact location of the ponds/wetland and is a matter to be addressed through detailed design of the route and requirements to manage stormwater runoff. There may be a functional requirement for it to be constructed at the proposed location. For example the wetland appears to be located out of the floodplain which is typical practice to avoid inundation or damage and mobilisation of contaminants. Land on the southern side of SH22 appears to be in the flood plain.
- It is agreed the term 'existing authorised habitable floors' used in NoR consent conditions presents some complexities in its implementation and interpretation. In this regard I have recommended an edit in Section 5.

#### 11 – Karaka and Drury Limited

#### Submission:

NoR D1 must appropriately recognise that all associated stormwater management/conveyance proposed for the State Highway 22 works should integrate with the development anticipated to occur on the surrounding land. In that regard, NoR D1 must ensure that all stormwater infrastructure required for the State Highway 22 works:

a) Recognises and integrates with the Stormwater Management Plan that KDL has already prepared for the PC51 land; and

b) Avoids any risk of development on land adjacent to State Highway 22 (including within the PC51 area) being inundated to an unknown degree by the future works to implement the designation.

#### Relief sought:

That the Council recommend that NoR D1 be approved as notified, subject to such amendments as are necessary to address KDL's concerns as outlined above.

#### Assessment:

Healthy Waters support the concept of integration of land use development and construction of the NoR arterial routes and is a matter echoed in the Flood Hazard Report. The recommended flood hazard consent conditions are performance based to avoid increases in flood level on urban or future urban zoned land.

#### D2 NoR

#### 15 – Soco Homes Limited, 224 Jesmond Road

#### Submission:

Except for the pond and extended area, we support the Road corridor carriage way NoR. 2. It is unsure whether the pond is to service road network or wider development catchment, what is the minimum size and capacity requirement. Whether there is other alternative options. The extended area is significant to impact the future MHU zoning development capacity of the site.

#### Relief sought:

We seek to decline this part of NoR, and give more consideration to relocate the pond and extended area of this designation to an alternative location or larger landholdings.

#### Assessment:

Healthy Waters supports retaining size of pond at the present time and does not have a view on the exact location of the ponds/wetland until further detailed design can be done on route design and the associated requirements to manage stormwater runoff through the regional consent process to authorise the stormwater discharges.

#### 17 – Elly Pan, 341 Jesmond Road, 38 Burberry Road

#### Submission:

The preliminary design proposals for the provision of the bridge crossing of the no name stream anticipate an increase in the upstream floodwater depth of approximately 500mm. There is no reason for this to occur and any design parameter should require that there is no change to any upstream floodwater depth.

#### Relief sought:

Ensure that the design of the bridge crossing over no name stream will have no increased upstream flooding effects.

#### Assessment:

The Flood Hazard Report has commented on this flood level increase and has proposed a potential mitigation measure to be addressed during detailed design. This will also be required through the performance-based condition to avoid increases in flood levels greater than 50mm for urban or future urban zoned land.

#### D4 NoR

#### 10 – Mr Ken Davidson and Mr Aaron Davidson, 168 Walker Road

Submission:

The currently proposed north-south orientation of the wetland would reduce the direct road frontage and therefore potential for access off the new arterial road to the site. The pond orientation would also decrease the commercial visibility of the corner site to passers-by.

#### Relief sought:

We request that the adverse effects of Wetland 1 are mitigated by changing the orientation from north-south to a more east-west orientation, as indicated in the hand sketched pond footprint above, in yellow. The requirement for the wetland location outside any floodplain could still be retained while the length of the site frontage to the arterial road would be approximately doubled.

#### Assessment:

This is a matter to be addressed during the detailed design phase of the route and stormwater management system.

#### D5 NoR

#### 9 - Aaron Abercrombie, Bellfield Road

#### Submission:

We need to fully understand the design requirements of the proposal, impacts of timing of the works, construction methodology, ongoing accessibility the impact on our "Neighbourhood Centre" lot which boarders Bellfield Rd/Otuwairoa Esp. The Neighbourhood Centre is a critical element in providing amenity to the Bellfield Estate Subdivision and as such any impacts will need to be fully understood and mitigated Furthermore, we note that there are proposed works to be carried out within Opaheke Park, these appear to be related to storm water works. Bellfield Estate Ltd has a Development Agreement with Auckland Council and we need to ensure that nothing from your proposed works, impacts the current approved design or the contracted legal obligations under the agreement

#### Relief sought:

We request that we are kept fully informed, consulted and provided information as it is available with sufficient time to be able to review fully and provide feedback.

#### Assessment:

This is a matter being considered by Healthy Waters and the related Development Agreement.

#### 5.0 Conditions

I have reviewed the conditions and have the following recommendations indicated in <u>bold</u> (additions), with deletions (<del>strikethrough</del>). The recommended edits are common to all NoR Flood Hazard conditions as sub clauses a, b and c are duplicated. Consequential edits to selected definitions are also recommended, which are also common to all NoR condition sets.

12 Flood Hazard.

- (a) The Project shall be designed to achieve the following flood risk outcomes:
  - no increase in flood levels for existing authorised habitable floors that are already subject to flooding;
  - (ii) no additional habitable floors flooded;
  - (iii) no more than a 10% reduction in freeboard for <del>existing authorised</del> habitable floors;
  - (iv) no increase of more than 50mm in flood level on land zoned for urban or future urban development where there is no existing dwelling;
  - (v) no new flood prone areas; and
  - (vi) no more than a 10% average increase of flood hazard (defined as flow

depth timesvelocity) for main access to authorised habitable dwellings.

- (b) Compliance with this condition shall be demonstrated in the Outline Plan, which shall include flood modelling of the pre-Project and post-Project 100-year ARI flood levels (for Maximum Probable Development land use and including climate change).
- (c) Where the above outcomes can be achieved through alternative measures outside of the designation such as flood stop banks, flood walls, raising existing authorised habitable floor level and new overland flow paths, the Outline Plan shall include confirmation that any necessary landowner and statutory approvals have been obtained for that work.

# Definitions:

Habitable floor	Any room (floor) in an authorised building <u>existing at the start of</u> <u>detailed design for a Stage of Work</u> used for residential living activity, excluding a laundry, bathroom, toilet or any room used solely as an entrance hall, passageway or garage.
Habitable floor level that has existing flooding	Where the flood level using the pre Project model scenario is above the existing authorised the habitable floor level.

# Commentary:

- Deletion of the terms 'authorised' and 'existing authorised' in the conditions is suggested to be replaced by clarification of the habitable floor definitions section of each NoR.
- The Flood Hazard Report does not indicate any new habitable floors being flooded as a result of the project, however a performance-based condition is recommended as a potential scenario.

# 6.0 Objective and Policies

The natural hazards and flooding related Auckland Unitary Plan objectives and policies relevant to the NoRs are listed as follows:

- B10 Environmental Risk:
- B10.2.1 Objectives (3), (4) and (6).
- B10.2.2 Policies (1), (3), (4), (5), (7) (8) (11) and (12).
- E36 Natural Hazards and Flooding:
- E36.2 Objectives (1), (2) and (4).
- E36.2 Policies (1), (2), (4), (18), (20), (21), (23), (27), (29), (30) and (35).

The applicants have identified and assessed current and future flood risk associated with the NoR rout and has sought to incorporate the influence of climate change projections consistent with Policy B10.2.2. Although limitations in the flood hazard modelling are acknowledged (being based on preliminary designs), the quantum of flood hazard changes are able to be assessed inform the level of risk with a corresponding pathway through the consent conditions for mitigation.

Further assessment is required during detailed design of the NoR routes where suitable performance requirements will need to be met as conditions of consent contributing to overall consistency with the B10 and E36 objectives and policies.

#### 7.0 Conclusions and recommendations

The assessment in this memorandum does not identify any reasons to withhold the NORs. The flood hazard effects of the proposals considered by this memorandum that could be granted subject to recommended conditions, are for the following reasons:

- The applicant has used a robust assessment method using a series of steps with associated assessment criteria to assign a level of risk.
- The flood hazard modelling accounts for the effects of climate change by adjusting for changes in temperature and rainfall patterns in accordance with MfE guidance.
- The flood hazard modelling and reporting of the results is suitable to inform the quantum of flood hazard effects, indicating exacerbation of flood risk with mitigation of effects outside the designation through the performance related conditions. Further flood hazard modelling of the detailed design is proposed accordance with flooding related consent conditions and associated performance requirements.
- Subject to the imposition of consent conditions the proposal is not inconsistent with the flood hazard related objectives and policies in the Auckland Unitary Plan.
- Subject to the imposition of consent conditions and the edits to the conditions recommended in Section 5, it is considered that the any exacerbation of flood hazard as a result of constructing the NoR routes will be minor.

Int

Trent Sunich Consultant Stormwater Technical Specialist

#### Memo (technical specialist report to contribute towards Council's section 42A hearing report)

1 September 2021

To:Nicholas Lau and Sanjay Bangs – Senior Policy Planners, Auckland CouncilFrom:Carl Tutt – Ecologist, Auckland Council

#### Subject: Notice of Requirement – Drury Arterial Network – Ecological Assessment

#### 1.0 Introduction

- 1.1 I have undertaken a review of the notice of requirement, on behalf of Auckland Council in relation to ecological effects.
- 1.2 I hold the qualifications of Bachelor of Science in Biology and Post Graduate Diploma in Environmental Management from Auckland. I have 9 years' experience working as an ecologist in private and public sectors.
- 1.3 I have completed the Auckland Council Stream Ecological Valuation (SEV) training (2015).
- 1.4 I am a professional member of the New Zealand Ecological Society, Environment Institute of Australia and New Zealand, New Zealand Freshwater Sciences Society and New Zealand Herpetological Society.
- 1.5 In writing this memo, I have reviewed the application material in full. The following documents specifically address ecological matters:

Application material (as notified):

- *Assessment of Effects on the Environment* by Te Tupu Ngātahi Supporting Growth, rev.1, dated January 2021.
- *Assessment of Ecological Effects*' by Te Tupu Ngātahi Supporting Growth, rev.1, dated January 2021. (hereafter referred to as ecological report)
- *'Assessment of Arboricultural Effects'* by Te Tupu Ngātahi Supporting Growth, rev.1, dated January 2021.
- 'Assessment of Alternatives' by Te Tupu Ngātahi Supporting Growth, dated January 2021.
- Form 18: '*NOR D1*', by Waka Kotahi, dated 28 January 2021.
- Form 18: 'NOR D2', by Auckland Transport, dated 28 January 2021.
- Form 18: 'NOR D3', by Auckland Transport, dated 28 January 2021.
- Form 18: 'NOR D4', by Auckland Transport, dated 28 January 2021.
- Form 18: '*NOR D5*', by Auckland Transport, dated 28 January 2021.
- Conditions as notified for NoR D1, NoR D2, NoR D3, NoR D4, NoR D5.

Clause 23 response:

• *Response to s92 Further Information Request for the Drury Arterial Network*', by Te Tupu Ngātahi Supporting Growth, dated 7 April 2021

# 2.0 Key ecological Issues

This section provides an overview of the key terrestrial and freshwater ecological concerns that arise from the review of the application material. While there are impacts proposed on terrestrial and freshwater ecology, many of these matters are regional and therefore their inclusion in this application has been to help inform project design.

The EIANZ Ecological Impact Assessment Guidelines<sup>1</sup> have been used to inform the assessment of effects in the Ecology Report provide nationally consistent direction on the approach to be adopted when assessing ecological impacts. It provides a standardised approach to determining ecological values and magnitudes of effects, which combined provides an overall level of ecological effect.

#### Wetlands

- 2.1 I recognise that many of the ecological matters will be addressed in more detail at the regional consenting stage, outside of this current NoR process. The National Policy Statement on Freshwater Management 2020 (NPS:FM 2020) and National Environmental Standards on Freshwater (NES:FW) set strong direction on what is required in relation to wetlands. One key consideration is there is a functional need when it comes to impacts on wetlands from specified infrastructure (NPS:FM 2020 section 3.21).
- 2.2 Section 13.3.3.2 of the Assessment of Alternatives along with several preferred options sections (10.3.3, 11.1.3.3, 12.3.3, 14.1.3.3) provide comment of the proposals in relation to the NPS:FM 2020. Specifically, the requirement to avoid or minimise impacts on natural inland wetlands unless there is a functional need. It then indicates that further opportunities to minimise impacts within the project alignment will be provided at detailed design stage. I disagree with the above. Simply because these roads are classified as 'specified infrastructure' and there is a consenting pathway that allows for wetlands to be modified, there still needs to be a demonstrated functional need for the activity. While there will be opportunities to minimise impacts during the detailed design stage, the final designation alignment should make the avoidance of wetlands a priority as to not pre-emptively dictate the outcomes of future consents.
- 2.3 2021-NZEnvC-027 Director General of Conservation vs Taranaki Regional Council contains discussion around functional vs operational need of specified infrastructure in relation to impacts on wetlands. Outcomes of this case are semi-applicable to some, but not all, of these current applications. The 2021-NZEnvC-027 case is similar to any application that involves the widening of existing designations or existing road carriageways. Such as there is a functional need for widening an existing road, and avoidance can be applied depending on which side of the road the wetland is, and subsequent widening on the other side of the road.
- 2.4 It is not comparable to NOR D4. There is no existing designation or existing road on this alignment. There is no apparent functional requirement to have the road in this exact alignment nor any requirement to reclaim or drain existing wetlands.

#### Specific wetlands of concern have been identified below.

2.5 NOR D2

This new designation traversing from is widening and extending Jesmond and Bremner Roads. Wetlands are identified as named in the Assessment of Ecological Effects.

(i). D2W4 – This wetland will be partially bridged. A section of it is purposed to be reclaimed and the main flow path through this area will be diverted. Bremner Road upgrade alignment will connect to a new road as part of the Auranga development, drawing SGA-DRG-STH-04-CI-2201, rev.F. It is understood that this road alignment was agreed through mediation as part or Private Plan Change 6.

<sup>&</sup>lt;sup>1</sup> Roper-Lindsay, J., Fuller S.A., Hooson, S., Sanders, M.D., Ussher, G.T. 2018. Ecological impact assessment. EIANZ guidelines for use in New Zealand: terrestrial and freshwater ecosystems. 2nd edition.

#### 2.6 NOR D4

This new designation traversing from Hunua Road in the north to Waihoehoe Road to the south crosses through a rural landscape. Wetlands are identified as named in the Assessment of Ecological Effects. All plans referred to are SGA-DRG-STH-04-CI-5201 rev.E to SGA-DRG-STH-04-CI-5206 rev. E. Specific impacts as depicted in the plans are described below.

- (i). D4W1 this wetland is present immediately upstream of a pond and it is likely that the presence of this wetland is dependent on the pond. Design drawings indicate that this pond will be piped which and surrounding land filled will alter the hydrology of the area and potentially drain the wetland depending on final contours.
- (ii). D4W2 this wetland is partially within the proposed designation at the head of a stream. The upper portion of this wetland is proposed to be reclaimed as it is under the new road and fill batters.
- (iii). D4W3 This wetland is similar to D4W2 above in that it is along the boundary of the proposed designation at the head of a stream. The indicative design drawings show the road alignment and fill batters avoiding this wetland, chainage 3000-3200.
- (iv). D4W4 This wetland is within the floodplain of the Waihoehoe stream. The presence of kahikatea forest (MF4), a critically endangered ecosystem immediately downstream indicates that this area was likely part of a larger wetland sequence. This wetland is also depicted at different extents in different sections of the application material. The section of this wetland east of the MF4 is proposed to be reclaimed by the road and fill batters. While there are direct impacts on this wetland shown there could be indirect impacts on the kahikatea forest from alterations to the upstream hydrology.
- (v). D4W5 A narrow linear wetland which appears to have been channelised in the past, limiting the its extent. This one originates from within the proposed designation, extends east outside of the designation before bending to the south and west, entering and crossing the designation. While parts of this wetland will be directly reclaimed, the entire wetland both inside and outside the designation will likely be impacted by the road construction due to alterations to the hydrological regime.
- (vi). D4W6 This wetland is partially within the designation and appears to have been influenced by the construction of farm ponds which have altered the surrounding hydrology. The largest of these ponds, downstream of the wetland is proposed to be piped. This could lead to the drainage of the wetland, a similar situation to D4W1.
- (vii). D4W7 This wetland is associated with a steam D4S12 and has been influenced by the construction of farm dams/weirs which have increased water retention in some locations. This wetland traverses the proposed designation in a generally east-west orientation. Plans indicate that a section of this wetland within the designation will be reclaimed by construction of the road and batters.
- 2.7 Table 83 of the ecological report notes where some of these wetlands along the NOR D4 alignment could be avoided during detailed design, retained and in other cases where an offset would be required.
  - (i). "At the detailed design stage, options to avoid or reduce the level of impact (including hydrological effects) to stream and wetlands could be considered e.g. bridges, reduction of embankments, reduction in the length of culverts, type of culvert etc".

#### Aquatic Ecology (streams and wetlands)

- 2.8 A high-level assessment of effects associated with streams; culverting, reclamation and diversions has been provided which fed into the MCA process. The ecological report speculates on what may quantum of offsetting may be required in for stream impacts. Stream offset ratios are variable, the inclusion of speculative ratio's (3:1) should not be relied on.
- 2.9 The applicant has also speculated by using the same ratio for wetland offset even though there is not yet a widely tested and adopted model to calculate a wetland offset. Again, the inclusion of speculative ratio's (3:1) should not be relied on.

#### **Terrestrial Ecology**

- 2.10 Effects associated with terrestrial ecological matters; riparian vegetation removal, SEA vegetation removal and wetland buffer vegetation removal area are all regional plan considerations. Potential effects within the proposed alignment have been identified, highlighting the need for these to be further addressed at the regional consenting stage. Higher quality areas of vegetation, or those composing rarer ecosystem types have been identified and avoided through the MCA process.
- 2.11 I agree with the assessment and findings in relation to terrestrial ecological matters.

#### 3.0 Assessment of ecological effects and management methods

- 3.1 The NPS:FM 2020 directs no net loss of extent or values of wetlands, providing further direction that additional measures will be required to address the effects (objective 2.1 and policy 6). Some impacts on wetlands along the five proposed designations will be unavoidable, especially where there is an existing road or designation that is proposed to be widened. In the event that wetlands are lost, mitigation is unlikely to be possible, so offset or compensation measures will need to be considered.
- 3.2 Where there is a new designation proposed in a location where there is no existing road, further emphasis should be placed on avoiding impacts on wetlands. NPS:FM 2020 section 3.22(b)(i-iv), contains the information that must be satisfied when considering wetland impacts associated with specified infrastructure.
- 3.3 The NPS:FM 2020 requires consideration of current and potential values of wetlands (section 3.21 and 3.22(3)(a)). While an ecological value of 'moderate' has been assigned to many wetlands across the proposed designations, it is not clear if this ecological value is the current state of the wetlands of the potential value. In relation to wetlands, 'loss of value' includes the loss of potential value (NPS:FM 2020, Section 3.21).
- 3.4 The magnitude of effects associated with terrestrial habitat loss has been applied whereas effects associated with wetland habitat loss have not. If the loss of wetlands cannot be avoided by the future project works, the magnitude of effect would likely be 'Very High', and the overall level of effect would be 'High' (given a moderate ecological value). This typically requires that further measures to offset or compensate are undertaken.
- 3.5 I believe it is not appropriate to speculate on potential ratios for effects management through the NOR process. The quantum of offset or compensation required should be calculated once a full understanding of the quality and extent of wetlands and streams is known, this should be at the regional plan consenting phase. A robust and transparent biodiversity accounting framework would need to be applied to determine the quantum of offset required.
- 3.6 Auckland Unitary Plan: Operative in Part Regional Policy Statement B7.2 (Indigenous Biodiversity) and 7.3 (Freshwater Systems) are applicable to this assessment.

- 3.7 The proposal is largely consistent with B7.2. Where significant ecological areas are unable to be avoided due to a functional requirement of the proposed road upgrade (Bremner Road bridge), efforts to reduce the effects can be achieved by increasing bridge spans, with any residual adverse effects to be offset or compensated.
- 3.8 Auckland Unitary Plan: Operative in Part Regional Policy Statement B7.3 centres around avoiding loss and significant modification of freshwater systems long with enhancing degraded freshwater systems. Specific policies have been added into chapter E3 of the Auckland Unitary Plan: Operative in Part in relation to natural inland wetlands. As this section is part of regional consenting and not the regional policy statement, E3 is not applicable to this NOR application, however it is captured due to it being in the NES:FW as detailed in section 3.1 above.

#### Further alternatives to avoid wetland habitat have been explored below.

3.9 The applicant has stated that there are opportunities to minimise impacts on wetlands by adjustments in the alignment, crossing/bridging and/or reducing the cross-section width of the road. This should be reflected in the NOR conditions. Specific comments around avoidance of wetlands of concern are further detailed below.

#### 3.10 NOR D2

(i). While the road alignment was agreed through mediation, there is an alternative option which avoids diverting the stream and wetland which does not appear to have been discussed. The proposed bridge in this location can be extended west to approximately chainage 550. This maintains the agreed road alignment and avoids direct impacts on the wetland D2W4.

#### 3.11 NOR D4

- (i). The assessment of alternatives provides a wide view of the alignment options, however finer detail of the alignment in relation to ecological features has not been provided as it has for the other designations.
- (ii). Some wetlands along this alignment are able to be avoided by refining the designation boundaries to ensure the entire wetland are located outside of the designation (D4W2, D4W3, D4W6).
- (iii). Alternatively, if there is no scope to refine the designation boundaries, conditions have been recommended in section 5.0 below to ensure that the effects on the wetlands are avoided at detailed design.
- (iv). There are ponded areas downstream of wetlands D4W1, D4W4 and D4W7. It is unknown how the removal and piping of these ponds will impact the wetlands immediately upstream. If at the regional consenting stage, it is determined that removal of the ponded areas downstream of the wetlands will lead to partial or full drainage of the wetlands the alternatives such as increasing bridge spans or the inclusion of additional bridged sections of road would need to be explored.
- (v). D4W4 could be avoided entirely by extending the bridge span north to approximately chainage 2550.
- (vi). D4W1 and D4W7 could also be completely avoided by bridging the ponded areas immediately downstream.
- (vii). Auckland Transport has already proposed to bridge some wetland areas therefore, bridging all wetlands is potentially a practicable solution.

#### 3.12 Designation conditions

- (i). Recommended conditions to ensure that the above have been detailed in section 5 below.
- (ii). Current designation conditions in relation to ecological restoration are missing some key information regarding current best practice. Specifically, requirements around eco-sourcing native species and replacement planting of failed plants. Alternative condition wording has been recommended in section 5 below.

#### 4.0 Submissions

4.1 Submissions on the proposed plan change were reviewed for each proposed designation. Only submissions in designation 4 expressed concerns in ecology. Submissions 2 (Oyster capital) and 7 (Fletcher Residential). These submission concerns are carbon copies of one another, this is evident as submission 7 mistakenly forgot to remove references to Oyster. These submissions are summarised in the table below.

Submission Number	Submitter's Name	Issues Raised	Relief Sought (From Submitter)	Technical Assessment
4	Oyster Capital	Oyster opposes the alignment of the Opaheke North-South Road within its landholding as it proposes the removal of a National Policy Statement for Freshwater Management ("NPSFM") qualifying natural wetland (northern wetland within 116 Waihoehoe Road, referred to as an artificial pond in NOR D4). There are options to avoid works and protect this wetland, for example, by designing the road to slightly divert around this. Oyster considers that it is necessary to maintain and protect NPSFM qualifying natural wetlands.	Amend the alignment of the Opaheke North-South Road as per the Oyster design to avoid the northern wetland as far as practicable.	From an ecological perspective this amendment is supported.
4	Oyster Capital	Oyster opposes the location of the proposed Temporary Sediment Retention Pond 5 ("SRP 5") and Permanent Stormwater Wetland 4 ("Wetland 4") as these conflict with a NPSFM qualifying wetland within 76 Waihoehoe Road identified by Oyster's Ecologist (Freshwater Solutions) (see <b>Attachment 2</b> ). Oyster considers that these should be located further north, so as to avoid adverse environmental effects and any further loss of wetland.	Relocate SRP 5 and Wetland 4 further north to avoid the NPSFM qualifying wetland and amend the extent of the proposed designation boundary accordingly.	The stormwater wetland could be shifted further north or designed in a way that it is integrated into the surrounding wetland where stormwater and ecological outcomes are achieved.
2	Fletcher Residential	Fletcher Living opposes the alignment of the Opaheke North- South Road within its landholding as it proposes the removal of a National Policy Statement for Freshwater Management ("NPSFM") qualifying natural wetland (northern wetland within 116 Waihoehoe Road, referred to as an artificial pond in NOR D4). There are options to avoid works and protect this wetland, for example, by designing the road to slightly divert around this. Oyster considers that it is necessary to maintain and protect NPSFM qualifying natural wetlands.		From an ecological perspective this amendment is supported.
~	Fletcher Residential	Fletcher Living opposes the location of the proposed Temporary Sediment Retention Pond 5 ("SRP 5") and Permanent Stormwater Wetland 4 ("Wetland 4") as these conflict with a NPSFM qualifying wetland within 76 Waihoehoe Road identified by Fletcher Living's Ecologist (Freshwater Solutions) (see <b>Attachment 3</b> ). Fletcher Living considers that these should be located further north, so as to avoid adverse environmental effects and any further loss of wetland.	Relocate SRP 5 and Wetland 4 further north to avoid the NPSFM qualifying wetland and amend the extent of the proposed designation boundary accordingly.	The stormwater wetland could be shifted further north or designed in a way that it is integrated into the surrounding wetland where stormwater and ecological outcomes are achieved.

#### 5.0 Conclusions and recommendations

- 5.1 I have recommended conditions for NoRs D2 and D4 to ensure that the ecological value of wetlands are recognised prior to any works commencing and in advance of regional consents being sought. With this information available, better decisions can be made about how roading design can address or manage adverse ecological effects.
- 5.2 Additional Conditions (NoR D2 Condition 17 and NoR D4 Condition 13)

#### 17. Design response to wetland within designation

The Outline Plan shall demonstrate how the Project and associated Construction Works will avoid adverse effects on wetland D2W4 within the designation (as shown on Drawing No. SGA-EC-DL-010.08 submitted with the application and included in Schedule 2), particularly in relation to the proposed design of the road carriageway and bridge referred to in Condition 12(a)(i).

# 13. Design response to wetlands within designation

The Outline Plan shall demonstrate how the Project and associated Construction Works will avoid adverse effects on wetlands within the designation, particularly in relation to the proposed alignment and design of the road carriageway, including the provision of bridges within the carriageway design.

- 5.3 Additions to Condition 11(a)(iii) of NORs D1-D5.
  - (iii). Detailed specifications relating to the following:
    - A. weed control and clearance;
    - B. pest animal management (to support plant establishment);
    - C. ground preparation (topsoiling and decompaction);
    - D. mulching; and
    - E. plant sourcing and planting, including hydroseeding and grassing, <u>and</u> <u>use of eco-sourced species for restoration purposes; and</u>
    - F. restoration planting which remedies the loss of ecosystem services provided by vegetation identified for removal, including the replacement of planting which fails to establish.



# Technical specialist report to contribute towards Council's section 42A hearing report

3 August 2021

# Subject: Notice of Requirement (NoR): Drury Arterials Network. D2 Jesmond to Waihoehoe West Frequent Transit Network (FTN) Upgrade (Auckland Transport) and D4 Ōpāheke North-South FTN Arterial (Auckland Transport)

# 1. Introduction

- 1.1. This report provides a specialist review of the Notices of Requirement (NoR) lodged by Auckland Transport (**AT**) to introduce new designations for future strategic transport corridors to support the planned urban growth in Drury-Õpāheke.
- 1.2. NoRs covered by this report are D2 Jesmond to Waihoehoe West FTN Upgrade and D4 Ōpāheke North-South FTN Arterial.

# 2. Experience and qualifications

- 2.1. I hold the position of Principal Specialist Built Heritage. I have worked for Auckland Council in historic heritage policy for approximately ten years. In this time, I have undertaken projects such as, historic heritage evaluations, geographic heritage surveys, built heritage condition assessments and have inputted into area spatial planning projects. I provided inputs into the development of the Unitary Plan in relation to scheduled historic heritage places. I have also inputted into heritage related plan changes. I oversaw the development of updates to the Methodology and guidance document for evaluating Auckland's historic heritage.
- 2.2. Relevant to this NoR, I provided built heritage input into the Drury-Opāheke Structure Plan and am currently providing inputs into Private Plan Change 48: Drury Centre Precinct.
- 2.3. I have a Bachelor of Planning (First Class Honours) from The University of Auckland.

#### 3. Purpose and scope of this report

- 3.1. The purpose of this report is to review whether effects on built historic heritage have been adequately assessed for NoRs D2 and D4.
- 3.2. My review is focused specifically on NoR D2: Jesmond to Waihoehoe West FTN and D4: Ōpāheke North-South FTN Arterial. While there are five NoRs (the others being D1, D3, and D4) that have been simultaneously lodged, based on the known information, I do not consider the other three to have built heritage matters of substance that require commenting on.
- 3.3. General historic heritage matters across the five NoRs are addressed in a separate report by my colleague Mr Robert Brassey. Mr Brassey also specifically addresses matters relating to archaeology across the five NoRs.
- 3.4. This report provides:

- An overall review of information provided by the applicant relevant to built historic heritage, including any further information provided
- A final assessment as it relates to built historic heritage effects. This includes the appropriateness of the applicants recommended conditions to manage these effects, and whether modified conditions are required
- Confirmation of recommendations on the NoR, including any modifications sought and
- A final assessment of submissions relating to the matters raised, and relief sought.
- 3.5. This report does not contain any recommendation on whether or not the proposal should be approved or declined by the decision-maker.

# 4. Key information sources

I have reviewed the following NoR D2 and D4 related documents to inform preparing this report:

- Attachment A Assessment of Alternatives, January 2021, version 1
- Attachment C Proposed Conditions for the Designation
- Drury Arterial Network Assessment of Effects on Historic Heritage. Executive summary for Auckland Council discussion. Draft, September 2020
- Drury Arterial Network. Assessment of Construction Noise and Vibration Effects, January 2021, version 1
- Drury Arterial Network Assessment of Effects on Historic Heritage. January 2021, version 1, prepared by Trilford, D
- Drury Arterials Network Overall Layout Plan, Rev E, Issued for NoR Lodgement, 28 January 2021
- Indicative Design Drawings Jesmond to Waihoehoe West FTN Upgrade
- Response to section 92 request for the Drury Arterial Network Supporting Growth
- Relevant submissions: Heritage New Zealand Pouhere Taonga (**Heritage NZ**) (#26 and #12); Katherine de Courcy, Greg Smith and Robert Smith (#22) and
- Section 92 Request for Further Information, Appendix 1, 22 March 2021, Auckland Council.

#### 5. Information provided by the applicant

- 5.1 The Applicant's archaeologist has undertaken an Assessment of Environment Effects (**AEE**) on historic heritage. Much of the report focuses on archaeology. Matters relating to built heritage, however, are also addressed where relevant. The built heritage sites identified and addressed relate to:
  - Aroha Cottage (D2) 201 Jesmond Road, Drury
  - Former Drury Creamery and Casein Factory (D2) 12 Norrie Road, Drury
  - Former railway worker's residence (D2) 18 Waihoehoe Road, Drury
  - St John's Church and graveyard (D2) 9 Cameron Place, Drury, and
  - Brick utility building (D4) 31 Ponga Road, Drury.
- 5.2 The Assessment of Construction Noise and Vibration Effects also addresses built heritage in relation to the two scheduled built heritage sites within the area, being the Aroha Cottage and St John's Church and graveyard.

#### Former Drury Creamery and Casein Factory

- 5.3 I concur with the findings in the historic heritage AEE that the origins of the former factory may slightly predate 1900. The title for the site on which the dairy factory is situated was in dairy industry ownership from September 1900.
- 5.4 Based on the rooflines and stylistic features, it appears likely different portions of the factory date to different earlier dates in my opinion (and subsequent later accretions). The ventilator, exposed rafter eaves and roof pitch of the main core of the building are bungalow style features. These features are generally seen in buildings dating from c.1915 into the 1920s. The directly adjoining western portion of the factory, may potentially be earlier, in my opinion.
- 5.5 In my opinion, the former Drury Creamery and Casein Factory on Norrie Road potentially has rarity value as one of a small collection of known extant early twentieth century dairy factories within the Auckland region. The closest comparisons in terms of construction style and materials (timber), are the former Buckland dairy factory near Pukekohe (unscheduled), thought to date to sometime between 1913 and 1917. While in the north, the former Matakana dairy factory, opening in 1902 (scheduled in the Auckland Unitary Plan Operative in Part). An extant example of a concrete construction dairy factory in southern Auckland is the former Waiuku dairy factory, dating to 1915 (unscheduled).
- 5.6 Due to the proximity of the building to the St John's Church and graveyard, it is recognised that it would not be practicable to avoid the former Drury Creamery and Casein factory altogether. This will, however, result in adverse effects that in my opinion warrant mitigation.
- 5.7 Page 78 of the historic heritage AEE assesses the place as having moderate values overall. I consider based on what is currently known the former factory has at least moderate overall historic heritage significance. I support the recommendation that the applicant undertake a built heritage assessment. I also support that this needs to be reflected in the designation conditions. I consider for mitigation to be sufficient, however, this should include a further condition that requires efforts to relocate historic portions of the building within the local area. Only if this is not possible should demolition, via archaeological deconstruction and recording take place, in my opinion. It would also be desirable to salvage historic fabric remaining in good condition, where possible.

# Aroha Cottage

- 5.8 The historic heritage AEE notes that widening is proposed to generally be to the west of Jesmond Road to minimise impacts on the scheduled Aroha Cottage. The AEE also notes only the driveway of the site is proposed to be designated to enable driveway regrading.
- 5.9 The Assessment of Alternatives consider project options A, B and C. Page 70 notes that "all options impact upon the Aroha Cottage extent of place. However, option A is recommended to avoid the Aroha Cottage Extent of Place and building as much as possible."
- 5.10 I concur options B and C appear to result in more impacts on the Aroha Cottage. I, therefore, consider option A is the preferable of the three as it avoids encroaching on the scheduled site to the least extent.
- 5.11 According to the Assessment of Construction Noise and Vibration Effects, the vibration levels will exceed the DIN<sup>1</sup> criteria. The assessment recommends that to control and minimise vibration levels, the use of smaller or low vibration equipment should be considered as part of the Construction Noise and Vibration Management Plan (CNVMP). I consider this needs to be reflected through the conditions in the designation for D2. Furthermore, it is recommended that a revised condition requiring that a suitability qualified specialist heritage

<sup>&</sup>lt;sup>1</sup> Deutsches Institut Fur Normung E.V. (German Institute for Standardisation)

conservator shall also be engaged to provide recommendations in relation to vibration effects pertaining to the Aroha Cottage, not just for St Johns Church and graveyard, as currently set out in the notified conditions.

5.12 The Assessment of Construction Noise and Vibration Effects also sets out that a building condition survey should be carried out before (during detailed design) and after construction works at properties where predictions indicate the relevant building damage criteria may be approached. This will be to determine if any damage is shown to have been caused by construction by the Project Team. The assessment recommends a detailed building precondition survey should be undertaken by a suitably qualified engineer at all buildings where the Project building damage criteria may be exceeded prior to the start of construction. This will be important for the Aroha Cottage (and St John's Church and graveyard).

# St John's Church and graveyard

- 5.13 The St John's Church and graveyard at 9 Cameron Place is not directly spatially covered by the proposed D2 designation route. The designation does, however, directly abut to the road frontage of the site.
- 5.14 The Assessment of Construction Noise and Vibration Effects indicates St John's Church (and graveyard, which was not mentioned) are predicted to exceed the DIN criteria. It will potentially experience vibration levels above 2.5 mm/s PPV, exceeding the building damage criteria to 'historical / sensitive' properties. The assessment recommends that to control and minimise vibration levels, the use of smaller or low vibration equipment should be considered as part of the CNVMP. I consider this needs to be reflected through the conditions of the designation for D2, alongside other conditions relating to managing vibration.
- 5.15 Concerns were raised through the section 92 request in terms of impacts resulting from vibration effects on the 1860s origin church which includes potentially fragile stained-glass windows, that are difficult to repair or replace. The site also includes a graveyard which contains unreinforced stone and masonry grave markers, tablets and obelisks, some of which are very close to the existing road. The applicant proposes that a suitably qualified conservator will be consulted to recommend methods of mitigation for the Scheduled St Johns Church and associated surface grave structures. This will include the stained-glass windows and other vulnerable elements of the building and surrounds.
- 5.16 This approach is supported. I consider that significant care will need to be taken in relation to physical works near the St John's Church and graveyard site. I consider it to be a high-risk site due to the unreinforced historic grave markers and features such as stain glass windows on the church.
- 5.17 The applicant is proposing a condition that the Historic Heritage Management Plan addressing *"methods to protect or minimise damage to the St Johns Anglican Church and Cemetery (AUP Scheduled Site 707) during project works as far as practicable based on preconstruction advise from a specialist heritage conservator".* I support this in principle but recommend amending and expanding the wording within the conditions pertaining to the Historic Heritage Management Plan for D2.
- 5.18 The applicant has also recognised in their section 92 response that there is potential for some grave markers to need to be temporarily moved off site. It is recommended that there is a condition that any works requiring temporary removal or relocation of grave markers or building fabric from the site needs to be notified to council in writing at least 10 days prior. I consider it paramount that all steps are taken to avoid as much as possible the need for headstones to require temporary removal. Options to assist in avoiding damage to headstones may include considering propping of headstones and grave markers, for example. If the need for temporary relocation arises, it is critical that reinstatement follows appropriate

conservation principles. Such works in my opinion would likely trigger the requirement for resource consent for activities within table D17.4.1.

#### Former railway worker's residence

5.19 The former railway worker's residence at 18 Waihoehoe Road is proposed to be fully within the D2 designation area and is proposed to be demolished. A condition is proposed in the notified conditions that a built heritage assessment is undertaken of the building and works are undertaken in accordance with Heritage NZ guidelines for the investigation and recording of buildings and standing structures. This is supported.

#### Brick utility building

5.20 The brick utility building at 31 Ponga Road is proposed to be fully within the D4 designation area and is proposed to be demolished. A condition is proposed in the notified conditions that a built heritage assessment is undertaken of the building and works are undertaken in accordance with Heritage NZ guidelines for the investigation and recording of buildings and standing structures. This is supported.

#### 6. Overall findings

- 6.1. Overall, the information that has been provided by the applicant in relation to built historic heritage for NoRs D2 and D4 is generally satisfactory.
- 6.2. Subject to amendment to the designation conditions relating to historic heritage I am generally able to support the findings made by the applicant. Much of this requires subsequent built historic heritage assessment for subsequent stages of these projects, which will be managed through the proposed conditions. The notified conditions, in my opinion, provide a useful starting point, but warrant expansion and refinement.

#### 7. Conditions

- 7.1 Amendments are recommended to section 23 of the notified conditions (Attachment C of the notified material) relating to historic heritage. As these conditions relate to both built heritage and archaeology, Mr Brassey and I have jointly developed revised recommended conditions. The revised conditions employ terminology used in the Auckland Unitary Plan Operative in Part where relevant and draw upon several existing or proposed suites of NoR conditions. These are:
  - The notified Attachment C heritage related conditions for the D1-5 Drury NoRs

  - Condition amendments proposed in the submissions of Heritage New Zealand, and
  - Proposed draft Waka Kotahi generic condition template for NoRs (and resource consents).
- 7.2 The revised conditions have been tailored to the specific requirements, environment and historic heritage places affected by the Drury FTNS, and in our view, represent current best practice. It is recommended that these are adopted instead of the heritage conditions in the notified NoRs. Those matters set out in the notified NoR conditions are considered to be contained in the recommended revised conditions, but have been refined and in some cases expanded.

7.3 The revised recommended condition wording for D2 and D4 is set out in Attachment 1 this report.

# 8 Submissions

There are two submitters addressing matters relating to built historic heritage. Submissions have been received from the landowners of the Aroha Cottage at 201 Jesmond Road, and from central government heritage agency, Heritage New Zealand.

#### 8.1 Submission 22 - Katherine de Courcy, Greg Smith and Robert Smith (D2)

- 8.1.1 The submitter (Katherine de Courcy, Greg Smith and Robert Smith) raises that the Historic Heritage Extent of Place (**HHEP**) relating to the scheduled Aroha Cottage<sup>2</sup> at 201 Jesmond Road is not extensive enough relative to the changes for the general area which will be facilitated by the new road designation.
- 8.1.2 The submitter raises that a caretaker's house will be required nearby to the cottage and that this needs to be constructed within the HHEP, however, the present area does not make this feasible.
- 8.1.3 The submitter also raises that the Aroha Cottage is not a habitable dwelling, with the lavatory building provided in a separate outbuilding. The submitter also notes that the lavatory building was the original Bombay Post Office, relocated to the site. The submitter considers this should not be separate from the house it serves and should be included within the HHEP, as well as the septic tank system. The submitter also raises that the current HHEP does not include the northern driveway which also is currently used to access the cottage. The submitter notes that including these within the HHEP will require the line of the designation to be redrawn.
- 8.1.4 The submitter raises that any new dwelling within the HHEP need to be allowed to access Jesmond Road. As it stands only the historic Aroha Cottage has this guarantee of access. The submitter raises that they have been advised other new builds will not have this right. The submitter seeks this is rectified and a caretaker access provided for.

#### **Responses:**

- 8.1.5 It is my understanding that the NoR process does not provide scope for amendments to Auckland Unitary Plan overlays such as the HHEP.<sup>3</sup> Changes to the HHEP would require being undertaken through a plan modification process (i.e.: a council initiated or private plan change). The HHEP matter raised in the submission will be recorded in the internal 'issues log register'. The submitter may wish to engage in dialogue outside of this NoR process with the Auckland Council, Heritage Policy team.
- 8.1.6 The submitter has also raised that a caretaker's residence needs to be constructed within the current HHEP. The HHEP does not have any requirement for associated buildings or structures to a scheduled building to be located within the HHEP. It does, however, provide a framework to consider the merits of proposed new buildings which may be entirely or partly within the HHEP.
- 8.1.7 I do not concur that inclusion of additional areas to the HHEP would necessarily have any impact on the delineation of the designation area, in terms of heritage effects.

<sup>&</sup>lt;sup>2</sup> Schedule 14 of the Auckland Unitary Plan, UID704, Aroha Cottage, 201 Jesmond Road, Drury

<sup>&</sup>lt;sup>3</sup> There are currently no notified private or council-initiated plan changes applying to 201 Jesmond Road, as of 27 July 2021

- 8.1.8 The submission raises concern that new buildings will not have access from Jesmond Road. In my opinion, it is not clear whether or how this is directly a historic heritage matter based on the information supplied in the submission.
- 8.1.9 As set out above in this report, I consider that the proposed designation extent as it relates to 201 Jesmond Road provides an option that will minimise the degree of impacts on the values of the Aroha Cottage as much as practicable. The extent of the designation will be limited to a portion of the driveway area adjoining the road reserve to enable surface re-grading if necessary. Furthermore, matters relating to vibration impacts, will also be addressed through the CNVMP. An amended condition is recommended that a suitability qualified specialist heritage conservator provide recommendations in relation to vibration effects pertaining to the Aroha Cottage (not just St John's Church and graveyard, as worded in the notified conditions for D2).



Figure 1. Auckland Council Geomaps, 2017 aerial base map, Historic Heritage Extent of Place and notified NoR spatial extent for 201 Jesmond Road, Drury.

# 8.2 Submission 26 - Heritage NZ (D2)

- 8.2.1 Heritage NZ sets out broader general comments relating to historic heritage within NoR D2. These are addressed in the report of Mr Robert Brassey.
- 8.2.2 The Heritage NZ submissions addresses the former Drury Creamery and Casein Factory. Their submission supports the proposed condition that a built heritage assessment is completed of the former Drury Creamery and Casein Factory to further determine the historic heritage significance and current condition of the building.
- 8.2.3 Heritage NZ also goes on to note that it supports relocation of the factory on the property if following assessment, it is found to have sufficient (as opposed to significant) heritage values in the first instance, and should its condition permits, or otherwise to an appropriate location elsewhere in Drury.
- 8.2.4 Should relocation not be achievable, Heritage NZ supports the proposal for a suitably qualified and experienced buildings archaeologist to undertake archaeological deconstruction of the building and to archaeologically record and further investigate the building. The submission also notes that the appropriate reuse of materials of heritage value is further supported.

- 8.2.5 Wording reflecting the above relief is set out in proposed track change amendments to the conditions included as part of their submission.
- 8.2.6 Heritage New Zealand notes that additional research into the chronology of the factory is needed and will be undertaken at the detailed design stage by the built heritage specialist to determine whether the building and site date to pre-1900.

#### **Responses:**

- 8.2.7 I support the inclusion of the condition requiring a built heritage assessment of the former Drury Creamery and Casein Factory at 12 Norrie Road (and of the former railway worker's residence at 18 Waihoehoe Road).
- 8.2.8 The former factory has a reasonably large footprint relative to the size and shape of the site, directly adjoins the Maketu Stream and is within its riparian margin. This may pose issues for realistic retention of all or part of the building on 12 Norrie Road if the proposed road widening works were to take place, in my opinion. I, however, concur with the subsequent relief sought by Heritage NZ that relocation within the local area is preferable to demolition. As well as that relocation should be considered if it is found to have sufficient (as opposed to significant) heritage values. In my opinion, overall moderate local values would suffice.
- 8.2.9 I also concur that failing relocation, the demolition should follow formal buildings archaeology deconstruction and recording. This is regardless of whether it is determined to have pre-1900 origins or not. I also concur that salvaging of historic fabric that is in a re-useable condition is desirable, and thus should be included within the conditions.

#### 9. Submission 12 – Heritage New Zealand Pouhere Taonga (D4)

- 9.1 Heritage NZ supports the proposed condition requiring a built heritage assessment to be completed of the brick utility building at 31 Ponga Road, and further that it is relocated to an appropriate site within the locality.
- 9.2 The brick utility building at 31 Ponga Road is proposed to be fully within the D4 designation area and is proposed to be demolished. A condition is proposed in the notified conditions that a built heritage assessment is undertaken of the building and works are undertaken in accordance with the most up to date Heritage New Zealand guidelines regarding the investigation and recording of buildings and standing structures. This is supported. It is noted that as a brick building, relocation does not appear likely to be a viable option, however.

#### 10. Conclusions and recommendations

- 10.1 The applicant has generally satisfactorily assessed the effects in relation to built heritage places within the NoR area. These assessed effects rely on relevant conditions being carried through, such as built heritage assessments of the former Drury Creamery and Casein Factory (D2), the former railway worker's residence (D2) and the brick utility building (D4). As well as a specialist heritage conservator advise on methods to protect or minimise damage to the St Johns Anglican Church and graveyard at the pre-construction stage (and in my opinion, to advise also for Aroha Cottage as well).
- 10.2 I do not consider further information needs to be provided by the applicant in relation to this stage of the project.
- 10.3 I can support NoR D2 and D4 as it relates to built heritage matters, subject to modifications to the conditions of the proposed designations. These recommended condition amendments are set out in Attachment 1 of this report.

Attachment 1: Recommended amended designation conditions for NoRs D2 and D4

## Drury Arterial Network – Technical specialist report to contribute towards Council's section 42A hearing report

### Applicant: Auckland Transport and Waka Kotahi New Zealand Transport Agency

Proposal: Five notices of requirement are proposed to alter an existing designation for State Highway 22 (SH22) in Drury and to introduce new designations for future strategic transport corridors to support the planned urban growth in the Drury-Ōpāheke area of Auckland.

Date and Author of Report:	Robert Brassey, Principal Specialist Cultural Heritage
	3 August 2021

#### Introduction

- This report provides a specialist review of the notices of requirement (NoRs) lodged by Auckland Transport and Waka Kotahi New Zealand Transport Agency to alter an existing designation and to introduce new designations for future strategic transport corridors to support the planned urban growth in the Drury-Ōpāheke area of Auckland.
- 2. The NoRs are outlined below:
  - a. D1 Alteration to Waka Kotahi designation 6707 SH22 (NZTA):
  - b. D2 Jesmond to Waihoehoe West Frequent Transit Network (FTN) Upgrade (AT)
  - c. D3 Waihoehoe Road East Upgrade (AT)
  - d. D4 Ōpāheke North- South FTN Arterial (AT)
  - e. D5 Ponga Road and Ōpāheke Road Upgrade (AT)

#### **Qualifications and experience**

3. I have a Master of Philosophy degree with First Class Honours in anthropology specializing in New Zealand and Pacific archaeology and a Bachelor of Science degree in geology. I have worked in the fields of archaeology and historic heritage management for nearly 40 years, including more than 20 years for Auckland councils. My experience spans archaeology, built and maritime heritage and heritage policy and planning.

In my current role I contributed to the development of Auckland Unitary Plan heritage provisions, including leading the development of the historic heritage significance criteria and non-statutory evaluation methodology. I represent Auckland Council as a subject matter expert reviewing

private plan requests and have assessed eight proposed private plan changes in the Drury area in the last two years.

### Purpose and scope of this report

- 4. The purpose of this report is to review whether effects on historic heritage have been adequately assessed in the NoRs.
- 5. This report addresses matters that relate to archaeological sites. My colleague Cara Francesco has provided a separate historic heritage report that addresses matters relating to standing buildings and structures.

This (archaeology) report provides:

- A final assessment of submissions, including further information provided by submitters in support of submissions prior to the hearing
- A final assessment of effects for each NoR- relevant to historic heritage (archaeology), including the appropriateness of the applicants recommended conditions to manage these effects, and whether modified conditions are required to achieve this outcome
- An overall review of information provided by the applicants relevant to historic heritage (archaeology) including further information provided by the applicants before and after notification of the NoRs
- Confirmation of recommendations on the NoRs, including any modifications sought.
- 6. This report does not contain any recommendation on whether or not the proposal should be approved or declined by the decision-maker.

#### Key information sources

Drury Arterial Network Assessment of Effects on Historic Heritage. Executive summary for Auckland Council discussion. Draft, September 2020Drury Arterial Network Assessment of Effects on Historic Heritage. January 2021

Drury Arterial Network Draft Project Overview and Description for Auckland Council Discussion.

Draft, September 2021

Response to s92 Request for Further Information April 2021

Relevant submissions.

#### Submissions seeking relief

Heritage New Zealand Pouhere Taonga (#13)

All NoRs (D1-D5)

- 7. Heritage New Zealand considers that:
  - Minor amendments to the proposed HAMP conditions should be made to ensure historic heritage matters are considered and addressed in accordance with the RMA

definition of historic heritage, and that archaeological resources are not split out as a separate consideration (whilst acknowledging the need to identify those places that have specific requirements as pre-1900 archaeological sites in accordance with HNZPTA), but are considered in the context of all historic heritage resources that contribute to an understanding and appreciation of New Zealand's history and culture.

- The conditions should include provision for mitigation of adverse effects on historic heritage across the designation via interpretation of the heritage sites and landscapes that will be lost and/or altered by the project works, (including via incorporation into detailed design), to enable increased public awareness and amenity of the historic heritage of the area.
- Interpretation should be inclusive of all layers of histories/narratives represented across the designation relating to the historic heritage of the area, in accordance with the principles of the ICOMOS New Zealand Charter for the Conservation of Places of Cultural Heritage Value, 2010, specifically Principle 2. 'Understanding cultural heritage value'.
- 8. Heritage New Zealand has provided a marked-up version of the notified conditions for each Notice of Requirement, identifying proposed amendments to the wording.<sup>1</sup>

#### Response

9. I have reviewed the amendments proposed by Heritage NZ. I support the intent of the proposed amendments but consider that in some cases more appropriate wording and/or additional amendments to the conditions would better achieve the relief sought and provide for the outcomes supported by Heritage NZ in the submissions. I have included an amended version of the historic heritage conditions for each NoR as Attachment A. This has been jointly prepared with Cara Francesco.

## Assessment of effects of NoRs

## NOR D1

10. There are no recorded archaeological sites or other historic heritage places within the footprint of NoR D1 and no identified effects on historic heritage. However, there are environmental and historical factors that increase the potential for unidentified sites to be present. The authors of the heritage assessment have recommended that a Heritage Asset Management Plan (**HAMP**) is prepared, further research and field survey be undertaken, and that a precautionary HNZPTA authority is obtained.

<sup>&</sup>lt;sup>1</sup> As Attachment A to each submission.

11. I agree with the assessment and recommendations and have proposed an amendment to the proposed Designation conditions to provide more specific reference to particular environments within the footprint requiring further survey and assessment.

### NOR D2

- 12. There are fourteen recorded historic heritage places recorded within NoR D2. Of these eleven are archaeological sites or have archaeological potential. The others are buildings of actual or potential heritage value that are located within the NoR. The scheduled extent of St Johns Church and graveyard lies immediately adjacent to the proposed designation. Ms Francesco has addressed the assessment of effects on the buildings, church and grave markers/furniture.
- 13. The assessment concludes that there is potential for additional unidentified historic era or pre-European Māori archaeological sites to be present within, or to extend into the NoR.<sup>2</sup>
- 14. The historic heritage places that are located partly or wholly within, or are adjacent to D2, include some that are, in my opinion, of considerable significance to the Drury locality and beyond. They include:
  - The site of the Commissariat Redoubt, which played an important role in the military invasion of the Waikato during the New Zealand Wars of the 1860s
  - The site of the house and outbuildings of the first European settler in the Drury/Runciman area
  - The scheduled St Johns Church and graveyard. The later includes several graves from the New Zealand Wars.
- 15. I note that the assessment of effects includes a brief values/significance assessment against the Proposed Auckland Unitary Plan Historic Heritage RPS criteria for all identified historic heritage places within the proposed designations.<sup>3</sup> In my opinion the significance attributed to the Commissariat Redoubt and Runciman house/farm buildings sites<sup>4</sup> is understated in relation to several criteria.
- 16. It is apparent from comments in the historic heritage assessment of effects that this has, in part, resulted from misinterpretation or misreading of the Auckland Council non-statutory methodology and guidance for evaluating Auckland's historic heritage. Specifically:
  - The inclusion and exclusion indicators have been treated as criteria. They are not criteria. The criteria are set out in the AUP historic heritage RPS
  - Some indicators have been applied to places for which they are not relevant and,

<sup>&</sup>lt;sup>2</sup> Drury Arterial Network Assessment of Effects on Historic Heritage, p. 101

<sup>&</sup>lt;sup>3</sup> Ibid, p. 16

<sup>&</sup>lt;sup>4</sup> Ibid, p. 72-4

• Guidance regarding intangible heritage values has not been followed.

The net result is that both places have been attributed with only moderate significance.

- 17. In my opinion both places meet the AUPOIP criteria for considerable significance in relation to one or more criteria, potentially including historical, social, and in the case of the redoubt site, Mana Whenua significance. The Runciman farmstead site may also have Mana Whenua significance as it is immediately adjacent to an apparent waka landing site (tauranga waka).
- 18. This has potential consequences, since Wherever avoidance cannot be achieved, it is recommended that sites of a higher significance are prioritised.<sup>5</sup> The assessment further states that the redoubt site does not warrant any special protections and any loss of heritage values can be mitigated.<sup>6</sup>
- 19. The assessment states that impacts on known historic heritage places have been minimised during the alternatives' assessment of the projects. In the Bremner/Norrie Road sections of the proposed designation, measures have included generally widening to the south of the existing road to minimise impacts on scheduled heritage places. I support these measures.
- 20. The assessment recommends that, in areas where the full archaeological site extent and locations are unknown, such as the Runciman homestead site, non-invasive investigation techniques such as ground penetrating radar and /or magnetometer survey is undertaken before construction works, to identify if there are any surviving subsurface features. Final construction and design should, as much as reasonable, avoid any features identified by non-invasive investigation. Following this, an exploratory investigation authority may be obtained.
- 21. A further recommendation is that any areas of the site that will be used for construction laydown, but not otherwise earth worked, should be isolated with geotechnical cloth and 250 mm of GAP 25 or similar, and that an authority should be obtained from HNZPT to destroy or damage those parts of the site that cannot be avoided by construction under section 44 of the HNZPT Act. I support these recommendations and have proposed that they be specifically included as amendments to the designation conditions (Attachment A).
- 22. One of the consequences of the values of some of the historic places in D2 not being fully identified is that management of adverse effects is focussed primarily on scheduled places and on tangible archaeological features that are or may be present in others. In relation to the Runciman house/farm buildings site (which appears to include part of the Commissariat redoubt), it is my view that the setting of the place, including the (since-reclaimed) embayment identified as a

<sup>&</sup>lt;sup>5</sup> Ibid, p. 3

<sup>&</sup>lt;sup>6</sup> Ibid, p. 72

tauranga waka (canoe landing site), should be protected from further avoidable modification wherever possible, and the laydown area reinstated after construction has been completed to the extent practical. Accordingly, I have proposed an amendment to the designation conditions to include this condition.

- 23. The assessment identifies several other archaeological sites associated with 19th century settlement at Drury will be affected by the proposed Designation. It is highly likely that other unidentified sites, potentially including sites of Māori origin, will be present. In general sites or parts of sites that fall within proposed ground disturbance areas will be damaged and/or destroyed during the construction phase of the works. It is proposed that effects on these sites be managed by mitigation, primarily through recording, archaeological excavation and recovery of information. I support this approach.
- 24. I note that there are sites (bridges, wharves, tauranga waka) within the designation that extend into the Ngākoroa and Hingaia streams or are peripheral to these streams.
- 25. The existing Ngākoroa bridge occupies the site of a series of earlier bridges dating back to (at least) Runcimans bridge of the 1850s. The bridge site is recorded as R12\_1171. The effects on this site are not specifically addressed in the historic heritage AEE. They will potentially include modification or destruction of structural elements of earlier bridges or abutments and of earlier road/track approaches, both of which appear to exist beneath the existing bridge. There is also potential for assemblages of artefacts (including waterlogged organic materials) lost or dropped from the bridge to be present in stream bed deposits at this site and that of the Hingaia Stream bridge (R12\_1152).
- 26. Both bridges were extensively used during the New Zealand Wars. The Ngākoroa Stream bridge is close to the site of the Commissariat redoubt and wharves, Runciman's homestead and wharf (which was also used to ship coal from Drury) and a tauranga waka (Māori canoe landing site). In my opinion, the effects on the Ngākoroa and Hingaia bridge sites including potential artefact finds and how they will be managed are not fully addressed in the application.
- 27. It is likely, in my opinion, that there are artefacts or features associated with the wharf and bridge sites in waterlogged environments or on the stream beds. Where works are required to be undertaken in the vicinity of such sites, bespoke methodologies and equipment will be required to recover information and finds prior to construction activities taking place. Recovered artefacts and materials may require interim treatment to minimize deterioration and/or conservation. Accordingly, I have recommended amendments to the designation conditions to provide for these matters.

NoR D3

- **28.** There are no recorded archaeological sites or other historic heritage places within the footprint of NoR D1, and no identified effects on historic heritage. However, there are environmental and historical factors that increase the potential for unidentified sites to be present. The assessment notes that the route of this road is likely the same route that an early (pre-1900) bullock track associated with the transportation of coal from nearby coal mines, and that archaeological sites or material may be present within the proposed designation relating to either the track, or to pre-European Māori occupation. I concur with this conclusion and further note that due to the previous existence of extensive wetlands and watercourses in this general vicinity, there is the potential for finds of organic materials such as the remains of timber bridges or fascines, or artefact findspots.
- 29. Accordingly, I have proposed amendments to the designation conditions to include specific reference to the likely presence of early transport routes, and to provide for the management of artefacts requiring interim treatment and/or conservation.

#### NoR D4

30. There are no recorded archaeological sites within the footprint of NoR D4. The historic heritage assessment concludes that there is reasonable cause to suspect previously unrecorded deposits may be present in areas near the original roading route. I concur with this conclusion and have proposed an amendment to the historic heritage conditions for NoR D4 to acknowledge this and provide for further assessment.

#### NoR D5

- 31. The historic heritage assessment concludes that there are several subsurface sites adjacent to the NoR footprint, and two historic heritage places within it. The latter are the site of the Ōpāheke railway station, and a portion of the Presbyterian section of the Papakura Cemetery. There are no marked or recorded graves in this portion of the cemetery.
- 32. I note that impacts on known historic heritage have been minimised where possible, through the alternatives assessment of alignment options.
- 33. The historic heritage assessment recommends that a precautionary archaeological authority is obtained before works commence, and that non-invasive techniques are used to determine if any potential subsurface archaeological remains (or graves) are present.in the Presbyterian section of the cemetery. While it would appear very unlikely that any graves will be impacted, I consider that this possibility should be addressed since it is not uncommon in historic cemeteries to find unrecorded burials such as pauper graves in unexpected locations.
- 34. A stone and memorial marking the WWII US forces Ōpāheke camp east is located within the road reserve in NoR D5. The assessment recommends that the removal, storage, and relocation of the memorial stone should be built into the HAMP requirements for D5.

35. I support the recommendations included in the historic heritage assessment and have proposed amendments to the NoR heritage conditions to give effect to them.

#### Conclusions

- 36. In general, the applicant has, in my opinion, provided sufficient information in relation effects on archaeological sites arising from the proposed designations. Gaps in the assessment are identified above.
- 37. I consider that the proposed historic heritage conditions require amendment to ensure that the recommendations of the historic heritage report, and further conditions are clearly articulated, and to include further conditions that I have proposed above.
- 38. Accordingly, Ms Francesco and myself have jointly prepared amended conditions for each NoR, These amended conditions:
  - Give effect to the relief sought by Heritage NZ
  - Include changes recommended above to better provide for the avoidance, remedying or mitigation of effects on archaeological sites and to address gaps that I have identified
  - Incorporate specific recommendations included in the historic heritage assessment
  - Use terminology aligned with that in the Auckland Unitary Plan Operative in Part
  - Are in accordance with current best practice as exemplified by NZTA designation 6769 (Ara Tūhono - Pūhoi to Wellsford Road) and the draft NZTA template for historic heritage conditions.

Consequential amendments will be required to the wider NoR document where there are cross-references to the historic heritage conditions, and vice-versa (for example references to cultural conditions).

## Attachment C Proposed Designation Conditions Drury Arterial Network (D2)

#### **Historic Heritage**

#### Design and Pre-Construction Phase

- 1) The Requiring Authority shall design and implement the Project Works to achieve the following historic heritage outcomes:
  - a. To deliver positive historic heritage opportunities and outcomes.
  - b. To avoid as far as practicable, adverse effects on historic heritage sites and places.
  - c. Where avoidance of adverse effects cannot be achieved; remedy or mitigate all adverse effects on historic heritage places.
- 2) The Requiring Authority shall engage a suitably qualified and experienced heritage specialist or team of specialists (**the nominated heritage specialist/s**) to supervise all heritage related works related to historic heritage places, to ensure that the Project Works are carried out in accordance with these conditions. The name and qualifications of this specialist(s) shall be provided to the Council (Team Leader Compliance Monitoring South in consultation with the Manager Heritage) prior to construction commencing.
- 3) A Historic Heritage Management Plan (**HHMP**) shall be prepared with up-to-date information. This additional information shall be provided to council prior to the lodgement of the HHMP to streamline the certification process. This includes:
  - Any archaeological assessments, heritage impact or cultural assessments, granted authorities, final archaeological reports and updated site record forms (Cultural Heritage Inventory (CHI) and New Zealand Archaeological Association (NZAA) ArchSite) prepared/submitted since time of the granting of any designation and;
  - b. Additional areas of survey and investigation undertaken as part of the project.
  - c. Further assessment and field survey of historic heritage by the nominated heritage specialist(s) shall include (but not be limited to) the following:
    - Definition of the extent of the site of the Runciman homestead and farm buildings (NZAA R12/1131, CHI 22177) using non-invasive techniques or exploratory investigation
    - Historic tauranga waka site (NZAA R12/1131, 22177)
    - <u>Ngākoroa Stream bridge site (NZAA R12/1171, CHI 23172)</u>
    - <u>Commissariat redoubt site</u>, wharf and related features (NZAA R12/756, CHI 319, 14072, AUPOIP UID 2173,)
    - Norrie Road Hingaia Stream bridge site (NZAA R12/1152, CHI 23078)
    - <u>Norrie Road Shops (Post Office etc) (NZAA R12/1143, CHI 23071; NZAA R12/1149, CHI 23075)</u>

- <u>St John's Church and graveyard (NZAA R12/1129, CHI 2458, HNZPT list 2596, AUPOIP</u> <u>UID 707)</u>
- <u>Aroha Cottage/Paymaster's House (CHI 2455, HNZPT list 692, AUPOIP UID 704)</u>
- Former Drury creamery and casein factory (CHI 15102)
- Former railway worker's residence (CHI 22288)

## Vibration Management

- 4) A Construction, Noise and Vibration Management Plan (CNVMP) shall be prepared in accordance with section 21 (OR AS AMENDED). A suitability qualified specialist heritage conservator shall be engaged to provide recommendations on historic heritage places including:
  - Aroha Cottage/Paymaster's House (CHI 2455, HNZPT list 692, AUPOIP UID 704) and
  - St John's Church and graveyard (NZAA R12/1129, CHI 2458, HNZPT list 2596, AUPOIP UID 707)

The plan shall include methods to avoid or minimise adverse physical effects during Project Works as far as practicable based on pre-construction advice from the specialist heritage conservator. This shall include (but not limited to) methods to avoid or minimise structural or other damage, cracking, slumping, subsidence, collapse or breakage.

The council shall be advised in writing at least 10 days prior to removal or relocation of grave markers or building fabric from the St John's Church and graveyard site.

## Historic Heritage Management Plan (HHMP)

5) Prior to the commencement of Project Works, the Requiring Authority shall prepare a HHMP in partnership with Mana Whenua and in consultation with Auckland Council and Heritage New Zealand Pouhere Taonga (**HNZPT**).

The overall objective of the HHMP is to establish the methods and procedures that will be adopted to ensure compliance with the designation and to achieve the Heritage Outcomes referenced in Condition xxx. To achieve this objective, the HHMP shall meet the following minimum standards. The HHMP shall identify:

- a. methods for the identification and assessment of potential built heritage and archaeological sites within the Designation to inform detailed design
- known heritage places and archaeological sites and potential archaeological sites within the Designation, including identifying any archaeological sites for which an Archaeological Authority under the HNZPTA will be sought or has been granted
- c. any unrecorded archaeological sites or post-1900 historic heritage places within the Designation, which shall be documented and recorded
- d. roles, responsibilities and contact details of project personnel, Auckland Council, HNZPT, Mana Whenua representatives, and other relevant agencies involved with historic heritage

matters including surveys, monitoring project works, compliance with the AUP accidental discovery rule, and monitoring of conditions

- e. methods to achieve positive effects on historic heritage sites and places. Measures may include, but not be limited to increased public awareness and amenity of historic heritage sites and places, interpretation, repatriation, and donation of historic heritage material to suitable repositories, publication of heritage stories, and active conservation/restoration of heritage features
- f. methods to avoid, remedy or mitigate adverse effects on historic heritage sites and places adopted during the detailed design phase
- g. methods for investigating and recording historic heritage places that need to be destroyed, demolished, modified, or relocated because of the Project Works
- methods to acknowledge cultural values identified through Condition 8 where archaeological sites also involve Ngā Taonga Tuku Iho (treasures handed down by our ancestors) and where feasible and practicable to do so;
- i. methods to avoid, remedy or mitigate adverse effects on historic heritage places during the construction phase including, but not limited to:
  - Security fencing or hoardings around historic heritage places to protect them from construction damage or unauthorized access;
  - Use of geotextile fabric and aggregate in construction compound areas not being earthworked;
  - Using construction methods that minimise vibration or other potentially adverse effects.
- j. operational triggers for the ongoing use and maintenance or disposal of land containing historic heritage places following completion of Project Works
- k. the methodology for investigating and recording post-1900 historic heritage that needs to be destroyed, demolished or relocated, including details of condition, measures to mitigate adverse effects and timeline for implementing the proposed methodology in accordance with the HNZPT Archaeological Guidelines Series No. 1 (AGS 1): Investigation and recording of buildings and standing structures (November 2018), or any subsequent version; and in relation to built heritage, the International Council on Monuments and Sites New Zealand Charter 2010.with the International Council on Monuments and Sites (ICOMOS) New Zealand Charter 2010 or any subsequent version
- I. training requirements to ensure all contractors and subcontractors are aware of all statutory requirements relevant to historic heritage places, including HNZPT archaeological authorities, the AUP accidental discovery rule, accidental discovery protocols (condition XXX) and the methods and procedures set out in the HHMP. The training shall be undertaken prior to the Start of Construction, under the guidance of a Suitably Qualified and Experienced Person and Mana Whenua representatives (to the extent the training relates to cultural values identified under Condition 8)
- reporting requirements for historic heritage places during the construction phase of the Project Works and at the completion of projects works. This includes a plan for dissemination of those reports
- n. provision of adequate measures for the interim stabilisation/conservation (where necessary), storage and curation of objects and artefacts (including taonga tūturu) and

any other physical or documentary material that forms part of the wider historic heritage sites and places archive

- o. provision of an accidental discovery protocol for any accidental historic heritage discoveries which occur during project work.
- 6) If the former Drury creamery and casein factory building cannot be avoided at the detailed design stage, then:
  - a. In the first instance, options for relocation of parts or all of the building within the local area should be investigated
  - b. If relocation options can be shown to have been exhausted, only then should the building be demolished and recorded to Level I of HNZPT guideline Archaeological Guidelines Series No. 1 (AGS 1): Investigation and recording of buildings and standing structures (November 2018), (November 2018) or any subsequent version. Archaeological deconstruction of the building shall be undertaken by a suitably qualified and experienced buildings archaeologist
  - c. If demolished, historic materials in re-useable condition should be salvaged where possible
  - d. Auckland Council shall be advised in writing at least 10 days prior to the relocation or demolition of the building with accompanying records demonstrating compliance with a, b and c above and condition xxx.
- 7) The HHMP shall be prepared by the nominated historic heritage specialist(s).
- 8) The HHMP shall:
  - a. Be prepared using the most up-to-date historic heritage information sources as identified in Condition xxx. This information can include (but not be limited to) all historic heritage technical reports, site record forms from the CHI and / or ArchSite database, any additional statutory approval granted or Cultural Values Assessment. This includes any additional information prepared or submitted since the time the designation/consent was granted.
  - b. Include definitions of heritage terms. Where practical HHMP definitions should align with relevant statutory definitions.
  - c. Provide a matrix of all positive and adverse effects on all historic heritage sites and places, and all required mitigation.
  - d. Include any other relevant matter.
- 9) Electronic copies of all historic heritage reports relating to historic heritage investigations (evaluation, excavation and monitoring etc.), including interim reports, shall be submitted to the Manager: Compliance Monitoring (in consultation with the Manager: Heritage) within 12 months of being produced.
- 10) A suitably qualified and experienced person shall record and log any heritage discovery and ongoing compliance with the conditions of this Designation. This log shall be provided to the Manager: Compliance Monitoring (in consultation with the Manager: Heritage) quarterly.

11) In the event that any unrecorded historic heritage sites are exposed as a result of the work, these shall be recorded and documented by a suitably qualified and experienced person for inclusion in the CHI. The information and documentation shall be forwarded to the Manager: Heritage (heritageconsents@aucklandcouncil.govt.nz) or other address nominated by the Manager: Heritage within twelve months of the works being completed on site.

### Advice notes

- a) For the HHMP the term "effect" is defined in section 3 of the RMA 1991.
- b) The historic heritage places archive consists of the records and finds made during the Project Works, including written or drawn documentation, digital files, and artefacts and materials such as taonga tūturu.

#### Certification of Historic Heritage Management Plan

- 12) The HHMP shall be provided to the Manager: Monitoring (in consultation with the Manager: Heritage) for certification to confirm that the activities undertaken in accordance with the HHMP will achieve the objectives of the HHMP and compliance with the relevant designation / consent conditions. No activity authorised by this designation / consent shall be carried out until the HHMP has been certified.
- 13) The Requiring Authority may make changes (either following a request from the council or on its own volition) to the HHMP at any time prior to, or after the commencement of the Project Works on the historic heritage site and place authorised by this designation / consent. Any subsequent review of the HHMP shall be submitted to the Team Leader: Monitoring (in consultation with the Manager: Heritage) for re-certification. Work on the activity in question shall not be carried out until the amended HHMP has been re-certified.
- 14) The Requiring Authority shall meet the costs of the production, certification, monitoring, and any review of the HHMP.
- 15) The implementation of the HHMP shall be consistent with all other statutory requirements, in particular the HNZPTA and the conditions of any Archaeological Authority granted by HNZPT for the Project Works.

#### Advice notes

- a. The council acknowledges that the HHMP is intended to provide flexibility both for the Requiring Authority and the council for the management of historic heritage places. Accordingly, the HHMP may need to be reviewed over time. Any reviews should be in accordance with the stated objectives of the HHMP and limited to the scope of this designation / consent.
- b. Certification of the HHMP by the council relates only to those aspects of the management plan that are relevant under the Resource Management Act 1991. The certification does not

amount to an approval or acceptance of suitability by the council of any elements of the management plan that relate to other legislation, for example, but not limited to, the Heritage New Zealand Pouhere Taonga Act 2014 (**HNZPTA**)

## Accidental discovery during construction

- 16) Prior to the start of Project Works, the Requiring Authority shall prepare an accidental discovery protocol for any accidental historic heritage discoveries which occur during Project Works. The accidental discovery protocol:
  - a. Shall be consistent with the Auckland Unitary Plan Accidental Discovery Rule (E11 Land disturbance regional E11.6.1) or any amended version of this rule;
  - b. Shall be prepared in engagement with Mana Whenua and consultation with Auckland Council and HNZPT and modified as necessary to reflect the site-specific project detail. The Requiring Authority shall undertake engagement and consultation for a period of not less than 30 days;
  - c. Shall be implemented throughout the Project Works.

## **During Construction**

17) The nominated heritage specialist(s) shall record and log any heritage discovery and ongoing compliance with the conditions of this designation / consent. This log shall be provided to the Manager: Compliance Monitoring (in consultation with the Manager: Heritage) according to the reporting schedule in the certified HHMP, or upon request.

## **Post-Construction**

- 18) At completion of the Project Works, the Requiring Authority shall submit a report to the Manager: Compliance Monitoring (in consultation with the Manager: Heritage) that includes the log required by Condition xxx and certifies that all works that have been completed in accordance with the requirements of this designation / consent. The report shall be prepared by the nominated heritage specialist(s).
- 19) Electronic copies of all historic heritage reports relating to historic heritage investigations (evaluation, excavation and monitoring etc.), including interim reports, shall be submitted to the Manager: Compliance Monitoring (in consultation with the Manager: Heritage) according to the reporting schedule in the certified HHMP.

## Attachment C Proposed Designation Conditions Drury Arterial Network (D5)

#### **Historic Heritage**

#### Design and Pre-Construction Phase

- 1. The Requiring Authority shall design and implement the Project Works to achieve the following historic heritage outcomes:
  - a. To deliver positive historic heritage opportunities and outcomes.
  - b. To avoid as far as practicable, adverse effects on historic heritage sites and places.
  - c. Where avoidance of adverse effects cannot be achieved; remedy or mitigate all adverse effects on historic heritage places.
- 2. The Requiring Authority shall engage a suitably qualified and experienced heritage specialist or team of specialists (**the nominated heritage specialist/s**) to supervise all heritage related works related to historic heritage places, to ensure that the Project Works are carried out in accordance with these conditions. The name and qualifications of this specialist(s) shall be provided to the Team Leader Compliance Monitoring South (in consultation with the Manager Heritage) prior to construction commencing.
- 3. A Historic Heritage Management Plan (**HHMP**) shall be prepared with up-to-date information. This additional information shall be provided to council prior to the lodgement of the HHMP to streamline the certification process. This includes:
  - Any archaeological assessments, heritage impact or cultural assessments, granted authorities, final archaeological reports and updated site record forms (Cultural Heritage Inventory (CHI) and New Zealand Archaeological Association (NZAA)
     ArchSite) prepared/submitted since time of the granting of any designation and;
  - b. Additional areas of survey and investigation undertaken as part of the project
  - c. Further assessment and field survey of historic heritage by the nominated heritage specialist(s) shall include (but not be limited to) the following:
    - The site of the Öpaheke railway station
    - Opaheke East and West WWII camps CHI 17016 and 17017
    - Non-invasive techniques to determine if any graves or other features associated with the Presbyterian section of the Papakura Cemetery are present within the extent of the Designation and are affected by Project Works.

## Historic Heritage Management Plan (HHMP)

4. Prior to the commencement of Project Works, the Requiring Authority shall prepare a HHMP in partnership with Mana Whenua and in consultation with Auckland Council and Heritage New Zealand Pouhere Taonga (**HNZPT**).

The overall objective of the HHMP is to establish the methods and procedures that will be adopted to ensure compliance with the designation and to achieve the Heritage Outcomes referenced in Condition xxx. To achieve this objective, the HHMP shall meet the following minimum standards. The HHMP shall identify:

- a. methods for the identification and assessment of potential built heritage and archaeological sites within the Designation to inform detailed design
- b. known heritage places and archaeological sites and potential archaeological sites within the Designation, including identifying any archaeological sites for which an Archaeological Authority under the HNZPTA will be sought or has been granted
- c. any unrecorded archaeological sites or post-1900 historic heritage places within the Designation, which shall be documented and recorded
- d. roles, responsibilities and contact details of project personnel, Auckland Council, HNZPT, Mana Whenua representatives, and other relevant agencies involved with historic heritage matters including surveys, monitoring project works, compliance with the AUP accidental discovery rule, and monitoring of conditions
- e. methods to achieve positive effects on historic heritage sites and places. Measures may include, but not be limited to increased public awareness and amenity of historic heritage sites and places, interpretation, repatriation, and donation of historic heritage material to suitable repositories, publication of heritage stories, and active conservation/restoration of heritage features
- f. methods to avoid, remedy or mitigate adverse effects on historic heritage sites and places adopted during the detailed design phase
- g. methods for investigating and recording historic heritage places that need to be destroyed, demolished, modified, or relocated because of the Project Works
- h. methods for the removal and storage of the stone marking of the World War II Ōpaheke East Camp during project works and identification of a suitable location to place it once project works are complete;
- methods to acknowledge cultural values identified through Condition 8 where archaeological sites also involve Ngā Taonga Tuku Iho (treasures handed down by our ancestors) and where feasible and practicable to do so;
- j. methods to avoid, remedy or mitigate adverse effects on historic heritage places during the construction phase including, but not limited to:
  - Security fencing or hoardings around historic heritage places to protect them from construction damage or unauthorized access
  - Using construction methods that minimise vibration or other potentially adverse effects.
- k. operational triggers for the ongoing use and maintenance or disposal of land containing historic heritage places following completion of Project Works
- I. the methodology for investigating and recording post-1900 historic heritage that needs to be destroyed, demolished or relocated, including details of condition, measures to

mitigate adverse effects and timeline for implementing the proposed methodology in accordance with the HNZPT Archaeological Guidelines Series No. 1 (AGS 1): Investigation and recording of buildings and standing structures (November 2018), or any subsequent version; and in relation to built heritage, the International Council on Monuments and Sites New Zealand Charter 2010.with the International Council on Monuments and Sites (ICOMOS) New Zealand Charter 2010 or any subsequent version

- m. training requirements to ensure all contractors and subcontractors are aware of all statutory requirements relevant to historic heritage places, including HNZPT archaeological authorities, the AUP accidental discovery rule, accidental discovery protocols (condition XXX) and the methods and procedures set out in the HHMP. The training shall be undertaken prior to the Start of Construction, under the guidance of a Suitably Qualified and Experienced Person and Mana Whenua representatives (to the extent the training relates to cultural values identified under Condition 8)
- n. reporting requirements for historic heritage places during the construction phase of the Project Works and at the completion of projects works. This includes a plan for dissemination of those reports
- provision of adequate measures for the interim stabilisation/conservation (where necessary), storage and curation of objects and artefacts (including taonga tūturu) and any other physical or documentary material that forms part of the wider historic heritage sites and places archive
- p. provision of an accidental discovery protocol for any accidental historic heritage discoveries which occur during project work.
- <u>p.</u>
- 5. The HHMP shall be prepared by the nominated historic heritage specialist(s).
- 6. The HHMP shall:
  - a. Be prepared using the most up-to-date historic heritage information sources as identified in Condition xxx. This information can include (but not be limited to) all historic heritage technical reports, site record forms from the CHI and / or ArchSite database, any additional statutory approval granted or Cultural Values Assessment. This includes any additional information prepared or submitted since the time the designation/consent was granted.
  - b. Include definitions of heritage terms. Where practical HHMP definitions should align with relevant statutory definitions.
  - c. Provide a matrix of all positive and adverse effects on all historic heritage sites and places, and all required mitigation.
  - d. Include any other relevant matter.
- Electronic copies of all historic heritage reports relating to historic heritage investigations (evaluation, excavation and monitoring etc.), including interim reports, shall be submitted to the Manager: Compliance Monitoring (in consultation with the Manager: Heritage) within 12 months of being produced.

- 8. A suitably qualified and experienced person shall record and log any heritage discovery and ongoing compliance with the conditions of this Designation. This log shall be provided to the Manager: Compliance Monitoring (in consultation with the Manager: Heritage) quarterly.
- 9. In the event that any unrecorded historic heritage sites are exposed as a result of the work, these shall be recorded and documented by a suitably qualified and experienced person for inclusion in the CHI. The information and documentation shall be forwarded to the Manager: Heritage (heritageconsents@aucklandcouncil.govt.nz) or other address nominated by the Manager: Heritage within twelve months of the works being completed on site.

## Advice notes

- a. For the HHMP the term "effect" is defined in section 3 of the RMA 1991.
- b. The historic heritage places archive consists of the records and finds made during the Project Works, including written or drawn documentation, digital files, and artefacts and materials such as taonga tūturu.

## Certification of Historic Heritage Management Plan

- 10. The HHMP shall be provided to the Manager: Monitoring (in consultation with the Manager: Heritage) for certification to confirm that the activities undertaken in accordance with the HHMP will achieve the objectives of the HHMP and compliance with the relevant designation / consent conditions. No activity authorised by this designation / consent shall be carried out until the HHMP has been certified.
- 11. The Requiring Authority may make changes (either following a request from the council or on its own volition) to the HHMP at any time prior to, or after the commencement of the Project Works on the historic heritage site and place authorised by this designation / consent. Any subsequent review of the HHMP shall be submitted to the Team Leader: Monitoring (in consultation with the Manager: Heritage) for re-certification. Work on the activity in question shall not be carried out until the amended HHMP has been re-certified.
- 12. The Requiring Authority shall meet the costs of the production, certification, monitoring, and any review of the HHMP.
- 13. The implementation of the HHMP shall be consistent with all other statutory requirements, in particular the HNZPTA and the conditions of any Archaeological Authority granted by HNZPT for the Project Works.

## Advice notes

 The council acknowledges that the HHMP is intended to provide flexibility both for the Requiring Authority and the council for the management of historic heritage places.
 Accordingly, the HHMP may need to be reviewed over time. Any reviews should be in accordance with the stated objectives of the HHMP and limited to the scope of this designation / consent.

b. Certification of the HHMP by the council relates only to those aspects of the management plan that are relevant under the Resource Management Act 1991. The certification does not amount to an approval or acceptance of suitability by the council of any elements of the management plan that relate to other legislation, for example, but not limited to, the Heritage New Zealand Pouhere Taonga Act 2014 (HNZPTA)

## Accidental discovery during construction

- 14. Prior to the start of Project Works, the Requiring Authority shall prepare an accidental discovery protocol for any accidental historic heritage discoveries which occur during Project Works. The accidental discovery protocol:
  - a. Shall be consistent with the Auckland Unitary Plan Accidental Discovery Rule (E11 Land disturbance regional E11.6.1) or any amended version of this rule;
  - Shall be prepared in engagement with Mana Whenua and consultation with Auckland Council and HNZPT and modified as necessary to reflect the site-specific project detail. The Requiring Authority shall undertake engagement and consultation for a period of not less than 30 days;
  - c. Shall be implemented throughout the Project Works.

## **During Construction**

15. The nominated heritage specialist(s) shall record and log any heritage discovery and ongoing compliance with the conditions of this designation / consent. This log shall be provided to the Manager: Compliance Monitoring (in consultation with the Manager: Heritage) according to the reporting schedule in the certified HHMP, or upon request.

## **Post-Construction**

- 16. At completion of the Project Works, the Requiring Authority shall submit a report to the Manager: Compliance Monitoring (in consultation with the Manager: Heritage) that includes the log required by Condition xxx and certifies that all works that have been completed in accordance with the requirements of this designation / consent. The report shall be prepared by the nominated heritage specialist(s).
- 17. Electronic copies of all historic heritage reports relating to historic heritage investigations (evaluation, excavation and monitoring etc.), including interim reports, shall be submitted to the Manager: Compliance Monitoring (in consultation with the Manager: Heritage) according to the reporting schedule in the certified HHMP.



# Memorandum

Date: 18<sup>th</sup> August 2021

To: Sanjay Bangs - Auckland Council Planner

From: Gavin Donaldson - Specialist Unit Senior Arborist

Applications: D.002213.01 and D.002214.01

Subject: Drury Arterial Networks – Notice of Requirements.

## **The Application**

The Applicant, (Supporting Growth Alliance) is seeking a 'package' of Designations in Drury to facilitate future growth over next 20-30 years. The proposal is supported by an Arboricultural Tree Assessment report compiled by Craig Webb, dated January 2021, which states that "tree removal within the proposed designations will be required where road widening and associated batter slopes/retaining structures extend over these areas. Work in the vicinity of trees, including network utility installation or diversion, may also require work within the rootzone and pruning of trees."

The vast majority (approximately 70%) of the trees and groups of trees identified within the proposed designations are protected by Regional Plan rules only. Of the remaining trees or groups of trees, only approximately 8% of the total trees are protected by District Plan rules. The tree report notes that "the assessment of effects for the purposes of the NoRs has considered only the status of trees protected by the District Plan provisions of the AUPOIP, as the Regional Plan considerations will be addressed via a regional consent application prior to construction of works within each project area."

A Tree Management Plan is proposed (but not yet provided) for the NoRs, which will identify any protected trees, confirm the construction methods and impacts on each tree, and detail methods for all work within the root zone of trees that are to be retained. This TMP will be limited to the identification of trees protected under the District Plan only, as trees protected under Regional Plan provisions will be addressed as part of a future resource consent process.

The Tree Assessment report confirms that the trees within the proposed designations "currently provide a range of cultural, amenity, landscape and ecological values that contribute environmental benefits to the location. These values will generally increase over the medium term, (10-20 years) and long term (20+ years) timeframes that may apply to the NoR for road corridor designation."

The application provides a check list of values that the trees contribute to the environment from a pre-defined list that includes Visual amenity, Carbon sink, Community identity, Screening, Soil / erosion protection, Storm-water reduction, and Wildlife Habitat.

The tree assessment includes a consideration of the relative vitality of the tree/group as to whether the tree will increase or decrease in size/vitality over given time periods (0-10, 10-20

and 20+ years), plus a consideration of the values of the tree/group as to whether their environmental contribution will increase or decrease in size/vitality over given time periods (0-10, 10-20 and 20+ years).

The tree report recommends that a Tree Management Plan (TMP) should be developed prior to construction to identify existing trees protected under the District Plan, confirm the construction methods and impacts on each tree, and detail methods for all work within the rootzone of trees that are to be retained. The TMP is to include the following:

· Advice on how the design and location of works can avoid, remedy or mitigate effects on the existing trees;

• Establishing tree protection zones and specifying tree protection measures such as protective fencing, ground protection and physical protection of roots, trunks and branches;

 $\cdot$  Detailing methods for all work within the rootzone of trees that are to be retained in line with appropriate arboricultural standards.

It is also recommended in the tree report that a "detailed appraisal of the trees with removal requirements be undertaken during detailed design, and for each tree which needs to be removed, an appropriate planting specification be developed, <u>based on lost future benefits</u>."

The Applicant has offered to undertake replanting as mitigation for the proposed tree removals, through the development of an Urban and Landscape and Design Management Plan (ULDMP) and this is proposed by the Applicant as a condition of the proposed designation.

While the Applicant has offered to provide 'mitigation' for the proposed tree removals, by definition, mitigation acknowledges that there is a lasting negative effect, and it is preferred that an approach which remedies the impact of tree removals is adopted, where the remedial planting accounts for lost future environmental benefits, including the ecosystem services of soil / erosion protection, storm-water reduction, wildlife habitat, and sequestered carbon as outlined in the Applicant's tree values checklist.

In consideration of the ecosystem services provided by the trees proposed to be removed for these designations, their loss will require appropriate remedial planting to achieve the stated objective of central government to be 'carbon neutral' by 2050 and also to align with the sustainability goals of the Auckland Council's 'Low Carbon Strategic Action Plan'.

In regard to the loss of eco-system services, the remedial planting needs to match or exceed these attributes and values which would have been achieved by the existing tree asset at the end of the forecast period. In this instance the forecast period is for 30 years, which was chosen as this is a realistic average life span for the trees proposed for removal, and 2050 is the goal that has been set by the government for carbon neutrality under the Climate Change Response (Zero Carbon) Amendment Act.

The ecosystem services calculation can be achieved by using the i-Tree Development Team 2020 forecasting tool to estimate the lost future benefits arising from the proposed tree removals, and the remedial planting will need to achieve this same value by 2050 if carbon neutrality is to be achieved, and the actual effects of tree removal are to be addressed in a sustainable fashion.

The i-Tree software quantifies ecosystem services provided by trees based on input dimensions, known species characteristics and growth rates. It has been developed through

peer-reviewed science over the last 20 years with international collaborations, and there are Arboricultural Consultants in New Zealand who are familiar with the use of this tool. Please refer to this link provided for your assistance <u>https://www.itreetools.org/</u>

## Further information request (s92)

The Applicant was requested to provide a commitment that the proposed replanting will include a calculation for replacing the ecosystem services loss that will result from the proposed tree removals, using a recognised tree format such as iTree.

## s92 response received

The Applicant has replied that...

"No, we are not proposing a calculation at this time. This is because the majority of any vegetation removal required to facilitate the Projects and therefore any replanting works will need to be authorised through the regional resource consents for the Projects, which will be sought in the future at detailed design (i.e. 10-20 years from now). We consider it is more appropriate to consider replanting matters holistically at that time."

## Conclusion

While the majority of vegetation removal will take place in 10-20 years from now and the Applicant prefers to "consider replanting matters holistically at that time", it is likely that in 20 years from now the need to account for the loss of ecosystem services provided by trees will be a more pressing issue and/or legal requirement.

It is my conclusion that the conditions of consent for the Designations sought for this project should include a requirement for the Urban and Landscape and Design Management Plan (ULDMP) to provide for appropriate levels of replacement planting to account for the loss of environmental benefits and eco-system services provided by the trees and vegetation being removed, including the eco-system services of soil / erosion protection, storm-water reduction, wildlife habitat, and carbon sequestration - in order to achieve carbon neutrality throughout the project.

## Recommendation

It is my recommendation that an addition be made to the ULDMP replanting condition (condition 11(a)(iii) 'detailed specifications relating to the following:' with the specific requirement for

<u>Restoration planting which remedies the loss of ecosystem services provided by</u> <u>vegetation identified for removal, including the replacement of planting that fails to</u> <u>establish.</u>

Gavin Donaldson - Senior Specialist Arborist - Earth Stream & Trees Unit

Regulatory Services - Auckland Council

Subiect:	PARKS PLANNING INPUT FOR NOTICE OF REQUIREMENT D	RURY SUPPORTING		
	Parks Planning   Parks Sport and Recreation   Auckland Council			
Cc:	Lea van Heerden   Senior Parks Planner			
	Consultant Parks Planner			
From:	James Hendra			
	Planning Central and South, Plans & Places cc:			
To:	Sanjay Bangs   Senior Policy Planner			
PARKS Me	emo	27/08/2021		

## Subject: PARKS PLANNING INPUT FOR NOTICE OF REQUIREMENT DRURY SUPPORTING GROWTH PROGRAMME – WAKA KOTAHI NEW ZEALAND TRANSPORT AGENCY AND AUCKLAND TRANSPORT [SGA-004-NOR]

## 1. Introduction

- 1. My name is James Anthony Hendra. I hold the qualifications of Master of Planning Practice (hons) from the University of Auckland and Bachelor of Business from Auckland University of Technology. I am a member of the New Zealand Planning Institute.
- 2. I have over 15 years' professional planning experience, including 9 years' in resource management, open space planning and policy analysis in public and private sector roles. I am a director and principal planner at Walker Landscape Architecture Ltd., a planning, landscape architecture and project management practice.
- 3. My involvement in the application has been to consider the potential effects of the Drury Arterial Network Notice of Requirement (NoR) on public land which includes parks and reserves and the facilities these contain, on behalf of Parks Planning, Auckland Council.
- 4. The information reviewed includes the assessment of effects (AEE), drawings, expert assessments, section 92 responses, and conditions of consent, as relevant.
- 5. The purpose of this report is to consider the NoR and assess the potential effects of the project on public open spaces. Recommendations are provided regarding the proposed conditions to address potential adverse effects.

#### 2. The Proposal

6. The overall proposal is described in detail by others, and I do not repeat that here. The application identifies that the proposal will affect the following open space land:

Open Space Name	Legal Description	Zone	NoR stage
Ngakaroa Reserve	ALLOT 405 Parish OF	• •	NoR D1 – SH22
	ŌPĀHEKE, ALLOT 406	Conservation	
	Parish OF ÖPÄHEKE	Zone	

Drury Sports Complex	ALLOT 390 Parish ŌPĀHEKE, PT ALLOT 37 Parish ŌPĀHEKE	Open Space - Sport and Active Recreation Zone	NoR D1 – SH22
Hingaia Stream Esplanade Reserve	Lot 1 DP 168929, Pt Lot 3 DP 96414, Lot 6 DP 119244, Lot 7 DP 119244, Lot 16 DP 68708 and SO 200	Open Space - Informal Recreation Zone, and Business - Light Industry Zone	Bremner and
Ōpāheke Reserve	Lot 1 DP 65192, PT ALLOT 17 Parish OF ŌPĀHEKE, PT ALLOT 52 Parish OF ŌPĀHEKE	Open Space - Sport and Active	
Drury Domain / Tui Street	LOT 1 DP 41336, ALLOT 297 PARISH OF ŌPĀHEKE, LOT 3 DP 31548, LOT 2 DP 45472	Sport and Active	

#### 3. Discussion

#### Landowner Approval for works on Open Space Land

- 7. A designation provides approval for works from a resource consent landuse perspective; however, this is not an approval for use or changes to the land that is outside the ownership of the requiring authority. Works upon public open space land (Parks land) are subject to landowner approval (LOA) processes, whereby the requiring authority must gain approval for works from the landowner, in this case, Auckland Council.
- 8. This process provides the ability for Auckland Council, and in particular, the Parks department and political representation of the day, to have some say over the implementation of the projects on Park's land. Notwithstanding this, the Notice of Requirement (NoR) conditions and subsequent outline plans have a significant bearing on expectations for how a designation will be given effect on Park's land. Therefore, the consideration of likely impacts upon Park's land, and the adoption of reasonable conditions to address specific effects at the NoR stage is important to ensure that those effects are appropriately addressed.

#### Parks land

9. The conditions proposed in the NoR are overarching and do not make reference to specific Parks land. Limited refence is made to open space land which may be interpretated as a zone classification. Parks land is different to private land as it often has a function of community, social and/or recreational wellbeing. As such, in some instances, specific conditions may be warranted to ensure that effects are appropriately addressed specific to Parks land. In this report instances where I consider specific conditions are warranted are set out.

#### Ngakaroa Reserve – NoR D1

- 10. Ngakaroa Reserve<sup>1</sup> is located on the western side of the KiwiRail corridor, bound by Great South Road and Karaka Road on the western side, McPherson Road on the south, and bisected by Great South Road which veers east through the reserve.
- 11. The land is zoned Open Space Conservation Zone.
- 12. The reserve comprises 7.3 hectares and is contained in two areas of land located at the north and south. The Ngakaroa Stream meanders through the reserve in a south to north direction.
- 13. The eastern part of the northern block is leased to "Riding for the Disabled" and contains buildings and facilities which support this activity. The remainder of the reserve contains open grassed areas and vegetation which is generally located alongside the stream.

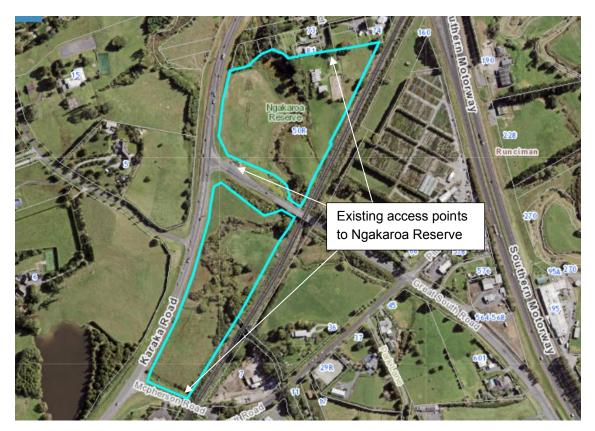


Figure 1 – Aerial of Ngakaroa Reserve and access points

14. The proposal involves an expansion of the existing SH22 designation (also known as Karaka Road) into Ngakaroa Reserve along the western side of the reserve and adjacent to Great South Road where it cuts through the reserve. A site compound is also proposed within the proposed designated area on the northern side of Great South Road.

<sup>&</sup>lt;sup>1</sup> Also spelled Ngakoroa

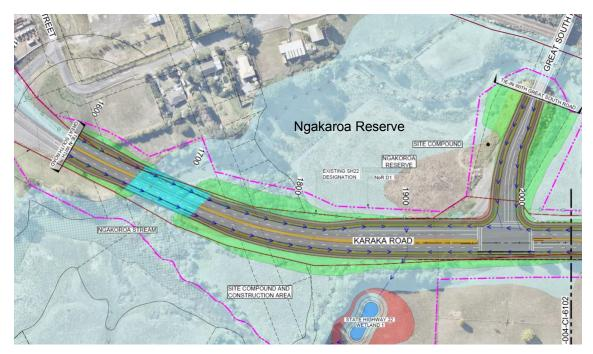


Figure 2 – Excerpt from NoR D1 - Drawing SGA-DRG-STH-004-CI-6201 Rev E

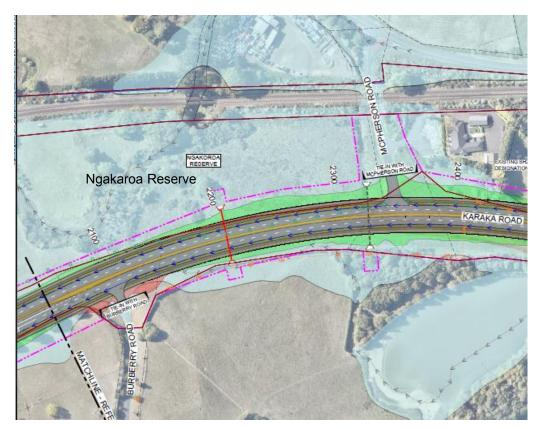


Figure 3 – Excerpt from NoR D1 - Drawing SGA-DRG-STH-004-CI-6202 Rev E

## Ngakaroa Reserve – Key Open Space Considerations

- Permanent occupation within Ngakaroa Reserve with batter slopes.
- Effects within Ngakaroa Reserve and on reserve users during construction.

- Effects on the reserve caused by the site compound off Great South Road.
- Potential temporary loss of vehicle access from Great South Road during construction and permanently.

#### Ngakaroa Reserve - Assessment

- 15. Batter slopes are shown on the drawings in green. Due to the proposed road alignment and level changes, it would appear that batter slopes into Parks land are unavoidable. In this case, battering onto Parks land is preferred to retaining at the boundary because the interface is more naturalistic, and the appearance of landforms and the roading infrastructure can be mitigated with planting.
- 16. The land permanently affected at Ngakaroa Reserve, and therefore no longer available for conservation or recreation purposes is not quantified but will be a relatively small proportion of the western flank of both parts of the reserve. The Great South Road tie-in areas are already battered to a lesser extent than proposed and contain grass or re-vegetation.
- 17. Proposed conditions 7 (Management Plans), 9 and 10 (Urban and Landscape Design Management Plan (ULDMP)) will adequately provide for visual integration of the permanent works into the reserve landform and landscape. Condition 10 provides for walking and cycling connections, should these be appropriate in the future to provide access into this part of the reserve.
- 18. The proposal is not clear if it will retain the existing and only vehicle access at the northern side of Great South Road. It is important to keep a vehicle access for maintenance purposes and enable ongoing accessibility for park users. In this case, the subject area of land is otherwise inaccessible due to being bisected by the Ngakaroa Stream. Therefore, a condition to require this access to be retained and tied into Great South Road post-construction is recommended.
- 19. During construction, condition 17(b)(vi) (Construction Traffic Management Plan (CTMP)), requires *"methods to maintain vehicle access to property and/or private roads where practicable, or to provide alternative access arrangements when it will not be;"*. This condition is acceptable to ensure that maintenance or user (if applicable) access is maintained, or if an alternative is provided, at the Great North Road vehicle access during the construction period. For certainty, an additional clause in the relevant conditions which references the specifically required access is recommended.
- 20. The southern-most access to the southern part of the reserve appears unaffected by the project, however, it is located within the proposed designated area. Therefore, for certainty, conditions that require preservation of access function at this location during construction are also recommended.
- 21. The proposed construction yard within the reserve will be temporary and require reinstatement. This will be addressed by the ULDMP conditions and any LOAs required.

### **Drury Sports Complex – NoR D1**

- 22. The Drury Sports Complex is an 8.37-hectare active sports park located west of Victoria Street and Great South Road. Car parking and facilities are located centrally and are accessed from Victoria Street.
- 23. The reserve is zoned Open Space Sport and Active Recreation Zone.



Figure 4 – Aerial of Drury Sports Complex

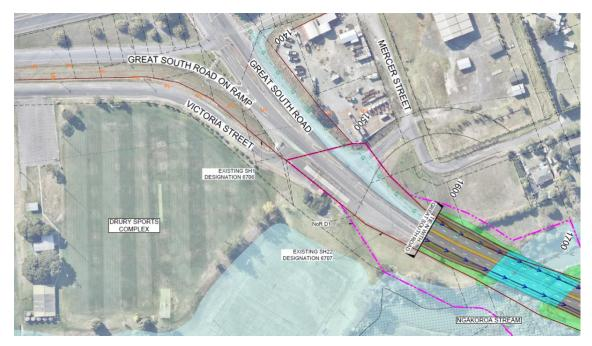


Figure 5 – NoR D1 - Excerpt from Drawing SGA-DRG-STH-004-CI-6101 Rev E

- 24. The proposal involves a designated area and works on Great South Road and within the southern-most part of the Drury Sports Complex. Existing SH1 designation 6706 is located near the northern boundary of the reserve.
- 25. The reason why the proposed designation area extends onto this part of the Drury Sports Complex is unclear as the proposed carriageway and associated land batter appear well removed from the subject land. It is presumed that this area may be required for construction works associated with the replacement of the Great South Road bridge, although it is not labelled on the drawings as a construction area.

## Drury Sports Complex – Key Open Space Considerations

- Land disturbance and potential removal of a group of trees located within the Parks land. These trees are protected under regional and district rules.
- Access during construction.

## **Drury Sports Complex - Assessment**

- 26. The proposed designated and potential works area at the Drury Sports Complex is within an area that is not used for active recreation or access. Therefore, no direct effects on the function of the reserve are expected.
- 27. The works on Great South Road may affect access for vehicles travelling north to the Drury Sports Complex. The CTMP condition should adequately address this matter and ensure that access to the reserve is maintained during construction.

28. Trees potentially affected are assessed in the application arboricultural report. Proposed condition 25 (Tree Management Plan) in conjunction with the ULDMP condition will ensure protection and/or replacement planting as required.

## Hingaia Stream Esplanade Reserve – NoR D2

- 29. The relevant part of the Hingaia Stream Esplanade Reserve is located along the banks of the Hingaia Stream where it is crossed by Norrie Road. The land is zoned Open Space Informal Recreation Zone. The esplanade reserve is unusually limited in extent with some land that would be expected to be esplanade reserve being road reserve or private land.
- 30. A public path is located within the northern esplanade reserve and continues north for approximately 1.5 kilometres along the stream edge.

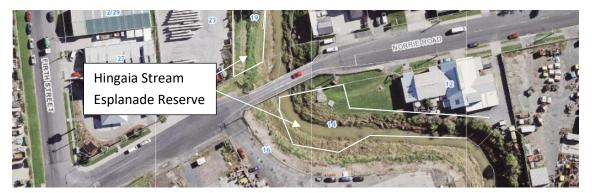


Figure 6 – Aerial of Hingaia Stream Esplanade Reserve

31. The proposal involves an extension of Bremner Road, realignment of Norrie Road and construction of a bridge over the Hingaia Stream and within the esplanade reserve. The existing bridge will be removed.



Figure 7 – NoR D2 - Excerpt from Drawing SGA-DRG-STH-04-CI-2103 Rev G

Hingaia Stream Esplanade Reserve – Key Considerations

• Integration of pedestrian and cycle connections from realigned Norrie Road into the Hingaia Stream esplanade reserve, at both the southern and northern sides.

#### Hingaia Stream Esplanade Reserve – Assessment

32. The ULDMP conditions 9, 10 and 11 should provide for the cycle/walkway connections into Hingaia Stream esplanade reserve. Given the degree of change proposed with the realignment of Norrie Road, it is recommended that the outcome be assured by a specific reference in the NoR-D2 conditions.

## **Ōpāheke Reserve – NoR D5**

- 33. Opāheke Reserve is a 41.35-hectare active sports park that also includes passive recreation uses. The land is zoned Open Space - Sport and Active Recreation Zone. The western side of the park is bordered by Slippery Creek, esplanade reserves and private land. The southeastern boundary is bordered by an unformed paper road (Gatland Road). The eastern side of the park is bordered by the KiwiRail corridor, and the north-eastern boundary is bordered by Opāheke Road.
- 34. A two-way vehicle entrance is provided from Opāheke Road and provides internal access to car parking and facilities. Sports fields located on the eastern side have been upgraded and are supported with floodlighting. The reserve has eight rugby fields and five cricket ovals. Opāheke Reserve is a significant public recreation resource and supports active use training during evenings and competition on weekends, and other times, all year round.
- 35. One hundred metres north of the main entrance is another vehicle entrance, from Ōpāheke Road, which provides access to a large area currently used for equestrian activities. This entrance appears to be required to avoid crossing the internal stream network which would require a circuitous and impractical route from the main entrance and car parking area. In addition, the equestrian access allows separation of horse floats and horses from the active sports area which is at times intensively used.
- 36. A further 100 metres north is another vehicle entrance near the north-eastern corner of the reserve. This entrance appears to be used as a service entrance and would have utility for maintenance access when people are using the more formal entrances.



Figure 8 - Aerial of Ōpāheke Reserve

- 37. The northern half of the reserve is recorded in the council's GIS as subject to an extensive flood plain and subject to a major earthworks consent.
- 38. Auckland Council has adopted a Concept Plan for Ōpāheke Reserve (2019). The plan retains the existing active sports activities and seeks to develop the park with extensive planting, walking trails, passive destination areas, outdoor furniture, dog exercise, playgrounds and features, toilets and wetlands.
- 39. The demand for active and passive recreation will increase with the intensive planned development of the adjacent area (over 1,100 hectares of Future Urban zoned land east of SH1). Along with the established active recreation function, Ōpāheke Reserve will become a destination park that will serve the passive recreation needs of the surrounding urbanised area.
- 40. The Concept Plan retains the main centrally located vehicle entrance and develops the northernmost entrance into a formal entrance to provide access to the range of passive recreation areas to be located at the northern end of the reserve.



Figure 9 - Öpāheke Reserve Concept Plan 2019 (Papakura Local Board)

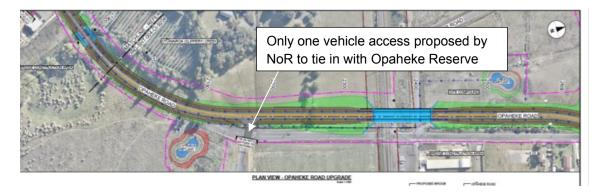


Figure 10 – NoR D5 - Excerpt from Drawing SGA-DRG-STH-04-CI-9205 Rev E

- 41. The proposal involves a designated area within the edge of Opāheke Reserve adjacent to Opāheke Road of around 250 metres in length. An existing stormwater pond is proposed to be altered to accommodate stormwater from the road corridor. Opāheke Road will be realigned slightly north of its existing location. A new main entrance with a vehicle and multimodal access will be providing access from the Opāheke Road.
- 42. The proposal is unclear as to whether unrestricted right-hand turning into Ōpāheke Reserve will be provided for in the design. As the road will only be two lanes, it appears that right-hand turning will not be precluded. The other two existing entrances located north of the main entrance are not provided for in the proposal.

### **Ōpāheke Reserve – Key Considerations**

- Effects of the proposal on the intended development of  $\bar{O}p\bar{a}heke$  Reserve as set out in the adopted Concept Plan.
- Provision of adequate access from Ōpāheke Road, during construction and permanently.

#### **Ōpāheke Reserve – Assessment**

- 43. The proposed stormwater pond can be accommodated without significantly affecting the implementation of the Concept Plan. This would be subject to an LOA.
- 44. The project area and works extend along the entire Ōpāheke Reserve northern frontage. The application AEE details that construction of the Ōpāheke Road Rural Upgrade is estimated to take 2 to 2.5 years (34.4.2). The timeframe for the Ōpāheke Reserve section is not identified. A lapse period of 20 years is proposed.
- 45. It is expected that the Ōpāheke Reserve will be developed over time in general accordance with the Concept Plan and subject to the extensive earthworks consent. This involves maintaining the main entrance and active sports facilities at the southern part, and the development of passive recreation areas to the north, accessed from Ōpāheke Road at the north-eastern corner of the reserve.
- 46. The proposal will be generally compatible with the Concept Plan, however, it would be negatively impacted if only the main Ōpāheke Road vehicle entrance is provided for. The proposed conditions do not include a requirement to provide a tie into more than one vehicle crossings at Ōpāheke Reserve. This may affect the ability to access the northern part of the reserve.
- 47. The ULDMP conditions seek to integrate works into the landscape and urban context. In terms of connectivity to open spaces the emphasis is walking and cycling connections. Whilst road crossings are listed as an item to include in a ULDMP there does not appear to be any requirement to provide road crossings to which would replace existing crossings, as would apply to Ōpāheke Reserve at present and potentially in the future as the reserve is developed.
- 48. To provide certainty that the required vehicle crossings are provided from Ōpāheke Road into Ōpāheke Reserve, a condition of consent is recommended to ensure that required crossings are provided for in the design.
- 49. The construction works on Opāheke Road may affect access into Opāheke Reserve. This would have significant community and recreational effects if full access during times of peak demand (weekend sports and weeknight training) is not provided. If the reserve is not accessible during these times, then alternative locations must be provided or the activities may be unable to occur with resultant adverse effects.
- 50. The CTMP condition (17) should address this matter and ensure that access to the reserve is maintained during construction. Condition 17(b) requires that the CTMP include methods to maintain vehicle access to property where practicable or to provide alternative access arrangements when it will not be. Alternative access could be created by utilising the unformed road reserve of Gatland Road, however, this would also require formed access within the reserve which may be expensive and impractical. Therefore, maintaining access to the reserve during peak times of demand appears to be the only available option.

51. Condition 17(b)(iii) specifically references schools in terms of any specific non-working or nonmovement hours to manage vehicular and pedestrian traffic. The CTMP condition would better serve active recreation Parks land if "open space" is added to the condition. This would require times and days of peak demand to be understood and addressed as required to provide access to Parks land.

### Drury Domain / Tui Street – NoR D2

- 52. Drury Domain is a 3-hectare reserve that contains active recreation areas and community facilities. The land is zoned Open Space Sport and Active Recreation Zone.
- 53. The reserve is located on the eastern side of Great South Road and north of the Norrie Road, Waihoehoe Road and Great South Road intersection. The KiwiRail corridor runs along the eastern side.
- 54. In summer the park provides three touch training and competition fields. Over the winter season, the park provides a full-sized rugby pitch and a smaller training area. Outside of formal training and competition uses, the open grassed area is available for general informal recreation.
- 55. The southern part of the park is accessed from Tui Street and contains the Drury Community Library, Drury Hall, and the Drury Rugby & Recreation Club.
- 56. Vehicle access and 25 space car park is located at the north-western corner of the park and is accessed from Great South Road. A playground is located south of the car park.



Figure 11 - Aerial of Drury Domain

- 57. The proposal involves removing the southern portion of Tui Street where it connects to Waihoehoe Road and rerouting to Great South Road in a west-east orientation.
- 58. Due to the upgrade of Great South Road to be a four-lane road, and the proximity to the signalised intersection some 30 metres to the south, right-hand turning into the realigned Tui Street would be prohibited.

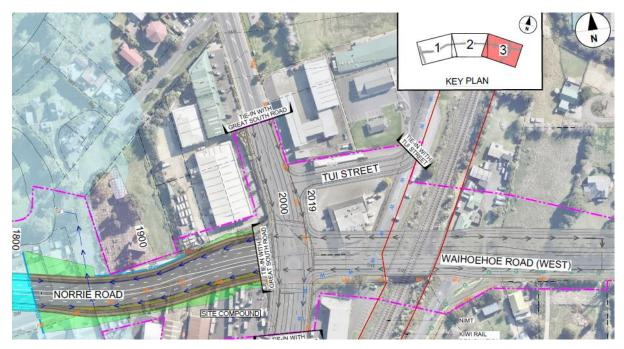


Figure 12 – NoR D5 - Excerpt from Drawing SGA-DRG-STH-004-CI-2103 Rev G

#### Drury Domain / Tui Street – Key Considerations

- Permanent effects of the proposal on the accessibility of Drury Community Library, Drury Hall, and the Drury Rugby & Recreation Club.
- Provision of adequate access during construction.

#### Drury Domain / Tui Street – Assessment

- 59. The proposed lack of right-hand turning into Tui Street, and the car park off Great South Road, will affect the accessibility to the community services and recreation facilities at the reserve. Vehicles travelling from the south from Norrie Road, Waihoehoe Road and Great South Road will need to travel past the entrances to Drury Domain and find a suitable location to turn and then travel southbound to be able to access the reserve with a left-hand turn.
- 60. Approximately 1,100 hectares of land immediately east of the reserve is zoned future urban. Once developed, even partly, this will escalate the demand for active recreation and community facilities at Drury Domain. The proposed restricted access will likely compromise accessibility and is of concern.
- 61. A potential alternative permanent access was considered by the local board, located south of the playground. This was not supported. This or a similar option might be considered more viable in the future, especially if right-hand turning is acceptable. The best time to do this would be when the project is in the design phase prior to lodging the Outline Plan of Works.

The potential access and road requirements would be considered based upon the reserve environment at that time.

- 62. A condition is recommended that alternative access options which will allow right-hand turning into Drury Domain are considered in consultation with Auckland Council prior to the lodgement of an Outline Plan of Works.
- 63. During construction, access to Drury Domain and the recreational and community facilities will be impacted. CTMP condition 17 should address this matter and ensure that access to the reserve is maintained during construction. Condition 17(b) requires that the CTMP include methods to maintain vehicle access to property where practicable or to provide alternative access arrangements when it will not be.
- 64. Condition 17(b)(iii) specifically references schools in terms of any specific non-working or nonmovement hours to manage vehicular and pedestrian traffic. The CTMP condition would better serve active recreation Parks land if "open space" is added to the condition. This would enable times of peak demand to be understood and addressed as required to provide access to Parks land for the community and maintenance.

#### **Blue-Green Network**

- 65. The Blue-Green network, identified in the Drury Ōpāheke Structure Plan, and the design considerations and treatment recommended by the Requiring Authority's experts, is not specifically recognised in the conditions.
- 66. The AEE defines the Blue-Green network as:

A green infrastructure proposal that combines the Auckland wide policies of Section E3, with specific landscape values of the Drury-Ōpāheke area. Proposed by Auckland Council in the Drury-Ōpāheke Structure Plan to guide future urban growth.

67. The AEE lists a positive effect to be:

Improve active mode connectivity to recreational facilities (including Ngakoroa Reserve and the Drury Sports Complex) including the ability to tie into the proposed greenways and recreational corridors anticipated by the Drury -Ōpāheke Structure Plan, Blue-Green Network<sup>2</sup>;

- 68. Under the heading of Mitigation Measures<sup>3</sup>, the AEE states that the ULDMP will include matters which address the principal elements of the Project that are likely to give rise to temporary and permanent adverse effects on landscape character, natural character and visual amenity.
- 69. Planting design details: landscape design and planting design details will be prepared for the project that demonstrates the following:

a. Street trees along the full length of SH22 in conjunction with shrubs and ground cover species appropriate for use within stormwater treatment areas and berms.

<sup>&</sup>lt;sup>2</sup> AEE p. 89, 99, 202, 219,

<sup>&</sup>lt;sup>3</sup> AEE p. 102, 103, 224, 225, 306, 470

Species and tree stature should be selected to correspond with adjacent land use and bluegreen areas, in accordance with the 9 key principles outlined in the Auckland's Urban Ngahere (Forest) Strategy,

*b.* Identification of existing trees and vegetation that will be retained. Where practicable, mature trees and indigenous vegetation should be retained

...

e. Shape of and treatment of fill slopes and residual land, to integrate with adjacent land use and areas where the Project intersects with the proposed Blue-Green Network.

... Opportunities for integration of landscape mitigation works with the proposed Blue-Green Network, indicated by the Drury  $-\overline{O}p\overline{a}heke$  Structure Plan will also be considered.

- 70. The Blue-Green network is noted approximately 30 times in the body of the AEE, 90 times in the Assessment of Landscape and Visual Effects, and 20 times in the Urban Design Framework and Evaluation. The Assessment of Ecology Effects report also references the Blue-Green network in terms of areas that should be prioritised for retention and enhancement<sup>4</sup>.
- 71. The Blue-Green network is not noted as a specific matter to address in the Urban and Landscape Design Management Plan (ULDMP) conditions, yet as described, this plan is noted extensively in the expert assessments.
- 72. Arguably, the ULDMP conditions would address the integration of the project with the Blue-Green network via the general clauses which recognise landscape character, open space zones, urban context and specifically the *proposed urban* context. Condition 9(c) (in NoR D5 and repeated in other sections) characterises the urban environment as:

urban environment (i.e. centres and density of built form)

- 73. Based on the explanation of the meaning of urban environment, there appears to be a risk that the proposed urban context does not include the Blue-Green network, as it would comprise potentially a proposed natural environment context and parts might not be zoned open space.
- 74. To ensure that the intent for appropriate treatment of the Blue-Green network is given effect to, a condition of consent is recommended which amends condition 9(c)(i) to also include the *proposed natural environment*. Given that the Blue-Green network is likely to be superseded by the time the project is implemented, this recommendation should also include any future similar plan.

#### **Pre-construction Conditions**

75. The pre-construction conditions do not include any requirement to consult with Auckland Council (Parks).

<sup>&</sup>lt;sup>4</sup> Assessment of Ecological Effects p. 169

- 76. Involvement of Auckland Council (Parks) in the pre-construction phase of work is important to ensure that matters which directly affect access, operational matters and environmental effects at Parks land are appropriately considered prior to design and construction decisions being finalised and the project proceeding to OPW and construction stages.
- 77. Condition 7 (iv) (Management Plans) requires a summary of comments received from Mana Whenua and other stakeholders as required by the relevant management plan condition, along with a summary of where comments have been incorporated or not, and why. However, there is no process outlined to obtain these comments relating to stakeholders, including Auckland Council (Parks).
- 78. Condition 8 (Cultural Advisory Report) requires consultation with Mana Whenua by implication via the invitation to prepare a Cultural Advisory Report. The condition provides Mana Whenua with a minimum of a six-month timeframe to produce the report, prior to the detailed design for a stage of work.
- 79. Consultation is considered to be the appropriate terminology in this case due to the level of potential impacts upon Parks land. The words consult or consultation appears six times in each proposed set of conditions for each section of NoR, concerning:
  - Mana Whenua, concerning the Stakeholder and Communication Management Plan
  - the Construction Noise and Vibration Management Plan where standards cannot be met
  - Auckland Council and the preparation of a Heritage and Archaeology Management Plan.

Consultation and its requirements are already part of the proposed conditions, therefore a requirement to consult with Auckland Council (Parks) is not a departure from conditions relating to other parties or matters, as noted.

80. To provide a requirement for adequate consultation prior to detailed design a condition that requires consultation with Auckland Council (Parks) is recommended.

#### Urban and Landscape Design Management Plan (ULDMP)

81. Condition 9 (b) states:

The objective of the ULDMP is to:

*(i) enable integration of the project's permanent works into the surrounding landscape and urban context; and* 

(ii) ensure that the project manages potential adverse landscape and visual effects as far as practicable and contributes to a quality urban environment.

- 82. The purpose and meaning of the word "manage" in condition 9(B)(ii) is unclear, and may inadvertently dilute the intention to avoid, remedy or mitigate adverse effects.
- 83. Pre-construction condition 6(c)(iii) Outline Plan(s) lists:

Outline Plans shall include any management plan or plans that are relevant to the management of effects of those activities or Stage of Work, which may include: (i) Network Utilities Management Plan;

(ii) Construction Noise and Vibration Management Plan;

(iii) Urban and Landscape Design Management Plan;

- (iv) Heritage and Archaeology Management Plan; and
- (v) Tree Management Plan.

84. Section 176A (3) of the Resource Management Act sets out that an outline plan must show:

(a) the height, shape, and bulk of the public work, project, or work; and

(b) the location on the site of the public work, project, or work; and

(c) the likely finished contour of the site; and

(d) the vehicular access, circulation, and the provision for parking; and

(e) the landscaping proposed; and

(f) any other matters to avoid, remedy, or mitigate any adverse effects on the environment.

- 85. In my opinion, replacing the word "manage" with "avoid, remedy or mitigate" would better give certainty to the intent of an outline plan of works regarding potential landscape and visual effects.
- 86. The term "avoid, remedy or mitigate" is used in other proposed conditions therefore it would be consistent to adopt the term with the UDLMP condition also. It is proposed in the objective of conditions relating to the Construction Environmental Management Plan (CEMP) and the Construction Traffic Management Plan (CTMP).
- 87. With respect to managing effect on Parks land, for consistency, it is recommended that the term "avoid, remedy or mitigate" is also added to the Heritage and Archaeology Management Plan and the Tree Management Plan.

#### **Construction Conditions**

#### Condition 14 - Stakeholder and Communication Management Plan (SCMP)

- 88. As described in this memo, the proposal has the potential to have adverse effects on Park's land and the community regarding temporary and permanent access.
- 89. Condition 14 (SCMP) outlines how stakeholders (including directly affected and adjacent owners and occupiers of land) will be communicated throughout the construction works.
- 90. Consultation with Mana Whenua is required. Consultation with Auckland Council (Parks) is not required in the conditions.
- 91. Condition 14(c) requires any SCMP prepared for a Stage of Work shall be submitted to the council for information ten working days prior to the Start of Construction for a Stage of Work.

If this clause is intended to function as consultation with Auckland Council, then 10 days is not an adequate period of time.

92. In addition, and in conjunction with the recommended pre-construction conditions, a condition is recommended that following consultation, a SCMP is submitted to the council six months prior to the start of construction for a stage of works.

#### Submissions

#### Drury and Districts Rugby Football and Recreation Club

93. The Drury and Districts Rugby Football and Recreation Club have submitted regarding the effects the proposal will have on access to the Drury Domain via Tui Street. The submission:

"seeks a decision that improves access and provision of parking Tui Street, and clearly defines how north and southbound access will be provided to Tui Street."

- 94. The provision of the maximum amount of parking spaces and being able to access Tui Street from both North and South directions are important outcomes to ensure the public space and activities can function effectively.
- 95. The submission point is consistent with the assessment provided in this memo regarding potential effects on access to Drury Reserve.

#### Memo ends



# Memo

26 July 2021

To:Sanjay Bangs, Senior Planner – Plans & PlacesFrom:Paul Crimmins, Senior Specialist – Contamination, Air & Noise

#### Subject: Notice of Requirement: Drury Arterial Network – Air Quality Assessment

- As requested, I have reviewed the application reports and relevant submissions received regarding the Notice of Requirement (NoR) applications by Auckland Transport and Waka Kotahi for the five Drury Arterial Network projects, with respect to potential air quality effects and the requirements of the Resource Management (National Environmental Standards for Air Quality) Regulations 2004 (NES:AQ) and the Auckland Unitary Plan (Operative in Part) (AUP(OP)): Chapter E14 Air Quality.
- 2. My review was requested in response to two submissions received, which raised concerns regarding air quality impacts, particularly relating to construction dust effects. These two submissions relate to NoR D3 (Waihoehoe Road East Upgrade, for the submission received from 26A Fielding Road) and D5 (Öpāheke Road/Ponga Road Upgrade, for the submission received from 223 Öpāheke Road). While NoR applications D3 and D5 and potential effects to these submitters have therefore been the focus of my review, I have also reviewed the potential effects of dust discharges during road construction and exhaust pollutant emissions from the operational future roads more generally.

#### **Reviewer details**

- 3. My full name is Paul Edward Crimmins and I am employed as a Senior Specialist within the Contamination, Air & Noise Team of Auckland Council's Specialist Unit, Resource Consents department.
- 4. I have been employed in this role since a restructure in October 2017 and in a similar Senior Specialist role since February 2013. I have over ten years' experience in air quality assessments (human health and amenity effects). I hold a Master of Science (First Class Honours) in Environmental Science from the University of Auckland (2018), and a BSc (Environmental Science) and BA (Politics) from the University of Auckland (2009). I am a member of the Clean Air Society of Auckland and New Zealand (CASANZ).

#### **Construction dust**

- 5. Section 4.4.5 of the AEE states that 'Suitable dust management measures will be implemented in accordance with the **CEMP** [Construction Environmental Management Plan] for each Project'. Examples of anticipated dust controls are the use of water carts, covered trucks for transporting spoil, and mulching exposed earthworks.
- 6. As detailed by the *Good Practice Guide for Assessing and Managing Dust* (**GPG:Dust**, Ministry for the Environment, 2016), dust is potentially generated by a range of construction activities for the construction and upgrades of roads, including bulk earthworks where exposed surfaces are present and from the movement of construction vehicles. The dust generated from construction activities (largely from the abrasion of aggregates) is predominantly of a larger particle size that is likely to settle out of the atmosphere within tens of metres from the source, and can cause nuisance effects such as soiling surfaces. The GPG:Dust recommends that conditions of consent are imposed for high-risk dust generating activities requiring that dust discharges do not cause 'offensive or objectionable effects'

beyond the site boundaries, and that dust discharges are minimised by adherence to a Management Plan.

- 7. For each of the proposed/amended Drury Arterial Designations (D1-D5), the submission of a CEMP is proposed as a condition. A matter for inclusion within the CEMP is 'methods for controlling dust and the removal of debris and demolition of construction materials from public roads or places'.
- 8. Another condition for D1 (relating to the SH22 upgrade) requires that 'the CEMP shall be prepared having regard to the NZ Transport Agency Guideline for Preparing Environmental and Social Management Plans (April 2014)'. I have reviewed this guidance, and note that it has been supplemented more recently by the Guide to assessing air quality impacts from state highway projects (NZTA, October 2019). Following the risk matrix of this air quality guide, I note that each of the proposed Drury Arterial works projects are not of such scale that they trigger the requirement for a specific Construction Air Quality Management Plan. Instead, this air quality guide recommends that:

For most projects, measures to address construction air quality effects should be addressed in the Construction Environmental and Social Management Plan (CESMP) developed in accordance with the State highway environmental and social responsibility standard. Generic dust and odour management requirements based on the relevant MfE good practice guides [the GPG:Dust] should be incorporated into the CESMP during project implementation.

- 9. I agree with this recommendation and consider that the proposed inclusion of 'standard' dust control measures within the proposed CEMPs shall sufficiently minimise construction dust effects for each of the projects. I consider that with these dust control measures in place, and carefully adhered to throughout the works, the potential adverse effects of construction dust to the two above submitters and occupants of nearby dwellings more generally shall be adequately managed so that, overall, construction dust effects are not likely to be significant.
- 10. The proposed Designation Conditions do not specify a limit for dust effects. The Permitted Activity (PA) Standards for air discharges, AUP(OP) E14.6.1.1, are relevant to the works. I consider these PA Standards shall adequately limit the potential dust effects and do not need to be re-stated as conditions of the Designations. Particularly, PA Standard E14.6.1.1(2) requires that there is 'no offensive or objectionable' dust effects beyond the works boundaries, in accordance with the GPG:Dust's recommended wording for limit conditions. If the submitters, or other neighbours of the works, feel that the measures within any of the CEMPs are not being sufficiently adhered to (or are insufficient) to minimise dust effects for compliance with these relevant Standards, they may raise a complaint during the works which would be investigated and responded to through the Designations' proposed complaint response measures to ensure that compliance with the PA Standards is achieved.
- 11. The potential construction dust effects and suitability of specific proposed management measures within the CEMPs can also be further assessed during the resource consent applications for bulk earthworks, which are noted to be separately required under the AUP(OP) prior to construction.

#### **Operational air discharges (exhaust emissions)**

- 12. The submission from 223 Ōpāheke Road raises concerns regarding 'pollution' from the upgraded Ōpāheke Road, which may include vehicle exhaust emissions.
- 13. The *Guide to assessing air quality impacts from state highway projects* (NZTA, October 2019) details how some significant state highway projects may necessitate specific assessments of operational air quality effects. Having reviewed this air quality guidance, I agree that the proposed Drury Arterial Network upgrades are not of a scale or risk to necessitate such specific assessment.

- 14. I consider that the exhaust emissions from vehicles using the proposed upgraded and new roads are not likely to significantly degrade local air quality such that human health effects are likely to arise as a result of the projects. Based on comparative air quality monitoring data recorded near to similar transport networks, I do not consider that exhaust emissions of vehicles using the new and upgraded Drury Arterials are likely to cause any air pollutant to exceed the NES:AQ Ambient Air Quality Standards at any location.
- 15. Rule E14.4.1(A114) of the AUP(OP) states that the air discharges from the engines of vehicles (both vehicles using the future roads and construction vehicles during the construction phase) are a Permitted Activity without standards, given that exhaust emissions are regulated at a national level:

E14.4.1(A114): Discharges to air from the engines of motor vehicles, or from aircraft, trains, vessels (including boats) and mobile sources not otherwise specified (such as lawnmowers), including those on industrial or trade premises (excluding tunnels) (permitted standards do not apply) [Permitted Activity in all zones].

16. With respect to greenhouse gas emissions from vehicles using the future road, sections 70A and 104E of the RMA specifically prohibit council from making an assessment of climate change effects arising from discharges of contaminants into air. Currently, climate change effects are addressed at the national level as directed by the *Resource Management (Energy & Climate Change) Amendment Act 2004.* These RMA sections are due to be repealed on 31/12/2021, but are still in effect for these NoR applications.

#### Conclusion

17. I consider that air quality effects associated with the proposed Drury Arterial Network NoRs shall be adequately mitigated by the inclusion of the proposed conditions requiring adherence to CEMPs that include construction dust management measures.

# **APPENDIX TWO**

## **SECTION 92 REQUESTS AND RESPONSES**

#### Appendix 2: Section 92 requests and responses

#### Contents:

Further information request (AC)	22 March 2021
Further information response (SGA)	7 April 2021
Additional information request (AC)	25 June 2021
Additional information response (SGA)	6 July 2021

Note: Attachment A: Form 18s attached to Further information response dated 7 April 2021 are as notified, and can be viewed here for each NoR here: <u>https://www.aucklandcouncil.govt.nz/plans-projects-policies-reports-bylaws/our-plans-strategies/unitary-plan/auckland-unitary-plan-modifications/notices-of-requirement-to-designate-land/Pages/default.aspx</u>



22 March 2021

Helen Hicks Supporting Growth Alliance Level 9, 203 Queen Street, Auckland

Issued via email: <u>helen.hicks@supportinggrowth.nz</u>

Dear Helen,

# Request for further information in accordance with section 92 of the Resource Management Act 1991

Notices of requirement:

Drury Arterial Network:

- Project D1: Alteration to Designation 6707 State Highway 22 Upgrade (NZTA)
- Project D2: Jesmond to Waihoehoe West FTN Upgrade (Auckland Transport)
- Project D3: Waihoehoe Road East Upgrade (Auckland Transport)
- Project D4: Ōpāheke North-South FTN Arterial (Auckland Transport)

We are writing with respect to the notices of requirement lodged for the projects described above.

After completing a preliminary assessment of documents lodged for the notices of requirement, we consider that further information is required to enable an adequate analysis of the proposals, their effects on the environment and the way in which any adverse effects on the environment may be mitigated. Provision of this further information is also sought to ensure potential submitters are able to adequately assess the extent to which the notices of requirement and associated environmental effects will affect their interests.

The information requested below will also enable the council to undertake a full and proper assessment of the notices of requirement and provide recommendations on each proposal.

Under section 92 of the Resource Management Act 1991 (RMA), we request the following further information:

#### (1) Planning and general matters

- 1. What will be the council's regulatory role in ensuring that the following management plans achieve their stated objectives of avoiding, remedying or mitigating adverse environmental effects associated with proposed Project construction works if they are only being provided to the council for information instead of certification through submittal with an Outline Plan pursuant to s176A of the RMA (as per Project's proposed management plan conditions, noting that other management plan conditions put forward to address construction effects provide for certification by the council, such as the Project's Construction Noise and Vibration Management Plan conditions) (**Project-wide**):
  - Construction Environmental Management Plan (CEMP)
  - Construction Traffic Management Plan (CTMP)

<u>Explanation</u>: Certification of management plans which address project construction effects (including the certification of CEMPs and CTMPs) is consistent with conditions which have been approved over recent years for Auckland Transport (AT) and Waka Kotahi New Zealand Transport Agency (WKNZTA) designations. When responding to this further information request, and if these requiring authorities are still of the view that CEMPs and CTMPs for the Project should be provided for information only to the council, it would be useful to understand the reasons for adopting this approach which is inconsistent with conditions approved for recent AT and WKNZTA designations.

Section 176A(3)(f) of the RMA requires an Outline Plan to show (amongst other specific matters) "any other matters to avoid, remedy, or mitigate any adverse effects on the environment". As the stated objectives of the Project's proposed CEMP and CTMP conditions are to avoid, remedy or mitigate adverse environmental effects associated with proposed Project construction works, submittal of these management plans with the corresponding outline plans would be required under section 176A(3)(f) of the RMA, noting that the Project's proposed conditions exclude provision of these plans with future Project Outline Plans.

Sections 176A(1) and 176A(4) of the RMA enables the council in it's regulatory role to request that the requiring authority make changes to the Outline Plan, and this would not be possible for certification purposes in relation to the Project CEMPs and CTMPs if they are not provided with the Project Outlines Plan and are instead submitted to the council for information only.

Certification of the Project CEMPs and CTMPs to confirm they achieve their stated objectives of avoiding, remedying or mitigating adverse environmental effects associated with proposed Project construction works would also be supported by the need to ensure such effects are appropriately managed both within the existing environment, which is predominantly rural in nature, and likely future environment which is anticipated to reflect a mix of urban residential and business land uses, in accordance with the current future urban zoning and indicative future land uses identified in the Drury-Opaheke Structure Plan (the need to manage construction effects within the likely future receiving environment is particularly relevant to the proposed Project works as anticipated construction commencement dates are identified as being later this decade, and this accords with the15-20 year lapse periods sought for the Auckland Transport notices of requirement).

- 2. The AEEs submitted for each notice of requirement (NoR) state that adverse construction effects on affected communities will be mitigated by ensuring the public and stakeholders (including directly affected and adjacent owners and occupiers of land) are communicated with throughout construction works by implementing Stakeholder and Communication Management Plans, and these communications will need to address, amongst other matters:
  - determining adequate notice periods for the commencement of construction activities and works that affect access to properties; and

• informing parties of the expected timing, duration and staging of works and regular updating of progress.

It is also noted that the measures listed at the end of each NoR AEE for managing adverse Project effects on property, land use and business include:

- Methods to regularly communicate with the community, stakeholders and land owners/occupiers during construction, including timeframes.
- Links to other communication methods in other management plans

Please confirm how the Stakeholder and Communication Management Plan conditions proposed for each NoR will achieve the aforementioned communication outcomes and outlined in the submitted NoR AEEs, noting that condition 14(b)(v), which is the same for each NoR, only provides for *"methods to communicate the proposed hours of construction activities outside of normal working hours and on weekends and public holidays, to surrounding businesses and residential communities"* (also noted that the aforementioned measures for managing adverse Project effects on property, land use and business appear to be absent from the Stakeholder and Communication Management Plan conditions proposed for each NoR, with the intention being to include these measures in these conditions (as per statement preceding table summarising measures at the end of each NoR AEE)) (**Project-wide**).

<u>Explanation</u>: Stakeholder and Communication Management Plan conditions which have been approved over recent years for Auckland Transport (AT) and Waka Kotahi New Zealand Transport Agency (WKNZTA) designations specifically provide for methods to communicate and consult with affected communities throughout construction works, but this appears to be absent from the Stakeholder and Communication Management Plan conditions proposed for each NoR. As the AEEs submitted for each NoR states that adverse construction effects on affected communities will be mitigated by ensuring they are communicated with throughout construction works, this should be stated in the Stakeholder and Communication Management Plan conditions proposed for each NoR, as has been the case in relation to Stakeholder and Communication Management Plan conditions approved over recent years for Auckland Transport (AT) and Waka Kotahi New Zealand Transport Agency (WKNZTA) designations (as stated above, noted that the NoR AEEs also specify communication methods, but these appear to be absent from the proposed NoR Stakeholder and Communication Si.

- 3. In relation to site compounds, construction yards (laydown areas) and bridge construction areas shown on the Project's indicative design drawings (**Project-wide**):
  - a. Please clarify the anticipated effects on existing buildings located within the footprint of these construction works areas.
  - b. Please explain what amenity-related effects are anticipated on occupied buildings proximate to these construction works areas, particularly in relation to visual, noise and vibration effects. Please also explain what mitigation measures are proposed, and how these are reflected in the proposed conditions for each designation which seek to address construction effects.

<u>Explanation</u>: The AEE and indicative design drawings identify site compounds, construction yards (laydown areas) and bridge construction areas in various locations throughout the Project's spatial footprint. Further commentary is sought on the noise, vibration and visual effects of construction on owners and occupiers in the vicinity of these construction works areas.

4. Please provide further information to supplement the Project feedback summaries provided for the following groups, stakeholders and affected landowners who were consulted and engaged on the Project which is sought to better understand how this feedback informed the design and proposed designation boundaries for individual NoRs to avoid, remedy or mitigate adverse effects of the Project on their interests (**Project-wide**):

- a. Mana Whenua groups Ngāti Tamaoho, Ngāi Tai Ki Tamaki, Te Ākitai Waiohua and Ngāti Te Ata Waiohua
- b. KiwiRail
- c. Heritage New Zealand Pouhere Taonga
- d. Ministry of Education
- e. Department of Conservation
- f. Fire and Emergency New Zealand
- g. Network Utilities providers
- h. Developers
- i. Landowners and community

Explanation: Summaries of feedback received from the above groups, stakeholders and affected landowners during consultation and engagement on the projects have been referenced in Part C and Appendix A of the Project AEE in relation to the design of the Project, assessment of alternatives and avoiding, remedying or mitigating adverse Project effects. To assist the council and potential submitters better understand how the feedback provided by groups, stakeholders and affected landowners was used to address adverse Project effects on their interests, further information is sought which confirms how this feedback informed the design and proposed designation boundaries for individual NoRs. For example, page 49 of the Project's assessment of alternatives makes reference to this in relation to discussions had with stakeholders and affected landowners, although it is not clear from the assessment how the resulting Project design refinements informed selection of the Project's preferred options. Also, Part C of the Project AEE (page 58) states that in relation to those parts of the Project covered by NoR D1-NoR D4, "...there were adjustments to the proposed designation boundary and opportunities, including identification of valued trees and private property adjustments were identified, to address landscape and visual amenity at detailed design stage." Again, it is not clear from the Project's assessment of alternatives how the resulting Project design refinements informed selection of the Project's preferred options.

Furthermore, in order to adequately assess specific concerns raised by groups, stakeholders and affected landowners regarding the Project's environmental effects, it is requested that further information be provided which expands upon these concerns where stated in the corresponding feedback summaries, noting that this information will also assist in ensuring the Project's cultural effects can be adequately assessed in the absence of cultural value assessments from the Mana Whenua groups with an interest in the Project area.

#### (2) Transport

5. Please demonstrate that an intersection that complies with relevant standards and guidelines can be formed within the proposed designation and/or existing legal road boundaries, between Drury Hills Road and Waihoehoe Road (**NoR D3**).

<u>Explanation</u>: Drawing SGA-DRG-STH-004-CI-4103 does not include an appropriate tie in to Drury Hills Road, as shown in Figure 10. We consider that NoR: D3 should demonstrate an appropriate design for the intersection can be accommodated within the proposed designation boundary and/or the existing legal road boundary.



Figure 2: Intersection of Drury Hills Road and Waihoehoe Road, from drawing SGA-DRG-STH-004-CI-4103

 Please provide further detail on the proposed closure of the Waihoehoe/Flanagan intersection, including timing, co-ordination with any other works needed to maintain access to Flanagan Road, and consultation with affected parties. Alternatively, if the closure of the intersection is not proposed as part of the designation, drawing SGA-DRG-STH-04-CI-3101 should be updated (NoR D3).

<u>Explanation:</u> Drawing SGA-DRG-STH-04-CI-3101 identifies that the intersection between Waihoehoe Road and Flanagan Road will be closed and that "CONNECTION WITH FLANAGAN ROAD AND PROPERTY ACCESS TO BE DEVELOPED WITH FUTURE NZUP PROJECT"

Further, Table 7-15 of the Assessment of Transport Effects states that

"The Flannagan Road intersection with Waihoehoe Road West is expected to be closed through NZUP as a result of the new Drury Central Rail station and park and ride facilities."

In our view NoR D2 should not include the closure of the Flanagan Road intersection, as currently shown in Drawing SGA-DRG-STH-04-CI-3101. If the closure of the intersection proceeds works under NZUP, this affect access to the future rail station and existing properties on Flanagan Road, noting there is currently no alternative access for Flanagan Road.

 Please provide further detail on construction traffic effects upon the transport network should the Jesmond Road and Bremner Road sections of NoR D2 be constructed in parallel including how this will be addressed in the recommended construction traffic management plan condition (NoR D2).

<u>Explanation:</u> Section 5.2 of the Assessment of Transport Effects identifies the methodology used to assess the potential construction traffic effects, including consideration of any works that should not occur at the same time. The subsequent sections of the report do not identify any works that should not occur at the same time. It is unclear whether the author considers that all sections of all corridors could be constructed in parallel. While NoR D2 is assessed in sections, there is no detail on whether NoR D2 is likely constructed in sections, or as a single corridor of works. Should the Jesmond Road and Bremner Road sections be constructed in parallel, there

may be significant effects on access as there are no alternative corridors to access existing and future development within the Auranga Precinct.

8. Please provide further assessment of the proposed realignment of Tui Street, including safety and access effects. Please comment on what, if any, alternatives have been considered to maintain access to properties on Tui Street (**NoR D2**).

<u>Explanation:</u> Drawing SGA-DRG-STH-04-CI-3101 shows the realignment of Tui Street, to form a new intersection with Great South Road, as shown in Figure 11 above. We consider that the proximity of the proposed intersection with the upgraded Great South Road/Waihoehoe Road intersection is likely to create safety issues for drivers turning right into and out of Tui Street. Please provide further assessment of the proposed realignment of Tui Street, including safety and access effects, and comment on what means to mitigate potential safety effects were considered (such as an alternative access to the north of the Drury Rugby Clubrooms).

9. Please demonstrate that an intersection that complies with relevant standards and guidelines can be formed within the proposed designation and/or existing legal road boundaries, between Ponga Road and Jack Paterson Road. This should include an assessment of sight distances, management of the interface between a rural and urban road environment, and accommodation of vehicle tracking (NoR D5).

<u>Explanation:</u> Drawing SGA-DRG-STH-04-CI-8102 does not include an appropriate tie in between NoR D5 and the Ponga Road/Jack Paterson Road intersection, as shown in Figure 13. We consider that NoR D5 should demonstrate than an appropriate design for the intersection can be accommodated within the proposed designation boundary and/or the existing legal road boundary. The design should demonstrate that safe intersection sight distances can be met, that the interface between a rural and urban road environment is appropriately managed, and appropriate vehicle tracking movements can be accommodated.

10. Please confirm whether the arrangement of the Hunua Road/Croskery Road intersection, as assumed in the traffic model, can be accommodated within the existing legal road boundaries and/or NoR D4 boundary. Further, please confirm the timing of the alteration in intersection form (conversion to a roundabout) (**NoR D4**).

<u>Explanation:</u> In the traffic model, the Hunua Road/Croskery Road intersection is assumed to be a roundabout, in both the future Do Minimum and NoR SATURN models. Clarification is required on

- is the change in layout in response to NOR D4 or considered to be a separate business as usual project
- what are the implications if the intersection is not altered prior to implementing NOR D4

whether any localised widening is required and whether it should be included in the NOR D4 designation.

11. Please explain what effects on the transport network may be under or over-stated in the NoR due to the difference between the traffic model and the NoR design for the Opāheke N-S arterial intersections with Walker Road and Ponga Road (NoR D4).

<u>Explanation:</u> In the traffic model, the Ōpāheke N-S arterial intersections with Walker Road and Ponga Road are assumed to be signalised intersections. However, the designation layout includes roundabouts at both intersections. While we appreciate that the detail around intersection design and control will be dealt with through the design phase, the traffic modelling includes a sizeable delay at the Ponga Road intersection (more than 3 minutes).

Our concern here isn't related to the potential footprint at these particular intersections, as a roundabout presents a conservative approach, but the footprint about the upstream and downstream signalised intersections may alter, as the level of delay included in the traffic model may be pushing demand away from the corridor and onto alternative routes. Some feedback on possible impacts to the NOR D4 designation is worth teasing out should modelled constraints (high delays along the route) be reduced.

12. Please detail the extent to which documents lodged for NoR D4 will be updated to confirm the proposed closure of the Sutton Road at-grade rail crossing, with the traffic model used to inform the supporting transport assessment placing particular importance on the Ōpāheke N-S arterial being protected to allow for this network change (**NoR D4**).

<u>Explanation:</u> The SATURN traffic model assumes that Sutton Road is closed when the Ōpāheke N-S arterial is operational. We support the closing of this level rail crossing, noting that it presents a safer outcome and aligns with the Vision Zero safety strategy, but highlight the need for this assumption to be addressed in the AEE for NoR D4 and proposed designation conditions, noting that the closure of this connection places additional importance on adjacent sections of the NOR D4 corridor being protected to allow for this network change.

13. Please provide clarification on whether turning lanes and/or intersection improvements along the urban section of Ōpāheke Road may be required due to the increase in vehicle movements resulting from (**NoR D5**).

<u>Explanation:</u> The traffic modelling suggests predicts a significant increase in traffic on Ōpāheke Road into the future. For example, the base traffic model assumes some 150 vehicles northbound about Boundary Road, with this predicted to increase to some 750 vehicles per hour. While the proposed designation includes several vehicle crossings, where localised works are required, we ask for clarification on the extent to which turning lanes and localised intersection improvements have been captured within the analysis. For example, right turning storage space will likely be required to ensure right turning vehicles can stack safely based on the increased demand predicted along this route.

#### (3) Noise and vibration

Construction noise and vibration (Project-wide unless otherwise stated)

- 14. The preamble to Table 4-1 of the CA notes that the long term construction noise limits of the AUP have been adopted but the night time levels reported in Table 4-1 do not include the described -5dB correction. Please clarify why this is the case.
- 15. Please explain whether the exceptions to construction noise outlined in E25.6.29(3) (page 10 of the CA) apply to the Project?

<u>Explanation:</u> Page 10 of the CA discusses Rule E25.6.29(3) of the Auckland unitary Plan – Operative in Part (AUP) and identifies situations where the AUP construction noise levels between 7am and 10pm do not apply. These include:

(a) ...

(b) Because the nature of the works and the proximity of the receivers the noise generated cannot practicably be made to comply ... or

(c) for planned works, a copy of the works access permit issued by Auckland Transport or approval from the NZTA is provide to the Council five days prior to work commencing; or

(d) for planned works where the works will take more than 8 hours to completed a construction noise and vibration management plan is provided to the Council no less than five days prior to work commencing ...

Could the author of the CA please comment on how the above three points apply to the Project? Is the Project required to comply with the AUP limits?

16. Please explain what thought has been given to protect construction of the road corridors against reverse sensitivity effects arising from future development.

<u>Explanation:</u> In the last paragraph of the summary to the Assessment Methodology (Section 5) the CA notes that "Construction will occur several years in the future. Therefore, receivers may have changed by then, with new receivers in the vicinity due to increased development. Construction noise and vibration effects will need to be reassessed at the time of construction".

While we understand this to be a practical solution to address the unknown, this does not appear to fulfil the purpose of the designation, being route protection for the local arterial roads. If the future reassessments result in significant adverse effects, could this compromise the project through reverse sensitivity?

17. Please elaborate on the potential effects of construction works at night, particularly in relation to bridge demolition and construction, and noise from machinery (millers, trucks and pavers) operating on existing roads.

<u>Explanation:</u> Section 5.1 provides commentary on activities and duration. It raises night works, which may include the noisiest activity of pavement construction. Any night work has the potential to result in the largest effects on neighbours and is touched on in Section 5.6.6. For previous projects, bridge demolition and construction were often undertaken at night, both of which require major items of plant and occur for significant durations. Likewise, working on existing roads, of which most of the designations relate to, often requires night works with the use of noisy machinery including millers, trucks and pavers. Given the large machinery often required at night, the potential for adverse effects and size and resources available to the design team, could the potential effects of night works be significantly elaborated upon?

18. Please assess the construction noise effects arising from night time works.

<u>Explanation</u>: Table 5-4 of the CA provides an assessment of day time effects from various levels of construction noise and is used throughout the CA as a basis for determining effects. Given the expectation of night time works, could some form of assessing the resulting effects be provided?

19. Please provide noise data for the large items of plant identified in Table 6.1 of the CA, including mobile concrete pumps and trucks, mobile cranes used for bridge construction, graders and kerb machines.

<u>Explanation</u> Table 5.1 of the CA provides noise data from some of the plant considered in the analysis. Table 6.1 goes on to identify other large items of plant not considered, including mobile concrete pumps and truck, mobile cranes used for bridge construction, graders and kerb machines. Could noise data please be provided for this additional plant?

20. Please clarify whether the plant identified in Table 5.1 of the CA is a complete list, or if additional plant will be required.

<u>Explanation</u>: Other, noisy plant often required for road building includes motor scrapers, millers, concrete saws and breakers.

- 21. Please explain what type of piling is expected in construction of the bridges. Given that proposed bridges are often over streams, please clarify whether piling require driving or casings to be vibrated in or out. If so, does the assessment allow for this?
- 22. Please check and confirm the construction noise anticipated from the plate compactor

<u>Explanation</u>: Throughout the CA, it is the plate compactor that results in the largest effects. Table 5.1 reports this as one of the noisiest pieces of plant anticipated for construction with a sound power level of 110dBA. Based on field measurements of handheld plate compactors undertaken by Hegley Acoustics, this level appears high.

23. Please clarify whether setback distances from plant are required for night time construction.

<u>Explanation</u>: Tables 5-1 and 5-2 give the respective setback distances from individual and groups of plant to comply with the day time limit of 70dB LAeq. Given night time works are anticipated, is a similar setback distance required for night time?

24. Please comment on whether the requirements of Waka Kotahi (*Waka Kotahi State highway construction and maintenance noise and vibration guide (version 1.1, 2019)* referenced in Condition 20 to NoR D1 should be included in the appendices to the conditions? (**NoR D1**)

<u>Explanation:</u> Condition 20 to NoR D1 requires the CNVMP to be undertaken in accordance with Waka Kotahi State highway construction and maintenance noise and vibration guide (version 1.1, 2019), but does not make this document available to view within the conditions.

- 25. Please explain why the requirements of the Schedules in the CA (Section 5.6.2) are different to those of the CNVMP (Section 5.6.1).
- 26. Please explain whether SGA has considered developing a set of guidelines for the relocation of neighbours during times of high noise at this stage of the project to provide an understanding of how this is anticipated to work.

<u>Explanation</u>: In 5.6.3, the CA describes the hierarchy of noise mitigation measures before going on to note the limitations of relocating neighbours. Section 5.6.4 is the comparable vibration section.

- 27. Please expand on the noise and vibration effects associated with demolition in any of the sections of the Project. This is not discussed in the construction methodology within the CA or the AEE.
- 28. Please expand the assessment of construction noise effects within the CA to consider the following:
  - a. The noise levels that each property predicted to more than 70dB LAeq was to receive. For instance, Section 6.2.1.2 says that with mitigation the highest levels of noise would be 75 80dB LAeq. It is not clear however, whether this level applies to all 22 properties or whether some are exposed to lower levels.
  - b. The addresses of the properties that are predicted to receive over the 70dB LAeq adopted limit. This is requested as it will aid with determining which properties should be considered for notification, and which is discussed further below:
  - c. When assessing effects of the various levels, it would be useful to understand the duration of such levels. The CA explains that construction noise will vary with worst case levels expected for around three days. However, given that the construction periods of the various NoRs are up to four years, a more detailed investigation on the durations is requested.
  - d. A discussion on expected night-time levels and durations is requested (crossreference with item 13 which also seeks similar information)
  - e. The assessment provided is in terms of LAeq. Why has  $L_{AFmax}$  been omitted? If it has been omitted from the assessment, should the  $L_{AFmax}$  form part of the conditions?

<u>Explanation:</u> The sections relevant to each NoR on Construction Noise Effects are confined to reporting the highest day time level to the most affected property/ properties and the number of properties that can expect to receive day time levels above 70dB LAeq. For assessment, it would be useful to understand the above.

29. Please explain how significant vibration effects that exceed the damage protection threshold of DIN 4150 would be avoided, remedied or mitigated by the project, and who would undertake this.

<u>Explanation:</u> Throughout the NoRs, there are 83 of sites where vibration is reported to exceed the damage protection threshold of DIN 4150. The CA advises pre and ongoing monitoring of such sites but offers no view on whether such damage is an acceptable outcome for the project and comment on this adverse effect is requested. Comment is also requested on who would remediate any damage. While it is expected that much of this

would be addressed through the CNVMP, it would be useful if the CA at least offered guidance on how any serious effects would be avoided, remedied or mitigated.

- 30. Please clarify the approximate durations where vibration is anticipated to exceed the amenity criteria levels of DIN 4150.
- 31. Please identify all buildings predicted to be exposed to vibration levels exceeding the amenity criteria of DIN 4150, and the duration that these receivers would be exposed to vibration exceeding these criteria.

<u>Explanation to 25 & 26:</u> In addition to the buildings predicted to receive vibration levels in exceedance of DIN 4150, there are a number of additional buildings that are predicted to be exposed to vibration levels that exceed the amenity criteria.

32. Please explain whether the use of construction yards across the project requires consideration from a noise and vibration perspective.

Operational noise and vibration (Project-wide)

- 33. Please expand upon the statement in Section 4.1.1 of the CA that commercial and industrial building do not fall within the definition of a Protected Premises and Facility (PPF) as described by NZS 6806. It is our understanding that section 1.4 of NZS 6806<sup>1</sup> neither includes such uses nor excludes such uses.
- 34. Please clarify whether consideration needs to be given to controlling road traffic noise on future residential areas to levels considered appropriate for residential amenity. Please explain why the Operational Noise Assessment ('**ONA**') assessment is limited to existing and consented PPF's under NZD 6806, given the limitation of these standards in addressing a changing environment.

Explanation: The ONA has included existing PPFs and those with building consent but which are yet to be built but excludes are all future properties. It is recognised that this is the approach described by NZS 6806. However, most roading projects that NZS 6806 relates to are in either a rural environment or a built up area where the potential for future dwellings is limited. The proposal differs in that the purpose of the intended roads is to facilitate large numbers of new residential dwellings. This being the case, does consideration need to be given to controlling road traffic noise to future residential areas to levels that are considered appropriate for residential amenity? Essentially, is the Project creating a problem for someone else to fix as suggested by section 5.4?

In relation to the above point, Auckland Council Practice Note RC 3.2.23 describes assessing noise to sites based in their development potential as described by the AUP. While the practice note confines itself to NZS 6802 and resource consent applications, please explain whether you consider this approach is appropriate for the Project?

- 35. Please explain whether consideration has been given to achieving the BPO described in s16. Are there areas of the Project where mitigation could easily and effectively be installed to the benefit to PPFs regardless of the level before such mitigation?
- 36. Please explain the rationale underpinning the timeframe of 2048 is used as a design year in Section 4.1.3.

<u>Explanation</u>: In relation to the design year, Section 4.1.3 makes the point that the opening year for the project is yet to be confirmed before going on to describe why 2048 was selected. Is the SGA able to confirm that 2048 is generally in accordance with the requirement of NZS 6806 for it to be 10 - 20 years after the completion of a road

37. Please provide further commentary on the risk that traffic flows exceed those anticipated due to some road alignments not being constructed, and whether the effects associated with these risks could lead to a different conclusion being reached in respect of designation the project.

<sup>&</sup>lt;sup>1</sup> NZS 6806: 2010 Acoustics – Road-traffic noise – New and altered roads

<u>Explanation:</u> The ONA notes that the design year does not represent the highest possible traffic flows which, it explains, might eventuate should some of the roads not be constructed. Is the author able to provide some commentary on the risk that any realistic alternatives pose to the Project? Are there scenarios where traffic flows/ noise levels would increase significantly to the point that a different conclusion would be reached with respect to designating the Project

- 38. In relation to comparing the noise effects against the Do-nothing and Do-minimum scenarios/baselines used for the ONA:
  - a. Please justify the use of Do-nothing flows as a baseline for the operational noise effects assessment, given that the Do-nothing noise levels are based on full residential development of the Future Urban area, which the ONA identifies as not being possible without the Project.
  - b. Please clarify the difference in traffic flows between the Do-nothing and Dominimum scenarios.
  - c. Please explain whether the calculation method used for the Do-nothing noise levels lead to any issues with comparing the Do-minimum levels, which the assessment relies upon.
  - d. Please explain why the analysis methodology explained in Section 5.1.1 of the ONA does not apply to interrupted vehicle flows, and how this methodology addresses intersections, which introduce interrupted flows.
  - e. Table 5-2 demonstrates the accuracy of the modelling through a comparison of a measured level of the existing noise at 116 Waihoehoe Road with a predicted level of road traffic noise at the same point. The conclusion is that the difference of 0.6dB confirms the accuracy of the model. Section 6.1.3 discusses the same measurement but describes the dominant sounds as being birdsong and farm animals with road traffic noise being audible at a distance. Did road traffic noise control the measurement making it a good basis for calibrating the noise model?

<u>Explanation:</u> NZS 6806 describes the Do-nothing scenario as the predicted noise levels at design year assuming the Project did not go ahead. As Section 4.1.4 explains, this assumes full growth of the surrounding area (for which the Project is intended to facilitate). Does this mean that the Do-nothing flows are the same as the Do-minimum flows?

Based on the answer to the above being yes, the ONA goes on to point out that the Donothing flows could not occur as the existing roads could not accommodate that volume of traffic before confirming that the reported do- nothing noise levels are therefore not a feasible option. However, the predicted Do-nothing levels are then used as the basis of the analysis. In simple terms, the use of the Do-nothing noise levels by NZS 6806 is to allow a noise level comparison at a set point in time with and without the Project to highlight its effects. In this instance, this does not appear to be possible as the Do-nothing noise levels are based on the full residential development, which cannot occur without the Project. As such, it would appear that the differences between the Do-nothing and the Do-minimum are limited to road width, traffic speed and road surface. The anticipated change in traffic flow resulting from the upgraded road network (which is the aim of the Project) is not addressed by the analysis. Is this a correct interpretation of the assessment and if so, can it be justified?

- 39. Table 5-2 demonstrates the accuracy of the modelling through a comparison of a measured level of the existing noise at 116 Waihoehoe Road with a predicted level of road traffic noise at the same point. The conclusion is that the difference of 0.6dB confirms the accuracy of the model. Section 6.1.3 discusses the same measurement but describes the dominant sounds as being birdsong and farm animals with road traffic noise being audible at a distance. Did road traffic noise control the measurement making it a good basis for calibrating the noise model?
- 40. Has the applicant considered providing a conclusion on the existing noise environment for each of the NoRs?

#### (4) Urban design and Landscape and visual effects

AV1. The proposed Urban Landscape Design Management Plan conditions appear to be quite generic, and do not take into account the place-based recommendations made in the Urban Design and Form Effects and Assessment of Landscape and Visual Effects. Further consideration will need to be given to these matters later in the NoR process (**Project-wide**).

#### (5) Arboriculture

41. Please confirm whether the proposed replanting will include a calculation for replacing the ecosystem services including sequestered carbon loss that will result from the proposed tree removals (**Project-wide**).

<u>Explanation</u>: While the Applicant has offered to provide 'mitigation' for the proposed tree removals, by definition, mitigation acknowledges that there is a lasting negative effect, and it is preferred that an approach which remedies the impact of tree removals is adopted, where the remedial planting accounts for lost future environmental benefits, including the eco-system services of soil / erosion protection, storm-water reduction, wildlife habitat, and sequestered carbon as outlined in the Applicant's tree values checklist.

In consideration of the ecosystem services provided by the trees proposed to be removed for these designations, and specifically carbon sequestration, the loss will also require appropriate remedial planting to achieve the stated objective of central government to be 'carbon neutral' by 2050 and also to align with the sustainability goals of the Auckland Council's 'Low Carbon Strategic Action Plan'.

In regards to carbon sequestration, the remedial planting needs to match or exceed the value of total stored carbon which would have been achieved by the existing tree asset at the end of the forecast period. In this instance the forecasted carbon sequestration value is for 30 years, which was chosen as this is a realistic average life span for the trees proposed for removal, and 2050 is the goal that has been set by the government for carbon neutrality under the Climate Change Response (Zero Carbon) Amendment Act.

The carbon calculation can be achieved by using the i-Tree Development Team, 2020 forecasting tool to estimate the lost future benefits arising from the proposed tree removals.

The remedial planting will need to achieve this same value of stored carbon by 2050 if carbon neutrality is to be achieved, and the actual effects of tree removal are to be addressed in a sustainable fashion. Please refer to this link provided for your assistance https://www.itreetools.org/

#### (6) Heritage

42. Please explain how the discovery and subsequent management of non-Māori artefacts found during the development of the arterial network will be undertaken, particularly in relation to the redevelopment of bridges over the Ngākoroa and Hingaia streams (**Project-wide**).

<u>Explanation</u>: The potential for finding, and subsequent management of, non-Māori artefacts found during the development of the arterial network, should be addressed in the AEE. Matters that should be considered include conservation treatment (where needed) and eventual ownership or intended repository or display of items recovered.

In relation to NoR D2, the proposed transport corridor crosses the Ngākoroa and Hingaia streams and will involve demolition and replacement of the existing bridges.

The existing Ngākoroa bridge occupies the site of a series of earlier bridges dating back to (at least) Runcimans bridge of the 1850s. The bridge site is recorded as R12\_1171. The effects on this site are not specifically addressed in the historic heritage AEE. They

will potentially include modification or destruction of structural elements of earlier bridges or abutments and of earlier road/track approaches, both of which exist beneath the existing bridge.

There is also potential for assemblages of artefacts (including waterlogged organic materials) lost or dropped from the bridge to be present in stream bed deposits at this site and that of the Hingaia Stream bridge (R12\_1152). Both bridges were extensively used during the New Zealand Wars. The Ngākoroa Stream bridge is close to the site of the Commissariat Redoubt and wharves, Runciman's homestead and wharf (which was also used to ship coal from Drury) and a Tauranga waka (Māori canoe landing site).

We consider that the effects on the Ngākoroa and Hingaia bridge sites including potential artefact finds and how they will be managed are not fully addressed in the application.

The D2 and D5 NoRs are adjacent to or within the extent of cemeteries (St Johns Church graveyard – D2; Papakura Cemetery – D5). While it would appear unlikely that unmarked or unrecorded graves will be impacted, this possibility should be addressed since it is not uncommon in historic cemeteries to find unrecorded burials such as pauper graves in unexpected locations.

43. Please explain how the discovery of graves will be managed (NoR D2 and D5).

<u>Explanation</u>: The D2 and D5 NoRs are adjacent to or within the extent of cemeteries (St Johns Church graveyard – D2; Papakura Cemetery – D5). While it would appear unlikely that unmarked or unrecorded graves will be impacted, this possibility should be addressed since it is not uncommon in historic cemeteries to find unrecorded burials such as pauper graves in unexpected locations

The discovery and disinterment of burials would potentially have an impact on affected persons, particularly descendants of the individuals interred. This community of interest may include New Zealanders of pākehā or Māori descent, and/or persons resident overseas.

In my opinion, the potential effects of the discovery of graves and how they will be managed are not fully addressed in the application and would be of interest to persons who may be affected. For example, it may be appropriate to address identification and reinterment of disinterred individuals, should graves be found.

44. Please identify the extent of vibration effects on scheduled historic heritage places, and in particular the St Johns Church graveyard and also Papakura Cemetery (**NoR D2 and D5**).

<u>Explanation</u>: Vibration effects on the church are briefly addressed and indicate that the thresholds for damage may be exceeded (p.46) and that there is the potential for 'cosmetic damage' to buildings such as cracking. This is a matter of concern. St Johns Church is a timber framed and clad building. The structure itself is not in the same risk category as an unreinforced masonry building. However the building has historic stained glass windows (see photo of one example). These are potentially made of very thin and brittle glass, in colours or patterns that are difficult or impossible to replace. The associated graveyard contains multiple unreinforced stone or masonry grave markers including tablets and obelisks (see photos) including some from the New Zealand Wars of the 1860s. Some of these are very close to the existing road and are potentially at significant risk of damage from excessive construction vibration.

I consider cracking of windows, or cracking, collapse or subsidence of grave markers, to be modification of features/fabric of a scheduled heritage place rather than cosmetic damage. I consider that these effects have not been adequately addressed in the vibration report and application, and that these potential effects should be avoided to the extent possible rather than just monitored to determine if damage was pre-existing.

Further information is required to better understand the effects on these identified historic heritage places.

#### (7) Parks Planning

- 45. In relation to NoR D1, please provide an assessment detailing it's effects on the blue-green network in the Drury-Opaheke Structure Plan and the proposed future delivery of a greenway connection along the Ngakaroa Esplanade (**NoR D1**).
- 46. In relation to NoR D2, please provide an assessment detailing it's effects on the blue-green network in the Drury-Opaheke Structure Plan and the proposed future delivery of a greenway connection along the Hingaia stream esplanade reserve (**NoR D2**).
- 47. In relation to NoR D5, please provide an assessment detailing it's effects on access to the proposed Opaheke Park shown in the Bellfield Masterplan and Opaheke park concept plan (included as **Appendix 1** to this letter) and how this will be provided for during and after project construction works are completed, particularly in relation to the finished ground levels for the widened Opaheke Road corridor and proposed new bridge over Slippery Creek. For example, how will these finished ground levels affect the feasibility of proposed carpark and pedestrian access links into Opaheke Park from Opaheke Road, as shown on the concept plan? (NoR D5).

You must provide this information within 15 working days (before 14 April 2021). If you are unable to provide the information within 15 working days, then please contact me so that an alternative timeframe can be mutually agreed.

If you do not respond within 15 working days, refuse to provide the information or do not meet an agreed alternative timeframe between the council and yourself, this application must be publicly notified as required by section 95C of the Resource Management Act 1991.

In accordance with the Resource Management Act, processing of your notice of requirement will remain on hold until the indicated date, pending your response to this request. Please note that the processing clock will stop as this is the first request for additional information.

If you have any queries regarding the above, please contact Nicholas Lau on 021 897 429 | <u>nicholas.lau@aucklandcouncil.govt.nz</u>, or Sanjay Bangs at 021 619 327 | <u>Sanjay.bangs@aucklandcouncil.govt.nz</u>.

Yours sincerely,

Insert signature

Ink

Nicholas Lau, Senior Policy Planner, Central and South Planning

Sanjay Bangs, Policy Planner, Central and South Planning



SURFACEDESIGN INC 12 Decatur Street San Francisco, CA 94103 415.621.5522 P

100 m

SURFACEDESIGN, INC 24th July 2018

# **OPAHEKE PARK**

OPAHEKE CONCEPT PLAN 24th July 2018

# Park Amenities Key

- Great Lawn
   Dog Run
   Bike Park
   Beach
   Kids Nature Play
- 6 Flying Fox
  7 Hammock/Sling Garden
  6 Climbing Wall

- Embankment Stide
   Rolling Meadows
   High Point Promontory
   Picnic Tables & BBQ
   Picnic Tables & BBQ
   Benches
   Fitness Stations
   Enches
   Distance Track & km Markers
   Central Boardwalk
   Central Boardwalk
   Ucokout Tower
   Evotoef Walk











7 April 2021

Te Tupu Ngātahi Supporting Growth PO Box 105218 Auckland 1143

Nicholas Lau and Sanjay Bangs Auckland Council 135 Albert Street, Auckland Private Bag 92300, Auckland 1142

Issued via email: nicholas.lau@aucklandcouncil.govt.nz and Sanjay.bangs@aucklandcouncil.govt.nz

Dear Nicholas and Sanjay

#### Re: Response to s92 Further Information Request for the Drury Arterial Network

We refer to your letter of 22 March 2021 requesting further information under section 92 of the Resource Management Act 1991 (RMA) in relation to the Notice of Requirement by Waka Kotahi for an alteration to designation and Notices of Requirement by Auckland Transport for four designations for the Drury Arterial Network.

This letter contains the response to each request. For ease of reference, tables are included that include the request and the relevant response. Where appropriate, reference has been made to the relevant lodgement documentation that should be read in conjunction with a response.

In preparing the response, AT and Waka Kotahi have updated a few of the proposed conditions that were submitted with the Notices of Requirement. Appendix A contains the updated conditions. We welcome further discussion with Council on appropriate conditions in due course.

We request that the public notification of the Notices of Requirement for the Drury Arterial Network are included in the next Auckland Unitary Plan notification schedule.

If you have any queries regarding the information contained in this response, please do not hesitate to get in contact.

Yours sincerely

Helen Hicks Drury Arterial Network – Planning Lead Helen.Hicks@supportinggrowth.nz 029 355 1385









## Response to s92 Request for Further Information

#### (1) Planning and General Matters

#### Table 1: s92 Response – Planning and General Matters

Ref	Request	Response
1	<ul> <li>What will be the council's regulatory role in ensuring that the following management plans achieve their stated objectives of avoiding, remedying or mitigating adverse environmental effects associated with proposed Project construction works if they are only being provided to the council for information instead of certification through submittal with an Outline Plan pursuant to s176A of the RNA (as per Project's proposed management plan conditions, noting that other management plan conditions put forward to address construction effects provide for certification by the council, such as the Project's Construction Noise and Vibration Management Plan conditions) (Project-wide):</li> <li>Construction Environmental Management Plan (CEMP)</li> <li>Construction Traffic Management Plan (CTMP)</li> </ul> Explanation: Certification of management plans which address project construction effects (including the certification of CEMPs and CTMPs) is consistent with conditions which have been approved over recent years for Auckland Transport (AT) and Waka Kotahi New Zealand Transport Agency (WKNZTA) designations. When responding to this further information request, and if these requiring authorities are still of the view that CEMPs and CTMPs for the Project should be provided for information only to the council, it would be useful to understand the reasons for adopting this approach which is inconsistent with conditions approved for recent AT and WKNZTA designations. Section 176A(3)(f) of the RMA requires an Outline Plan to show (amongst other specific matters) "any other matters to avoid, remedy, or mitigate any adverse effects on the environment". As the stated objectives of the Project's proposed CEMP and CTMP conditions are to avoid, remedy or mitigate adverse environmental plans with thure Project Outline plans would be required under section 176A(3)(f) of the RMA, noting that the Project's proposed conditions exclude provision of these plans with future Project Outline plans. Sections	The reasons the CEMP and CTMP are to be provided to Council for information are set out below. We well discussion with Council on conditions as the Projects progress. <u>CEMP</u> It is appropriate that the CEMP be provided to Council for information only. The CEMP requirements are la and administrative in nature. For example, they specify construction management roles and procedures su recording contact details, working hours, contractor roles and responsibilities. These are not typical effects management measures that require technical peer review comments or input from Council for example, econting contact details, working hours, contractor roles and responsibilities. These are not typical effects provided for information in recent transport projects including the Puhoi to Warkworth the Warkworth to designation conditions. In addition, it is expected that any CEMP associated with future regional consents w certified by Council as it will contain management measures requiring peer review. <u>CTMP</u> It is appropriate that the CTMP be provided to Council for information only. Auckland Transport and Waka I relevant road controlling authorities for Auckland's transport network and to ensure that their construct will not impact on the safe operation of Auckland's transport network. Both Auckland Transport and Waka I significant experience with developing and implementing Construction Traffic Management Plans. Addition review by Auckland Council is not necessary or efficient in this context.



	Relevant Document / Section
velcome further	N/A
e largely factual s such as ects ecological CEMP can be h to Wellsford ts will be	
ka Kotahi are the eir primary truction activities ka Kotahi have tional peer	

1

Request	Response	Relevant Document / Section
predominantly rural in nature, and likely future environment which is anticipated to reflect a mix of urban residential and business land uses, in accordance with the current future urban zoning and indicative future land uses identified in the Drury-Opaheke Structure Plan (the need to manage construction effects within the likely future receiving environment is particularly relevant to the proposed Project works as anticipated construction commencement dates are identified as being later this decade, and this accords with the15-20 year lapse periods sought for the Auckland Transport NoRs).		
<ul> <li>The AEEs submitted for each NoR state that adverse construction effects on affected communities will be mitigated by ensuring the public and stakeholders (including directly affected and adjacent owners and occupiers of land) are communicated with throughout construction works by implementing Stakeholder and Communication Management Plans, and these communications will need to address, amongst other matters: <ul> <li>determining adequate notice periods for the commencement of construction activities and works that affect access to properties; and</li> <li>informing parties of the expected timing, duration and staging of works and regular updating of progress.</li> </ul> </li> <li>It is also noted that the measures listed at the end of each NoR AEE for managing adverse Project effects on property, land use and business include: <ul> <li>Methods to regularly communicate with the community, stakeholders and land owners/occupiers during construction, including timeframes.</li> <li>Links to other communication methods in other management plans</li> </ul> </li> <li>Please confirm how the Stakeholder and Communication Management Plan conditions proposed for each NoR AEEs, noting that condition 14(b)(v), which is the same for</li> </ul>	<ul> <li>The following points describe how the SCMP and other proposed management plans and/or designation conditions will achieve the communication outcomes identified in request #2:</li> <li><i>"informing parties of the expected timing, duration and staging of works and regular updating of progress."</i> See Condition 2<sup>1</sup> Project Information. This information will be available on a Project website (or equivalent virtual information source) which will be established within 12 months of the date on which each designation is included in the AUP. At the start of detailed design for a Stage of Work, the Project website or virtual information source will be updated to provide information on the likely date for Start of Construction and any staging of works.</li> <li>The Project website (or equivalent virtual information source) will contain the status of the Project and anticipated construction timeframes which will be updated on the website as they change.</li> <li><i>"Methods to regularly communicate with the community, stakeholders and land owners/occupiers during construction, including timeframes"</i></li> <li>The SCMP objective is to identify how the public and stakeholders (including directly affected and adjacent owners and occupiers of land) will be communicate the proposed hours of construction activities outside of normal working hours and on weekends and public holidays, to surrounding businesses and residential communities. It is not the intent of the condition to limit the SCMP to construction outside of normal working hours. Therefore, a minor amendment to the proposed condition 14(b)(v)<sup>2</sup> is made as follows:</li> </ul>	Appendix A, Condition for NoR D2, D3, D4 an D5. Condition 3 for No D1.
<ul> <li>outlined in the submitted NoR AEEs, noting that condition 14(b)(v), which is the same for each NoR, only provides for "methods to communicate the proposed hours of construction activities outside of normal working hours and on weekends and public holidays, to surrounding businesses and residential communities" (also noted that the aforementioned measures for managing adverse Project effects on property, land use and business appear to be absent from the Stakeholder and Communication Management Plan conditions proposed for each NoR, with the intention being to include these measures in these conditions (as per statement preceding table summarising measures at the end of each NoR AEE)).</li> <li><u>Explanation:</u> Stakeholder and Communication Management Plan conditions which have been approved over recent years for Auckland Transport (AT) and Waka Kotahi New</li> </ul>	<ul> <li>14(b)(v) methods to communicate the proposed hours of construction activities <u>including</u> outside of normal working hours and on weekends and public holidays, to surrounding businesses and residential communities</li> <li>The SCMP will also include procedures for ensuring that there is a contact person available for the duration of Construction Works, for public enquiries or complaints about the Construction Works. This contact person will be available for regular communication with any party who seeks information.</li> <li><u>"Links to other communication methods in other management plans"</u></li> <li>SCMP Condition 14<sup>3</sup>(b)(vi) provides for links to other communication methods in other management plans:</li> </ul>	Appendix A, Conditior 14(b)(v) for NoR D1, E D4 and D5. Condition 15(b)(v) for NoR D2.
Zealand Transport Agency (WKNZTA) designations specifically provide for methods to communicate and consult with affected communities throughout construction works, but this appears to be absent from the Stakeholder and Communication Management Plan conditions proposed for each NoR. As the AEEs submitted for each NoR states that adverse construction effects on affected communities will be mitigated by ensuring they are communicated with throughout construction works, this should be stated in the Stakeholder and Communication Management Plan conditions proposed for each NoR, as has been the case in relation to Stakeholder and Communication Management Plan	<ul> <li>14(b) The objective of the SCMP is to identify how the public and stakeholders (including directly affected and adjacent owners and occupiers of land) will be communicated with throughout the Construction Works. To achieve the objective, the SCMP shall include:</li> <li> (vi) linkages and cross-references to communication methods set out in other conditions and management plans where relevant.</li> <li><u>"determining adequate notice periods for the commencement of construction activities and works that affect access to properties"</u></li> </ul>	Appendix A, Conditior 14(b)(vi) for NoR D1, D4 and D5. Condition 15(b)(vi) for NoR D2

<sup>&</sup>lt;sup>1</sup> Condition 2 for NoR D2, D3, D4 and D5. Condition 3 for NoR D1.

WAKA KOTAHI



<sup>&</sup>lt;sup>2</sup> Condition 14(b)(v) for NoR D1, NoR D3, NoR D4, NoR D5 and condition 15(b)(v) for NoR D2

 $<sup>^3</sup>$  Condition 14(b)(vi) for NoR D1, NoR D3, NoR D4, NoR D5 and condition 15(b)(vi) for NoR D2

Ref	Request	Response	Relevant Document / Section
	conditions approved over recent years for Auckland Transport (AT) and Waka Kotahi New Zealand Transport Agency (WKNZTA) designations (as stated above, noted that the NoR AEEs also specify communication methods, but these appear to be absent from the proposed NoR Stakeholder and Communication Management Plan conditions).	<ul> <li>The proposed CTMP condition provides for methods to communicate traffic measures that affect road users:</li> <li>17<sup>4</sup>(b) The objective of the CTMP is to avoid, remedy or mitigate, as far as practicable, adverse construction traffic effects. To achieve this objective, the CTMP shall include:</li> <li> (viii) methods that will be undertaken to communicate traffic management measures to affected road users (e.g. residents/public/stakeholders/emergency services)</li> <li>Traffic management measures provided for in condition 17<sup>5</sup>(b)(viii) include impacts to property access as a result of the Project. Methods that will be undertaken to communicate traffic management measures will include the determination of adequate notice periods.</li> </ul>	Appendix A, Condition 17(b)(viii) for NoR D1, D3, D4 and D5. Condition 18(b)(viii) for NoR D2
3	<ul> <li>In relation to site compounds, construction yards (laydown areas) and bridge construction areas shown on the Project's indicative design drawings (Project-wide): <ul> <li>a) Please clarify the anticipated effects on existing buildings located within the footprint of these construction works areas.</li> <li>b) Please explain what amenity-related effects are anticipated on occupied buildings proximate to these construction works areas, particularly in relation to visual, noise and vibration effects. Please also explain what mitigation measures are proposed, and how these are reflected in the proposed conditions for each designation which seek to address construction effects.</li> </ul> </li> <li> Explanation: The AEE and indicative design drawings identify site compounds, construction yards (laydown areas) and bridge construction areas in various locations throughout the Project's spatial footprint. Further commentary is sought on the noise, vibration and visual effects of construction on owners and occupiers in the vicinity of these construction works areas.</li></ul>	<ul> <li>a) As identified in Section 5 of the Assessment of Construction Noise and Vibration Effects, any buildings within the proposed designation footprint will be removed or will not be occupied by members of the public.</li> <li>b) <u>Visual Amenity Effects</u></li> <li>Temporary visual effects during construction including site compound and construction areas are assessed and summarised for each Project at the following locations within the lodgement documentation:</li> <li>D1 – SH22 Upgrade: <ul> <li>Section 6.3.2.4 of the Assessment of Landscape and Visual Effects</li> <li>Section 7.3.2.1.4, 7.3.3.3 and 7.3.4.2.1 of the Assessment of Effects on the Environment</li> </ul> </li> <li>D2 – Jesmond to Waihoehoe Road West FTN Upgrade: <ul> <li>Section 8.3.2.4 of the Assessment of Landscape and Visual Effects</li> <li>Section 8.3.2.4 of the Assessment of Landscape and Visual Effects</li> <li>Section 8.3.2.4 of the Assessment of Landscape and Visual Effects</li> <li>Section 8.3.2.4 of the Assessment of Landscape and Visual Effects</li> <li>Section 8.3.2.4 of the Assessment of Landscape and Visual Effects</li> <li>Section 3.3.2.0 of the Assessment of Landscape and Visual Effects</li> <li>Section 30.5.2 (including subsections) of the Assessment of Effects on the Environment</li> </ul> </li> <li>D4 – Opaheke N-S FTN Arterial: <ul> <li>Section 30.5.2 (including subsections) of the Assessment of Effects on the Environment</li> </ul> </li> <li>D5 – Ponga and Opäheke Road Upgrade: <ul> <li>Section 30.5.2 (including subsections) of the Assessment of Effects on the Environment</li> </ul> </li> <li>D5 – Ponga and Opäheke Road Upgrade: <ul> <li>Section 37.5.2 (including subsections) of the Assessment of Effects on the Environment</li> </ul> </li> <li>D5 – Ponga and Opäheke Road Upgrade: <ul> <li>Section 37.5.2 (including subsections) of the Assessment of Effects on the Environment</li> </ul> </li> <li>D5 – Ponga and Opäheke Road Upgrade: <ul> <li>Section 37.5.2 (including subsections) of the Assessment of Effects on the Environ</li></ul></li></ul>	Assessment of Construction Noise and Vibration Effects, Version 1, January 2021 Assessment of Landscape and Visual Effects, Version 1, January 2021 Assessment of Effects on the Environment, Version 1, January 2021

 $^4$  Condition 17(b)(viii) for NoR D1, NoR D3, NoR D4, NoR D5 and condition 18 (b)(viii) for NoR D2  $^5$  As above



Ref	Request	Response
		<ul> <li>11(a)(i)(A) - identification of existing trees and vegetation that will be retained with reference</li> </ul>
		Tree Management Plan in Condition 25. Where practicable, mature trees and native veg should be retained;
		For NoR D1 and D2:
		<ul> <li>11(a)(i)(E) - identification of vegetation to be retained and any planting requirements un</li> </ul>
		23 and 24;
		<ul> <li>11(a)(i)(G) - reinstatement planting of construction and site compound areas as appropriate the second secon</li></ul>
		• For NoR D3 and D4:
		<ul> <li>11(a)(i)(B) – where practicable, mature trees and native vegetation should be retained</li> </ul>
		For NoR D3, D4 and D5:
		<ul> <li>11(a)(i)(F) -reinstatement planting of construction and site compound areas as appropria</li> </ul>
		Noise and Vibration Effects
		Construction site compounds, construction yards (laydown areas) and bridge construction areas were
		within the noise modelling undertaken within the Assessment of Construction Noise and Vibration Effe
		response to Request #32). These effects are assessed and summarised for each Project at the followi within the lodgement documentation:
		<ul> <li>D1 – SH22 Upgrade:</li> </ul>
		<ul> <li>Section 6.2 (including subsections) of the Assessment of Construction Noise and Vibrat</li> </ul>
		<ul> <li>Section 9.9.2 (including subsections) of the Assessment of Effects on the Environment</li> </ul>
		<ul> <li>D2 – Jesmond to Waihoehoe Road West FTN Upgrade:</li> </ul>
		<ul> <li>Sections (including their subsections) 7.2 of the Assessment of Construction Noise and Effects</li> </ul>
		<ul> <li>Section 16.9.1 (including subsections) of the Assessment of Effects on the Environment</li> </ul>
		<ul> <li>D3 – Waihoehoe Road East Upgrade:</li> </ul>
		<ul> <li>Section 8.2 (including subsections) of the Assessment of Construction Noise and Vibration</li> </ul>
		<ul> <li>Section 23.9.2 (including subsections) of the Assessment of Effects on the Environment</li> </ul>
		D4 – Ōpāheke N-S FTN Arterial:
		<ul> <li>Sections 9.2 (including subsections) of the Assessment of Construction Noise and Vibra</li> </ul>
		Section <b>30.9.1</b> (including subsections) of the Assessment of Effects on the Environment
		D5 – Ponga and Öpāheke Road Upgrade:
		<ul> <li>Sections 10.2 (including subsections) of the Assessment of Construction Noise and Vibr</li> <li>Sections 27.2.4 (including subsections) of the Assessment of Effective subsections.</li> </ul>
		<ul> <li>Section 37.9.1 (including subsections) of the Assessment of Effects on the Environment</li> </ul>
		Mitigation measures for all Projects are provided in <b>Section 5.6</b> of the Assessment of Construction No Vibration Effects. These measures are reflected in the following conditions provided in Appendix A:
		• For NoR D1, D3, D4 and D5:
		18. Construction Noise Standards
		19. Construction Vibration Standards
		<ul> <li>20. Construction Noise and Vibration Management Plan (CNVMP)</li> <li>24. Other the test ON MAP</li> </ul>
		21. Schedule to a CNVMP
		For NoR D2:     10. Construction Noise Standards
		19. Construction Noise Standards     20. Construction Vibration Standards
		<ul> <li>20. Construction Vibration Standards</li> <li>21. Construction Noise and Vibration Management Plan (CNVMP)</li> </ul>
		<ul> <li>21. Construction Noise and Vibration Management Flam (CNVMF)</li> <li>22. Schedule to a CNVMP.</li> </ul>



	Relevant Document / Section
erence to the egetation	
under Conditions	
priate	
1	
oriate;	
re included ffects (see wing locations	
ration Effects nt	
d Vibration	
nt	
ation Effects nt	
oration Effects ent	
ibration Effects nt	
Noise and	
	Appendix A

əf	Request	Response
	Please provide further information to supplement the Project feedback summaries provided for the following groups, stakeholders and affected landowners who were consulted and engaged on the Project which is sought to better understand how this feedback informed the design and proposed designation boundaries for individual NoRs to avoid, remedy or mitigate adverse effects of the Project on their interests (Project- wide):	See Appendix B.
	a) Mana Whenua groups Ngāti Tamaoho, Ngāi Tai Ki Tamaki, Te Ākitai Waiohua and Ngāti Te Ata Waiohua	
	b) KiwiRail	
	c) Heritage New Zealand Pouhere Taonga	
	d) Ministry of Education	
	e) Department of Conservation	
	f) Fire and Emergency New Zealand	
	g) Network Utilities providers	
	h) Developers	
	i) Landowners and community	
	Explanation: Summaries of feedback received from the above groups, stakeholders and affected landowners during consultation and engagement on the projects have been referenced in Part C and Appendix A of the Project AEE in relation to the design of the Project, assessment of alternatives and avoiding, remedying or mitigating adverse Project effects. To assist the council and potential submitters better understand how the feedback provided by groups, stakeholders and affected landowners was used to address adverse Project effects on their interests, further information is sought which confirms how this feedback informed the design and proposed designation boundaries for individual NoRs. For example, page 49 of the Project's assessment of alternatives makes reference to this in relation to discussions had with stakeholders and affected landowners, although it is not clear from the assessment how the resulting Project design refinements informed selection of the Project's preferred options. Also, Part C of the Project AEE (page 58) states that in relation to those parts of the Project covered by NoR D1-NoR D4, "there were adjustments to the proposed designation boundary and opportunities, including identification of valued trees and private property adjustments were identified, to address landscape and visual amenity at detailed design stage." Again, it is not clear from the Project's preferred options.	
	Furthermore, in order to adequately assess specific concerns raised by groups, stakeholders and affected landowners regarding the Project's environmental effects, it is requested that further information be provided which expands upon these concerns where stated in the corresponding feedback summaries, noting that this information will also assist in ensuring the Project's cultural effects can be adequately assessed in the absence of cultural value assessments from the Mana Whenua groups with an interest in the Project area.	



Relevant Document /
 Section
Appendix B

#### (2) Transport

#### Table 2: s92 Response - Transport

Ref	Request / Advice	Response	Relevant Document / Section
5	Please demonstrate that an intersection that complies with relevant standards and guidelines can be formed within the proposed designation and/or existing legal road boundaries, between Drury Hills Road and Waihoehoe Road (NoR D3). <u>Explanation</u> : Drawing SGA-DRG-STH-004-CI-4103 does not include an appropriate tie in to Drury Hills Road, as shown in Figure 10. We consider that NoR: D3 should demonstrate an appropriate design for the intersection can be accommodated within the proposed designation boundary and/or the existing legal road boundary.	The proposed Waihoehoe Road East Upgrade primarily involves the addition of walking and cycling facilities to support the adjoining development, along with a suitable urban streetscape. At this location the upgrade connects to Drury Hills Road, which is an existing rural road with no walking or cycling facilities. Upgrading the intersection of Waihoehoe Road and Drury Hills Road is not required as part of the Waihoehoe Road East Upgrade Project. The proposed designation boundary has sufficient space for the proposed walking and cycling upgrade on Waihoehoe Road to tie into the existing environment. This could be achieved by provision of 'Transition Ramps' (Auckland Transport TDM – Section 9).	N/A
6	<ul> <li>Please provide further detail on the proposed closure of the Waihoehoe/Flanagan intersection, including timing, co-ordination with any other works needed to maintain access to Flanagan Road, and consultation with affected parties. Alternatively, if the closure of the intersection is not proposed as part of the designation, drawing SGA-DRG-STH-04-CI-3101 should be updated (NoR D3).</li> <li><u>Explanation</u>: Drawing SGA-DRG-STH-04-CI-3101 identifies that the intersection between Waihoehoe Road and Flanagan Road will be closed and that "CONNECTION WITH FLANAGAN ROAD AND PROPERTY ACCESS TO BE DEVELOPED WITH FUTURE NZUP PROJECT"</li> <li>Further, Table 7-15 of the Assessment of Transport Effects states that</li> <li>"The Flannagan Road intersection with Waihoehoe Road West is expected to be closed through NZUP as a result of the new Drury Central Rail station and park and ride facilities."</li> <li>In our view NoR D2 should not include the closure of the Flanagan Road intersection, as currently shown in Drawing SGA-DRG-STH-04-CI-3101. If the closure of the intersection proceeds works under NZUP, this affect access to the future rail station and existing properties on Flanagan Road, noting there is currently no alternative access for Flanagan Road.</li> </ul>	For the Jesmond to Waihoehoe Road West FTN Upgrade Project (NoR D2), the existing Waihoehoe Road Bridge over the rail line will need to be replaced with a wider and higher bridge to accommodate adequate clearance over the rail line. This will include retaining wall abutments with upgraded bridge barriers on the approaches. Therefore, Flanagan Road cannot be retained in its current location as the presence of the retaining walls and barriers would restrict access and visibility. The existing sight distance along Waihoehoe Road from Flanagan Road is already compromised by the alignment over the existing bridge. As part of the Drury Central Rail Station Project which is a part of the New Zealand Upgrade Programme (NZUP), the closure of the intersection of Flanagan Road with Waihoehoe Road is also proposed and an alternative access for Flanagan Road provided. This project is funded and work is anticipated to begin in 2023. The closure of Flanagan Road and provision of alternative access is therefore expected to be undertaken as part of the Drury Central Rail Station Project prior to the Jesmond to Waihoehoe Road West FTN Upgrade taking place and therefore no alternative access has been included in the Jesmond to Waihoehoe Road West FTN Upgrade. However, in the event that this work has not been undertaken as part of the Drury Central Rail Station Project prior to closure of Flanagan Road for the upgrade to Waihoehoe Road West (NoR D2), an alternative connection will be provided by Auckland Transport. Auckland Transport will seek landowner and statutory approvals to provide an alternative access before the Flanagan Road intersection with Waihoehoe Road is closed. A condition has been proposed to address this and is included as Condition 13 on NoR D2 (included in Appendix A): <b>13.</b> Closure of Flanagan Road Intersection with Waihoehoe Road If the Flanagan Road intersection with Waihoehoe Road requires closure, the project shall be designed to provide an alternative connection for Flanagan Road. Where this outcome canno	Appendix A, new condition 13 on NoR D2.
7	Please provide further detail on construction traffic effects upon the transport network should the Jesmond Road and Bremner Road sections of NoR D2 be constructed in parallel including how this will be addressed in the recommended construction traffic management plan condition (NoR D2).          Explanation:       Section 5.2 of the Assessment of Transport Effects identifies the methodology used to assess the potential construction traffic effects, including consideration of any works that should not occur at the same time. The subsequent sections of the report do not identify any works that should not occur at the same time. It is unclear whether the author considers that all sections of all corridors could	Due to the long term nature of this Project, it is recommended that the construction traffic effects are assessed again when a greater level of detail is available regarding the specific construction methodology, any staging of the Jesmond to Waihoehoe Road West FTN Arterial and traffic and urban form environment at the time of construction. Should the Jesmond Road and Bremner Road sections of Jesmond to Waihoehoe West FTN Upgrade (NoR D2) be constructed in parallel, the effects on the transport network will be assessed and managed through the implementation of the Construction Traffic Management Plan, proposed as a condition on the designation. Specifically, the objective of the CTMP	



Ref	Request / Advice	Response	Relevant Document / Section
	be constructed in parallel. While NoR D2 is assessed in sections, there is no detail on whether NoR D2 is likely constructed in sections, or as a single corridor of works. Should the Jesmond Road and Bremner Road sections be constructed in parallel, there may be significant effects on access as there are no alternative corridors to access existing and future development within the Auranga Precinct.	(Condition 17 <sup>6</sup> (b)) is to avoid, remedy or mitigate, as far as practicable, adverse construction traffic effects. This will include methods to manage the effects of temporary traffic management activities on traffic, methods to ensure the safety of all transport users and methods to ensure the safe management and maintenance of traffic flows, including pedestrians and cyclists, on existing roads. The objective of the CTMP ensures that NoR D2 could not be staged so that there would be significant effects on the transport network, including on access to specific areas.	Condition 17(b) for NoR D1, D3, D4 and D5. Condition 18(b) for NoR D2.
8	Please provide further assessment of the proposed realignment of Tui Street, including safety and access effects. Please comment on what, if any, alternatives have been considered to maintain access to properties on Tui Street (NoR D2). <u>Explanation:</u> Drawing SGA-DRG-STH-04-CI-3101 shows the realignment of Tui Street, to form a new intersection with Great South Road, as shown in Figure 11 above. We consider that the proximity of the proposed intersection with the upgraded Great South Road/Waihoehoe Road intersection is likely to create safety issues for drivers turning right into and out of Tui Street. Please provide further assessment of the proposed realignment of Tui Street, including safety and access effects, and comment on what means to mitigate potential safety effects were considered (such as an alternative access to the north of the Drury Rugby Clubrooms).	The proposed Tui Street and Great South Road intersection is planned to allow left-in and left-out vehicle movements only - with right turn movements prohibited. While some trips may require longer routes for access (such as where right turn access is banned), these effects are expected to be offset by the more reliable and safer travel provided along the corridor itself. The Project team also looked at retaining the existing Tui Street access from Waihoehoe Road. With the need to raise the level of Waihoehoe Road to accommodate clearance over the rail corridor, the intersection with Tui Street would also need to be raised. A compliant geometric design on the approach to Waihoehoe Road could not be accommodated without significant regrading along Tui Street, so the existing location could not be retained. To reduce the vertical grades, a further option to relocate the intersection to the west of the existing location was reviewed. However, this needed to be very close to the Great South Road intersection (and on the exit), so this option was discounted. An additional northern alignment through Drury Domain was also considered. However, this was discounted due to the direct impacts to the playing fields and the Drury and Districts Rugby Football and Recreation Club Inc. At the time of construction, the Project will be subject to detailed safety audit, as is standard practice for Auckland Transport. It is noted that the site to the north of Drury Domain is subject to potential intensification and reconfiguration by Kainga Ora. Those potential future changes provide opportunity to rationalise and improve the access to this location.	N/A
9	Please demonstrate that an intersection that complies with relevant standards and guidelines can be formed within the proposed designation and/or existing legal road boundaries, between Ponga Road and Jack Paterson Road. This should include an assessment of sight distances, management of the interface between a rural and urban road environment, and accommodation of vehicle tracking (NoR D5). <u>Explanation</u> : Drawing SGA-DRG-STH-04-CI-8102 does not include an appropriate tie in between NoR D5 and the Ponga Road/Jack Paterson Road intersection, as shown in Figure 13. We consider that NoR D5 should demonstrate than an appropriate design for the intersection can be accommodated within the proposed designation boundary and/or the existing legal road boundary. The design should demonstrate that safe intersection sight distances can be met, that the interface between a rural and urban road environment is appropriately managed, and appropriate vehicle tracking movements can be accommodated.	The proposed Ponga Road Upgrade is primarily a walking and cycling upgrade, along with a suitable urban streetscape. At this location, the upgrade connects to Jack Paterson Road and Ponga Road, which are existing rural roads with no walking or cycling facilities. Upgrading the intersection of Ponga Road and Jack Paterson Road is not required as part of the Ponga Road and Ōpāheke Road Upgrade Project. The proposed designation boundary has sufficient space for the proposed walking and cycling upgrade on the portion of Ponga Road to tie into the existing environment. This could be achieved by provision of 'Transition Ramps' (Auckland Transport TDM – Section 9).	N/A
10	Please confirm whether the arrangement of the Hunua Road/Croskery Road intersection, as assumed in the traffic model, can be accommodated within the existing legal road boundaries and/or NoR D4 boundary. Further, please confirm the timing of the alteration in intersection form (conversion to a roundabout) (NoR D4). <u>Explanation:</u> In the traffic model, the Hunua Road/Croskery Road intersection is assumed to be a roundabout, in both the future Do Minimum and NoR SATURN models. Clarification is required on	This intersection is not part of the Project and the change of form of the Croskery Road / Hunua Road intersection to a roundabout is not a consequence of, or required for NoR D4. The Hunua Road/Croskery Road intersection is grouped with the Frequent Transit Networks Business Case. This is a future South Detailed Business Case Supporting Growth Programme project that will evaluate any footprint requirements and corresponding designation in more detail. The role and form of Croskery Road is also subject to decisions regarding intersection controls on the adjacent Mill Road project.	N/A

<sup>6</sup> Condition 17(b) for NoR D1, D3, D4 and D5. Condition 18(b) for NoR D2.



Ref	Request / Advice	Response	Relevant Document / Section
1.1	<ul> <li>is the change in layout in response to NOR D4 or considered to be a separate business as usual project</li> <li>what are the implications if the intersection is not altered prior to implementing NOR D4</li> <li>whether any localised widening is required and whether it should be included in the NOR D4 designation.</li> </ul>	For the purpose of the Drury Arterial Network modelling, we assumed such an upgrade could be in place before or at the same time as NoR D4. The future year models include a number of network upgrade assumptions in order to provide plausible forecasts for the growth expected. That location is therefore subject to other studies and the upgrade assumed for modelling purposes is not expected to have a significant impact on the required corridor width, nor the assessed effect of NoR D4.	
1	Please explain what effects on the transport network may be under or over-stated in the NoR due to the difference between the traffic model and the NoR design for the Ōpāheke N-S arterial intersections with Walker Road and Ponga Road (NoR D4). <u>Explanation:</u> In the traffic model, the Ōpāheke N-S arterial intersections with Walker Road and Ponga Road are assumed to be signalised intersections. However, the designation layout includes roundabouts	As part of the indicative design, both intersection forms were tested. While roundabouts were favoured for safety and efficiency, walking and cycling provision could be preferable via signals. Therefore, the final intersection design and controls will be decided at detailed design phase. Under conditions where fewer delays are present than modelled, more trips could be attracted to Ōpāheke N-S arterial, along with less traffic on other routes such as Mill Road and Great South Road.	N/A
	at both intersections. While we appreciate that the detail around intersection design and control will be dealt with through the design phase, the traffic modelling includes a sizeable delay at the Ponga Road intersection (more than 3 minutes). Our concern here isn't related to the potential footprint at these particular intersections, as a roundabout	Although it is feasible that there is less delay at the Ponga Road intersection, it is not the aim of the Project to provide uncongested road conditions during the commuter peaks (with priority for PT and walking/cycling facilities). The full build-out models (2048+) have high delays for traffic during the commuter peaks in a large number of locations, so such delays in the network are to be expected.	
	presents a conservative approach, but the footprint about the upstream and downstream signalised intersections may alter, as the level of delay included in the traffic model may be pushing demand away from the corridor and onto alternative routes. Some feedback on possible impacts to the NOR D4 designation is worth teasing out should modelled constraints (high delays along the route) be reduced.	Additionally, as the Ōpāheke area develops, there could be additional collector-road intersections on the Ōpāheke North-South FTN arterial south of Ponga Road or additional northbound delay at Walker Road. These intersections would add additional travel time to north-south movement, offsetting any reduced delay at the Ponga Road location. Within the context of these future uncertainties, it is not considered that these model uncertainties reflect an adverse effect being materially under-stated.	
		We have undertaken a sensitivity test in the model <sup>7</sup> on the traffic signal settings to reduce the northbound delay on Ōpāheke North South FTN Arterial.	
		As identified by Council in the request (number 11), the model showed reasonably high delays at the Ōpāheke North South FTN Arterial/Ponga Road intersection in the full build (2048+) AM peak model. The model assumed traffic signal control at this location, although other forms (such as a roundabout) could be implemented.	
		The test involved altering the traffic signal settings to reduce that northbound delay to identify any potential wider network effect.	
		A roundabout (instead of signals) could give different modelled delays. However, the test is considered representative of a scenario with less delay, whatever intersection form is ultimately implemented.	
		This test showed a potential increase in northbound am peak flows of 211 passenger car units (equivalent to just under 200 vehicles per hour). This increase was due to vehicles diverting from parallel north-south routes, mainly Mill Road, and to a much lesser extent from Great South Road. That diversion was a localised impact, with limited change north of Hunua Road. For example, the model indicated an increase of only some 30 vehicles per hour on Hunua Road and some 20 vpd on Ōpāheke Road.	
		The potential effect on the wider network is therefore not expected to be significant.	
2	Please detail the extent to which documents lodged for NoR D4 will be updated to confirm the proposed closure of the Sutton Road at-grade rail crossing, with the traffic model used to inform the supporting transport assessment placing particular importance on the Ōpāheke N-S arterial being protected to allow for this network change (NoR D4). <u>Explanation</u> : The SATURN traffic model assumes that Sutton Road is closed when the Ōpāheke N-S arterial is operational. We support the closing of this level rail crossing, noting that it presents a safer	We agree that a positive effect of NoR D4 is that it allows for a range of potential wider-network changes, such as the potential closure of the Sutton Road at-grade crossing and extended bus lanes on Great South Road etc. However, they remain independent projects (with the closure of Sutton Road primarily required by future rail projects) and it is not intended to link NoR D4 with wider network projects through the designation conditions (or update any of the documents associated with NoR D4 to reflect this closure).	N/A

<sup>7</sup> Note that the testing was undertaken on a slightly different version of the model. However, the same issue was seen in both versions of the model and the same outcome is expected.

WAKA KOTAHI NZ TRANSPORT AGENCY



Ref	Request / Advice	Response	Relevant Document / Section
	addressed in the AEE for NoR D4 and proposed designation conditions, noting that the closure of this connection places additional importance on adjacent sections of the NOR D4 corridor being protected to allow for this network change.		
13	Please provide clarification on whether turning lanes and/or intersection improvements along the urban section of Öpāheke Road may be required due to the increase in vehicle movements resulting from (NoR D5). <u>Explanation</u> : The traffic modelling suggests predicts a significant increase in traffic on Öpāheke Road into the future. For example, the base traffic model assumes some 150 vehicles northbound about Boundary Road, with this predicted to increase to some 750 vehicles per hour. While the proposed designation includes several vehicle crossings, where localised works are required, we ask for clarification on the extent to which turning lanes and localised intersection improvements have been captured within the analysis. For example, right turning storage space will likely be required to ensure right turning vehicles can stack safely based on the increased demand predicted along this route.	The intersection improvements on Ōpāheke Road (urban section) are limited to walking and cycling improvements. We do not preclude that such future localised intersection improvements might be necessary as the area develops. Ōpāheke Road will become significantly busier due to growth in Ōpāheke. It is not anticipated that Ōpāheke Road will significantly increase its traffic capacity beyond a general two lane arterial. Any treatments at specific locations would therefore likely be localised, and dependent on redevelopment and other network pressures, not as a result of this Project.	N/A

# (3) Noise and Vibration

#### Table 3: s92 Response - Construction Noise and Vibration

Ref	Request	Response
Const	truction Noise and Vibration	
14	The preamble to Table 4-1 of the CA notes that the long term construction noise limits of the AUP have been adopted but the night time levels reported in Table 4-1 do not include the described -5dB correction. Please clarify why this is the case.	There is a discrepancy between NZS 6803 and AUP limits for night time levels. E25.6.1(3) of the AUP states "the noise from any construction work activity must be measured and ass accordance with the requirements of New Zealand Standard NZS6803:1999 Acoustics – Construction Construction work is defined in New Zealand Standard NZS6803:1999 Acoustics – Construction noise. Rule E25.6.27 details construction noise limits for different times of the day. Part 4 of this rule states th the duration of construction work will be longer than 20 weeks the limits should be decreased by 5 dB i cases. However, this differs from NZS6803 where only the daytime limits are reduced by 5 dB. The AU to have misinterpreted the standard. The limits in Table 4-1 of our report align with the long term duration limits detailed in NZS6803. This change has no material effect on the outcomes of the construction noise assessment as any noisy would not comply with either 40 or 45 dB L <sub>Aeq</sub> .
15	<ul> <li>Please explain whether the exceptions to construction noise outlined in E25.6.29(3) (page 10 of the CA) apply to the Project?</li> <li><u>Explanation</u>: Page 10 of the CA discusses Rule E25.6.29(3) of the Auckland Unitary Plan – Operative in Part (AUP) and identifies situations where the AUP construction noise levels between 7am and 10pm do not apply. These include:</li> <li>(a)</li> </ul>	The exceptions to construction noise outlined in E25.6.29(3) do not apply to this Project. The exception rule applies to short duration night-time works in roads but not to longer duration works as proposed for Arterial Network.



	Relevant Document / Section
	N/A
ssessed in on noise. se."	
that where B in all AUP appears ation noise	
isy works	
ion in this for the Drury	N/A

Ref	Request	Response	Relevant Document / Section
	(b) Because the nature of the works and the proximity of the receivers the noise generated cannot practicably be made to comply or		
	(c) for planned works, a copy of the works access permit issued by Auckland Transport or approval from the NZTA is provide to the Council five days prior to work commencing; or		
	(d) for planned works where the works will take more than 8 hours to completed a construction noise and vibration management plan is provided to the Council no less than five days prior to work commencing		
	Could the author of the CA please comment on how the above three points apply to the Project? Is the Project required to comply with the AUP limits?		
16	Please explain what thought has been given to protect construction of the road corridors against reverse sensitivity effects arising from future development. <u>Explanation</u> : In the last paragraph of the summary to the Assessment Methodology (Section 5) the CA notes that "Construction will occur several years in the future. Therefore, receivers may have changed by then, with new receivers in the vicinity due to increased development. Construction noise and vibration effects will need to be reassessed at the time of construction". While we understand this to be a practical solution to address the unknown, this does not appear to fulfil the purpose of the designation, being route protection for the local arterial roads. If the future reassessments result in significant adverse effects, could this compromise the project through reverse sensitivity?	It is not uncommon for works on roads to occur within urban environments, and the potential effects of this (including reverse sensitivity effects) have been assessed, and will be mitigated, as part of the Project. The proposed road upgrades and new roads are required to support the planned growth in Drury-Öpāheke. Without the Drury Arterial Network, the transport infrastructure will be insufficient and the planned growth cannot occur. As outlined in our description of the existing environment, it was assumed for assessment purposes that generally construction will take place before or in parallel with the urbanisation of the area, as this is required to support the growth. The proposed alteration to existing, and new designations signal the upgrade and construction of the roads. In each NoR there are existing properties right on the boundary of the designation. As the assessment assumes construction works can occur right up to the boundary of the designation the worst case effects have already been considered for the construction methodology provided. Whilst new dwellings may be constructed in the future, the effects they experience will be no worse than those already described in the report. The CNVMP will include all receivers present at the time of construction. When construction does take place and new houses are present, then they will be included in the CNVMP at the time. The recommended conditions reflect the management approach to construction noise and vibration that will be flexible enough to respond to any new buildings that may be present at the time of road construction.	N/A
17	Please elaborate on the potential effects of construction works at night, particularly in relation to bridge demolition and construction, and noise from machinery (millers, trucks and pavers) operating on existing roads.	According to the current construction methodology, night works are expected to be rare and limited. The majority of construction works can happen during the day. Night works are discussed further in Section 5.6.6 of the Assessment of Construction Nosie and Vibration Effects.	Section 5.6.6, Assessment or Construction Noise and Vibration Effects, Version 1, January 2021
	<u>Explanation</u> : Section 5.1 provides commentary on activities and duration. It raises night works, which may include the noisiest activity of pavement construction. Any night work has the potential to result in the largest effects on neighbours and is touched on in Section 5.6.6. For previous projects, bridge demolition and construction were often undertaken at night, both of which require major items of plant and occur for significant durations. Likewise, working on existing roads, of which most of the designations relate to, often requires night works with the use of noisy machinery including millers, trucks and pavers. Given the large machinery often required at night, the potential for adverse effects and size and resources available to the design team, could the potential effects of night works be significantly elaborated upon?	If night-time work occurs then the CNVMP provisions would be used (e.g. the use of site specific Schedules) to manage and mitigate all activities' noise emissions to achieve reasonable outcomes.	
18	Please assess the construction noise effects arising from night time works.	Please refer to above comments regarding night time noise	N/A



Ref	Request	Response			
	<u>Explanation</u> : Table 5-4 of the CA provides an assessment of day time effects from various levels of construction noise and is used throughout the CA as a basis for determining effects. Given the expectation of night time works, could some form of assessing the resulting effects be provided?				
19	Please provide noise data for the large items of plant identified in Table 6.1 of the CA, including mobile concrete pumps and trucks, mobile cranes used for bridge construction, graders and	Equipment	Source BS5228	Sound Power Level (dB L <sub>AW</sub> )	
	kerb machines.	Grader	D3.75	112	
	<u>Explanation</u> Table 5.1 of the CA provides noise data from some of the plant considered in the analysis. Table 6.1 goes on to identify other large items of plant not considered, including mobile concrete pumps and truck, mobile cranes used for bridge construction, graders and look meaning.	Kerb Machines	C4.28	103	
	kerb machines. Could noise data please be provided for this additional plant?	Concrete Truck	C4.27	107	
		Cranes	C4.41	99	
20	Please clarify whether the plant identified in Table 5.1 of the CA is a complete list, or if additional plant will be required. <u>Explanation</u> : Other, noisy plant often required for road building includes motor scrapers, millers, concrete saws and breakers.	team. Section Motor scrape As future des	5.2 makes note that the e rs, millers and concrete sa	ed on the indicative construction methequipment list is to be updated and re aws are not currently specified in the in rent machinery may be required. The construction machinery	assessed at detailed desindicative construction me
21	Please explain what type of piling is expected in construction of the bridges. Given that proposed bridges are often over streams, please clarify whether piling require driving or casings to be vibrated in or out. If so, does the assessment allow for this?	Typically, pilin the softer upp hole is bored	g works will utilise tempor er layers. These steel cas and concrete placed, the	the construction assessment and is a ary steel casing to protect the bored I sings are normally vibrated down to th steel casing can be extracted or left ir confirm the final pile design which wil	nole from collapsing, espe e top of the rock level. Or n place. Further design wo
22	Please check and confirm the construction noise anticipated from the plate compactor <u>Explanation</u> : Throughout the CA, it is the plate compactor that results in the largest effects. Table 5.1 reports this as one of the noisiest pieces of plant anticipated for construction with a sound power level of 110dBA. Based on field measurements of handheld plate compactors undertaken by Hegley Acoustics, this level appears high.	to the designa assessment.		t used, plate compactors are expected irn closest to receivers. As such it is c appropriate.	
23	Please clarify whether setback distances from plant are required for night time construction. <u>Explanation</u> : Tables 5-1 and 5-2 give the respective setback distances from individual and groups of plant to comply with the day time limit of 70dB LAeq. Given night time works are anticipated, is a similar setback distance required for night time?	Night time wo	rks are expected to be rar works be required a Scheo	vide set back distances at this stage. The and limited and will be managed by dule will be produced that sets out pre ted receivers and details the BPO if re	edicted noise and vibratio



	Relevant Document / Section
	N/A
e Project sign stage. lethodology. ndition 20 <sup>8</sup>	Table 5-1 and Section 5.2, Assessment of Construction Noise and Vibration Effects, Version 1, January 2021 Condition 20 for NoR D1, D3, D4 and D5. Condition 21 for NoR D2.
sessment. Decially at Dnce the pile work and hod to be	Table 5-1, Assessment of Construction Noise and Vibration Effects, Version 1, January 2021
ons closest o use for the	N/A
nedules on levels	N/A

Ref	Request	Response	Relevant Document / Section	
24	Please comment on whether the requirements of Waka Kotahi (Waka Kotahi State highway construction and maintenance noise and vibration guide (version 1.1, 2019) referenced in Condition 20 to NoR D1 should be included in the appendices to the conditions? (NoR D1) <u>Explanation</u> : Condition 20 to NoR D1 requires the CNVMP to be undertaken in accordance with Waka Kotahi State highway construction and maintenance noise and vibration guide (version 1.1, 2019), but does not make this document available to view within the conditions.	A reference to Waka Kotahi State highway construction and maintenance noise and vibration guide within the conditions is preferred to allow for updated Waka Kotahi documentation in the future. It is not necessary to append the requirements to the conditions as these are readily accessible online.	N/A	
25	Please explain why the requirements of the Schedules in the CA (Section 5.6.2) are different to those of the CNVMP (Section 5.6.1).	The CNVMP and Schedules are two different documents serving different purposes, therefore it is appropriate for the requirements of these documents to be different. The CNVMP covers a wider scope than the Schedules. The Schedules are typically an appendix of the CNVMP specific to a construction activity or specific property.	N/A	
26	Please explain whether SGA has considered developing a set of guidelines for the relocation of neighbours during times of high noise at this stage of the project to provide an understanding of how this is anticipated to work. <u>Explanation</u> : In 5.6.3, the CA describes the hierarchy of noise mitigation measures before going on to note the limitations of relocating neighbours. Section 5.6.4 is the comparable vibration section.	We do not consider further guidelines are necessary. The CNVMP and Schedules will set out how neighbours will be engaged with and how offers of relocation will be undertaken at the appropriate time if relocation is required.	N/A	
27	Please expand on the noise and vibration effects associated with demolition in any of the sections of the Project. This is not discussed in the construction methodology within the CA or the AEE.	Demolition will typically use excavators with various attachments to suit the job, such as hydraulic breakers, ripping bucket, or hydraulic crushers. High noise levels can be generated by the use of this equipment, however, this is typically intermittent and over a short duration. If demolition of a building or structure is required in close proximity to a receiver, then the effects associated with demolition will be similar to those from construction as assessed in the report (as they have similar noise levels). Mitigation and management measures will be determined if required during production of the CNVMP.	N/A	
28	<ul> <li>Please expand the assessment of construction noise effects within the CA to consider the following:</li> <li>a) The noise levels that each property predicted to more than 70dB LAeq was to receive. For instance, Section 6.2.1.2 says that with mitigation the highest levels of noise would be 75 – 80dB LAeq. It is not clear however, whether this level applies to all 22 properties or whether some are exposed to lower levels.</li> <li>b) The addresses of the properties that are predicted to receive over the 70dB LAeq adopted limit. This is requested as it will aid with determining which properties should be considered for notification, and which is discussed further below:</li> <li>c) When assessing effects of the various levels, it would be useful to understand the duration of such levels. The CA explains that construction noise will vary with worst case levels expected for around three days. However, given that the construction periods of the various NoRs are up to four years, a more detailed investigation on the durations is requested.</li> <li>d) A discussion on expected night-time levels and durations is requested (cross-reference with item 13 which also seeks similar information)</li> <li>e) The assessment provided is in terms of LAeq. Why has LAFmax been omitted? If it has been omitted from the assessment, should the LAFmax form part of the conditions?</li> </ul>	<ul> <li>a) Section 6.2.1.1 specifies the total number of properties exceeding 70dBA (25) and Section 6.2.1.2 identifies the number of properties still exceeding the 70dBA with mitigation applied (22). With the highest noise levels between 75-80dBA with mitigation. This approach is consistent throughout each NoR.</li> <li>b) The list of properties is included in Appendix C.</li> <li>c) We can not provide further detail on duration of noise levels at this stage of the Project. That level of detail will be unknown until a contractor is onboard and the construction methodology finalised. For some of the NoRs this will be in 10 to 15 years' time. However, a reasonable assessment has been made noting that the road construction is linear, and each receiver would only be affected for part of the overall construction duration.</li> <li>d) Please refer to previous comments on night works.</li> <li>e) L<sub>Amax</sub> is not predictable as it depends on the specific items of equipment and how they are being operated. Typically L<sub>Amax</sub> criteria.</li> </ul>	Section 6.2.1.1 and 6.2.1.2, Assessment of Construction Noise and Vibration Effects, Version 1, January 2021 Appendix C	



Ref	Request	Response	Relevant Document / Section
	number of properties that can expect to receive day time levels above 70dB LAeq. For assessment, it would be useful to understand the above.		
29	Please explain how significant vibration effects that exceed the damage protection threshold of DIN 4150 would be avoided, remedied or mitigated by the project, and who would undertake this. <u>Explanation</u> : Throughout the NoRs, there are 83 of sites where vibration is reported to exceed the damage protection threshold of DIN 4150. The CA advises pre and ongoing monitoring of such sites but offers no view on whether such damage is an acceptable outcome for the project and comment on this adverse effect is requested. Comment is also requested on who would remediate any damage. While it is expected that much of this would be addressed through the CNVMP, it would be useful if the CA at least offered guidance on how any serious effects would be avoided, remedied or mitigated.	<ul> <li>Properties predicted to exceed the DIN 4150 vibration criteria for cosmetic building damage will have a building condition survey before construction takes place and another survey once construction has finished to determine if any cosmetic damage has been caused by the Project. Any cosmetic damage would be remediated as part of the Project by the Requiring Authority as is standard practice.</li> <li>Although current predictions indicate vibration could exceed the cosmetic building damage criteria at a number of receivers, this may not be the case in reality. It is difficult to predict construction vibration effects at this early stage as there are a number of variables that are not yet known or that are likely to change. For example, the ground conditions are unknown, and this will be major factor in vibration transmission. Different construction methods may be used, and vibration source energies will vary depending on the precise equipment vibration levels and the attenuation provided by the local ground conditions. The emission radii will then be updated accordingly. This is standard practice.</li> <li>It should be noted that even if the cosmetic building damage criteria are exceeded it does not necessarily mean damage will occur.</li> <li>Section 5.6.4 of the report sets out some vibration mitigation/ management measures. These will be further developed through the CNVMP.</li> <li>We do not anticipate "serious effects" (e.g. structural damage) relating to construction vibration.</li> </ul>	Section 5.6.4, Assessment of Construction Noise and Vibration Effects, Version 1, January 2021
30	Please clarify the approximate durations where vibration is anticipated to exceed the amenity criteria levels of DIN 4150.	It is not possible to provide this level of detail at this stage of the Project.	N/A
31	Please identify all buildings predicted to be exposed to vibration levels exceeding the amenity criteria of DIN 4150, and the duration that these receivers would be exposed to vibration exceeding these criteria.         Explanation to 25 & 26: In addition to the buildings predicted to receive vibration levels in exceedance of DIN 4150, there are a number of additional buildings that are predicted to be exposed to vibration levels that exceed the amenity criteria.	A table of addresses predicted to exceed the amenity criteria is included in Appendix D. Note that some addresses have multiple buildings. Consultation nearer the time of construction will determine which buildings will be occupied. As per the previous response it is not possible to determine durations at this stage. The amenity criteria are only applicable to occupied buildings.	Appendix D
32	Please explain whether the use of construction yards across the project requires consideration from a noise and vibration perspective.	Construction yards are referred to as construction compounds within the Assessment of Construction Noise and Vibration Effects. These have been included in the assessment of effects. Construction compounds will be in place for longer but are generally less noisy than other construction works. Noise from construction compounds will be managed by the CNVMP and Schedules where required as outlined in Section 5.6 of the Assessment of Construction Noise and Vibration Effects.	Assessment of Construction Noise and Vibration Effects, Version 1, January 2021
Opera	ational Noise and Vibration		
33	Please expand upon the statement in Section 4.1.1 of the CA that commercial and industrial building do not fall within the definition of a Protected Premises and Facility (PPF) as described by NZS 6806. It is our understanding that section 1.4 of NZS 6806 neither includes such uses nor excludes such uses.	Although Section 1.4 of NZS 6806 does not specifically exclude commercial or industrial buildings it states that the standard applies to a limited range of PPFs used for <b>noise-sensitive activities</b> . Commercial and industrial buildings, other than those specified in section 1.4.1 of the standard, do not typically contain noise-sensitive activities and are therefore excluded from this assessment. This is also supported by the definition of an "activity sensitive to noise" in the AUP, which excludes businesses and commercial premises.	N/A



Ref	Request	Response	Relevant Document / Section
34	Please clarify whether consideration needs to be given to controlling road traffic noise on future residential areas to levels considered appropriate for residential amenity. Please explain why the Operational Noise Assessment ('ONA') assessment is limited to existing and consented PPF's under NZD 6806, given the limitation of these standards in addressing a changing environment.	In assessing noise effects, we applied the standard assessment methodology required by the AUP. Across the different NoRs there are some dwellings that have been assessed that are adjacent to the proposed designation boundary. This is considered as representative of future dwellings that may be constructed near to the new and upgraded road corridors. Therefore, the traffic noise levels will be similar to those already assessed at these dwellings. Mitigation, where required, is typically a low noise road surface which will benefit future receivers as well as existing receivers.	
	<u>Explanation</u> : The ONA has included existing PPFs and those with building consent but which are yet to be built but excludes are all future properties. It is recognised that this is the approach described by NZS 6806. However, most roading projects that NZS 6806 relates to are in either a rural environment or a built up area where the potential for future dwellings is limited. The proposal differs in that the purpose of the intended roads is to facilitate large numbers of new residential dwellings. This being the case, does consideration need to be given to controlling road traffic noise to future residential areas to levels that are considered appropriate for residential amenity? Essentially, is the Project creating a problem for someone else to fix as	Section 5.4 does not suggest the Project is creating a problem for someone else to fix. It indicates the design of new developments should take account of potential traffic noise effects. This is no different to a developer building next to any other busy road in a rural or residential zone in Auckland except that they will know what potential traffic noise to expect from the Project as noise level contours for the design year are available to inform future development. Importantly, Council has zoned the land Future Urban and the roads are required to enable the development of the future residential areas. That development could not take place without the roads and road improvements enabled by this Project.	Section 5.4, Assessment of Traffic Noise and Vibration Effects, Version 1, January 2021
	suggested by section 5.4? In relation to the above point, Auckland Council Practice Note RC 3.2.23 describes assessing noise to sites based in their development potential as described by the AUP. While the practice note confines itself to NZS 6802 and resource consent applications, please explain whether you consider this approach is appropriate for the Project?	The practice note does not apply to this assessment for several reasons. NZS6806 (which the AUP applies to roads within the Auckland Council area) clearly excludes mitigation of future developments unless the location of such development is known (e.g. when building consent has been obtained). Mitigation for individual PPFs relates to the location of the facade (including height and location of noise sensitive rooms), and therefore designing specific mitigation for an unknown receiver is impractical and potentially ineffective. Further mitigation (e.g. fences) may in fact limit access to development and be contrary to the urban design outcomes sought. Applying low noise road surface across the Projects is the most appropriate mitigation.	
35	Please explain whether consideration has been given to achieving the BPO described in s16. Are there areas of the Project where mitigation could easily and effectively be installed to the benefit to PPFs regardless of the level before such mitigation?	Different mitigation methods have been considered for different areas of the Project including low noise road surface and barriers. Barriers do not work in some locations due to topography and may not be in keeping with the urban design approach or access requirements for the future developments. Without knowing if future developments adjacent to the Project will be single storey or multi-storey and where exactly the facades of the future developments will be, the effectiveness of any barrier cannot be determined. Low noise road surface is already proposed for the majority of the arterial roads which will benefit both existing and future receivers.	N/A
36	Please explain the rationale underpinning the timeframe of 2048 is used as a design year in Section 4.1.3. <u>Explanation</u> : In relation to the design year, Section 4.1.3 makes the point that the opening year for the project is yet to be confirmed before going on to describe why 2048 was selected. Is the SGA able to confirm that 2048 is generally in accordance with the requirement of NZS 6806 for it to be $10-20$ years after the completion of a road	Whilst no opening year is confirmed, 2048 is expected to be 10 – 20 years after the completion and therefore in keeping with NZS 6806 requirements.	N/A
37	Please provide further commentary on the risk that traffic flows exceed those anticipated due to some road alignments not being constructed, and whether the effects associated with these risks could lead to a different conclusion being reached in respect of designation the project. <u>Explanation</u> : The ONA notes that the design year does not represent the highest possible traffic flows which, it explains, might eventuate should some of the roads not be constructed. Is the author able to provide some commentary on the risk that any realistic alternatives pose to the Project? Are there scenarios where traffic flows/ noise levels would increase significantly to the point that a different conclusion would be reached with respect to designating the Project	There is no significant risk of different effects arising, because any change in traffic volumes is unlikely to be significant enough (such as doubling or halving of traffic volumes) to alter outcomes. A change in traffic volume of 1/3 would result in a 1 dB change, which is unnoticeable.	N/A
38	In relation to comparing the noise effects against the Do-nothing and Do-minimum scenarios/baselines used for the ONA:	a) The do-nothing levels are based on the Transport model of "Likely future without Drury Projects" also referred to as "2048+ without Drury" which considers the growth of the surrounding area with other projects planned such as Mill Road and Drury Rail stations to be implemented. These traffic volumes	N/A



Ref	Request	Response
	<ul> <li>a) Please justify the use of Do-nothing flows as a baseline for the operational noise effects assessment, given that the Do-nothing noise levels are based on full residential development of the Future Urban area, which the ONA identifies as not being possible without the Project.</li> <li>b) Please clarify the difference in traffic flows between the Do-nothing and Do-minimum scenarios.</li> <li>c) Please explain whether the calculation method used for the Do-nothing noise levels lead to any issues with comparing the Do-minimum levels, which the assessment relies upon.</li> <li>d) Please explain why the analysis methodology explained in Section 5.1.1 of the ONA does not apply to interrupted vehicle flows, and how this methodology addresses intersections, which introduce interrupted flows.</li> <li>e) Table 5-2 demonstrates the accuracy of the modelling through a comparison of a measured level of the existing noise at 116 Waihoehoe Road with a predicted level of road traffic noise at the same point. The conclusion is that the difference of 0.6dB confirms the accuracy of the model. Section 6.1.3 discusses the same measurement but describes the dominant sounds as being birdsong and farm animals with road traffic noise being audible at a distance. Did road traffic noise control the measurement making it a good basis for calibrating the noise model?</li> <li>Explanation: NZS 6806 describes the Do-nothing scenario as the predicted noise levels at design year assuming the Project did not go ahead. As Section 4.1.4 explains, this assumes full growth of the surrounding area (for which the Project is intended to facilitate). Does this mean that the Do-nothing flows are the same as the Do-minimum flows?</li> <li>Based on the answer to the above being yes, the ONA goes on to point out that the Do-nothing flows could not occur as the existing roads could not accommodate that volume of traffic before confirming that the reported do-nothing noise levels are therefore not a feasible option. However, the predicted Do-no</li></ul>	<ul> <li>are supplied by the transport engineers and reflect the requirements of NZS6806 for the Dornoise environment.</li> <li>b) The Do-minimum flows are generally lower than the Do-Nothing flows. The reason is that the nothing scenario assumes that all traffic from the developments would travel on existing road. This is a theoretical scenario that would not occur, nevertheless, a transport model reflecting situation was prepared (refer (a) above). The Do-minimum scenario includes the Drury Proje enables traffic volumes to spread out over existing, upgraded, and new, roads.</li> <li>c) Following the requirements of NZS6806 and basing the assessment of altered roads on the Co of the Do-nothing and Do-minimum scenarios has limited effect on the assessment of the Dr. Network Projects. Only "altered roads" are potentially affected. Of the five NoRs assessed, for a full assessment or all PPFs receive noise levels in Category A only. Only NoR D3 would no assessed as an "altered road" because the relevant noise level change is not sufficiently high as an "altered road" in accordance with NZS 6806, which in turn affects the mitigation require the PPFs receiving noise levels above Category A, several are likely to be removed as they a another Drury Arterial Network NoR area. Overall, following the requirements of NZS 6806 re equitable assessment of all PPFs affected by the Projects, and the accommendations are unl change if the approach was changed to diverge from the Standard approach.</li> <li>d) The assessment has been carried out in accordance with the standard which does not include intersections. The calculation method commonly applied in New Zealand is the Calculation of Traffic Noise, which also does not account for interrupted traffic flows. The majority of interse associated with the Projects already exist, and the assessment of the existing and Do-nothing also does not account for interrupted traffic flows. The majority of interse associated with the Projects already exist, and the assessment of the existin</li></ul>
39	Table 5-2 demonstrates the accuracy of the modelling through a comparison of a measured level of the existing noise at 116 Waihoehoe Road with a predicted level of road traffic noise at the same point. The conclusion is that the difference of 0.6dB confirms the accuracy of the model. Section 6.1.3 discusses the same measurement but describes the dominant sounds as being birdsong and farm animals with road traffic noise being audible at a distance. Did road traffic noise control the measurement making it a good basis for calibrating the noise model?	See response above in 38-e.
40	Has the applicant considered providing a conclusion on the existing noise environment for each of the NoRs?	The information included about the existing environment is considered appropriate for the assessment conclusion in each section is unnecessary.



	Relevant Document / Section
p-nothing	
ne Do- ads only. ng this ojects which	
e comparison Drury Arterial four result in not be gh to qualify irements. Of are inside results in an inlikely to	
ude noise at of Road sections ing scenarios ison of noise	
sing the 24- a slower	
irdsong and Iower than	
	N/A
ent. A	N/A

# (4) Urban design and Landscape and visual effects

Ref	Advice received	Response	Relevant Document / Section
AV1	The proposed Urban Landscape Design Management Plan conditions appear to be quite generic, and do not take into account the place-based recommendations made in the Urban Design and Form Effects and Assessment of Landscape and Visual Effects. Further consideration will need to be given to these matters later in the NoR process (Project-wide).	Not required.	N/A

# (5) Arboriculture

#### Table 4: s92 Response - Arboriculture

Ref	Request	Response	Relevant Document / Section
41	<ul> <li>Please confirm whether the proposed replanting will include a calculation for replacing the ecosystem services including sequestered carbon loss that will result from the proposed tree removals (Project-wide).</li> <li><u>Explanation</u>: While the Applicant has offered to provide 'mitigation' for the proposed tree removals, by definition, mitigation acknowledges that there is a lasting negative effect, and it is preferred that an approach which remedies the impact of tree removals is adopted, where the remedial planting accounts for lost future environmental benefits, including the eco-system services of soil / erosion protection, storm-water reduction, wildlife habitat, and sequestered carbon as outlined in the Applicant's tree values checklist.</li> <li>In consideration of the ecosystem services provided by the trees proposed to be removed for these designations, and specifically carbon sequestration, the loss will also require appropriate remedial planting to achieve the stated objective of central government to be 'carbon neutral' by 2050 and also to align with the sustainability goals of the Auckland Council's 'Low Carbon Strategic Action Plan'.</li> <li>In regards to carbon sequestration, the remedial planting needs to match or exceed the value of total stored carbon which would have been achieved by the existing tree asset at the end of the forecast period. In this instance the forecasted carbon sequestration value is for 30 years, which was chosen as this is a realistic average life span for the trees proposed for removal, and 2050 is the goal that has been set by the government for carbon neutrality under the Climate Change Response (Zero Carbon) Amendment Act.</li> <li>The carbon calculation can be achieved by using the i-Tree Development Team, 2020 forecasting tool to estimate the lost future benefits arising from the proposed tree removals.</li> <li>The remedial planting will need to achieve this same value of stored carbon by 2050 if carbon neutrality is to be achieved, and the actual effects</li></ul>	No, we are not proposing a calculation at this time. This is because the majority of any vegetation removal required to facilitate the Projects and therefore any replanting works will need to be authorised through the regional resource consents for the Projects, which will be sought in the future at detailed design (i.e. 10-20 years from now). We consider it is more appropriate to consider replanting matters holistically at that time. We have added a new clause (condition $23^9$ (c)(viii)) to the Tree Management Plan condition so that any measures developed under that plan are consistent with any equivalent measures proposed via resource consent conditions granted for the Project in relation to managing construction effects on trees: <i>c) The Tree Management Plan shall:</i> ( <i>iii) demonstrate how the tree management measures (outlined in A – C above) are consistent with conditions of any resource consents granted for the project in relation to managing construction effects on trees.</i>	<ul> <li>Appendix A, conditions:</li> <li>For NoR D1, condition 25</li> <li>For NoR D2, condition 26</li> <li>For NoR D5, condition 23</li> </ul>

<sup>9</sup> Condition 25 for NoR D1, Condition 26 for NoR D2, and Condition 23 for NoR D5.



# (6) Historic Heritage

#### Table 5: s92 Response – Historic Heritage

Ref	Request	Response
42	<ul> <li>Please explain how the discovery and subsequent management of non-Māori artefacts found during the development of the arterial network will be undertaken, particularly in relation to the redevelopment of bridges over the Ngākoroa and Hingaia streams (Project-wide).</li> <li><u>Explanation</u>: The potential for finding, and subsequent management of, non-Māori artefacts found during the development of the arterial network, should be addressed in the AEE. Matters that should be considered include conservation treatment (where needed) and eventual ownership or intended repository or display of items recovered.</li> <li>In relation to NoR D2, the proposed transport corridor crosses the Ngākoroa and Hingaia streams and will involve demolition and replacement of the existing bridges.</li> <li>The existing Ngākoroa bridge occupies the site of a series of earlier bridges dating back to (at least) Runcimans bridge of the 1850s. The bridge site is recorded as R12_1171. The effects on this site are not specifically addressed in the historic heritage AEE. They will potentially include modification or destruction of structural elements of earlier bridges or abutments and of earlier road/track approaches, both of which exist beneath the existing bridge.</li> <li>There is also potential for assemblages of artefacts (including waterlogged organic materials) lost or dropped from the bridge to be present in stream bed deposits at this site and that of the Hingaia Stream bridge (R12_1152). Both bridges were extensively used during the New Zealand Wars. The Ngākoroa Stream bridge is close to the site of the Commissariat Redoubt and wharves, Runciman's homestead and wharf (which was also used to ship coal from Drury) and a Tauranga waka (Māori canoe landing site).</li> <li>We consider that the effects on the Ngākoroa and Hingaia bridge sites including potential artefact finds and how they will be managed are not fully addressed in the application.</li> <li>The p2 and D5 NoRs are adjacent to or within the extent of cemeteries (S</li></ul>	<ul> <li>Methods for the discovery and management of artefacts are set out in the proposed Heritage and Archaeologica Management Plan condition 22<sup>10</sup> (HAMP). The HAMP will be prepared in consultation with Council, HNZPT and I Whenua prior to the Start of Construction for a Stage of Work.</li> <li>The HAMP condition on the proposed designations specifically covers: <ul> <li>The names of agencies that will need to be involved should discoveries be made</li> <li>Specific areas to be investigated, monitored and recorded to the extent these are directly affected by the</li> <li>Inclusion of HNZ authorities or those to be sought.</li> </ul> </li> <li>The sites near the Ngakoroa and Hingaia Streams are known sites and an HNZPTA authority will be sought at de design once the construction methodology has been confirmed and effects on these sites is better understood. Area a number of sites within the NOR D2 Project area, an authority will be sought for the Project works throughout (or stage of works). The methodology for the discovery of artefacts associated with these sites will be included in authority application and within the HAMP.</li> <li>Further information on standard practice for discovery is provided below. Should pre-1900 European material be in the works, these will be the property of the landowner, as per Objective 7 within Heritage New Zealand Pouher Taongas Statement Of General Policy: the Administration Of The Archaeological Provisions.</li> <li>The conservation of material which requires specialist input, such as waterlogged wood of a bridge structure or of be managed using standard conservation methodologies with the guidance of the University of Auckland Conservation who will be contacted as soon as the material is exposed.</li> <li>Once the material is analysed and reported on for the final report under HNZPTA conditions, the material will be or the Papakura Museum and similar entities for display. This could include a public Project display cabinet, which the material could help the public engage</li></ul>
43	Please explain how the discovery of graves will be managed (NoR D2 and D5). <u>Explanation:</u> The D2 and D5 NoRs are adjacent to or within the extent of cemeteries (St Johns Church graveyard – D2; Papakura Cemetery – D5). While it would appear unlikely that unmarked or unrecorded graves will be impacted, this	It is considered very unlikely that unmarked graves will be exposed during works for NoR D2 (St John's Church a Cemetery) and NoR D5 (Papakura Cemetery). As can be seen in the images below from the Drury Arterial Network Historic Heritage Assessment, both Norrie Road (previously Great South Road) and Ōpāheke Road were in place the graves. No works are proposed with the scheduled site of St Johns Church and Cemetery and minimal works the edge of the Papakura Cemetery site. Although part of the Papakura Cemetery has been recorded as an



	Relevant Document / Section		
cal	Appendix A, conditions:		
d Mana	•	For NoRs D1, D3, D4 and D5, condition 22	
	•	For NoR D2, condition 23	
he Project			
detailed As there out the area in the			
e exposed ere			
cloth, will ervation			
e offered to n the			
a and work ace before ks within	N/A		

Ref	Request	Response	Relevant Document / Section
	possibility should be addressed since it is not uncommon in historic cemeteries to find unrecorded burials such as pauper graves in unexpected locations The discovery and disinterment of burials would potentially have an impact on affected persons, particularly descendants of the individuals interred. This community of interest may include New Zealanders of Pākehā or Māori descent, and/or persons resident overseas. In my opinion, the potential effects of the discovery of graves and how they will be managed are not fully addressed in the application and would be of interest to persons who may be affected. For example, it may be appropriate to address identification and reinterment of disinterred individuals, should graves be found.	archaeological site (Presbyterian section), the graves in proximity to the proposed designation boundary are more recent(see Figure 2 where no graves are shown at this location in 1960). In the unlikely event that graves are discovered during works, this will be managed appropriately. The exposure of graves will be in accordance with a HNZPTA authority which will be sought at detailed design and included in the HAMP. Any exposure will be hand-removed by a suitably qualified specialist with the archaeologist, such as a bioarchaeologist. Stakeholders who determine the reinterment process, location, and any post-excavation analysis will likely include the New Zealand Police, Auckland Council, HNZPT, manawhenua, necessary representatives of Saint Johns Church or Auckland Council (Papakura Cemetery), and the Ministry of Culture and Heritage.	



Ref	Request	Response
		Project polygons Project poly
44	Please identify the extent of vibration effects on scheduled historic heritage places, and in particular the St Johns Church graveyard and also Papakura Cemetery (NoR D2 and D5). <u>Explanation</u> : Vibration effects on the church are briefly addressed and indicate that the thresholds for damage may be exceeded (p.46) and that there is the potential for 'cosmetic damage' to buildings such as cracking. This is a matter of concern. St Johns Church is a timber framed and clad building. The structure itself is not in the same risk category as an unreinforced masonry building. However the building has historic stained glass windows (see photo of one example). These are potentially made of very thin and brittle glass, in colours or patterns that are difficult or impossible to replace. The associated graveyard contains multiple unreinforced stone or masonry grave markers including tablets and obelisks (see photos) including some from the New Zealand Wars of the 1860s. Some of these are very close to the existing road and are potentially at significant risk of damage from excessive construction vibration.	Construction vibration levels at St Johns Church and cemetery (Scheduled Extent of Place 707), are predicted 2.5 mm/s PPV criterion based on the worst-case equipment operating at the construction boundary. A Schedu Construction Noise and Vibration Management Plan will be prepared (as set out in the proposed designation or this location to assess potential construction vibration management plans, effects and methodologies for herit buildings and changes could be made to the construction methodology to minimise vibration nearer the time. A suitably qualified conservator will be consulted to recommend methods of mitigation for the Scheduled St Jo and associated surface grave structures. This will include the stained-glass windows and other vulnerable elembuilding and surrounds. This requirement has been added to HAMP Condition 23(b)(viii) of NoR D2 in Append follows: 23(b) The objective of the HAMP is to protect historic heritage and to remedy and mitigate any residual effer as practicable. To achieve the objective, the HAMP shall identify:(viii) methods to protect or minimise damage to the St Johns Anglican Church and Cemetery (AUP S Site 707) during project works as far as practicable based on pre construction advise from a specific construction with stakeholders will occur such as the St John's Church, Auckland Council, HNZPT, the Ministry and Heritage and descendants of the plot owner (if known). These requirements and methodologies will be include archaeological management plan as part of the Project.





	Relevant Document / Section
o showing	
to exceed e to the onditions) at age	
nns Church nents of the x A, as	Appendix A, NoR D2 Condition 23(b)(viii)
cts as far	
cheduled cialist	
n works, of Culture uded in the nent or	

Ref	Request	Response	Relevant Document / Section
	should be avoided to the extent possible rather than just monitored to determine if damage was pre-existing. Further information is required to better understand the effects on these identified historic heritage places.	It is noted that the section of the Papakura Cemetery adjacent to the works area is not a Scheduled Historic Site. The south-east corner of Papakura Cemetery is adjacent to the construction boundary of NoR D5. This area of the cemetery is the returned servicemen section, a newer part of the cemetery established post-1900. The cemetery area within 21m of the construction boundary could experience vibration levels of up to 2mm/s PPV based on the worst-case construction scenario. Since only walking and cycling facilities are proposed to be constructed, smaller equipment may be used (e.g. plate compactors rather than vibratory rollers). A Schedule will be prepared to look at the construction vibration management and methodologies that are being prepared for heritage buildings / cemeteries and where necessary changes could be made to the construction methodology to minimise vibration nearer the time. In addition, management of construction will take account of any active service times to avoid disruption due to construction noise. There are two other Scheduled heritage sites adjacent to NoR D2 works – Aroha Cottage (Scheduled Extent of Place 704) and Redoubt Wharves (Scheduled Extent of Place 2173). These sites could experience vibration levels of up to 2.5 mm/s PPV for Aroha Cottage and 2mm/s PPV for the Redoubt Wharves based on the worst-case construction methodology to minimise vibration levels of up to 2.5 mm/s Cenedule will be prepared for these sites and where necessary changes could be made to the construction methodology to minimise vibration levels of up to 2.5 mm/s PPV for Aroha Cottage and 2mm/s PPV for the Redoubt Wharves based on the worst-case construction methodology to minimise vibration nearer the time.	

# (7) Parks Planning

# Table 6: s92 Response – Parks Planning

Ref	Request	Response	Relevant Document / Section
45	In relation to NoR D1, please provide an assessment detailing it's effects on the blue- green network in the Drury-Opaheke Structure	The potential effects of the proposed SH22 Upgrade on the blue-green network were assessed as part of the Assessment of Landscape and Visual Effects (section 6.3.1), the Assessment of Ecological Effects (section 6.4.3) and summarised in the Assessment of Effects on the Environment (section 9.1). The Urban Design Framework and Evaluation also made urban design recommendations relating to the blue-green network in section	Section 6.3.1, Assessment of Landscape and Visual Effects, Version 1, January 2021
	Plan and the proposed future delivery of a greenway connection along the Ngakaroa Esplanade (NoR D1).	<ul><li>4.4.</li><li>In summary, the proposed upgrade of SH22 will include the provision of safe active mode facilities that will improve connectivity to recreational facilities (including Ngakoroa Reserve and the Drury Sports Complex). This will include the ability for future active mode tie ins to the proposed</li></ul>	Section 6.4.3, Assessment of Ecological Effects, Version 1, January 2021
		greenways and recreational corridors anticipated by the Drury-Ōpāheke Structure Plan Blue-Green Network. In addition, the Project will result in a net increase in green infrastructure within the Project area associated with street trees, berm and stormwater	Section 9.1, Assessment of Effects on the Environment, Version 1, January
		plantings and planted stormwater wetlands, resulting in improved visual amenity for road users and adjacent audiences. The future Project landscape planting will provide an opportunity to tie into the proposed vegetated corridors anticipated by the Drury -Ōpāheke Structure Plan Blue-Green Network.	2021 Section 4.4, Urban Design Framework and Evaluation, Version
		The implementation of these positive effects and opportunities is represented in the Urban Landscape and Design Management Plan (conditions 9, 10 and 11). In particular:	1, January 2021
		9(d)To achieve the objective, the ULDMP(s) shall provide details of how the Project:	
		<ul> <li>(i) is designed to integrate with the adjacent urban (or proposed urban) and landscape context, including the surrounding existing or proposed topography, urban environment (i.e. centres and density of built form), landscape character, and open space zones;</li> <li>(ii) provides appropriate walking and cycling connectivity to, and interfaces with, existing or proposed adjacent land uses, and walking and cycling connectivity to, and interfaces with, existing or proposed adjacent land uses, and walking and cycling connectivity to, and interfaces with, existing or proposed adjacent land uses, and walking and cycling connectivity to, and interfaces with, existing or proposed adjacent land uses, and walking and cycling connections;</li> </ul>	
46	In relation to NoR D2, please provide an assessment detailing it's effects on the blue- green network in the Drury-Opaheke Structure Plan and the proposed future delivery of a greenway connection along the Hingaia stream esplanade reserve (NoR D2).	The potential effects of the proposed Jesmond to Waihoehoe Road West FTN Arterial on the blue-green network were assessed as part of the Assessment of Landscape and Visual Effects (section 6.3.1), the Assessment of Ecological Effects (section 6.4.3) and summarised in the Assessment of Effects on the Environment (section 9.1). The Urban Design Framework and Evaluation also made urban design recommendations	Section 7.3.1, Assessment of Landscape and Visual Effects, Version 1, January 2021
		relating to the blue-green network in section 5.8. In summary, the proposed Jesmond to Waihoehoe Road West FTN Arterial will include the provision of safe active mode facilities that will improve active mode connectivity to recreational facilities (Drury Sports Complex, Drury Domain and open space planned within Auranga Development) and passive open space areas (north of Drury Sports Complex and the esplanade reserves associated with Ngakoroa and Hingaia Streams). This will	Section 7.4.3, Assessment of Ecological Effects, Version 1, January 2021



Ref	Request	Response	Relevant Document / Section
		include the ability to tie into the proposed greenways and recreational corridors anticipated by the Drury -Opāheke Structure Plan Blue-Green Network.	Section 16.1, Assessment of Effects on the Environment, Version 1, January 2021
		In addition, the Project will result in a net increase in green infrastructure within the Project area associated with street trees, berm and stormwater plantings, resulting in improved visual amenity for road users and adjacent audiences. The future Project landscape planting will provide an opportunity to tie into the proposed vegetated corridors anticipated by the Drury -Ōpāheke Structure Plan Blue-Green Network.	Section 5.8, Urban Design Framework and Evaluation, Version
		The implementation of these positive effects and opportunities is represented in the Urban Landscape and Design Management Plan (conditions 9, 10 and 11). In particular:	1, January 2021
		9(c)To achieve the objective, the ULDMP(s) shall provide details of how the Project:	
		<ul> <li>(i) is designed to integrate with the adjacent urban (or proposed urban) and landscape context, including the surrounding existing or proposed topography, urban environment (i.e. centres and density of built form), landscape character, and open space zones;</li> <li>(ii) provides appropriate walking and cycling connectivity to, and interfaces with, existing or proposed adjacent land uses, and walking and cycling connectivity to, and interfaces with, existing or proposed adjacent land uses, and walking and cycling connections;</li> </ul>	
47	In relation to NoR D5, please provide an assessment detailing it's effects on access to the proposed Opaheke Park shown in the Bellfield	The Project will improve active mode connectivity to recreational facilities including the proposed upgrades to Ōpāheke Park and the Ōpāheke Reserve Sports Park. The Project will also include the ability to tie into the proposed greenways and recreational corridors anticipated by the Drury- Ōpāheke Structure Plan Blue-Green Network.	N/A
	Masterplan and Opaheke park concept plan (included as Appendix 1 to this letter) and how this will be provided for during and after project construction works are completed, particularly in relation to the finished ground levels for the widened Opaheke Road corridor and proposed new bridge over Slippery Creek. For example,	The purpose of this Project is to primarily provide improved active mode facilities along the Ōpāheke Road – adjacent to the Ōpāheke Park. This can be achieved through providing a widened berm area (widening is generally to the northern side of the road), and it is anticipated that the existing road levels will remain. There are new active mode bridges proposed for either side of the bridge over Ōtūwairoa (Slippery) Creek which can be graded into the existing levels either side of the bridge. Formation of a new access to Ōpāheke Park as proposed in the concept plan will be maintained, with an upgraded active mode crossing of the access provided. During construction, access will be maintained to the Ōpāheke Park. In summary, there will be minimal impact from on the proposed accessway and car park as shown in the concept plan. The Project will improve	
	how will these finished ground levels affect the feasibility of proposed carpark and pedestrian access links into Opaheke Park from Opaheke Road, as shown on the concept plan? (NoR D5).	access to the park through walking and cycling facilities.	





# **Appendix B – Further Engagement Details**

#### Response to Request 4.

Engagement with Project partners, stakeholders and affected landowners was considered in the identification of preferred options, design refinement, designation boundaries and assessment of effects on the environment. It was also used to provide sufficient land to undertake the works and undertake any mitigation measures to avoid, remedy and mitigate any potential adverse effects on those parties.

The following sections provide further information to support the information provided in Part C of the Assessment of Effects on the Environment and Appendix A – Assessment of Alternatives and should be read in conjunction with these reports.

#### Ngā Manawhenua

Feedback received from Manawhenua fed into the identification of preferred alignments. Table 2 below summarises the feedback and project responses.

#### Table 7: Manawhenua feedback summary

Project	Feedback	Project response
Highway 22 upgrade suggested widening to the southeast at the northern extent, to avoid the significant ecological area (Ngakoroa Stream) and to then widen to the northwest further south (central part of SH22 options) where it starts to straighten, to reduce stream loss and impact on Ngakoroa Reserve. Manawhenua also identified that the developers of Auranga town centre intend to develop around the artificial wetland so suggested widening to the east in that location.		Manawhenua suggestions were considered and widening was confirmed in line with their feedback. The design did however result in fill slopes extending into the Ngakoroa Reserve. Fill slopes in the northern extent of the reserve are due to the need to raise the approach to the Ngakoroa Stream bridge to achieve required flood levels. Surrounding Great South Road and the southern half of the reserve to MacPherson Road, fill slopes into the reserve are required to provide for road widening and a tie into Great South Road, achieving the required horizontal curvature and reducing superelevation. Impacts were minimised where possible.
Jesmond Road	Feedback from Manawhenua was received at two hui, on 30 August and 3 October 2019. Manawhenua noted the existing streams but that none of them were major enough for waka route. Manawhenua see this as an opportunity for stream enhancement, and to replace culverts with bridges.	Opportunities for stream enhancement and stream works will be explored during detailed design and regional consenting phases.
Bremner Road (Central)	Feedback from manawhenua was received at two hui, on 30 August and 3 October 2019. Manawhenua indicated the Ngakoroa Stream was a major travel route for Maori therefore there is potential for undiscovered	Option B - widen to the south was confirmed as the preferred option, reducing impacts on the coastal marine area. An Assessment of Effects on Historic Heritage was undertaken.





Project	Feedback	Project response
	archaeological remains. A heritage/archaeological investigation was requested to be undertaken. Option B was preferred by manawhenua, to avoid effects on marine significant ecological areas. Reclamation of the coastal marine area is not supported by manawhenua.	
Bremner Road (East)	Feedback from Manawhenua was received at two hui, on 30 August and 3 October 2019. Manawhenua expressed preferences for Option B1, D or D1 due to stormwater constraints and these options having the most direct transport connection. Manawhenua indicated stormwater management was a key concern for the alignment through the floodplain and upstream/downstream effects. Ngati Tamaoho indicated a preference for bridges instead of reclaiming land or culverting, and that stormwater treatment devices should be located outside of the floodplain. Ngati Tamaoho indicated an opportunity for a green corridor to be established underneath the bridge of Option D1.	Manawhenua feedback was considered in determining the preferred option. Feedback on flooding was taken forward to design, constructing a new bridge over Hingaia Stream and removing the Norrie Road Bridge will have a positive impact on flooding effects. Opportunities were noted for future detailed design and regional resource consenting phases.
Waihoehoe Road (West)	Feedback from Manawhenua was received at two hui, on 30 August and 3 October 2019. Manawhenua did not identify a preference of any option. At the second hui, Ngāti Tamaoho expressed their desire for the existing industrial sites that connect / go through the awa to be removed. Te Ākitai Waiohua expressed concerned about the potential social impact of a rail station being located on a large number of properties.	The Project team noted no preference for options expressed by Manawhenua. Feedback on industrial properties and rail station were not within the scope of this Project.
Waihoehoe Road (East)	The three options and the emerging preferred option were shared with manawhenua at hui on 20 February 2020. No specific concerns or comments were raised by manawhenua.	Project team noted no concerns and no preference for options expressed by Manawhenua.
Ōpāheke North-South connection	Feedback from Manawhenua was received at two hui, on 30 August and 3 October 2019. Manawhenua did not express an option preference. However, they recommended that bridges should cross the entire floodplain and embankments should be minimised. Their preference was to amend the design to keep embankments out of the floodplain.	The project team noted no preference for options expressed by Manawhenua. For the indicative design it was explained that the bridges have been designed to mitigate flood hazard effects. The Project team also explained that there will be a number of factors that will influence the design of bridges at the detailed design phase. This includes flood hazard effects, cost and regional consenting matters such as ecology



New Zealand Government

Project	Feedback	Project response
	Manawhenua also noted the desire to avoid kahikatea trees that were known in the area.	as well as input from Manawhenua at this stage. Kahikatea trees have been avoided by the Project.
Ponga Road	The three options and the emerging preferred option was shared with manawhenua at hui on 20 February 2020. No specific concerns or comments were raised by mana whenua about the options. Manawhenua raised an area of interest in the high section of Ponga Road (out of the project area).	Project team noted no concerns and no preference for options expressed by Manawhenua.
Ōpāheke Road (Rural section)	The three options and the emerging preferred option was shared with manawhenua at hui on 20 February 2020. No specific concerns or comments were raised by manawhenua.	Project team noted no concerns and no preference for options expressed by Manawhenua.
Ōpāheke Road (Urban Section) Settlement Road intersection	The options and the emerging preferred option were shared with Manawhenua at hui on 2 July 2020. Manawhenua noted any upgrade to the intersection is a good outcome. They also noted they would prefer to retain any native vegetation.	Project team noted Manawhenua view that any option would be a good outcome. Retention of native vegetation was considered in the assessment of preferred options.

Proposed designation conditions were drafted in collaboration with Manawhenua which require Manawhenua to be invited by Auckland Transport and Waka Kotahi to prepare a Cultural Advisory Report and require a Cultural Monitoring Plan to be prepared for the Projects. These conditions will assist in understanding and identifying Ngā Taonga Tuku Iho ('treasures handed down by our ancestors') affected by the projects, to inform their management and protection, and will identify methods for undertaking cultural monitoring to assist with management of any cultural effects during construction.

# **KiwiRail**

KiwiRail is a Project Partner and the southern rail network forms a key part of the Supporting Growth Indicative Strategic Transport Network. Following engagement with KiwiRail and collaborative work on the wider transport network, the Drury Arterial Network has provided for the future upgrade of the rail corridor, and KiwiRail's interests, including:

- Raising and widening Waihoehoe Road West rail bridge to the north of the existing road corridor to enable suitable clearance and acceptable curve radii for future four tracking of the rail network.
- Providing safe grade separation of Ōpāheke Road and the NIMT for general traffic, pedestrians and cyclists.
- s176 approval is required from KiwiRail for any works within their existing designation
- A Network Utility Management Plan is proposed as a condition on the designations which will be prepared in consultation with KiwiRail.



#### Heritage New Zealand Pouhere Taonga

Information provided in the AEE sufficiently describes the engagement with HNZPT. The Drury Arterial Network has avoided key scheduled sites of historic heritage and proposes management measures through the proposed Heritage and Archaeology Management Plan(s), Cultural Advisory Report(s), Cultural Monitoring Plan(s) and future HNZPT authorities.

#### **Ministry of Education**

Information provided in the AEE sufficiently describes the engagement with the Ministry of Education. NoR D2 largely avoids the future Drury West Primary School site and the preferred alignment for the Jesmond to Bremner Link sought to avoid severing the future MoE site at 281 Jesmond Road. The Crown (MoE) has sold a southern portion of the site to Auckland Council to facilitate the future Jesmond to Bremner Link. The final alignment is expected to adjoin the southern boundary of the school. However, AT has proposed to designate enough land to ensure the road can be constructed in the existing environment, including sufficient space for earthworks and construction area. There are ongoing communications with MoE on the timing and proposed design of both the MoE's and Auckland Transport's respective works.

## **Department of Conservation (DOC)**

Information provided in the AEE sufficiently describes the engagement with DOC.

## Fire and Emergency New Zealand

As a result of engagement with FENZ, a site for a proposed fire station was identified by FENZ along the SH22 corridor. Prior to this engagement the Project Team had proposed to designate the site for a construction area. Following engagement, and with ongoing communication with FENZ, the construction area was able to be reduced on the site to make it viable for FENZ proposed use. Ongoing engagement with FENZ is being undertaken by Waka Kotahi to discuss the operational requirements of the site on SH22 (this is outside the scope of this Project).

#### **Network Utilities providers**

Information provided in the AEE sufficiently describes the engagement with Network Utility Providers. Effects on network utility providers are managed through the proposed NUMP and that Network Utility Operators with existing infrastructure located within the proposed designation will not require written consent under section 176 of the RMA for those activities identified in the AEE.

#### **Developers**

Information provided in the AEE sufficiently describes the engagement with developers that resulted in design refinement.

#### Landowners and community

Overview of engagement undertaken and key themes raised throughout these phases are provided in Section 5.2.3 of the AEE. The table below expands on the information provided in Section 5.2.3 of the AEE and should be read in conjunction with that section.



New Zealand Government

Table 8:	Lando	Table 8: Landowner and Community feedback summary	ummary
Phase	Ref	Key Themes Raised	Project Response
	(a)	Access to properties during and after construction	Access to all existing properties will be maintained during construction and operation of the projects. The management of access during construction is provided for in the CTMP condition 17 <sup>10</sup> (b)(vi).
	(q)	Loss of amenity/rural lifestyle and change of sense of place	It was acknowledged by the community and landowners that the area is changing and it is understood that most of the land impacted by the Drury Arterial Network has been signalled for urban development and growth by Auckland Council through Future Urban Zoning in the Auckland Unitary Plan, the Drury-Õpāheke Structure Plan and proposed private plan changes to rezone land. The proposed road upgrades will respond to this growth in a changing environment.
6			Amenity and landscape effects of the Drury Arterial Network have been considered, and any required mitigation proposed (fed into the proposed conditions) in the following assessments lodged to Council:
իսո։ – հույ			<ul> <li>Assessment of Landscape and Visual Effects and conditions proposed under the ULDMP</li> <li>Assessment of Construction Noise and Vibration Effects and conditions proposed under the CNVMP and Schedules</li> <li>Assessment of Traffic Nosie and Vibration Effects and conditions proposed under the CTMP.</li> </ul>
:t əsedq	(c)	Loss of value and ability to sell	Concerned landowners were informed of the Public Works Act 1981 (PWA) and Resource Management Act 1991 (RMA) processes.
	(p)	Site acquisition / land development	Concerned landowners were informed of the PWA processes and ability to develop sites in agreement with the requiring authority through RMA s176 approval processes.
	(e)	Alignment concerns	Alternatives assessment process and outcomes was explained to concerned landowners and reasons for the preferred alignments discussed.
	(Ĵ)	Uncertainty and project timing	The Project Team provided project updates and confirmation of the proposed designation boundary once investigations were complete. The Project Team also advised landowners and the community that there is commitment to route protect but there is currently no funding to construct the projects and they would likely occur ten to 20 years in the future.

**()** 

Phase 2: December 2019	Ref         (j)         (j) <th>Key Themes Raised Alignment concerns Loss of property Loss of amenity Timing for construction</th> <th>Project Response         Condition 2<sup>11</sup> Project Information is proposed which ensures a Project website, or equivalent virtual information source, will be established. The Project website will provide information on the status of the Projects, anticipated construction timeframes and contact details for enquiries.         See (e) above.         Landowners were informed of the PWA processes for acquisition of property or temporary use of land during construction. At detailed design in the future, exact land requirement will be confirmed with the affected landowner at that time. It was also explained that the requiring authority will review the designation boundary after works have been completed. This is provided for in Condition 3<sup>12</sup>, Designation Review.         See (f) above.</th>	Key Themes Raised Alignment concerns Loss of property Loss of amenity Timing for construction	Project Response         Condition 2 <sup>11</sup> Project Information is proposed which ensures a Project website, or equivalent virtual information source, will be established. The Project website will provide information on the status of the Projects, anticipated construction timeframes and contact details for enquiries.         See (e) above.         Landowners were informed of the PWA processes for acquisition of property or temporary use of land during construction. At detailed design in the future, exact land requirement will be confirmed with the affected landowner at that time. It was also explained that the requiring authority will review the designation boundary after works have been completed. This is provided for in Condition 3 <sup>12</sup> , Designation Review.         See (f) above.
Phase 3: May to June 2020	(¥) (E) (¥)	Active transport paths as an alternative to cars Highlighted the existing dangerous environment for active transport and the importance of lowering road speeds speeds property (acquisition/loss of value/access)	The Drury Arterial Network includes active mode facilities on all corridors. The Drury Arterial Network includes active mode facilities on all corridors. Road speeds will be reduced as the areas are urbanised. See (a), (b), (c), (d) and (h) above.

<sup>41</sup> Condition 2 for NoR D2, D3, D4 and D5. Condition 3 for NoR D1. <sup>12</sup> Condition 3 for NoR D2, D3, D4 and D5. Condition 4 for NoR D1.



**()** 

Phase	Ref	Key Themes Raised	Project Response
	(u)	Alignment concerns	See (e) above.
	(o)	impact to property boundaries	See (h) above.
	(d)	Timing of construction	See (f) above.
	(b)	Timing of property acquisition	Property owners were informed of the PWA processes and that the requiring authority would reach out 2-3 years prior to construction to discuss property acquisition. Condition 2 <sup>13</sup> <i>Project Information</i> (as noted above in (f)) will keep property owners, and the public, updated on project timing.
	(r)	Ongoing tenure of property	Concerned landowners were informed of the PWA processes, that they were able to continue using their properties as they exist and the ability to develop sites in agreement with the requiring authority through RMA s176 approval processes.
	(s)	property (acquisition/loss of value/access)	See (a), (b), (c), (d) and (h) above.
oer 2020	(t)	alignment of the proposed intersection	See (e) above.
e 4: Octol	(n)	Timing for construction of the project	See (f) above.
sedq	()	Safety issues with the existing intersection and considered that a roundabout would not improve safety (specifically for NoR D5).	In response, the Project team drafted a memo to the Papakura Local Board to address the concerns and encouraged local board members to share this information with any community members and/or direct any queries to the Project team.

<sup>13</sup> Condition 2 for NoR D2, D3, D4 and D5. Condition 3 for NoR D1.



**(** 

# Appendix C – Properties predicted to receive over the 70dB LAeq adopted limit for construction noise before mitigation

# NoR D1

Receiver Addresses exceeding 70dB criteria pre-mitigation	Туре
14 Burberry Road	Residential
15 Burberry Road	
160 Karaka Road	
18 Burberry Road	
200 Karaka Road	
250 Karaka Road	
332 Karaka Road	
351 Karaka Road	
36 Pitt Road	
370 Karaka Road	
373 Karaka Road	
41 Jesmond Road	
411 Karaka Road	
435 Karaka Road	
462 Karaka Road	
5 Burberry Road	
7 Woodlyn Drive	
73 Mercer Street	Commercial
81 Mercer Street	
90 Karaka Road	
26 Mercer Street	
300 Karaka Road	
415 Karaka Road	
60 Mercer Street	
64 Jesmond Road	







Receiver addresses exceeding 70dB criteria pre-mitigation	Туре
125 Jesmond Road	Residential
288 Jesmond Road	
101 Waihoehoe Road	
31 Waihoehoe Road	
235 Jesmond Road	
169 Jesmond Road	
201 Jesmond Road	
5 Fitzgerald Road	
97 Waihoehoe Road	
28 Waihoehoe Road	
31 Bremner Road	
71 Waihoehoe Road	
131 Jesmond Road	
256 Jesmond Road	
81 Waihoehoe Road	
45 Waihoehoe Road	
64 Jesmond Road	
7 Fitzgerald Road	
171 Waihoehoe Road	
28 Fitzgerald Road	
14 Cameron Place	
341 Jesmond Road	
97 Waihoehoe Road	
201 Jesmond Road	
224 Jesmond Road	
236 Great South Road	Commercial
222 Great South Road	
11 Bremner Road	
11 Bremner Road	
38 Firth Street	
141 Jesmond Road	
64 Jesmond Road	
38 Bremner Road	
233 Great South Road	
35 Firth Street	
48 Creek Street	
22 Norrie Road	
40 Firth Road	





New Zealand Government



Receiver addresses exceeding 70dB criteria pre-mitigation	Туре
67 Waihoehoe Road	
233 Great South Road	
251 Great South Road	
39 Firth Street	
48 Firth Street	
35 Creek Street	
262 Jesmond Road	
43 Firth Street	
38 Bremner Road	
38 Bremner Road	
16 Norrie Road	
137 Jesmond Road	
38 Bremner Road	
10 Tui Street	
48 Creek Street	
45 Firth Street	
214 Great South Road	

Receiver addresses exceeding 70dB criteria pre-mitigation	Туре
168 Waihoehoe Road	Residential
432 Waihoehoe Road	
201 Waihoehoe Road	
185 Waihoehoe Road	
221 Cossey Road	
412 Waihoehoe Road	
171 Waihoehoe Road	
336 Waihoehoe Road	
460 Waihoehoe Road	
26 Fielding Road	
196 Waihoehoe Road	
297 Waihoehoe Road	
10 Appleby Road	
297 Waihoehoe Road	
211 Waihoehoe Road	
319 Waihoehoe Road	



New Zealand Government

Receiver addresses exceeding 70dB criteria pre-mitigation	Туре
105 Walker Road	Residential
115 Walker Road	
201 Sutton Road	
28 Ponga Road	
285 Sutton Road	
36 Ponga Road	
48 Ponga Road	
6 Ponga Road	
68 Ponga Road	
70 Hunua Road	Commercial
85 Boundary Road	
141 Boundary Road	
35 Hunua Road	

#### NoR D5

Receiver addresses exceeding 70dB criteria pre-mitigation	Туре
Bellfield Units 10	Residential -
Bellfield Units 11	Rural
Bellfield Units 12	
Bellfield Units 13	
Bellfield Units 14	_
Bellfield Units 15	
Bellfield Units 16	
Bellfield Units 17	
Bellfield Units 18	
Bellfield Units 2	
Bellfield Units 3	
Bellfield Units 32	
Bellfield Units 33	
Bellfield Units 4	_
Bellfield Units 5	
Bellfield Units 6	
Bellfield Units 7	
Bellfield Units 8	
Bellfield Units 9	
Bellfield Units 97	
Bellfield Units 98	





New Zealand Government

Receiver addresses exceeding 70dB criteria pre-mitigation	Туре
Bellfield Units 99	
1 Lorelei Place	
106 Opaheke Road	
114 Opaheke Road	
120 Ponga Road	
122 Opaheke Road	
126 Ponga Road	
2 Lorelei Place	
211 Opaheke Road	
215 Ponga Road	
216 Opaheke Road	
231 Opaheke Road	
235 Opaheke Road	]
300 Sutton Road	
4 Lorelei Place	
61 Ponga Road	1
70 Ponga Road	1
74 Ponga Road	
86 Opaheke Road	
88 Opaheke Road	
93 Opaheke Road	
95 Opaheke Road	
97 Opaheke Road	
Bellfield Units 34	1
1/15 Settlement Road	Residential -
2/15 Settlement Road	Urban
1 /21 Opaheke Road	1
1-4/19 Opaheke Road	1
1/17 Settlement Road	
20 Opaheke Road	
20 A Opaheke Road	1
2/14 Alexander Street	
3/14 Alexander Street	]
16 B Alexander Street	]
21 Settlement Road	]
1/23 Settlement Road	1
2/23 Settlement Road	1
25 Settlement Road	1
19 King Edward Avenue	1
	1



New Zealand Government



Receiver addresses exceeding 70dB criteria pre-mitigation	Туре
1/17 King Edward Road	
3 /16 Settlement Road	
2/14 Settlement Road	
1/16 Settlement Road	
2 /16 Settlement Road	
1/14 Settlement road	
17 Korakora Lane	
19 Korakora Lane	
154 Ponga Road	Commercial
174 Ponga Road	



A



New Zealand Government

# Appendix D – Properties exceeding construction vibration amenity criteria of DIN 4150 before mitigation

#### NoR D1

Receiver Address Exceeding Amenity criteria pre-mitigation	Туре
160 Karaka Road	Residential
200 Karaka Road	
329 Karaka Road	
335 Karaka Road	
351 Karaka Road	
370 Karaka Road	
435 Karaka Road	
462 Karaka Road	
5 Burberry Road	

#### NoR D2

Receiver Address Exceeding Amenity criteria pre-mitigation	Туре
201 Jesmond Road	Historic/Sensitive
9 Cameron Place	
101 Waihoehoe Road	Residential
125 Jesmond Road	
131 Jesmond Road	
144 Bremner Road	
169 Jesmond Road	
235 Jesmond Road	
28 Waihoehoe Road	
281 Jesmond Road	
288 Jesmond Road	
3 Fitzgerald Road	
31 Bremner Road	
31 Waihoehoe Road	
5 Fitzgerald Road	
71 Waihoehoe Road	
8 Flanagan Road	
97 Waihoehoe Road	
37 Bremner Road	
256 Jesmond Road	
11 Bremner Road	Commercial
110 Karaka Road	



Receiver Address Exceeding Amenity criteria pre-mitigation	Туре
141 Jesmond Road	
16 Norrie Road	
22 Norrie Road	
222 Great South Road	
233 Great South Road	
236 Great South Road	
251 Great South Road	
262 Jesmond Road	
35 Creek Street	
35 Firth Street	
38 Bremner Road	
38 Firth Street	
39 Firth Street	
48 Creek Street	
48 Firth Street	
5 Bremner Road	
64 Jesmond Road	
67 Waihoehoe Road	
14 Bremner Road	
15 Bremner Road	
16 Bremner Road	
17 Bremner Road	
223 Great South Road	
40 Firth Street	

Receiver Address exceeding amenity criteria pre-mitigation	Туре
168 Waihoehoe Road	Residential
196 Waihoehoe Road	
201 Waihoehoe Road	
221 Cossey Road	
251 Waihoehoe Road	
31 Appleby Road	
336 Waihoehoe Road	
412 Waihoehoe Road	
432 Waihoehoe Road	
185 Waihoehoe Road	Commercial



New Zealand Government

Receiver Address Exceeding Amenity criteria pre-mitigation	Туре
105 Walker Road	Residential
115 Walker Road	
201 Sutton Road	
28 Ponga Road	
36 Ponga Road	
48 Ponga Road	
6 Ponga Road	
68 Ponga Road	
70 Hunua Road	Commercial
85 Boundary Road	
9 Ponga Road	
128 Waihoehoe Road	
141 Boundary Road	

#### NoR D5

Receiver Address Exceeding Amenity criteria pre-mitigation	Туре
154 Ponga Road	Commercial
223 Opaheke Road	
31 Ponga Road	
9 Ponga Road	
74A-D Opaheke Road	Residential
78A-D Opaheke Road	
Bellfield Units 1	
Bellfield Units 10	
Bellfield Units 11	
Bellfield Units 12	
Bellfield Units 13	
Bellfield Units 14	
Bellfield Units 15	
Bellfield Units 16	
Bellfield Units 17	
Bellfield Units 18	
Bellfield Units 2	
Bellfield Units 3	
Bellfield Units 32	
Bellfield Units 33	
Bellfield Units 4	





New Zealand Government

Receiver Address Exceeding Amenity criteria pre-mitigation	Туре
Bellfield Units 5	
Bellfield Units 6	
Bellfield Units 7	
Bellfield Units 8	
Bellfield Units 9	
Bellfield Units 97	
Bellfield Units 98	
Bellfield Units 99	
1 /12 Alexander Street	
1 Lorelei Place	
1/14 Settlement road	
1/15 Settlement Road	
1/16 Settlement Road	
1/17 King Edward Road	
1/17 Settlement Road	
1/21 Opaheke Road	
1/23 Settlement Road	
114 Opaheke Road	
117 Ponga Road	
120 Ponga Road	
122 Opaheke Road	
126 Ponga Road	
1-4/19 Opaheke Road	
145 Ponga Road	
15 Korakora Lane	
17 Korakora Lane	
174 Ponga Road	
18-24 Tautaiao Lane	
19 King Edward Avenue	
19 Korakora Lane	
2 Lorelei Place	
2/14 Alexander Street	
2/14 Settlement Road	
2/16 Settlement Road	
2/21 King Edward Avenue	
2/23 Settlement Road	
2/82 Opaheke Road	
20 A Opaheke Road	
20 Opaheke Road	
21 Settlement Road	



New Zealand Government

Receiver Address Exceeding Amenity criteria pre-mitigation	Туре
211 Opaheke Road	
216 Opaheke Road	
235 Opaheke Road	
25 Settlement Road	
28 Ponga Road	
3/14 Alexander Street	
3/16 Settlement Road	
48 Ponga Road	
70 Ponga Road	
72 Opaheke Road	
74 Ponga Road	
80 Opaheke Road	
81 Opaheke Road	
88 Opaheke Road	
93 Opaheke Road	
95 Opaheke Road	
97 Opaheke Road	





New Zealand Government





25 June 2021

Helen Hicks Supporting Growth Alliance Level 9, 203 Queen Street, Auckland

#### Issued via email: <u>helen.hicks@supportinggrowth.nz</u>

Dear Helen,

# Request for further information in accordance with section 92 of the Resource Management Act 1991

Notices of requirement:

**Drury Arterial Network:** 

- Project D1: Alteration to Designation 6707 State Highway 22 Upgrade (NZTA)
- Project D2: Jesmond to Waihoehoe West FTN Upgrade (Auckland Transport)
- Project D3: Waihoehoe Road East Upgrade (Auckland Transport)
- Project D4: Ōpāheke North-South FTN Arterial (Auckland Transport)
- Project D5: Ponga Road and Ōpāheke Road Upgrade (Auckland Transport)

We are writing with respect to the notices of requirement described above.

After completing a preliminary assessment of matters raised in submissions received on the notices of requirement, we consider that further information is required to adequately assess the proposals environmental effects and the mitigation of adverse effects (including specific adverse effects raised by submitters in relation to land affected by the projects).

The information requested below will also enable the council to undertake a full and proper assessment of the notices of requirement and provide recommendations on each project.

Under section 92 of the Resource Management Act 1991 (RMA), we request the following further information:

#### (1) Planning and general matters

1. With reference to the lodged indicative design drawings, please provide further information which explains why the spatial extent of designations proposed for the NoR projects extend beyond construction areas adjoining the designated road corridors, noting that this resulted in a number of properties for each NoR project having significant portions of land coming within the proposed designation boundaries, including existing vehicle accessways which these properties are dependent on to access the surrounding road network (**Project-wide**).

#### Explanation:

Upon reviewing the lodged indicative design drawings, submissions received on the NoR projects have raised this as a specific matter of concern which submitters and the council are seeking further information on before hearings commence.

2. Please identify the 'key destinations' in Drury East which the NOR D3 project seeks to improve connectivity between, as referenced in the reasons provided in the lodged documents for the proposed project works being reasonably necessary to achieve it's stated objectives (**NoR D3**).

#### Explanation:

Submission 09 received on the NoR D3 project has requested this information, and upon reviewing the lodged project documents, there is no explanation provided which identifies these key destinations. Consequently, both the submitter and the council are seeking further information on this before hearings commence to adequately assess the reasons provided in the lodged documents for the proposed project works being reasonably necessary to achieve it's stated objectives.

#### (2) Transport

3. Please detail mitigation methods/measures for addressing vehicle access restrictions proposed by each NoR project upon implementation and how these methods/measures will be applied to sites affected by these restrictions which either adjoin or come within the proposed designation boundaries, including existing vehicle accessways (**Project-wide**).

#### Explanation:

Submissions received on the NoR projects have raised proposed vehicle access restrictions as a specific matter of concern which submitters and the council are seeking further information on before hearings commence.

4. Please detail methods/measures for mitigating adverse effects on the physical state and use of existing vehicle accessways and on-site parking during and after the completion of construction works for each NoR project (**Project-wide**).

#### Explanation:

Submissions received on the NoR projects have raised this as a specific matter of concern which submitters and the council are seeking further information on before hearings commence.

4. With reference to the lodged indicative design drawings, please detail mitigation methods/measures for ensuring existing and future vehicle access is still feasible from sites adjoining the new and upgraded roads proposed by the NoR projects, particularly where the drawings indicate large changes in relative levels between the roads and adjoining sites, as shown by the longitudinal cross-sections which indicate steep slopes up to a 1 in 3 gradient along certain road sections (**Project-wide**).

#### Explanation:

Submissions received on the NoR projects have raised concerns regarding adverse effects on existing and future vehicle accessways to sites adjoining the boundaries of designations proposed for each NoR project. Consequently, further information is sought on how these concerns will be addressed before hearings commence.

5. Please explain how pedestrian and/or cyclist connectivity across the proposed road corridors will be achieved for each NoR project, and whether conditions are required (such as within the Urban Design and Landscape Management Plan) to ensure that crossing opportunities are provided where adjacent land development identifies pedestrian/cycling desire lines (**Project-wide**).

#### Explanation:

Submissions received on all of the NoR projects from Kāinga Ora Homes and Communities seek further information regarding how suitable pedestrian and/or cyclist

access across the proposed and upgraded arterials will be achieved for each NoR project to avoid severance effects between land on either side of the arterial routes, and this is a matter which the council also seeks further information on for the aforementioned reasons.

6. With respect to the Stakeholder and Communication Management Plan condition proposed for each NoR project, please detail how direct and ongoing engagement between affected landowners and the requiring authorities will be enabled during project construction works to manage localised effects (**Project-wide**).

### Explanation:

Submission 25 from the Ministry of Education submission on the NoR D2 project has sought confirmation from the requiring authorities that further engagement will occur during project construction works to manage localised traffic effects, and this is a matter which the council also seeks confirmation on for all of the NoR projects, including where these effects restrict vehicle access to affected properties.

7. As it is predicted in lodged application documents that NoR D2 and D3 projects will be implemented by 2028, please confirm whether any material changes would be required to the NoRs transport effects assessment if the Mill Road corridor project was not implemented by 2028, noting that the assessment identifies project construction works likely starting in late 2022 and being completed in stages between 2025 to 2030, which will no longer be the case given the project's deferment resulting from recently announced changes to the New Zealand Upgrade Programme (NZUP) (although no deferment date was provided, the NZUP factsheet for South Auckland projects made publicly available following the government's announcement includes a projects timeline up to 2026 which does not include the Mill Road corridor project, and it is therefore assumed that any future implementation will not occur before 2028) (NoR D2 and D3).

### Explanation:

Submissions received on the NoRs have sought further clarification regarding the relationship between the proposed road upgrades and the Mill Road corridor project.

The AEE lodged in support of the NoR D2 and D3 proposals confirms that the Mill Road corridor project (identified as a funded project in the AEE) formed part of the likely future environment against which the proposals were assessed. Given that the project is now unlikely to form part of the likely future environment when the NoR proposals are implemented, further information is sought in relation to whether this would materially change the transport effects assessment submitted in support of the NoR proposals.

- 8. In the likely scenario that the arterial road proposed by the NoR D3 project is implemented prior to any future implementation of the Mill Road corridor project, please confirm and provide supporting information (where applicable) that:
  - (a) the functional intent of NoR D3 "...to provide strategic east-west connectivity between the strategic north-south corridors...", including Mill Road, will remain unaffected, with NoR D3 also being identified in lodged application documents as "... a critical eastwest walking and cycling connection to the proposed Mill Road corridor for longer interregional routes..."; and
  - (b) the intersection with Drury Hills Road will not need to be upgraded and that the proposed designation and/or existing legal road boundaries would be sufficient to accommodate anticipated traffic volumes under this scenario (**NoR D3**).

### Explanation:

Submissions received on the NoR have sought further clarification regarding the relationship between the proposed upgrading of Waihoehoe Road and the Mill Road corridor project. In seeking this clarification, submissions have also raised design concerns regarding the intersection between Drury Hills Road and Waihoehoe Road, particularly in relation to the adequacy of the proposed designation boundaries around this intersection and its relationship with any future implementation of the Mill Road corridor project.

- 9. Regarding the change in access to Tui Street, from its current arrangement allowing all directions access from Waihoehoe Road to a realigned intersection with Great South Road that is restricted to left turns in and left turns out:
  - (a) please provide a road safety audit which assesses potential safety effects in relation to:
    - a. the intersection of Great South Road and Tui Street; and
    - b. inbound trips to Tui Street approaching from the south and outbound trips from Tui Street leaving towards the north, including the potential for U-turn manoeuvres occurring on Great South Road or Waihoehoe Road, and whether these can occur safely.
  - (b) please detail methods/measures to mitigate the proposed vehicle access restrictions on:
    - i. recreational users of Drury Domain and adjoining community facilities, including the existing clubroom facilities used by the Drury and Districts Rugby Football and Recreation Club; and
    - ii. Parks contractors responsible for the maintenance of Drury Domain;
  - (c) please detail methods/measures to mitigate the loss of access to the Drury Domain from Tui Street during construction works for the NoR D2 project, including the provision of multi-modal temporary access to Drury Domain and the availability of adjoining temporary parking spaces if existing parking is not available during construction works (NoR D2).

#### Explanation:

Submissions received on NoR D2, such as submission 18 from the Drury and Districts Rugby Football and Recreation Club, have raised concerns regarding the project's adverse effects on existing access to Tui Street, with submitters and the council seeking further information on how these effects on affected public and private land will be addressed before hearings commence.

10. Please detail mitigation methods/measures for addressing vehicle access restrictions and detours proposed during construction works for the Bremner Road frequent transit network (FTN) project, including the temporary closure of a section of State Highway 1 resulting in the detour of traffic to Great South Road (NoR D2).

### Explanation:

Submissions received on NoR D2 have raised proposed vehicle access restrictions as a specific matter of concern which submitters are seeking further information on before hearings commence. In relation to the proposed temporary closure of a section of State Highway 1 during construction works for the Bremner Road FTN project, it is noted that the transport assessment lodged in support of the NoR D2 project identified the proposed Mill Road corridor as providing an alternative detour route for traffic during the closure of State Highway 1 to reduce detour traffic on Great South Road, although it is now unlikely that the Mill Road corridor will be in place when construction works commence on the Bremner Road FTN project (refer to item 7. above for further information on this likely scenario).

11. Regarding the change in relative levels between the upgraded Ōpāheke Road carriageway proposed by the NoR 5 project and adjoining sites in proximity to the proposed rail overbridge (shown in indicative design drawings lodged for the project), please detail mitigation methods/measures for ensuring vehicle access is still feasible from these sites, including the property ay 174 Ōpāheke Road and Ōpāheke Reserve which would likely require alternative vehicle access being provided from Ōpāheke Road.

In relation to Ōpāheke Reserve, the Council's Parks Planning department have requested further details regarding how full and functional recreational vehicle access to Ōpāheke Reserve will be maintained during construction and operation of the upgraded Ōpāheke Road carriageway (including pedestrian and cycle access), and if this cannot be achieved, then an assessment detailing the effects of access restrictions on community and recreational use of Ōpāheke Reserve is requested, including the duration and timing of construction works, consequential access restrictions (including any restrictions on

vehicles turning right) and methods/measures to mitigate these effects if required (**NoR D5**).

### Explanation:

Submissions received on NoR D5 have raised concerns regarding the project's adverse effects on existing access and vehicle accessways to properties adjoining the proposed designation boundaries which encompasses upgrades to Ōpāheke Road, particularly in proximity to the proposed rail overbridge. Consequently, submitters and the council are seeking further information on how these effects on affected public and private land will be addressed before hearings commence, noting that some of the affected properties are subject to existing constraints, such as floodplains, which limit options for providing alternative vehicles accessways during and after the completion of construction works for the NoR D5 project (raised as a specific matter of concern by submission 06 received from owner of 174 Opaheke Road).

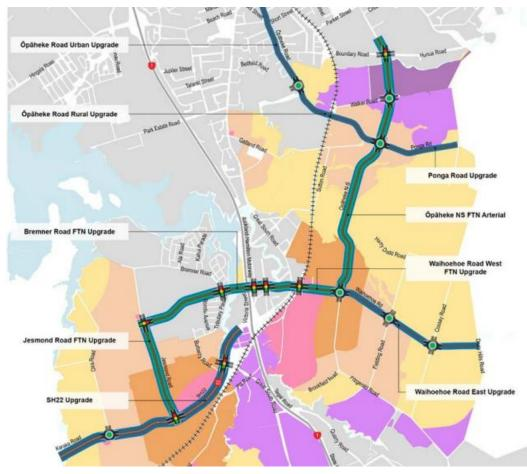
12. Please provide further details regarding how the proposed roundabout at the intersection between Opaheke Road and Otuwairoa Esplanade will provide for safe and efficient vehicle movements to and from the neighbourhood centre adjoining this intersection (NoR D5).

### Explanation:

Submission 09 received on NoR D5 from the affected landowner have raised this as a specific matter of concern which the submitter and the council are seeking further information on before hearings commence.

### (3) Urban design/landscape and visual effects

13. Please provide further analysis of the interface between the designation boundaries proposed for each NoR project and adjacent indicative land use zoning signalled by the Drury-Ōpāheke Structure Plan (as shown in figure 2-3 of the lodged AEE and provided below), including how this interface will achieve an efficient land-use pattern and positive urban interface with future sites adjoining the proposed and upgraded arterial route corridors (**Project-wide**).



## Explanation:

Submissions received on the NoR projects have raised this as a specific matter of concern which submitters are seeking further information on before hearings commence, particularly in relation to urban development adjoining the proposed designation boundaries preceding implementation of the NoR projects. For example, the submissions from Kāinga Ora on the NoR projects have noted that the Auckland Unitary Plan's definition of 'front yard' includes the area along the full length of a front boundary of a site that is between a line parallel to that front boundary, restriction or designation. Consequently, application of the Auckland Unitary Plan's front yard building setback standards to urban development preceding implementation of the NoR projects would be from the proposed designation boundaries, and this may result in undesirable urban design outcomes where these boundaries encompass land which is not required for construction purposes (note that the NoR projects designation review conditions refers to surplus designated land as not being required for operational, maintenance or mitigation purposes following implementation of the NoR projects).

14. Please provide further analysis to identify the implications of batter slopes within the designation corridors on achieving suitable urban interfaces with adjacent land (**Project-wide**).

## Explanation:

The designation boundaries proposed by the NoR projects pass through land with some topographical undulations which will consequently require cut and fill with batter slopes to tie into the surrounding landform. The Urban Design Framework and Evaluation report (UDFE) lodged in support of the NoR projects does not make any reference to the constraints batter slopes will place on achieving suitable urban interfaces between adjacent sites and the proposed and upgraded arterial route corridors, and this is a matter of concern which the Council and submissions received on the NoR projects are seeking further information on before hearings commence.

15. As the lodged UDFE does not address this matter, please provide further analysis on whether roundabouts are an appropriate intersection treatment in terms of achieving positive urban form and pedestrian amenity outcomes, particularly where they will adjoin high density residential and business centre areas, as anticipated by the Drury-Ōpāheke Structure Plan (refer to figure 2-3 of the lodged AEE provided within preceding item 12 which indicates the locations of proposed roundabout intersections for each NoR project) (**Project-wide**).

### Explanation:

Several submissions from Drury landowners on the NoR projects have raised concerns regarding the use of multi-lane roundabouts at intersections, and instead seek signalised intersections. The indicative design drawings for each NoR project extensively use roundabouts at intersections and the proposed designation boundaries reflects this intersection design typology. Despite this, the lodged UDFE does not provide a comparative analysis between roundabouts and signalised intersections and their associated urban form and pedestrian amenity outcomes where they adjoin high density residential and business centre areas anticipated by the Drury-Ōpāheke Structure Plan. Consequently, further information is sought on these matters before the hearings commence.

# (4) Noise and vibration

# (5) Archaeology and heritage (built and historic)

16. In relation to the Commissariat Redoubt and Runciman Homestead, please explain the methodology underpinning the values/significance assessment for all historic places within the proposed designation (p.16 Drury Arterial Network Assessment of Effects on Historic Heritage) and consider revising this assessment to be consistent with the Auckland Unitary Plan Regional Policy Statement criteria for identifying and evaluating historic heritage places (B5.2.2) (NoR D2).

### Explanation:

The values/significant assessment undertaken in the Assessment of Effects on Historic Heritage appears to be inconsistent with the AUP RPS Historic Heritage Criteria. It appears that this has resulted from a misreading of the 'Methodology and guidance for evaluating Auckland's historic heritage' (Auckland Council, August 2020).

### Specifically:

- the inclusion and exclusion indicators have been treated as criteria. They are not criteria. The criteria are set out in the PAUP historic heritage RPS;
- some indicators have been applied to places for which they are not relevant and,
- guidance regarding intangible heritage values has not been followed.
- 17. Please consider revising the assessment of the Commissariat Redoubt to acknowledge the likely presence of archaeological features beyond the defensive perimeter (**NoR D2**).

#### Explanation:

The extent of the Commissariat redoubt site is treated in the report as being the defensive perimeter. 3 Redoubts were typically built as a defensive refuge and were surround by campsites, ablution facilities, rubbish disposal areas and the sites of other activities (including in this case wharves). Therefore, the place extent of the redoubt site should be regarded as significantly larger.

18. Please explain whether any mitigation measures are warranted for the building at 6 Flanagan Road, Drury (**NoR D2**).

#### Explanation:

An additional property of interest within the proposed extent of NoR D2 is a California bungalow at 6 Flanagan Road, Drury. This building was identified in the preliminary study list for the Drury-Ōpāheke Structure Plan (but not added to the Cultural Heritage Inventory) but was not assessed in the Assessment of Effects on Historic Heritage. It appears to be a reasonably intact bungalow retaining features such as its chimney, window hoods, casement, and semi-circle bay windows. It is a reasonably good representative example of its type locally.

### (6) Parks Planning

19. Please provide an assessment of specific locations where the project will interact with the Drury-Opāheke Structure Plan blue-green network to demonstrate how the intent of this network will be given effect to (**NoRs D1 and D2**).

#### Explanation:

The section 92 response dated 7 April 2021 does not provide the requested assessment of effects upon the blue-green network identified in the Drury-Ōpāheke Structure Plan. Such an assessment is expected to include identification of where the blue-green network is located with respect to the NOR and explanation of how the NOR is consistent (or not) with the locations and outcomes expected.

For parts D1 and D2, the s92 response describes the Assessment Landscape and Visual Effects ('ALVE') report as an assessment of the NOR on the blue-green network. An assessment is not apparent in this document. In section 6.3.1 Positive Effects of the ALVE, the report only provides high level comments:

"Improved and/or new opportunities for active modes of transport and the ability to provide improved connectivity to Ngakoroa Reserve and the Drury Sports Complex. Also, the ability to tie into the proposed Greenways and recreational corridors anticipated by the Drury -Ōpāheke Structure Plan, Blue-Green Network;"

## (7) Stormwater and flooding

20. Please explain to what extent NoR D1 enables stormwater infrastructure to be integrated with development occurring on Future Urban zoned land to the north, with particular reference to development enabled by Plan Changes 51 (Drury West) and 61 (Waipupuke) (**NoR D1**).

## Explanation:

Submissions on NoR D1 from landowners in Drury West (submission 9 from Jenny Joyce and submission 11 from Karaka and Drury Limited) seek that the SH22 upgrade integrate with surrounding development in terms of management of stormwater. Healthy Waters consider it to be an effective use of infrastructure to direct overland flows and flood flows from Auranga B2 (PC51) to be conveyed to Ngakaroa Stream through the SH22 corridor. We seek to understand whether integrated stormwater management has been considered by SGA and Waka Kotahi when determining the spatial extent of the designation for NoR D1.

21. Please clarify the meaning of "*existing authorised habitable floors*" in relation to proposed Flood Hazard conditions (reference example NoR D1 Condition 12(a)(i)) (**Project-wide**).

### Explanation:

Submission 9 on NoR D1 (para 3.12) notes that Condition 12 to NoR D1 requires flood risks to be managed on existing authorised habitable floors", but does not define the term 'existing'. It is therefore unclear whether 'existing' refers to when the NoR is confirmed, or at the outline plan of works stage.

<u>Advice note:</u> It would be helpful for all parties (applicants, submitters, council and future landowners) to note from what date 'existing authorised habitable floor levels' apply within the conditions. It is recommended that this apply from the date of designation lodgement, and for this date to be accompanied by a map of the existing properties/habitable floors.

22. Please explain whether the bridge over the no name stream at 341 Jesmond Road is high enough for the flood level, and whether conditions specific conditions are required in order to ensure that flooding effects appropriately avoided, remedied or mitigated. (**NoR D2** / **Project-wide**).

### Explanation:

Submissions 17 on NoR D2 from Elly Pan raises concerns that the preliminary design of the bridge crossing of the no name stream at 341 Jesmond Road anticipate an increase in the upstream floodwater depth of approximately 500mm. Healthy Waters are concerned that the bridge elevation might not be sufficient to provide clearance over flood levels, and therefore operational issues on the use of the road may arise.

<u>Advice note</u> A condition similar to "no significant increase in risk to the operation or structural integrity of infrastructure in a 1% AEP event" could be an appropriate way to ensure that the bridge (and other bridges within the project) are designed to have sufficient clearance over the flood level.

# (8) Ecology

23. Please provide further details demonstrating how the NoR D4 project is not contrary to the National Policy Statement for Freshwater Management (NPSFM), particularly in relation to avoiding adverse effects on existing wetland areas within the properties at 76A and 116 Waihoehoe Road which qualify for protection under the NPSFM (NoR D4).

### Explanation:

Submissions 02 and 07 on NoR D4 from the landowner and prospective developer of the properties at 76A and 116 Waihoehoe Road in Drury West have raised this as a specific matter of concern which the submitters and the council are seeking further information on before hearings commence.

The above information must be provided within fifteen (15) working days from the date of this letter unless you advise Council in writing that:

a) you agree to provide the information but cannot do so within fifteen working days, or

b) you refuse to provide the information.

If you agree to provide the requested information but cannot do so within 15 working days Council may accept any suggested alternative date or may set any other "reasonable" date by which the information is to be provided, in accordance with s92A(2).

These provisions are in accordance with sections 92, 92A, and 95C of the Resource Management Act 1991 as amended by the Resource Management (Simplifying and Streamlining) Amendment Act 2009.

In accordance with section 357A of the Resource Management Act 1991 you may object, within fifteen (15) working days from the date of this letter, to this request for further information. On receiving an objection in writing, the Council shall hear the objection and may uphold the objection wholly or partly.

If you have any queries regarding the above, please contact Nicholas Lau on 021 897 429 | <u>nicholas.lau@aucklandcouncil.govt.nz</u>, or Sanjay Bangs at 021 619 327 | <u>Sanjay.bangs@aucklandcouncil.govt.nz</u>.

Yours sincerely,

Insert signature

mh P

Nicholas Lau, Senior Policy Planner, Central and South Planning

Sanjay Bangs, Senior Policy Planner, Central and South Planning

TE TUPU NGĀTAHI	SUPPORTING GROWTH
C	

Initial Response to Auckland Council Draft s92 dated 25 June 2021 (noting this is not a formal request by Council)

**()** 

A WAKA KOTAHI A MATRANSPORT

Please identify the 'key destinations' in Drury East       The Waihoehoe Road East Upgrade will connect urban development in the Future Urban Zone adjoining the corridor         which the NOR D3 project seeks to improve connectivity between, as referenced in the reasons provided in the lodged documents for the proposed project works being reasonably necessary to achieve       The Waihoehoe Road East Upgrade will connect urban development in the Future Urban Zone adjoining the corridor         which the NOR D3 project seeks to improve provided in the lodged documents for the proposed project works being reasonably necessary to achieve       Proposed East Upgrade will connect urban development in the Future Urban Zone adjoining the corridor         provided in the lodged documents for the proposed project works being reasonably necessary to achieve       Proposed Frequent Transit Network (on Waihoehoe Road west and Öpäheke North South)
•
attact and an and a second at

TE TUPU NGĀTAHI	SUPPORTING GROWTH
C	

		Drury Domain
		<ul> <li>Potential new parks developed in the future by developers or Auckland Council and any neighbourhood centres.</li> </ul>
Tra	Transport	
ო	Please detail mitigation methods/measures for addressing vehicle access restrictions proposed by each NoR project upon implementation and how these methods/measures will be applied to sites affected by these restrictions which either adjoin or come within the proposed designation boundaries, including existing vehicle accessways (Project-wide).	As the Drury Arterial Network is at the route protection stage, detailed design has not yet occurred, including detail regarding how individual vehicle access restrictions will be mitigated. This should be assessed at the time of implementation of the projects, based on what vehicle accessways exist at the time and the movements required to operate both the transport corridors and property access safely and efficiently. We consider that this matter would be better addressed via an outcome-based condition which we will consider as a team and report back to Council. We would like to discuss potential condition wording at a meeting with Auckland Council Transport and Planning specialists.
4	With reference to the lodged indicative design drawings, please detail mitigation methods/measures for ensuring existing and future vehicle access is still feasible from sites adjoining the new and upgraded roads proposed by the NoR projects, particularly where the drawings indicate large changes in relative levels between the roads and adjoining sites, as shown by the longitudinal cross-sections which indicate steep slopes up to a 1 in 3 gradient along certain road sections (Project-wide).	As mentioned in query 1, existing accessways have been assessed and included in the designation where works are required to tie the driveway into an upgraded or new transport corridor. Future accessways from development will generally not be routed to the arterials – unless specifically approved by Auckland Transport or Waka Kotahi. Within new development areas, there will be no direct driveway access on to the arterials. Local or collector roads will be constructed by developers to provide access, which is standard practise. The 1.3 design provides a practicable and stable slope that meets the relevant standards and minimises the impact on the property and the environment. A 1.3 slope is walkable. Flatter slopes could have a greater effect on the existing terrain in terms of additional land requirement. This is because a 1.3 slope only impacts 3m of land for every 1m climb/fall of the land whereas something flatter e.g. a 1.8 slope, will affect 8m for every 1m climb/fall of the land.
ى س	Please explain how pedestrian and/or cyclist connectivity across the proposed road corridors will be achieved for each NoR project, and whether conditions are required (such as within the Urban Design and Landscape Management Plan) to ensure that crossing opportunities are provided where adjacent land development identifies pedestrian/cycling desire lines (Project-wide).	The Urban Landscape and Design Management Plan (for each NoR) specifically identifies how walking and cycling will be provided. For NoR D1 see proposed condition 9(d)(ii). For NoRs D2 to D5 see proposed condition 9(c)(ii).



TE TUPU NGĂTAHI SUPPORTING GROWTH

Condition 14(b) identifies the objective of the SCMP 'to <i>identify how the public and stakeholders (including directly affected and adjacent owners and occupiers of land) will be communicated with throughout the construction works'.</i> In addition, the CTMP condition requires the inclusion of methods to communicate traffic management measures to affected road users (e.g. residents/ public/ stakeholders/ emergency services). The CNWMP condition requires procedures for communication and engagement with nearby residents and stakeholders. The SCMP condition can be further discussed with Council in terms of how the conditions are proposed to provide for the matters identified and/or whether amendments to the condition may be appropriate. No material changes are required to the transport effects assessment for the NoRs. Despite funding for the full corridor being defered in the recent NZUP amouncement, the Mill Road corridor remains a part of the Supporting for the full corridor being defered in the resentents will are a number of other unfunded projects included in potential future-year scenarios used in the assessments such as Pukekohe Expressway. The interned fonction and broad form of the NoRs. Despite funding for the full corridor with the location should be appropriate. The interned function and broad form of the NoR such projects are not in place. Those are land use planning decisions and it is not intended that these NoR corridors would change to replace the function of Mill Road.	(a) As above. It is noted that providing a connection to Mill Road is not the only intent of Waihoehoe Road East. As noted in section 20.1, paragraph 2 of the AEE: The functional intent of the Project is to provide strategic east-west connectivity between the strategic north-south corridors (Great South Road, the Öpäheke N-S FTN Upgrade (NoR)
With respect to the Stakeholder and Communication Management Plan condition proposed for each NoR project, please detail how direct and ongoing engagement between affected landowners and the requiring authorities will be enabled during project construction works to manage localised effects (Project-wide). As it is predicted in lodged application documents that NoR D2 and D3 projects will be implemented by 2028, please confirm whether any material changes would be required to the NoRs transport effects assessment if the Mill Road corridor project was not implemented by 2028, noting that the assessment identifies project construction works likely starting in late 2022 and being completed in stages between 2025 to 2030, which will no longer be the case given the project's deferment resulting from recently announced changes to the New Zealand Upgrade Programme (NZUP) (although no deferment date was provided, the NZUP factsheet for South Auckland projects made publicly available following the government's announcement includes a projects timeline up to 2026 which does not include the Mill Road corridor project, and it is therefore assumed that any future implementation will not occur before 2028) (NoR D2 and D3).	In the likely scenario that the arterial road proposed by the NoR D3 project is implemented prior to any future implementation of the Mill Road corridor project, please confirm and provide supporting information (where applicable) that:
٥ ٢	ω



TE TUPU NGĂTAHI SUPPORTING GROWTH	

<ul> <li>D4) and Mill Road), providing multi-modal access to the wider network for the planned growth area as well as providing access to the existing Drury township and proposed rail station (a NZUP project).</li> <li>Pursuant to s171(1)(c) the territorial authority must have regard to whether the work and designation are reasonably necessary for achieving the objectives of the requiring authority for which the designation is sought (not the functional intent). The objectives of NoR D3 are outlined in section 20.2 of the AEE.</li> <li>(b) We have retested our design with respect to this intersection and do not consider any upgrade is required beyond the current footprint. We can discuss our findings directly with Auckland Council Transport and Planning specialists</li> </ul>	Realignment of Tui Street was recommended following a safety audit of the indicative design. We are completing some additional work on operational effects following review of submissions and the findings of this work can be discussed further at a meeting with Auckland Council Transport and Planning specialists. The project is not yet at detailed design stage or a timeframe where the construction methodology has been finally determined. However, construction traffic effects will be further assessed and mitigated by the outcomes required under the proposed CTMP condition.
<ul> <li>(a) the functional intent of NoR D3 "to provide strategic east-west connectivity between the strategic north-south corridors", including Mill Road, will remain unaffected, with NoR D3 also being identified in lodged application documents as " a critical east-west walking and cycling connection to the proposed Mill Road corridor for longer inter-regional routes"; and</li> <li>(b) the intersection with Drury Hills Road will not need to be upgraded and that the proposed designation and/or existing legal road boundaries would be sufficient to accommodate anticipated traffic volumes under this scenario (NoR D3).</li> </ul>	Regarding the change in access to Tui Street, from its current arrangement allowing all directions access from Waihoehoe Road to a realigned intersection with Great South Road that is restricted to left turns in and left turns out: (a) please provide a road safety audit which assesses potential safety effects in relation to: a. the intersection of Great South Road and Tui Street; and b. inbound trips to Tui Street approaching from the south and outbound trips from Tui Street leaving towards the north, including the potential for U-turn manoeuvres occurring on Great South Road or Waihoehoe Road, and whether these can occur safely. (b) please detail methods/measures to mitigate the proposed vehicle access restrictions on:
	თ



TE TUPU NGĂTAHI SUPPORTING GROWTH	

	<ul> <li>i. recreational users of Drury Domain and adjoining community facilities, including the existing clubroom facilities used by the Drury and Districts Rugby Football and Recreation Club; and</li> <li>ii. Parks contractors responsible for the maintenance of Drury Domain;</li> <li>(c) please detail methods/measures to mitigate the loss of access to the Drury Domain from Tui Street during construction works for the NoR D2 project, including the provision of multi-modal temporary access to Drury Domain and the availability of adjoining temporary parking spaces if existing parking is not available during construction works (NoR D2).</li> </ul>	
10	Please detail mitigation methods/measures for addressing vehicle access restrictions and detours proposed during construction works for the Bremner Road frequent transit network (FTN) project, including the temporary closure of a section of State Highway 1 resulting in the detour of traffic to Great South Road (NoR D2).	AT and Waka Kotahi are seeking to route protect these corridors for future growth, and detailed design has not yet occurred. As a result, we are not able to confirm the construction methodology at this stage. However, construction traffic effects will be further assessed, and effects mitigated by the outcomes required by the CTMP condition. This is the appropriate time to further assess and mitigate such effects as it will depend on the operation of the local network and its component parts at the time of construction.
<del>.</del>	Regarding the change in relative levels between the upgraded Õpāheke Road carriageway proposed by the NoR 5 project and adjoining sites in proximity to the proposed rail overbridge (shown in indicative design drawings lodged for the project), please detail mitigation methods/measures for ensuring vehicle access is still feasible from these sites, including the property ay 174 Õpäheke Road and Õpāheke Reserve which would likely require alternative vehicle access being provided from Õpāheke Road.	Access to these properties is feasible and has been provided for within the indicative design. This can be discussed further at a meeting with Auckland Council Transport and Planning specialists. As above construction traffic effects are covered by the CTMP condition.





In regarder in the regarder in the regarder in the regarder in the rest and durities and the rest and durities and the rest and durities and duritie	In relation to Opäheke Reserve, the Council's Parks           Planning department have requested further details           Planning department have requested further details           regarding how full and functional recreational vehicle           access to Opäheke Reserve will be maintained           during construction and operation of the upgraded           Opäheke Road carriageway (including pedestrian           and cycle access), and if this cannot be achieved,           then an assessment detailing the effects of access           restrictions on community and recreational use of           Opäheke Reserve is requested, including the           duration and timing of construction works,           consequential access restrictions (including any           restrictions on vehicles turning right) and           methods/measures to mitigate these effects if           required (NoR D5).           Please provide further details regarding how the           proposed roundabout at the intersection between           Opäheke Road and Otuwairoa Esplanade will           proposed roundabout at the intersection between           Opäheke Road and Visual effects           and from the neighbourhood centre adjoining this           intersection (NoR D5).           Urban design / landscape and visual effects           between the designatiton boundaries proposed for	The purpose of the proposed roundabout in this location is deliver a safe and efficient traffic outcome for the intersection with the Belifield Development. This can be discussed at a meeting with Auckland Council Transport and Planning specialists if there are any remaining concerns. Section 3.3 of the AEE outlines Waka Koltahi and AT's commitment to working with landowners and developers to where development is undertaken prior to the implementation of the Druy Afterial Network designations noting this may be some time in the future once land use patterns and proposed zoning in the growth areas is likely to be better may be some time in the future once that the purpose of the Druy Afterial Network designations noting this may be some time in the future once land use patterns and proposed zoning in the growth areast is likely to be better and befaleke Structure Plan area. Sections 9.13, 16.13, 23.13, 30.13 and 37.13 of the AEE (for each NoR respectively) summarise the Urban Design evaluation for each project and identifies design principles which have been built into the ULDMP condition. The ULDMP condition area and identifies design principles which have been built into the ULDMP condition. The ULDMP condition area and identifies design principles which have been built into the ULDMP condition. The ULDMP condition area and identifies design principles which have been built into the ULDMP condition. The ULDMP condition area ordisted and use patterne used to the area of advective and identifies design and the uses and be discussed in the area any outstanding concerns regional use hand and advective base discussed to the use and advective base and advective and use advective base and advective base advective base advective and use advective base a
--	---	--



**()** 

TE TUPU NGĂTAHI SUPPORTING GROWTH

	proposed and upgraded arterial route corridors (Project-wide).	Regarding the submission point made by Kainga Ora on the setback from a designation for road widening purposes, we do not interpret the front yard definition in the AUP as relating to the proposed designations for the Drury Arterial Network and the alteration to the SH22 designation. For the Auckland Transport proposed designations the purpose is for the construction, operation and maintenance of an arterial transport corridor. For the Waka Kotahi alteration, there is no change to the existing purpose which is for State Highway 22. The AUP definition for front yards specifically refers to designations for "road widening purposes" for which there are designations with this specific purpose in the AUP. These designations are generally in existing built up, urban areas and are narrow designations adjacent to existing roads which signals the operational extent of the proposed road widening. The proposed Drury Arterial Network designations will protect the land for the construction of the future arterial network (and includes construction areas) which generally traverse rural zoned land for future urban development. As stated above, Auckland Transport and Waka Kotahi are committed to working with landowners and development. As stated above, Auckland Transport and Waka Kotahi are committed to working with landowners and development. As ensure appropriate integration between land use and the future transport corridors and will consider the appropriateness of works. Following construction, as is standard practise, both requiring authorities will take proactive measures to review the designation extent and either roll back the designation to the operational portion of the construction of the consider the appropriateness of works. Following construction, as is standard practise, both requiring authorities will take proactive measures to review the designation extent and either roll back the designation to the operational or the construction or the proposed designation areas and an either roll back the designation to the
<del>6</del> 4	Please provide further analysis to identify the implications of batter slopes within the designation corridors on achieving suitable urban interfaces with adjacent land (Project-wide).	In addition to the comments in response to the previous query, where development occurs prior to construction of the projects, developers can undertake earthworks and create building platforms within the designations to create a suitable urban interface with approval from AT or Waka Kotahi under s176 of the RMA. Where the Drury Arterial Network projects are constructed first, the earth worked batter slopes will generally not be purchased from a landowner. The designation will be rolled back or removed (nothing this is a condition on the proposed designations) and the batter slopes will remain part of the land parcel and available for future development adjacent to the transport corridor.
15	As the lodged UDFE does not address this matter, please provide further analysis on whether roundabouts are an appropriate intersection treatment in terms of achieving positive urban form and pedestrian amenity outcomes, particularly where they will adjoin high density residential and business centre areas, as anticipated by the Drury-Öpāheke Structure Plan (refer to figure 2-3 of the lodged AEE provided within preceding item 12 which indicates the	Section 7 of the Assessment of Alternatives summarises the methodology for determining intersection form across the Drury Arterial Network. The form and function of intersections across the Drury Arterial Network were assessed on: safety, function, form, level of service, quality of service, land use integration and constraints. The assessment of the intersections in the Drury Arterial Network can be discussed in a meeting with urban design and planning specialists.



<b>TE TUPU NGĂTAHI</b> SUPPORTING GROWTH

	locations of proposed roundabout intersections for each NoR project) (Project-wide).	
Arc	Archaeology and heritage (built and historic)	
16	In relation to the Commissariat Redoubt and Runciman Homestead, please explain the methodology underpinning the values/significance assessment for all historic places within the proposed designation (p. 16 Drury Arterial Network Assessment of Effects on Historic Heritage) and consider revising this assessment to be consistent with the Auckland Unitary Plan Regional Policy Statement criteria for identifying and evaluating historic heritage places (B5.2.2) (NoR D2).	We acknowledge that the RPS is a matter to have regard to under s171. While the assessment may not be consistent with all specific indicators from the RPS, this does not affect the assessed value of the Commissariat Redoubt and Runciman Homestead. Revising the assessment will not change the anticipated effects or mitigation measures proposed as part of the HAMP condition. We also note that our assessment methodology and key findings were previously approved and discussed with Council experts and have also been endorsed by Heritage NZ subject to some minor condition changes.
7	Please consider revising the assessment of the Commissariat Redoubt to acknowledge the likely presence of archaeological features beyond the defensive perimeter (NoR D2).	The historic heritage assessment does specifically acknowledge the likely presence of archeologically features beyond the defensive perimeter of the Redoubt. In relation to the Southern extent of Commissariat Redoubt R12/756 Wharves and Bridges (which our specialist believes extends further than the scheduled extent), section 7.3.2.2, p.93 of the Assessment of Effects on Historic Heritage does note that: <i>"Widening of the existing road and bridge spanning the Ngakoroa Stream and associated construction works may encounter unrecorded evidence such as rubbish pits, tent footprints, drains, infilled latrines, and similar deposits that have been found at other redoubts" and that "There is some potential for adverse effects on unidentified subsurface archaeological remains exposed during construction."</i> In addition, the proposed HMPP condition is proposed to protect historic heritage and to remedy and mitigate any residual effects as far as practicable.
18	Please explain whether any mitigation measures are warranted for the building at 6 Flanagan Road, Drury (NoR D2). <b>NOTE THIS SHOULD BE 6</b> FITZGERALD ROAD	Mitigation measures are not warranted for the building at 6 Fitzgerald Road as it is not an item of historic heritage identified by the AUP or CHI.



TE TUPU NGĂTAHI SUPPORTING GROWTH	

σ
E
an
_
Δ
Хs
a
Δ

Ľ		
10	Please provide an assessment of specific locations where the project will interact with the Drury- Öpäheke Structure Plan blue-green network to demonstrate how the intent of this network will be given effect to (NoRs D1 and D2).	Consideration of interactions between the Drury Arterial Network and future opportunities to integrate with the Blue- Green Network has been made throughout the lodged Assessment of Landscape and Visual Effects (see in particular positive effects in sections 6.3.1, 7.3.1, 9.3.1 and 10.3.1), Urban Design Framework and Evaluation and AEE. The ULDMP condition includes provisions for the design of the projects to integrate with the adjacent urban (or proposed urban) and landscape context, including the surrounding existing or proposed topography, urban environment, landscape character, and open space zones. This also includes opportunities for walking and cycling connections. It is noted that the Drury-Öpäheke Structure Plan is a non-statutory document. While it is useful to inform the likely future environment, the Drury Arterial Network projects are not required to "give effect to" the structure plan and as a transport corridor has limited opportunity to do so. The corridor can integrate with that network where it traverses it but that will also depend on the land use pattern that is ultimately developed around the corridors
St	Stormwater and Flooding	
20	Please explain to what extent NoR D1 enables stormwater infrastructure to be integrated with development occurring on Future Urban zoned land to the north, with particular reference to development enabled by Plan Changes 51 (Drury West) and 61 (Waipupuke) (NoR D1).	The stormwater wetlands proposed for the SH22 Upgrade are sized to mitigate flooding and stormwater effects of the SH22 Upgrade. SH22 Upgrade. Section 3.3 of the AEE outlines Waka Kotahi and AT's commitment to working with landowners and developers to enable development and integrate development responses including that integrated stormwater solutions may be delivered in partnership with development responses including that integrated stormwater solutions may be Upgrade can be discussed and agreed with Waka Kotahi separate to the NoR process when further design details of the road corridor and adjacent development are known. We note this is an opportunity but not an effects mitigation requirement of the project.
21	Please clarify the meaning of "existing authorised habitable floors" in relation to proposed Flood Hazard conditions (reference example NoR D1 Condition 12(a)(i)) (Project-wide)	This query can be discussed with the Healthy Waters Team and confirmed in evidence.
22	Please explain whether the bridge over the no name stream at 341 Jesmond Road is high enough for the flood level, and whether specific conditions are	The bridge level as shown in the lodgement documents is indictive but has been based on flood modelling. The final levels of the bridge will be decided at detailed design based on the most up to date flood modelling. The bridge will be designed to meet the specified flood risk outcomes identified in condition 12. It is Auckland Transport's responsibility





	required in order to ensure that flooding effects appropriately avoided, remedied or mitigated. (NoR D2 / Project-wide).	as the road controlling authority to ensure resilience of the infrastructure it is providing. This can be discussed with the Healthy Waters Team.
Есо	Ecology	
23	Please provide further details demonstrating how the NoR D4 project is not contrary to the National Policy Statement for Freshwater Management (NPSFM), particularly in relation to avoiding adverse effects on	The alignment of Öpāheke N-S was agreed with Oyster prior to lodgement of the NoR to align with their development plans. Oyster have offered to construct a transport corridor along this alignment that can be upgraded by AT in the future for the Frequent Transit Network.
	existing wetland areas within the properties at 76A and 116 Waihoehoe Road which qualify for protection under the NPSFM (NoR D4).	When considering the effects of allowing a requirement, section 171(1)(a) of the RMA requires that particular regard be had to any relevant provisions of a national policy statement. An assessment of the Õpāheke N-S FTN Arterial against the objectives and policies of the NPSFM is provided in Table 41-1 of the AEE (p. 515).
		Resource consents (regional and NES Freshwater) are not being sought for the Öpāheke N-S FTN Arterial at this time. Therefore ecological effects on wetlands do not need to be assessed or mitigated during the NoR process. However, as documented in the lodgement documentation, potential ecological effects of activities that require
		consents have been considered to inform alternatives assessment, the design and the proposed designation. There are opportunities to minimise ecological effects as part of detailed design which can be explored at detailed design when the necessary consents are sought (assuming Oyster has not constructed the corridor itself which is currently its intention) We can report back to Council following further discussions with that submitter.



**()** 

# **APPENDIX THREE**

SUMMARY OF SUBMISSIONS

				•		
ans #	Submitter Name	Uppose / Support	wisn to be heard	Key Lopics / Themes	Keller Sought	Comment
NoR D	NoR D2: Jesmond to Waihoehoe West FTN Upgrade	est FTN Upgrae	de			
D2.1	Robert Sun	Oppose	Yes	Landowner effect on property	Oppose and seeks land compensation from AT	Landowner of 141 Jesmond Road
D2.2	Clive Mackay	Support	oN N	Landowner effect on property	Seeks land swaps alongside Norrie Road as a form of compensation.	Operates business at 27 and 2/27 Norrie Road, Drury
D2.3	Bruce Stuart-Menteath	Oppose	Yes	Landowner effect on property, Transport	Concerned with scale of works, demand for Jesmond as an arterial road, loss of property value, impact on soils, consistency with Auckland Council policies on climate change	Mother is landowner on Jesmond Road (site not specified)
D2.4	Ischtar Toomey	Oppose	No	Transport	<b>Transport:</b> Seeks to 'abandon this insane proposal', in part because it does not resolve the ongoing transport issues and will only create further congestion.	
D2.5	Melanie Jane HENDRICKSEN Kerry Dean HENDRICKSEN and Warwick Lyndon BREMNER	Oppose	Yes	Transport	<b>Transport:</b> Remove the dogleg in the proposed designation boundary where it extends through the block of land bordered by Creek Street, Bremner Road and Firth Street, Druny (primarily Lot 1 DP 495426)., to enable an accessway from Creek Street to be reinstated.	Owns/has an interest in the block of land bordered by Creek Street, Bremner Road and Firth Street, Drury.
D2.6	Kiwi Property No.2 Limited	Oppose	Yes	Transport, Urban Design	<b>Transport and urban design:</b> Amend alignment to align with the location of the Drury Central train station <b>Planning and transport:</b> That the extent of the designation boundary of NOR D2 be reviewed and reduced; and <b>Transport:</b> Reduce the northern extent of designation for the Waihoehoe Road West FTN, amend the design of the Waihoehoe Road, Fitzgerald Road and Opāheke N-S FTN from a roundabout to a signalised intersection and amend designation extent at this intersection.	
D2.7	Oyster Capital	Oppose	Yes	Transport, Noise and Vibration	<b>Transport:</b> Reduce the northern extent of designation for the Waihoehoe Road West FTN <b>Transport:</b> Amend the design of the Waihoehoe Road, Fitzgerald Road and Opāheke N-S FTN from a roundabout to a signalised intersection and amend designation extent at this intersection. <b>Noise</b> - Amend proposed condition 18 so that construction works cannot occur on Sundays or public holidays; <b>Noise</b> - Amend proposed condition 28 to enable consideration of traffic noise effects on future dwellings (constructed prior to works under NOR D3 commencing); <b>Planning and transport</b> - That the extent of the designation boundary of NOR	

-		-				
anc #	Submitter Name	oppose / Support	wisn to be heard	rey lopics/ Themes	Kellet Sought	Comment
					D3 be reviewed; and Schedule 1 of the proposed conditions of NOR D3 be amended following review of the extent of the designation boundary, including whether additional land is required at the Waihoehoe Road and Drury Hills Road intersection.	
D208	David Bratton Saggs	Oppose	Yes	Transport	<b>Transport:</b> Seeks maintenance of transport access to their properties throughout the works, additional access by completing formation of Cameron Road, compensation for development costs.	Landowners of 7 Norrie Road and 239-245 Great South Road
D2.9	Lynette Erceg	Oppose	Yes	Landowner effect on property	Decline the application or approve it in a modified form that would avoid adverse effects on my property	Property address/description not provided
D2.10	GLEESON CONTRACTORS LIMITED	Oppose	Yes	Transport	Seeks that their property is excluded from the designation extent.	Landowners of 69 Creek Street (commercial premises)
D2.11	Lomai Properties Ltd	Support	Yes	Transport, Urban Design	<b>Transport and Noise and Vibration:</b> Supports the NoR and seeks ongoing engagement with Waka Kotahi throughout the project, and at OPW stage, particularly for traffic, noise and vibration. <b>Urban Design:</b> Seeks a high quality interface between its site frontage and SH22.	
D2.12	Fletcher Residential Limited	Oppose	Yes	Transport, Urban Design, Noise and Vibration	As per relief thought by submission 7 from Oyster Capital	
D2.13	Lyndsay Sutton	Oppose	Yes	Transport	Transport: Have Tui Street meet up with Sutton Road and run parallel with the railway track.	Appears to have an interest in 232 Great South Road
D2.14	Howard Sutton	Oppose	Yes	Landowner effect on property	Seeks that any land not used is offered back to the submitter	Appears to have an interest in 232 Great South Road
D2.15	Soco Homes Limited	Oppose	Yes	Stormwater	Stormwater: Oppose the extent of the designation at 224 Jesmond Road, where a stormwater pond is proposed. Seek relocation of the pond to an alternative location or larger landholding.	Landowner of 224 Jesmond Road
D2.16	Firstgas Limited	Neutral	Yes	Planning	Firstgas seeks that if approved, a framework for both enabling and protecting the gas transmission network (including ancillary equipment) is established. Firstgas notes such a framework is generally provided for in the Application	

sub #	Submitter Name	Oppose / Support	Wish to be heard	Key Topics / Themes	Relief Sought	Comment
D2.17	ELLY S PAN AND BENJAMIN BANN CHONG BONG as trustees of The P & C Family Trust and Elly S Pan	Oppose	Yes	Transport, Urban Design Stormwater	Transport: Make provision for local road connections to the Future Road as indicated by Precinct Plan 2 in the Drury 1 Precinct, and confirm the location of the local road on the submitter's site connecting with the Future Road; Transport/Urban Design: Delete the proposed fill between Chainage 320 and 520 so that this section of road is the same level as the adjoining road Planning: Remove surplus land from the designation Stormwater: Ensure that the design of the bridge crossing over no name street will have no increased upstream flooding effects.	Landowners of 341 Jesmond Road and 38 Burberry Road.
D2.18	The Drury and Districts Rugby Football and Recreation Club	Oppose	Yes	Transport	<b>Transport:</b> seeks a decision that improves access and provision of parking Tui Street, and clearly defines how north and south bound access will be provided to Tui Street.	
D2.19	Jessie Annamay Barriball	Oppose	Yes	Heritage	Heritage: "We have placental from our mokos buried on our land. This is not to be uplifted. We want our complete property to be left as is."	Landowner of 160 Karaka Road.
D2.20	Karaka and Drury Limited	Support with amendments	Yes	Planning	Seeks approval as notified, and that further amendments do not impact on, impede or preclude the quality of planning outcomes that KDL seeks to achieve in Drury West, or the timing in which those outcomes are delivered.	PC51 applicant
D2.21	Harnett orchards Itd c/- Bruce Harnett	Neutral	Yes	Planning	Planning: Seeks further information, engagement and consultation on the project.	Landowner of 64 Jesmond Road
D2.22	Katherine de Courcy, Greg Smith and Robert Smith		Yes	Heritage	Heritage: Seeks that the Aroha Cottage Historic Heritage Extent of Place at 201 Jesmond Road is extended, and that caretaker access is provided for. Also seeks corrections to Assessment of Effects on Historic Heritage. Planning: Seeks shorter lapse date for the project	
D2:23	Josephine Kleinsman	Oppose	Yes	Transport	Planning: Remove the designation from surplus land identified in Appendix 1 to the submission Transport: Move the boundary of the proposed designation south to achieve an equal land take from both sides of the road reserve Transport: Unclear, but appears to be concerned that right turn facilities from eastbound Waihoehoe Road south to PC48 land benefits the PC48 site.	Landowner of 112 Waihoehoe Road

Sub	Submitter Name	Oppose /	sh to	Key Topics /	Relief Sought	Comment
#		Support	be heard	Ihemes		
D2.24	Kāinga Ora Homes and Communities		Yes	Urban Design, Noise and Vibration, Transport	<ul> <li>Planning: Seeks that the spatial extent of the NoR is reviewed and refined to minimise the extent of affected land</li> <li>Planning: Seeks that Condition 3 include a timeframe for when the extent of the designation will be removed, and when the RA will give notice to under s182 RMA to remove the parts of the designation no longer required. Urban Design: Seeks that the ULDMP take into account that land will be used for temporary works and subsequently removed from the designation upon completion</li> <li>Urban Design: Seeks that the ULDMP take into account that land will be used for temporary works and subsequently removed from the designation upon completion</li> <li>Urban Design: Review and minimise the gradient of the land adjoining the road corridor to ensure safe pedestrian and vehicle access and manage potential stormwater effects.</li> <li>Noise and Vibration: Seeks that the applicant comply with the WHO's community noise standards report in relation to Operational Noise Limits.</li> <li>Transport: Seeks the provision of suitable pedestrian</li> </ul>	
D2.25	Ministry of Education	Support with amendments	Yes	Transport, Noise and Vibration	Planning: Seeks that the designation extent be rolled back asap after construction is completed <b>Transport</b> : Seeks changes to transport conditions to require an engagement process with affected landowners to provide opportunities for input into the management of localised traffic effects <b>Noise and Vibration</b> : Supports the CTMP and CNVMP and the management of operational noise and vibration.	
D2.26	Heritage New Zealand Pouhere Taonga	Support	Yes	Heritage	Heritage: Seeks amendments to the Condition 22 HAMP, plus any consequential amendments to give effect to submitter's concerns	

Sub #	Submitter Name	Oppose / Support	Wish to be heard	Key Topics / Themes	Relief Sought	Comment
NoR D	NoR D3: Waihoehoe Road East Upgrade	Irade				
D3.1	Godfrey and Ana White	Oppose	Yes	Transport, landscape design and noise	<b>Transport</b> - We seek to have the existing concrete drive that services our home preserved, or alternatively modified to provide a practical alternative access to the existing dwelling. We seek to be able to continue to operate the existing detached garage as a fruit outlet shop with an appropriate in and out access together with existing on site parking. <b>Landscape and noise</b> -We seek the replacement of the existing road boundary hedge or alternative provisions to preserve our existing privacy and noise reduction from WaihoehoeRoad users.	
D3.2	Kiwi Property No.2 Limited	Oppose	Yes	Planning and transport	<ul> <li>a. That the extent of the designation boundary of NOR D3 be reviewed and reduced; and</li> <li>b. That Schedule 1 of the proposed conditions of NOR D3 be amended following review of the extent of the designation boundary.</li> </ul>	
D3.3	Oyster Capital	Oppose	Yes	Transport, Noise and Vibration	<ul> <li>Transport - Confirmation that Waihoehoe Road (east of Fitzgerald Road) to Drury Hills Road will be a collector, or if the arterial standard is retained, confirmation that vehicle access to properties will not be unduly restricted;</li> <li>Transport - That the design of the proposed Waihoehoe Road-Drury Hills Road intersection (including spatial extent within the proposed designation) be reviewed to confirm whether additional land may be required to accommodate corner rounding which is provided for in the design of all other intersections within NoR D3.</li> <li>Noise - Amend proposed condition 18 so that construction works cannot occur on Sundays or public holidays; Noise - Amend proposed condition 28 to enable consideration of traffic noise effects on future dwellings (constructed prior to works under NOR D3 commencing);</li> <li>Planning and transport - That the extent of the designation boundary of NOR D3 be amended following review of the extent of the esignation boundary of NOR D3 be amended following review of the extent of the designation boundary of NOR D3 be amended following review of the extent of the designation boundary of NOR D3 be amended following review of the extent of the designation boundary of NOR D3 be amended following review of the extent of the designation boundary including whether additional land is required at the Waihoehoe Road and Drury Hills Road intersection.</li> </ul>	

Sub #	Submitter Name	Oppose / Support	Wish to be heard	Key Topics / Themes	Relief Sought	Comment
D3.4	Gail Spencer	Oppose	Yes	Planning and transport	Planning and transport -That the proposed roundabout at the intersection of Waihoehoe Road (East)/Appleby Road/Fielding Road be moved to another location, such as further north, to reduce adverse effects on property at 272 Waihoehoe Road; and/or reduce the extent to which the designation's boundaries and spatial extent encroaches upon 272 Waihoehoe Road to accommodate construction and operational activities Planning - that the 15 year lapse date be reduced to 5 years	
D3.5	Lynette Erceg	Oppose	Yes			Property owned by submitter only affected by NoR D4-D5
D3.6	Jason Charles William Simcox and Gloria Maria Castro James	Oppose	No	Planning	Change the designation area so won't disrupt our family living and building structure at 168 Waihoehoe Road	
D3.7	Kiwon and Kihae Pak	Oppose	Yes	Planning, transport, air quality and noise	Planning and transport - Shift the roundabout and widening of Waihoehoe Rd towards the northern side of the road so that our house and land at 26A Fielding Road is not impacted (this follows in line with the proposed road upgrade which states the road widening will generally be on the northern side of the road) Air quality and noise-We request compensation for the noise and dust from earthworks.	
D3.8	Fletcher Residential Limited	Oppose	Yes	Transport and noise	As per relief thought by submission 3 from Oyster Capital	
D3.9	Fulton Hogan Land Development	Oppose	Yes	Transport, noise, planning and urban design	<b>Transport</b> - Amend and reduce the proposed designation boundary to minimise the required land take, and reflect the actual and reasonable area of land that is needed to accommodate the appropriate future design for Waihoehoe Road. This must take into account of the final Mill Road alignment. <b>Planning and transport</b> - Amend the designation boundary to specifically define the area of land which is required for the road, and separately define the area of land which is required only for temporary occupation for the construction of the road. Land not required for either of these purposes should be removed from the proposed NOR. <b>Transport</b> - That the design of the proposed Waihoehoe Road-Drury Hills Road intersection (including spatial extent within the proposed designation) be reviewed to confirm	

Sub #	Submitter Name	Oppose / Support	Wish to be heard	Key Topics / Themes	Relief Sought	Comment
					whether additional land may be required to accommodate corner rounding which is provided for in the design of all other intersections within NoR D3. <b>Transport</b> - Amend the proposed design of the Waihoehoe Road, Appleby Road and Fielding Road roundabout and the Waihoehoe Road and Cossey Road roundabout to signalised intersections. <b>Noise</b> - Amend proposed condition 18 so that construction works cannot occur on Sundays or public holidays; <b>Noise</b> - Amend proposed condition 28 to enable consideration of traffic noise effects on future dwellings (constructed prior to works under NOR D3 commencing); <b>Planning and urban design</b> - Identify the 'key destinations' which are being connected by NOR D3, and provided direct access to, by D3 Waihoehoe Road East, and amend the NOR as necessary following this clarification.	
D3.10	Firstgas Limited	Neutral	Yes	Planning	Firstgas seeks that if approved, a framework for both enabling and protecting the gas transmission network (including ancillary equipment) is established. Firstgas notes such a framework is generally provided for in the Application	
D3.11	Kāinga Ora Homes and Communities	Opposes in part	Yes	Planning, transport, urban design and landscape design, noise and stormwater	Planning and transport - That the spatial extent of the NoR is reviewed so that it may be refined to minimise the extent of effected land, or methods are introduced to ensure that land set aside for construction staging does to compromise efficient land use development. in the meantime. Only the area of land required for construction and infrastructure should be included in the NoR Urban design and landscape design - That the preparation of the Urban and Landscape Design Management Plan (ULDMP) will specifically address and account for land that will be used for temporary works and subsequently removed from the designation upon completion of construction works, so as to ensure an efficient land use outcome is achieved. Transport and stormwater - That the gradient of land adjoining the road corridor should be reviewed and minimised to ensure:(i) safe pedestrian and vehicular access can be provided to the adjoiningsites, following the completion of construction, and(ii) no adverse effects associated with potential stormwater runoff fromroads to adjoining sites.	

Sub	Submitter Name	Oppose /	Wish to	Key Topics /	Relief Sought	Comment
#		Support	be heard	Themes		
					<b>Transport</b> - The provision of suitable pedestrian and/or cyclist access across the proposed arterial should be reviewed and included to avoid severance effects between land on either side of the arterial <b>Noise</b> - For the avoidance of doubt, the applicant should be complying with the World Health Organisation's community noise standards report in relation to Operational Noise Limits. It is unclear as to whether the NZS noise standards incorporated into the proposed designation conditions comply with these limits. <b>Planning</b> - That condition 3 should include a timeframe on both(i) When the extent of the designation will be reviewed; and(ii) When the Requiring Authority will give notice to Auckland Council in accordance of section 182 of the RMA for the removal of those parts identified above to provide certainty to adjacent land owners and to ensure that the designation is expeditiously removed, ensuring that land being developed adjacent to the designation is not required to apply a yard setback arbitrarily, which may result in inefficient land use and poor frontage outcomes.	
D3.12	Heritage New Zealand	Support with	Yes	Heritage	Seeks amendments to the Condition 22 HAMP	
	Pouhere Taonga	amendments				

Sub	Submitter Name	Oppose /	Wish to	Key Topics /	Relief Sought	Comment
ŧ		Support	be heard	Inemes		
NoR D	NoR D4 Opāheke North-South FTN Arterial	Arterial				
D4.1	Kiwi Property No.2 Limited	Oppose	Yes	Planning and transport	<b>Transport</b> - That the use of multi-lane roundabouts within NOR D4 be reviewed, with signalised intersections considered to be a better option in terms of road safety <b>Planning and transport</b> - That the extent of the designation boundary of NOR D3 be reviewed; and Schedule 1 of the proposed conditions of NOR D4 be amended following review of using multi-lane roundabouts and the extent of the designation boundary	
D4.2	Oyster Capital	Oppose	Yes	Planning, transport, ecology and noise	Transport - Amend NOR D4 so that it does not apply to Oyster's land interest at 116, 136 and 140 Waihoehoe Road. If this is not accepted, then amend NOR D4 as per submission points below Planning and transport - Reduce the 30m wide road cross section to the 27m wide cross section shown in Attachment 2 to the submission and only include land area necessary for the works. Ecology - Amend the alignment of the Opāheke North- South Road as per the Oyster design to avoid the northern wetland as far as practicable Ecology - Relocate SRP 5 and Wetland 4 further north to avoid the NPSFM qualifying wetland and amend the extent of the proposed designation boundary accordingly Noise - Amend proposed condition 18 so that construction works cannot occur on Sundays or public holidays	
D4:3	Drury South Limited	Support with amendments	Yes	Planning and transport	Planning and transport - confirmation that the Notice of Requirement is:(a) well integrated with surrounding land uses and the wider transport network; and(b) sufficient to accommodate future traffic demand, including its role within the regional freight network, if the New Zealand Upgrade Programme projects (eg Mill Road Corridor) are delayed or do not goahead; and(c) implemented and responds appropriately to the timing, scale and form of urban development in the area.	
D4.4	Lynette Erceg	Oppose	Yes	Planning	That the application be declined. Or if it is approved that it be approved in a modified form to avoid adverse effects on my property at 164 Walker Road	

Sub	Submitter Name	Oppose /	Wish to	Key Topics /	Relief Sought	Comment
#		Support	be heard	Themes		
D4.5	Brian Park	Support with amendments	Yes	Transport	The extent of the Opāheke North-South FTN Arterial is too limited. The alignment should be extended south along Fitzgerald Rd to SH1 and north to Dominion Road, as shown in submission i.e. this should be the Mill Road alignment	
D4.6	Jessie Annamay BARRIBALL	Oppose	Yes			Property owned by submitter only affected by NoR D1
D4.7	Fletcher Residential Limited	Oppose	Yes		As per relief thought by submission 2 from Oyster Capital	
D4.8	Asahi Beverages (NZ) Ltd	Oppose	Yes	Planning, transport, urban design and landscape design,	That the NoR section shown on Sheet SGA DRG-STH- 004 Cl5101, Rev E, dated 27.1.2021, be refused as:There is insufficient information provided as part of NOR 04 to understand the nature and magnitude of potential effects on the Site. The Site needs to be able to operate throughout the entirety of the construction of the Project, and there is no information as to how the applicant will address the construction effects so as to ensure that can occur. There is no information available as to any carparks lost as part of any land take or driveway and access reconfiguration will be provided. There is no information about whether or not there will be any restrictions on right turns in or right turns out of the Site. Based on the information available, it appears that there will direct impacts on site access, on-site carparking, potential relocation and regrading of driveways, and effects on boundary landscaping and fencing. There may be other effects that become evident as more information becomes available. The effects have not been appropriately avoided, remedied or mitigated, and approving the NOR D4 will therefore not give effect to Part 2, Resource Management Act 1991.	
08 08	Firstgas Limited	Neutral	Yes	Planning	Firstgas seeks that if approved, a framework for both enabling and protecting the gas transmission network (including ancillary equipment) is established. Firstgas notes such a framework is generally provided for in the Application	
<b>D</b> 4.10	) Mr Ken and Mr Aaron Davidson	Oppose	Yes	Planning, transport, ecology and stormwater	Planning - request clarification of the proposed works footprint in contrast to any proposed land take footprint on Walker Road East. If any land-take will occur, then our client requests:-compensation bundled in with point	

Sub #	Submitter Name	Oppose / Support	Wish to be heard	Key Topics / Themes	Relief Sought	Comment
					3.2.2 above, by way of Lot 4 Deposited Plan 136369 if possible, so that significant frontage and access on the new arterial road is guaranteed; and-equitable loss of land by property owners on either side of Walker Road East. Specifically, it is requested that the land take from Walker Road East. Specifically, it is requested that the potential future inequitable loss of land implied by the alignment of Walker Road East. Sur Client is also concerned with the potential future inequitable loss of land implied by the alignment of Walker Road East. Unc client is also concerned with the potential future inequitable loss of land implied by the alignment of Walker Road East. Unclient is also concerned with the potential future inequitable loss of land implied by the alignment of Walker Road East under Nor D4. We request that any future alignment over the unformed road portion to connect to the Mill Road Corridor take land evenly from north and south landowners so that a more equitable outcome is provided for our client. <b>Ecology and stormwater</b> - We request that the adverse effects of Wetland 1 are mitigated by changing the orientation, as indicated in the handsketched pond footprint in submission. The requirement for the wetland location outside any floodplain could still be retained while the length of the site frontage to the arterial road would be approximately doubled. Alternatively, it is requested that the balance of Lot 4 Deposited Plan 136369 be exchanged in return for lost land from the pond and the roundabout frontage; or consider relocating the wetland to the following sites: the site to the south, being 140 Walker Road being Lot 6 Deposited Plan 136369. <b>Planning</b> - We request clarification of what zone is proposed for the site and support a zoning ofHeavy industry zone for the site. Unclients request land the roundabout for the site during brief periods of road construction, as cited on page 340 of the AEE. Our clients request land suprovase dore and supper 40 construction, as cited on p	
	Kāinga Ora Homes and Communities		Yes	Planning, transport, urban design and	As per relief sought for submission 11 on NoR D3	
-				ומו ומסיימשיט שייטישייי,		

Sub #	Sub Submitter Name #	Oppose / Support	Wish to be heard	Key Topics / Themes	Relief Sought	Comment
				noise and stormwater		
D4.12	D4.12 Heritage New Zealand Pouhere Taonga	Support	Yes	Heritage	As per relief sought for submission 12 on NoR D3	

,						
ans #	Submitter Name	Uppose / Support	wisn to be heard	Key Lopics / Themes	Keller Sought	comment
NoR	NoR D5 Ponga Road and Opāheke Road Upgrade	Road Upgrade				
D5.1	Cynthia Kathleen Paterson	Oppose	Yes	Planning	Consideration to be given for not acquiring the full amount of land being proposed from us, asoutlined in the NOR for 215A Ponga Road. We have a significant chunk of land being taken for the purposes of a stormwater system to support the road widening. If this above consideration is not likely, then we expect that as well as full market compensation for the value of the land being acquired, we shallalso expect full market value of the projected loss of rental income from our rental property, as wellas compensation for any costs associated with re-designation of a consented building platform	
D5.2	Mr Harvey Ronald Joshua Paltridge	Oppose	٥	Planning, transport, landscape design and vibration	Refrain from ANV use of my property, 56 Opāheke Road, prior to, during and after, the proposed period of construction. If it was to be used, driveway on council side to be repoured at project completion. Driveway within property to be repoured at project completion. A complete landscaping of the area under designation including levelling of lawns, all bare areas re top-soiled, re-seeded and watered at thecost of Auckland Council and/or Waka Kotahi NZ Transport Agency, to a design agreed to bymyself [Mr Harvey Ronald Joshua Paltridge]. Full compensation for any damage to property including but not limited to; water pipes, storm water, house exterior and settling of land during thisperiod, causing damage to house and/or property. Footing of house to be inspected prior to projectcommencement, and after completion of project. In which case, any damage, change, or settling inthis period must be rectified and repaired at the cost of party/parties involved in co-coordinating theproject, which for the purpose of this submission is Auckland Transport and Waka Kotahi NZTransport Agency	
D5.3	Kiwi Property No.2 Limited	Oppose	Yes	Planning and transport	Planning and transport - That the extent of the designation boundary of NOR D3 be reviewed; and Schedule 1 of the proposed conditions of NOR D4 be amended following review of using multi-lane roundabouts and the extent of the designation boundary	
D5.4	Oyster Capital	Oppose	Yes	Planning and transport	Planning and transport - That the extent of the designation boundary of NOR D3 be reviewed; and Schedule 1 of the proposed conditions of NOR D4 be amended following review	

Sub #	Submitter Name	Oppose / Support	Wish to be	Key Topics / Themes	Relief Sought	Comment
					of using multi-lane roundabouts and the extent of the designation boundary	
D5.5	Lynette Therese Erceg	Oppose	Yes	Planning	That the application be declined. Or if it is approved that it be approved in a modified form to avoid adverse effects on my property at 198 Ponga Road	
D5.6	HAYES FAMILY TRUST	Oppose	Yes	Planning and transport	<ul> <li>(a) That my property at 174 Opāheke Road be excluded from the Notice of Requirement and an alternative route identified;</li> <li>(b) That provision for access to my property, protecting my ability to subdivide now be identified;</li> <li>(c) That the Public Works Act acquisition process now be commenced; and</li> <li>(d) Such other consequential relief as may be necessary to recognise these concerns</li> </ul>	
D5.7	A F McMaster & K P McMaster	Oppose	°N N	Planning, noise, vibration and air quality	Council either declines the proposal in its current form, or imposes conditions which will specifically require noise and vibration protection measures for our property at223 Opāheke Road, dust and pollution control and requires the design to ensure suitable and safe clearance distances between the proposed road boundary and our existing dwelling	
D5.8	Fletcher Residential Limited	Oppose	Yes	Planning and transport	Planning and transport - That the extent of the designation boundary of NOR D3 be reviewed; and Schedule 1 of the proposed conditions of NOR D4 be amended following review of using multi-lane roundabouts and the extent of the designation boundary	
D5.9	Aaron Abercrombie	Neutral	Yes	Planning, transport, urban design, parks, stormwater	The significant changes being made need to fully considered in relation to the approvedMasterplan Concept and our integrated development scheme. We specifically note that there is aproposed round-a-bout at the intersection of Bellfield Rd and the main entrance (Otuwairoa Esp) toour property at 131 Opäheke Road. We need to fully understand the design requirements of the proposal, impacts of timing of the works, construction methodology, ongoing accessibility the impact on our"Neighbourhood Centre" lot which boarders Bellfield Rd/Otuwairoa Esp. The Neighbourhood Centreis a critical element in providing amenity to the Bellfield Estate Subdivision and as such any impactswill need	

Sub #	Submitter Name	Oppose / Support	Wish to be heard	Key Topics / Themes	Relief Sought C	Comment
					to be be fully understood and mitigated Furthermore, we note that there are proposed worksto be carried out within Opāheke Park, these appear to be related to storm water works. BellfieldEstate Ltd has a Development Agreement with Auckland Council and we need to ensure thatnothing from your proposed works, impacts the current approved design or the contracted legalobligations under the agreement. These obligations have significant financial, timing and legalimplications as between ourselves and Auckland Council therefore we need to be fully consulted inrespect to any matters that impact Opāheke Park.	
D5.10	Firstgas Limited	Neutral	Yes	Planning	Firstgas seeks that if approved, a framework for both enabling and protecting the gas transmission network (including ancillary equipment) is established. Firstgas notes such a framework is generally provided for in the Application.	
D5.11	Gordon Mackay	Oppose		Planning and transport	I would object to any upgrade of Opāheke which purports to become a feeder road through Papakura residential areas for the benefit of the huge Drury/Ramarama developments. It would be inappropriate to denigrate the Papakura residential areas by directing large volumes of traffic through Papakura residential streets. The new developments should have their own access roads to the motorwayand not through Papakura residential existing streets.	
D5.12	Kāinga Ora Homes and Communities		Yes	Planning, transport, urban design and landscape design, noise and stormwater	As per relief sought for submission 11 on NoR D3	
D5.13	Heritage New Zealand Pouhere Taonga	Support	Yes	Heritage	As per relief sought for submission 12 on NoR D3	
D5.14	Brian Park	Support with amendments	Yes	Transport	That the extent of upgrade of Ponga Road be extended East beyond Jack Paterson Road, as shown in submission s	Please note that submission covers both NoR D4 and D5

## **APPENDIX FOUR**

COPIES OF SUBMISSIONS AND LOCAL BOARD VIEWS NoR D2 Submissions

The following customer has submitted a Notice of Requirement online submission.

### **Contact details**

Full name of submitter: Robert Sun

Organisation name:

Full name of your agent:

Email address: robertsunnz@gmail.com

Contact phone number: 0210607583

Postal address: 10 woodhall road Epsom auckland 1023

### Submission details

Name of requiring authority: Drury Arterials Network: Jesmond to Waihoehoe West FTN Upgrade (Auckland Transport)

The designation or alteration: Drury Arterials Network: Jesmond to Waihoehoe West FTN Upgrade (Auckland Transport)

The specific provisions that my submission relates to are:

Do you support or oppose the Notice of Requirement? I or we oppose the Notice of Requirement

The reason for my or our views are:

Because This Notice occupy a part of my land, because my land of 141 jesmond Road Drury is very small.if AT cut off my land along Jesmond road, others is difficuld to used. Thanks

I or we seek the following recommendation or decision from Auckland Council: I hope to get same area land if AT need cut my land.

Submission date: 27 April 2021

### Attend a hearing

Do you wish to be heard in support of your submission? Yes

Would you consider presenting a joint case at a hearing if others have made a similar submission? Yes

### Declaration

I accept and agree that:

- by taking part in this public submission process that my submission (including personal details, names and addresses) will be made public,
- I or we must serve a copy of the submission on the person who gave the notice of requirement as soon as reasonably practicable after submitting to Auckland Council.

The following customer has submitted a Notice of Requirement online submission.

### **Contact details**

Full name of submitter: Clive Mackay

Organisation name: Stelchip Ltd

Full name of your agent:

Email address: <a href="mailto:clive@cakegroup.co.nz">clive@cakegroup.co.nz</a>

Contact phone number:

Postal address: P O Box 911 042 Victoria Street West Auckland 1142

### **Submission details**

Name of requiring authority: Drury Arterials Network: Jesmond to Waihoehoe West FTN Upgrade (Auckland Transport)

The designation or alteration: Drury Arterials Network: Jesmond to Waihoehoe West FTN Upgrade (Auckland Transport)

The specific provisions that my submission relates to are: Reference to property 27 and 2/27 Norrie Road, Drury

Do you support or oppose the Notice of Requirement? I or we support the Notice of Requirement

The reason for my or our views are:

Although we understand the need for the upgrade of Road, we would like to talk to the relevant parties to see if we can purchase land on the corner of Norrie road, well away from the new roadway.

I or we seek the following recommendation or decision from Auckland Council: Although this new route seriously effects our business operation, we would like to discuss with you options to negotiate to swap / trade land alongside Norrie road as a form of compensation. This will allow us to build a new premise on the corner of Norrie Road and Firth street, away from the new road.

Submission date: 3 May 2021

### Attend a hearing

Do you wish to be heard in support of your submission? No

### Declaration

I accept and agree that:

• by taking part in this public submission process that my submission (including personal details, names and addresses) will be made public,

• I or we must serve a copy of the submission on the person who gave the notice of requirement as soon as reasonably practicable after submitting to Auckland Council.

11 May 2021

Auckland Council Unitary Plan Private Bag 92300 Auckland 1142

Sent by email to: unitaryplan@aucklandcouncil.govt.nz

Attention to: Planning Technician

Submission re: Auckland Unitary Plan Notice of Requirement - designation to upgrade Jesmond Road to Waihoehoe Road west in Drury.

I oppose the notice of requirement.

The reasons for my opposition are:

My mother is the owner of property on Jesmond Road and has enjoyed many years of peaceful residency there.

- However, the proposed works would transform Jesmond Road from a quiet two lane rural road into a busy four lane arterial route. This transformation would be an unnecessary and excessive intrusion into the lives of the existing residents that would result in a significant loss to the quality of life that they presently enjoy.
- 2. The proposal makes the unreasonable assumption that Jesmond Road needs to become a four lane arterial route. The proposal to make Jesmond Road part of an arterial route that connects with Waihoehoe Road is not a practical option given the close proximity of Waihoehoe Road to State Highway 22. State Highway 22 should be seen as the natural option for an arterial route through the area.
- 3. Aside from the proposed four lanes, the design of the proposed works are an extravagance that fails to consider the losses they will impose on the existing residents. For example, if the provision for a 3 metre median strip and 2.3 metre berms 7.6 metres in total was not included, or significantly reduced, it would make a critical difference to the lifestyle of existing residents. Notably, in my mother's case, it may allow her to retain her house, if not her front garden.

- 4. The proposed works would likely devalue the properties of the existing residents. Compulsory acquisition of private property may not result in fair compensation, particularly given that losses being incurred are often more than just the physical property.
- 5. The proposed road works should be assessed as being an integral part of proposed urban development for the Drury area that would result in the loss of quality rural soils for agricultural and horticultural purposes. The Council should be taking measures to prevent urban sprawl over rural land.
- 6. The proposed works are contrary to the Auckland City Council's policies on climate change in that they will promote the use of vehicles that use fossil fuels and increase the discharge of greenhouse gases.
  - For example, in 2019 the Auckland City Council declared a climate emergency and proposed to halve greenhouse gas emissions by 2030 and encourage the public to switch to public transport. Roading proposals such as the Jesmond Road/Waihoehoe upgrade reveal that the Council has no effective policy to reduce greenhouse gas emissions.

I wish to be heard in support of this submission.

Regards,

Pour Sto Mintall

Bruce Stuart-Menteath

The following customer has submitted a Notice of Requirement online submission.

### **Contact details**

Full name of submitter: Ischtar Toomey

Organisation name:

Full name of your agent:

Email address: ish.toomey@gmail.com

Contact phone number:

Postal address: 1/76 Waipapa Rd Hataitai Wellington 6021

### Submission details

Name of requiring authority: Auckland Transport

The designation or alteration: Drury Arterials Network: Jesmond to Waihoehoe West FTN Upgrade (Auckland Transport)

The specific provisions that my submission relates to are:

Do you support or oppose the Notice of Requirement? I or we oppose the Notice of Requirement

The reason for my or our views are:

There's no need for a road of this magnitude in this location. State highway 22 and state highway 1 already provide sufficient arterial routes. This development will cause undue environmental damage to the area and contribute to climate change. It does not resolve the ongoing transport issues and will only create further congestion. It will also displace residents and occupy valuable land used for horticultural and agricultural purposes.

I or we seek the following recommendation or decision from Auckland Council: To abandon this insane proposal.

Submission date: 13 May 2021

### Attend a hearing

Do you wish to be heard in support of your submission? No

### Declaration

I accept and agree that:

- by taking part in this public submission process that my submission (including personal details, names and addresses) will be made public,
- I or we must serve a copy of the submission on the person who gave the notice of requirement as soon as reasonably practicable after submitting to Auckland Council.

From:	NoticeOfRequirementOnlineSubmissionForm@donotreply.aucklandcouncil.govt.nz		
To:	<u>Unitary Plan</u>		
Subject:	[ID:221] Notice of Requirement online submission - Melanie Jane HENDRICKSEN Kerry Dean HENDRICKSEN and Warwick Lyndon BREMNER		
Date:	Monday, 17 May 2021 2:45:50 PM		
Attachments:	bremner road building access plan.pdf		

The following customer has submitted a Notice of Requirement online submission.

### **Contact details**

Full name of submitter: Melanie Jane HENDRICKSEN Kerry Dean HENDRICKSEN and Warwick Lyndon BREMNER

Organisation name: NERAC LIMITED & BREMNER ROAD INVESTMENTS LIMITED

Full name of your agent: Melanie J Hendricksen

Email address: melanie.hend@xtra.co.nz

Contact phone number: 0274746112

Postal address: 270 Redoubt Road, Totara Park Auckland 2019

### **Submission details**

Name of requiring authority: Auckland Transport

The designation or alteration: Drury Arterials Network: Jesmond to Waihoehoe West FTN Upgrade (Auckland Transport)

The specific provisions that my submission relates to are: The land bordered by Creek Street, Bremner Road and Firth Street, Drury, comprising part of the land contained in Certificates of Title NA14B/1462 and 726862, owned by the Submitter/Organisation

Do you support or oppose the Notice of Requirement? I or we oppose the Notice of Requirement

### The reason for my or our views are:

Four tenancies and two titles in the above block are directly affected by the NOR, namely: (1) The gym and carparks on cnr Creek Street & Bremner Road – 100% taken (2) Vodafone tower on Bremner Road – 100% taken (3) Fenced yard on Bremner Road – 100% taken (4) Yard cnr Bremner Road & Firth Street - partially taken. However, it is the approximately 1000 s.m. building currently located in the centre of the block ("the Centre Building") which is not being taken, but is significantly and detrimentally affected by restricted access due to the NOR. The Centre Building is marked with a red "X" on the attached plan. Currently an accessway runs through the middle of the block north to south from Bremner Road to Norrie Road, and it is joined by another accessway from west to east from Creek Street . The accessways are marked in yellow highlighter on the attached plan. The access at Bremner Road will be cut off by the NOR, and the accessway from Creek Street (behind the gym) is to be taken by the NOR as shown by the dogleg of the "proposed designation boundary" in pink. The Centre Building frequently receives deliveries by large truck & trailer container trucks and hence has 3 large roller doors. One roller door, on the Bremner Road side, will be rendered defunct by the NOR, and the 2 roller doors facing the Creek Street accessway will be inaccessible to large trucks if the west to east access is removed as shown by the dog leg boundary line. Large trucks cannot access the Centre Building if access is cut off from Bremner Road and Creek Street. There is no room to manoeuvre or turn from a single "no exit" access from Norrie Road (which is also utilised by other tenants), rendering the Centre Building of limited use. Access to the Centre Building from Firth Street is not possible as the building is elevated by a

retaining wall, and hence there are no doors on the eastern side of the building.

I or we seek the following recommendation or decision from Auckland Council:

That Council remove the dogleg in the "proposed designation boundary" shown in pink and running west to east from Creek Street. This will allow reinstatement of the west to east accessway on Creek Street (behind the gym) so as to enable reasonable access for large vehicles to the Centre Building, and more particularly to the two roller doors. Furthermore, that Council continue to enable access from the subject block of land into Bremner Road (albeit by left turn only) and access, by way of left turn, from Bremner Road into the block of land.

Submission date: 17 May 2021

Supporting documents bremner road building access plan.pdf

### Attend a hearing

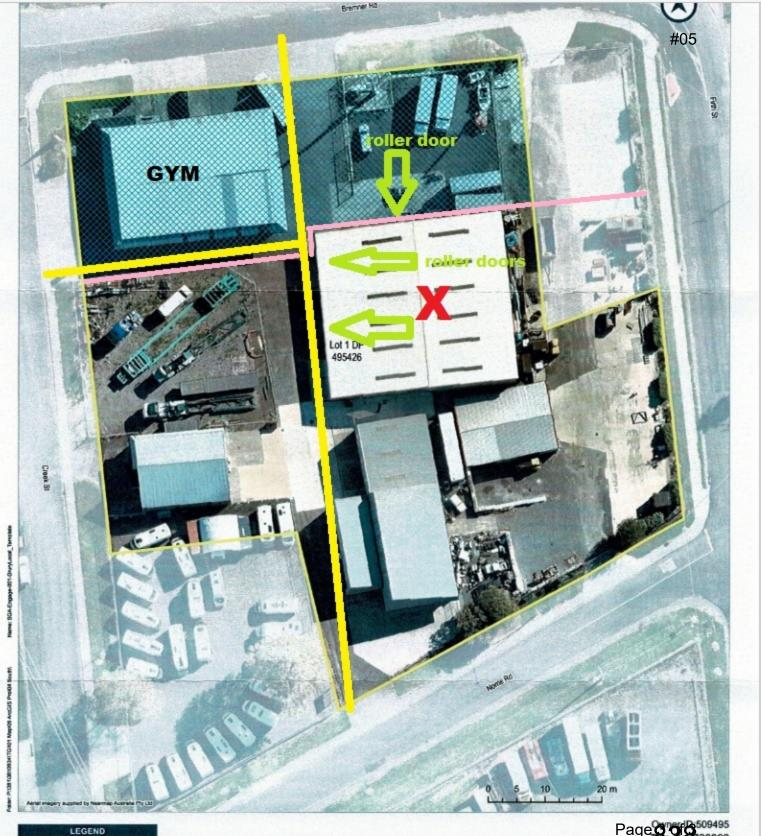
Do you wish to be heard in support of your submission? Yes

Would you consider presenting a joint case at a hearing if others have made a similar submission? Yes

### Declaration

I accept and agree that:

- by taking part in this public submission process that my submission (including personal details, names and addresses) will be made public,
- I or we must serve a copy of the submission on the person who gave the notice of requirement as soon as reasonably practicable after submitting to Auckland Council.



Your Property Boundary

Page Craft 509495 38 Bremner Road

lesmond to Walhoahoe West ungrade

### Before you fill out the attached submission form, you should know:

You need to include your full name, an email address, or an alternative postal address for your submission to be valid. Also provide a contact phone number so we can contact you for hearing schedules (where requested).

By taking part in this public submission process your submission will be made public. The information requested on this form is required by the Resource Management Act 1991 as any further submission supporting or opposing this submission is required to be forwarded to you as well as Auckland Council. Your name, address, telephone number, email address, signature (if applicable) and the content of your submission will be made publicly available in Auckland Council documents and on our website. These details are collected to better inform the public about all consents which have been issued through the Council.

Please note that your submission (or part of your submission) may be struck out if the authority is satisfied that at least one of the following applies to the submission (or part of the submission):

- It is frivolous or vexatious.
- It discloses no reasonable or relevant case.
- It would be an abuse of the hearing process to allow the submission (or the part) to be taken further.
- It contains offensive language.
- It is supported only by material that purports to be independent expert evidence, but has been prepared by a person who is not independent or who does not have sufficient specialised knowledge or skill to give expert advice on the matter.

# Submission on a requirement for a designation or an alteration to a designation subject to full or limited notification

Sections 168A,169, 181, 189A, 190, and 195A of the Resource Management Act 1991 FORM 21



Send your submission to <u>unitaryplan@aucklandcouncil.govt.nz</u> or post to :		Submission No:		
		Receipt Date:		
Attn: Planning Technician Auckland Council Level 24, 135 Albert Street Private Bag 92300 Auckland 1142				
Submitter details				
Full Name or Name of Agent (if applicable)				
Mr/Mrs/Miss/Ms(Full Name) Nick Roberts -	Barker and Asso	ciates		
Organisation Name (if submission is made	on behalf of Organ	isation) Kiwi Property No.2 Limited		
c/- Barl		s (Attn: Nick Roberts)		
PO Box	x 1986, Shortland	Street, Auckland 1140		
Telephone: 029 666 8330	Fax/Email: nicl	kr@barker.co.nz		
Contact Person: (Name and designation if app	licable)			
This is a submission on a notice of require	ment:			
By:: Name of Requiring Authority	Auckland Transpor	t		
For: A new designation or alteration to an existing designation (describe) NoR D2: Jesmond to Waihoehoe West FTN Upgrade				
The specific parts of the above notice of re	quirement that my s	submission relates to are: <i>(give details)</i> :		
Refer to attached submission.				
My submission is:				

For office use only

In opposition to the notice of Requirement  $\checkmark$ 

The reasons	for	my	views	are:

Neutral

As set out in the attached submission.

In support of the notice of requirement  $\Box$ 

(continue on a separate sheet if necessary)

I seek the following recommendation or decision from the Council (give precise details including the general nature of any conditions sought).

As set out in the attached submission.

I wish to be heard in support of my submission I do not wish to be heard in support of my submission If others make a similar submission, I will consider presenting a joint case with them at a hearing

Signature of Submitter (or person authorised to sign on behalf of submitter)

19/05/2021

Date

Notes to person making submission:

If you are making a submission to the Environmental Protection Authority, you should use Form 16B.

You must serve a copy of your submission on the person who gave the notice of requirement as soon as reasonably practicable after you have served your submission on the Council (unless the Council itself, as requiring authority, gave the notice of requirement)

If your submission relates to a notice of requirement for a designation or alteration to a designation and you are a trade competitor of the requiring authority, you may make a submission only if you are directly affected by an effect of the activity to which the requirement relates that:

- (a) Adversely affects the environment, and
- (b) Does not relate to trade competition or the effects of trade competition.

### Submission on a Requirement for a Designation or an Alteration to a Designation

To: Auckland Council

### SUBMITTER DETAILS

Name of Submitter: Kiwi Property No.2 Limited ("Kiwi Property")

- Kiwi Property makes this submission on a new designation to upgrade Jesmond Road and Waihoehoe Road West ("NOR D2") lodged by Auckland Transport to the Auckland Unitary Plan – Operative in Part (AUP) in accordance with Sections 168A,169, 181, 189A, 190, and 195A of the Resource Management Act (RMA) 1991 as follows.
- 2. Kiwi Property could not gain advantage in trade competition through this submission.
- 3. Kiwi Property is directly affected by effects of the subject matters of the submission that -
  - 1. adversely affects the environment; and
  - 2. do not relate to trade competition or the effects of trade competition.
- 4. Kiwi Property wishes to be heard in support of their submission.
- 5. If any other submitters make a similar submission, Kiwi Property will consider presenting a joint case with them at the hearing.

### **OVERVIEW OF KIWI PROPERTY**

- 6. Kiwi Property is one of the leading property development and investment companies in New Zealand. Over the last 30 years Kiwi Property has developed a number of New Zealand's largest developments and currently owns and manage multiple large-scale retail and office developments in Auckland including existing centres such as Sylvia Park, Lynn Mall and The Base (Hamilton). Kiwi Property focuses on delivering the best retail and workplace experiences possible.
- 7. Kiwi Property has an interest in the Drury Arterials Network that is greater than the interest of the general public. Kiwi Property has a significant landholding of 52 hectares of land on Flanagan Road, Fitzgerald Road and Brookfield Road, Drury that would be directly affected by the Drury Arterials Network. By way of background, Kiwi Property has requested a private Plan Change (**PC48**) to the AUP to rezone 95 hectares of Future Urban zoned land in Drury East to



**Urban & Environmental** 

a mix of Business - Metropolitan Centre, Business - Mixed Use and Open Space-Informal Recreation zones. The Drury Arterials Network NORs therefore have the potential to give rise to adverse effects that would directly affect Kiwi Property given the proximity of Kiwi Property's land interests to NOR D2 and PC48.

### SCOPE OF SUBMISSION

 Kiwi Property generally supports the purpose and intent of the Drury Arterials Network as they would support the future urbanisation and development of Drury. However, Kiwi Property opposes NOR D2 for reasons which include but are limited to those given in Attachment 1 of this submission.

### Address for Service:

Barker & Associates Ltd Attn: Nick Roberts PO Box 1986 Shortland Street Auckland 1140

Contact Number: 029 666 8330 Email: <u>nickr@barker.co.nz</u>

**Copied to:** Kiwi Property No.2 Limited c/- David Schwartfeger, Development Manager Email: <u>David.Schwartfeger@kp.co.nz</u>



Attachment 1: Kiwi Property submission on NOR D2: New designation to upgrade Jesmond Road and Waihoehoe Road West to a four lane Frequent Transit Network arterial with active transport facilities (Auckland Transport)

NOR D2 Aspect	Submission / Reasons	Support/Oppose	Relief Sought
NOR D2	Kiwi Property generally supports NOR D2 as it supports future business, commercial and urban development of Drury. However, Kiwi Property considers that significant amendments are required to the proposed alignment of the designation, the proposed roundabout at Waihoehoe Road, Fitzgerald Road and proposed Opaheke North-South FTN Arterial intersection and extent of the designation boundaries.	Support with amendments	Approve NOR D2 subject to the amend
Alignment of designation boundary and integration with Drury Centre train station	Kiwi Property fundamentally opposes the alignment of NOR D2 as there is no apparent integration between the area to be designated, with the location of the proposed Drury Central train station. It is fundamental that there is integration between the area of land designated in D2 and the Drury Centre train station, to support Drury Centre as a high density mixed use development.	Oppose	Amend NOR D2 to align with the location
Extent of designation boundary	Kiwi Property opposes the extent of the proposed designation boundary. The proposed designation boundary extends significantly further than the anticipated extent of works. For example, the NOR D2 boundary immediately to the west of the Waihoehoe Road, Fitzgerald Road and proposed Opaheke North-South FTN Arterial roundabout is in excess of 7m from the extent of works / fill batters without any rational or reasoning given for requiring this additional land. This is considered to be unnecessary and has the consequential effect of significantly limiting the future development potential and opportunities for the affected land which in Kiwi Property's view does not represent the sustainable use and development of a natural and physical resource, and would not meet the purpose of the Resource Management Act 1991.	Oppose	Reduce the northern extent of the W portion of NOR D2 to only include land
Proposed roundabout at Waihoehoe Road, Fitzgerald Road and proposed Opaheke North- South FTN Arterial intersection	<ul> <li>Kiwi Property fundamentally opposes the proposed roundabout at the intersection of Waihoehoe Road and Fitzgerald Road as this would result in suboptimal traffic outcomes in terms of safety, levels of service and performance of the transport network. It is considered that the proposed roundabout design would be inappropriate for the reasons below which include but are not limited to: <ul> <li>a. The proposed multi-lane roundabout will struggle to achieve safe system speeds for users due to the large carriageway arrangement and required large central island radii;</li> <li>b. A multi-lane roundabout loses the simplicity of a single circulatory lane to give way to, thereby undermining a number of the key safety benefits of roundabouts;</li> <li>c. There is little to no ability to provide for bus priority at a multi-lane roundabout without requiring a full approach and departure lane on Waihoehoe Road and proposed Opaheke North-South FTN Arterial;</li> <li>d. Roundabouts are unable to adjust to unequal / single approach dominant flows, which is likely to occur due to the growing nature of Drury, resulting in traffic patterns shifting multiple times over the coming decades. This will result in some approaches experiencing much longer wait times.</li> </ul> </li> </ul>	Oppose	Amend the proposed design of the V Opaheke North-South FTN Arterial f signalised intersection.
	Alternatively, a signalised intersection in this same location is considered to be a far superior outcome in terms of road safety, public transport priority and adjusting to uneven traffic flows. Other reasons include but are not limited to:		



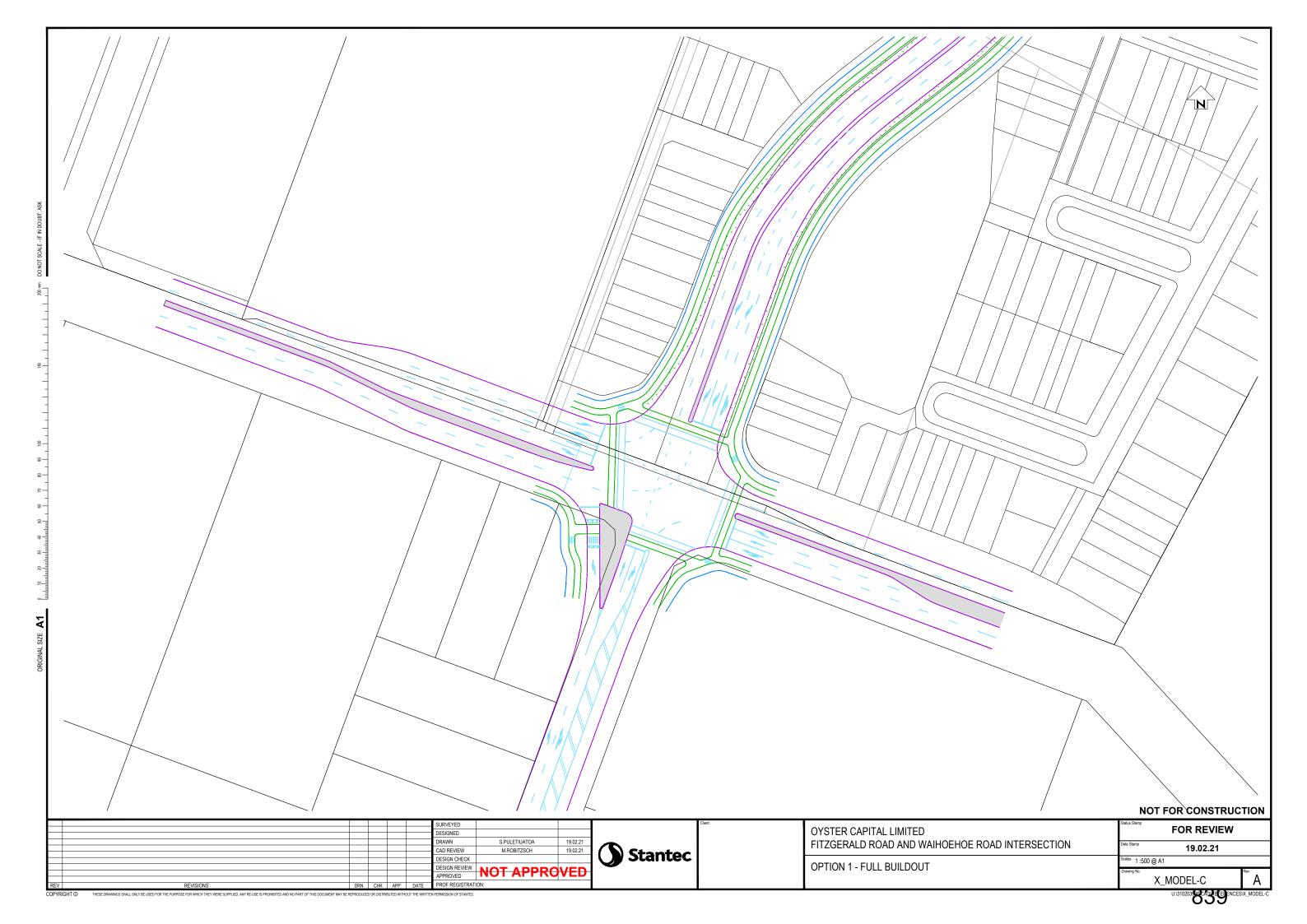
dments / relief sought below.
ion of the Drury Central train station.
Waihoehoe Road (West) FTN Upgrade d necessary for the works.
Waihoeoe Road, Fitzgerald Road and
from a multi-lane roundabout to a

	<ul> <li>a. Placing the intersection on a raised table to control excess speeds, combined with signal controls which are able to separate conflicting movements, will result in improved road safety when compared to a multilane roundabout;</li> <li>b. A signalised intersection can provide for public transport priority by adjusting signal phasing and the provision of bus priority approach lanes; and</li> <li>c. A signalised intersection can easily adjust to uneven flows without any physical works through adjusting the traffic signal phasing.</li> <li>In this regard, a more appropriate intersection design is included as Attachment 2 which includes the following main features: <ul> <li>Lanes as follows:</li> <li>Opaheke NS FTN Arterial – three approach lanes (two right turn lanes, one left-and-through lane, plus an added bus departure lane);</li> <li>Waihoehoe Road West – four approach lanes (one left, one left-and-through, one through and one right turn lane, plus an added bus departure lane);</li> <li>Waihoehoe Road East – three approach lanes (one left-and-through lane);</li> </ul> </li> </ul>		
	<ul> <li>Walloende Road East – three approach lanes (one left-and-through, one through and one right turn lane, plus an added general traffic departure lane);</li> <li>Fitzgerald Road – three approach lanes (one left slip, one through and one right turn lane). If slip lane is not favoured, signalising this left turn would still within the designation.</li> <li>Provision of a wide solid median on the northern approach (Opaheke NS FTN Arterial);</li> <li>Signalised, separated pedestrian and cycle crossings over all arms;</li> </ul>		
NOR D2 extent at the	<ul> <li>Intersection placed on a raised table, including pedestrian and cycle crossings located on the raised table;</li> <li>Sidra intersection modelling shows the intersection to operate at a LOS D</li> <li>Based on the above, a signalised intersection is considered superior to a multi-lane roundabout in terms of road safety, public transport priority and adjusting to uneven traffic flows.</li> <li>Kiwi Property opposes the overall extent of the proposed designation boundary,</li> </ul>	Oppose	Amend the extent of the proposed of
Waihoehoe Road and Fitzgerald Road and proposed Opaheke intersection	River Property opposes the overall extent of the proposed designation boundary, particularly in relation to the intersection between Waihoehoe Road and Fitzgerald Road as a consequence of the proposed roundabout design. The proposed multi-lane roundabout requires a significant amount of third-party land to accommodate the large carriageways and central island (approx. 80m diameter). As a consequence of a such a large roundabout, there is the unnecessary exercise and cost of acquiring additional land take. This will also unduly restrict the future development potential of a significant portion of land in this part of Drury which would any person to do anything in relation to the designated land without the written consent of the requiring authority (as section 176 of the RMA would apply). A signalised intersection as sought above results in a more compact design (approx. 60m diameter) and requires the acquisition of significantly less land.	Chhose	Road, Fitzgerald Road and Opaheke intersection as per the design include



d designation boundary at the Waihoehoe ke North-South FTN Arterial to a signalised uded as **Attachment 2** of this submission. Attachment 2: Proposed Waihoehoe Road, Fitzgerald Road and Opaheke NS FTN Road Intersection Design





## 

### Before you fill out the attached submission form, you should know:

You need to include your full name, an email address, or an alternative postal address for your submission to be valid. Also provide a contact phone number so we can contact you for hearing schedules (where requested).

By taking part in this public submission process your submission will be made public. The information requested on this form is required by the Resource Management Act 1991 as any further submission supporting or opposing this submission is required to be forwarded to you as well as Auckland Council. Your name, address, telephone number, email address, signature (if applicable) and the content of your submission will be made publicly available in Auckland Council documents and on our website. These details are collected to better inform the public about all consents which have been issued through the Council.

Please note that your submission (or part of your submission) may be struck out if the authority is satisfied that at least one of the following applies to the submission (or part of the submission):

- It is frivolous or vexatious.
- It discloses no reasonable or relevant case.
- It would be an abuse of the hearing process to allow the submission (or the part) to be taken further.
- It contains offensive language.
- It is supported only by material that purports to be independent expert evidence, but has been prepared by a person who is not independent or who does not have sufficient specialised knowledge or skill to give expert advice on the matter.

#07

# Submission on a requirement for a designation or an alteration to a designation subject to full or limited notification

Sections 168A,169, 181, 189A, 190, and 195A of the Resource Management Act 1991 FORM 21  $\,$ 

Send your submission to unitaryplan@aucklandcouncil.govt.nz or

post to .



For office use only

Submission No:

P 001 1	Receipt Date:			
Auckla Level Privat	Planning Technicia and Council 24, 135 Albert Stro e Bag 92300 and 1142			1
<u>Subi</u>	<u>mitter details</u>			
Full N	lame or Name of	Agent (if applicable	)	
Mr/Mr Name	s/Miss/Ms(Full )	Nick Roberts	- Barker and Asso	ciates
Orgai	nisation Name (if	submission is mad	le on behalf of Organ	isation)
Addro	ess for service of	c/- Ba	r Capital rker and Associate ox 1986, Shortland	s (Attn: Nick Roberts) Street, Auckland 1140
Telep	hone: 029	666 8330	Fax/Email: nicl	kr@barker.co.nz
Conta	ct Person: (Name	and designation if ap	oplicable)	
This i	s a submission o	on a notice of requir	ement:	
By::	Name of Requiri	ng Authority	Auckland Transpor	t
For:		on or alteration to nation (describe)	NoR D2: Jesmond t	o Waihoehoe West FTN Upgrade
The s	pecific parts of th	ne above notice of r	equirement that my s	submission relates to are: <i>(give details)</i> :
Refer	to attached su	bmission.		
My sı	Ibmission is:			
In sup	port of the notice of	of requirement	In oppositi	on to the notice of Requirement 🔽

### The reasons for my views are:

Neutral

As set out in the attached submission.

(continue on a separate sheet if necessary)

I seek the following recommendation or decision from the Council (give precise details including the general nature of any conditions sought).

As set out in the attached submission.

 I wish to be heard in support of my submission
 ✓

 I do not wish to be heard in support of my submission
 □

 If others make a similar submission, I will consider presenting a joint case with them at a hearing
 ✓

Signature of Submitter (or person authorised to sign on behalf of submitter)

19.05.2021

Date

Notes to person making submission:

If you are making a submission to the Environmental Protection Authority, you should use Form 16B.

You must serve a copy of your submission on the person who gave the notice of requirement as soon as reasonably practicable after you have served your submission on the Council (unless the Council itself, as requiring authority, gave the notice of requirement)

If your submission relates to a notice of requirement for a designation or alteration to a designation and you are a trade competitor of the requiring authority, you may make a submission only if you are directly affected by an effect of the activity to which the requirement relates that:

- (a) Adversely affects the environment, and
- (b) Does not relate to trade competition or the effects of trade competition.

### Submission on a Requirement for a Designation or an Alteration to a Designation

Attn: Planning Technician Auckland Council Level 24, 135 Albert Street Private Bag 92300 Auckland 1142

### Name of Submitter: Oyster Capital Limited ("Oyster")

- Oyster makes this submission on a new designation to upgrade Jesmond Road and Waihoehoe Road West to a four lane Frequent Transit Network arterial with active transport facilities ("NOR D2") lodged by Auckland Transport in accordance with Sections 168A,169, 181, 189A, 190, and 195A of the Resource Management Act (RMA) 1991 as follows.
- 2. Oyster could not gain advantage in trade competition through this submission.
- 3. Oyster is directly affected by effects of the subject matters of the submission that
  - a. Adversely affects the environment; and
  - b. Do not relate to trade competition or the effects of trade competition.
- 4. Oyster wish to be heard in support of their submission.
- 5. If any other submitters make a similar submission, Oyster will consider presenting a joint case with them at the hearing.

### **Overview of Oyster**

- 6. Oyster is a proudly New Zealand owned company specialising in the predevelopment and development of land for both residential and commercial property projects across New Zealand. Oyster was formed in 2003, has since continuously and successfully delivered a number of master-planned greenfield residential subdivisions, including residential developments in Whenuapai, Beachlands and Bishop Hill.
- 7. Oyster has an interest in the Drury Arterials Network that is greater than the interest of the general public. Oyster has unconditional and conditional sale and purchase agreements in place for a significant landholding of approximately 34.65 hectares of land at 76, 76A, 116, 136 and 140 Waihoehoe Road, Drury East. In addition, by way of background, Oyster has also submitted a private plan change 50("PC50") to rezone 48.9 hectares of Future Urban Zone land (inclusive of the 34.65 hectares noted above) to Residential Terrace Housing and Apartment Building.
- 8. For the reasons given above, Oyster has an interest in NOR D2 that is greater than the interest of the general public, given the proximity of Oyster's landholding on Waihoehoe Road



adjacent to NOR D2 and the PC50 area. It is considered that NOR D2 has the potential to give rise to adverse effects on the environment that would directly affect Oyster.

### Scope of Submission

 Oyster generally supports the purpose and intent of the Drury Arterials Network as they would support the future urbanisation and development of Drury. However, Oyster opposes NOR D2 for reasons which include but are not limited to those given in Attachment 1 of this submission.

### Address for Service:

Barker & Associates Ltd Attn: Nick Roberts PO Box 1986 Shortland Street Auckland 1140

Contact Number: 029 666 8330 Email: <u>nickr@barker.co.nz</u>

**Copied to:** Oyster Capital Limited c/- Andrew McCarthy, Planning and Development Manager Email: <u>andrew@oystercapital.co.nz</u>



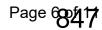
Attachment 1: Oyster submission on NOR D2: New designation to upgrade Jesmond Road and Waihoehoe Road West to a four lane Frequent Transit Network arterial with active transport facilities (Auckland Transport)

NOR D2 Aspect	Submission / Reasons	Support/Oppose	Relief Sought
NOR D2	Oyster generally supports NOR D2 as it supports future urban development of Drury. However, Oyster considers that amendments are required to the proposed design of the Waihoehoe Road and Fitzgerald Road intersection and extent of the designation boundaries.	Support with amendments	Approve NOR D2 subject to the amend
Proposed roundabout at Waihoehoe Road, Fitzgerald Road and proposed Opaheke North- South FTN Arterial intersection	Oyster fundamentally opposes the proposed roundabout at the intersection of Waihoehoe Road and Fitzgerald Road as this would result in suboptimal traffic	Oppose	Amend the proposed design of the N Opaheke North-South FTN Arterial to signalised intersection.



ndments / relief sought below.

Waihoeoe Road, Fitzgerald Road and from a multi-lane roundabout to a



	-		
	<ul> <li>Fitzgerald Road – three approach lanes (one left slip, one through and one right turn lane). If a slip lane is not favoured, signalising this left turn would still be within the designation area.</li> <li>Provision of a wide solid median on the northern approach (Opaheke NS FTN Arterial);</li> <li>Signalised, separated pedestrian and cycle crossings over all arms;</li> <li>Intersection placed on a raised table, including pedestrian and cycle crossings located on the raised table;</li> <li>Sidra intersection modelling shows the intersection to operate at a LOS D</li> <li>Based on the above, a signalised intersection is considered superior to a multi-lane roundabout in terms of road safety, public transport priority and adjusting to uneven traffic flows.</li> </ul>		
NOR D2 extent at the Waihoehoe Road and Fitzgerald Road and proposed Opaheke intersection	Oyster opposes the overall extent of the proposed designation boundaries, particularly in relation to the intersection between Waihoehoe Road and Fitzgerald Road as a consequence of the proposed roundabout design. The proposed multi-lane roundabout requires a significant amount of third-party land to accommodate the large carriageways and central island (approx. 80m diameter). As a consequence of a such a large roundabout, there is the unnecessary exercise and cost	Oppose	Amend the extent of the proposed desig Road, Fitzgerald Road and Opaheke Nort intersection as per the design included as
Road alignment and	of acquiring additional land take. This will also unduly restrict the future development potential of a significant portion of land in this part of Drury as Section 176 of the RMA would apply, which prevents any person from subdividing or changing the character, intensity, scale or use of the designated land without the written consent of the requiring authority. A signalised intersection as sought above results in a more compact design (approx. 60m diameter) and requires the acquisition of significantly less land. Oyster opposes the road alignment as the proposed widening of Waihoehoe Road	Oppose	Amend the extent of NOR D2 to reflect
associated extent of designation boundary on Waihoehoe Road West	involves two new eastbound lanes located to the north of the existing Waihoehoe Road corridor. This results in the majority of works, and therefore the majority of NOR D2 on Waihoehoe Road West, to impact land to the north of Waihoehoe Road. This is considered to be inappropriate as the proposed alignment and widening of Waihoehoe Road (predominantly to the north) results in the majority of land take being on the northern side of Waihoehoe Road. It is considered that the alignment of Waihoehoe Road should be shifted south to allow a more equitable land take.		equitable land take on both sides of Waih
	Further, the proposed road alignment, and associated extent of NOR D4 boundary, will remove a large amount of land which is identified in the Drury-Opaheke Structure Plan 2019 ("Structure Plan") as accommodating high density residential development (i.e. THAB zone). As such, the current road alignment significantly impinges on the development potential of this land and ability to deliver high density residential development as anticipated by the Structure Plan and PC50.		
Extent of designation boundary	Oyster opposes the extent of the proposed designation boundaries. The proposed designation boundaries extend significantly further than the anticipated extent of works. For example, the NOR D2 boundary immediately to the west of the Waihoehoe Road, Fitzgerald Road and proposed Opaheke North-South FTN Arterial roundabout is in excess of 7m from the extent of works / fill batters without any rational or reasoning given to justify the extent of additional land take. This is considered to be unnecessary and has the consequential effect of significantly limiting the future development potential and opportunities for the affected land which in Oyster's view does not	Oppose	Reduce the extent of the Waihoehoe Ro NOR D2 to only include land necessary for



designation boundary at the Waihoehoe North-South FTN Arterial to a signalised
ed as <b>Attachment 2</b> of this submission.
eflect a more central alignment and an Waihoehoe Road West.
be Road (West) FTN Upgrade portion of ry for the works.

	represent the sustainable use and development of a natural and physical resource and					
	would not meet the purpose of the Resource Management Act 1991.					
	Oyster opposes the extent of the proposed designation boundaries as shown on the	Oppose	Amend the exte	nt of the proposed de	signation boundary a	as follows:
proposed conditions	concept plan within Schedule 1 of the proposed conditions for the reasons set out above.		Road and	• To reflect a signalised intersection at the Waihoehoe Road Road and Opaheke North-South FTN Arterial intersection design included as <b>Attachment 2</b> of this submission;		section as per the
				e a reduced designatic ssary for the works; ar		to include only the
			• To reflect the south	the amended alignme	nt of Waihoehoe Ro	ad West further to
Proposed condition 19	Oyster opposes proposed condition 9 of NOR D2, which allows construction 24 hours a day, 7 days a week. Given the estimated construction period of 2-2.5 years, it is considered reasonable that residents in the area are provided some respite from	Oppose	Amend propose additions as <b>bol</b>	ed condition 19 as fo <b>d underlined</b> :	llows (deletions as	strikethrough and
	construction activities.		19. Construction	n Noise Standards		
			NZS6803:1999 A	noise shall be measu coustics – Constructio ut in the following tabl	n Noise and shall cor	nply with the noise
			Day of week	Time period	LAeq(15min)	LAFmax
				Occupied activity	sensitive to noise	
			Weekday	0630h - 0730h	55 dB	75 dB
				0730h - 1800h	70 dB	85 dB
				1800h - 2000h	65 dB	80 dB
				2000h - 0630h	45 dB	75 dB
			Saturday	0630h - 0730h	55 dB	75 dB
				0730h - 1800h	70 dB	85 dB
				1800h - 2000h	45 dB	75 dB
				2000h - 0630h	45 dB	75 dB
			Sunday	<del>0630h - 0730h</del>	45 dB	<del>75 dB</del>
			and	<del>0730h - 1800h</del>	<del>55 dB</del>	<del>85 dB</del>
			Public	1800h - 2000h	4 <del>5 dB</del>	<del>75 dB</del>
			Holidays	<del>2000h - 0630h</del>	4 <del>5 dB</del>	<del>75 dB</del>
				<u>N/A – no works</u>		
			All	0730h - 1800h	pied buildings	
				1800h - 1800h 1800h - 0730h	70 dB 75 dB	
				180011 - 073011	75 00	
Proposed condition 28	Oyster opposes proposed condition 28 as it is unclear if this condition (and the following traffic noise conditions 29 - 42) apply to existing buildings only. Drury is undergoing significant change and there will be a large number of dwellings constructed along Waihoehoe Road before the works proposed under NOR D2 are carried out, and consideration of the traffic noise effects on these dwellings need to be taken into account. For these reasons, it is considered that condition 28 should be	Oppose		end proposed conditi d which are construc		-



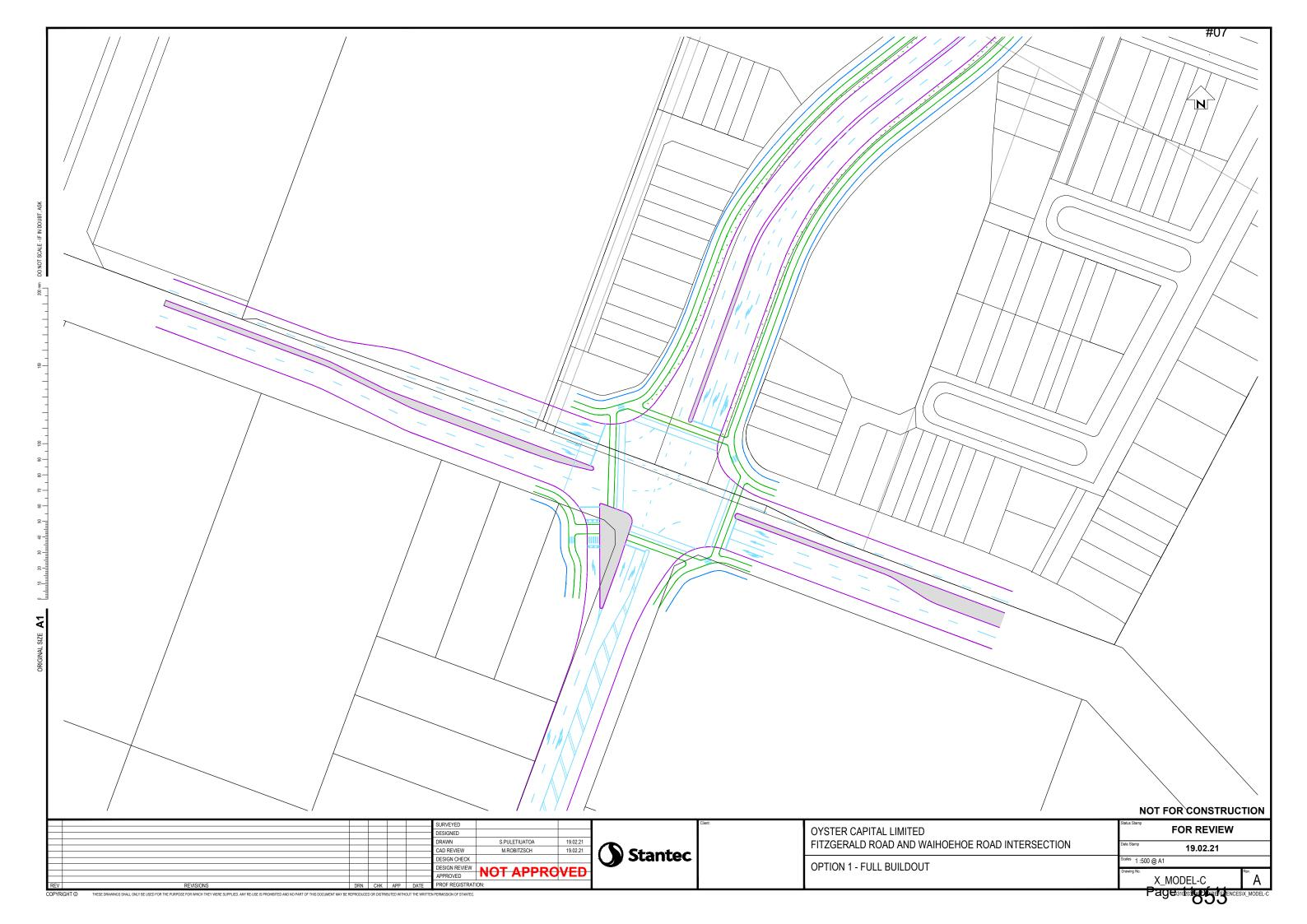
	amended to include future dwellings on Waihoehoe Road which are constructed prior to the works under NOR D2 being carried out.		
Attachment B - Schedule	Oyster opposes Attachment B - Schedule of Directly Affected Property as the property	Oppose	Review and amend Attachment B - Sche
of Directly Affected	at 136 Waihoehoe Road has incorrectly been referred to as 140 Waihoehoe Road (refer		that Property ID 606975 refers to 136 W
Property	to property ID 606975).		



hedule of Directly Affected Property so Waihoehoe Road.

Attachment 2: Proposed Waihoehoe Road, Fitzgerald Road and Opaheke NS FTN Road Intersection Design





## 

# Submission on a requirement for a designation or an alteration to a designation subject to full or limited notification

Sections 168A,169, 181, 189A, 190, and 195A of the Resource Management Act 1991 FORM 21  $\,$ 



	For office use only	
Send your submission to unitaryplan@aucklandcouncil.govt.nz or	Submission No:	
post to :	Receipt Date:	
Attn: Planning Technician	Receipt Date.	
Auckland Council		
Level 24, 135 Albert Street		
Private Bag 92300 Auckland 1142		
Submitter details		
Full Name or Name of Agent (if applicable)		
Mr/Mrs/Miss/Ms(Full David Bratton	~ 4 4 2	
Organisation Name (if submission is made on behalf of Organ Collins Saggs T	rusts Partnership	
Address for service of Submitter	A (I I I	
46 B Rawhitiroa Road, Kohi	imarama, Auckland 1071	
Telephone: 021 465 512 Fax/Email:	dave saggs @ gmail. com	
Contact Person: (Name and designation if applicable)		
This is a submission on a notice of requirement:		
By:: Name of Requiring Authority Auckland Transpor	t	
For: A new designation or alteration to an existing designation (describe) NoR D2: Jesmond to Waihoehoe West FTN Upgrade		
The specific parts of the above notice of requirement that my s	submission relates to are: (give details):	
7 Norrie Road and 239	-243 Great South Road,	
Drury		
My submission is:		
In support of the notice of requirement In opposition to the notice		
Neutral		
The reasons for my views are: hlp.s.	Habel charts	
The reasons for my views are: please see a	Hached sheets	
The reasons for my views are: please see a	Hached sheets	
The reasons for my views are: please see a	tached sheets	
The reasons for my views are: please see a	Hached sheets	
The reasons for my views are: please see a	Hached sheets	

(continue on a separate sheet if necessary)

I seek the following recommendation or decision from the Council (give precise details including the general nature of any conditions sought).

attacho]

M I wish to be heard in support of my submission I do not wish to be heard in support of my submission

If others make a similar submission, I will consider presenting a joint case with them at a hearing

ease

Signature of Submitter (or person authorised to sign on behalf of submitter)

<u>20 May 202</u> Date

sheets

Notes to person making submission:

If you are making a submission to the Environmental Protection Authority, you should use Form 16B.

You must serve a copy of your submission on the person who gave the notice of requirement as soon as reasonably practicable after you have served your submission on the Council (unless the Council itself, as requiring authority, gave the notice of requirement)

If your submission relates to a notice of requirement for a designation or alteration to a designation and you are a trade competitor of the requiring authority, you may make a submission only if you are directly affected by an effect of the activity to which the requirement relates that:

- (a) Adversely affects the environment, and
- (b) Does not relate to trade competition or the effects of trade competition.

## Submission on NoR D2: Jesmond to Waihoehoe West FTN Upgrade Specifically; 7 Norrie Road and 239-243 Great South Road

We are the owners of the properties at 7 Norrie Road and 239-243 Great South Road. We wish to make the following submission on the NoR D2 to outline the significant effects that the works will have on our property and the tenants and workers there. We will suggest mitigations to the adverse effects the works will create.

We have nine individual tenants/businesses on our site and they employ 48 people. Loss of access will mean the loss of these businesses as there is nowhere to relocate at all in the Drury area and so will lead to significant job losses. For our rental business it will mean loss of all rent, which we will be seeking compensation for. When the works are complete the loss of right turning access in and out of the site, which is currently enjoyed, will reduce the attractiveness to tenants and so lead to higher vacancy rate and lower rentals, this will have a direct impact on the value of the property, which we will be seeking compensation for.

From early 2018 we have been working through development plans for additional building on the site. We held a pre- application meeting on 7 July 2020 with Auckland Council and SG in attendance. The design plans and access were discussed. We have had to put this on hold with the designation lines creating uncertainly about access. We will be seeking compensation for costs to date.

#### Previous Contact and Meetings with Supporting Growth and Auckland Council:

- 25 June 2019 SGA Landowner meeting with Manini Hallikeri and Werner Pretorius
- 11 December 2019 SG Survey Monkey question on site access
- 16 December 2019 Pre application meeting paid for Auckland Council PRR00033554
- 17 December 2020 Pre-application concept plans sent to Sarah McCormack, SG, by our surveyor, McInnes, Read and Lucas. Also SG Survey Monkey submission, acknowledged by Sarah McCormack, noting the development work and Sarah was given our concept plans for stage 2.
- 11 June 2020 Discussion with Sarah McCormack, SG, and she provided the original property maps with the designation lines.
- 19 June 2020 Laura Christian, SG, question on road widening response
- 7 July 2020 Auckland Council, pre application meeting for development. AC notes PRR00033554.

#### **During the Work Phases**

We appreciate that work will need to be carried out at the edges of our properties. However, the designation lines appear to cut all access. Major access and tenant parking on our internal driveway adjacent to Great South Road may be lost and indeed the entire front access on Norrie Road may be lost, along with a tenant's yard space. Clearly, this would put us in breach of our obligations to our tenants under their leases. All have been long term tenants and we cannot afford to lose them.

If the designation is considered necessary for equipment and supplies storage then I suggest AC/AT/SG has a conversation with the Church adjacent. There is a significant paddock that is next to the Church building, and graveyard, that may be available. In 2020 we purchased 375m2 of this

We must have access to the property or you may cause up to 48 people to lose their jobs. It is as simple as that. I suggest that AC/AT/SG upgrades and forms Cameron Place around to join Norrie Road and provides us with access to our property from Cameron Place. At the expense of AC/AT/SG. This will be in addition to maintaining the best possible access from Norrie Road to keep the tenants in business.

#### **Upon Works Completion**

Upon project completion we will have lost right turning access into and out of our property. The roads will be much busier. As mentioned this will have a significant impact on the utilisation of the property and will have particular impact on the tenants of the property and their business activities. This will reduce the desirability to tenants to have their businesses there and have a direct impact on the value of the property. A mitigation to reduce the losses would be to provide additional access to Cameron Place. There will be benefits to the residential properties on the North side; currently they enjoy reasonable right turning access on to Great South Road. This road will become much busier and so restrict their safe right turning making it hard to access travel South to the motorway. A connection from Cameron Place on to Norrie Road would significantly improve their access in and out of Cameron Place.

#### We seek the following recommendations or decisions from the Council:

- Confirmation that good access to our property for our tenants will remain throughout the period of the works.
- Equipment and supplies will not be stored on our property as this would block access.
- Additional access will be provided for during the works and following the works by completing the formation of Cameron Place to join Norrie Road and a driveway access will be formed from Cameron Place on to our property for the tenants access.
- Helen, Supporting Growth, at our meeting on 7 July 2020 confirmed several times that we would be compensated for loss of access to our property and so loss of value. Please confirm this again, and let me know if you would like a copy of the minutes of this meeting?
- We are seeking compensation for our development costs to date as our planning was well advanced before we were advised of the new road plans, which makes the development prohibitive.

Yours truly,

David B Saggs <u>davesaggs@gmail.com</u> 021 465 512

Collins Saggs Trusts Partnership 20 May 2021 The following customer has submitted a Notice of Requirement online submission.

#### **Contact details**

Full name of submitter: Lynette Erceg

Organisation name:

Full name of your agent: Alan Webb

Email address: webb@quaychambers.co.nz

Contact phone number: 021629964 093741653

Postal address: c/- Quay Chambers Po Box 106215 Auckland Auckland 1143

#### Submission details

Name of requiring authority: Auckland Transport

The designation or alteration: Drury Arterials Network: Jesmond to Waihoehoe West FTN Upgrade (Auckland Transport)

The specific provisions that my submission relates to are: All

Do you support or oppose the Notice of Requirement? I or we oppose the Notice of Requirement.

The reason for my or our views are: Approving it would cause an adverse effect on my property and it would not be a sustainable use of natural and physical resources

I or we seek the following recommendation or decision from Auckland Council: Decline the application or approve it in a modified form that would avoid adverse effects on my property

Submission date: 20 May 2021

#### Attend a hearing

Do you wish to be heard in support of your submission? Yes

Would you consider presenting a joint case at a hearing if others have made a similar submission? Yes

#### Declaration

I accept and agree that:

- by taking part in this public submission process that my submission (including personal details, names and addresses) will be made public,
- I or we must serve a copy of the submission on the person who gave the notice of requirement as soon as reasonably practicable after submitting to Auckland Council.

The following customer has submitted a Notice of Requirement online submission.

#### **Contact details**

Full name of submitter: GLEESON CONTRACTORS LIMITED

Organisation name:

Full name of your agent: JULIAN DAWSON

Email address: JULIAN@RMALAWYER.CO.NZ

Contact phone number: 0274200223

Postal address: PO BOX 531 REGENT WHANGAREI 0140

#### Submission details

Name of requiring authority: Auckland Transport

The designation or alteration: Drury Arterials Network: Jesmond to Waihoehoe West FTN Upgrade (Auckland Transport)

The specific provisions that my submission relates to are: See attached

Do you support or oppose the Notice of Requirement? I or we oppose the Notice of Requirement.

The reason for my or our views are: See attached

I or we seek the following recommendation or decision from Auckland Council: See attached

Submission date: 20 May 2021

Supporting documents Gleeson Contracting Limited - NoR Submission (final).pdf

#### Attend a hearing

Do you wish to be heard in support of your submission? Yes

Would you consider presenting a joint case at a hearing if others have made a similar submission? No

#### Declaration

I accept and agree that:

• by taking part in this public submission process that my submission (including personal details, names and addresses) will be made public,

I or we must serve a copy of the submission on the person who gave the notice of requirement as soon as reasonably practicable after submitting to Auckland Council.

The Resource Management Act 1991 ("the Act")

<u>AND</u>

**IN THE MATTER OF** 

Notice of Requirement By Auckland Transport and Waka Kotahi for the Drury Arterial Network: Jesmond Road to Waihoehoe West Upgrade (D2)

Submission in Opposition by Gleeson Contractors Limited

DATED 20<sup>th</sup> May 2021



#10

m 0274 200 223

e julian@rmalawyer.co.nz Auckland Office:28 Customs Auckland Office:28 Customs Street East, Britomart, Auckland Northland Office:21 Norfolk Street, Regent, Whang Pei 0112 663

post PO Box 531, Whangarei 0140

- To Auckland Council
- Name of submitter: Gleeson Contractors Limited
   This is a submission on the Notice of Requirement By

   Auckland Transport and Waka Kotahi for the
   Drury Arterial Network: Jesmond Road to Waihoehoe West Upgrade (D2)
- 3. We could **NOT** gain an advantage in trade competition through this submission.
- 4. The specific provisions of the Notice of Requirement that our submission relates to are:
  - (a) The portion of the of the Notice of Requirement relating to Jesmond Road to Waihoehoe West Upgrade (D2)("the NoR"); and
  - (b) As it relates to my property at 69 Creek Street (Record of Title NA130B/314)
- 5. Our submission **OPPOSSES** the Notice of Requirement in its entirety and/or as it relates to:
  - (a) The portion of the of the NoR (D2); and
  - (b) As it relates to our property at 69 Creek Street (Record of Title NA130B/314); and
  - (c) As it otherwise affects our property.
- 6. The **reasons** for our submission are:
  - 6.1 Our property is 4209m<sup>2</sup>. It is flat and has good access to main arterial routes. It is currently zoned Business Light Industry under the Auckland Unitary Plan.
  - 6.2 Over time the property has been developed and now includes a commercial building and contractor's yard. The commercial building is divided into 5 separate tenancies, all secured by commercial leases of varying terms.

- 3
- 6.3 Those leases vary in term from short term to several years.
- 6.4 At present, we have been considering the future development opportunity of the property, including developing it as a single, commercial facility.
- 6.5 The NoR affects about ½ of the property, and about ¾ of the building itself.
- 6.6 The NoR is for a new Designation and requests a lapsing period of 15 years.
- 6.7 If the NoR is secured and implemented, then we doubt that the existing commercial building can remain. Indeed, our entire property is at risk.
- 6.8 The uncertainty of the NoR, combined with its very long lapsing period has thrown both our existing tenancies, and our future development plans into turmoil. Notably, the justifications offered for this longer lapsing period are justified by AT and Waka Kotahi as being necessary to protect the corridor, to allow staged implementation, to secure funding, and to provide adequate time for completion<sup>1</sup>. However, there is no mention of the uncertainty, and planning blight caused to landowners in the interim. Effectively, we are left in a "holding pattern", unable to develop or progress for a period of more than 15 years.
- 6.9 The implementation period of the project is yet to be determined, but implementation is expected by approximately 2028<sup>2</sup>. This, with the long lapsing period, creates tremendous uncertainty.
- 6.10 The situation is made worse because our existing tenants are reluctant to commit to longer lease terms given the uncertainty. Their reasoning varies, but generally they are reluctant to invest in fitout of the premises, location or branding, when sometime in the next 15 years, they will be required to move.
- 6.11 The long term development of the property or securing tenancies is not now commercially viable. Our future development plans are now likely significantly compromised, and may need to be abandoned completely.
- *6.12* Furthermore, we expect that any such plan would be opposed by AT and Waka Kotahi because it potentially prevents or hinders the proposed designated work. Indeed, the

<sup>&</sup>lt;sup>1</sup> AEE at 3.1

<sup>&</sup>lt;sup>2</sup> AEE at 13.4.2.2

AEE specifically notes that whilst the proposed designation does not preclude the continued (unchanged) use of any directly affected properties, prior to construction, approval is required from AT and Waka Kotahi for anything that would prevent, or hinder the designation work<sup>3</sup>.

- 6.13 Other than their standard form letter, Supporting Growth has not consulted with us. They are apparently unaware of the economic implications of the NoR and the freezing effect it now has. Curiously, they assess the "future environment as having a "low" probability of change from its current business (industrial) character.<sup>4</sup> In other words, no consideration has been given to the future development potential of our property, and others. Our property is not mentioned anywhere in the application or AEE.
- 6.14 It is unclear to us, whether, and if so, how AT and Waka Kotahi have considered alternative routes, which could have avoided our property. Given the significance of effect on our property, we would consider this to have been prudent, if not, necessary.
- 6.15 Our property appears necessary for an Indicative Bridge Site Laydown area; although the construction implications of this are unclear<sup>5</sup>. We expect there will be significant disruption and disturbance during construction.
- 6.16 Once completed, we expect there will be significant and enduring effects on the balance of our property, including from noise, light spill, vibration and traffic generation. It is not clear how any of these adverse effects have been considered or are proposed to be mitigated.
- 6.17 In summary, our concerns are:
  - (a) The NoR is a planning blight on our property that means retaining existing tenancies or developing the property is commercially unviable;
  - (b) The extended lapsing period of 15 years has not been justified and exaggerates the planning blight visited on us;

<sup>&</sup>lt;sup>3</sup> AEE at 16.12.1

<sup>&</sup>lt;sup>4</sup> AEE at table 4.1

<sup>&</sup>lt;sup>5</sup> AEE Figure 13.11

- (c) The AEE fails to consider the effect on our property, and is clearly unaware of the of commercial constraints;
- (d) There will be significant and unavoidable impact on the balance of our property.
- 7. We seek the following decision from the local authority:
  - (a) That our property be excluded from the NoR and an alternative route identified; or

5

- (b) That the Public Works Act acquisition process now be commenced; and
- (c) Such other consequential relief as may be necessary to recognise these concerns.
- 8. We **do wish** to be heard in support of our submission.

1 Jawson

Signed by Julian Dawson – Barrister, for and on behalf of Gleeson Contracting Limited

Dated 20<sup>th</sup> May 2021

The address for service of the submitter is:

c/ Mr Julian Dawson – Barrister

21 Norfolk Street, Regent, Whangarei 0140

Post: PO Box 531, Whangarei 0140

Phone: (0274) 200 223

**Email:** julian@rmalawyer.co.nz



#### SUBMISSION ON NOTICE OF REQUIREMENT TO UPGRADE JESMOND ROAD AND WAIHOEHOE ROAD WEST LODGED BY AUCKLAND TRANSPORT

To: Auckland Council

Auckland Transport

Name of Submitter: Lomai Properties Limited (Lomai)

#### INTRODUCTION

- 1. This is a submission on the Notice of Requirement (**NoR**) lodged by Auckland Transport for a new designation to upgrade Jesmond Road and Waihoehoe Road West to a four land Frequent Transit Network arterial with active transport facilities. The NoR is known as 'Project D2' in the Drury Arterials Network package lodged by Te Tupu Ngātahi Supporting Growth Alliance (**D2 NoR**).
- 2. Lomai could not gain an advantage in trade competition through this submission.
- 3. This submission relates to the entire D2 NoR, but Lomai is particularly interested in traffic and transport effects (both construction and operational). To the extent that construction works are considered as part of the NoR, Lomai is also interested in remaining involved in construction management plans.
- 4. Lomai **SUPPORTS** the D2 NoR for the reasons outlined in this submission.

#### BACKGROUND

 Lomai owns a 56 ha block of land in Drury West which adjoins Karaka Road, Oira Road and Jesmond Road (Lomai Site). The Lomai Site is identified in Figure 1 below.



Figure 1: Location of Lomai Site including proposed zoning through the Submitter's plan change

AUCKLAND: Level 27, Lumley Centre, 88 Shortland Street, Private Bag 92518, Auckland 1141, New Zealand. T+64 9 358 2222

WELLINGTON: Level 24, HSBC Tower, 195 Lambton Quay, PO Box 2402, Wellington 6140, New Zealand. T +64 4 499 4599 CHRISTCHURCH: Level 1, 151 Cambridge Terrace, PO Box 874, Christchurch, 8140, New Zealand. T +64 3 365 9914 www.simpsongrierson.com

- 6. The Lomai Site is zoned Future Urban Zone in the Auckland Unitary Plan (Operative in Part) and is within 'Stage 1' of the Drury-Opāheke Structure Plan area. The Lomai Site is identified in the Auckland Future Urban Land Supply Strategy 2017 (**FULSS**) as being 'development ready' from 2022.
- 7. In accordance with these strategic planning documents, Lomai has lodged a private plan change request with Auckland Council seeking to rezone its land to a mixture of Residential Terrace Housing and Apartment Building, Residential Mixed Housing Urban, Business Neighbourhood Centre and Open Space zones (as shown in Figure 1 above). The development has been named by Mana Whenua as Waipupuke, meaning "where the streams meet". The Waipupuke development is generally in accordance with the Drury-Opāheke Structure Plan.
- 8. Auckland Council has referenced the Waipupuke development as Private Plan Change 61. Further submissions closed on 23 April 2021. PC61 is scheduled to be heard by a panel of independent hearing commissioners appointed by Auckland Council on 4-6 October 2021.

#### REASONS FOR SUBMISSION

- 9. The upgraded Jesmond Road will run directly along the eastern boundary of the Lomai Site and will adjoin the Waipupuke Development. Approximately 0.41 ha on the eastern side of the Lomai Site is proposed to form part of the upgraded Jesmond Road (but 0.94 ha is included in the NoR). This land will be acquired by Auckland Transport in time.
- 10. Lomai supports the NoR and the proposed upgrade of Jesmond Road and Waihoehoe Road West because it:
  - (a) creates an urban arterial connection between Drury East and Drury West;
  - (b) supports the urbanisation and future growth of Drury West;
  - (c) provides a safe, reliable arterial network in Drury;
  - (d) improves travel times between Drury and other parts of Auckland;
  - (e) supports the development of a new rail station in Drury West;
  - (f) provides for public transport;
  - (g) increases travel mode options for residents in Drury West, enabling them to walk or cycle between home, work, school, shops and recreational activities.
- 11. Lomai seeks to ensure a high-quality interface between its site frontage and Jesmond Road is achieved, in order to ensure a positive urban design outcome.
- 12. Lomai requests that Auckland Transport continue to engage with Lomai throughout the development of the Drury Arterials Network package and following confirmation of the NoR (assuming it is confirmed). Lomai requests to be consulted on the development of any Outline Plans of Works that are prepared for the upgrade package as and when they are developed, and in the preparation of construction management plans specifically in terms of traffic, noise and vibration.



#### **RECOMMENDATION SOUGHT**

- 13. Lomai seeks that Auckland Council recommends confirming the D2 NoR.
- 14. Lomai wishes to be heard in support of its submission.
- 15. Lomai would consider presenting a joint case if others make similar submissions.

21 May 2021

Bill Loutit / Rachel Abraham On behalf of Lomai Properties Limited

Electronic address for service of submitter: bill.loutit@simpsongrierson.com Telephone: +64 21 839 422 Postal address: Private Bag 92518, Auckland 1141, New Zealand Contact person: Bill Loutit, Simpson Grierson

### Before you fill out the attached submission form, you should know:

By taking part in this public submission process your submission will be made public. The information requested on this form is required by the Resource Management Act 1991 as any further submission supporting or opposing this submission is required to be forwarded to you as well as Auckland Council. Your name, address, telephone number, email address, signature (if applicable) and the content of your submission will be made publicly available in Auckland Council documents and on our website. These details are collected to better inform the public about all consents which have been issued through the Council.

Please note that your submission (or part of your submission) may be struck out if the authority is satisfied that at least one of the following applies to the submission (or part of the submission):

- It is frivolous or vexatious.
- It discloses no reasonable or relevant case.
- It would be an abuse of the hearing process to allow the submission (or the part) to be taken further.
- It contains offensive language.
- It is supported only by material that purports to be independent expert evidence, but has been prepared by a person who is not independent or who does not have sufficient specialised knowledge or skill to give expert advice on the matter.

# Submission on a requirement for a designation or an alteration to a designation subject to full or limited notification

Sections 168A,169, 181, 189A, 190, and 195A of the Resource Management Act 1991 FORM 21  $\,$ 

Send your submission to <u>unitaryplan@aucklandcouncil.govt.nz</u> or



For office use only

Submission No:

Attn: Planning Technician Auckland Council Level 24, 135 Albert Street Private Bag 92300 Auckland 1142		Receipt Date:		
Full Name or Name of Agent (if applicable	)			
Mr/Mrs/Miss/Ms(Full Name) Barker and Associates (Attn: Nick Roberts)				
Organisation Name (if submission is made on behalf of Organisation) Fletcher Residential Limited				
Address for service of SubmitterFletcher Residential Limited c/- Barker and Associates (Attn: Nick Roberts)PO Box 1986, Shortland Street, Auckland 1140				
Telephone:       +6429 666 8330       Fax/Email:       nickr@barker.co.nz         Contact Person: (Name and designation if applicable)				
This is a submission on a notice of requir				
By:: Name of Requiring Authority	Auckland Transport			
For: A new designation or alteration to an existing designation (describe) NoR D2: Jesmond to Waihoehoe West FTN Upgrade		Waihoehoe West FTN Upgrade		
The specific parts of the above notice of requirement that my submission relates to are: (give details):				
As set out in the attached submission.				
Mv submission is:				

Neutral	

In support of the notice of requirement  $\Box$ 

In opposition to the notice of Requirement  $\square$ 

The reasons for my views are:

As set out in the attached submission.

 $\mathbf{\Lambda}$ 

(continue on a separate sheet if necessary)

**I seek the following recommendation or decision from the Council** (give precise details including the general nature of any conditions sought).

As set out in the attached submission.

I wish to be heard in support of my submission I do not wish to be heard in support of my submission If others make a similar submission, I will consider presenting a joint case with them at a hearing

Signature of Submitter (or person authorised to sign on behalf of submitter)

21/05/2021

Date

Notes to person making submission:

If you are making a submission to the Environmental Protection Authority, you should use Form 16B.

You must serve a copy of your submission on the person who gave the notice of requirement as soon as reasonably practicable after you have served your submission on the Council (unless the Council itself, as requiring authority, gave the notice of requirement)

If your submission relates to a notice of requirement for a designation or alteration to a designation and you are a trade competitor of the requiring authority, you may make a submission only if you are directly affected by an effect of the activity to which the requirement relates that:

- (a) Adversely affects the environment, and
- (b) Does not relate to trade competition or the effects of trade competition.

#### Submission on a Requirement for a Designation or an Alteration to a Designation

Attn: Planning Technician Auckland Council Level 24, 135 Albert Street Private Bag 92300 Auckland 1142

#### Name of Submitter: Fletcher Residential Limited ("Fletcher Living")

- Fletcher Living makes this submission on a new designation to upgrade Jesmond Road and Waihoehoe Road West to a four lane Frequent Transit Network arterial with active transport facilities ("NOR D2") lodged by Auckland Transport in accordance with Sections 168A, 169, 181, 189A, 190, and 195A of the Resource Management Act (RMA) 1991 as follows.
- 2. Fletcher Living could not gain advantage in trade competition through this submission.
- 3. Fletcher Living is directly affected by effects of the subject matters of the submission that
  - a. Adversely affects the environment; and
  - b. Do not relate to trade competition or the effects of trade competition.
- 4. Fletcher Living wish to be heard in support of their submission.
- 5. If any other submitters make a similar submission, Fletcher Living will consider presenting a joint case with them at the hearing.

#### **Overview of Fletcher Living**

- 6. Fletcher Living is the residential development and delivery arm of Fletcher Building. It is one of the largest developers of new residential communities in New Zealand, having built and sold thousands of homes in the last five years, providing a significant contribution to housing supply across Auckland and Canterbury.
- 7. Fletcher Living has an interest in the Drury Arterials Network that is greater than the interest of the general public as Fletcher Living is the build partner for Oyster Capital, who have sale and purchase agreements in place for a significant landholding at 76, 76A, 116, 136 and 140 Waihoehoe Road.

#### **Scope of Submission**

 Fletcher Living generally supports the purpose and intent of the Drury Arterials Network as they would support the future urbanisation and development of Drury. However, Fletcher Living opposes NOR D2 for reasons which include but are limited to those given in Attachment 1 of this submission.



**Urban & Environmental** 

#### #12

#### Address for Service:

Barker & Associates Ltd Attn: Nick Roberts PO Box 1986 Shortland Street Auckland 1140

Contact Number: 029 666 8330 Email: <u>nickr@barker.co.nz</u>

#### Copied to:

Fletcher Residential Limited c/- Mitchell Tweedie, Development Manager Email: <u>mtweedie@frl.co.nz</u>



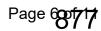
Attachment 1: Fletcher Living submission on NOR D2: New designation to upgrade Jesmond Road and Waihoehoe Road West to a four lane Frequent Transit Network arterial with active transport facilities (Auckland Transport)

NOR D2 Aspect	Submission / Reasons	Support/Oppose	Relief Sought
NOR D2	Fletcher Living generally supports NOR D2 as it supports future urban development of Drury. However, Fletcher Living considers that amendments are required to the proposed design of the Waihoehoe Road and Fitzgerald Road intersection and extent of the designation boundaries.	Support with amendments	Approve NOR D2 subject to the amend
Proposed roundabout at Waihoehoe Road, Fitzgerald Road and proposed Opaheke North- South FTN Arterial intersection	Fletcher Living fundamentally opposes the proposed roundabout at the intersection of	Oppose	Amend the proposed design of the N Opaheke North-South FTN Arterial is signalised intersection.



ndments / relief sought below.

Waihoeoe Road, Fitzgerald Road and from a multi-lane roundabout to a



	<ul> <li>Fitzgerald Road – three approach lanes (one left slip, one through</li> </ul>		
	and one right turn lane). If a slip lane is not favoured, signalising		
	this left turn would still within the designation.		
	Provision of a wide solid median on the northern approach (Opaheke NS		
	FTN Arterial);		
	Signalised, separated pedestrian and cycle crossings over all arms;		
	• Intersection placed on a raised table, including pedestrian and cycle		
	crossings located on the raised table;		
	Sidra intersection modelling shows the intersection to operate at a LOS D		
	Based on the above, a signalised intersection is considered superior to a multi-lane		
	roundabout in terms of road safety, public transport priority and adjusting to uneven		
	traffic flows.		
NOR D2 extent at the	Fletcher Living opposes the overall extent of the proposed designation boundaries,	Oppose	Amend the extent of the proposed designation boundary at the Waihoehoe
Waihoehoe Road and	particularly in relation to the intersection between Waihoehoe Road and Fitzgerald		Road, Fitzgerald Road and Opaheke North-South FTN Arterial to a signalised
Fitzgerald Road and	Road as a consequence of the proposed roundabout design.		intersection as per the design included as <b>Attachment 2</b> of this submission.
proposed Opaheke			
intersection	The proposed multi-lane roundabout requires a significant amount of third-party land		
	to accommodate the large carriageways and central island (approx. 80m diameter). As		
	a consequence of a such a large roundabout, there is the unnecessary exercise and cost		
	of acquiring additional land take. This will also unduly restrict the future development		
	potential of a significant portion of land in this part of Drury as Section 176 of the RMA		
	would apply, which prevents any person from subdividing or changing the character,		
	intensity, scale or use of the designated land without the written consent of the		
	requiring authority. A signalised intersection as sought above results in a more compact design (approx. 60m diameter) and requires the acquisition of significantly less land.		
Road alignment and	Fletcher Living opposes the road alignment as the proposed widening of Waihoehoe	Oppose	Amend the extent of NOR D2 to reflect a more central alignment and an
associated extent of	Road involves two new eastbound lanes located to the north of the existing Waihoehoe	oppose	equitable land take on both sides of Waihoehoe Road West.
designation boundary on	Road corridor. This results in the majority of works, and therefore the majority of NOR		
Waihoehoe Road West	D2 on Waihoehoe Road West, to impact land to the north of Waihoehoe Road. This is		
	considered to be inappropriate as the proposed alignment and widening of Waihoehoe		
	Road (predominantly to the north) results in the majority of land take being on the		
	northern side of Waihoehoe Road. It is considered that the alignment of Waihoehoe		
	Road should be shifted south to allow a more equitable land take.		
	Further, the proposed road alignment, and associated extent of NOR D4 boundary, will remove a large amount of land which is identified in the Drury-Opaheke Structure Plan		
	2019 ("Structure Plan") as accommodating high density residential development (i.e.		
	THAB zone). As such, the current road alignment significantly impinges on the		
	development potential of this land and ability to deliver high density residential		
	development as anticipated by the Structure Plan and PC50.		
Extent of designation	Fletcher Living opposes the extent of the proposed designation boundaries. The	Oppose	Reduce the extent of the Waihoehoe Road (West) FTN Upgrade portion of
boundary	proposed designation boundaries extend significantly further than the anticipated		NOR D2 to only include land necessary for the works.
	extent of works. For example, the NOR D2 boundary immediately to the west of the		
	Waihoehoe Road, Fitzgerald Road and proposed Opaheke North-South FTN Arterial		
	roundabout is in excess of 7m from the extent of works / fill batters without any		
	rational or reasoning given to justify the extent of additional land take. This is		
	considered to be unnecessary and has the consequential effect of significantly limiting		
	the future development potential and opportunities for the affected land which in		
	Fletcher Living's view does not represent the sustainable use and development of a		



	natural and physical resource and would not meet the purpose of the Resource Management Act 1991.						
Schedule 1 of the	Fletcher Living opposes the extent of the proposed designation boundaries as shown	Oppose	Amend the exte	ent of the proposed de	signation boundary a	s follows:	
proposed conditions	on the concept plan within Schedule 1 of the proposed conditions for the reasons set out above.		Road and	<ul> <li>To reflect a signalised intersection at the Waihoehoe Road, Fitzgeral Road and Opaheke North-South FTN Arterial intersection as per th design included as Attachment 2 of this submission;</li> </ul>			
			<ul> <li>To include a reduced designation boundary extent to include only the land necessary for the works; and</li> </ul>				
			To reflect the a south.	mended alignment of	Waihoehoe Road W	est further to the	
Proposed condition 19	Fletcher Living opposes proposed condition 9 of NOR D2, which allows construction 24 hours a day, 7 days a week. Given the estimated construction period of 2-2.5 years, it	Oppose		Amend proposed condition 19 as follows (deletions as strikethrough and additions as bold underlined:			
	is considered reasonable that residents in the area are provided some respite from construction activities.		19. Construction	19. Construction Noise Standards			
		(a) Construction noise shall be measured and assessed in ac NZS6803:1999 Acoustics – Construction Noise and shall comply standards set out in the following table as far as practicable:		nply with the noise			
			Day of week	Time period	LAeq(15min)	LAFmax	
			Occupied activity sensitive to noise				
			Weekday	0630h - 0730h	55 dB	75 dB	
				0730h - 1800h	70 dB	85 dB	
				1800h - 2000h	65 dB	80 dB	
				2000h - 0630h	45 dB	75 dB	
			Saturday	0630h - 0730h	55 dB	75 dB	
				0730h - 1800h	70 dB	85 dB	
				1800h - 2000h	45 dB	75 dB	
				2000h - 0630h	45 dB	75 dB	
			Sunday	<del>0630h - 0730h</del>	4 <del>5 dB</del>	<del>75 dB</del>	
			and	<del>0730h - 1800h</del>	<del>55 dB</del>	<del>85 dB</del>	
			Public	<del>1800h - 2000h</del>	45 dB	<del>75 dB</del>	
			Holidays	<del>2000h - 0630h</del>	4 <del>5 dB</del>	<del>75 dB</del>	
				<u>N/A – no works</u>			
					pied buildings		
			All	0730h - 1800h	70 dB		
				1800h – 0730h	75 dB		
Proposed condition 28	Fletcher Living opposes proposed condition 28 as it is unclear if this condition (and the following traffic noise conditions 29 - 42) apply to existing buildings only. Drury is undergoing significant change and there will be a large number of dwellings constructed along Waihoehoe Road before the works proposed under NOR D2 are carried out, and consideration of the traffic noise effects on these dwellings need to be taken into account. For these reasons, it is considered that condition 28 should be	Oppose		nend proposed condition ad which are construct		-	



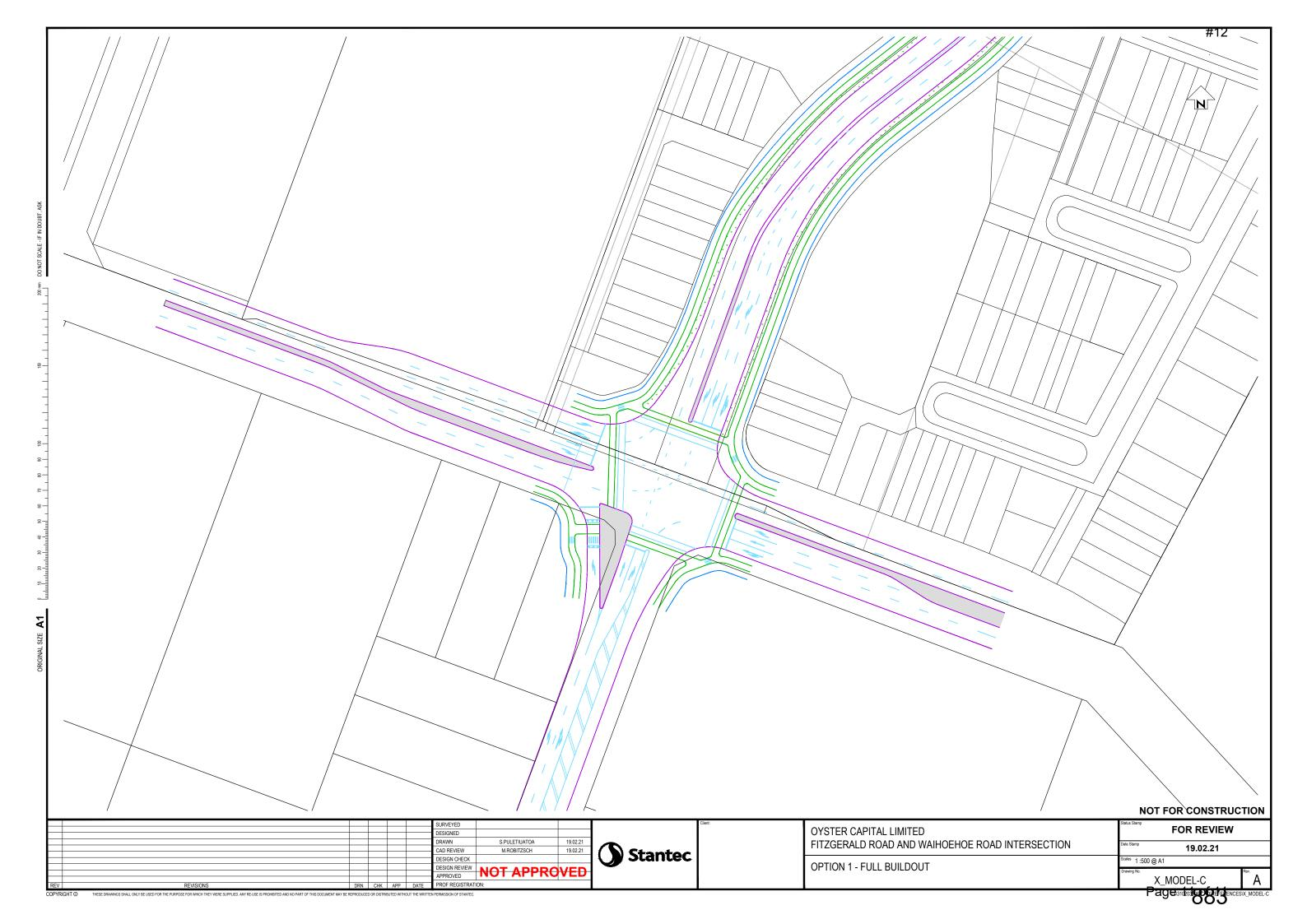
	amended to include future dwellings on Waihoehoe Road which are constructed prior to the works under NOR D2 being carried out.		
Attachment B - Schedule	Fletcher Living opposes Attachment B - Schedule of Directly Affected Property as the	Oppose	Review and amend Attachment B - Sche
of Directly Affected	property at 136 Waihoehoe Road has incorrectly been referred to as 140 Waihoehoe		that Property ID 606975 refers to 136 W
Property	Road (refer to property ID 606975).		



hedule of Directly Affected Property so Waihoehoe Road.

Attachment 2: Proposed Waihoehoe Road, Fitzgerald Road and Opaheke NS FTN Road Intersection Design





## 

### Before you fill out the attached submission form, you should know:

You need to include your full name, an email address, or an alternative postal address for your submission to be valid. Also provide a contact phone number so we can contact you for hearing schedules (where requested).

By taking part in this public submission process your submission will be made public. The information requested on this form is required by the Resource Management Act 1991 as any further submission supporting or opposing this submission is required to be forwarded to you as well as Auckland Council. Your name, address, telephone number, email address, signature (if applicable) and the content of your submission will be made publicly available in Auckland Council documents and on our website. These details are collected to better inform the public about all consents which have been issued through the Council.

Please note that your submission (or part of your submission) may be struck out if the authority is satisfied that at least one of the following applies to the submission (or part of the submission):

- It is frivolous or vexatious.
- It discloses no reasonable or relevant case.
- It would be an abuse of the hearing process to allow the submission (or the part) to be taken further.
- It contains offensive language.
- It is supported only by material that purports to be independent expert evidence, but has been prepared by
  a person who is not independent or who does not have sufficient specialised knowledge or skill to give
  expert advice on the matter.

Submission on a requirement for a design alteration to a designation subject to full notification Sections 168A,169, 181, 189A, 190, and 195A of the Resource Mana FORM 21	or limited Auckland
	For office use only
Send your submission to unitaryplan@aucklandcouncil.govt.n	ız or Submission No:
post to :	Receipt Date:
Attn: Planning Technician Auckland Council	rapakura Service Centre
Level 24, 135 Albert Street	2 1 MAY 2021
Private Bag 92300 Auckland 1142	Auckland Council
Submitter details	
Full Name or Name of Agent (if applicable)	
Mr/Mrs/Miss/Ms(Full Name) Lyndsay Sut	ton
Organisation Name (if submission is made on behalf of (	Organisation)
Address for service of Submitter         P. O. Box 558       or 232         Drury       Drur         Telephone:       0272763331         Fax/Email       Contact Person: (Name and designation if applicable)         This is a submission on a notice of requirement:	
By:: Name of Requiring Authority Auckland Tra	insport
For: A new designation or alteration to an existing designation (describe)	mond to Waihoehoe West FTN Upgrade
The specific parts of the above notice of requirement the	at my submission relates to are: <i>(give details)</i> :
Tui Street and purchase	of 232 Great South Road Drury
My submission is:         In support of the notice of requirement         In support of the notice of requirement         In output	opposition to the notice of Requirement
The reasons for my views are:	
It would be a lot safer and Street meet up with Sutton Road track It would service the a Safe alternative being a dec	Community Hall & Library the ad end.
	Page 886

15

N.Z. is\_ developing housing mising α Complex this wi open most

<u>Illay</u>

<u>202</u>

4

V

I seek the following recommendation or decision from the Council (give precise details including the general nature of any conditions sought).

roading 5 change or 9

I wish to be heard in support of my submission

I do not wish to be heard in support of my submission

If others make a similar submission, I will consider presenting a joint case with them at a hearing

Signature of Submitter (or person authorised to sign on behalf of submitter)

### Notes to person making submission:

If you are making a submission to the Environmental Protection Authority, you should use Form 16B.

You must serve a copy of your submission on the person who gave the notice of requirement as soon as reasonably practicable after you have served your submission on the Council (unless the Council itself, as requiring authority, gave the notice of requirement)

Date

If your submission relates to a notice of requirement for a designation or alteration to a designation and you are a trade competitor of the requiring authority, you may make a submission only if you are directly affected by an effect of the activity to which the requirement relates that:

- (a) Adversely affects the environment, and
- (b) Does not relate to trade competition or the effects of trade competition.

<sup>(</sup>continue on a separate sheet if necessary)

#### Before you fill out the attached submission form, you should know:

You need to include your full name, an email address, or an alternative postal address for your submission to be valid. Also provide a contact phone number so we can contact you for hearing schedules (where requested).

By taking part in this public submission process your submission will be made public. The information requested on this form is required by the Resource Management Act 1991 as any further submission supporting or opposing this submission is required to be forwarded to you as well as Auckland Council. Your name, address, telephone number, email address, signature (if applicable) and the content of your submission will be made publicly available in Auckland Council documents and on our website. These details are collected to better inform the public about all consents which have been issued through the Council.

Please note that your submission (or part of your submission) may be struck out if the authority is satisfied that at least one of the following applies to the submission (or part of the submission):

- It is frivolous or vexatious.
- It discloses no reasonable or relevant case.
- It would be an abuse of the hearing process to allow the submission (or the part) to be taken further.
- It contains offensive language.
- It is supported only by material that purports to be independent expert evidence, but has been prepared by a person who is not independent or who does not have sufficient specialised knowledge or skill to give expert advice on the matter.

#### Submission on a requirement for a designation or an alteration to a designation subject to full or limited notification Sections 168A, 169, 181, 189A, 190, and 195A of the Resource Management Act 1991 FORM 21 For office use only Send your submission to unitaryplan@aucklandcouncil.govt.nz or Submission No: post to : **Receipt Date:** Attn: Planning Technician rapakura Service Centre Auckland Council Level 24, 135 Albert Street 2 1 MAY 2021 Private Bag 92300 **Auckland Council** Auckland 1142 Submitter details Full Name or Name of Agent (if applicable) Mr/Mrs/Miss/Ms(Full Name) Organisation Name (if submission is made on behalf of Organisation) Address for service of Submitter Great South Road 558 37 00 Druri Fax/Email: rimu. valley axtra. co.nz Telephone: 027 276 3331 Contact Person: (Name and designation if applicable) This is a submission on a notice of requirement: Name of Requiring Authority Auckland Transport By:: A new designation or alteration to NoR D2: Jesmond to Waihoehoe West FTN Upgrade For: an existing designation (describe) The specific parts of the above notice of requirement that my submission relates to are: (give details): Sou Great purch 732 SP an My submission is: In opposition to the notice of Requirement In support of the notice of requirement Neutral The reasons for my views are: 1055 condesting ano run PP DOXO ano ommuni Se The IVIC P dea Page

ousing N.Z. is developing housing a Complex 051 open

21st May

4

V

I seek the following recommendation or decision from the Council (give precise details including the general nature of any conditions sought).

roading change or 9

I wish to be heard in support of my submission

I do not wish to be heard in support of my submission

If others make a similar submission, I will consider presenting a joint case with them at a hearing

12

12. 1

Signature of Submitter (or person authorised to sign on behalf of submitter)

Notes to person making submission:

If you are making a submission to the Environmental Protection Authority, you should use Form 16B.

You must serve a copy of your submission on the person who gave the notice of requirement as soon as reasonably practicable after you have served your submission on the Council (unless the Council itself, as requiring authority, gave the notice of requirement)

Date

If your submission relates to a notice of requirement for a designation or alteration to a designation and you are a trade competitor of the requiring authority, you may make a submission only if you are directly affected by an effect of the activity to which the requirement relates that:

- (a) Adversely affects the environment, and
- (b) Does not relate to trade competition or the effects of trade competition.

<sup>(</sup>continue on a separate sheet if necessary)



#### re you fill out the attached submission form, you should know:

ed to include your full name, an email address, or an alternative postal address for your submission to be valid. Also provide a contact phone number so we can contact you for hearing schedules (where requested).

By taking part in this public submission process your submission will be made public. The information requested on this form is required by the Resource Management Act 1991 as any further submission supporting or opposing this submission is required to be forwarded to you as well as Auckland Council. Your name, address, telephone number, email address, signature (if applicable) and the content of your submission will be made publicly available in Auckland Council documents and on our website. These details are collected to better inform the public about all consents which have been issued through the Council.

Please note that your submission (or part of your submission) may be struck out if the authority is satisfied that at least one of the following applies to the submission (or part of the submission):

- It is frivolous or vexatious.
- It discloses no reasonable or relevant case.
- It would be an abuse of the hearing process to allow the submission (or the part) to be taken further.
- It contains offensive language.
- It is supported only by material that purports to be independent expert evidence, but has been prepared by a person who is not independent or who does not have sufficient specialised knowledge or skill to give expert advice on the matter.

#### Submission on a requirement for a designation or an alteration to a designation subject to full or limited notification Sections 168A,169, 181, 189A, 190, and 195A of the Resource Management Act 1991 FORM 21 For office use only Send your submission to unitaryplan@aucklandcouncil.govt.nz or Submission No: post to : **Receipt Date:** Attn: Planning Technician Papakura Service Centre Auckland Council Level 24, 135 Albert Street 2 1 MAY 2021 Private Bag 92300 Auckland 1142 Auckland Council Submitter details Full Name or Name of Agent (if applicable) Mr/Mrs/Miss/Ms(Full Name) Organisation Name (if submission is made on behalf of Organisation) Address for service of Submitter Great South Road 232 Box 552 Drur rimu, valleyaxtra. co. nz Fax/Email: Telephone: 272763331 Contact Person: (Name and designation if applicable) This is a submission on a notice of requirement: Auckland Transport Name of Requiring Authority By:: NoR D2: Jesmond to Waihoehoe West FTN Upgrade A new designation or alteration to For: an existing designation (describe) The specific parts of the above notice of requirement that my submission relates to are: (give details): Great South Koad Drury irchase My submission is: In opposition to the notice of Requirement In support of the notice of requirement Neutral The reasons for my views are: DIPSE To the right back $\tilde{C}$ have We Wou Anu used |O|le regsonable Size appears bea OWNER Page

is also These as Dar Would ARC development

(continue on a separate sheet if necessary)

I seek the following recommendation or decision from the Council (give precise details including the general nature of any conditions sought).

have proposa and

 I wish to be heard in support of my submission
 Image: Comparison

 I do not wish to be heard in support of my submission
 Image: Comparison

 If others make a similar submission, I will consider presenting a joint case with them at a hearing
 Image: Comparison

Date

2

Signature of Subraitter

(or person authorised to sign on behalf of submitter)

**Notes to person making submission:** If you are making a submission to the Environmental Protection Authority, you should use Form 16B.

You must serve a copy of your submission on the person who gave the notice of requirement as soon as reasonably practicable after you have served your submission on the Council (unless the Council itself, as requiring authority, gave the notice of requirement)

If your submission relates to a notice of requirement for a designation or alteration to a designation and you are a trade competitor of the requiring authority, you may make a submission only if you are directly affected by an effect of the activity to which the requirement relates that:

- (a) Adversely affects the environment, and
- (b) Does not relate to trade competition or the effects of trade competition.

#### Before you fill out the attached submission form, you should know:

You need to include your full name, an email address, or an alternative postal address for your submission to be valid. Also provide a contact phone number so we can contact you for hearing schedules (where requested).

By taking part in this public submission process your submission will be made public. The information requested on this form is required by the Resource Management Act 1991 as any further submission supporting or opposing this submission is required to be forwarded to you as well as Auckland Council. Your name, address, telephone number, email address, signature (if applicable) and the content of your submission will be made publicly available in Auckland Council documents and on our website. These details are collected to better inform the public about all consents which have been issued through the Council.

Please note that your submission (or part of your submission) may be struck out if the authority is satisfied that at least one of the following applies to the submission (or part of the submission):

- It is frivolous or vexatious.
- It discloses no reasonable or relevant case.
- It would be an abuse of the hearing process to allow the submission (or the part) to be taken further.
- It contains offensive language.
- It is supported only by material that purports to be independent expert evidence, but has been prepared by a person who is not independent or who does not have sufficient specialised knowledge or skill to give expert advice on the matter.

#### alteration to a designation subject to full or limited notification Sections 168A,169, 181, 189A, 190, and 195A of the Resource Management Act 1991 FORM 21 For office use only Send your submission to unitaryplan@aucklandcouncil.govt.nz or Submission No: post to : **Receipt Date:** Attn: Planning Technician Papakura Service Centre Auckland Council Level 24, 135 Albert Street 2 1 MAY 2021 Private Bag 92300 Auckland 1142 Auckland Council Submitter details Full Name or Name of Agent (if applicable) Mr/Mrs/Miss/Ms(Full Name) Organisation Name (if submission is made on behalf of Organisation) Address for service of Submitter Great South Road 558 Box Druru ruru rimu, valleyaxtra. co. nz Fax/Email: Telephone: 027276 3331 Contact Person: (Name and designation if applicable) This is a submission on a notice of requirement: Name of Requiring Authority Auckland Transport By:: A new designation or alteration to NoR D2: Jesmond to Waihoehoe West FTN Upgrade For: an existing designation (describe) The specific parts of the above notice of requirement that my submission relates to are: (give details): South Koad Drury hasp areat My submission is: In opposition to the notice of Requirement In support of the notice of requirement Neutral The reasons for my views are: The have Wou e S ZP le. (ea Sonah WOU opmen Th: Page

## Submission on a requirement for a designation or an

These is 50 a 7m1 S Dar Kept as SNG p WOULC velopmen

(continue on a separate sheet if necessary)

I seek the following recommendation or decision from the Council (give precise details including the general nature of any conditions sought).

have Drurus GNO

 I wish to be heard in support of my submission
 Image: Comparison

 I do not wish to be heard in support of my submission
 Image: Comparison

 If others make a similar submission, I will consider presenting a joint case with them at a hearing
 Image: Comparison

Date

Signature of Subraitter

(or person authorised to sign on behalf of submitter)

Notes to person making submission:

If you are making a submission to the Environmental Protection Authority, you should use Form 16B.

You must serve a copy of your submission on the person who gave the notice of requirement as soon as reasonably practicable after you have served your submission on the Council (unless the Council itself, as requiring authority, gave the notice of requirement)

If your submission relates to a notice of requirement for a designation or alteration to a designation and you are a trade competitor of the requiring authority, you may make a submission only if you are directly affected by an effect of the activity to which the requirement relates that:

- (a) Adversely affects the environment, and
- (b) Does not relate to trade competition or the effects of trade competition.



The following customer has submitted a Notice of Requirement online submission.

#### **Contact details**

Full name of submitter: John Duan

Organisation name: Soco Homes Limited

Full name of your agent: Cozy Tsui - Topland New Zealand Limited

Email address: cozy@topland.co.nz

Contact phone number: 0277683536

Postal address: laidlaw Business Park Unit 9 42 Ormiston Road East Tamaki Auckland 2019

#### Submission details

Name of requiring authority: Auckland Transport

The designation or alteration: Drury Arterials Network: Jesmond to Waihoehoe West FTN Upgrade (Auckland Transport)

The specific provisions that my submission relates to are: NoR D2 Jesmond Road FTN stormwater pond and extended area on 224 Jesmond Road

Do you support or oppose the Notice of Requirement? I or we oppose the Notice of Requirement.

The reason for my or our views are:

1. Except for the pond and extended area, we support the Road corridor carriage way NoR. 2. It is unsure whether the pond is to service road network or wider development catchment, what is the minimum size and capacity requirement. Whether there is other alternative options. 3. The extended area is significant to impact the future MHU zoning development capacity of the site. Significant consequence on planning and investment outcome of this site. Devaluate the land price will immediate result funding /CBR of 224 Jesmond Road, and Soco Homes Limited maybe liquidated from this consequence.

I or we seek the following recommendation or decision from Auckland Council: We seek to decline this part of NoR, and give more consideration to relocate the pond and extended area of this designation to an alternative location or larger landholdings. At the land development stage, the developer is to provide stormwater solution anyway, it is good for an integrated planning consideration.

Submission date: 21 May 2021

#### Attend a hearing

Do you wish to be heard in support of your submission? Yes

Would you consider presenting a joint case at a hearing if others have made a similar submission? Yes

#### Declaration

I accept and agree that:

- by taking part in this public submission process that my submission (including personal details, names and addresses) will be made public,
- I or we must serve a copy of the submission on the person who gave the notice of requirement as soon as reasonably practicable after submitting to Auckland Council.

# Firstgas

Submission by Firstgas Ltd

Drury Arterial Network - Ponga Road and Ōpāheke Road Upgrade // Ōpāheke North-South FTN Arterial // Waihoehoe Road East Upgrade // Jesmond to Waihoehoe West FTN Upgrade // Alteration to Designation 6707 State Highway 22 Upgrade

21 May 2021



#### **Submission on Drury Arterial Network – Notice of Requirement**

#### **Submitter Details**

Submitter:	Firstgas Limited
Address for service of submitter:	c/- Beca Limited, PO Box 264, Taranaki Mail Centre, New Plymouth 4340
Telephone // Mobile:	06 759 5744 // 027 463 3031
Email:	john.mccall@beca.com
Contact Person:	John McCall, Senior Planner

#### **Submission**

- This submission relates to the five Notice of Requirements ("NoR"s) in relation to the Drury Arterial Network ("Project") – specifically, NoR D1 – D5.
- Firstgas Ltd's ("Firstgas") transmission lines and associated infrastructure are located within the Project area.
- This submission relates to parts of the project which potentially impact on the safe, efficient and effective operation, maintenance, replacement, upgrade, removal and/or development of the gas network within the Project area, as well as the ability to access that network.

#### **General View**

- Firstgas neither supports nor opposes the project.
- While further design refinement is required and much of the detail pertaining to enabling and protecting Firstgas's assets within the Project area is yet to be discussed and agreed through detailed design, Firstgas is generally supportive of the framework presented in the Application for managing the effects on its assets, specifically:
  - (a) That the Project provides for the safe, efficient, and effective operation, maintenance, replacement, upgrade, removal and / or development of the gas transmission network (including ancillary equipment) within the Project area both during construction and the longer term;
  - (b) The provision of access for maintenance at all reasonable times, or emergency works at all times during construction activities is afforded to network utility operators through the Network Utilities Management Plan ("NUMP"); and
  - (c) The protection of the gas transmission network (including ancillary equipment) from third party land use and development both during construction and the longer term.

#### **Decision Requested**

 Firstgas seeks that if approved, a framework for both enabling and protecting the gas transmission network (including ancillary equipment) is established. Firstgas notes such a framework is generally provided for in the Application (as discussed further in this submission).

#### **Public Hearing**

 At this stage, and to protect its interests in the process, Firstgas would like to present its views at a public hearing.



#### **Trade Competition Statement**

Firstgas is not a trade competitor.

#### Firstgas Ltd: Submission Documentation (NoR D1 – D5)

#### **1** Introduction to Firstgas Ltd

Following the purchase of the gas transmission network from Vector Gas Ltd on 20 April 2016, Firstgas is now the owner and operator of approximately 2500km of high-pressure natural gas transmission pipelines throughout the North Island.

Pursuant to section 167 of the Resource Management Act 1991 ('RMA') (and section 15 of the Interpretation Act 1999), the Minister for the Environment gave notice on 5 July 2016 that the Amendment of Resource Management (Approval of National Gas Corporation of New Zealand Ltd as a Requiring Authority) Notice 1994, dated 22 July 2009 has been amended by replacing "Vector Gas Limited" with "Firstgas Limited". A copy of this notice can be supplied on request.

Firstgas' below ground gas transmission pipelines, supported by ancillary above-ground infrastructure, deliver gas from production stations in Taranaki through to various towns and locations throughout the North Island.

#### 2 Understanding of the Project

Waka Kotahi NZ (formally the 'New Zealand Transport Agency') and Auckland Transport (**"AT**") have lodged five NoRs for the Project. These NoRs propose to alter an existing designation (no. 6707) for State Highway 22 in Drury (hereafter referred to as **"NoR D1**") and propose four new designations (referred to as **"NoR D2 – D5**") for future strategic transport corridors to support the planned urban growth in the Drury-Ōpāheke area of Auckland.

Firstgas understands the need for this route protection and agrees that it is critical to avoid a lack of certainty around private development investment, avoid disruption to future communities (e.g. if the infrastructure is developed following urbanisation) and / or avoid a loss in ability to influence good urban form.

However, as noted in the Drury Arterial Network Assessment of Effects on the Environment (Volume 2) report dated January 2021 (the "**Application**"), the Project will affect a range of utility providers including Firstgas.

Of note is the proposal to alter / relocate and potentially realign the existing Firstgas designation (no. 9104) which currently runs parallel to, and within, proposed NoR D4. However, Firstgas acknowledges it has been identified<sup>1</sup> as a Requiring Authority for which approval will be sought under section 177(1)(a) of the Resource Management Act 1991 ("**RMA**"), prior to any works being undertaken within its designation (no. 9104).

Firstgas understands that future design refinement is required and any potential impacts on utilities will be managed. In addition, the Application acknowledges that the requirement for ongoing

<sup>&</sup>lt;sup>1</sup> Drury Arterial Network Assessment of Effects on the Environment (Volume 2) – Section 3.5, Table 3-3



engagement with affected utility providers (including Firstgas) will be covered in the designation conditions.

#### 3 Firstgas assets within the Project area

Firstgas is the Requiring Authority for an area of land designated within the Auckland Unitary Plan as No. 9104 (identified as a gas transmission pipeline). The designation traverses Mill Road (Waikato District Council boundary), Pukekohe to 65 Highbrook Drive, East Tamaki. The designation includes both the underground gas transmission pipeline and above ground ancillary infrastructure. The 'purpose' of Designation 9104 is:

- The operation, maintenance, upgrade and renewal of the existing 350mm diameter gas transmission pipeline and all ancillary structures and activities associated with these works for transportation of natural gas; and
- The design, construction, operation, maintenance and renewal of a new pipeline generally alongside the existing pipeline and all ancillary structures and activities associated with these works for transportation of natural gas.

In addition to the aforementioned designation, Firstgas assets within the proposed Project area include both an aboveground valve site at 211 Waihoehoe Road (subject to NoR D3) and an additional gas transmission line which intersects both NoR D2 (Bremner Road) and NoR D1 (State Highway 22). It is noted that this gas transmission line is not designated. Protection is afforded to this gas transmission line via an easement only.

Firstgas is continuing discussions with Waka Kotahi and AT regarding the proposed programme of works. To date, these discussions have included the opportunity to review and provide comments on both the draft General Arrangement Drawings and draft condition for the NUMP for consideration.

#### 4 Firstgas operating standards and codes

Firstgas has an obligation to ensure the safety of the pipeline network and the people living and working near this network. It operates under industry codes and standards which are strictly adhered to considering the nature of its assets and operations. Compliance with the technical requirements specified in these codes and standard ensures the protection and integrity of the pipeline is maintained.

Pipelines are required to meet the safety and operational requirements of the Health and Safety in Employment (Pipelines) Regulations 1999 and the operating code Standard AS2885 Pipelines – Gas and Liquid Petroleum (AS2885). In addition, Firstgas also have a number of in-house developed safety procedures that are applied to complete work that is commensurate with its' legislative requirements.

Adherence to these requirements ensures that Firstgas' maintenance and minor upgrading related activities will be undertaken safely - including for any works to relocate pipelines. Any changes to Firstgas' gas transmission network are required to be notified to Ministry of Business, Innovation & Employment under the requirements of the existing gas transmission pipeline authorisation.

Third party interference is one of the main risks to the safety and integrity of the underground pipelines. Activities which may affect the gas pipelines should take into account the location and protection requirements of the pipelines. Activities in the vicinity of gas transmission pipeline and ancillary equipment should be carried out in such a way so as not to compromise the safe and efficient operation of the gas transmission network.



The safety of its employees', contractors and the general public is of paramount importance to Firstgas.

#### 5 Submission

Firstgas neither supports nor opposes the Project. Further design refinement is required and much of the detail pertaining to enabling and protecting Firstgas's assets within the Project area will be discussed and agreed through detailed design.

However, Firstgas is generally supportive of the framework presented in the Application for managing the effects on utility providers. In particular, Firstgas supports:

- Recognition that the written consent of Firstgas (as the Requiring Authority for designation no. 9104) will be required under section 177(1)(a) of the RMA prior to any works being undertaken within its designation<sup>1</sup>.
- 2) Confirmation that there are potential issues for the management and operation of the highpressure transmission pipelines within the Project area – notably the planned growth surrounding these assets<sup>2</sup>.
- 3) Acknowledgement that engagement with Firstgas will continue particularly at the detailed design stage<sup>2</sup>.
- 4) In principle, the proposed process for managing effects on the gas transmission network via a NUMP – subject to refinement of conditions through the ongoing engagement up to and during the detail design stage. Firstgas acknowledges that the NUMP will set out a process to be followed for Firstgas and Waka Kotahi / AT to work together during the detailed design and construction phases of the Project to manage construction and ongoing operational effects on the gas transmission network. In particular, Firstgas supports the proposed condition in the NUMP pertaining to the provision of access for maintenance at all reasonable times, or emergency works at all times during construction activities<sup>3</sup>.

Therefore, in principle, Firstgas **supports** the strategic objective of the Project and the framework presented in the Application regarding the management of effects on utility providers.

In the interest of transparency, the primary concerns of Firstgas regarding this Project are:

- The maintenance of Firstgas' ability to ensure the safety of the pipeline network and the people living and working near this network (including the ability to undertake any operational and / or maintenance works without hinderance). This includes the provision of access for both maintenance and emergency works.
- The management of any adverse effects of development or activities in close proximity to the existing gas network to the extent that adverse effects on the network are avoided or mitigated.

<sup>&</sup>lt;sup>3</sup> Drury Arterial Network Assessment of Effects on the Environment (Volume 2) – Section 9.10.2.



<sup>&</sup>lt;sup>2</sup> Drury Arterial Network Assessment of Effects on the Environment (Volume 2) – Section 5.2.2.6.

- 3) In the event of the requirement to realign / relocate infrastructure, that a robust conditioned process (including agreements) is provided. It is Firstgas' expectation that its own contractors will undertake pipeline relocation works as a result of the nature of the work.
- 4) Any costs arising from the physical works, easement establishment, designation variations etc. associated with the Project are not allocated to Firstgas.

It is considered that adherence to the framework presented in the Application for managing the effects on utility providers will address these concerns.

#### Form 21

#### **Resource Management Act 1991**

## Submission on publicly notified requirement for designation of land for Drury Arterials Network: Jesmond to Waihoehoe West FTN Upgrade (Auckland Transport)

Sections 168A, 169, 181, 189A, 190, and 192(f), Resource Management Act 1991

To: Auckland Council - Attn: Planning Technician Auckland Council Level 24, 135 Albert Street Private Bag 92300 Auckland 1142 unitaryplan@aucklandcouncil.govt.nz

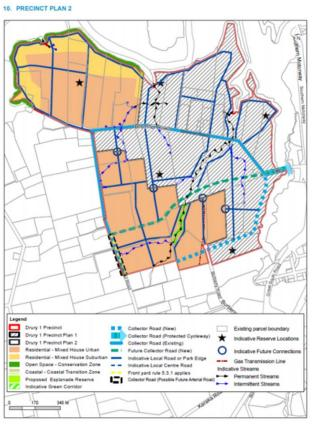
**ELLY S PAN AND BENJAMIN BAN CHONG BONG**, as trustees of The P & C Family Trust ("**the Trust**"), and **ELLY S PAN** ("**Pan**") in her personal capacity c/- Ellis Gould, Solicitors at the Address for Service set out below (collectively "**the Submitters**") make the following submission in response to a notice of requirement ("**NOR**") for designation of land for Drury Arterials Network: Jesmond to Waihoehoe West FTN Upgrade ("**FTN Upgrade**") in Drury West lodged with Auckland Council by Auckland Transport ("**AT**").

- The Submitters will be directly affected by the NOR as they are the owners of 341 Jesmond Road, Drury ("the Trust Land") and 38 Burberry Road, Drury ("the Pan Land") both properties are collectively referred to as "the Land". Part of the Land is identified in and subject to the NOR.
- The Trust has owned the Trust Land since 2005 and the property is currently tenanted. It adjoins the Pan Land at 38 Burberry Road, Drury which has been owned by Pan since 2003 and is the principal residence of Pan.
- 3. The Submitters are not a trade competitor for the purposes of section 308B of the Resource Management Act 1991 ("**RMA**").
- 4. The Submitters support the NOR in part and oppose the NOR in part.
- 5. The Submitters support the NOR to the extent that the proposed alignment through the Land is consistent with the alignment agreed through Pan's appeal on Private Plan Change No 6 ("**PPC6**").

- 6. The Submitters oppose the NOR for the reasons set out below:
  - (a) In the absence of the relief sought below being upheld, the NOR will:
    - (i) Not promote the sustainable management of natural and physical resources;
    - (ii) Not amount to or promote the efficient use and development of resources;
    - (iii) Not be consistent with the purposes and principles in Part 2 of the RMA;
    - (iv) Generate significant adverse effects on the environment and, in particular, on the Land; and
    - (v) Not warrant being upheld in terms of section 171 of the RMA.

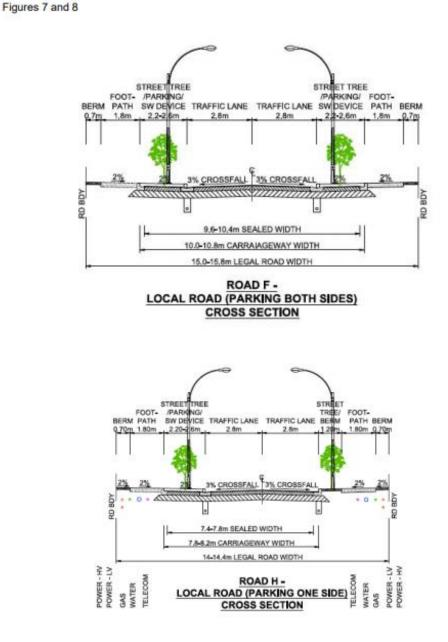
In particular, but without derogating from the generality of the above:

- (b) The Land has been zoned for residential urban use through PPC6.
- (c) PPC6 established the proposed pattern for the future development of the Land as described on Drury Precinct Plan 2 ("Precinct Plan 2") below:



Local Road connections

- (d) The NOR does not indicate any of the future local road connections onto the Trust Land proposed by Precinct Plan 2. This plan indicates two proposed local road connections as drawn on the plan attached as **Appendix 1**.
- (e) The local roads would be in the order of 15m wide if developed in the form prescribed in the Drury 1 Precinct Rules as shown below:



(f) The plan attached in **Appendix 1** has drawn onto it the two local roads and labels them as Local Road 1A, 1B and 2.

#17

- (g) Local Road 1 is drawn with two options. Option 1A is dependent on the Minister of Education ("MoE") agreeing to share the cost of providing Local Road 1 as part of establishing the best urban interface between the school and residential areas.
- (h) The Submitter has lodged a submission on the NOR for the proposed Secondary School and Early Childhood Education Centre seeking an agreement with MoE to provide for Local Road 1A.
- If no agreement can be reached then Local Road 1 will default to the 1B option being one development lot depth away from the MoE boundary.

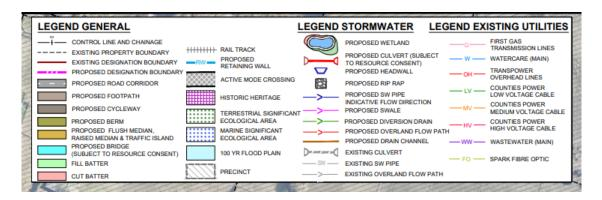
#### Elevation of FTN Upgrade

- (j) The proposed new Bremner Road FTN ("Future Road") is shown on the NOR Drawing No. SGA-DRG-STH-004-CI-2201 F as proposed to be elevated above the surrounding land from Chainage 320 through to Chainage 520 to a maximum height of approximately 1.3m above the adjacent land. The Submitters are concerned that this elevation of the road will prevent the intended urban interface proposed by the Auckland Unitary Plan (AUP) being established between the residential land and the Future Road along this section.
- (k) The assessment of this Urban Interface is contained in the Urban Design Framework and Evaluation Report in Section 5.3. There is no assessment or comment given in the report on how this portion of the road is to meet the criteria given in Table 5.1, Sections 1.1, 1.2, 1.3, 2.1, 2.3, 2.4 and 2.5.
- (I) The elevation of the Future Road through the Land will also impact the future design of local road connections. The adjacent land being lower than the Future Road will result in the local roads being required to grade upwards at the intersection to meet the Future Road.
- (m) The elevation of the Future Road will also create localised areas of flooding within the Land where no flooding occurred previously.
- (n) The drawing attached as Appendix 2 proposes a solution to eliminate the elevation of the Future Road labelled as 'A' by cutting the knoll located at 'B' and reducing the grade of the proposed stream crossing 'C'.

- (o) This proposal has been reviewed by the Submitters' traffic engineer. This design change would improve the K Value of the vertical curves at Chainage 560 and 620m and improve the design speed of the route overall. Crest Curves can also be a visibility issue if the K Value is too low for the approach speed.
- (p) The NOR proposal seeks to establish an earthwork cut and fill balance. The Submitters consider that there are other local opportunities to manage any excess fill, and this should not be the primary design consideration.

#### Extent of Designation

(q) The Indicative Plans included with the NOR identify the extent of the proposed designation in accordance with the legend shown below:



- (r) The legend describes the Existing Designation Boundary (which is yet to be established) and the Proposed Designation Boundary.
- (s) There is no clear guidance on the intended use of the residual land once the road is completed. The extent of this land is shown on the plan attached as Appendix 3.

#### Upstream Flooding

(t) The preliminary design proposals for the provision of the bridge crossing of the no name stream anticipate an increase in the upstream floodwater depth of approximately 500mm. There is no reason for this to occur and any design parameter should require that there is no change to any upstream floodwater depth.

- 7. The Submitters seek the following relief:
  - (a) That the NOR be refused unless conditions are imposed which:

6

- Make provision for local road connections to the Future Road as indicated by Precinct Plan 2;
- (ii) Confirm either Local Road Option 1A or 1B on Appendix 1 for local road1;
- Delete the proposed fill between Chainage 320 and 520 so that this section of road is the same level as the adjoining land;
- (iv) Remove from the designation the surplus land shown on Appendix 3 so that the landowner only provides for temporary occupation at the time of construction and retains the land on completion of road construction;
- (v) Ensure that the design of the bridge crossing over no name stream will have no increased upstream flooding effects.
- (b) Such other orders, relief or other consequential amendments as are considered appropriate or necessary to address the Submitters' objections and concerns.
- 8. The Submitters wish to be heard in support of this submission. If other parties make similar submission the Submitters would consider presenting a joint case with them at any hearing.

Dated this 21st day of May 2021.

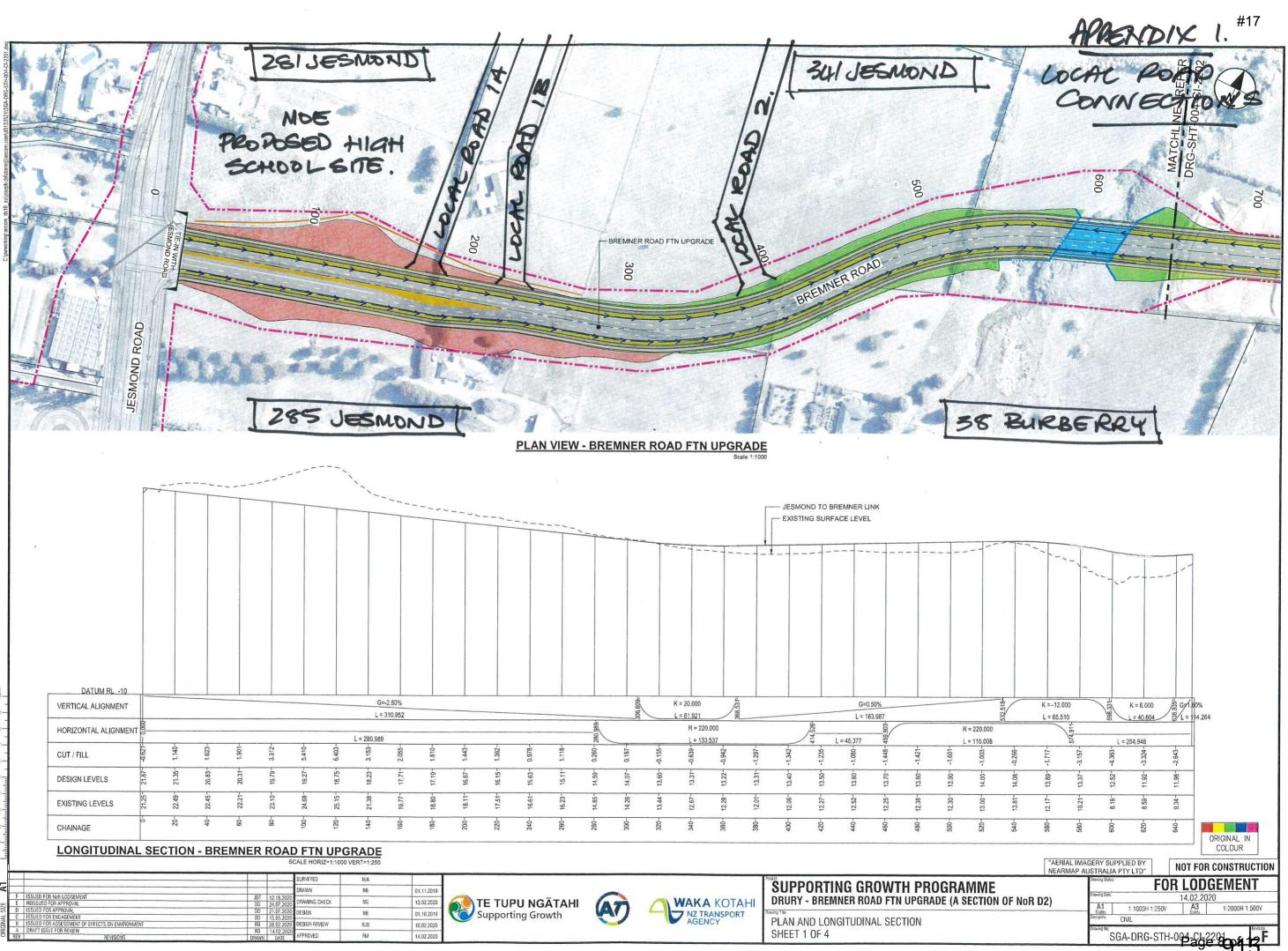
ELLY S PAN AND BENJAMIN BANN CHONG BONG as trustees of The P & C Family Trust and Elly S Pan by their solicitors and duly authorised agents, Ellis Gould

#### J G Goodyer

Address for Service: The offices of Ellis Gould, Solicitors, Level 17, Vero Centre, 48 Shortland Street, PO Box 1509, Auckland, 1140, DX CP22003, Auckland. Telephone 09 306 0747, Facsimile 09 358 5215, Attention: Julie Goodyer <u>jgoodyer@ellisgould.co.nz</u>

#### **APPENDIX 1: LOCAL ROAD CONNECTIONS**

7




NAL SIZE A1

## 

#### #17

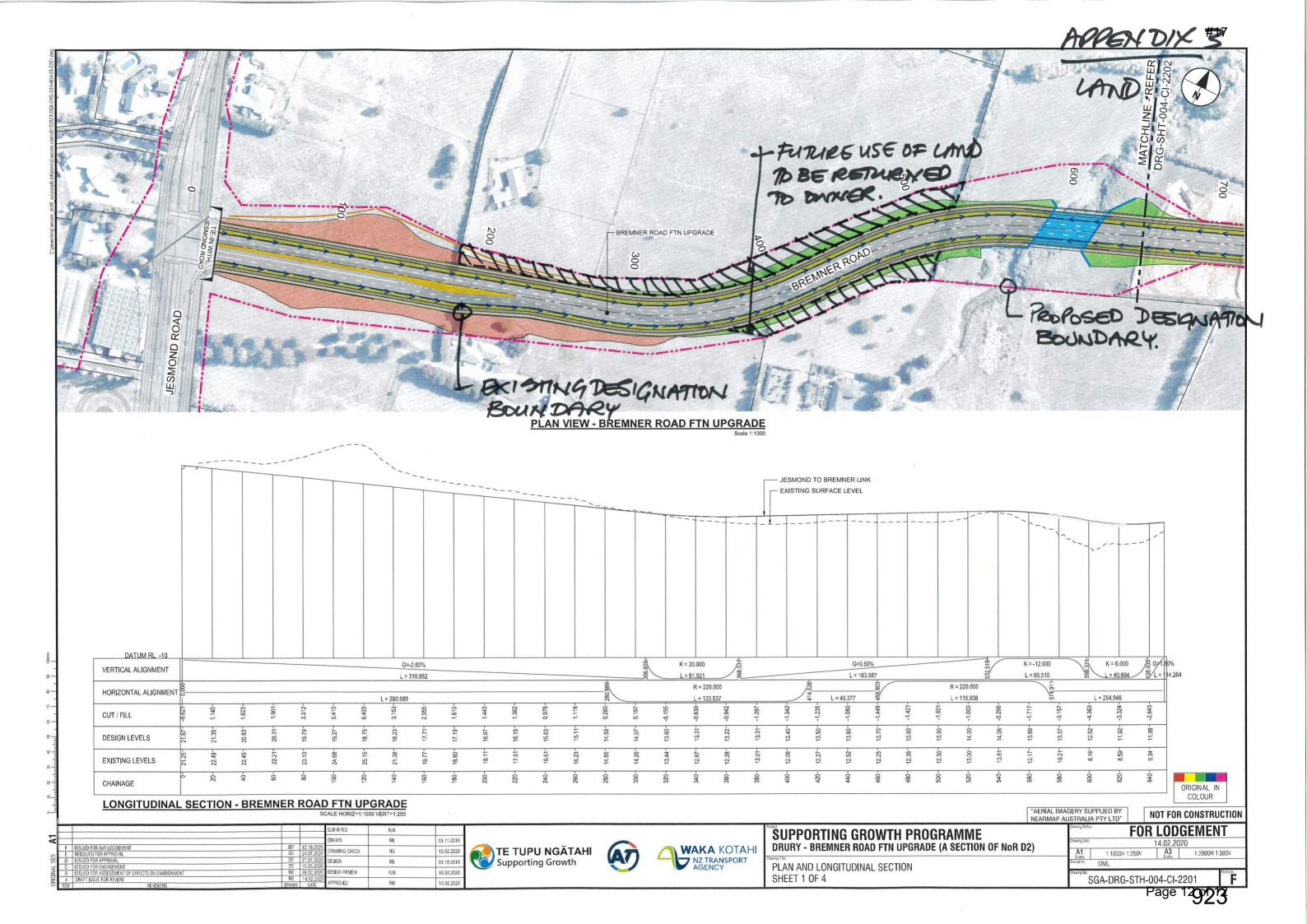
#### **APPENDIX 2: EARTHWORKS**

C.tywwarking'aecom. ds10_at\teceph.ddatore@aecorr.com/d01535211564-DRG-STH-004-CJ-2201.dwg		0 Lesmond Road					OOL IN THE REAL PROPERTY OF THE REAL PROPERTY					200					BREMNER				400		J	EBRO	10	500			
	JESMOND ROAD													PLAN		- BRE	EMNEF	ROA		Sc	ale 1:1000	JESM					8	Bu	
																		ł	_			A					-+	2	2
80 90 100mm	DATUM RL -10 VERTICAL ALIGNMENT HORIZONTAL ALIGNMENT	00000								2.60%						280,980-	306.509-	×	(= 20.000 <u>- = 61.921</u> R = 220 L = 133				14.526	L = 1	0.50%			= 220,000	
60 	CUT / FILL	-0.621	1.140-	1.623-	1.901-	3.312-	5.410-	6.403-	3.153-7	2.055-	1.610-	1.443-	1.362-	0.978-	1.118-	0.260-2	0.187-	-0.155-	-0.639-	-0.942 -	-1.297-	-1.342-	-1.235-	L = 45.377	1.448-4	-1.421-	-1.601-	= 115,008	-986-
-	DESIGN LEVELS	21.87-	21.35	20.83-	20.31-	19.79-	19.27-	18.75-	18.23-	17.71-	17.19-	16.67-	16.15-	15.63-	15.11-	14.59-	14.07-	13.60-	13.31-	13.22-	13.31-	13.40-	13.50-	13.60-	13.70-	13.80-	13.90-	14.00-	80 44
30 40 50 udunturluul	EXISTING LEVELS	21.25-	22.49-	22.45-	22.21-	23.10-	24.68-	25.15-	21.38-	19.77-	18.80-	18.11-	17.51-	16.61-	16.23-	14.85-	14.26-	13.44 -	12.67-	12.28-	12.01-	12.06-	12.27-	12.52-	12.25-	12.38-	12.30-	13.00-	12 81-
20 minutur	CHAINAGE	0 0	- 07	40-	60-	80-	100-	120-	140-	160-	180-	200-	220-	240-	260-	280-	300-	320-	340-	360-	380-	400-	420-	440-	460-	480-	500-	520-	540-
lautuuluut	LONGITUDINAL	SECT	ION	- BRE	EMNE												,												
alval. Size A1	SUED FOR NOR LODGEMENT ISSUED FOR APPROVAL SUED FOR APPROVAL SUED FOR ASSESSIMENT OF EFFECTS ON ENVIRONMEN AFT ISSUE FOR REVIEW REVISIONS	T				JDT 12.18.20 DO 24.07.20 DD 21.07.20 DD 15.05.20 RB 28.02.20 RB 14.02.20 RAWN DATE	SURVEYED DRAWN 20 20 20 20 20 20 20 20 20 20 20 20 20	CHECK	VERT=1:250 N/A RB NG RB RJB RJB RM	1	01.11.2019 13.02.2020 01.10.2019 10.02.2020 14.02.2020		TE TUF Support	PU NG	ĀTAHI owth	(	6	4	WAKA NZ TR AGEN	KOTA KANSPOR NCY	AHI T	DRURY	AND LON	INER RO	DAD FTN		GRAN E (A SI	MME Ection o	DF



## 

#### **APPENDIX 3: LAND**



# 

From:	NoticeOfRequirementOnlineSubmissionForm@donotreply.aucklandcouncil.govt.nz
То:	<u>Unitary Plan</u>
Subject:	[ID:246] Notice of Requirement online submission - The Drury and Districts Rugby Football and Recreation Club
Date:	Friday, 21 May 2021 3:01:01 PM

The following customer has submitted a Notice of Requirement online submission.

#### **Contact details**

Full name of submitter: The Drury and Districts Rugby Football and Recreation Club

Organisation name: The Drury and Districts Rugby Football and Recreation Club

Full name of your agent:

Email address: rodcunninghamnz@gmail.com

Contact phone number: 0226990744

Postal address: P O Box 58 Tui St Drury Drury Auckland 2577

# Submission details

Name of requiring authority: Auckland Transport

The designation or alteration: Drury Arterials Network: Jesmond to Waihoehoe West FTN Upgrade (Auckland Transport)

The specific provisions that my submission relates to are: Impacts on Tui Street Drury and access to The Club facilities and parking

Do you support or oppose the Notice of Requirement? I or we oppose the Notice of Requirement.

The reason for my or our views are:

The Drury & Districts Rugby Football and Recreation Club (The Club) A proud community history. Rugby has been played by teams from Drury since at least 1905, with the establishment of what is known as the current Drury Rugby Club back in 1922. The Club has continuously operated as a community facility serving local residents and the wider district. The Club has both winter and summer competitions, caters for all ages and has male, female and mixed teams in competitions of rugby union, touch rugby and netball. As such the grounds and facilities are utilised throughout the year, with the clubroom facilities made available for community and private functions as well. The Club is a well-integrated, well utilised and essential part of the Drury community providing healthy exercise and community fellowship to thousands of people. The Club is operated by volunteer members. Development. The Club recognises that the Drury area has been identified as a future growth location for Auckland and that there are many changes to come in the community. The Club welcomes the growth and looks forward to continuing to be a vital community asset and assisting in the health and wellbeing of our young people through organised sporting activities and community events. The Club is well positioned to grow and provide community services in line with the increase in population happening in Drury and welcomes strategic discussion with government agencies on how best to protect and enhance facilities so that the Drury community can benefit. Submission points. Access · As a sports club it is vital that we have excellent access to our sports fields and clubroom facilities, in 2021 this is currently the case for the Drury Club. It is commonly understood that poor access can impact the ability or desire for players, guardians and spectators to attend the club facilities - if getting into the ground is difficult or dangerous then parents will not bring their children to play, this is also reflected with adult players. . Most of our sporting teams have multiple training nights during the week and play competition games on Saturdays, usually these are at peak vehicle traffic movement times. · Our concern is that this ease of access is maintained. We wish to

submit that any future alterations to Club access on Tui Street take into consideration the impacts on Club facility users and do not detrimentally affect use and patronage of the Club through restricting or complicating access. Population and housing growth will see more people living closer to The Club facilities so allowing some practical pedestrian or cycle access to training and game day activities for these people living in the very immediate area. But the nature of children's rugby union and touch rugby is that the players ages range from as young as three years old and into teenage years, these young people require the assistance and security of guardians. The guardians, usually parents or grandparents, need to bring the children and the team equipment to The Club on multiple occasions during the week, in all weathers and in daylight and darkness. Hence vehicle access and parking is vital. As with all sports those involved come from the wider community, particularly with rugby union there are weight, age and gender restrictions that mean players (children and adult) need to travel to clubs that can provide the appropriate team to play for. This means access needs to be guaranteed to club facilities for these people who will need to travel by motor vehicle or public transport. Winter sports like rugby union mean trainings are at night under lights and often in the rain and winter cold. It is very difficult and often detrimental to one's health to finish training wet and very dirty then have to cool down walking home or on public transport - this is why many parents and adult players travel in cars, warmer/safer cool down and muddy/dirty clothes and sports boots can be accommodated. So again easy and safe motor vehicle access to The Club is essential and must be protected. . Inter club competitions in all senior and most junior grades require visiting teams to come to our Drury sports ground. They need to be able to easily access the facilities area and be able to park. A typical senior rugby union team will have 23 players, at least five in the management team and many spectators. A visiting team will be of the same size and the players will often be coming from multiple locations in many vehicles. Multiple games may be played on the same day or at the same/overlapping times. For touch rugby, competition is generally at night and as many as 30 teams of 12 people each plus spectators may be attending at the same time. So a large volume of people and vehicles will need to be accommodated. Easy access and parking are essential - without this the Drury Club could potentially loose members to other clubs that provide easier access and parking. This is not an acceptable outcome for youth and senior sports participation in the Drury area. • The Drury Rugby Club shares vehicle access and parking with both the Drury Hall and Drury Library. Often there are events happening at all three facilities at the same time, so generating a large number of people and vehicles that require access at the same time. Currently this access and parking works to an acceptable standard. We submit that this level or an improved level needs to be maintained if there are changes in the future to Tui Street access. . The current 2021 facilities, access and parking work well for Drury Club members and visitors, we submit that this level or an improved level of access be provided in any changes to the Tui Street Drury area as a result of the roading infrastructure changes. We are concerned that changing the Tui Street access from Waihoehoe Road to Great South Road will have a detrimental impact on ease of access to the Club and as a result Club patronage may decline and as such the health (due to lack of sports participation) of the Drury community will be adversely affected. We request that our organisation, the Drury and Districts Rugby Football and Recreation Club, has the opportunity to be heard in the submission process and that the needs of this existing use community facility are held at the highest priority when potential roading and other transport infrastructure changes are being considered. We oppose the NoR based on lack of clarity provided on Tui Street access and removal/reduction of parking area as a result of roading changes. Contact can be made with: Andrew Wickers, Club Senior President, Ph 0274917815, and rew@alchemyhealth.co.nz or with Rod Cunningham, Ph 0226990744, rodcunninghamnz@gmail.com

I or we seek the following recommendation or decision from Auckland Council: We seek a decision that improves the access and provision of parking in Tui Street Drury and clearly defines how north and south bound access will be provided to Tui Street. Continued and improved access to our Clubs facilities in 10 Tui Street Drury. Also that the proposed roading changes do not impact on the number of spaces and ease of vehicle parking for the Club. That changes to entry (Waihoehoe Rd v Great South Road) onto Tui Street do not adversely impact access to the Club for members and visitors. That proposed left hand turn only access to and from Tui street has sufficient practical provisions for north bound access as well - what provision is made for north bound visitors (coming from the south) to turn around and gain access to Tui Street on Great South Road - this appears to be unclear in the provided material. There must be adequate and practical provision for this access.

Submission date: 21 May 2021

# Attend a hearing

Do you wish to be heard in support of your submission? Yes

Would you consider presenting a joint case at a hearing if others have made a similar submission? Yes

# Declaration

I accept and agree that:

- by taking part in this public submission process that my submission (including personal details, names and addresses) will be made public,
- I or we must serve a copy of the submission on the person who gave the notice of requirement as soon as reasonably practicable after submitting to Auckland Council.

The following customer has submitted a Notice of Requirement online submission.

#### **Contact details**

Full name of submitter: Jessie Annamay Barriball

Organisation name:

Full name of your agent:

Email address: jessiebb55@gmail.com

Contact phone number: 0274755797

Postal address: 160 Karaka Road. RD2. Drury Auckland 2578

#### Submission details

Name of requiring authority: Auckland Transport

The designation or alteration: Drury Arterials Network: Jesmond to Waihoehoe West FTN Upgrade (Auckland Transport)

The specific provisions that my submission relates to are: Is not touching our land/Tangipahoa whenua at all. I know more expensive for you & absolutely priceless for our whanau.

Do you support or oppose the Notice of Requirement? I or we oppose the Notice of Requirement.

The reason for my or our views are: 3 families will loose their papa kianga & Tangipahoa whenua. Dangerous for our moko by taking it.

I or we seek the following recommendation or decision from Auckland Council: We have placental from our mokos buried on our land. This is not to be uplifted. We want our complete property to be left as is.

Submission date: 21 May 2021

#### Attend a hearing

Do you wish to be heard in support of your submission? Yes

Would you consider presenting a joint case at a hearing if others have made a similar submission? Yes

#### Declaration

I accept and agree that:

- by taking part in this public submission process that my submission (including personal details, names and addresses) will be made public,
- I or we must serve a copy of the submission on the person who gave the notice of requirement as soon as reasonably practicable after submitting to Auckland Council.

**IN THE MATTER** of the Resource Management Act 1991 ("RMA" or "the Act")

AND

IN THE MATTER of a submission to the AUCKLAND COUNCIL by KARAKA AND DRURY LIMITED in respect of NOTICE OF REQUIREMENT D2: JESMOND TO WAIHOEHOE WEST FREQUENT TRANSIT NETWORK UPGRADE by AUCKLAND TRANSPORT, being part of the DRURY ARTERIAL NETWORK

## SUBMISSION OF KARAKA AND DRURY LIMITED ON NOTICE OF REQUIREMENT D2: JESMOND TO WAIHOEHOE WEST FREQUENT TRANSIT NETWORK UPGRADE

TO: Planning Technician Auckland Council Level 24, 135 Albert Street Private Bag 92300 Auckland 1142

# Introduction

- This submission is made by Karaka and Drury Limited ("KDL" or "the Submitter") on Notice of Requirement D2: Jesmond to Waihoehoe West Frequent Transit Network ("FTN") Upgrade ("NoR D2"). A similar submission has been lodged by KDL in respect of Notice of Requirement D1: Alteration to Designation 6707 State Highway 22 Upgrade ("NoR D1").
- NoRs D1 and D2 were lodged on 28 January 2021 by Waka Kotahi and Auckland Transport respectively, as part of the package of Drury Arterial Network NoRs. In summary:
  - (a) NoR D1 seeks to widen the existing State Highway 22 from the Drury Interchange to Oira Creek, to a four-lane urban arterial with separated active transport facilities. It also includes installing signals at the Jesmond Road/State Highway 22 intersection.
  - (b) NoR D2 seeks to upgrade and widen Jesmond Road, Bremner Road, Norrie Road and Waihoehoe Road West, to a four-lane FTN Arterial with separated active transport facilities.
- 3. KDL's position in relation to both NoRs is the same, as follows:
  - (a) KDL generally supports both NoR D1 and NoR D2, subject to:
    - Such amendments as KDL considers are necessary to ensure that the NoRs adequately facilitate and provide for all transport infrastructure (in particular, intersections) and land use patterns as shown in the Drury Opaheke Structure Plan ("DOSP"); and

- (ii) Ensuring that any further amendments that are recommended be made to the NoRs do not adversely affect the planned (and consented) development already underway in Drury West.
- (b) KDL accordingly requests that Auckland Council ("the Council") recommend that both NoR D1 and NoR D2 be approved as notified, subject to the following:
  - (i) Such amendments as necessary to address KDL's concerns regarding consistency with the DOSP; and
  - (ii) Where any further amendments are recommended to address issues raised by other submitters, those amendments do not in any way impact on, impede or preclude the quality and timing of outcomes that KDL seeks to achieve for Drury West.
- 4. KDL is not a trade competitor for the purposes of section 308B of the Resource Management Act 1991 ("RMA").
- 5. This submission relates to NoR D2 in its entirety.

# Context – KDL and MADE – the Auranga Development in Drury West

- 6. KDL is a related company of MADE Group Limited ("MADE"), which company has put in place the policy and planning framework that is enabling the development of a significant urban community, Auranga, in Drury West.
- 7. The first two stages of the Auranga Development have been authorised as follows:
  - (a) Drury Precinct 1 (Auranga A) via Plan Variation 15 ("PV15") to the then proposed Auckland Unitary Plan ("AUP"), which rezoned an area of approximately 84.6ha in Bremner Road, Drury, from Future Urban to a mix of Mixed Housing Suburban, Mixed Housing Urban, Terraced Housing and Apartment Building and Local Centre zones to facilitate residential development.
  - (b) Drury Precinct Expansion (Auranga B1) via Plan Change 6 ("PC6") to the AUP, which rezoned approximately 83ha of land in Drury West to the immediate west of Auranga A, known as Auranga B1, from Future Urban to a mix of Mixed Housing Suburban and Mixed Housing Urban to facilitate and support residential development on that land.
- 8. KDL has now applied for a further private plan change to authorise the next stage of the Auranga Development, Auranga B2, via Plan Change 51 ("PC51") to the AUP. PC51 has been set down for hearing in September 2021, and seeks to rezone 33.65 ha of land in Drury West from Future Urban Zone to 15.29 ha of Business: Town Centre zone, 13.75 ha of Residential: Terrace Housing and Apartment Buildings zone, and 4.61 ha of Residential: Mixed Housing Urban zone, and to introduce a new precinct.
- 9. Significant progress has already been made on the first two stages of the Auranga Development. At least 100 houses have already been built and are now occupied, with an additional 800 lots/houses consented and currently under construction. Overall, there is a community of 2,650 houses planned for the Drury 1 Precinct (and eventually approximately 6,000 to 8,000 houses in Drury West), whose needs must be catered for.
- 10. The provision of appropriate and sufficient infrastructure (such as is proposed by NoR D2) is therefore critical to KDL being able to progress its proposed development and ensure that it delivers a high quality and well connected urban community with sufficient transportation options and access. Further, such infrastructure should be provided in a way that facilitates, and is consistent with, development anticipated by the DOSP.

# **Reasons for KDL's submission**

- 11. KDL generally supports NoR D2, subject to such amendments as are required to address KDL's concerns regarding consistency with (and facilitation of) the DOSP.
- 12. In light (and without limiting the generality) of the issues outlined above, the general reasons for KDL's position is that as notified and subject to satisfying the concerns of KDL, the NoR:
  - (a) Appropriately gives effect to or has regard to all applicable higher order planning instruments;
  - (b) Has adequately considered alternative sites, routes and methods for undertaking the proposed works;
  - (c) Is reasonably necessary for achieving Auckland Transport's objectives for the proposed works;
  - (d) Promotes the sustainable management of natural and physical resources and is not contrary to Part 2 of the RMA, to the extent that it would:
    - (i) Ensure that any potential adverse effects are appropriately addressed;
    - (ii) Enable the social, economic and cultural well-being of the community in the Auckland Region; and
    - (iii) Meet the reasonably foreseeable needs of future generations; and
  - (e) Would enable quality planning outcomes to be achieved for Drury-Opaheke and Drury West in particular.

# **Relief sought**

- 13. For the foregoing reasons, KDL seeks the following outcome in relation to NoR D2:
  - (a) That the Council recommend that NoR D2 be approved as notified, subject to such amendments as are necessary to address KDL's concerns as outlined above; and
  - (b) That the Council only recommend any further amendments be made to NoR D2, where those amendments would not in any way impact on, impede or preclude:
    - (i) The quality of planning outcomes that KDL seeks to achieve for Drury West; or
    - (ii) The timing in which those outcomes are delivered.
- 14. KDL wishes to be heard in support of its submission.



15. If others make a similar submission, KDL will consider presenting a joint case with them at a hearing.

**KARAKA AND DRURY LIMITED,** by its solicitors and duly authorised agents, Berry Simons

Handrens

S J Berry / H C Andrews Date: 21 May 2021

Karaka and Drury Limited's address for service in respect of this submission is as follows:

Karaka and Drury Limited C/- Berry Simons PO Box 3144 Auckland 1140

T: (09) 909 7316 E: <u>helen@berrysimons.co.nz</u> The following customer has submitted a Notice of Requirement online submission.

# **Contact details**

Full name of submitter: Bruce Harnett

Organisation name: Harnett orchards Itd

Full name of your agent:

Email address: <u>bharnett839@gmail.com</u>

Contact phone number: 027 2790597

Postal address: 64 Jesmond rd RD2 Drury Auckland 2578

# **Submission details**

Name of requiring authority: Auckland Transport

The designation or alteration: Drury Arterials Network: Jesmond to Waihoehoe West FTN Upgrade (Auckland Transport)

The specific provisions that my submission relates to are:

Do you support or oppose the Notice of Requirement? I or we are neutral to the Notice of Requirement.

The reason for my or our views are:

The effects on our property are extensive. Disruption and costs to the existing businesses , cafe and garden center and three dwelling. Access to the property , both during the construction and how the access is planned for for future use . Protection of the mature trees next to construction site . Security of the property with boundary disrupted . Storm water Management, Electric power supply, gas and telephone service disruption. Future plan for services including storm and waste water . Compensation , for loss of amenity, land purchase or lease , incurred costs and disruption. We attended an appointment at a public information day and where given very Basic Information on the future road . At this time we offered to discuss the routings of bike and pedestrian access through existing mature trees . We where told all options where possible and that the expected time that the Notice of requirement to be submitted would be November/ December 2020 . The points above where raised and we where told that discussions with directly effected landowners would be part of the planning process and that we would be contacted to work through the issues . We are surprised and disappointed that we have had no further contact , email or letter . We accept that the road is required , we wish to work with the planners to meet best practice outcomes . As we have had none of the questions above discussed , answered or agreed we must take a neutral position .

I or we seek the following recommendation or decision from Auckland Council: It is not possible to supply precise details for conditions sought when we have had no information or contact except a map , 20 days before the Notice of required submission is closed . We ask that the above questions and queries be answered .

Submission date: 21 May 2021

# Attend a hearing

Do you wish to be heard in support of your submission? Yes

Would you consider presenting a joint case at a hearing if others have made a similar submission? Yes

# Declaration

I accept and agree that:

- by taking part in this public submission process that my submission (including personal details, names and addresses) will be made public,
- I or we must serve a copy of the submission on the person who gave the notice of requirement as soon as reasonably practicable after submitting to Auckland Council.

Submission to NOR D2 in relation to 201 Jesmond Rd, Drury, from Katherine de Courcy, Greg Smith, Robert Smith

We make four points in this submission and two corrections to the documentation supplied:

1. Aroha Cottage Historic Heritage Extent of Place (HHEP)

We do not consider that the extent of place is in fact extensive enough relative to the changes for the general area which will be facilitated by the new road designation. There will be a new demographic in Jesmond Rd and this will necessitate changes to how we manage the property. In short, Aroha Cottage will need a caretaker's house nearby. This needs to be constructed within the HHEP. The present area does not make this feasible.

2. Access to Jesmond Rd

Following on from the above any new dwelling within the HHEP must be allowed to access Jesmond Rd. As it stands it is only the historic Aroha Cottage which has this guarantee of access. We have been told that other new builds will not have this right. This needs to be rectified and a caretaker access provided for. Aroha Cottage itself is not a habitable dwelling as has been noted in our discussions with Supporting Growth.

3. Historic Inventory

Further to our concerns about the HHEP, the current extent of place does not include the lavatory and septic tank system of Aroha Cottage. This is a separate building and an integral part of the complex. Apart from any practical reasons the lavatory building was the original Bombay Post Office which was brought to the site, like the Cottage itself, and repurposed for its current use. It make no sense to separate it from the house it serves. If we had been consulted about the HHEP then we would have put this right in the first instance. Including it in the HHEP will require the line of the designation to be redrawn.

4. Northern driveway onto the property.

We would also note that the driveway on the northern boundary of the property is currently used as access to the Cottage as well as the house on the property. It should also be included in the HHEP.

5. Length of designation

The 15 year provision for the life of the designation is too long. Plan change 61 immediately opposite our property will happen soon. Likewise Auranga already comes up to our northern boundary. A major piece of infrastructure like this upgrade to Jesmond Rd should be done before any more development occurs. Giving the designation 15 years is

simply promulgating unliveable chaos. Auckland Council needs some strong dictate to get the road done first and this is what a short designation would provide while giving more

clarity and certainty to landowners

Corrections to the supporting documents

- existing culvert at CH 3950 is not in the correct location. Culvert at CH3160 is not in front of Aroha Cottage as the report describes.
- p64 of the Assessment of Effects on Historic Heritage. The report states that Aroha Cottage has been relocated twice. This is incorrect. The original structure was built at 43 Great South Road and was four terraced dwellings. Two of the dwellings were moved from the original site and the remaining two (which are now Aroha Cottage) remained on site until they were relocated to 201 Jesmond Road. Aroha Cottage was only relocated once.

We wish to speak in support of our submission

Katherine de Courcy 021 233 0963 / 09 5242926 20 Halifax Ave, Auckland 1051 kdecourcy@orcon.net.nz

# FORM 21

# **RESOURCE MANAGEMENT ACT 1991**

# Submission on publicly notified requirement for designation of land for Drury Arterials Network: Jesmond to Waihoehoe West FTN Upgrade (Auckland Transport)

Sections 168A, 169, 181, 189A, 190, and 192(f), Resource Management Act 1991

To: Auckland Council – Attn: Planning Technician

Auckland Council

Level 24, 135 Albert Street

Private Bag 92300

AUCKLAND 1142

unitaryplan@aucklandcouncil.govt.nz

Mrs Josephine Kleinsman (**"Kleinsman"**), c/- the address for service set out below make the following submission in response to a notice of requirement (NOR) for the designation of land for the Drury Arterials Network: Jesmond to Waihoehoe West FTN Upgrade (**"FTN Upgrade"**) in Drury lodged with Auckland Council by Auckland Transport (**"AT"**).

- 1. The Submitter Kleinsman will be directly affected by the NOR as the owner of 112 Waihoehoe Road, Drury. Part of this property is identified in and subject to the NOR.
- 2. The Submitter has owned the land for over 35 years and used the property as the family residence.
- 3. The Submitter is not a trade competitor for the purposes of Section 308B of the Resource Management Act 1991 ("**RMA**")
- 4. The Submitter opposes the NOR.
- 5. The Submitter opposes the NOR for the reasons set out below:

# Extent of Designation

a. The Indicative Plans included with the NOR identify the extent of the proposed designation in accordance with the legend shown below

LEGEND GENERAL		LEGEND	STORMWATER I	EGEND EX	STING UTILITIES
CONTROL LINE AND CHAINAGE     EXISTING PROPERTY BOUNDARY     EXISTING DESIGNATION BOUNDARY     PROPOSED DESIGNATION BOUNDARY     PROPOSED ROAD CORRIDOR     PROPOSED FOOTPATH     PROPOSED FOOTPATH     PROPOSED FUSH MEDIAN,     RAISED MEDIAN & TRAFFIC ISLAND     PROPOSED BERM     CUIT BATTER     CUIT BATTER	RAIL TRACK ROPOSED RETAINING WALL ACTIVE MODE CROSSING NISTORIC HERITAGE TERRESTRIAL SIGNIFICANT SCOLOGICAL AREA MARINE SIGNIFICANT SCOLOGICAL AREA 400 YR FLOOD PLAIN PRECINCT		PROPOSED WETLAND PROPOSED CULVERT (SUBJE TO RESOURCE CONSENT) PROPOSED NEADWALL PROPOSED NEADWALL PROPOSED SW PIPE INDICATIVE FLOW DIRECTION PROPOSED SWALE PROPOSED DIVERSION DRAIN PROPOSED OVERLAND FLOW PROPOSED DRAIN CHANNEL EXISTING CULVERT EXISTING SW PIPE EXISTING OVERLAND FLOW P	- OH	FIRST GAS TRANSMISSION LINES WATERCARE (MAIN) TRANSPOWER OVERHEAD LINES COUNTIES POWER LOW VOLTAGE CABLE COUNTIES POWER MEDIUM VOLTAGE CABLE OUNTIES POWER HIGH VOLTAGE CABLE WASTEWATER (MAIN) SPARK FIBRE OPTIC

- b. The legend describes the Existing Designation Boundary (being what is understood to be the boundary edge of the proposed road) where the designation is not yet established. The legend then describes the Proposed Designation Boundary
- c. There is no clear guidance on the intended use of the residual land between the lines identified above. The extent of this land is identified in **Appendix 1**.

# Road Alignment

- d. The NOR documentation proposes the widening of Waihoehoe Road to all on the northern side only. The reporting advises the sole reasoning for this decision is the replacement of the Waihoehoe Bridge over the ("NIMT") and the reconstruction of this bridge would be easier to facilitate if built in two stages and minimise disruption.
- e. This ignores other construction methods that could be utilised
- f. If Waihoehoe Road was widened equally on both sides, the intersection of Norrie Road, Great South Road and Waihoehoe Road then the orientation of the Norrie Road junction with Great South Road would ease and be more balanced. The further south the road widening is move the more this orientation would improve.
- g. The anticipated life for the new bridge would be in the order of at least 100 years and at construction period of 12 to 18 months in that context is minor.
- h. This ignores the steady stream of proposed roading upgrades in and around Drury over an extended 10 to 20 year period as the proposed plan changes if approved are implemented.

# Road Widening to Benefit Land South of Waihoehoe Road

i. The NOR makes provision for the connection to Kath Henry Lane and how this is expected to tie in with the future arterial. As shown on the plan attached as **Appendix 2.** 

- j. However the design extent of this work beginning at Chainage 120 and extending to Chainage 400 providing for flush medians, a right turn lane for turning south and nothing to the north indicates this provision is for the benefit of the Proposed Private Plan Change 48 area to the south of Waihoehoe Road
- 6. The Submitter seeks the following relief:
  - a. That the NOR be refused unless conditions are imposed which:
    - i. Remove from the Designation the surplus land shown in Appendix 1 so that the owner only provides for temporary occupation at the time of construction and retains the land on completion of the road construction.
    - ii. Move the boundary of the proposed designation south such the land required for the functioning of the road is taken equally from both sides of the existing road reserve.
    - iii. Where land is required for the benefit of roads to services PPC48 then that area should be required to provide.
  - b. Other such orders, relief or other consequential amendments as are considered appropriate or necessary to address the Submitter's objections.
- 7. The Submitter wishes to be heard in support of this submission. If other parties make similar submissions, the Submitter would consider presenting a joint case with them at any hearing.

Dated this 21<sup>st</sup> day of May 2021


Mrs Josephine Kleinsman

Aferti

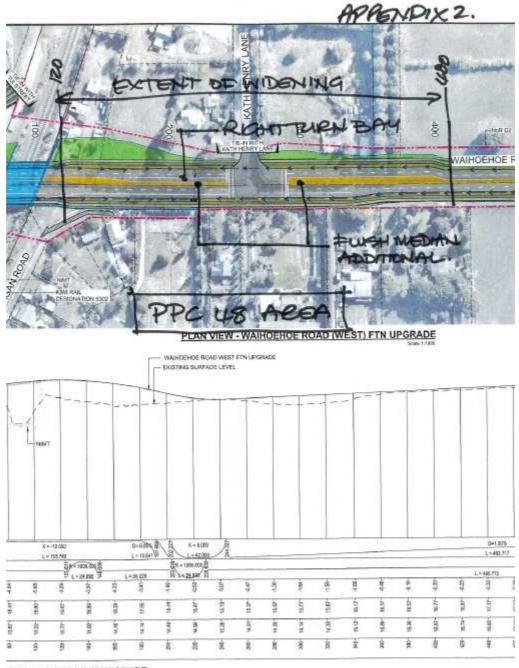
By Nigel Hosken on behalf of Josephine Kleinsman

Address for Service: The offices of Hosken & Associates Limited, 99 Gloria Avenue, Te Atatu Peninsula, Auckland 0610, Tel 09 834 2571, Mob 0274 770 773, E-mail <u>nigel@hosken.co.nz</u>

# Appendix 1



# Appendix 2



E ROAD (WEST) FTN UPGRADE

SUPERIO DANA DE DANAGOROS	6.38000 2.00.1000	1411210	A TE TUPU NGĂTAHI	Ø	WAKA KOTAHI	SUPPORTING GROW DRURY-WAIHOEHOE ROAD (W
CESE CENIRI	8.901940	Distanti	Supporting Growth			PLAN AND LONGITUDINAL SE
SPT OCUM NAVEW	Allehts	18,12,228				
APTICIO:	APPTOID & MALERI 27.9 (2021	A			SHEET 1 OF 2	



# SUBMISSION ON NOR PROJECT D2 JESMOND TO WAIHOEHOE WEST FTN UPGRADE (AUCKLAND TRANSPORT) KĀINGA ORA HOMES AND COMMUNITIES

TO: Auckland Council
 Private Bag 92300
 Victoria Street West
 Auckland 1010
 Submission via email: unitaryplan@aucklandcouncil.govt.nz

**KĀINGA ORA HOMES AND COMMUNITIES** ("**Kāinga Ora**") at the address for service set out below makes the following submission on Project D2 – Jesmond to Waihoehoe West FTN Upgrade (Auckland Transport).

# Background

- Kāinga Ora was established in 2019 under the Kāinga Ora-Homes and Communities Act 2019. Kāinga Ora consolidates Housing New Zealand Corporation, HLC (2017) Ltd and parts of the KiwiBuild Unit. Under the Crown Entities Act 2004, Kāinga Ora is listed as a Crown entity and is required to give effect to Government policies.
- 2. Kāinga Ora is now the Government's delivery entity for housing and urban development. Kāinga Ora will therefore work across the entire housing spectrum to build complete, diverse communities that enable New Zealanders from all backgrounds to have similar opportunities in life. As a result, Kāinga Ora has two core roles:
  - (a) being a world class public housing landlord; and
  - (b) leading and co-ordinating urban development projects.
- 3. Kāinga Ora's statutory objective requires it to contribute to sustainable, inclusive, and thriving communities that:
  - (a) provide people with good quality, affordable housing choices that meet diverse needs; and
  - (b) support good access to jobs, amenities and services; and

4. Kāinga Ora is focused on delivering quality urban developments by accelerating the availability of build-ready land, and building a mix of housing including public housing, affordable housing, homes for first home buyers, and market housing of different types, sizes and tenures.

(C)

- 5. The public housing portfolio managed by Kāinga Ora in Auckland comprises approximately 29,500 dwellings<sup>1</sup>. Auckland is a priority to reconfigure and grow Kāinga Ora's housing stock to provide efficient and effective public and affordable housing that is aligned with current and future residential demand in the area, and the country as a whole.
- 6. Kāinga Ora has a shared interest in the community as a key stakeholder, alongside local authorities. Kāinga Ora's interests lie in the provision of public housing to persons who are unable to be sustainably housed in private sector accommodation, and in leading and co-ordinating residential and urban development projects. Kāinga Ora works with local authorities to ensure that appropriate services and infrastructure are delivered for its developments.
- 7. In addition to its role as a public housing provider, Kāinga Ora also has a significant role as a landowner, landlord, rate payer and developer of residential housing. Strong relationships between local authorities and central government are key to delivering government's priorities on increasing housing supply.
- 8. Policy decisions made at both central and local government level have impacts on housing affordability. The challenge of providing affordable housing will require close collaboration between central and local government to address planning and governance issues to reduce the cost of construction, land supply constraints, infrastructure provisions and capacity as well as an improved urban environment.
- 9. Kāinga Ora is interested in all issues that may affect the supply and affordability of housing. These include the provision of services and infrastructure and how this may impact on Kāinga Ora existing and planned housing, community development and Community Group Housing ("CGH") suppliers.

<sup>&</sup>lt;sup>1</sup> As of March 2021; https://kaingaora.govt.nz/publications/housing-statistics/

- 10. In addition to the above, Kāinga Ora will play a greater role in urban development in New Zealand. The legislative functions of Kāinga Ora, as outlined in the Kāinga Ora Act, illustrate this broad mandate and outline two key roles of Kāinga Ora in that regard:
  - a) initiating, facilitating and/or undertaking development not just for itself, but in partnership or on behalf of others; and
  - b) providing a leadership or coordination role more generally.
- 11. Notably, Kāinga Ora's statutory functions in relation to urban development extend beyond the development of housing (which includes public housing, affordable housing, homes for first time buyers, and market housing) to the development and renewal of urban environments, as well as the development of related commercial, industrial, community, or other amenities, infrastructure, facilities, services or works.

# Scope of Submission

12. The submission relates to the Notice of Requirement ("**NoR**") - Jesmond to Waihoehoe West FTN Upgrade (Project D2) in its entirety.

# The Submission is:

- 13. Kāinga Ora supports the NoR in part, which seeks to establish a new designation to upgrade Jesmond Road and Waihoehoe Road West to a four lane Frequent Transit Network arterial with active transport facilities (Project D2). This is subject to Kāinga Ora's relief being granted and matters raised in its submission being addressed.
- 14. In particular, but without limiting the generality of the above:
- a) Kāinga Ora supports in part the proposed NoR Project D2. The NoR's are critical to the delivery of transportation infrastructure that is necessary to give effect to the Drury Ōpāheke Structure Plan, but also to support the live zoning sought by the various parties of the Drury Plan Change applications.
- b) Kāinga Ora considers the designation processes are appropriate due to their regional significance and the ability of the designation process to avoid unreasonable delay and the relatively certainty it will provide from a regulatory perspective in the wider context of infrastructure delivery in Drury.

- c) Kāinga Ora generally supports the proposed conditions of the designation and the use of the mechanisms outlined to avoid, remedy, or mitigate potential adverse effects, including but not limited to: Stakeholder and Communication Management Plans (SCMP), Construction Traffic Management Plan (CTMP), Cultural Advisory Report, Cultural Monitoring Plan, Heritage and Archaeological Management Plan (HAMP), Urban and Landscape Design Management Plan (ULDMP), Pre-construction survey, Bird Management Plan (BMP), Tree Management Plan (TMP), Construction Environmental Management Plan (CEMP), Construction Noise and Vibration Management Plan (CNVMP), Construction Noise and Vibration Management Plan (CNVMP), Construction Noise and Vibration Management Plan (CNVMP), Construction Noise and Vibration Monitoring Schedule (CNVMS) and Network Utility Management Plan (NUMP).
- d) Kāinga Ora supports as-notified the use of the outlined mechanisms to regularly communicate with the community, stakeholders and land owners/occupiers during construction, including timeframes, including but not limited to: SCMP, CNVMP, CNVMS, CTMP, CEMP, S176(1)(b) RMA approval process.
- 15. Kāinga Ora supports selection of Option A (Widening to West) for the following reasons:
  - a. This option reduces the impact on Ministry of Education and Kāinga Ora owned land at 85 Jesmond Road, maintaining the area of land available at these sites for critical development (school and social housing).
  - b. This option reduces the impact on Te Aroha Cottage scheduled heritage site at 201 Jesmond Road, Drury.
  - c. This option reduces overall property impacts as there are less properties requiring full acquisition and less impact on access.
  - d. This option reduces the impact on urban zoned properties, which are more likely to be developed in the near future. Therefore, option A provides for greater development potential on sites with urban zoning already, allowing for greater intensification.
- 16. Notwithstanding the general support of Project D2, Kāinga Ora opposes in part the proposed spatial extent of the proposed designation boundary where the spatial extent of the designation exceeds the land required for the works. It is likely that urban development may commence adjacent to the proposed alteration to the designation before Project D2 is complete. The timing of urbanisation of the Drury Ōpāheke plan changes areas relative to the implementation of the Project is unconfirmed. Although

4

the designation would not preclude the continued use of any affected land, anyone (other than the requiring authority with an earlier designation) would be restricted from carrying out work on the designated land that would prevent or hinder the designated work without first obtaining the requiring authority's consent. Therefore, Kāinga Ora suggest that the extent of land required for construction purposes is confirmed by the requiring authority at this time, which should be limited to only the amount of land necessary for construction purposes.

- 17. Additionally, it is noted that in accordance with the definitions of the AUP, the front yard setback is "a line parallel to that front boundary, restriction or <u>designation</u>". Therefore, the front yard for sites adjoining the designation will set back from the designation extent and effect development on these sites. This may lead to unintended outcomes where cumulatively, large areas of land are inefficiently utilised for urban development as a result of the front yard application noted above.
- 18. The proposed alteration to the designation includes land required for temporary works. On completion of the works, the designation boundary will be reviewed and may be removed from any land not required for the on-going operation, maintenance, or mitigation of effects of the project. The removal of any land no longer required for the on-going operation, maintenance or mitigation of effects of the project, should be undertaken as soon as practicable to provide certainty to adjacent land owners. While Kāinga Ora generally supports this notion, it is sought that an indicative timeframe is incorporated into the designation conditions to provide better certainty to affected land owners as to when the requiring authority may seek to remove the designation from their land.
- 19. This has implications on potential development outcomes, as any redevelopment of sites adjoining the designation corridor may become significantly set back from the road frontage, leading to adverse urban design and streetscape outcomes.
- 20. The indicative designs do not appear to include frequent crossing points for pedestrians and/or cyclists across each arterial. Therefore, there is the potential for the proposed arterials to create a severance effect, which would negatively impact on future development of adjoining properties. Kāinga Ora recommend that the indicative design drawings are updated to confirm that access across the designated route is provided for. Otherwise, a condition should be included in the designation to the effect that pedestrian and cycling access be provided across the route to avoid severance of land on either side of the State Highway.

21. The indicative design drawings for D2 appear to propose steep slopes on either side of the road corridor as a result of battering slopes for construction purposes; resulting in a slope; up to a 1 in 3 gradient. This land is likely to be relinquished once the construction is complete. However, the steepness of the land is likely to result in adverse effects to adjoining property owners as it is too steep for safe vehicular access to the site. Adverse effects associated with potential stormwater runoff may also be exacerbated by a steep gradient. Kāinga Ora seek that any battered slopes on private property be left to a permitted gradient for safe and efficient vehicle access as per the Auckland Unitary Plan (Operative in Part) standards, before land is relinquished from the designation.

# **Relief Sought**

- 22. Kāinga Ora seeks the following decision from Auckland Council on NoR Project D2:
  - (a) That the spatial extent of the NoR is reviewed so it may be refined to minimise the extent of effected land, or methods are introduced to ensure that land set aside for construction staging does not compromise efficient land use development in the meantime. Only the area of land required for construction and infrastructure should be included in the NoR;
  - (b) That the preparation of the Urban and Landscape Design Management Plan (ULDMP) in future delivery stages that into account any land that will be used for temporary works and subsequently removed from the designation upon completion of construction works, so as to ensure an efficient land use outcome is achieved.
  - (c) That condition 3 (Designation Review) should include a timeframe on both
    - (i) When the extent of the designation will be reviewed; and
    - (ii) When the Requiring Authority will give notice to Auckland Council in accordance of section 182 of the RMA for the removal of those parts identified above

to provide certainty to adjacent land owners and to ensure that the designation is expeditiously removed, ensuring that land being developed adjacent to the designation is not required to apply a yard setback arbitrarily, which may result in inefficient land use and poor frontage outcomes.

- (d) That the gradient of land adjoining the road corridor should be reviewed and minimised to ensure:
  - safe pedestrian and vehicular access can be provided to the adjoining sites, following the completion of construction; and
  - (ii) no adverse effects associated with potential stormwater runoff from roads to adjoining sites.
- (e) For the avoidance of doubt, the applicant should be complying with the World Health Organisation's community noise standards report in relation to Operational Noise Limits. It is unclear as to whether the NZS noise standards incorporated into the proposed designation conditions comply with these limits.
- (f) The provision of suitable pedestrian and/or cyclist access across the proposed routes should be reviewed and included to avoid severance effects between land on either side of the State Highway.
- (g) Such further or other relief, or other consequential or other amendments, as are considered appropriate and necessary to address the concerns set out herein;
- (h) Any other alternative or consequential relief to give effect to this submission.
- 23. In the absence of the relief sought, Project D2:
  - (a) is contrary to the sustainable management of natural and physical resources and is otherwise inconsistent with Part 2 of the Act;
  - (b) will compromise development outcomes;
  - (c) will in those circumstances impact on the ability of people and communities to provide for their social, economic and cultural wellbeing.
- 24. Kāinga Ora does not consider it can gain an advantage in trade competition through this submission.
- 25. Kāinga Ora wishes to be heard in support of its submission.
- 26. If others make a similar submission, Kāinga Ora would be willing to consider presenting a joint case with them at hearing.


Dated this 21st day of May 2021

**Brendon Liggett** Manager – Development Planning Kāinga Ora Homes and Communities

# ADDRESSES FOR SERVICE:

Campbell Brown Planning Ltd	Kāinga Ora – Homes and Communities
PO Box 147001	PO Box 74598
Auckland	Greenlane, Auckland
Attention: Michael Campbell	Attention: Tammy Billman
Email: michael@campbellbrown.co.nz	Email: developmentplanning@hnzc.govt.nz





# FORM 21

# Submission on a requirement for a designation or an alteration to a designation subject to full or limited notification under Section 168A, 169, 181, 189A, 190 and 195A of the Resource Management Act 1991.

То:	Auckland Council
Name of submitter:	Ministry of Education ('the Ministry')
Address for service:	Private Bag 92644 Symonds Street Auckland 1150
Attention:	Emma Howie
Phone:	09 638 0264
Email:	Emma.Howie@education.govt.nz

# This is a submission on the Notice of Requirement D2: Jesmond to Waihoehoe West Frequent Transits Network as part of the Drury Arterial Network ('NoR D2').

#### Background

The Ministry is the Government's lead advisor on the New Zealand education system, shaping direction for education agencies and providers and contributing to the Government's goals for education. The Ministry assesses population changes, school roll fluctuations and other trends and challenges impacting on education provision, at all levels of the education network, to identify changing needs within the network so the Ministry can respond effectively.

The Ministry has responsibility for all education property owned by the Crown. This involves managing the existing property portfolio, upgrading and improving the portfolio, purchasing and constructing new property to meet increased demand, identifying and disposing of surplus State school sector property and managing teacher and caretaker housing. The Ministry is therefore a considerable stakeholder in terms of activities that may impact on existing and future educational facilities and assets in the Auckland region.

The Minister of Education ('the Minister') is a requiring authority in accordance with section 166 of the Resource Management Act (RMA). The Education and Training Act 2020 mandates the Minister to designate schools. Over the last four years the Minister has designated land or lodged NoRs for future primary and secondary schools (including those shown on Figure 1) in anticipation of the planned urban growth in this area.

As is shown in Figure 1, Drury West Primary School ("Ngākōroa School") is located at 41 Burberry Road, Drury (Designation 5062) and land for a proposed secondary school is located at 401, 281 and (in part) 341 Jesmond Road, Drury. The Minister lodged a Notice of Requirement for a new secondary school on Jesmond Road in March 2021.



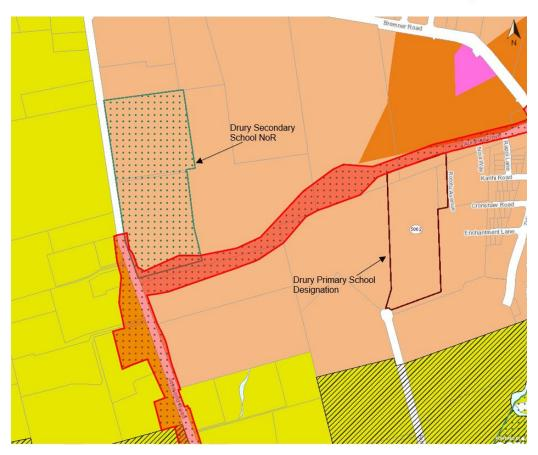


Figure 1: Ministry designation and NoR in relation to the Auckland Transport NoR (highlighted red) (Auckland Council Planning maps, May 2021).


Auckland Transport (AT) is a key stakeholder, as well as being a submitter, on both new school designations. As part of these submissions AT sought detailed conditions on the Minister's designation requiring extensive consultation be undertaken with AT and the outcomes of this be reported back to Council as part of the Outline Plan process.

As described in NoR D2, AT has been engaging with the Ministry regarding their new arterial network over the last three years. The Ministry paused the process for lodging a notice of requirement to designate land for a secondary school on Jesmond Road in 2019 in order to further engage with AT around an integrated solution for the alignment of a new arterial link. Auckland Council has acquired a portion of land from the secondary school site for road in order to accommodate the alignment of the new arterial that is the subject of this NoR which was lodged in January 2021 ('NoR D2').

A portion of NoR D2 overlaps with the Minister's NoR for a secondary school at Jesmond Road (as shown in Figure 1). The Ministry understands that the current overlap of the two NoRs relates to the need for AT to have temporary occupation of sufficient additional land for the construction of the road only and that the extent of the designation may be able to be reduced at the completion of the works; this was discussed with the Ministry prior to NoR D2 being lodged.

Page **95 2** 





Both AT and the Minister have important roles to play in establishing an integrated and well-planned community in Drury by planning for key pieces of future transportation and social infrastructure respectively.

#### The specific parts the Ministry's submission relates to are:

- In principle support for the project
- Uncertainty of timing of AT and Ministry projects
- The suite of conditions relating to managing the potential adverse effects on the construction and operation of the two schools that will be developed in the future adjacent to this arterial corridor.
- How adverse effects are managed, which will depend on whether the new arterial transport corridor
  proceeds ahead of the Ministry's construction of the primary school and/or a secondary school.
- Reducing the extent of NoR D2 which overlaps the Minister's NoR for a secondary school at Jesmond Road at the earliest opportunity.

#### The Ministry of Education's submission is:

In principle, the Ministry supports the NoR for a new arterial as it will assist with establishing a multi modal corridor between both schools and the village centre in the emerging Auranga subdivision and existing Drury Village farther to the east. In particular, the Ministry supports the proposed walking and cycling provisions discussed in the NoR documentation as this will provide safe pathways for cyclists and pedestrians to get to both schools.

Quality pedestrian and cycle connections to schools and through neighbourhoods have health and safety benefits for children and reduce traffic generation at pick up and drop off times. As a consequence of these works, and other subdivisions in the area, all future schools should be well serviced by safe and accessible pedestrian and cycling links.

The Ministry seeks assurance through the conditions that the designation of land adjacent to the Ministry's sites will include the provision of footpaths and cycle facilities and that these will be provided by Auckland Transport or others at the time of the road construction.

#### **Timing of works**


Given the uncertainty around the timing of the need for both educational and transportation upgrades, and the availability of funding, both AT and the Ministry have sought extended lapse periods on their designations. The proposed lapse period on the AT NoR is 15 years and for the Ministry NoR it is 10 years.

The Ministry is currently constructing Ngākōroa School and this is programmed to complete in 2022. As such, it will be built ahead of the new arterial road.

As a consequence, there are essentially two potential scenarios that a conditions framework for NoR D2 should address:

• Where AT constructs the arterial before the Ministry constructs the secondary school; or





• Where the Ministry has constructed both the primary and secondary schools before AT constructs the arterial.

Overall, the timing of all public works would benefit from a collaborative and integrated approach.

The NoR states that AT are committed to ongoing communications with the Ministry in regard to project timing. The Ministry also supports and encourages ongoing communication and engagement through the NoR and construction process to achieve a positive outcome for this new community. There will be opportunities to work together to achieve efficiencies in the construction works and to agree satisfactory mitigation measures if and where necessary. The conditions framework, as drafted, is not always clear on how this intent is reflected in obligations under the various management plans.

#### **Conditions Framework**

The support of the Ministry is conditional on a robust conditions framework being established to manage the potential adverse effects of the construction and operation of the road on the future use of land designated for education purposes.

Under the RMA, decision makers must have regard to the health and safety of people and communities. Furthermore, there is a duty to avoid, remedy or mitigate actual and potential adverse effects on the environment.

For the two scenarios set out above the Ministry considers the key adverse effects to be managed by way of conditions are:

- Addressing potential adverse construction and operational noise, vibration and traffic effects of the new arterial
- Avoiding undue restrictions by uplifting surplus designation from Ministry land once works are complete

# Designation boundary overlap – secondary school

The Ministry supports proposed condition 3 which states:

As soon as practicable following Completion of Construction the Requiring Authority shall:

(i) review the extent of the designation to identify any areas of designated land that it no longer requires for the ongoing operation, maintenance or mitigation of effects of the project; and

(ii) give notice to Auckland Council in accordance with section 182 of the RMA for the removal of those parts of the designation identified above.

#### Stakeholder engagement

The Ministry supports the establishment of a Stakeholder and Communication Management Plan (SCMP) under condition 15. The Ministry is concerned that the condition implies that there will be "communication" rather than "consultation or engagement" with directly affected and adjacent landowners.

However, it is anticipated that the wording of condition 7 would prevail:





Any management plan shall:

- (i) be prepared and implemented in accordance with the relevant management plan condition (refer to Conditions 8 to 27);
- (ii) ...
- (iii)
- (iv) summarise comments received from Mana Whenua <u>and other stakeholders</u> as required by the relevant management plan condition, along with a summary of where comments have:
   A. been incorporated; and
   B. where not incorporated where comments have
  - B. where not incorporated, the reasons why;

#### Urban and Landscape Design Management Plan (ULDMP)

The Ministry supports the inclusion of the requirement to prepare an ULDMP given the extensive corridor covered by this designation. Auckland Transport is a regular submitter on Ministry school designations seeking conditions around pedestrian and cycle connectivity in the wider environment, being land that the Minister and Ministry have no control over. Auckland Transport (and Auckland Council) can influence walking and cycling connectivity through the regulatory process and by way of conditions on designations and resource consents relating to land that they control. The Ministry supports development of an ULDMP seeking to enable integration of the project's permanent works into the surrounding landscape and urban context. As schools are key destinations for walking and cycling within a community, and the quality and location of such infrastructure can have a significant influence on reducing reliance on private motor vehicles, the Ministry recommends that engagement with schools and the Ministry be a requirement of the development of the concept plan for each stage of development as this will assist in improving overall outcomes for the community.

This could be achieved by including an additional provision to condition 10(a) such that the ULDMP shall include a summary of feedback from the Ministry of Education and all schools located within 800m of the works on the proposed walking and cycling facilities detailed in the concept plan.

#### Construction traffic effects on schools

As noted above, Ngākōroa School is likely to be operational in 2022. Therefore the construction of the new arterial road has the potential to result in adverse construction traffic effects on one or both of the Ministry's schools if they are established prior to the road upgrades.

These works have the potential to adversely affect the health and safety of staff, students and visitors to the two schools if the schools are operational before these works take place.

The Ministry supports proposed condition 18 which requires a Construction Traffic Management Plan (CTMP) to be submitted to Council for information ten working days prior to the Start of Construction for a Stage of Work. In particular the Ministry supports condition 18(iii) that the CTMP must include details of any non-working or non-movement hours to manage vehicular and pedestrian traffic near schools or to manage traffic congestion.





The Ministry requests that condition 18 be amended to require consultation with adjacent property owners as part of the preparation of the CTMP, which would then flow into a requirement for the outcome of this process to be reported to Council as part of the submission of the Outline Plan under condition 7.

#### **Construction Noise and vibration effects on schools**

The construction of the new arterial has the potential to result in adverse construction noise and vibration effects on the Ministry sites if these schools are established prior to the road upgrades.

As outlined in the Noise and Vibration Assessment, if operational, the new secondary school on Jesmond Road could experience construction noise up to 90 - 95 dB LAeq during drainage and pavement construction works operating in the closest position to the school along the designation boundary, without mitigation (the worst of the noise will last up to three days). Ngākōroa School may also experience noise effects during construction, given that the school boundary borders the road upgrades.

The Ministry supports proposed conditions 19, 20, 21 and 22 which require compliance with set criteria and, where these cannot be achieved, set out how noise and vibration will be managed, in consultation with the owners and occupiers of affected sites (condition 21(c)(vii) and (x) and condition 22(a)).

#### Operational noise and vibration effects on schools

The introduction of a new road adjacent to the Minister's NoR for a new secondary school has the potential to have long term adverse effects on the operation of the school.

The Ministry supports proposed operational traffic noise conditions 29 to 42. These will be particularly relevant where the school(s) are operational before the new road is constructed.

#### **Recommendation sought**

The Ministry supports the NOR subject to the imposition of conditions that will avoid, remedy and mitigate the adverse construction and operational effect of the new arterial road on the two designated school sites.

The Ministry wishes to engage and collaborate with AT on the formation and timing of infrastructure in this area. Further engagement will enable resolution of the current proposed designation overlap at the Drury Secondary School site and result in superior outcomes for the community.

In order to achieve this outcome and to resolve the matters raised above, the Ministry requests the following:

- The extent of the designation overlapping the secondary school site should be rolled back post-construction of the road in this area at the earliest opportunity (as per condition 3).
- Consequential changes to the construction traffic condition (condition 18) and stakeholder and communication management plan (condition 15) if condition 7 does not prevail. This is to ensure there is an engagement process (rather than communication) with affected landowners, to provide opportunities to input into the management of localised effects during construction.
- Support the Construction Traffic and Noise and Vibration Management Plans
- Support the management of operational noise and vibration
- That access to the Ministry properties is provided at all times during the construction period.





The Ministry wishes to be heard in support of its submission.

Jamie Swan

Planner – Beca Ltd

(Consultant to the Ministry of Education)

Date: 21 May 2021

The following customer has submitted a Notice of Requirement online submission.

#### **Contact details**

Full name of submitter: Susan Andrews

Organisation name: Heritage New Zealand Pouhere Taonga

Full name of your agent:

Email address: sandrews@heritage.org.nz

Contact phone number: 09 302 9920

Postal address:

#### Submission details

Name of requiring authority: Auckland Transport

The designation or alteration: Drury Arterials Network: Jesmond to Waihoehoe West FTN Upgrade (Auckland Transport)

The specific provisions that my submission relates to are: Please see attached submission.

Do you support or oppose the Notice of Requirement? I or we support the Notice of Requirement.

The reason for my or our views are: Please see attached submission.

I or we seek the following recommendation or decision from Auckland Council: Please see attached submission.

Submission date: 21 May 2021

Supporting documents HNZPT Submission - NoR D2 - (Jesmond to Waihoehoe West) - 21 05 21.pdf

#### Attend a hearing

Do you wish to be heard in support of your submission? Yes

Would you consider presenting a joint case at a hearing if others have made a similar submission? Yes

#### Declaration

I accept and agree that:

- by taking part in this public submission process that my submission (including personal details, names and addresses) will be made public,
- I or we must serve a copy of the submission on the person who gave the notice of

HERITAGE NEW ZEALAND

POUHERE TAONGA



21<sup>st</sup> May 2021

Auckland Council Private Bag 92300 Auckland 1142

Dear Sir or Madam

# SUBMISSION OF HERITAGE NEW ZEALAND POUHERE TAONGA TO NOTICE OF REQUIREMENT TO DESIGNATE LAND

To: Auckland Council

Name of submitter: Heritage New Zealand Pouhere Taonga

- 1. This is a submission on a notice of requirement from Auckland Transport for a new designation:
  - To upgrade Jesmond Road and Waihoehoe Road West to a four lane Frequent Transit Network arterial with active transport facilities.
- 2. The specific parts of the application that this Heritage New Zealand submission relates to are:
  - The entire proposal and its effects on historic heritage and Māori cultural values.
- 3. Heritage New Zealand submission is:
  - Heritage New Zealand supports the proposal with amendments.
- 4. The reasons for Heritage New Zealand's position are as follows:
  - Heritage New Zealand Pouhere Taonga (formerly New Zealand Historic Places Trust) is an autonomous Crown Entity with statutory responsibility under the Heritage New Zealand Pouhere Taonga Act 2014 (HNZPTA) for the identification, protection, preservation and conservation of New Zealand's historical and cultural heritage. Heritage New Zealand is New Zealand's lead agency for heritage protection.
  - Heritage New Zealand supports the proposed Heritage and Archaeology Management Plan (HAMP) condition for the designation to undertake further desktop and field research to inform detailed design before construction commences; to confirm methods for identification and assessment of historic heritage and potential historic heritage sites; and to help determine the appropriate forms of mitigation such as interpretation within the designation, including setting out HNZPTA authority requirements.
  - Heritage New Zealand supports the proposed condition for the designation requiring identification via the HAMP of methods to protect or minimise damage to St Johns Anglican Church and Cemetery during project works following the advice of a specialist heritage conservator.

- Heritage New Zealand supports the proposed condition for the designation which specifies further archaeological research including via non-invasive techniques or exploratory investigation (under section 56 of the HNZPTA) to clarify archaeological extents of the Runciman's Homestead site, to inform detailed construction design and ensure laydown areas avoid the historic heritage site if possible.
- Heritage New Zealand supports the proposed condition requiring that a built heritage assessment is completed of the Former Drury Creamery and Casein Factory to further determine the historic heritage significance and current condition of the building.

In accordance with recommendations in the Assessment of Effects on Historic Heritage, as part of mitigating historic heritage impacts of the project overall, Heritage New Zealand supports relocation of the factory on the property if following assessment, it is found to have sufficient (as opposed to significant) heritage values in the first instance, and should its condition permits, or otherwise to an appropriate location elsewhere in Drury prior to the commencement of works.

Should relocation not be achievable, Heritage New Zealand supports the proposal for a suitably qualified and experienced buildings archaeologist to undertake archaeological deconstruction of the building and to archaeologically record and further investigate the building. The appropriate reuse of materials of heritage value is further supported.

The information obtained from these works regarding the factory should be utilised to inform interpretation of this site and in conjunction with interpretation of the wider historic heritage values associated with the wider upgrade project. Heritage New Zealand also supports the provision of copies of reports/materials generated from this work to relevant interested community groups and organisations including the Papakura Museum as appropriate, and to Auckland Council and Heritage New Zealand.

Heritage New Zealand notes additional research into the chronology is needed and will be undertaken at the detailed design stage by the built heritage specialist to determine whether the building and site date to pre-1900. Should it be found that it is pre-1900 an archaeological authority would also need to be sought to enable works in this location.

- Heritage New Zealand supports the specific recommendations for detailed design and construction work made in the Assessment of Effects on Historic Heritage as overarching principles to be followed:
  - Wherever possible, known (historic heritage) sites should be avoided, (including in relation to temporary construction works areas, such as lay downs, silt fencing, water bunds and spoil heaps).
  - Where archaeological sites are suspected of extending into the works area, further research including non-invasive techniques and possible Section 56 authority investigations under the HNZPTA should be undertaken to clarify site extents and effects of construction.
- Heritage New Zealand considers that minor amendments to the proposed HAMP condition (as detailed in Appendix A), should be made to ensure historic heritage matters are considered and addressed in accordance with the RMA definition of historic heritage, and that archaeological resources are not split out as a separate consideration

(whilst acknowledging the need to identify those places that have specific requirements as pre-1900 archaeological sites in accordance with HNZPTA), but are considered in the context of all historic heritage resources that contribute to an understanding and appreciation of New Zealand's history and culture.

- Heritage New Zealand considers that the conditions should include provision for mitigation of adverse effects on historic heritage across the designation via interpretation of the heritage sites and landscapes that will be lost and/or altered by the project works, (including via incorporation into detailed design), to enable increased public awareness and amenity of the historic heritage of the area.
- This is supported by the statement made in the Assessment of Effects (AEE) on the Environment regarding positive effects that 'should new historic evidence be identified during works, this provides an opportunity to present the information to the community through information boards and other displays as the historic heritage of the area is currently not well understood'.
- Interpretation should be inclusive of all layers of histories/narratives represented across the designation relating to the historic heritage of the area, in accordance with the principles of the ICOMOS New Zealand Charter for the Conservation of Places of Cultural Heritage Value, 2010, specifically Principle 2. 'Understanding cultural heritage value'.

## **Cultural Values**

 Heritage New Zealand supports proposed designation conditions which seek to ensure ongoing involvement of Mana Whenua in project design and construction and the continued recognition of Mana Whenua cultural values throughout the project lifecycle.

This includes provision for Mana Whenua involvement in the preparation of a Cultural Advisory Report, in the development of other management plans (including the HAMP and Urban and Landscape Design Management Plan), and in the preparation of a Cultural Monitoring Plan.

- The AEE states that the Historic Summary prepared by Ngāti Tamaoho has been used as a reference by the project team. While acknowledging the consultation that has occurred to this point and proposals for its continuation, along with the proposed Cultural Advisory Report, Heritage New Zealand considers the delivery of roading projects within the designations should be informed by Cultural Impact Assessments from all Iwi with interests in these areas. The current summary document is not an adequate substitute for the full documentation of Maori cultural values, interest and associations, and the potential impacts of the project on these.
- Whilst the 'Tauranga' annotation on the 1854 SO865 Fairburn Plan (as referenced in the archaeological site record NZAA R12/1131) is acknowledged, Heritage New Zealand seek that additional consultation with mana whenua is undertaken to substantiate whether a Maori canoe landing place was known to be in this location, to better understand the significance or otherwise of the site from a cultural heritage perspective and to inform detailed design and mitigations that may be appropriate.

- 5. Heritage New Zealand seeks the following decision:
  - That the Notice of Requirement application be granted subject to amendments to the designation conditions as detailed in Appendix A attached.
  - Any alternative, further or consequential relief necessary to address the matters outlined in this submission.
- 6. Heritage New Zealand wishes to be heard in support of our submission.
- 7. If others make a similar submission, Heritage New Zealand will consider presenting a joint case with them at the hearing.

Yours sincerely

7 Kends.

Sherry Reynolds Director Northern Region

Contact Details: Susan Andrews Planner Mid-Northern Area Northern Region HNZPT Email: <u>PlannerMN@heritage.org.nz</u> <u>SAndrews@heritage.org.nz</u>

#### **APPENDIX A – DESIGNATION CONDITIONS AMENDMENTS SOUGHT**

#### 23. <u>Historic Heritage and Archaeology</u> Management Plan (HHAMP)

- (a) A HHAMP shall be prepared in consultation with Council, HNZPT and Mana Whenua prior to the Start of Construction for a Stage of Work.
- (b) The objective of the HHAMP is to protect historic heritage and to remedy and mitigate any residual effects as far as practicable appropriate. To achieve the objective, the HHAMP shall identify:
  - methods for the identification and assessment of potential <u>historic built</u> heritage and archaeological-places and sites (including built and archaeological sites) within the Designation to inform detailed design.
  - known and potential historic heritage places and archaeological sites and potential archaeological sites within the Designation, including identifying any archaeological sites for which an Archaeological Authority under the HNZPTA will be sought or has been granted;
  - (iii) any unrecorded archaeological sites or post-1900 heritage sites within the Designation, which shall also be documented and recorded in the NZAA SRS (ArchSite) and/or the CHI;
  - (iv) roles, responsibilities and contact details of project personnel, Mana Whenua representatives, and relevant agencies involved with heritage and archaeological matters including surveys, monitoring of project works, compliance with AUP accidental discovery rule, and monitoring of conditions;
  - (v) specific areas to be investigated, monitored and recorded to the extent these are directly affected by the project. This shall include non-invasive techniques or exploratory investigation to clarify the extent of the Runciman's Homestead site (NZAA R12/1131);
  - (vi) the proposed methodology for investigating and recording post-1900 <u>historic</u> heritage sites (including buildings) that need to be demolished or relocated, including details of their condition, measures to mitigate any adverse effects and timeframe for implementing the proposed methodology, in accordance with the HNZPT <u>Archaeological Gg</u>uidelines <u>Series No.</u> <u>1</u> (AGS 1A): Investigation and <u>R</u>recording of <u>Bb</u>uildings and <u>S</u>standing <u>S</u>structures (<u>4 July</u> <u>2014November 2018</u>), or any subsequent version; <u>and in relation to built heritage, the</u> <u>International Council on Monuments and Sites New Zealand Charter 2010</u>. This shall include a built heritage assessment of:
    - the former Drury Creamery and Casein Factory (12 Norrie Road, CHI site 15102);
      - and
    - B. the former railway worker's residence (18 Waihoehoe Road, CHI site 22288);
  - (vii) methods to acknowledge cultural values identified through Condition 8 where archaeological sites also involve Ngā Taonga Tuku Iho (treasures handed down by our ancestors) and where feasible and practicable to do so;
  - (viii) methods for protecting or minimising adverse effects on <u>historic</u> heritage <u>and archaeological</u> <u>places and</u> sites within the Designation during project works as far as practicable <u>appropriate</u>, (for example fencing around <u>historic</u> heritage <u>and archaeological places and</u> sites to protect them from damage during construction, using geotextile fabric and aggregate in construction compound areas not being earthworked);
  - (viiiix)methods to protect or minimise damage to the St Johns Anglican Church and Cemetery (AUP Scheduled Site 707) during project works as far as practicable based on preconstruction advise from a specialist heritage conservator; and
  - (x) measures to mitigate adverse effects on historic heritage that enable increased public awareness and amenity if the historic heritage if the area, including interpretation, and donation of found items (as appropriate); and

(ixi) training requirements and inductions for contractors and subcontractors on <u>historic</u> heritage <u>and archaeological places and</u> sites within the Designation <u>(other than where an</u> <u>archaeological authority is in place)</u>, and legal obligations relating to accidental discoveries <u>of human remains and kõiwi; an archaeological site; a Maori cultural artefact/taonga</u> <u>tuturu; or a protected New Zealand object as defined in the Protected Objects Act 1975</u> <u>(including and fossil or sub fossil)</u>. The training shall be undertaken prior to the Start of Construction, under the guidance of a Suitably Qualified and Experienced Person and Mana Whenua representatives (to the extent the training relates to cultural values identified under Condition 8).

Advice Note: The requirements for accidental discoveries of heritage items are set out in Rule E11.6.1 of the AUP.

1t

itage.org.nz

**NoR D3 Submissions** 

The following customer has submitted a Notice of Requirement online submission.

# **Contact details**

Full name of submitter: Godfrey and Ana White

Organisation name:

Full name of your agent:

Email address: gmac.white@xtra.co.nz

Contact phone number: 027 686 0336

Postal address: 432 Waihoehoe Road Drury Auckland 2577

# Submission details

Name of requiring authority: Drury Arterials Network: Waihoehoe Road East Upgrade (Auckland Transport)

The designation or alteration: Drury Arterials Network: Waihoehoe Road East Upgrade (Auckland Transport)

The specific provisions that my submission relates to are: Future access difficulties, future noise increase, future reduced privacy

Do you support or oppose the Notice of Requirement? I or we oppose the Notice of Requirement

The reason for my or our views are:

The proposed potential road boundary appears to take away our existing concrete driveway, and we would like to know how access to our house is proposed to be achieved. Please note our vehicles are also parked on the driveway. In addition the property is an apple and pear orchard which has operated a fruit outlet from the detached garage via an in and out access with on site customer parking off Waihoehoe Road.

I or we seek the following recommendation or decision from Auckland Council: We seek to have the existing concrete drive that services our home preserved, or alternatively modified to provide a practical alternative access to the existing dwelling. We seek to be able to continue to operate the existing detached garage as a fruit outlet shop with an appropriate in and out access together with existing on site parking. We seek the replacement of the existing road boundary

hedge or alternative provisions to preserve our existing privacy and noise reduction from Waihoehoe

Submission date: 24 April 2021

# Attend a hearing

Road users.

Do you wish to be heard in support of your submission? Yes

Would you consider presenting a joint case at a hearing if others have made a similar submission? Yes

# Declaration

I accept and agree that:

- by taking part in this public submission process that my submission (including personal details, names and addresses) will be made public,
- I or we must serve a copy of the submission on the person who gave the notice of requirement as soon as reasonably practicable after submitting to Auckland Council.

# Before you fill out the attached submission form, you should know:

By taking part in this public submission process your submission will be made public. The information requested on this form is required by the Resource Management Act 1991 as any further submission supporting or opposing this submission is required to be forwarded to you as well as Auckland Council. Your name, address, telephone number, email address, signature (if applicable) and the content of your submission will be made publicly available in Auckland Council documents and on our website. These details are collected to better inform the public about all consents which have been issued through the Council.

Please note that your submission (or part of your submission) may be struck out if the authority is satisfied that at least one of the following applies to the submission (or part of the submission):

- It is frivolous or vexatious.
- It discloses no reasonable or relevant case.
- It would be an abuse of the hearing process to allow the submission (or the part) to be taken further.
- It contains offensive language.
- It is supported only by material that purports to be independent expert evidence, but has been prepared by a person who is not independent or who does not have sufficient specialised knowledge or skill to give expert advice on the matter.

#02

# Submission on a requirement for a designation or an alteration to a designation subject to full or limited notification

Sections 168A,169, 181, 189A, 190, and 195A of the Resource Management Act 1991 FORM 21  $\,$ 



Send your submission to <u>unitaryplan@au</u> post to :	<u>ucklandcouncil.govt.nz</u> or	Submission No:
Attn: Planning Technician Auckland Council Level 24, 135 Albert Street		Receipt Date:
Private Bag 92300 Auckland 1142		
Submitter details		
Full Name or Name of Agent (if applica	able)	
Mr/Mrs/Miss/Ms(Full Name) Nick Robe	` Niele Delessie - Deulese au d'Assessietes	
Organisation Name (if submission is i	made on behalf of Organ	isation) Kiwi Property no.2 Limited
c/		es (Attn: Nick Roberts)
F '		
Telephone: 029 666 8330	Fax/Email: nic	kr@barker.co.nz
Contact Person: (Name and designation	if applicable)	
This is a submission on a notice of rec	quirement:	
By:: Name of Requiring Authority	Auckland Transpor	t
<b>For:</b> A new designation or alteration to an existing designation (describe)		e Road East Upgrade
Telephone: 029 666 8330 Contact Person: (Name and designation This is a submission on a notice of red By:: Name of Requiring Authority For: A new designation or alteration to	Auckland Transpor     NoR D3: Waihoeho	es (Attn: Nick Roberts) d Street, Auckland 1140 kr@barker.co.nz

For office use only

## The specific parts of the above notice of requirement that my submission relates to are: (give details):

As set out in the attached submission.

My submission is: In support of the notice of requirement Neutral	In opposition to the notice of Requirement 🔽
The reasons for my views are:	
As set out in the attached submission.	

(continue on a separate sheet if necessary)

I seek the following recommendation or decision from the Council (give precise details including the general nature of any conditions sought).

As set out in the attached submission.

 I wish to be heard in support of my submission
 ✓

 I do not wish to be heard in support of my submission
 □

 If others make a similar submission, I will consider presenting a joint case with them at a hearing
 ✓

Signature of Submitter (or person authorised to sign on behalf of submitter)

19/05/2021

Date

Notes to person making submission:

If you are making a submission to the Environmental Protection Authority, you should use Form 16B.

You must serve a copy of your submission on the person who gave the notice of requirement as soon as reasonably practicable after you have served your submission on the Council (unless the Council itself, as requiring authority, gave the notice of requirement)

If your submission relates to a notice of requirement for a designation or alteration to a designation and you are a trade competitor of the requiring authority, you may make a submission only if you are directly affected by an effect of the activity to which the requirement relates that:

- (a) Adversely affects the environment, and
- (b) Does not relate to trade competition or the effects of trade competition.

# Submission on a Requirement for a Designation or an Alteration to a Designation

# To: Auckland Council

# SUBMITTER DETAILS

- Kiwi Property makes this submission on a new designation to upgrade Waihoehoe Road East ("NOR D3") lodged by Auckland Transport to the Auckland Unitary Plan – Operative in Part (AUP) in accordance with Sections 168A,169, 181, 189A, 190, and 195A of the Resource Management Act (RMA) 1991 as follows.
- 2. Kiwi Property could not gain advantage in trade competition through this submission.
- 3. Kiwi Property is directly affected by effects of the subject matters of the submission that
  - a. adversely affects the environment; and
  - b. do not relate to trade competition or the effects of trade competition.
- 4. Kiwi Property wishes to be heard in support of their submission.
- 5. If any other submitters make a similar submission, Kiwi Property will consider presenting a joint case with them at the hearing.

## **OVERVIEW OF KIWI PROPERTY**

- 6. Kiwi Property is one of the leading property development and investment companies in New Zealand. Over the last 30 years Kiwi Property has developed a number of New Zealand's largest developments and currently owns and manage multiple large-scale retail and office developments in Auckland including existing centres such as Sylvia Park, Lynn Mall and The Base (Hamilton). Kiwi Property focuses on delivering the best retail and workplace experiences possible.
- 7. Kiwi Property has an interest in the Drury Arterials Network that is greater than the interest of the general public. Kiwi Property has a significant landholding of 52 hectares of land on Flanagan Road, Fitzgerald Road and Brookfield Road, Drury that would be directly affected by the Drury Arterials Network. By way of background, Kiwi Property has requested a private Plan Change (PC48) to the AUP to rezone 95 hectares of Future Urban zoned land in Drury East to a mix of Business Metropolitan Centre, Business Mixed Use and Open Space-Informal Recreation zones. The Drury Arterials Network therefore NORs have the



**Urban & Environmental** 

potential to give rise to adverse effects that would directly affect Kiwi Property given the proximity of Kiwi Property's land interests to NOR D3 and PC48.

# **SCOPE OF SUBMISSION**

- 8. The submission relates to NOR D3 as a whole.
- 9. Kiwi Property generally supports the purpose and intent of the Drury Arterials Network as they would support the future urbanisation and development of Drury. However, Kiwi Property **opposes** NOR D3 for the reasons below which include but are not limited to:
  - a. Kiwi Property opposes the extent of the designation boundary, which extends significantly beyond the anticipated extent of works. It is recognised that an extended designation boundary is required to accommodate the road upgrading and associated works, such as cut/fill batters and site compounds. However, in some locations, the proposed designation boundary appears to unnecessarily extend up to 14m beyond the area identified in the NOR D3 documentation as required for road widening and associated works.
  - b. The designation boundary is up to 40m beyond the construction extent of the proposed roundabouts. Rationale for the extent of the designation boundaries could not be found within the AEE. As a consequence of such a wide designation boundary, there is the unnecessary exercise and cost of acquiring additional land take which could be avoided. This will also consequentially unduly restrict the future development potential of a significant portion of land in this part of Drury because no person may do anything in relation to the designated land without the written consent of the requiring authority (as section 176 of the RMA would apply).

# **RELIEF SOUGHT**

10. Kiwi Property seeks the following relief on NOR D3:

- a. That the extent of the designation boundary of NOR D3 be reviewed and reduced; and
- b. That Schedule 1 of the proposed conditions of NOR D3 be amended following review of the extent of the designation boundary.



# Address for Service:

Barker & Associates Ltd Attn: Nick Roberts PO Box 1986 Shortland Street Auckland 1140

Contact Number: 029 666 8330 Email: <u>nickr@barker.co.nz</u>

# Copied to:

Kiwi Property no.2 Limited c/- David Schwartfeger, Development Manager Email: <u>David.Schwartfeger@kp.co.nz</u>



# Before you fill out the attached submission form, you should know:

By taking part in this public submission process your submission will be made public. The information requested on this form is required by the Resource Management Act 1991 as any further submission supporting or opposing this submission is required to be forwarded to you as well as Auckland Council. Your name, address, telephone number, email address, signature (if applicable) and the content of your submission will be made publicly available in Auckland Council documents and on our website. These details are collected to better inform the public about all consents which have been issued through the Council.

Please note that your submission (or part of your submission) may be struck out if the authority is satisfied that at least one of the following applies to the submission (or part of the submission):

- It is frivolous or vexatious.
- It discloses no reasonable or relevant case.
- It would be an abuse of the hearing process to allow the submission (or the part) to be taken further.
- It contains offensive language.
- It is supported only by material that purports to be independent expert evidence, but has been prepared by a person who is not independent or who does not have sufficient specialised knowledge or skill to give expert advice on the matter.

#03

# Submission on a requirement for a designation or an alteration to a designation subject to full or limited notification

Sections 168A,169, 181, 189A, 190, and 195A of the Resource Management Act 1991 FORM 21  $\,$ 



Send your submission to <u>unitaryplan@auckla</u> post to :		indcouncil.govt.nz or	Submission No:	
posili	J.			Receipt Date:
Auckla Level Private	Planning Technician and Council 24, 135 Albert Street e Bag 92300 and 1142			
<u>Subr</u>	<u>nitter details</u>			
Full N	ame or Name of Age	ent (if applicable)		
Mr/Mrs/Miss/Ms(Full Name) Nick Roberts		Nick Roberts	- Barker and Asso	ciates
Orgar	nisation Name (if su	bmission is made	e on behalf of Organ	isation) Oyster Capital
Addre	ess for service of Su	c/- Ba		es (Attn: Nick Roberts)
		PUB	ox 1986, Shortland	d Street, Auckland 1140
Telepl	hone: 029 666	6 8330	Fax/Email: nic	kr@barker.co.nz
Conta	ct Person: (Name and	d designation if ap	plicable)	
This i	s a submission on a	notice of require	ement:	
By::	Name of Requiring	Authority	Auckland Transpor	t
<b>For:</b> A new designation or alteration to an existing designation (describe)		NoR D3: Waihoehoe Road East Upgrade		
The s	pecific parts of the a	above notice of re	equirement that my s	submission relates to are: (give details):
As set	out in the attached	submission.		

For office use only

 My submission is:
 In support of the notice of requirement
 In opposition to the notice of Requirement

 Neutral
 In opposition to the notice of Requirement
 In opposition to the notice of Requirement

 The reasons for my views are:
 As set out in the attached submission.

(continue on a separate sheet if necessary)

I seek the following recommendation or decision from the Council (give precise details including the general nature of any conditions sought).

As set out in the attached submission.

 I wish to be heard in support of my submission
 ✓

 I do not wish to be heard in support of my submission
 □

 If others make a similar submission, I will consider presenting a joint case with them at a hearing
 ✓

Signature of Submitter (or person authorised to sign on behalf of submitter)

19.05.2021

Date

Notes to person making submission:

If you are making a submission to the Environmental Protection Authority, you should use Form 16B.

You must serve a copy of your submission on the person who gave the notice of requirement as soon as reasonably practicable after you have served your submission on the Council (unless the Council itself, as requiring authority, gave the notice of requirement)

If your submission relates to a notice of requirement for a designation or alteration to a designation and you are a trade competitor of the requiring authority, you may make a submission only if you are directly affected by an effect of the activity to which the requirement relates that:

- (a) Adversely affects the environment, and
- (b) Does not relate to trade competition or the effects of trade competition.

# Submission on a Requirement for a Designation or an Alteration to a Designation

Attn: Planning Technician Auckland Council Level 24, 135 Albert Street Private Bag 92300 Auckland 1142

# Name of Submitter: Oyster Capital Limited ("Oyster")

- Oyster makes this submission on a new designation to upgrade Waihoehoe Road east of Fitzgerald Road to Drury Hills Road to a two-lane arterial with separated active transport facilities ("NOR D3") lodged by Auckland Transport in accordance with Sections 168A,169, 181, 189A, 190, and 195A of the Resource Management Act (RMA) 1991 as follows.
- 2. Oyster could not gain advantage in trade competition through this submission.
- 3. Oyster is directly affected by effects of the subject matters of the submission that
  - a. Adversely affects the environment; and
  - b. Do not relate to trade competition or the effects of trade competition.
- 4. Oyster wish to be heard in support of their submission.
- 5. If any other submitters make a similar submission, Oyster will consider presenting a joint case with them at the hearing.

# **Overview of Oyster**

- 6. Oyster is a proudly New Zealand owned company specialising in the predevelopment and development of land for both residential and commercial property projects across New Zealand. Oyster was formed in 2003, has since continuously and successfully delivered a number of master-planned greenfield residential subdivisions, including residential developments in Whenuapai, Beachlands and Bishop Hill.
- 7. Oyster has an interest in the Drury Arterials Network that is greater than the interest of the general public. Oyster has unconditional and conditional sale and purchase agreements in place for a significant landholding of approximately 34.65 hectares of land at 76, 76A, 116, 136 and 140 Waihoehoe Road, Drury East. In addition, by way of background, Oyster has also submitted private plan change 50 ("PC50") to rezone 48.9 hectares of Future Urban Zone land (inclusive of the 34.65 hectares noted above) to Residential Terrace Housing and Apartment Building.



8. For the reasons given above, Oyster has an interest in the NOR D3 that is greater than the interest of the general public, given the proximity of Oyster's landholding on Waihoehoe Road to NOR D3 and the PC50 area. NOR D3 has the potential to give rise to adverse effects on the environment that would directly affect Oyster.

# Scope of Submission

- 9. The submission relates to NOR D3 as a whole.
- 10. Oyster generally supports the purpose and intent of the Drury Arterials Network as they would support the future urbanisation and development of Drury. However, Oyster opposes NOR D3 for the reasons below which include but are not limited to:
- 11. NOR D3 provides for the upgrade of Waihoehoe Road (east of Fitzgerald Road) to Drury Hills Road to an arterial, which generally has restrictions for vehicle crossings / access. However, it is noted that the proposed Mill Road designation to the east is also sized to accommodate an arterial road while the design of the Waihoehoe Road within NOR D3 appears to be of a collector standard. Considering that Mill Road will also be an arterial, the upgrading of this part of Waihoehoe Road to an arterial is considered to result in an undue restriction on vehicular access to properties along this part of Waihoehoe Road.
- 12. NOR D3 abruptly ends at Drury Hills Road. No corner rounding is proposed at this intersection, which is inconsistent with all other intersections within NOR D3. It is unclear how the upgrade of Waihoehoe Road (east of Fitzgerald) ties into Drury Hills Road, and whether additional land takes are required in this location.
- 13. Proposed condition 18 allows construction to occur 24 hours a day, 7 days a week. Given the estimated construction period of 2-2.5 years, it is considered reasonable that residents in the area are provided some respite from construction activities.
- 14. It is unclear whether proposed condition 28 only applies to existing buildings. As Drury is undergoing significant change and there will be a large number of dwellings constructed along Waihoehoe Road before the works under NOR D3 are constructed, consideration of traffic noise effects on these dwellings needs to be taken into account.
- 15. The extent of the designation boundary is excessive, extending significantly beyond the anticipated extent of works. It is recognised that an extended designation boundary is required to accommodate the road upgrading and associated works, such as cut/fill batters and site compounds. However, in some locations, the proposed designation boundary appears to unnecessarily extend up to 14m beyond the area identified in the NOR D3



documentation as required for road widening and associated works. The designation boundary is up to 40m beyond the construction extent of the proposed roundabouts. Rationale for the extent of the designation boundaries could not be found within the AEE. As a consequence of a such a wide designation boundary, there is the unnecessary exercise and cost of acquiring additional land take. This will also unduly restrict the future development potential of a significant portion of land in this part of Drury which would any person to do anything in relation to the designated land without the written consent of the requiring authority (as section 176 of the RMA would apply).

## **Decision Sought**

- 16. Oyster seeks the following relief on NOR D3:
  - a. Confirmation that Waihoehoe Road (east of Fitzgerald Road) to Drury Hills Road will be a collector, or if the arterial standard is retained, confirmation that vehicle access to properties will not be unduly restricted;
  - b. Amend proposed condition 18 so that construction works cannot occur on Sundays or public holidays;
  - c. Amend proposed condition 28 to enable consideration of future dwellings (constructed prior to works under NOR D3 commencing);
  - d. That the extent of the designation boundary of NOR D3 be reviewed, including where additional land may be required at the Waihoehoe Road and Drury Hills Road intersection; and
  - e. That Schedule 1 of the proposed conditions of NOR D3 be amended following review of the extent of the designation boundary and whether additional land is required at the Waihoehoe Road and Drury Hills Road intersection.

# Address for Service:

Barker & Associates Ltd Attn: Nick Roberts PO Box 1986 Shortland Street Auckland 1140

Contact Number: 029 666 8330 Email: <u>nickr@barker.co.nz</u>

**Copied to:** Oyster Capital Limited



c/- Andrew McCarthy, Planning and Development Manager Email: <u>andrew@oystercapital.co.nz</u>





# SPENCER EQUITIES LIMITED

#### Form 21

# SUBMISSION ON REQUIREMENT FOR designation THAT IS SUBJECT TO Public Notification BY A TERRITORIAL AUTHORITY

Sections 168A, 169, 181, 189A, 190, and 195A Resource Management Act 1991

To Auckland Council

Private Bag 92300 Victoria Street West Auckland 1142 Attention: Planning Technician

Via Email: unitaryplan@aucklandcouncil.govt.nz

#### Name of Submitter

Gail Spencer – 272 Waihoehoe Road C/- Private Bag 92142 Auckland, 1142 Email address: annmarie@osf.co.nz

#### Introduction

This is a submission on a notice of requirement from Auckland Transport for a designation for the Drury Arterial Network - Project D3: Waihoehoe Road East Upgrade (*notice of requirement*).

I am not a trade competitor for the purposes of section 308B of the Resource Management Act 1991.

I oppose the notice of requirement. The specific part of the notice of requirement that my submission relates to is the proposed roundabout at the intersection of Waihoehoe Road (East) / Appleby Road / Fielding Road, including the extent of the proposed designation boundaries for both construction and operation of the roundabout.

Private Bag 92-142, Victoria Street West, Auckland 1142, NEW ZEALAND. Level 9, 33 Federal Street, Auckland 1010, NEW ZEALAND. Tel: (09) 303 1255 Fax: (09) 309 7493

# SPENCER EQUITIES LIMITED

#### **Submission Details**

Background

I am the registered owner of the property at 272 Waihoehoe Road, Drury (Lot 1 DP 93305, NA49D/759). The notice of requirement directly affects my property.

The notice of requirement / proposed designation would result in the loss of a portion of my property, and would result in my home being demolished.

#### My submission

I oppose the notice of requirement (and the extent of the proposed designation boundaries) as it relates to the roundabout at Waihoehoe East / Appleby Road / Fielding Road, on the following basis:

- a) The proposed designation would have adverse environmental effects. In particular, it would require the demolition of my house, which would cause me significant stress and would affect my well-being. I consider Auckland Transport's assessment of the effects of the designation on my property to be inadequate;
- b) AT has not adequately considered alternative sites, routes or methods for undertaking the proposed upgrade. In particular, the Assessment of Alternatives focusses on route refinement. An assessment of alternative locations for the Waihoehoe East / Appleby Road / Fielding Road roundabout, has not been completed. Moving the proposed roundabout further north of its current placement (along Appleby Road) would avoid most effects on existing dwellings and other buildings and may enable a smaller footprint;
- c) The work and designation are not reasonably necessary. For example, the extent of the designation boundaries are significantly reduced in size for the other land owners who adjoin the proposed roundabout. If the location of the roundabout cannot be moved, the extent of the designation boundaries (for both construction and operation) should be reduced to avoid unnecessary incursions into my property; and
- d) The Requiring Authority has sought a 15-year lapse date to give effect to the notice of requirement. It is not clear from the application documents when construction will commence. This delay would result in significant uncertainty and associated personal and economic strain for me.

Private Bag 92-142, Victoria Street West, Auckland 1142, NEW ZEALAND. Level 9, 33 Federal Street, Auckland 1010, NEW ZEALAND. Tel: (09) 303 1255 Fax: (09) 309 7493

# SPENCER EQUITIES LIMITED

#### **Decisions Sought**

I seek the following recommendation or decision from the territorial authority:

- That the notice of requirement be declined; or
- The proposed roundabout be moved to another location to reduce any adverse effects on the Property; and/or
- The notice of requirement be amended to reduce the extent of the designation boundaries (during construction and operation); and
- That the 15-year lapse date be reduced to 5 years

## Request to be heard

I wish to be heard in support of my submission.

If others make a similar submission, I will consider presenting a joint case with them at a hearing.

Gail Spencer 20 May 2021 Address for service of person:

Gail Spencer - 272 Waihoehoe Road

C/- Private Bag 92142 Auckland, 1142 Email address: annmarie@osf.co.nz The following customer has submitted a Notice of Requirement online submission.

#### **Contact details**

Full name of submitter: Lynette Erceg

Organisation name:

Full name of your agent: Alan Webb

Email address: webb@quaychambers.co.nz

Contact phone number: 021629964 093741653

Postal address: c/- Quay Chambers Po Box 106215 Auckland Auckland 1143

#### Submission details

Name of requiring authority: Auckland Transport

The designation or alteration: Drury Arterials Network: Waihoehoe Road East Upgrade (Auckland Transport)

The specific provisions that my submission relates to are: All

Do you support or oppose the Notice of Requirement? I or we oppose the Notice of Requirement.

The reason for my or our views are:

Approving the application will have an adverse effect on my property It will also not be a sustainable use of natural and physical resources.

I or we seek the following recommendation or decision from Auckland Council: That the application be declined. if it is approved, that it be modified to avoid adverse effects on my property

Submission date: 20 May 2021

#### Attend a hearing

Do you wish to be heard in support of your submission? Yes

Would you consider presenting a joint case at a hearing if others have made a similar submission? Yes

#### Declaration

I accept and agree that:

- by taking part in this public submission process that my submission (including personal details, names and addresses) will be made public,
- I or we must serve a copy of the submission on the person who gave the notice of requirement as soon as reasonably practicable after submitting to Auckland Council.

The following customer has submitted a Notice of Requirement online submission.

#### **Contact details**

Full name of submitter: Jason Charles William Simcox and Gloria Maria Castro James

Organisation name:

Full name of your agent: Jason Simcox

Email address: jasonsimcox@xtra.co.nz

Contact phone number:

Postal address: 168 Waihoehoe Road, Drury Auckland 2577

#### Submission details

Name of requiring authority: Auckland Transport

The designation or alteration: Drury Arterials Network: Waihoehoe Road East Upgrade (Auckland Transport)

The specific provisions that my submission relates to are: The amount of area required for the designation, on Waihoehoe Road East upgrade, will negatively impact and disrupt our family living.

Do you support or oppose the Notice of Requirement? I or we oppose the Notice of Requirement.

The reason for my or our views are:

1. Kitchen and dining room are in the area where the works are to be carried out 2. Two sheds recently been installed (2018 and 2020) are in the area where works are to be carried out 3. Deck / outdoor area recently extended (2018) which will be in the area where works are to be carried out 4. Deck & spa pool area recently installed (2018) which will be in the area where works are to be carried out 5. Security and access to our property will be lost as current gate is electronic with sensor in addition to current fencing with trees acting as additional supporting fencing

I or we seek the following recommendation or decision from Auckland Council: To change the designation area so won't disrupt our family living and building structure.

Submission date: 20 May 2021

#### Attend a hearing

Do you wish to be heard in support of your submission? No

#### Declaration

I accept and agree that:

• by taking part in this public submission process that my submission (including personal details, names and addresses) will be made public,

• I or we must serve a copy of the submission on the person who gave the notice of requirement as soon as reasonably practicable after submitting to Auckland Council.

The following customer has submitted a Notice of Requirement online submission.

#### **Contact details**

Full name of submitter: Kiwon and Kihae Pak

Organisation name:

Full name of your agent:

Email address: dioay2z@gmail.com

Contact phone number: 021803300

Postal address:

#### Submission details

Name of requiring authority: Auckland Transport

The designation or alteration: Drury Arterials Network: Waihoehoe Road East Upgrade (Auckland Transport)

The specific provisions that my submission relates to are: The loss of our house and land at 26A Fielding Road.

Do you support or oppose the Notice of Requirement? I or we oppose the Notice of Requirement.

The reason for my or our views are:

We oppose the loss of our house and land at 26A Fielding Rd. We chose to live here because of the house and land and don't think it is necessary to widen the road on both sides, we prefer the road is widened on the northern side of the road. The Waihoehoe Road East Upgrade proposal does not mention how we will be compensated for increased noise and dust levels from the earthworks.

I or we seek the following recommendation or decision from Auckland Council: Shift the roundabout and widening of Waihoehoe Rd towards the northern side of the road so that our house and land is not impacted. This follows in line with the proposed road upgrade which states the road widening will generally be on the northern side of the road. We request compensation for the noise and dust from earthworks.

Submission date: 21 May 2021

#### Attend a hearing

Do you wish to be heard in support of your submission? Yes

Would you consider presenting a joint case at a hearing if others have made a similar submission? No

#### Declaration

I accept and agree that:

- by taking part in this public submission process that my submission (including personal details, names and addresses) will be made public,
- I or we must serve a copy of the submission on the person who gave the notice of requirement as soon as reasonably practicable after submitting to Auckland Council.

# Before you fill out the attached submission form, you should know:

By taking part in this public submission process your submission will be made public. The information requested on this form is required by the Resource Management Act 1991 as any further submission supporting or opposing this submission is required to be forwarded to you as well as Auckland Council. Your name, address, telephone number, email address, signature (if applicable) and the content of your submission will be made publicly available in Auckland Council documents and on our website. These details are collected to better inform the public about all consents which have been issued through the Council.

Please note that your submission (or part of your submission) may be struck out if the authority is satisfied that at least one of the following applies to the submission (or part of the submission):

- It is frivolous or vexatious.
- It discloses no reasonable or relevant case.
- It would be an abuse of the hearing process to allow the submission (or the part) to be taken further.
- It contains offensive language.
- It is supported only by material that purports to be independent expert evidence, but has been prepared by a person who is not independent or who does not have sufficient specialised knowledge or skill to give expert advice on the matter.

#08

# Submission on a requirement for a designation or an alteration to a designation subject to full or limited notification

Sections 168A,169, 181, 189A, 190, and 195A of the Resource Management Act 1991 FORM 21



		For office use only
Send your submission to <u>upost</u> to :	itaryplan@aucklandcouncil.govt.nz or	Submission No:
Attn: Planning Technician Auckland Council Level 24, 135 Albert Street		Receipt Date:
Private Bag 92300 Auckland 1142		
Submitter details		
Full Name or Name of Age	nt (if applicable)	
Mr/Mrs/Miss/Ms(Full Name)	Barker and Associates (Attn: Nick Roberts)	

 Organisation Name (if submission is made on behalf of Organisation)
 Fletcher Residential Limited

 Address for service of Submitter
 Fletcher Residential Limited

 - Barker and Associates (Attn: Nick Roberts)
 PO Box 1986, Shortland Street, Auckland 1140

 Telephone:
 +6429 666 8330
 Fax/Email: nickr@barker.co.nz

Contact Person: (Name and designation if applicable)

## This is a submission on a notice of requirement:

By:: Name of Requiring Authority

Auckland Transport

For: A new designation or alteration to an existing designation (describe)

NoR D3: Waihoehoe Road East Upgrade

## The specific parts of the above notice of requirement that my submission relates to are: (give details):

## As set out in the attached submission.

My submission is:	In opposition to the notice of Requirement
Neutral	
The reasons for my views are:	
As set out in the attached submission.	

(continue on a separate sheet if necessary)

I seek the following recommendation or decision from the Council (give precise details including the general nature of any conditions sought).

As set out in the attached submission.

 I wish to be heard in support of my submission
 Image: Comparison of the support of my submission

 I do not wish to be heard in support of my submission
 Image: Comparison of the support of my submission

 If others make a similar submission, I will consider presenting a joint case with them at a hearing
 Image: Comparison of the support of my submission

Signature of Submitter (or person authorised to sign on behalf of submitter)

21/05/2021

Date

Notes to person making submission:

If you are making a submission to the Environmental Protection Authority, you should use Form 16B.

You must serve a copy of your submission on the person who gave the notice of requirement as soon as reasonably practicable after you have served your submission on the Council (unless the Council itself, as requiring authority, gave the notice of requirement)

If your submission relates to a notice of requirement for a designation or alteration to a designation and you are a trade competitor of the requiring authority, you may make a submission only if you are directly affected by an effect of the activity to which the requirement relates that:

- (a) Adversely affects the environment, and
- (b) Does not relate to trade competition or the effects of trade competition.

# Submission on a Requirement for a Designation or an Alteration to a Designation

Attn: Planning Technician Auckland Council Level 24, 135 Albert Street Private Bag 92300 Auckland 1142

Name of Submitter: Fletcher Residential Limited ("Fletcher Living")

- Oyster makes this submission on a new designation to upgrade Waihoehoe Road east of Fitzgerald Road to Drury Hills Road to a two-lane arterial with separated active transport facilities ("NOR D3") lodged by Auckland Transport in accordance with Sections 168A, 169, 181, 189A, 190, and 195A of the Resource Management Act (RMA) 1991 as follows.
- 2. Oyster could not gain advantage in trade competition through this submission.
- 3. Fletcher Living is directly affected by effects of the subject matters of the submission that
  - a. Adversely affects the environment; and
  - b. Do not relate to trade competition or the effects of trade competition.
- 4. Fletcher Living wish to be heard in support of their submission.
- 5. If any other submitters make a similar submission, Fletcher Living will consider presenting a joint case with them at the hearing.

# **Overview of Fletcher Living**

- 6. Fletcher Living is the residential development and delivery arm of Fletcher Building. It is one of the largest developers of new residential communities in New Zealand, having built and sold thousands of homes in the last five years, providing a significant contribution to housing supply across Auckland and Canterbury.
- 7. Fletcher Living has an interest in the Drury Arterials Network that is greater than the interest of the general public as Fletcher Living is the build partner for Oyster Capital, which has sale and purchase agreements in place for a significant landholding at 76, 76A, 116, 136 and 140 Waihoehoe Road.

# Scope of Submission

8. The submission relates to NOR D3 as a whole.



**Urban & Environmental** 

- 9. Fletcher Living generally supports the purpose and intent of the Drury Arterials Network as they would support the future urbanisation and development of Drury. However, Fletcher Living opposes NOR D3 for the reasons below which include but are not limited to:
- 10. NOR D3 provides for the upgrade of Waihoehoe Road (east of Fitzgerald Road) to Drury Hills Road to an arterial, which generally has restrictions for vehicle crossings / access. However, it is noted that the proposed Mill Road designation to the east is also sized to accommodate an arterial road while the design of the Waihoehoe Road within NOR D3 appears to be of a collector standard. Considering that Mill Road will also be an arterial, the upgrading of this part of Waihoehoe Road to an arterial is considered to result in an undue restriction on vehicular access to properties along this part of Waihoehoe Road.
- 11. NOR D3 abruptly ends at Drury Hills Road. No corner rounding is proposed at this intersection, which is inconsistent with all other intersections within NOR D3. It is unclear how the upgrade of Waihoehoe Road (east of Fitzgerald) ties into Drury Hills Road, and whether additional land takes are required in this location.
- 12. Proposed condition 18 allows construction to occur 24 hours a day, 7 days a week. Given the estimated construction period of 2-2.5 years, it is considered reasonable that residents in the area are provided some respite from construction activities.
- 13. It is unclear whether proposed condition 28 only applies to existing buildings. As Drury is undergoing significant change and there will be a large number of dwellings constructed along Waihoehoe Road before the works under NOR D3 are constructed, consideration of traffic noise effects on these dwellings needs to be taken into account.
- 14. The extent of the designation boundary is excessive, extending significantly beyond the anticipated extent of works. It is recognised that an extended designation boundary is required to accommodate the road upgrading and associated works, such as cut/fill batters and site compounds. However, in some locations, the proposed designation boundary appears to unnecessarily extend up to 14m beyond the area identified in the NOR D3 documentation as required for road widening and associated works. The designation boundary is up to 40m beyond the construction extent of the proposed roundabouts. Rationale for the extent of the designation boundary, there is the unnecessary exercise and cost of acquiring additional land take. This will also unduly restrict the future development potential of a significant portion of land in this part of Drury as Section 176 of the RMA would apply, which prevents any person from subdividing or changing the character, intensity, scale or use of the designated land without the written consent of the requiring authority.



#### **Decision Sought**

15. Fletcher Living seeks the following relief on NOR D3:

- a. Confirmation that Waihoehoe Road (east of Fitzgerald Road) to Drury Hills Road will be a collector, or if the arterial standard is retained, confirmation that vehicle access to properties will not be unduly restricted;
- b. Amend proposed condition 18 so that construction works cannot occur on Sundays or public holidays;
- c. Amend proposed condition 28 to enable consideration of future dwellings (constructed prior to works under NOR D3 commencing);
- d. That the extent of the designation boundary of NOR D3 be reviewed, including where additional land may be required at the Waihoehoe Road and Drury Hills Road intersection; and
- e. That Schedule 1 of the proposed conditions of NOR D3 be amended following review of the extent of the designation boundary and whether additional land is required at the Waihoehoe Road and Drury Hills Road intersection.

#### Address for Service:

Barker & Associates Ltd Attn: Nick Roberts PO Box 1986 Shortland Street Auckland 1140

Contact Number: 029 666 8330 Email: <u>nickr@barker.co.nz</u>

**Copied to:** Fletcher Residential Limited c/- Mitchell Tweedie, Development Manager Email: <u>mtweedie@frl.co.nz</u>



# Before you fill out the attached submission form, you should know:

By taking part in this public submission process your submission will be made public. The information requested on this form is required by the Resource Management Act 1991 as any further submission supporting or opposing this submission is required to be forwarded to you as well as Auckland Council. Your name, address, telephone number, email address, signature (if applicable) and the content of your submission will be made publicly available in Auckland Council documents and on our website. These details are collected to better inform the public about all consents which have been issued through the Council.

Please note that your submission (or part of your submission) may be struck out if the authority is satisfied that at least one of the following applies to the submission (or part of the submission):

- It is frivolous or vexatious.
- It discloses no reasonable or relevant case.
- It would be an abuse of the hearing process to allow the submission (or the part) to be taken further.
- It contains offensive language.
- It is supported only by material that purports to be independent expert evidence, but has been prepared by a person who is not independent or who does not have sufficient specialised knowledge or skill to give expert advice on the matter.

#09

# Submission on a requirement for a designation or an alteration to a designation subject to full or limited notification

Sections 168A,169, 181, 189A, 190, and 195A of the Resource Management Act 1991 FORM 21



Send your submission to <u>unitaryplan@aucklandcouncil.govt.nz</u>		Submission No:
post to :		Receipt Date:
Attn: Planning Technician Auckland Council		
Level 24, 135 Albert Street		
Private Bag 92300		
Auckland 1142		
Submitter details		
Full Name or Name of Agent (if applicable	9)	
Mr/Mrs/Miss/Ms(Full		
Name) Nick Roberts	s - Barker and Asso	ciates
Organisation Name (if submission is made	de on behalf of Organ	isation) Fulton Hogan Land Development
Address for service of Submitter	on Hogan Land Dev	velopment
c/- B	Barker and Associat	es (Attn: Nick Roberts)
POI	Box 1986, Shortlan	d Street, Auckland 1140
Telephone: 029 666 8330	Fax/Email: nic	kr@barker.co.nz
Contact Person: (Name and designation if a	pplicable)	
This is a submission on a notice of requi	rement:	
·		
By:: Name of Requiring Authority	Auckland Transpor	t
<b>For:</b> A new designation or alteration to		
an existing designation (describe)		
The specific parts of the above notice of	requirement that my s	submission relates to are: (give details):
As set out in the attached submission.		

For office use only

My submission is:	_
In support of the notice of requirement	In opposition to the notice of Requirement 🛛
Neutral	
The reasons for my views are:	
As set out in the attached submission.	

(continue on a separate sheet if necessary)

**I seek the following recommendation or decision from the Council** (give precise details including the general nature of any conditions sought).

As set out in the attached submission.

 I wish to be heard in support of my submission
 ✓

 I do not wish to be heard in support of my submission
 □

 If others make a similar submission, I will consider presenting a joint case with them at a hearing
 ✓

Signature of Submitter (or person authorised to sign on behalf of submitter)

21/05/2021

Date

Notes to person making submission:

If you are making a submission to the Environmental Protection Authority, you should use Form 16B.

You must serve a copy of your submission on the person who gave the notice of requirement as soon as reasonably practicable after you have served your submission on the Council (unless the Council itself, as requiring authority, gave the notice of requirement)

If your submission relates to a notice of requirement for a designation or alteration to a designation and you are a trade competitor of the requiring authority, you may make a submission only if you are directly affected by an effect of the activity to which the requirement relates that:

- (a) Adversely affects the environment, and
- (b) Does not relate to trade competition or the effects of trade competition.

Submission on a Requirement for a Designation or an Alteration to a Designation

To: Auckland Council

#### SUBMITTER DETAILS

Name of Submitter: Futon Hogan Land Development ("FHLD")

- FHLD makes this submission on NOR D3 Drury Arterials Network: Waihoehoe Road (East) Upgrade to the Auckland Unitary Plan – Operative in Part (AUP) in accordance with Sections 168A,169, 181, 189A, 190, and 195A of the Resource Management Act (RMA) 1991 as follows.
- 2. FHLD could not gain advantage in trade competition through this submission.

#### **Overview of FHLD**

- 3. FHLD is one of New Zealand's largest residential land development companies and has made a significant contribution to housing supply in the Auckland region over the past 20 years through developments such as Dannemora, Millwater, and more recently Milldale. FHLD is also developing land for housing at Pokeno and One Tree Point in conjunction with Joint Venture partners and in the South Island around Christchurch.
- 4. FHLD has an interest in NOR D3 that is greater than the interest of the general public, given the proximity of FHLD's landholdings on Waihoehoe Road. FHLD owns eight properties which are affected by NOR D3, with a combined area of 2.39 hectares of land subject to the notice of requirement (NOR).
- 5. By way of background, FHLD has submitted a private plan change request ("PC49") to the AUP to rezone 184 hectares of land in the area generally bounded by Waihoehoe Road, Drury Hills Road and Fitzgerald Road, from Future Urban to a mix of Business Mixed Use, Residential Terrace Housing and Apartment Buildings, Residential Mixed Housing Urban, and Residential Mixed Housing Suburban zoned land.
- 6. Overall, the Drury Arterials Network and NOR D3 in particular has the potential to give rise to adverse effects to the environment that would directly affect FHLD.



#### Submission

- 7. FHLD supports the overall purpose and intent of the Drury Arterials Network. However, FHLD **oppose** NOR D3 on the basis that while an upgraded road network in the Drury Area is supported, NOR D3 appears to lack the necessary detail to be approved in its current form.
- 8. FHLD makes the following submission points as set in Attachment 1 overleaf.
- 9. FHLD wishes to be heard in support of their submission.
- 10. If others make a similar submission, FHLD will consider presenting a joint case with them at the hearing.

#### Address for Service:

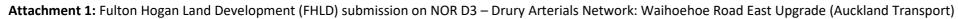
Barker & Associates Ltd Attn: Nick Roberts PO Box 1986 Shortland Street Auckland 1140

Contact Number: 029 666 8330 Email: <u>nickr@barker.co.nz</u>

**Copied to:** Fulton Hogan Land Development c/- Greg Dewe, Operations Manager Email: <u>Gregory.Dewe@fultonhogan.com</u>



NOR D3 Aspect	Submission / Reasons	Support/Oppose	Relief Sought
NOR D3	FHLD generally supports NOR D3 as it supports future urban development of Drury. However, FHLD considers that amendments are required to NOR D3 as outlined below.	Support with amendments	Approve NOR D3 subject to the amend
Extent of NOR D3 boundary	<ul> <li>FHLD opposes the designation boundary of NOR D3.</li> <li>The area of land proposed to be designated is much greater than what is required for the proposed road design which is 24 metres wide. Insufficient consideration and reasoning have been given to the overall area of land being proposed to be designated, as the designation boundary is significantly greater than the area of land that is required for the proposed road widening and upgrading which has the consequential effect of limiting or preventing future development opportunities for land subject to the designation. This does not represent the sustainable management of a natural and physical resource, and therefore would not meet the sustainable management purpose of the RMA 1991.</li> <li>FHLD also opposes the extent of the NOR D3 designation boundary, providing for Waihoehoe Road as an arterial road, given the proposed road is being designed to collector road standard and the key destination connected by NOR D3 in not clear (NOR D3 currently stops abruptly at Drury Hills Road). In determining the future function of Waihoehoe Road, it is critical to firstly understand the alignment of Mill Road, particularly if a more central alignment is preferred close to Cossey Road.</li> <li>Mill Road, which will be in close proximity to NOR D3, will also be an arterial road, vehicle access restrictions). As NOR D3 is currently proposed as an arterial road, vehicle access restrictions, as per Chapter E27 (specifically E27.6.4.1(3)(c)) of the AUP would apply. This will result in poor urban amenity outcomes to Waihoehoe Road in the future and provision should be made for appropriate vehicle access.</li> </ul>	Oppose	Amend and reduce the proposed des required land take, and reflect the act is needed to accommodate the appro Road. This must take into account the
Extent of NOR D3 boundary including land required for temporary occupation for construction	The extent of the proposed designation boundary provides for both the area required for the road, as well as temporary occupation for construction. There should be clear delineation of the area of land required to be designated for the road and beyond that, relative to the area of land required for temporary occupation for construction. Each of these separate areas need to be clearly defined. It is considered that the proposed extent of the designation boundary will not all be required. The proposed designation boundary will the significant consequential effect of restricting the planned development by FHLD along Waihoehoe Road. The area of land proposed to be designated at the Cossey Road / Waihoehoe Road East intersection is an example of this.	Oppose	Amend the designation boundary to sp is required for the road, and separate required only for temporary occupatio Land not required for either of these po proposed NOR.
NOR D3 intersection with Drury Hills Road	<ul> <li>FHLD opposes where D3 is proposed to terminate at Drury Hills Road (the eastern end of the proposed designation).</li> <li>FHLD is concerned that the designation ends abruptly and does not include any corner rounding at the intersection which is different to all the other intersections along the route.</li> <li>FHLD seeks certainty about the intended final state at the eastern end of D3 and clarification as to whether additional land will need to be acquired in this location in the future to facilitate construction of the ultimate design.</li> </ul>	Oppose	FHLD seeks clarification about what is and Drury Hills Road intersection (east If a greater area of land will be requ corner rounding, FHLD seeks that the d include the area that will be require intersection.





nendments / relief sought below.
designation boundary to minimise the e actual and reasonable area of land that ppropriate future design for Waihoehoe the final Mill Road alignment.
to specifically define the area of land that arately define the area of land which is pation for the construction of the road. se purposes should be removed from the
hat is proposed at the Waihoehoe Road eastern end of the designation). required for the intersection to enable the designation boundary be amended to quired in the future for the proposed

NOR D3 proposed roundabouts at Waihoeoe Road, Appleby Road and Fielding Road intersection and Waihoehoe Road and Cossey Road intersection.	FHLD opposes the proposed roundabouts at the intersection of Waihoehoe Road, Appleby Road and Fielding Road; and at the intersection of Waihoehoe Road and Cossey Road as these would result in suboptimal traffic outcomes in terms of safety, levels of service and performance of the transport network. It is considered that signalised intersections at the location of these proposed roundabouts would be a superior traffic outcome in terms of road safety and adjusting to uneven traffic flows.	Oppose	Fielding Road	pposed design of the roundabout and the signalised intersection	Waihoehoe Road a	,
'Key destinations' referenced in NOR D3	<ul> <li>FHLD seeks clarification on what and where the 'key destinations' connected are as referred to throughout NOR D3. It is noted the connection of 'key destinations' are referenced in both the project objectives for NOR D3 and Auckland Transport's objectives for the project.</li> <li>Additionally, it is unclear what the key destination or the area being provided direct access at the end of Drury Hills Road is, and this matter should be clarified and the NOR revised if necessary.</li> </ul>	Oppose	provided direct	y destinations' which access to, by D3 Waih llowing this clarificatic	oehoe Road East, and	•
Number of dwellings NOR D3 expected to serve	FHLD seeks clarification on the projected number of dwellings expected to be served in the area north of Waihoehoe Road in the area zoned Future Urban as this is unclear. It is also unclear what modelling has been used to assess the capacity of development in the area of land to the north of Waihoehoe Road which may or may not been used to inform the development of NOR D3.	Oppose	the area north	the number of dwelli of Waihoehoe Road ir NOR as necessary foll	the area of land zor	ned Future Urban
NOR D3 Condition 18 Construction Noise Standards	FHLD supports proposed Condition 18 Construction Noise Standards. However, FHLD opposes the inclusion of Sundays and public holidays in this condition for reason that residents in the area will need some respite from construction noise effects. No work should be permitted on Sundays and public holidays.	Support in part	additions as <u>bo</u> 18. Constructio (a) Constructio NZS6803:1999 noise standards	roposed Condition 18 as follows (deletions as strikethrough and as bold underlined: ruction Noise Standards uction noise shall be measured and assessed in accordance with 1999 Acoustics – Construction Noise and shall comply with the idards set out in the following table as far as practicable:		
			Day of week	struction noise standa Time period	LAeq(15min)	LAFmax
			Week	Occupied activity	y sensitive to noise	
			Weekday	0630h - 0730h	55 dB	75 dB
				0730h - 1800h	70 dB	85 dB
				1800h - 2000h	65 dB	80 dB
				2000h - 0630h	45 dB	75 dB
			Saturday	0630h - 0730h 0730h - 1800h	55 dB 70 dB	75 dB 85 dB
				1800h - 2000h	45 dB	75 dB
				2000h - 0630h	45 dB	75 dB
			Sunday	0630h - 0730h	45 dB	75 dB
			and	<del>0730h - 1800h</del>	55 dB	<del>85 dB</del>
			Public	<del>1800h - 2000h</del>	4 <del>5 dB</del>	<del>75 dB</del>
			Holidays	<del>2000h - 0630h</del> N/A – no works	4 <del>5 dB</del>	<del>75 dB</del>
					jied buildings	
			All	0730h - 1800h	70 dB	
				1800h – 0730h	75 dB	



NOR D3 Condition 24	FHLD supports proposed Condition 24 Traffic Noise. However, it is unclear whether	Support in part	Amend proposed Condition 24 to ma
Traffic Noise	proposed Condition 24 only applies to existing buildings. As Drury is undergoing significant		and new buildings that are in place
	change and there will be a large number of dwellings constructed along Waihoehoe Road		commencing.
	before the works under NOR D3 are constructed, consideration of traffic noise effects on		
	these dwellings needs to be taken into account.		



# manage traffic noise effects on existing lace prior to construction of NOR D3

# 

# Firstgas

Submission by Firstgas Ltd

Drury Arterial Network - Ponga Road and Ōpāheke Road Upgrade // Ōpāheke North-South FTN Arterial // Waihoehoe Road East Upgrade // Jesmond to Waihoehoe West FTN Upgrade // Alteration to Designation 6707 State Highway 22 Upgrade

21 May 2021



# **Submission on Drury Arterial Network – Notice of Requirement**

#### **Submitter Details**

Submitter:	Firstgas Limited
Address for service of submitter:	c/- Beca Limited, PO Box 264, Taranaki Mail Centre, New Plymouth 4340
Telephone // Mobile:	06 759 5744 // 027 463 3031
Email:	john.mccall@beca.com
Contact Person:	John McCall, Senior Planner

#### **Submission**

- This submission relates to the five Notice of Requirements ("NoR"s) in relation to the Drury Arterial Network ("Project") – specifically, NoR D1 – D5.
- Firstgas Ltd's ("Firstgas") transmission lines and associated infrastructure are located within the Project area.
- This submission relates to parts of the project which potentially impact on the safe, efficient and effective operation, maintenance, replacement, upgrade, removal and/or development of the gas network within the Project area, as well as the ability to access that network.

### **General View**

- Firstgas neither supports nor opposes the project.
- While further design refinement is required and much of the detail pertaining to enabling and protecting Firstgas's assets within the Project area is yet to be discussed and agreed through detailed design, Firstgas is generally supportive of the framework presented in the Application for managing the effects on its assets, specifically:
  - (a) That the Project provides for the safe, efficient, and effective operation, maintenance, replacement, upgrade, removal and / or development of the gas transmission network (including ancillary equipment) within the Project area both during construction and the longer term;
  - (b) The provision of access for maintenance at all reasonable times, or emergency works at all times during construction activities is afforded to network utility operators through the Network Utilities Management Plan ("NUMP"); and
  - (c) The protection of the gas transmission network (including ancillary equipment) from third party land use and development both during construction and the longer term.

# **Decision Requested**

 Firstgas seeks that if approved, a framework for both enabling and protecting the gas transmission network (including ancillary equipment) is established. Firstgas notes such a framework is generally provided for in the Application (as discussed further in this submission).

# **Public Hearing**

 At this stage, and to protect its interests in the process, Firstgas would like to present its views at a public hearing.



# **Trade Competition Statement**

Firstgas is not a trade competitor.

# Firstgas Ltd: Submission Documentation (NoR D1 – D5)

## **1** Introduction to Firstgas Ltd

Following the purchase of the gas transmission network from Vector Gas Ltd on 20 April 2016, Firstgas is now the owner and operator of approximately 2500km of high-pressure natural gas transmission pipelines throughout the North Island.

Pursuant to section 167 of the Resource Management Act 1991 ('RMA') (and section 15 of the Interpretation Act 1999), the Minister for the Environment gave notice on 5 July 2016 that the Amendment of Resource Management (Approval of National Gas Corporation of New Zealand Ltd as a Requiring Authority) Notice 1994, dated 22 July 2009 has been amended by replacing "Vector Gas Limited" with "Firstgas Limited". A copy of this notice can be supplied on request.

Firstgas' below ground gas transmission pipelines, supported by ancillary above-ground infrastructure, deliver gas from production stations in Taranaki through to various towns and locations throughout the North Island.

# 2 Understanding of the Project

Waka Kotahi NZ (formally the 'New Zealand Transport Agency') and Auckland Transport (**"AT**") have lodged five NoRs for the Project. These NoRs propose to alter an existing designation (no. 6707) for State Highway 22 in Drury (hereafter referred to as **"NoR D1**") and propose four new designations (referred to as **"NoR D2 – D5**") for future strategic transport corridors to support the planned urban growth in the Drury-Ōpāheke area of Auckland.

Firstgas understands the need for this route protection and agrees that it is critical to avoid a lack of certainty around private development investment, avoid disruption to future communities (e.g. if the infrastructure is developed following urbanisation) and / or avoid a loss in ability to influence good urban form.

However, as noted in the Drury Arterial Network Assessment of Effects on the Environment (Volume 2) report dated January 2021 (the "**Application**"), the Project will affect a range of utility providers including Firstgas.

Of note is the proposal to alter / relocate and potentially realign the existing Firstgas designation (no. 9104) which currently runs parallel to, and within, proposed NoR D4. However, Firstgas acknowledges it has been identified<sup>1</sup> as a Requiring Authority for which approval will be sought under section 177(1)(a) of the Resource Management Act 1991 ("**RMA**"), prior to any works being undertaken within its designation (no. 9104).

Firstgas understands that future design refinement is required and any potential impacts on utilities will be managed. In addition, the Application acknowledges that the requirement for ongoing

<sup>&</sup>lt;sup>1</sup> Drury Arterial Network Assessment of Effects on the Environment (Volume 2) – Section 3.5, Table 3-3





engagement with affected utility providers (including Firstgas) will be covered in the designation conditions.

# 3 Firstgas assets within the Project area

Firstgas is the Requiring Authority for an area of land designated within the Auckland Unitary Plan as No. 9104 (identified as a gas transmission pipeline). The designation traverses Mill Road (Waikato District Council boundary), Pukekohe to 65 Highbrook Drive, East Tamaki. The designation includes both the underground gas transmission pipeline and above ground ancillary infrastructure. The 'purpose' of Designation 9104 is:

- The operation, maintenance, upgrade and renewal of the existing 350mm diameter gas transmission pipeline and all ancillary structures and activities associated with these works for transportation of natural gas; and
- The design, construction, operation, maintenance and renewal of a new pipeline generally alongside the existing pipeline and all ancillary structures and activities associated with these works for transportation of natural gas.

In addition to the aforementioned designation, Firstgas assets within the proposed Project area include both an aboveground valve site at 211 Waihoehoe Road (subject to NoR D3) and an additional gas transmission line which intersects both NoR D2 (Bremner Road) and NoR D1 (State Highway 22). It is noted that this gas transmission line is not designated. Protection is afforded to this gas transmission line via an easement only.

Firstgas is continuing discussions with Waka Kotahi and AT regarding the proposed programme of works. To date, these discussions have included the opportunity to review and provide comments on both the draft General Arrangement Drawings and draft condition for the NUMP for consideration.

# 4 Firstgas operating standards and codes

Firstgas has an obligation to ensure the safety of the pipeline network and the people living and working near this network. It operates under industry codes and standards which are strictly adhered to considering the nature of its assets and operations. Compliance with the technical requirements specified in these codes and standard ensures the protection and integrity of the pipeline is maintained.

Pipelines are required to meet the safety and operational requirements of the Health and Safety in Employment (Pipelines) Regulations 1999 and the operating code Standard AS2885 Pipelines – Gas and Liquid Petroleum (AS2885). In addition, Firstgas also have a number of in-house developed safety procedures that are applied to complete work that is commensurate with its' legislative requirements.

Adherence to these requirements ensures that Firstgas' maintenance and minor upgrading related activities will be undertaken safely - including for any works to relocate pipelines. Any changes to Firstgas' gas transmission network are required to be notified to Ministry of Business, Innovation & Employment under the requirements of the existing gas transmission pipeline authorisation.

Third party interference is one of the main risks to the safety and integrity of the underground pipelines. Activities which may affect the gas pipelines should take into account the location and protection requirements of the pipelines. Activities in the vicinity of gas transmission pipeline and ancillary equipment should be carried out in such a way so as not to compromise the safe and efficient operation of the gas transmission network.



The safety of its employees', contractors and the general public is of paramount importance to Firstgas.

# 5 Submission

Firstgas neither supports nor opposes the Project. Further design refinement is required and much of the detail pertaining to enabling and protecting Firstgas's assets within the Project area will be discussed and agreed through detailed design.

However, Firstgas is generally supportive of the framework presented in the Application for managing the effects on utility providers. In particular, Firstgas supports:

- Recognition that the written consent of Firstgas (as the Requiring Authority for designation no. 9104) will be required under section 177(1)(a) of the RMA prior to any works being undertaken within its designation<sup>1</sup>.
- 2) Confirmation that there are potential issues for the management and operation of the highpressure transmission pipelines within the Project area – notably the planned growth surrounding these assets<sup>2</sup>.
- Acknowledgement that engagement with Firstgas will continue particularly at the detailed design stage<sup>2</sup>.
- 4) In principle, the proposed process for managing effects on the gas transmission network via a NUMP – subject to refinement of conditions through the ongoing engagement up to and during the detail design stage. Firstgas acknowledges that the NUMP will set out a process to be followed for Firstgas and Waka Kotahi / AT to work together during the detailed design and construction phases of the Project to manage construction and ongoing operational effects on the gas transmission network. In particular, Firstgas supports the proposed condition in the NUMP pertaining to the provision of access for maintenance at all reasonable times, or emergency works at all times during construction activities<sup>3</sup>.

Therefore, in principle, Firstgas **supports** the strategic objective of the Project and the framework presented in the Application regarding the management of effects on utility providers.

In the interest of transparency, the primary concerns of Firstgas regarding this Project are:

- The maintenance of Firstgas' ability to ensure the safety of the pipeline network and the people living and working near this network (including the ability to undertake any operational and / or maintenance works without hinderance). This includes the provision of access for both maintenance and emergency works.
- The management of any adverse effects of development or activities in close proximity to the existing gas network to the extent that adverse effects on the network are avoided or mitigated.

<sup>&</sup>lt;sup>3</sup> Drury Arterial Network Assessment of Effects on the Environment (Volume 2) – Section 9.10.2.



<sup>&</sup>lt;sup>2</sup> Drury Arterial Network Assessment of Effects on the Environment (Volume 2) – Section 5.2.2.6.

- 3) In the event of the requirement to realign / relocate infrastructure, that a robust conditioned process (including agreements) is provided. It is Firstgas' expectation that its own contractors will undertake pipeline relocation works as a result of the nature of the work.
- 4) Any costs arising from the physical works, easement establishment, designation variations etc. associated with the Project are not allocated to Firstgas.

It is considered that adherence to the framework presented in the Application for managing the effects on utility providers will address these concerns.



#### SUBMISSION ON NOR PROJECT D3 – WAIHOEHOE ROAD EAST UPGRADE (AUCKLAND TRANSPORT) BY KĀINGA ORA HOMES AND COMMUNITIES

TO: Auckland Council
 Private Bag 92300
 Victoria Street West
 Auckland 1010
 Submission via email: unitaryplan@aucklandcouncil.govt.nz

**KĀINGA ORA HOMES AND COMMUNITIES** ("**Kāinga Ora**") at the address for service set out below makes the following submission on Project D3 – Proposed Designation Waihoehoe Road East Upgrade (Auckland Transport).

#### Background

- Kāinga Ora was established in 2019 under the Kāinga Ora-Homes and Communities Act 2019. Kāinga Ora consolidates Housing New Zealand Corporation, HLC (2017) Ltd and parts of the KiwiBuild Unit. Under the Crown Entities Act 2004, Kāinga Ora is listed as a Crown entity and is required to give effect to Government policies.
- 2. Kāinga Ora is now the Government's delivery entity for housing and urban development. Kāinga Ora will therefore work across the entire housing spectrum to build complete, diverse communities that enable New Zealanders from all backgrounds to have similar opportunities in life. As a result, Kāinga Ora has two core roles:
  - (a) being a world class public housing landlord; and
  - (b) leading and co-ordinating urban development projects.
- 3. Kāinga Ora's statutory objective requires it to contribute to sustainable, inclusive, and thriving communities that:
  - (a) provide people with good quality, affordable housing choices that meet diverse needs; and
  - (b) support good access to jobs, amenities and services; and

4. Kāinga Ora is focused on delivering quality urban developments by accelerating the availability of build-ready land, and building a mix of housing including public housing, affordable housing, homes for first home buyers, and market housing of different types, sizes and tenures.

cultural well-being of current and future generations.

(C)

- 5. The public housing portfolio managed by Kāinga Ora in Auckland comprises approximately 29,500 dwellings<sup>1</sup>. Auckland is a priority to reconfigure and grow Kāinga Ora's housing stock to provide efficient and effective public and affordable housing that is aligned with current and future residential demand in the area, and the country as a whole.
- 6. Kāinga Ora has a shared interest in the community as a key stakeholder, alongside local authorities. Kāinga Ora's interests lie in the provision of public housing to persons who are unable to be sustainably housed in private sector accommodation, and in leading and co-ordinating residential and urban development projects. Kāinga Ora works with local authorities to ensure that appropriate services and infrastructure are delivered for its developments.
- 7. In addition to its role as a public housing provider, Kāinga Ora also has a significant role as a landowner, landlord, rate payer and developer of residential housing. Strong relationships between local authorities and central government are key to delivering government's priorities on increasing housing supply.
- 8. Policy decisions made at both central and local government level have impacts on housing affordability. The challenge of providing affordable housing will require close collaboration between central and local government to address planning and governance issues to reduce the cost of construction, land supply constraints, infrastructure provisions and capacity as well as an improved urban environment.
- 9. Kāinga Ora is interested in all issues that may affect the supply and affordability of housing. These include the provision of services and infrastructure and how this may impact on Kāinga Ora existing and planned housing, community development and Community Group Housing ("CGH") suppliers.

2

<sup>&</sup>lt;sup>1</sup> As of March 2021; https://kaingaora.govt.nz/publications/housing-statistics/

- 10. In addition to the above, Kāinga Ora will play a greater role in urban development in New Zealand. The legislative functions of Kāinga Ora, as outlined in the Kāinga Ora Act, illustrate this broad mandate and outline two key roles of Kāinga Ora in that regard:
  - a) initiating, facilitating and/or undertaking development not just for itself, but in partnership or on behalf of others; and
  - b) providing a leadership or coordination role more generally.
- 11. Notably, Kāinga Ora's statutory functions in relation to urban development extend beyond the development of housing (which includes public housing, affordable housing, homes for first time buyers, and market housing) to the development and renewal of urban environments, as well as the development of related commercial, industrial, community, or other amenities, infrastructure, facilities, services or works.

#### Scope of Submission

12. The submission relates to the Notice of Requirement ("**NoR**") for a new designation to upgrade Waihoehoe Road East Upgrade (Project D3) in its entirety.

#### The Submission is:

- 13. Kāinga Ora supports the NoR in part, which seeks to upgrade Waihoehoe Road east of Fitzgerald Road to Drury Hills Road to a two lane arterial with separated active transport facilities (Project D3). This is subject to Kāinga Ora's relief being granted and matters raised in its submission being addressed.
- 14. In particular, but without limiting the generality of the above:
- a) Kāinga Ora supports in part the proposed NoR Project D3. The NoR's are critical to the delivery of transportation infrastructure that is necessary to give effect to the Drury Ōpāheke Structure Plan but also to support the live zoning sought by the various parties of the Drury Plan Change applications.
- b) Kāinga Ora considers the designation process is appropriate due to their regional significance and the ability of the designation process to avoid unreasonable delay and the relatively certainty it will provide from a regulatory perspective in the wider context of infrastructure delivery in Drury.

- c) Kāinga Ora generally supports the proposed conditions of the designation and the use of the mechanisms outlined to avoid, remedy, or mitigate potential adverse effects, including but not limited to: Stakeholder and Communication Management Plans (SCMP), Construction Traffic Management Plan (CTMP), Cultural Advisory Report, Cultural Monitoring Plan, Heritage and Archaeological Management Plan (HAMP), Urban and Landscape Design Management Plan (ULDMP), Pre-construction survey, Bird Management Plan (BMP), Tree Management Plan (TMP), Construction Environmental Management Plan (CEMP), Construction Noise and Vibration Management Plan (CNVMP), Construction Noise and Vibration Management Plan (CNVMP), Construction Noise and Vibration Management Plan (CNVMP), Construction Noise and Vibration Monitoring Schedule (CNVMS) and Network Utility Management Plan (NUMP).
- d) Kāinga Ora supports as-notified the use of the outlined mechanisms to regularly communicate with the community, stakeholders and land owners/occupiers during construction, including timeframes, including but not limited to: SCMP, CNVMP, CNVMS, CTMP, CEMP, S176(1)(b) RMA approval process.
- 15. Notwithstanding the general support of Project D3, Kāinga Ora opposes in part the proposed spatial extent of the proposed designation (Project D3) where the spatial extent of the designation exceeds the land required for the works. It is likely that urban development may commence adjacent to the proposed alteration to the designation before Project D3 is complete. The timing for urbanisation of the Drury Ōpāheke plan change areas relative to the implementation of the Project is unconfirmed. Although the designation would not preclude the continued use of any affected land, anyone (other than the requiring authority with an earlier designation) would be restricted from carrying out work on the designated land that would prevent or hinder the designated work without first obtaining the requiring authority's consent. Therefore, Kāinga Ora suggest that the extent of land required for construction purposes is confirmed by the requiring authority at this time, which should be limited to only the amount of land necessary for construction purposes.
- 16. Additionally, it is noted in accordance with the definitions of the AUP, the front yard setback is "a line parallel to that front boundary, restriction or <u>designation</u>". Therefore, the front yard for sites adjoining the designation will set back from the designation extent and effect development on these sites. This may lead to unintended outcomes where cumulatively, large areas of land are inefficiently utilised for urban development as a result of the front yard application noted above.
- The proposed alteration to the designation includes land required for temporary works.
   On completion of the works, the designation boundary will be reviewed and may be

removed from any land not required for the on-going operation, maintenance, or mitigation of effects of the project. The removal of any land no longer required for the on-going operation, maintenance or mitigation of effects of the project, should be undertaken as soon as practicable to provide certainty to adjacent land owners. While Kāinga Ora generally supports this notion, it is sought that an indicative timeframe is incorporated into the designation conditions to provide better certainty to affected land owners as to when the requiring authority may seek to remove the designation from their land.

- 18. This has implications on potential development outcomes, as any redevelopment of sites adjoining the designation corridor may become significantly set back from the road frontage, leading to adverse urban design and streetscape outcomes.
- 19. The indicative designs do not appear to include frequent crossing points for pedestrians and/or cyclists across each arterial. Therefore, there is the potential for the proposed arterials to create a severance effect, which would negatively impact on future development of adjoining properties. Kāinga Ora recommend that the indicative design drawings are updated to confirm that access across the designated route is provided for. Otherwise, a condition should be included in the designation to the effect that pedestrian and cycling access be provided across the route to avoid severance of land on either side of the State Highway.
- 20. The indicative design drawings for D3 appear to propose steep slopes on either side of the road corridor as a result of battering slopes for construction purposes; resulting in a slope up to a 1 in 3 gradient. This land is likely to be relinquished once the construction is complete. However, the steepness of the land is likely to result in adverse effects to adjoining property owners as it is too steep for safe vehicular access to the site. Adverse effects associated with potential stormwater runoff may also be exacerbated by a steep gradient. Kāinga Ora seek that any battered slopes on private property be left to a permitted gradient for safe and efficient vehicle access as per the Auckland Unitary Plan (Operative in Part) standards, before land is relinquished from the designation.

#### **Relief Sought**

- 21. Kāinga Ora seeks the following decision from Auckland Council on NoR Project D3:
  - (a) That the spatial extent of the NoR is reviewed so that it may be refined to minimise the extent of effected land, or methods are introduced to ensure that

5

land set aside for construction staging does to compromise efficient land use development. in the meantime. Only the area of land required for construction and infrastructure should be included in the NoR;

- (b) That the preparation of the Urban and Landscape Design Management Plan (ULDMP) will specifically address and account for land that will be used for temporary works and subsequently removed from the designation upon completion of construction works, so as to ensure an efficient land use outcome is achieved.
- (c) That condition 3 (Designation Review) should include a timeframe on both
  - (i) When the extent of the designation will be reviewed; and
  - (ii) When the Requiring Authority will give notice to Auckland Council in accordance of section 182 of the RMA for the removal of those parts identified above

to provide certainty to adjacent land owners and to ensure that the designation is expeditiously removed, ensuring that land being developed adjacent to the designation is not required to apply a yard setback arbitrarily, which may result in inefficient land use and poor frontage outcomes.

- (d) That the gradient of land adjoining the road corridor should be reviewed and minimised to ensure:
  - safe pedestrian and vehicular access can be provided to the adjoining sites, following the completion of construction; and
  - (ii) no adverse effects associated with potential stormwater runoff from roads to adjoining sites.
- (e) For the avoidance of doubt, the applicant should be complying with the World Health Organisation's community noise standards report in relation to Operational Noise Limits. It is unclear as to whether the NZS noise standards incorporated into the proposed designation conditions comply with these limits.
- (f) The provision of suitable pedestrian and/or cyclist access across the proposed routes should be reviewed and included to avoid severance effects between land on either side of the State Highway.

- (g) Such further or other relief, or other consequential or other amendments, as are considered appropriate and necessary to address the concerns set out herein.
- (h) Any other alternative or consequential relief to give effect to this submission.
- 22. In the absence of the relief sought, Project D3:
  - (a) is contrary to the sustainable management of natural and physical resources and is otherwise inconsistent with Part 2 of the Act;
  - (b) will compromise development outcomes;
  - (c) will in those circumstances impact on the ability of people and communities to provide for their social, economic and cultural wellbeing.
- 23. Kāinga Ora does not consider it can gain an advantage in trade competition through this submission.
- 24. Kāinga Ora wishes to be heard in support of this submission.
- 25. If others make a similar submission, Kāinga Ora would be willing to consider presenting a joint case with them at hearing.

Dated this 21st day of May 2021

**Brendon Liggett** Manager – Development Planning Kāinga Ora Homes and Communities

# ADDRESSES FOR SERVICE:

Campbell Brown Planning Ltd	Kāinga Ora – Homes and Communities
PO Box 147001	PO Box 74598
Auckland	Greenlane, Auckland
Attention: Michael Campbell	Attention: Tammy Billman

Email: michael@campbellbrown.co.nz

Email: developmentplanning@hnzc.govt.nz The following customer has submitted a Notice of Requirement online submission.

#### **Contact details**

Full name of submitter: Susan Andrews

Organisation name: Heritage New Zealand Pouhere Taonga

Full name of your agent:

Email address: sandrews@heritage.org.nz

Contact phone number: 09 302 9920

Postal address:

#### Submission details

Name of requiring authority: Auckland Transport

The designation or alteration: Drury Arterials Network: Waihoehoe Road East Upgrade (Auckland Transport)

The specific provisions that my submission relates to are: Please see attached submission.

Do you support or oppose the Notice of Requirement? I or we support the Notice of Requirement.

The reason for my or our views are: Please see attached submission.

I or we seek the following recommendation or decision from Auckland Council: Please see attached submission.

Submission date: 21 May 2021

Supporting documents HNZPT Submission - NoR D3 - (Waihoehoe East) - 21 05 21.pdf

#### Attend a hearing

Do you wish to be heard in support of your submission? Yes

Would you consider presenting a joint case at a hearing if others have made a similar submission? Yes

#### Declaration

I accept and agree that:

- by taking part in this public submission process that my submission (including personal details, names and addresses) will be made public,
- I or we must serve a copy of the submission on the person who gave the notice of

requirement as soon as reasonably practicable after submitting to Auckland Council.



HERITAGE NEW ZEALAND Pouhere Taonga

21<sup>st</sup> May 2021

Auckland Council Private Bag 92300 Auckland 1142

Dear Sir or Madam

SUBMISSION OF HERITAGE NEW ZEALAND POUHERE TAONGA TO NOTICE OF REQUIREMENT TO DESIGNATE LAND

To: Auckland Council

Name of submitter: Heritage New Zealand Pouhere Taonga

- 1. This is a submission on a notice of requirement from Auckland Transport for a new designation:
  - To upgrade Waihoehoe Road east of Fitzgerald Road to Drury Hills Road to a two lane arterial with separated active transport facilities.
- 2. The specific parts of the application that this Heritage New Zealand submission relates to are:
  - The entire proposal and its effects on historic heritage and Māori cultural values.
- 3. Heritage New Zealand submission is:
  - Heritage New Zealand supports the proposal with amendments.
- 4. The reasons for Heritage New Zealand's position are as follows:
  - Heritage New Zealand Pouhere Taonga (formerly New Zealand Historic Places Trust) is an autonomous Crown Entity with statutory responsibility under the Heritage New Zealand Pouhere Taonga Act 2014 (HNZPTA) for the identification, protection, preservation and conservation of New Zealand's historical and cultural heritage. Heritage New Zealand is New Zealand's lead agency for heritage protection.
  - Heritage New Zealand supports the proposed Heritage and Archaeology Management Plan (HAMP) condition for the designation to undertake further desktop and field research to inform detailed design before construction commences; to confirm methods for identification and assessment of historic heritage and potential historic heritage sites; and to help determine the appropriate forms of mitigation such as interpretation within the designation, including setting out HNZPTA authority requirements.
  - Heritage New Zealand supports the proposed condition requiring a built heritage assessment to be completed of the of the former railway worker's residence at 18 Waihoehoe Road, and further its relocation to an appropriate site within the locality in a position that retains a relationship to the railway line.

#12

- Heritage New Zealand supports the specific recommendations for detailed design and construction work made in the Assessment of Effects on Historic Heritage as overarching principles to be followed:
  - Wherever possible, known (historic heritage) sites should be avoided, (including in relation to temporary construction works areas, such as lay downs, silt fencing, water bunds and spoil heaps).
  - Where archaeological sites are suspected of extending into the works area, further research including non-invasive techniques and possible Section 56 authority investigations under the HNZPTA should be undertaken to clarify site extents and effects of construction.
- Heritage New Zealand considers that minor amendments to the proposed HAMP condition (as detailed in Appendix A), should be made to ensure historic heritage matters are considered and addressed in accordance with the RMA definition of historic heritage, and that archaeological resources are not split out as a separate consideration (whilst acknowledging the need to identify those places that have specific requirements as pre-1900 archaeological sites in accordance with HNZPTA), but are considered in the context of all historic heritage resources that contribute to an understanding and appreciation of New Zealand's history and culture.
- Heritage New Zealand considers that the conditions should include provision for mitigation of adverse effects on historic heritage across the designation via interpretation of the heritage sites and landscapes that will be lost and/or altered by the project works, (including via incorporation into detailed design), to enable increased public awareness and amenity of the historic heritage of the area.
- Interpretation should be inclusive of all layers of histories/narratives represented across the designation relating to the historic heritage of the area, in accordance with the principles of the ICOMOS New Zealand Charter for the Conservation of Places of Cultural Heritage Value, 2010, specifically Principle 2. 'Understanding cultural heritage value'.

#### **Cultural Values**

 Heritage New Zealand supports proposed designation conditions which seek to ensure ongoing involvement of Mana Whenua in project design and construction and the continued recognition of Mana Whenua cultural values throughout the project lifecycle.

This includes provision for Mana Whenua involvement in the preparation of a Cultural Advisory Report, in the development of other management plans (including the HAMP and Urban and Landscape Design Management Plan), and in the preparation of a Cultural Monitoring Plan.

• The AEE states that the Historic Summary prepared by Ngāti Tamaoho has been used as a reference by the project team. While acknowledging the consultation that has occurred to this point and proposals for its continuation, along with the proposed Cultural Advisory Report, Heritage New Zealand considers the delivery of roading projects within the designations should be informed by Cultural Impact Assessments from all Iwi with interests in these areas. The current summary document is not an adequate substitute for the full documentation of Maori cultural values, interest and associations, and the potential impacts of the project on these.

#### 5. Heritage New Zealand seeks the following decision:

- That the Notice of Requirement application be granted subject to amendments to the designation conditions as detailed in Appendix A attached.
- Any alternative, further or consequential relief necessary to address the matters outlined in this submission.

#### 6. Heritage New Zealand wishes to be heard in support of our submission.

7. If others make a similar submission, Heritage New Zealand will consider presenting a joint case with them at the hearing.

Yours sincerely

7 Ruy rats

Sherry Reynolds Director Northern Region

Contact Details: Susan Andrews Planner Mid-Northern Area Northern Region HNZPT Email: <u>PlannerMN@heritage.org.nz</u> SAndrews@heritage.org.nz

itage.org.nz

#### **APPENDIX A – DESIGNATION CONDITIONS AMENDMENTS SOUGHT**

#### 22. <u>Historic</u> Heritage and Archaeology Management Plan (HHAMP)

- (a) A HHAMP shall be prepared in consultation with Council, HNZPT and Mana Whenua prior to the Start of Construction for a Stage of Work.
- (b) The objective of the HHAMP is to protect historic heritage and to remedy and mitigate any residual effects as far as practicable appropriate. To achieve the objective, the HHAMP shall identify:
  - methods for the identification and assessment of potential <u>historic built</u> heritage and archaeological-places and sites <u>(including built and archaeological sites)</u> within the Designation to inform detailed design.
  - known and potential historic heritage places and archaeological sites and potential archaeological sites within the Designation, including identifying any archaeological sites for which an Archaeological Authority under the HNZPTA will be sought or has been granted;
  - (iii) any unrecorded archaeological sites or post-1900 heritage sites within the Designation, which shall also be documented and recorded in the NZAA SRS (ArchSite) and/or the CHI;
  - (iv) roles, responsibilities and contact details of project personnel, Mana Whenua representatives, and relevant agencies involved with heritage and archaeological matters including surveys, monitoring of project works, compliance with AUP accidental discovery rule, and monitoring of conditions;
  - (v) specific areas to be investigated, monitored and recorded to the extent these are directly affected by the project;
  - (vi) the proposed methodology for investigating and recording post-1900 <u>historic</u> heritage sites (including buildings) that need to be demolished or relocated, including details of their condition, measures to mitigate any adverse effects and timeframe for implementing the proposed methodology, in accordance with the HNZPT <u>Archaeological Gg</u>uidelines <u>Series No.</u> <u>1</u> (AGS 1A): Investigation and <u>R</u>recording of <u>Bb</u>uildings and <u>S</u>standing <u>S</u>structures (<u>4 July</u> <u>2014November 2018</u>), or any subsequent version; <u>and in relation to built heritage, the</u> <u>International Council on Monuments and Sites New Zealand Charter 2010;</u>
  - (vii) methods to acknowledge cultural values identified through Condition 8 where archaeological sites also involve Ngā Taonga Tuku Iho (treasures handed down by our ancestors) and where feasible and practicable to do so;
  - (viii) methods for protecting or minimising adverse effects on <u>historic</u> heritage <u>and archaeological</u> <u>places and</u> sites within the Designation during project works as far as practicable</u> <u>appropriate</u>, (for example fencing around <u>historic</u> heritage <u>and archaeological places and</u> sites to protect them from damage during construction);
  - (ix) measures to mitigate adverse effects on historic heritage that enable increased public awareness and amenity if the historic heritage if the area, including interpretation, and donation of found items (as appropriate); and
  - (ix) training requirements and inductions for contractors and subcontractors on <u>historic</u> heritage <u>and archaeological places and</u> sites within the Designation <u>(other than where an</u> <u>archaeological authority is in place)</u>, and legal obligations relating to accidental discoveries of human remains and kõiwi; an archaeological site; a Maori cultural artefact/taonga <u>tuturu; or a protected New Zealand object as defined in the Protected Objects Act 1975</u> <u>(including and fossil or sub fossil)</u>. The training shall be undertaken prior to the Start of Construction, under the guidance of a Suitably Qualified and Experienced Person and Mana Whenua representatives (to the extent the training relates to cultural values identified under Condition 8).

Advice Note: The requirements for accidental discoveries of heritage items are set out in Rule E11.6.1 of the AUP.

NoR D4 Submissions

# Before you fill out the attached submission form, you should know:

You need to include your full name, an email address, or an alternative postal address for your submission to be valid. Also provide a contact phone number so we can contact you for hearing schedules (where requested).

By taking part in this public submission process your submission will be made public. The information requested on this form is required by the Resource Management Act 1991 as any further submission supporting or opposing this submission is required to be forwarded to you as well as Auckland Council. Your name, address, telephone number, email address, signature (if applicable) and the content of your submission will be made publicly available in Auckland Council documents and on our website. These details are collected to better inform the public about all consents which have been issued through the Council.

Please note that your submission (or part of your submission) may be struck out if the authority is satisfied that at least one of the following applies to the submission (or part of the submission):

- It is frivolous or vexatious.
- It discloses no reasonable or relevant case.
- It would be an abuse of the hearing process to allow the submission (or the part) to be taken further.
- It contains offensive language.
- It is supported only by material that purports to be independent expert evidence, but has been prepared by a person who is not independent or who does not have sufficient specialised knowledge or skill to give expert advice on the matter.

#01

# Submission on a requirement for a designation or an alteration to a designation subject to full or limited notification

Sections 168A,169, 181, 189A, 190, and 195A of the Resource Management Act 1991 FORM 21



Send your submission to <u>unitaryplan@aucklandcouncil.govt.nz</u> or	For office use only Submission No:
post to : Attn: Planning Technician Auckland Council Level 24, 135 Albert Street Private Bag 92300 Auckland 1142	Receipt Date:
Submitter details	

# Full Name or Name of Agent (if applicable)

Mr/Mrs/Miss/Ms(Full Name)

Nick Roberts - Barker and Associates

Organisation Name (if submission is made on behalf of Organisation) Kiwi Property No.2 Limited

Address for service of Su	bmitter
---------------------------	---------

Address for service of Submitter		Kiwi Property no.2 Limited c/- Barker and Associates (Attn: Nick Roberts)		
		PO Box 1986, Shortland Street, Auckland 1140		
Telephone:	029 666 8330	Fax/Email: nickr@barker.co.nz		

Contact Person: (Name and designation if applicable)

#### This is a submission on a notice of requirement:

By:: Name of Requiring Authority Auckland Transport

A new designation or alteration to For: an existing designation (describe) NoR D4: Opaheke North-South FTN Arterial

# The specific parts of the above notice of requirement that my submission relates to are: (give details):

Refer to attached submission.

My submission is:	
In support of the notice of requirement	In opposition to the notice of Requirement 🛛
Neutral	
The reasons for my views are:	
As set out in the attached submission.	

(continue on a separate sheet if necessary)

**I seek the following recommendation or decision from the Council** (give precise details including the general nature of any conditions sought).

As set out in the attached submission.

 I wish to be heard in support of my submission
 ✓

 I do not wish to be heard in support of my submission
 □

 If others make a similar submission, I will consider presenting a joint case with them at a hearing
 ✓

Signature of Submitter (or person authorised to sign on behalf of submitter)

19/05/2021

Date

Notes to person making submission:

If you are making a submission to the Environmental Protection Authority, you should use Form 16B.

You must serve a copy of your submission on the person who gave the notice of requirement as soon as reasonably practicable after you have served your submission on the Council (unless the Council itself, as requiring authority, gave the notice of requirement)

If your submission relates to a notice of requirement for a designation or alteration to a designation and you are a trade competitor of the requiring authority, you may make a submission only if you are directly affected by an effect of the activity to which the requirement relates that:

- (a) Adversely affects the environment, and
- (b) Does not relate to trade competition or the effects of trade competition.

#### Submission on a Requirement for a Designation or an Alteration to a Designation

To: Auckland Council

#### SUBMITTER DETAILS

Name of Submitter: Kiwi Property No.2 Limited ("Kiwi Property")

- Kiwi Property makes this submission on a new designation for a four lane Frequent Transit Network arterial with separated transport facilities from Hunua Road to Waihoehoe Road ("NOR D4") lodged by Auckland Transport in accordance with Sections 168A, 169, 181, 189A, 190, and 195A of the Resource Management Act (RMA) 1991 as follows.
- 2. Kiwi Property could not gain advantage in trade competition through this submission.
- 3. Kiwi Property is directly affected by effects of the subject matters of the submission that
  - a. adversely affects the environment; and
  - b. do not relate to trade competition or the effects of trade competition.
- 4. Kiwi Property wishes to be heard in support of their submission.
- 5. If any other submitters make a similar submission, Kiwi Property will consider presenting a joint case with them at the hearing.

#### **OVERVIEW OF KIWI PROPERTY**

- 6. Kiwi Property is one of the leading property development and investment companies in New Zealand. Over the last 30 years Kiwi Property has developed a number of New Zealand's largest developments and currently owns and manage multiple large-scale retail and office developments in Auckland including existing centres such as Sylvia Park, Lynn Mall and The Base (Hamilton). Kiwi Property focuses on delivering the best retail and workplace experiences possible.
- 7. Kiwi Property has an interest in the Drury Arterials Network that is greater than the interest of the general public. Kiwi Property has a significant landholding of 52 hectares of land on Flanagan Road, Fitzgerald Road and Brookfield Road, Drury that would be directly affected by the Drury Arterials Network. By way of background, Kiwi Property has requested a private Plan Change (**PC48**) to the AUP to rezone 95 hectares of Future Urban zoned land



**Urban & Environmental** 

in Drury East to a mix of Business - Metropolitan Centre, Business - Mixed Use and Open Space-Informal Recreation zones. The Drury Arterials Network NORs therefore have the potential to give rise to adverse effects that would directly affect Kiwi Property given the proximity of Kiwi Property's land interests to NOR D4 and PC48.

#### SCOPE OF SUBMISSION

- 8. The submission relates to NOR D4 as a whole.
- 9. Kiwi Property generally supports the purpose and intent of the Drury Arterials Network as they would support the future urbanisation and development of Drury. However, Kiwi Property **opposes** NOR D4 for the reasons below which include but are not limited to:
  - a. The use of multi-lane roundabouts as opposed to signalised intersections which are considered to result in better outcomes in terms of road safety, adjusting to uneven traffic flows and more efficient use of land.
  - b. Kiwi Property also opposes the extent of the proposed designation boundary. There does not appear to be a logical rationale for the extent of the designation boundary, which, in many locations, extends far beyond the anticipated extent of works. For example, in drawing no. SGA-DRG-STH-004-CI-5206 Rev E, the distance between works / fill batters and the proposed designation boundaries varies from 6 – 24m.
  - c. The proposed extent of the designation boundaries is considered unnecessary and has the consequential effect of unduly restricting the future development potential of a significant portion of land in this part of Drury because no person may do anything in relation to the designated land without the written consent of the requiring authority as section 176 of the RMA would apply. This does not represent the sustainable use and development of natural and physical resource, will not meet the sustainable management purpose of the RMA.

#### **RELIEF SOUGHT**

- 10. Kiwi Property seeks the following relief on NOR D4:
  - a. That the use of multi-lane roundabouts within NOR D4 be reviewed;
  - b. That the extent of the designation boundary of NOR D4 be reviewed and reduced; and
  - c. That Schedule 1 of the proposed conditions of NOR D4 be amended following review of the use of multi-lane roundabouts and the extent of the designation boundary.



**Urban & Environmental** 

#### Address for Service:

Barker & Associates Ltd Attn: Nick Roberts PO Box 1986 Shortland Street Auckland 1140

Contact Number: 029 666 8330 Email: <u>nickr@barker.co.nz</u>

#### Copied to:

Kiwi Property No.2 Limited c/- David Schwartfeger, Development Manager Email: <u>David.Schwartfeger@kp.co.nz</u>



## Before you fill out the attached submission form, you should know:

By taking part in this public submission process your submission will be made public. The information requested on this form is required by the Resource Management Act 1991 as any further submission supporting or opposing this submission is required to be forwarded to you as well as Auckland Council. Your name, address, telephone number, email address, signature (if applicable) and the content of your submission will be made publicly available in Auckland Council documents and on our website. These details are collected to better inform the public about all consents which have been issued through the Council.

Please note that your submission (or part of your submission) may be struck out if the authority is satisfied that at least one of the following applies to the submission (or part of the submission):

- It is frivolous or vexatious.
- It discloses no reasonable or relevant case.
- It would be an abuse of the hearing process to allow the submission (or the part) to be taken further.
- It contains offensive language.
- It is supported only by material that purports to be independent expert evidence, but has been prepared by a person who is not independent or who does not have sufficient specialised knowledge or skill to give expert advice on the matter.

#02

# Submission on a requirement for a designation or an alteration to a designation subject to full or limited notification

Sections 168A,169, 181, 189A, 190, and 195A of the Resource Management Act 1991 FORM 21  $\,$ 



	For office use only
Send your submission to <u>unitaryplan@aucklandcouncil.govt.nz</u> or post to :	Submission No:
	Receipt Date:
Attn: Planning Technician	
Auckland Council	
Level 24, 135 Albert Street	
Private Bag 92300	
Auckland 1142	
Submitter details	
Full Name or Name of Agent (if applicable)	
Mr/Mrs/Miss/Ms(Full	

Nick Roberts - Barker and Associates

Organisation Name (if submission is made on behalf of Organisation) Oyster Capital

#### Address for service of Submitter

Name)

Barker and As	sociates (Attn: Nick Robe	erts)	
PO Box 1986	, Shortland Street, Auc	kland 1140	
Telephone:	029 666 8330	Fax/Email: nickr@barker.co.nz	

Contact Person: (Name and designation if applicable)

#### This is a submission on a notice of requirement:

By:: Name of Requiring Authority

Auckland Transport

For: A new designation or alteration to an existing designation (describe)

NoR D4: Opāheke North-South FTN Arterial

#### The specific parts of the above notice of requirement that my submission relates to are: (give details):

Refer to attached submission.

My submission is:	
In support of the notice of requirement	In opposition to the notice of Requirement $\slashed{D}$
The reasons for my views are:	
As set out in the attached submission.	

(continue on a separate sheet if necessary)

I seek the following recommendation or decision from the Council (give precise details including the general nature of any conditions sought).

As set out in the attached submission.

 I wish to be heard in support of my submission
 Image: Comparison

 I do not wish to be heard in support of my submission
 Image: Comparison

 If others make a similar submission, I will consider presenting a joint case with them at a hearing
 Image: Comparison

Signature of Submitter (or person authorised to sign on behalf of submitter)

19.05.2021

Date

Notes to person making submission:

If you are making a submission to the Environmental Protection Authority, you should use Form 16B.

You must serve a copy of your submission on the person who gave the notice of requirement as soon as reasonably practicable after you have served your submission on the Council (unless the Council itself, as requiring authority, gave the notice of requirement)

If your submission relates to a notice of requirement for a designation or alteration to a designation and you are a trade competitor of the requiring authority, you may make a submission only if you are directly affected by an effect of the activity to which the requirement relates that:

- (a) Adversely affects the environment, and
- (b) Does not relate to trade competition or the effects of trade competition.

#### Submission on a Requirement for a Designation or an Alteration to a Designation

Attn: Planning Technician Auckland Council Level 24, 135 Albert Street Private Bag 92300 Auckland 1142

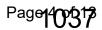
#### Name of Submitter: Oyster Capital Limited ("Oyster")

- Oyster makes this submission on a new designation for a four lane Frequent Transit Network arterial with separated transport facilities from Hunua Road to Waihoehoe Road ("NOR D4") lodged by Auckland Transport in accordance with Sections 168A,169, 181, 189A, 190, and 195A of the Resource Management Act (RMA) 1991 as follows.
- 2. Oyster could not gain advantage in trade competition through this submission.
- 3. Oyster is directly affected by effects of the subject matters of the submission that
  - a. Adversely affects the environment; and
  - b. Do not relate to trade competition or the effects of trade competition.
- 4. Oyster wish to be heard in support of their submission.
- 5. If any other submitters make a similar submission, Oyster will consider presenting a joint case with them at the hearing.

#### **Overview of Oyster**

- 6. Oyster is a proudly New Zealand owned company specialising in the predevelopment and development of land for both residential and commercial property projects across New Zealand. Oyster was formed in 2003, has since continuously and successfully delivered a number of master-planned greenfield residential subdivisions, including residential developments in Whenuapai, Beachlands and Bishop Hill.
- 7. Oyster has an interest in the Drury Arterials Network that is greater than the interest of the general public. Oyster has unconditional and conditional sale and purchase agreements in place for a significant landholding of approximately 34.65 hectares of land at 76, 76A, 116, 136 and 140 Waihoehoe Road, Drury East. In addition, by way of background, Oyster has also submitted private plan change ("PC50") to rezone 48.9 hectares of Future Urban Zone land (inclusive of the 34.65 hectares noted above) to Residential Terrace Housing and Apartment Building.
- 8. For the reasons given above, Oyster has an interest in the NOR D4 that is greater than the interest of the general public, given the proximity of Oyster's landholding on Waihoehoe Road





adjacent to NOR D4 and the PC50 area. It is considered that NOR D4 has the potential to give rise to adverse effects on the environment that would directly affect Oyster.

#### Background

- 9. Oyster have lodged an application for a referred project with the Ministry for the Environment ("MfE") for a comprehensively master planned residential development under the COVID-19 Recovery (Fast-track Consenting) Act 2020 ("the Act"). At the time of writing, Oyster's application for a referred project had been sent to Auckland Council (and various CCO's), Waka Kotahi, Transpower and other relevant government agencies for comment.
- 10. As part of the development, Oyster propose to construct the first section of the Opaheke North-South Road. This comprises a 640m length of road extending north from the Waihoehoe Road, Fitzgerald Road and Opaheke North-South Road intersection. This section of road is subject to NOR D4. It is proposed to be constructed by Oyster at no cost to Auckland Council, Auckland Transport or ratepayers.
- 11. Oyster's development has been comprehensively master planned, taking into account the transport network anticipated under the Drury-Opaheke Structure Plan 2019 ("the Structure Plan"), site specific investigations and surveys with regards to the extent of wetlands adjacent to the Opaheke North-South Road and detailed engineering and geometric design of the road, as well as consultation to date with Auckland Transport and the Supporting Growth Alliance ("SGA") on this. We note that the location and function of the Opaheke North-South Road, as well as protection of adjacent wetlands, have underpinned the overall design philosophy of the development. Oyster have designed this first section of the Opaheke North-South Road to accommodate all of the key features proposed to support the FTN function and the overall development has also been designed to protect the FTN function of the Opaheke North-South Road. In particular, Oyster's development proposes only two intersections and one vehicle crossing (for a jointly owned access lot) off this section of the Opaheke North-South Road to protect it's intended function as a future FTN arterial.

#### Scope of Submission

12. Oyster generally supports the purpose and intent of the Drury Arterials Network as they would support the future urbanisation and development of Drury. However, Oyster opposes NOR D4 for reasons which include but are limited to those given in **Attachment 1** of this submission.

#### Address for Service:

Barker & Associates Ltd Attn: Nick Roberts PO Box 1986 Shortland Street Auckland 1140



**Urban & Environmental** 

Contact Number: 029 666 8330 Email: <u>nickr@barker.co.nz</u>

**Copied to:** Oyster Capital Limited c/- Andrew McCarthy, Planning and Development Manager Email: <u>andrew@oystercapital.co.nz</u>



NOR Aspect	D4	Submission / Reasons	Support/Oppos e	Relief Sought
NOR D4 Extent		Oyster opposes the application of NOR D4 where it crosses their land interest at 116, 136 and 140 Waihoehoe Road. As set out in the background section of this submission (see paragraphs 9 – 11 above), Oyster propose to construct a substantial portion of the road as part of their development sought under the COVID-19 Recovery (Fast-track Consenting) Act 2020 and has had ongoing consultation with AT and SGA on this.	Oppose	Amend NOR D4 s land interest at 1 this is not accep submission point
		Oyster propose to construct the road to an interim cross section design (2 moving lanes within a 27m wide corridor (see Figure 1 below)), which is able to enable upgrades to four lanes (as sought under NOR D4) without unnecessary rework within a 27m wide corridor as all constructed elements from the interim stage can be retained where they are (see Figure 2 below). The road will be vested to Council upon completion of construction of the interim cross section. Oyster will construct this at no cost to Auckland Council, Auckland Transport or ratepayers.		
		As Oyster propose to fully fund and construct the two lane interim design for the first portion of the Opaheke North-South Road, and given that the road will be vested to the Council (and that the full build out anticipated under NOR D4 can be accommodated within the 27m corridor), the ability to construct this road as intended under NOR D4 will be safeguarded. As such, it is considered that there are no reasons why NOR D4 should extend into Oyster's land interest.		
		Further, the unnecessary application of NOR D4 onto Oyster's land interest is considered to unduly restrict the future development potential of the land. We note that NOR D4 would prevent any person from doing anything in relation to the designated land without the written consent of the requiring authority (as section 176 of the RMA would apply).		
		Opaheke LT 27m Interim		
		2 m 2 m 2.2 m 3.2 m 3.5 m 0.7 m 3.5 m 3.2 m 2.2 m 2 m 0.5 m Made with Streetmix (ect 0.2 m beaux veb)		
		Figure 1: Opaheke Road, 27 cross section (with two-lanes, as proposed for fast track consent application)		

Attachment 1: Oyster submission on NOR D4: New designation for a new four lane Frequent Transit Network arterial with separated transport facilities from Hunua Road to Waihoehoe Road (Auckland Transport)

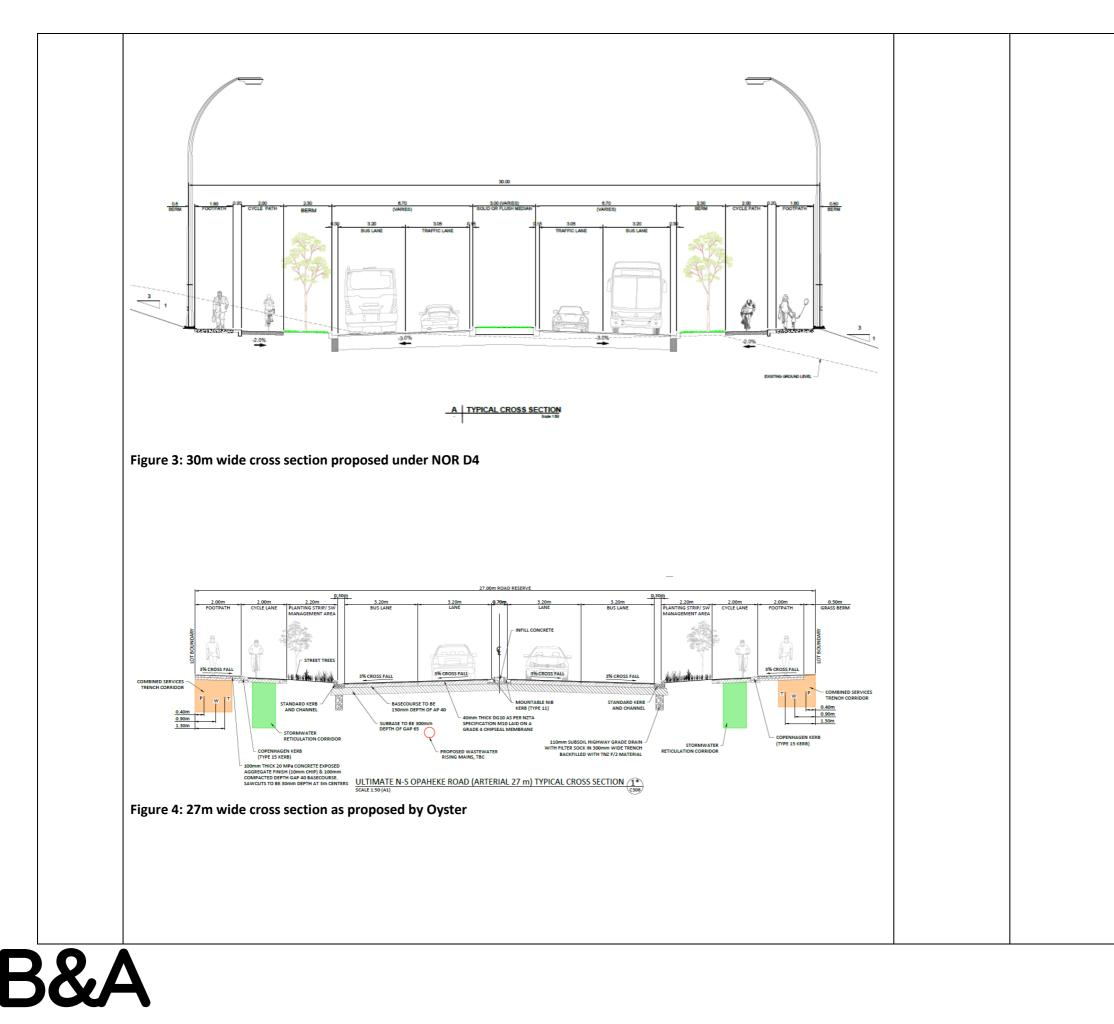


94 so that it does not apply to Oyster's t 116, 136 and 140 Waihoehoe Road. If cepted, then amend NOR D4 as per ints below

	Opaheke LT 27m		
	Figure 2: Opaheke Road, 27m cross-section (with four lanes, as proposed to upgraded by others in future)		
Opaheke North- South Road	Oyster fundamentally opposes the proposed Opaheke North-South FTN Arterial cross section as this would result in suboptimal outcomes in terms of road design / geometry and providing for the efficient use of natural and physical resources. It is considered that the proposed cross section would be inappropriate for the reasons below, which include but are not limited to:	Oppose	Reduce the 30m wide cross section
30m Cross Section	• The NOR D4 cross section requires a road corridor width of 30m (see Figure 3 below). Oyster has demonstrated that all of the key roading elements anticipated under NOR D4 can be comfortably accommodated within a road corridor width of only 27m (see Figure 2 above). A comparison table (Table 1) below demonstrates this;		
	• The proposed 3.3m wide central median is excessive, and is not required to provide directional separation, safety prevention of right turns or for pedestrian safety.		
	Alternatively, the 27m wide cross section as proposed by Oyster is considered to be a far superior outcome in terms of road design / geometry and ensuring the efficient use of natural and physical resources for the following reasons:		
	<ul> <li>As demonstrated in Table 1 below, the proposed 27m wide corridor is able to accommodate all of the key roading elements and widths (i.e., for footpaths, cycle paths, bus lanes and traffic lanes) as the 30m cross section and within a narrower road corridor. This frees up land resources, enabling land to be used for other land uses (e.g., residential development) and is a more efficient use of natural and physical resources;</li> </ul>		
	• The narrower central median proposed in the Oyster cross section is only 0.7m in width (compared to the 3.3m proposed by SGA). The reduction in central median width provides the necessary directional separation / safety prevention of right turns (except at intersections where a wider width is proposed by Oyster) while freeing up space for other roading elements;		
	• The proposed central median would be fully solid and have semi mountable kerbs. This reduces maintenance issues, and also reduces the risk of traffic blockages during incidents; and		
	• In terms of pedestrian safety, a wider central median is not considered to be required. Oyster's road design includes raised zebra crossings which do not require a median island. Pedestrian and cyclists have priority over full width of the road and will not need to stop in the middle of the road. While the 0.7m island is not wide enough to provide pedestrian refuge, it legally allows drivers to continue over their crossing half after the pedestrian has moved onto the second half of the crossing.		
	In this regard, the 27m cross section as proposed by Oyster (see Figure 4) is considered superior to the NOR D4 cross section as it provides all of the key roading features, whilst requiring less land to provide for the more efficient use of natural and physical resources to meet the purpose of the RMA.		



m wide road cross section to the 27m tion at Attachment 2.



Urban & Environmental

## 3 Page**190413**

	Table 1: Comparison table - NOR         Road element	D4 30m cross section vs Oyster 27m wi NOR D4 – 30m wide corridor	de cross section Oyster - 27m wide corridor			
	Berm	0.5m wide (both sides)	0.5m wide (eastern side only)	_		
	Footpaths	2m wide (including 0.2m kerb)	2m wide (including 0.2m kerb)			
	Cycle path	2m wide	2m wide			
	Grass / landsca berm	pe 2.3m wide	2.2m wide			
	Bus lane	3.5m wide (including kerb)	3.5m wide (including kerb)			
	Traffic lane	3.05m wide	3.2m wide			
	Central mediar	a 3.3m wide (varies in width, solid or flush median, including 0.15m kerb either side)	0.7m wide (solid central with semi-mountable kerbs)			
	Total width	30m	27m			
proposed Opaheke North- South FTN Arterial	Waihoehoe Road, referred to as a	shwater Management ("NPSFM") qualify n artificial pond in NOR D4). There are o slightly divert around this. Oyster consi s.	ptions to avoid works and prote	ct this wetland, for		wetland as far as
Extent of designation boundary	further than the anticipated extended between works / fill batters and the given for this additional land. This future development potential and	proposed designation boundaries. The ent of works. For example, in drawing he proposed designation boundaries va is considered to be unnecessary and ha opportunities for the affected land whic I and physical resource and would not	no. SGA-DRG-STH-004-CI-5206 ries from 6 – 24m without any rais the consequential effect of sign ch in Oyster's view does not repr	Rev E, the distance ationale or reasoning nificantly limiting the esent the sustainable	Oppose	Reduce the accommodate the include land area
Location of Temporary Sediment Retention Pond 5 and Permanent Stormwater Wetland 4	Wetland 4 ("Wetland 4") as these	ne proposed Temporary Sediment Rete e conflict with a NPSFM qualifying wetla see <b>Attachment 2</b> ). Oyster considers tha d any further loss of wetland.	nd within 76 Waihoehoe Road i	dentified by Oyster's	Oppose	Relocate SRP 5 a the NPSFM quali of the proposed



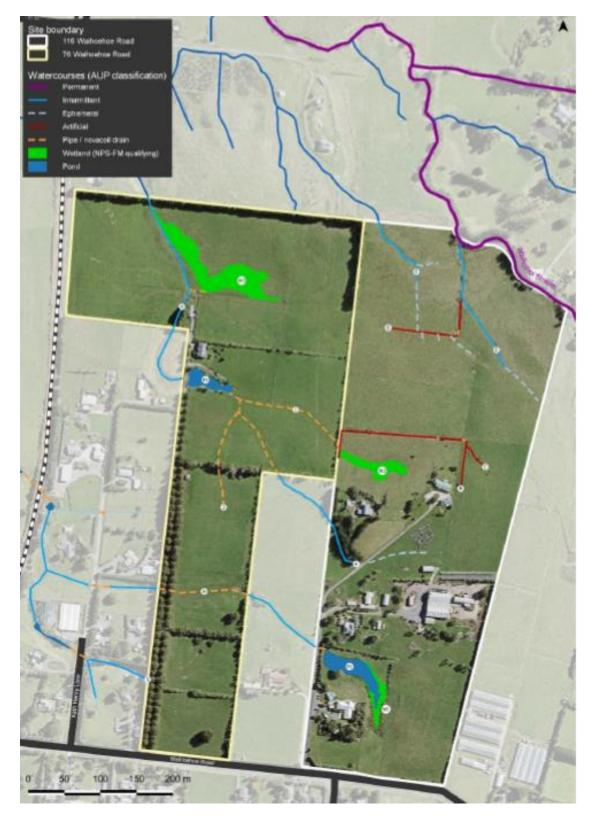
ignment of the Opaheke North-South ne Oyster design to avoid the northern as practicable. extent of the designation to the 27m wide cross section and only rea necessary for the works. 5 and Wetland 4 further north to avoid alifying wetland and amend the extent ed designation boundary accordingly.

Amend the extent of the proposed designation boundary so that it does not apply to Oyster's land interest at 116, 136 and 140 Waihoehoe Road. If this is not accepted, then amend the extent of the proposed designation boundary to reflect the submission points above.	
n 18 as follows ns as <u>bold unde</u> andards shall be me ith NZS6803:19 shall comply w e following tab	erlined: easured and 999 Acoustics vith the noise
LAeq(15min	LAFmax
)	
y sensitive to r	noise
55 dB	75 dB
70 dB	85 dB
65 dB	80 dB
45 dB	75 dB
55 dB	75 dB
70 dB	85 dB
45 dB	75 dB
45 dB	75 dB



		0000		75 10
	Sunday	<del>0630h</del>	4 <del>5 dB</del>	<del>75 dB</del>
	and	-	<del>55 dB</del>	<del>85 dB</del>
	Public	<del>0730h</del>	4 <del>5 dB</del>	<del>75 dB</del>
	Holidays	<del>0730h</del>	4 <del>5 dB</del>	<del>75 dB</del>
		-		
		<del>1800h</del>		
		<del>1800h</del>		
		-		
		<del>2000h</del>		
		<del>2000h</del>		
		_		
		<del>0630h</del>		
		<u>N/A –</u>		
		no		
		works		
			upied buildings	
	All	0730h	70 dB	
		-	75 dB	
		1800h	, 5 0.5	
		1800h		
		-		
		0730h		





### Attachment 2: Map Showing NPSFM Qualifying Wetland at 76 Waihoehoe Road



1

#### SUBMISSION ON REQUIREMENT FOR DESIGNATION UNDER THE RESOURCE MANAGEMENT ACT 1991

TO: Auckland Council

**SUBMITTER:** Drury South Limited ("**DSL**")

**SUBMISSION ON:** A Notice of Requirement by Auckland Transport for a new four lane Frequent Transit Network arterial with separated active transport facilities from Hunua Road in the north to Waihoehoe Road in the south ("**Notice of Requirement**")

#### Introduction

- 1. This submission is made on behalf of DSL. DSL owns approximately 257ha of land within the Drury South Industrial Precinct ("**Precinct**") and is underway with the progressive development of its land. The Precinct is located to the South of the proposed Notice of Requirement area.
- 2. DSL could not gain an advantage in trade competition through this submission.

#### Scope of submission

3. The submission relates to the Notice of Requirement in its entirety.

#### Nature of submission

- 4. DSL generally supports a new north-south arterial transport corridor between Drury and Papakura that improves the network resilience to support and integrate with the urban growth in Drury-Ōpāheke.
- 5. Traffic was a key consideration in the development of the Precinct provisions which include various transport upgrades external to the Precinct to ensure that transport effects are appropriately managed. To that extent, DSL seeks to ensure the Notice of Requirement:
  - (a) is well integrated with surrounding land uses and the wider transport network; and
  - (b) is sufficient to accommodate future traffic demand, including its role within the regional freight network, if the New Zealand Upgrade Programme projects (eg Mill Road Corridor) are delayed or do not go ahead; and
  - (c) is implemented and responds appropriately to the timing, scale and form of urban development in the area.
- 6. Overall, subject to such amendments as are necessary to address its concerns set out above, DSL considers that the Notice of Requirement:
  - (a) will promote the sustainable management of resources;

2

- (b) is consistent with Part 2 and other provisions of the Resource Management Act 1991;
- (c) will meet the reasonably foreseeable needs of future generations;
- (d) will enable social, economic and cultural wellbeing; and
- (e) will avoid, remedy or mitigate adverse effects on the environment.

#### **Decision sought**

- 7. The following decision is sought from the local authority:
  - (a) approve the Notice of Requirement subject to any amendments necessary to address DSL's concerns; and
  - (b) such further other orders, relief or other consequential or other amendments as considered appropriate and necessary to address the concerns set out above.
- 8. DSL wishes to be heard in support of this submission.
- 9. If others make a similar submission consideration would be given to presenting a joint case with them at any hearing.

**DRURY SOUTH LIMITED** by its solicitors and authorised agents Russell McVeagh:

**Daniel Minhinnick** 

20 May 2021

L·· Z

Signature:

Date:

Address for Service:

C/- Lauren Rapley Russell McVeagh Barristers and Solicitors Level 30 Vero Centre 48 Shortland Street PO Box 8/DX CX10085

Telephone:

+64 9 367 8000

AUCKLAND 1140

Email:

lauren.rapley@russellmcveagh.com

#### **Contact details**

Full name of submitter: Lynette Erceg

Organisation name:

Full name of your agent: Alan Webb

Email address: webb@quaychambers.co.nz

Contact phone number: 021629964 093741653

Postal address: c/- Quay Chambers PO Box 106215 Auckland Auckland 1143

#### Submission details

Name of requiring authority: Auckland Transport

The designation or alteration: Drury Arterials Network: Ōpāheke North-South FTN Arterial (Auckland Transport)

The specific provisions that my submission relates to are: All

Do you support or oppose the Notice of Requirement? I or we oppose the Notice of Requirement.

The reason for my or our views are:

There will be an adverse effect on my property. it is not a sustainable sue of physical or natural resources. there are better options available.

I or we seek the following recommendation or decision from Auckland Council: That the application be declined. Or if it is approved that it be approved in a modified form to avoid adverse effects on my property.

Submission date: 20 May 2021

#### Attend a hearing

Do you wish to be heard in support of your submission? Yes

Would you consider presenting a joint case at a hearing if others have made a similar submission? Yes

#### Declaration

I accept and agree that:

- by taking part in this public submission process that my submission (including personal details, names and addresses) will be made public,
- I or we must serve a copy of the submission on the person who gave the notice of requirement as soon as reasonably practicable after submitting to Auckland Council.

#### **Contact details**

Full name of submitter: Brian Park

Organisation name:

Full name of your agent: Brian Park

Email address: b=cpark@xtra.co.nz

Contact phone number: 021987551

Postal address: 302 Ponga Road Papakura Papakura 2584

#### Submission details

Name of requiring authority: Auckland Transport

The designation or alteration: Drury Arterials Network: Ōpāheke North-South FTN Arterial (Auckland Transport)

The specific provisions that my submission relates to are:

1. Period of 4 weeks to comment on such a large volume and comprehensive documentation especially as it was lodged in January, 2021. 2. The extent of the Opaheke North-South FTN Arterial is too limited. The alignment as shown should be extended south along Fitzgerald Rd to SH1 and north to Dominion Road i.e. this should be the Mill Road alignment

Do you support or oppose the Notice of Requirement? I or we support the Notice of Requirement.

#### The reason for my or our views are:

My support has the qualification as per 2. above. The alignment and details as shown on drawings and within documenation, flooding and transport affects are comprehensive and in general terms make sense. However, this alignment should be that for Mill Road and the capacity/carraigeway designed accordingly. Throughtout these documents there is discuuion about traffic conjection, corridor capacity Papakura/Drury - Great South, Sutton, Settlement and Hunua Rds, and that roads are not "fit for purpose". This is the situation now and needs urgent immediate investment and cannot waith for the next decades to mitigate. The limited extent as proposed - Hunua Road to Waihoehoe will ceratinly improve things but concentrate congestion in Drury. Extension to SH1 along Fitzgerald provdes a wide ranges of choices for all corridr users, it allows traffic to head directly to SH1, avoids unnecessary and conflict with Drury Centre development and Greta South Road congetion. It would increase the arnge of alterantives - i.e. efficiency. This achieves the objectives of MIII Road project. North of Hunua Rd through Papakura is of course a mess, getting on with this section Hunua rd to SH1 makes a good start and will make a difference. Further by extension to SH1 traffic will travel west through Opaheke feeder roads onto "Mill Rd" and travel efficiently to SH1, Drury or Papakura. This option will render the Mill Road east RUB alignment redundant, significantly reduce costs, environmental and community impacts. Opaheke "development" will not be disrupted but better served.

I or we seek the following recommendation or decision from Auckland Council: 1. That this alignment be approved as Mill Raod and the extent extended to the south along Fitzgerald and SH1 and to the north along Hunua rd and across to Dominion Road. 2. That the program for this project be given priorty, as that for Mill road, completion 2028 in order to achieve ATZero Objectives of safe and efficent travel and relieve congestion through Papakura/Drury - Great South, Sutton, Settlement and Hunua Rds

Submission date: 20 May 2021

Supporting documents Mill Road Arterial Alternate suggested bpark.pdf

#### Attend a hearing

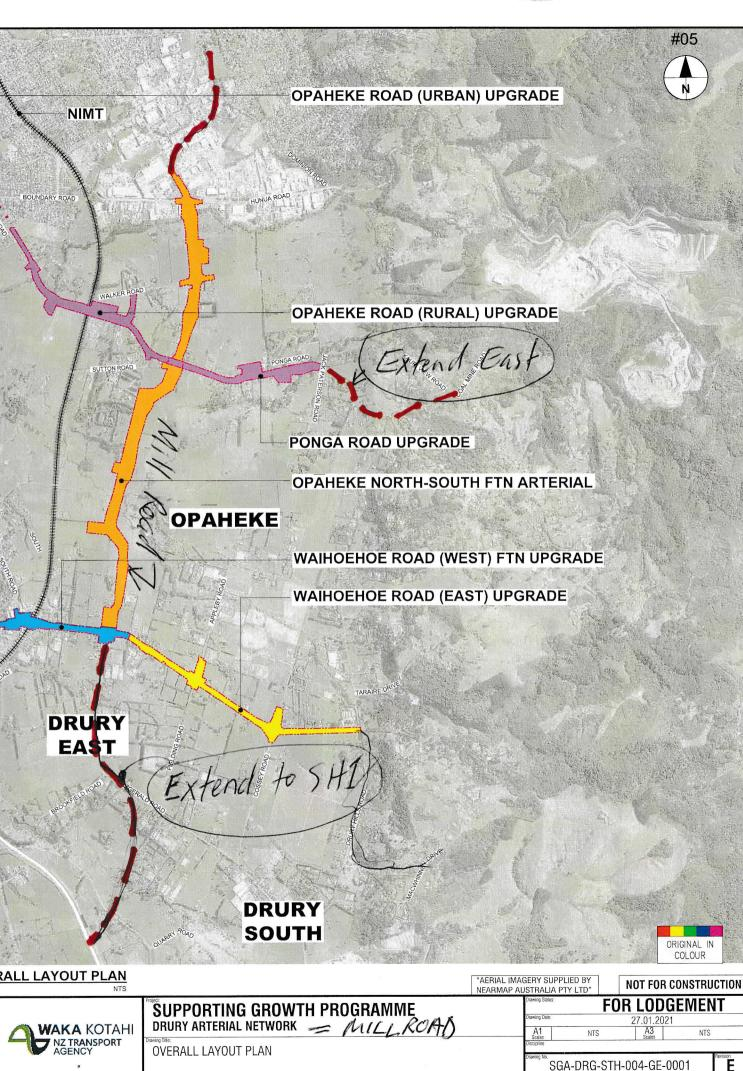
Do you wish to be heard in support of your submission? Yes

Would you consider presenting a joint case at a hearing if others have made a similar submission? Yes

#### Declaration

I accept and agree that:

- by taking part in this public submission process that my submission (including personal details, names and addresses) will be made public,
- I or we must serve a copy of the submission on the person who gave the notice of requirement as soon as reasonably practicable after submitting to Auckland Council.



Pag

E

#### **Contact details**

Full name of submitter: Brian Park

Organisation name:

Full name of your agent: Brian Park

Email address: b-cpark@xtra.co.nz

Contact phone number: 021 987551 09 2997025

Postal address: 302 Ponga Road Papakura Papakura 2584

#### Submission details

Name of requiring authority: Auckland Transport

The designation or alteration: Drury Arterials Network: Ponga Road and Ōpāheke Road Upgrade (Auckland Transport)

The specific provisions that my submission relates to are:

1. For weeks to submit is too short given volume of documentation and importance and that lodgement date was January 2021

Do you support or oppose the Notice of Requirement? I or we support the Notice of Requirement.

The reason for my or our views are:

1.Support is qualified as previously for NoR D4: Opaheke North South. 2, Support NoR D5 is qualified as below. 3. As stated throughout the reports Ponga Road is "not fit for purpose" and is current state not future state. Safety and road conditions extend east beyond Jack Paterson and improvements/upgrade should extend at least to Coalmine due to high crash rate, poor visibility, sharp corners and no escape routes - other that through our fence and collapsing culverts and poor drainage. From longitudinal sections the main area of concern is the high point 1600m to 1800m remians with little teatment. Grade west to east needs to be flattened and high pint lowered to improve sight distances over the high point. This is currently an extemely dangerous section of this road especially at night on poor weather, with poor road markings, no shoulder. 4. Other. The intersection of Boundary and Opaheke is a high point with poor sight distances and very poor visibility from Boundary Road., and along Opaheke to Gaylands. The embankment on each corner need to be cut back to improve. The Boundary Road NIMT crossing sould be grade seperated to remove a dangerous level crossing with poor sightlines. Many Opaheke residents have employment in the Hunua Road industrial area this NIMT crossing requires grade seperation for safe and efficient travel. The grade seperation of NIMT and Opaheke Raod will be a huge safety improvement and should proceed with urgency.

I or we seek the following recommendation or decision from Auckland Council:

1. That the extent of upgrade of Ponga Road be extended East beyond Jack Paterson Road. Road safety, condition issues are not restricted to west of Jack Paterson 2. Given the Ponga Road is "not fit for purpose" in current state this project should proceed with urgency.

Submission date: 20 May 2021

Do you wish to be heard in support of your submission? Yes

Would you consider presenting a joint case at a hearing if others have made a similar submission? Yes

#### Declaration

I accept and agree that:

- by taking part in this public submission process that my submission (including personal details, names and addresses) will be made public,
- I or we must serve a copy of the submission on the person who gave the notice of requirement as soon as reasonably practicable after submitting to Auckland Council.

#### **Contact details**

Full name of submitter: Brian Park

Organisation name:

Full name of your agent: Brian Park

Email address: b-cpark@xtra.co.nz

Contact phone number: 021 987551 09 2997025

Postal address: 302 Ponga Road Papakura Papakura 2584

#### Submission details

Name of requiring authority: Auckland Transport

The designation or alteration: Drury Arterials Network: Ōpāheke North-South FTN Arterial (Auckland Transport)

The specific provisions that my submission relates to are:

That the alignment for Opaheke North-South Arterial as shown should be extended south along Fitzgerald to join SH1 and extended north to link with Dominion Raod and fulfil the function/role of the otherwise prprosed MILL Road

Do you support or oppose the Notice of Requirement? I or we support the Notice of Requirement.

The reason for my or our views are:

My support is qualified as stated above. I beleive that the proposed alignment should be extended south along Fitzgerald Rd to SH1 and north to Dominion Road and replace the Eastern RUB alignment as proposed for MILL Road. This corridor built to MILL Rd specification can fulfil the role and function as intended for Mill Rd avoiding the disruptive environmental and community effects imposed by two major corridors and reducing overall capital cost - dollars and carbon. Throughout the reports there is much repeated reference that the existing roads and network not being "fit for purpose". This is the state now and mitigation is required now to avoid the congestion along Great South Raod Papakura, through Drury to SH 1 & SH22. All of the contributory roads are either unsafe - Opaheke, Sutton, or at capacity Great South, Settlement, Beach. There is no efficient alternative the traffic mix has mulitple user type conflict creating safety and congestion. When SH1 is disrutpetd all of these named road grind to a halt as users try and find an alternative route. Hunua road to SH 1 should be implemented now ahead of the growth and developement in Drury Opaheke. Govt. funding allocated to Mill Road should be directed at this alignment. By extending route to SH1 along Fitzgerald road users will have an alternative that avoids congestion of Great South Rd and conflict in Drury from heavy industrial traffic originating from Hunua industrial area and Stevensons Quarry as well as suburdan commuters being directed into Drury from Waihohoe. Users will have more options. This pprosal does not have an advers impact on intended urbanisation trasnport options as collecter roads would feed east to west rather that cross suburb west to east.

I or we seek the following recommendation or decision from Auckland Council:

1. That the propesed Opaheke North-South Arterial be extend to the south along Fitzgerald to SH1

and north to link with Dominion. 2. That funding for MILL road be directed at this corrodir now due to the immediate need now to allevaite traffic congestion and improve safety and efficiency in Drury, Opahekek and Papakura..

Submission date: 21 May 2021

#### Attend a hearing

Do you wish to be heard in support of your submission? Yes

Would you consider presenting a joint case at a hearing if others have made a similar submission? Yes

#### Declaration

I accept and agree that:

- by taking part in this public submission process that my submission (including personal details, names and addresses) will be made public,
- I or we must serve a copy of the submission on the person who gave the notice of requirement as soon as reasonably practicable after submitting to Auckland Council.

#### **Contact details**

Full name of submitter: Jessie Annamay BARRIBALL

Organisation name:

Full name of your agent:

Email address: jessiebb55@gmail.com

Contact phone number: 0274755797

Postal address:

2578

#### Submission details

Name of requiring authority: Auckland Transport

The designation or alteration: Drury Arterials Network: Ōpāheke North-South FTN Arterial (Auckland Transport)

The specific provisions that my submission relates to are: My papa kianga situated at 160 Karaka Road. Drury.

Do you support or oppose the Notice of Requirement? I or we oppose the Notice of Requirement.

The reason for my or our views are: It is our papa kianga/the home of our tungata whenua. The planceta's of my moko are buried on our land here.

I or we seek the following recommendation or decision from Auckland Council: Not to take or disturb any part of our papa kianga/ land or home.

Submission date: 20 May 2021

#### Attend a hearing

Do you wish to be heard in support of your submission? Yes

Would you consider presenting a joint case at a hearing if others have made a similar submission? Yes

#### Declaration

I accept and agree that:

- by taking part in this public submission process that my submission (including personal details, names and addresses) will be made public,
- I or we must serve a copy of the submission on the person who gave the notice of requirement as soon as reasonably practicable after submitting to Auckland Council.

#### **Contact details**

Full name of submitter: Jessie Annamay BARRIBALL

Organisation name:

Full name of your agent:

Email address: jessiebb55@gmail.com

Contact phone number: 0274755797

Postal address:

2578

#### Submission details

Name of requiring authority: Auckland Transport

The designation or alteration: Drury Arterials Network: Ōpāheke North-South FTN Arterial (Auckland Transport)

The specific provisions that my submission relates to are:

Taking approximately .....? of our papa kianga/tungata whenua for your convenience. nb. I fully realize it suits your plans re widening SH22 & creating a road & round a bout for the convenience of those using the railway station being built. It has a devistating effect on my whanau (3 families).

Do you support or oppose the Notice of Requirement? I or we oppose the Notice of Requirement.

The reason for my or our views are:

Across the road on 2 corners at Jesmond Road and next to us where the road to the railway station is going there are NO properties. If part of the Jesmond Road from "The Red Shed" cafe was to be moved over then my papa kianga would not be affected at all. nb I realise the cost of roading my increase BUT my whanau & the Tungata Whenua is iriplaceable.

I or we seek the following recommendation or decision from Auckland Council: To leave our papa kianga and tungata whenua untouched for our whanau.

Submission date: 21 May 2021

#### Attend a hearing

Do you wish to be heard in support of your submission? Yes

Would you consider presenting a joint case at a hearing if others have made a similar submission? Yes

#### Declaration

I accept and agree that:

• by taking part in this public submission process that my submission (including personal

 I or we must serve a copy of the submission on the person who gave the notice of requirement as soon as reasonably practicable after submitting to Auckland Council.

#### **Contact details**

Full name of submitter: Jessie Barriball

Organisation name:

Full name of your agent:

Email address: jessiebb55@gmail.com

Contact phone number: 0274755797

Postal address:

2578

#### Submission details

Name of requiring authority: Auckland Transport

The designation or alteration: Drury Arterials Network: Ōpāheke North-South FTN Arterial (Auckland Transport)

The specific provisions that my submission relates to are:

Having a one on one meeting with Auckland Council re the future of my whanau at 160 Karaka Rd. Drury as it is one of the most serious effects on our papa kianga & tunga te whenua. You are affecting 3 families here. It is at your inconvenience. It is re the future stabilization of several families and moko.

Do you support or oppose the Notice of Requirement? I or we oppose the Notice of Requirement.

The reason for my or our views are:

People talking to one another can sometimes bring a whole lot of better understanding than seeing things as demanding because it suits many but affects personal lives for ever.

I or we seek the following recommendation or decision from Auckland Council: Agreement by both parties.

Submission date: 21 May 2021

#### Attend a hearing

Do you wish to be heard in support of your submission? Yes

Would you consider presenting a joint case at a hearing if others have made a similar submission? Yes

#### Declaration

I accept and agree that:

• by taking part in this public submission process that my submission (including personal details, names and addresses) will be made public,

• I or we must serve a copy of the submission on the person who gave the notice of requirement as soon as reasonably practicable after submitting to Auckland Council.

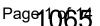
## Before you fill out the attached submission form, you should know:

You need to include your full name, an email address, or an alternative postal address for your submission to be valid. Also provide a contact phone number so we can contact you for hearing schedules (where requested).

By taking part in this public submission process your submission will be made public. The information requested on this form is required by the Resource Management Act 1991 as any further submission supporting or opposing this submission is required to be forwarded to you as well as Auckland Council. Your name, address, telephone number, email address, signature (if applicable) and the content of your submission will be made publicly available in Auckland Council documents and on our website. These details are collected to better inform the public about all consents which have been issued through the Council.

Please note that your submission (or part of your submission) may be struck out if the authority is satisfied that at least one of the following applies to the submission (or part of the submission):

- It is frivolous or vexatious.
- It discloses no reasonable or relevant case.
- It would be an abuse of the hearing process to allow the submission (or the part) to be taken further.
- It contains offensive language.
- It is supported only by material that purports to be independent expert evidence, but has been prepared by a person who is not independent or who does not have sufficient specialised knowledge or skill to give expert advice on the matter.



#07

# Submission on a requirement for a designation or an alteration to a designation subject to full or limited notification

Sections 168A,169, 181, 189A, 190, and 195A of the Resource Management Act 1991 FORM 21

Send your submission to unitaryplan@aucklandcouncil.govt.nz or

post to :



For office use only

Submission No:

Receipt Date:

Attn: Planning Technician Auckland Council Level 24, 135 Albert Street			
Private Bag 92300 Auckland 1142			
Submitter details			
Full Name or Name of Agent (if applicable	)		
Mr/Mrs/Miss/Ms(Full Name) Barker and A	Associates (Attn: Nick Roberts)		
Organisation Name (if submission is mad	le on behalf of Organisation) Fletcher Residential Limited		
Address for service of Submitter	letcher Residential Limited		
С	/- Barker and Associates (Attn: Nick Roberts)		
F	O Box 1986, Shortland Street, Auckland 1140		
Telephone: +6429 666 8330	Fax/Email: nickr@barker.co.nz		
Contact Person: (Name and designation if ap	pplicable)		
This is a submission on a notice of requir	ement:		
By:: Name of Requiring Authority	Auckland Transport		
<b>For:</b> A new designation or alteration to an existing designation (describe)	NoR D4: Öpäheke North-South FTN Arterial		
The specific parts of the above notice of requirement that my submission relates to are: <i>(give details)</i> :			
Refer to attached submission.			
My submission is: In support of the notice of requirement	In opposition to the notice of Requirement		
Neutral			
The reasons for my views are:			

As set out in the attached submission.

 $\nabla$ 

 $\nabla$ 

(continue on a separate sheet if necessary)

I seek the following recommendation or decision from the Council (give precise details including the general nature of any conditions sought).

As set out in the attached submission.

I wish to be heard in support of my submission
I do not wish to be heard in support of my submission
[
If others make a similar submission, I will consider presenting a joint case with them at a hearing

Signature of Submitter (or person authorised to sign on behalf of submitter)

21/05/2021

Date

Notes to person making submission:

If you are making a submission to the Environmental Protection Authority, you should use Form 16B.

You must serve a copy of your submission on the person who gave the notice of requirement as soon as reasonably practicable after you have served your submission on the Council (unless the Council itself, as requiring authority, gave the notice of requirement)

If your submission relates to a notice of requirement for a designation or alteration to a designation and you are a trade competitor of the requiring authority, you may make a submission only if you are directly affected by an effect of the activity to which the requirement relates that:

- (a) Adversely affects the environment, and
- (b) Does not relate to trade competition or the effects of trade competition.

#### Submission on a Requirement for a Designation or an Alteration to a Designation

Attn: Planning Technician Auckland Council Level 24, 135 Albert Street Private Bag 92300 Auckland 1142

#### Name of Submitter: Fletcher Residential Limited ("Fletcher Living")

- Fletcher Living makes this submission on a new designation for a four lane Frequent Transit Network arterial with separated transport facilities from Hunua Road to Waihoehoe Road ("NOR D4") lodged by Auckland Transport in accordance with Sections 168A,169, 181, 189A, 190, and 195A of the Resource Management Act (RMA) 1991 as follows.
- 2. Fletcher Living could not gain advantage in trade competition through this submission.
- 3. Fletcher Living is directly affected by effects of the subject matters of the submission that
  - a. Adversely affects the environment; and
  - b. Do not relate to trade competition or the effects of trade competition.
- 4. Fletcher Living wish to be heard in support of their submission.
- 5. If any other submitters make a similar submission, Fletcher Living will consider presenting a joint case with them at the hearing.

#### **Overview of Fletcher Living**

- 6. Fletcher Living is the residential development and delivery arm of Fletcher Building. It is one of the largest developers of new residential communities in New Zealand, having built and sold thousands of homes in the last five years, providing a significant contribution to housing supply across Auckland and Canterbury.
- 7. Fletcher Living has an interest in the Drury Arterials Network that is greater than the interest of the general public as Fletcher Living is the build partner for Oyster Capital, which has sale and purchase agreements in place for a significant landholding at 76, 76A, 116, 136 and 140 Waihoehoe Road.

#### Background

 Fletcher Living are the build partners for Oyster Capital, who have lodged an application for a referred project with the Ministry for the Environment ("MfE") for a comprehensively master planned residential development under the COVID-19 Recovery (Fast-track Consenting) Act 2020 ("the Act"). At the time of writing, this application for a referred project had been sent



#### #07

to Auckland Council (and various CCO's), Waka Kotahi, Transpower and other relevant government agencies for comment.

- 9. As part of the development, it is proposed to construct the first section of the Opaheke North-South Road. This comprises a 640m length of road extending north from the Waihoehoe Road, Fitzgerald Road and Opaheke North-South Road intersection. This section of road is subject to NOR D4. It is proposed to be constructed (by Oyster Capital) at no cost to Auckland Council, Auckland Transport or ratepayers.
- 10. The development by Oyster Capital and Fletcher Living has been comprehensively master planned, taking into account the transport network anticipated under the Drury-Opaheke Structure Plan 2019 ("the Structure Plan"), site specific investigations and surveys with regards to the extent of wetlands adjacent to the Opaheke North-South Road and detailed engineering and geometric design of the road, as well as consultation to date with the Supporting Growth Alliance ("SGA") on this. We note that the location and function of the Opaheke North-South Road, as well as protection of adjacent wetlands, have underpinned the overall design philosophy of the development. The first section of the Opaheke North-South Road has been designed to accommodate all of the key features proposed to support and protect the FTN function of the Opaheke North-South Road. In particular, the development proposes only two intersections and one vehicle crossing (for a jointly owned access lot) off this section of the Opaheke North-South Road to protect it's intended function as a FTN arterial.

#### **Scope of Submission**

 Fletcher Living generally supports the purpose and intent of the Drury Arterials Network as they would support the future urbanisation and development of Drury. However, Fletcher Living opposes NOR D4 for reasons which include but are limited to those given in Attachment 1 of this submission.

Address for Service:

Barker & Associates Ltd Attn: Nick Roberts PO Box 1986 Shortland Street Auckland 1140

Contact Number: 029 666 8330 Email: <u>nickr@barker.co.nz</u>

Copied to:



Fletcher Residential Limited c/- Mitchell Tweedie, Development Manager Email: <u>mtweedie@frl.co.nz</u>



#07

NOR D4 Aspect	Submission / Reasons	Support/Oppose	Relief Sought
NOR D4 Extent	<ul> <li>Fletcher Living opposes the application of NOR D4 where it crosses the landholding at 116, 136 and 140 Waihoehoe Road. As set out in the background section of this submission (see paragraphs 8 – 10 above), Fletcher Living are the build partners for Oyster Capital, who propose to construct a substantial portion of the road as part of the development sought under the COVID-19 Recovery (Fast-track Consenting) Act 2020 and Oyster Capital has on-going consultation with SGA on this.</li> <li>It is proposed to construct the road to an interim cross section design (2 lanes within a 27m wide corridor (see Figure 1 below)), which is able to easily enable upgrades to four lanes (as sought under NOR D4) without unnecessary rework within a 27m wide corridor as all constructed elements from the interim stage can be retained where they are (see Figure 2 below). The road will be vested to Council upon completion of construction of the interim cross section. This will be constructed at no cost to Auckland Council, Auckland Transport or ratepayers.</li> <li>As it is proposed to fully fund and construct the first portion of the Opaheke North-South Road, the road will be vested to the Council and that the full build out anticipated under NOR D4 will be safeguarded. As such, it is considered that there are no reasons why NOR D4 should extend into the landholding at 116, 136 and 140 Waihoehoe Road.</li> <li>Further, the unnecessary application of NOR D4 onto these landholdings is considered to unduly restrict the future development potential of land. We note that NOR D4 would prevent any person from doing anything in relation to the designated land without the written consent of the requiring authority (as section 176 of the RMA would prevent any person from doing anything in</li> </ul>	Oppose	Amend NOR D4 so that it a landholdings at 116, 136 and accepted, then amend NOR D
	would apply).		


Attachment 1: Fletcher Living submission on NOR D4: New designation for a new four lane Frequent Transit Network arterial with separated transport facilities from Hunua Road to Waihoehoe Road (Auckland Transport)

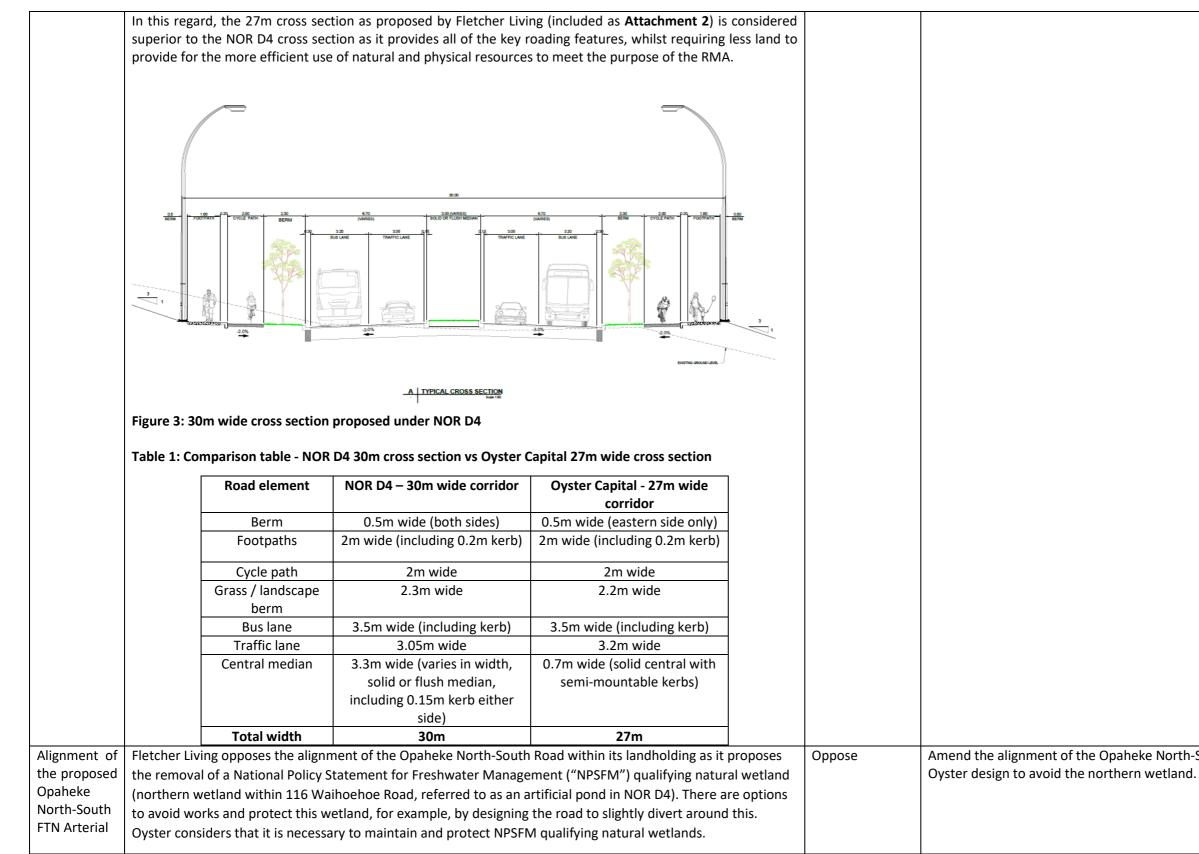


t does not apply to Fletcher Living's nd 140 Waihoehoe Road. If this is not R D4 as per submission points below

	Opaheke LT 27mImage: space of the sp		
Opaheke North-South Road 30m Cross Section	Fletcher Living fundamentally opposes the proposed Opaheke North-South FTN Arterial cross section as this would result in suboptimal outcomes in terms of road design / geometry and providing for the efficient use of natural and physical resources. It is considered that the proposed cross section would be inappropriate for the reasons below, which include but are not limited to:	Oppose	Reduce the 30m wide road section at Attachment 2.
	<ul> <li>The NOR D4 cross section requires a road corridor width of 30m (see Figure 3 below). Fletcher Living has demonstrated that all of the key roading elements anticipated under NOR D4 can be comfortably accommodated within a road corridor width of only 27m (see Figure 2 above). A comparison table (Table 1) below demonstrates this;</li> </ul>		
	• The proposed 3.3m wide central median is excessive, and is not required to provide directional separation, safety prevention of right turns or for pedestrian safety.		
	Alternatively, the 27m wide cross section as proposed in Oyster Capital's development is considered to be a far superior outcome in terms of road design / geometry and ensuring the efficient use of natural and physical resources for the following reasons:		
	<ul> <li>As demonstrated in Table 1 below, the proposed 27m wide corridor is able to accommodate all of the key roading elements and widths (i.e., for footpaths, cycle paths, bus lanes and traffic lanes) as the 30m cross section and within a narrower road corridor. This frees up land resources, enabling land to be used for other land uses (e.g., residential development) and is a more efficient use of natural and physical resources;</li> </ul>		
	• The narrower central median proposed in the Oyster Capital cross section is only 0.7m in width (compared to the 3.3m proposed by SGA). The reduction in central median width provides the necessary directional separation / safety prevention of right turns (except at intersections) while freeing up space for other roading elements;		
	• The proposed central median would be fully solid and have semi mountable kerbs. This reduces maintenance issues, and also reduces the risk of traffic blockages during incidents; and		
	• In terms of pedestrian safety, a wider central median is not considered to be required. The proposed road design includes raised zebra crossings which do not require a median island. Pedestrian and cyclists have priority over full width of the road and will not need to stop in the middle of the road. While the 0.7m island is not wide enough to provide pedestrian refuse, it legally allows drivers to continue over their crossing half after the pedestrian has moved onto the second half of the crossing.		









Amend the alignment of the Opaheke North-South Road as per the

Extent of	Fletcher Living opposes the extent of the proposed designation boundaries. The proposed designation	Oppose	Reduce the e	xtent of the desi
designation boundary	boundaries extend significantly further than the anticipated extent of works. For example, in drawing no. SGA- DRG-STH-004-CI-5206 Rev E, the distance between works / fill batters and the proposed designation boundaries varies from 6 – 24m without any rationale or reasoning given for this additional land. This is considered to be unnecessary and has the consequential effect of significantly limiting the future development potential and opportunities for the affected land which in Fletcher Living's view does not represent the sustainable use and development of a natural and physical resource and would not meet the purpose of the Resource Management Act 1991.		wide cross se works.	ction and only ir
Location of Temporary Sediment Retention Pond 5 and Permanent Stormwater Wetland 4	Fletcher Living opposes the location of the proposed Temporary Sediment Retention Pond 5 ("SRP 5") and Permanent Stormwater Wetland 4 ("Wetland 4") as these conflict with a NPSFM qualifying wetland within 76 Waihoehoe Road identified by Fletcher Living's Ecologist (Freshwater Solutions) (see <b>Attachment 3</b> ). Fletcher Living considers that these should be located further north, so as to avoid adverse environmental effects and any further loss of wetland.	Oppose	qualifying we	5 and Wetland 4 etland and ame oundary according
	Fletcher Living opposes the extent of the proposed designation boundaries as shown on the concept plan within Schedule 1 of the proposed conditions for the reasons set out above.	Oppose	does not apply Waihoehoe Re	tent of the propo y to Fletcher Living oad. If this is not a l designation bo
Proposed condition 18	Fletcher Living opposes proposed condition 18 of NOR D4, which allows construction 24 hours a day, 7 days a week. Given the estimated construction period of 3.5-4 years, it is considered reasonable that residents in the area are provided some respite from construction activities.	Oppose	strikethrough 18. Constructi (a) Construct accordance w	oosed condition and additions as on Noise Standar tion noise shall ith NZS6803:1999 vith the noise star icable:
			Day of week	Time period
				Occupied activ
			Weekday	0630h - 0730h
				0730h - 1800h
				1800h - 2000h 2000h - 0630h
			Saturday	0630h - 0730h
				0730h - 1800h
				1800h - 2000h
				2000h - 0630h

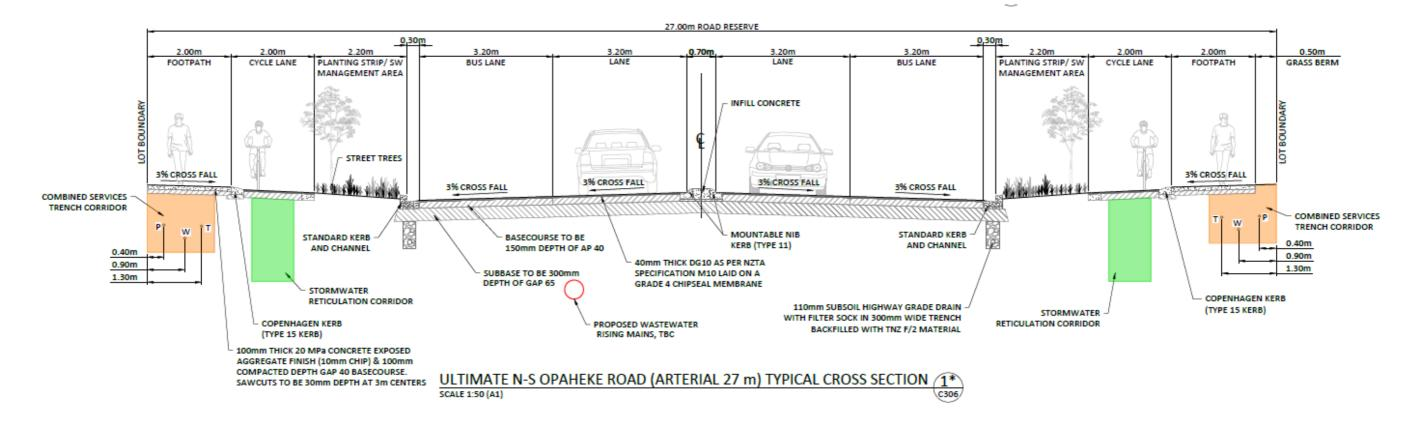


-	nation to accomm clude land area ne	
	further north to and the extent of	
ording		the proposed
0		
	ed designation bo	
-	s landholdings at 1	
	ccepted, then ame ndary to reflect	
i bou	iluary to renect	the submission
	10 as fallours	(deletiene ee
ition Is as <b>h</b>	18 as follows old underlined:	(deletions as
15 05 <u>0</u>	<u>olu ulluci ilicu</u> .	
ndard	S	
	be measured ar	
	Acoustics – Constru dards set out in the	
stand		e following table
riod	LAeq(15min)	LAFmax
activit	y sensitive to nois	
730h	55 dB	75 dB
800h	70 dB	85 dB
000h	65 dB	80 dB
530h	45 dB	75 dB
730h	55 dB	75 dB
800h	70 dB	85 dB
000h	45 dB	75 dB
530h	45 dB	75 dB

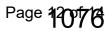
	Sunday	<del>0630h - 0730h</del>	<del>45 dB</del>	<del>75 dB</del>
	and	<del>0730h - 1800h</del>	<del>55 dB</del>	<del>85 dB</del>
	Public	<del>1800h - 2000h</del>	4 <del>5 dB</del>	<del>75 dB</del>
	Holidays	<del>2000h - 0630h</del>	4 <del>5 dB</del>	<del>75 dB</del>
		<u>N/A – no</u>		
		works		
	Other occupied buildings			
	All	0730h - 1800h	70 dB	
		1800h –	75 dB	
		0730h		

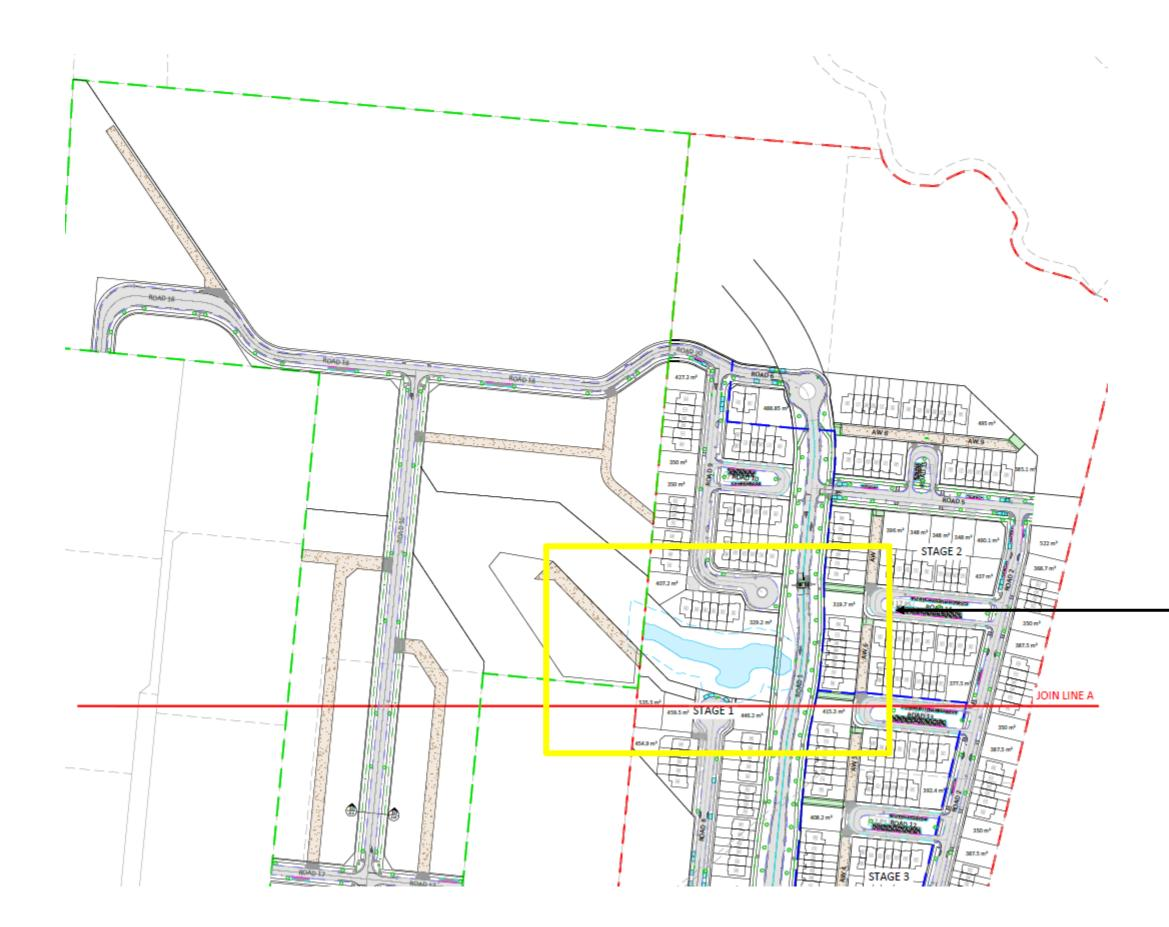


#### Attachment 2: Opaheke North-South Road as proposed by Oyster Capital





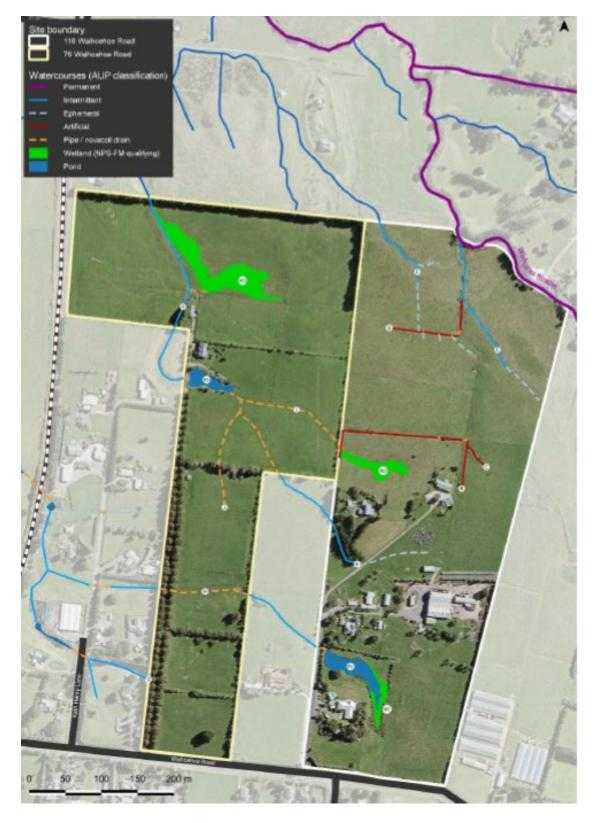






Section of Opaheke North-South Road realigned to avoid works within the NPSFM qualifying wetland

# 



#### Attachment 3: NPSFM Qualifying Wetland at 76 Waihoehoe Road



Page **14079** 

# Submission on a requirement for a designation or an alteration to a designation subject to full or limited notification

Sections 168A,169, 181, 189A, 190, and 195A of the Resource Management Act 1991 FORM 21



#08

	For office use only
Send your submission to unitaryplan@aucklandcouncil.govt.nz or	Submission No:
post to :	Receipt Date:
Attn: Planning Technician	
Auckland Council	
Level 24, 135 Albert Street	
Private Bag 92300	
Auckland 1142	
	Langua and and an and a second a

#### Submitter details

#### Full Name or Name of Agent (if applicable)

Mr/Mrs/Miss/Ms(Full Name)

Organisation Name (if submission is made on behalf of Organisation) Asahi Beverages (NZ) Ltd

#### Address for service of Submitter

Level 1, 96 St Georges Bay Road, Parnell, Auckland 1052

021800541	Fax/Email:	emma.elley@asahi.co.nz	
	021800541	021800541 Fax/Email:	021800541 Fax/Email: emma.elley@asahi.co.nz

Contact Person: (Name and designation if applicable) Emma Elley, Corporate Counsel

#### This is a submission on a notice of requirement:

By:: Name of Requiring Authority

Auckland Transport

For: A new designation or alteration to an existing designation (describe) NoR D4: Öpäheke North-South FTN Arterial

#### The specific parts of the above notice of requirement that my submission relates to are: (give details):

That part of the NOR as shown on Sheet SGA DRG-STH-004 CI5101, Rev E, dated 27.1.2021

 My submission is:
 In support of the notice of requirement
 In opposition to the notice of Requirement

 Neutral
 In opposition to the notice of Requirement
 In opposition to the notice of Requirement

 The reasons for my views are:
 See attached



#08

(continue on a separate sheet if necessary)

I seek the following recommendation or decision from the Council (give precise details including the general nature of any conditions sought).

#### See attached

I wish to be heard in support of my submission X I do not wish to be heard in support of my submission If others make a similar submission, I will consider presenting a joint case with them at a hearing 

Elley

Signature of Submitter (or person authorised to sign on behalf of submitter)

21.05.2021 Date

#### Notes to person making submission:

If you are making a submission to the Environmental Protection Authority, you should use Form 16B.

You must serve a copy of your submission on the person who gave the notice of requirement as soon as reasonably practicable after you have served your submission on the Council (unless the Council itself, as requiring authority, gave the notice of requirement)

If your submission relates to a notice of requirement for a designation or alteration to a designation and you are a trade competitor of the requiring authority, you may make a submission only if you are directly affected by an effect of the activity to which the requirement relates that:

- (a) Adversely affects the environment, and
- (b) Does not relate to trade competition or the effects of trade competition.

#### Introduction

This submission is filed on behalf of Asahi Beverages (NZ) Ltd (ABNZ) in respect of the Opaheke North-South FTN Arterial (Project).

As a large local manufacturer, ABNZ acknowledges the need for transportation projects such as this, however for the reasons outlined below there is insufficient information for ABNZ to be able to understand the effects on its site from the land take and reconfiguration of the land adjacent to Boundary Road and Hunua Road, and nor is there sufficient information to explain how effects might be managed so as to enable continuous operation of the site during the construction of the Project.

#### Site

ABNZ owns and operates from a large industrial site on the corner of Hunua Road and Boundary Road, with a street address of 35 Hunua Road (**Site**). Operations at the site includes brewery and manufacturing, including the manufacture of alcoholic and non-alcoholic beverages that are sold within New Zealand and abroad. There are approximately 250 staff based at the site (temporary and permanent), and there are around 100 truck movements per day entering and exiting the site.

The notice of requirement for the Project (**NOR D4**) will affect just under 7,500m<sup>2</sup> of the Site, and it will directly impact on a number of areas of on-site parking, access to and from the site, and landscaping. As a large manufacturing site, the first two of these matters are essential for the safe and effective operation of the site, while the landscaping is important to help preserve the amenity of the streetscape.

#### **Relief sought and reasons**

ABNZ requests that the NOR as shown on Sheet SGA DRG-STH-004 CI5101, Rev E, dated 27.1.2021, be refused

ABNZ's reasons include:

- There is insufficient information provided as part of NOR D4 to understand the nature and magnitude of potential effects on the Site.
- The Site needs to be able to operate throughout the entirety of the construction of the Project, and there is no information as to how the applicant will address the construction effects so as to ensure that can occur.
- There is no information available as to any carparks lost as part of any land take or driveway and access reconfiguration will be provided.
- There is no information about whether or not there will be any restrictions on right turns in or right turns out of the Site.
- Based on the information available, it appears that there will direct impacts on site access, on-site carparking, potential relocation and regrading of driveways, and effects on boundary landscaping and fencing. There may be other effects that become evident as more information becomes available. The effects have not been appropriately avoided, remedied or mitigated, and approving the NOR D4 will therefore not give effect to Part 2, Resource Management Act 1991.

# Firstgas

Submission by Firstgas Ltd

Drury Arterial Network - Ponga Road and Ōpāheke Road Upgrade // Ōpāheke North-South FTN Arterial // Waihoehoe Road East Upgrade // Jesmond to Waihoehoe West FTN Upgrade // Alteration to Designation 6707 State Highway 22 Upgrade

21 May 2021



#### **Submission on Drury Arterial Network – Notice of Requirement**

#### **Submitter Details**

Submitter:	Firstgas Limited
Address for service of submitter:	c/- Beca Limited, PO Box 264, Taranaki Mail Centre, New Plymouth 4340
Telephone // Mobile:	06 759 5744 // 027 463 3031
Email:	john.mccall@beca.com
Contact Person:	John McCall, Senior Planner

#### **Submission**

- This submission relates to the five Notice of Requirements ("NoR"s) in relation to the Drury Arterial Network ("Project") – specifically, NoR D1 – D5.
- Firstgas Ltd's ("Firstgas") transmission lines and associated infrastructure are located within the Project area.
- This submission relates to parts of the project which potentially impact on the safe, efficient and effective operation, maintenance, replacement, upgrade, removal and/or development of the gas network within the Project area, as well as the ability to access that network.

#### **General View**

- Firstgas neither supports nor opposes the project.
- While further design refinement is required and much of the detail pertaining to enabling and protecting Firstgas's assets within the Project area is yet to be discussed and agreed through detailed design, Firstgas is generally supportive of the framework presented in the Application for managing the effects on its assets, specifically:
  - (a) That the Project provides for the safe, efficient, and effective operation, maintenance, replacement, upgrade, removal and / or development of the gas transmission network (including ancillary equipment) within the Project area both during construction and the longer term;
  - (b) The provision of access for maintenance at all reasonable times, or emergency works at all times during construction activities is afforded to network utility operators through the Network Utilities Management Plan ("NUMP"); and
  - (c) The protection of the gas transmission network (including ancillary equipment) from third party land use and development both during construction and the longer term.

#### **Decision Requested**

 Firstgas seeks that if approved, a framework for both enabling and protecting the gas transmission network (including ancillary equipment) is established. Firstgas notes such a framework is generally provided for in the Application (as discussed further in this submission).

#### **Public Hearing**

 At this stage, and to protect its interests in the process, Firstgas would like to present its views at a public hearing.



• Firstgas is not a trade competitor.

#### Firstgas Ltd: Submission Documentation (NoR D1 – D5)

#### 1 Introduction to Firstgas Ltd

Following the purchase of the gas transmission network from Vector Gas Ltd on 20 April 2016, Firstgas is now the owner and operator of approximately 2500km of high-pressure natural gas transmission pipelines throughout the North Island.

Pursuant to section 167 of the Resource Management Act 1991 ('RMA') (and section 15 of the Interpretation Act 1999), the Minister for the Environment gave notice on 5 July 2016 that the Amendment of Resource Management (Approval of National Gas Corporation of New Zealand Ltd as a Requiring Authority) Notice 1994, dated 22 July 2009 has been amended by replacing "Vector Gas Limited" with "Firstgas Limited". A copy of this notice can be supplied on request.

Firstgas' below ground gas transmission pipelines, supported by ancillary above-ground infrastructure, deliver gas from production stations in Taranaki through to various towns and locations throughout the North Island.

#### 2 Understanding of the Project

Waka Kotahi NZ (formally the 'New Zealand Transport Agency') and Auckland Transport (**"AT**") have lodged five NoRs for the Project. These NoRs propose to alter an existing designation (no. 6707) for State Highway 22 in Drury (hereafter referred to as **"NoR D1**") and propose four new designations (referred to as **"NoR D2 – D5**") for future strategic transport corridors to support the planned urban growth in the Drury-Ōpāheke area of Auckland.

Firstgas understands the need for this route protection and agrees that it is critical to avoid a lack of certainty around private development investment, avoid disruption to future communities (e.g. if the infrastructure is developed following urbanisation) and / or avoid a loss in ability to influence good urban form.

However, as noted in the Drury Arterial Network Assessment of Effects on the Environment (Volume 2) report dated January 2021 (the "**Application**"), the Project will affect a range of utility providers including Firstgas.

Of note is the proposal to alter / relocate and potentially realign the existing Firstgas designation (no. 9104) which currently runs parallel to, and within, proposed NoR D4. However, Firstgas acknowledges it has been identified<sup>1</sup> as a Requiring Authority for which approval will be sought under section 177(1)(a) of the Resource Management Act 1991 ("**RMA**"), prior to any works being undertaken within its designation (no. 9104).

Firstgas understands that future design refinement is required and any potential impacts on utilities will be managed. In addition, the Application acknowledges that the requirement for ongoing

<sup>&</sup>lt;sup>1</sup> Drury Arterial Network Assessment of Effects on the Environment (Volume 2) – Section 3.5, Table 3-3



engagement with affected utility providers (including Firstgas) will be covered in the designation conditions.

#### 3 Firstgas assets within the Project area

Firstgas is the Requiring Authority for an area of land designated within the Auckland Unitary Plan as No. 9104 (identified as a gas transmission pipeline). The designation traverses Mill Road (Waikato District Council boundary), Pukekohe to 65 Highbrook Drive, East Tamaki. The designation includes both the underground gas transmission pipeline and above ground ancillary infrastructure. The 'purpose' of Designation 9104 is:

- The operation, maintenance, upgrade and renewal of the existing 350mm diameter gas transmission pipeline and all ancillary structures and activities associated with these works for transportation of natural gas; and
- The design, construction, operation, maintenance and renewal of a new pipeline generally alongside the existing pipeline and all ancillary structures and activities associated with these works for transportation of natural gas.

In addition to the aforementioned designation, Firstgas assets within the proposed Project area include both an aboveground valve site at 211 Waihoehoe Road (subject to NoR D3) and an additional gas transmission line which intersects both NoR D2 (Bremner Road) and NoR D1 (State Highway 22). It is noted that this gas transmission line is not designated. Protection is afforded to this gas transmission line via an easement only.

Firstgas is continuing discussions with Waka Kotahi and AT regarding the proposed programme of works. To date, these discussions have included the opportunity to review and provide comments on both the draft General Arrangement Drawings and draft condition for the NUMP for consideration.

#### 4 Firstgas operating standards and codes

Firstgas has an obligation to ensure the safety of the pipeline network and the people living and working near this network. It operates under industry codes and standards which are strictly adhered to considering the nature of its assets and operations. Compliance with the technical requirements specified in these codes and standard ensures the protection and integrity of the pipeline is maintained.

Pipelines are required to meet the safety and operational requirements of the Health and Safety in Employment (Pipelines) Regulations 1999 and the operating code Standard AS2885 Pipelines – Gas and Liquid Petroleum (AS2885). In addition, Firstgas also have a number of in-house developed safety procedures that are applied to complete work that is commensurate with its' legislative requirements.

Adherence to these requirements ensures that Firstgas' maintenance and minor upgrading related activities will be undertaken safely - including for any works to relocate pipelines. Any changes to Firstgas' gas transmission network are required to be notified to Ministry of Business, Innovation & Employment under the requirements of the existing gas transmission pipeline authorisation.

Third party interference is one of the main risks to the safety and integrity of the underground pipelines. Activities which may affect the gas pipelines should take into account the location and protection requirements of the pipelines. Activities in the vicinity of gas transmission pipeline and ancillary equipment should be carried out in such a way so as not to compromise the safe and efficient operation of the gas transmission network.



The safety of its employees', contractors and the general public is of paramount importance to Firstgas.

#### 5 Submission

Firstgas neither supports nor opposes the Project. Further design refinement is required and much of the detail pertaining to enabling and protecting Firstgas's assets within the Project area will be discussed and agreed through detailed design.

However, Firstgas is generally supportive of the framework presented in the Application for managing the effects on utility providers. In particular, Firstgas supports:

- Recognition that the written consent of Firstgas (as the Requiring Authority for designation no. 9104) will be required under section 177(1)(a) of the RMA prior to any works being undertaken within its designation<sup>1</sup>.
- 2) Confirmation that there are potential issues for the management and operation of the highpressure transmission pipelines within the Project area – notably the planned growth surrounding these assets<sup>2</sup>.
- Acknowledgement that engagement with Firstgas will continue particularly at the detailed design stage<sup>2</sup>.
- 4) In principle, the proposed process for managing effects on the gas transmission network via a NUMP – subject to refinement of conditions through the ongoing engagement up to and during the detail design stage. Firstgas acknowledges that the NUMP will set out a process to be followed for Firstgas and Waka Kotahi / AT to work together during the detailed design and construction phases of the Project to manage construction and ongoing operational effects on the gas transmission network. In particular, Firstgas supports the proposed condition in the NUMP pertaining to the provision of access for maintenance at all reasonable times, or emergency works at all times during construction activities<sup>3</sup>.

Therefore, in principle, Firstgas **supports** the strategic objective of the Project and the framework presented in the Application regarding the management of effects on utility providers.

In the interest of transparency, the primary concerns of Firstgas regarding this Project are:

- The maintenance of Firstgas' ability to ensure the safety of the pipeline network and the people living and working near this network (including the ability to undertake any operational and / or maintenance works without hinderance). This includes the provision of access for both maintenance and emergency works.
- The management of any adverse effects of development or activities in close proximity to the existing gas network to the extent that adverse effects on the network are avoided or mitigated.

<sup>&</sup>lt;sup>3</sup> Drury Arterial Network Assessment of Effects on the Environment (Volume 2) – Section 9.10.2.



<sup>&</sup>lt;sup>2</sup> Drury Arterial Network Assessment of Effects on the Environment (Volume 2) – Section 5.2.2.6.

- 3) In the event of the requirement to realign / relocate infrastructure, that a robust conditioned process (including agreements) is provided. It is Firstgas' expectation that its own contractors will undertake pipeline relocation works as a result of the nature of the work.
- 4) Any costs arising from the physical works, easement establishment, designation variations etc. associated with the Project are not allocated to Firstgas.

It is considered that adherence to the framework presented in the Application for managing the effects on utility providers will address these concerns.

#### #10

#### Submission on a requirement for a designation or an alteration to a designation subject to full or limited notification

Sections 168A,169, 181, 189A, 190, and 195A of the Resource Management Act 1991 FORM 21

Send your submission to <u>unitaryplan@aucklandcouncil.govt.nz</u>or post to :

Attn: Planning Technician Auckland Council Level 24, 135 Albert Street Private Bag 92300 Auckland 1142

For office use only
Submission No:
Receipt Date:

#### Submitter details

#### Full Name or Name of Agent (if applicable)

Mr/Mrs/Miss/Ms(Full Name)

Mr Ken and Mr Aaron Davidson

#### Organisation Name (if submission is made on behalf of Organisation)

Pinemore Investments Ltd, 70 Hunua Road, Papakura 2110

#### Address for service of Submitter

Sue Godbaz, Planner, McInnes Read and Lucas, 21 East St , PO Box 72-559 Papakura 2110- as agent .

Telep	hone:	021 0814 1650	Fax/Email:	sue@mrl.co.nz			
	Contact Person: (Name and designation if applicable) Sue Godbaz						
This is a submission on a notice of requirement:							
By::	Name of Re	quiring Authority	uckland Trans	sport			
For:	For: A new designation or alteration to NoR D4: Opaheke North-South FTN Arterial						

#### The specific parts of the above notice of requirement that my submission relates to are: (give details):

Proposed alignment and land-take associated with NoR D4 inside and adjacent to 168 Walker Road, Opaheke

#### My submission is:

In support of the notice of requirement X

In opposition to the notice of Requirement X

an existing designation (describe)

#### The reasons for my views are:

Access to our client's site from formed road; loss of land due to proposed wetland and other issues as listed in the attached letter from author.

(continue on a separate sheet if necessary)

I seek the following recommendation or decision from the Council (give precise details including the general nature of any conditions sought).

Please see submission letter attached by McInnes Read Lucas

I wish to be heard in support of my submission- YES	
I do not wish to be heard in support of my submission	
If others make a similar submission, I will consider presenting a joint case with them at a hearing- NO	

20/5/2021

Date

Sue Godbaz

Signature of Submitter (or person authorised to sign on behalf of submitter)

#### Notes to person making submission:

If you are making a submission to the Environmental Protection Authority, you should use Form 16B.

You must serve a copy of your submission on the person who gave the notice of requirement as soon as reasonably practicable after you have served your submission on the Council (unless the Council itself, as requiring authority, gave the notice of requirement)

If your submission relates to a notice of requirement for a designation or alteration to a designation and you are a trade competitor of the requiring authority, you may make a submission only if you are directly affected by an effect of the activity to which the requirement relates that:

- (a) Adversely affects the environment, and
- (b) Does not relate to trade competition or the effects of trade competition.



## **McInnes Read & Lucas Ltd**

SURVEYORS & PLANNERS 21 East Street, Papakura, Auckland. P.O. Box 72 559, Papakura. Phone (09) 298 7288 office@mrl.co.nz www.mrl.co.nz

Directors Duncan Lucas, B.Surv, MNZIS, Noel Armstrong B.Surv, MNZIS #10

May 21, 2021

Auckland Council Via online lodgment.

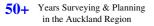
# Submission: Notice of Requirement - Ōpāheke North-South FTN Arterial D4 Zone 2 in relation to 168 Walker Road, Opaheke.

To whom it may Concern

- <u>Background</u>: 168 Walker Road (the site) includes bare land in agricultural pastoral land use. The site is both contiguous and within the Notice of Requirement - Opāheke North-South FTN Arterial D4 footprint (NoR D4) in Zone 2. There are significant affects of NoR D4 on the owners of the site. A separate submission is lodged concurrently regarding 70 Hunua Road, Papakura, which is also in the same ownership, but which is affected differently by NoR D4.
- 2. <u>Agency</u>: McInnes Read and Lucas act for Pinemor investments Ltd (our clients), who own the above sites.

#### 3. Submission:

- <u>3.1 Support in principle</u>: Our clients are fully accepting of the need for new arterial roading to support urban growth. They offer strong support, in principle, for a proposed integrated network of arterial roads, and which will also include the near-by Mill Road corridor in the future.
- 3.2 Overview of concerns: Our clients have three principal concerns regarding Nor D4:
  - <u>3.2.1</u> Loss of land: The designation appears to take all the Walker Road East site frontage, within the <u>formed road portion</u>;
  - <u>3.2.2 Access:</u> Part 30.2.2.3 in Page 366 of the AEE discusses access effects. It states that no direct property access is proposed for safety reasons from the new arterial. Our clients are concerned that no southbound access to their site would be provided off the new arterial and in particular regarding apparent lack of access off Walker Road, as the relevant collector road.





Member of the Consulting Surveyors of NZ. Registered Professional Surveyors

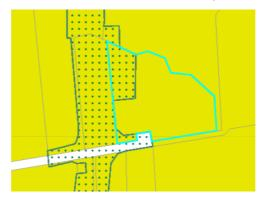


#### 30.2.2.3Effects on Access

Based on the predicted flow of traffic and multi-movement function along the corridor, with mixed elements of walking, cycling, and public transport demand, direct property access on to the network is not recommended given the negative safety implications. While there are no existing properties directly using the route given this is a new alignment, for any in proximity, it is recommended these be re-routed on to the collector road network as indicated in the Drury-Öpāheke Structure Plan, where appropriate.

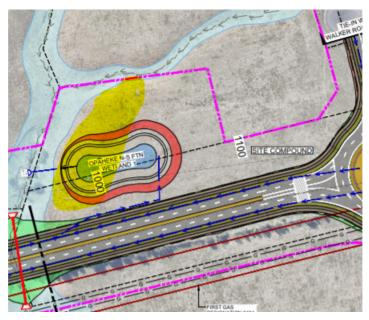
Accordignly, our Client is considdering obtaining a Traffic Imapct assessemnt for the access effects of NoR D4 on their site.

- <u>3.2.3</u> Zoning: Our client is concerned that their site is proposed for zoning as Light Industrial, not Heavy industrial.
- <u>3.3 Land loss</u>: Loss of land represents our client's largest concern in relation to their site. We request clarification of the proposed <u>works footprint</u> in contrast to any <u>proposed land-</u> <u>take footprint</u> on Walker Road East. If any land-take will occur, then our client requests:
  - <u>3.3.1</u> compensation bundled in with point 3.2.2 above, by way of Lot 4 Deposited Plan 136369 if possible, so that significant frontage and access on the new arterial road is guaranteed; and
  - 3.3.2 equitable loss of land by property owners on either side of Walker Road East. Specifically, it is requested that the land take from Walker Road East be split evenly between our clients site and the sites at 111 and 115 Walker Road East. Our client is also concerned with the potential future inequitable loss of land implied by the alignment of Walker Road East under Nor D4 (see point 3.9 below).
- <u>3.4 Site access</u>: Whilst being supportive in principle of the NoR D4, it is considered that the proposed designation layout will have more than minor effects on access to the site. The location of the designation is shown below from the AUP planning maps:



Screen shot of proposed designation over the site

The screen shot below shows an aerial view and that the designation width increases to accommodate Wetland 1, which is proposed in a north-south orientation over the site.



Screen shot of proposed Wetland 1-Opaheke N-S FTN

The currently proposed north-south orientation of the wetland would reduce the direct road frontage and therefore potential for access off the new arterial road to the site. The pond orientation would also decrease the commercial visibility of the corner site to passers-by. We request that the adverse effects of Wetland 1 are mitigated by changing the orientation from north-south to a more east-west orientation, as indicated in the hand sketched pond footprint above, in yellow. The requirement for the wetland location outside any floodplain could still be retained while the length of the site frontage to the arterial road would be approximately doubled.

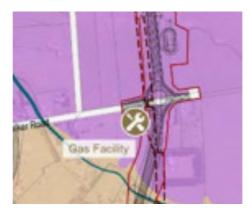
It is also considered that the re-orientation of the wetland would have neutral effects on the neighbouring site to the west of the subject site, Lot 4 Deposited Plan 136369 owned by Lynette Therese Erceg. The Erceg lot may be too small for realistic use and it is requested that the balance of Lot 4 Deposited Plan 136369 be exchanged in return for lost land from the pond and the roundabout frontage.

Alternatively, we request that council consider the location of Wetland 1 at:

- the site to the south, being 140 Walker Road, being Lot 2 Deposited Plan 136369 OR
- 174 Walker Road being Lot 6 Deposited Plan 136369.

We are considering obtaining a Stormwater Report to look at the above alternative options to provide within the second round of submissions.

<u>3.5 Proposed Zoning</u>: Our client notes that page 349 of the AEE indicates that the site may be zoned as Light industry. We request that Council considers a Heavy industry zone because of the shortage of land for this purpose and in relation to availability to achieve the zone requirement of *H16.1 The zone is typically located close to key freight routes* 



Page 349 of AEE inidcates Light industry zone for 168 Walker Raod



Page 402 of the AEE indicates a Heavy Industry zone for 168 Walker Road

We request clarification of what zone is proposed for the site and support a zoning of Heavy Industry zone for the site.

- <u>3.6 Speed Limit</u>: We offer support for the proposed speed limit of 50 kph adjacent to the site.
- <u>3.7 Site Compound 2</u>: The number 2 site compound is shown for a works depot in or near the site. Our clients are not opposed to this facility.
- <u>3.8 Temporary access loss</u>: it is acknowledged that there may be no access to the site during brief periods of road construction, as cited on page 340 of the AEE. Our clients request that this be limited to the hours of 5:00 pm to 6:00 am on Weekdays days.
- <u>3.9 Future loss of land beyond NoR D4 project</u>: Walker Road East exists in formed and unformed sections. NoR D4 extends along part of the south boundary of the site within the formed existing road. In the future, the unformed road portion of the site will be connected to the Mill Road Corridor in some way. The unformed portion of Walker Road East is currently all in pastoral land use and there is no residential land within this area. There is potential for further loss of land from the site when the road changes from unformed to a formed carriageway and we note this potential additional loss. We therefore request that any future alignment over the unformed road portion to connect to the Mill Road Corridor take land evenly from north and south landowners so that a more equitable outcome is provided for our client.

A general request is that the AEE be updated so that the table of contents is accurate.



If a hearing is available, we request to be heard in person. Thank you for the opportunity to make this submission.

Yours faithfully

Sue Godbaz Planner, Assoc.NZPI.

#10

#### Submission on a requirement for a designation or an alteration to a designation subject to full or limited notification

Sections 168A,169, 181, 189A, 190, and 195A of the Resource Management Act 1991 FORM 21

Send your submission to <u>unitaryplan@aucklandcouncil.govt.nz_</u> o	r
post to :	

Attn: Planning Technician Auckland Council Level 24, 135 Albert Street Private Bag 92300 Auckland 1142

For office use only
Submission No:
Receipt Date:

#### Submitter details

#### Full Name or Name of Agent (if applicable)

Mr/Mrs/Miss/Ms(Full Name)

Mr Ken and Mr Aaron Davidson

#### Organisation Name (if submission is made on behalf of Organisation)

Pinemoor Investments Ltd, 70 Hunua Road , Papakura 2110

#### Address for service of Submitter

Sue Godbaz, Planner, McInnes Read and Lucas, 21 East St, PO Box 72-559 Papakura 2110- as agent .

		_			
Telephone:	021 0814 1650	Fax/Email:	sue@mrl.co.nz		

Contact Person: (Name and designation if applicable) Sue Godbaz

#### This is a submission on a notice of requirement:

By:: Name of Requiring Authority

Auckland Transport

For: A new designation or alteration to **NoR** an existing designation (describe)

#### For: A new designation or alteration to NoR D4: Opāheke North-South FTN Arterial

#### The specific parts of the above notice of requirement that my submission relates to are: (give details):

Proposed alignment and land-take associated with NoR D4 inside and adjacent to 70 Hunua Road, Papakura

My submission i	<u>e</u> .
	ə

In support of the notice of requirement X In opposition to the notice of Requirement X

#### The reasons for my views are:

Access to our client's site ; loss of essential car parking and manoeuvring spaces from the site front yard ; other issues as listed in the attached letter from author.

(continue on a separate sheet if necessary)

I seek the following recommendation or decision from the Council (give precise details including the general nature of any conditions sought).

Please see submission letter attached by McInnes Read Lucas

I wish to be heard in support of my submission- YES	
I do not wish to be heard in support of my submission	
If others make a similar submission, I will consider presenting a joint case with them at a hearing- NO	

20/5/2021

Date

Sue Godbaz

Signature of Submitter (or person authorised to sign on behalf of submitter)

#### Notes to person making submission:

If you are making a submission to the Environmental Protection Authority, you should use Form 16B.

You must serve a copy of your submission on the person who gave the notice of requirement as soon as reasonably practicable after you have served your submission on the Council (unless the Council itself, as requiring authority, gave the notice of requirement)

If your submission relates to a notice of requirement for a designation or alteration to a designation and you are a trade competitor of the requiring authority, you may make a submission only if you are directly affected by an effect of the activity to which the requirement relates that:

- (a) Adversely affects the environment, and
- (b) Does not relate to trade competition or the effects of trade competition.



## **McInnes Read & Lucas Ltd**

SURVEYORS & PLANNERS 21 East Street, Papakura, Auckland. P.O. Box 72 559, Papakura. Phone (09) 298 7288 office@mrl.co.nz www.mrl.co.nz

**Directors** Duncan Lucas, B.Surv, MNZIS, Noel Armstrong B.Surv, MNZIS #10

May 19, 2021

Auckland Council Via online lodgment.

#### Submission: Notice of Requirement - Ōpāheke North-South FTN Arterial D4 Zone 1 in relation to 70 Hunua Road, Papakura.

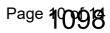
To whom it may Concern

- <u>Background:</u> 70 Hunua Road (the site) includes approx. 13,000 m<sup>2</sup> of industrial buildings which are currently occupied by 4 businesses and 80 staff. The site is contiguous with the Notice of Requirement - Ōpāheke North-South FTN Arterial D4 footprint (NoR D4) in Zone 1. The intersection of Boundary and Hunua Roads are proposed for realignment and recontouring with the NoR D4, and this significantly affects the owners of the site. A Separate submission is lodged concurrently regarding 168 Walker Road, Opaheke, which is also in the same ownership, but which is affected differently by NoR D4.
- 2. <u>Agency</u>: McInnes Read and Lucas act for Pinemor investments, (our clients), who own the above sites.

#### 3. Submission:

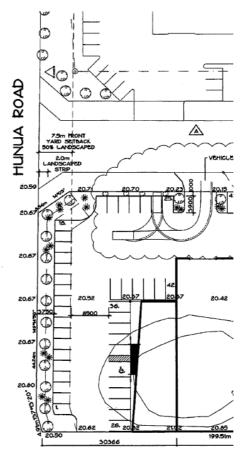
- <u>3.1 Support in principle</u>: Our clients are fully accepting of the need for new arterial roading to support urban growth. They offer strong support, in principle, for a proposed integrated network of arterial roads, and which will also include the Mill Road corridor in the future.
- <u>3.2 Loss of land:</u> Whilst being supportive in principle of the NoR D4, it is considered that the loss of land will have more than minor effects on our clients. We request that adverse effects of the NoR D4 are mitigated through avoiding loss of land at the site.
  - 3.2.1 In the first instance, it is requested that AT confirm the footprint of any proposed land-take from the site. This will enable a clearer understanding of the NoR D4 proposal and inform any subsequent further submission we may make.
  - 3.2.2 The proposed designation boundary currently abuts directly within parking spaces to the front of the new offices approved under LUC20134289. The total site currently employs 80-90 staff at any one time over 4 businesses and this number will increase to up to 100 by late 2022 when a new building will be completed at the rear of the site.

Member of the Consulting Surveyors of NZ. Registered Professional Surveyors



#10 Submission - NoR D4 Opaheke NoR D4th South FTN Arterial: 70 Boundary Road Papakura.

<u>3.2.3</u> Further, the area between the proposed designation boundary and the front of the offices built via LUC20134289 will lose access, parking and manoeuvring areas, so that the site is too small to conduct business. The screen shot below shows 34 of the approved 86 parking spaces are located in the front yard of 70 Huna Road:



Screen shot of 70 Huna Road front yard approved plans

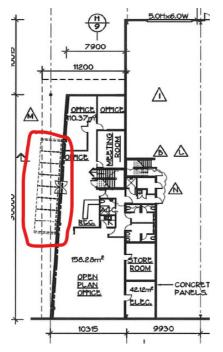
The attached stamped plans for R/LUC20134289 required 86 marked car spaces at the site in Conditon 8. This was a shortfall of the AUP OiP requirement for 128 Spaces, for which consent was approved. It is considered that much of the front 20 car spaces in the proposed designation battered area and much of the manoeuvring areas for the remainaing 14 spaces in the fornt yard will belost if a batter option is used for NoR D4.

- <u>3.2.4</u> Correspondingly, the area on the other side of Hunua Road at Independent Liquor at is largely in landscaped coverage. We wish to propose mitigation options regarding adverse effects on our client's parking areas. Options that we would like to propose are:
  - A realignment of NoR D4 outside the site so that it is located further away from the site offices. It is considered that an increased land-take from the land opposite the site at Independent Liquor would have less adverse effects than on our client. The opposite site is owned by Independent Liquor, being Lot 1 Deposited Plan 204170 and Lot 1

#10 Submission - NoR D4 Opaheke NoR D4th South FTN Arterial: 70 Boundary Road Papakura.

Deposited Plan 50360 and Lot 2 Deposited Plan 204170. This option would appear to impact less on Independent Liquor because the landscape coverage in the north of that site is available to hold repositioned car parking spaces which were lost from land-take. This is the preferred option.

- The NoR D4 design drawings propose battering fill to support the raised arterial road level along much of the length of the site frontage. The proposed battering will remove visitor car spaces at the site and is considered onerous on our client. We note that retaining walls are cited in the design drawings legend, so are proposed elsewhere in the new arterial route. To mitigate the loss of car parking spaces at the site, we request retaining walls are built to replace battering at the boundary. Retaining walls would enable our client to maintain a limited amount of parking in front of their main offices.
- <u>3.2.5</u> Our client also holds an approved building consent BCO10145727-C for a glass canopy, circled in red below, that would be proud of the new office building and which will be built shortly:



The client believes that the footprint of the canopy may overhang the proposed designation boundary. This would adversely affect the site functioning, as the canopy area will be used as a work area.

<u>3.3 Loss of access:</u> Whilst being supportive in principle of the NoR D4, it is considered potential loss of access will have more than minor effects on our clients. Adverse effects of lack of full access to the site require mitigation.

#10 Submission - NoR D4 Opaheke NoR D4th South FTN Arterial: 70 Boundary Road Papakura.

- 3.3.1 It is unclear if the NoR D4 proposal includes a raised <u>OR</u> a flush median on Hunua Road to support traffic safety on the north side of the new intersection. Any raised median will prevent access to the site by vehicles wishing to enter from the south. This effect is considered more than minor because access from the south is currently possible.
- 3.3.2 We request that a flush median is included adjacent to the site. This would allow both north bound and south bound site entry. The screen shot below from the design drawings show chainages of 500m and 600m. This dimension would provide at least 100m distance from the site entry to the proposed intersection for vehicle queuing of north-bound vehicles entering the site. Our client has not had time to engage a traffic engineer to carry out a Traffic Impact Assessment for the submission but will be prepared to do so within the second round of submissions.



Screen shot of site frontage and medians proposed in NoR D4

- <u>3.3.3</u> In addition, the carriageway of the site right of way (RoW) has a sealed width of 11.7m. Our client wishes to keep the option open to vest the RoW with AT within a future subdivision proposal. It is considered that any raised median would weaken the opportunity in the future.
- <u>3.3.4 Directly Affected Landowners</u>: the site has sole access off Hunua Road, includes 4 business tenants which employ 70-80 staff on the site at any one

time. The number of vehicle movements per day include staff arrivals and departures and goods delivery and dispatches. Further development is proposed in the vacant area at the rear of the site and total staff numbers at the site are anticipated to increase to 100 in 2022. Our Client therefore believes that there are in the region of 300 to 400 vehicle movements per day at the site by the end of 2022. In the AEE, Section 30.12 Property, Land Use and Business Effects on pages 397-398 list several directly affected landowners. We therefore request that Pinemor Investments at 70 Hunua Road is added to the list of "directly affected landowners".

- <u>3.3.5 Temporary access loss:</u> it is acknowledged that there may be no access to the site during brief periods of road construction, as cited on page 340 of the AEE. Our clients request that this be limited to the hours of 5pm to 6 pm on week days.
- <u>3.3.6</u> Accordingly, our Client is considdering obtaining a Traffic Imapct Assessemnt for the access effects of NoR D4 on their site.
- <u>3.3.7 Speed Limit:</u> We offer support for the proposed speed limit of 50 kph adjacent to the site.
- 3.3.8 Noise and Vibration effects: Whilst the site is located in the Heavy Industry Zone, the design of the new office building did not include noise and vibration mitigation to cope with NoR D4 effects. The adverse noise and vibration effects of the new arterial construction process will be more than minor on the new office staff and we request that high vibration activities take place out of office hours.

A general request is that the AEE be updated so that the table of contents is accurate.

If a hearing is available, we request to be heard in person. Thank you for the opportunity to make this submission.

Yours faithfully Sue Godbaz **Planner, Assoc.NZPI.** 



# SUBMISSION ON NOR PROJECT D4 – ŌPĀHEKE NORTH-SOUTH FTN ARTERIAL (AUCKLAND TRANSPORT) BY KĀINGA ORA HOMES AND COMMUNITIES

TO: Auckland Council
 Private Bag 92300
 Victoria Street West
 Auckland 1010
 Submission via email: unitaryplan@aucklandcouncil.govt.nz

**KĀINGA ORA HOMES AND COMMUNITIES** ("**Kāinga Ora**") at the address for service set out below makes the following submission on Project D4 – Proposed Designation for the Ōpāheke North-South FTN Arterial (Auckland Transport).

# Background

- Kāinga Ora was established in 2019 under the Kāinga Ora-Homes and Communities Act 2019. Kāinga Ora consolidates Housing New Zealand Corporation, HLC (2017) Ltd and parts of the KiwiBuild Unit. Under the Crown Entities Act 2004, Kāinga Ora is listed as a Crown entity and is required to give effect to Government policies.
- 2. Kāinga Ora is now the Government's delivery entity for housing and urban development. Kāinga Ora will therefore work across the entire housing spectrum to build complete, diverse communities that enable New Zealanders from all backgrounds to have similar opportunities in life. As a result, Kāinga Ora has two core roles:
  - (a) being a world class public housing landlord; and
  - (b) leading and co-ordinating urban development projects.
- 3. Kāinga Ora's statutory objective requires it to contribute to sustainable, inclusive, and thriving communities that:
  - (a) provide people with good quality, affordable housing choices that meet diverse needs; and
  - (b) support good access to jobs, amenities and services; and

# 11

4. Kāinga Ora is focused on delivering quality urban developments by accelerating the availability of build-ready land, and building a mix of housing including public housing, affordable housing, homes for first home buyers, and market housing of different types, sizes and tenures.

cultural well-being of current and future generations.

(C)

- 5. The public housing portfolio managed by Kāinga Ora in Auckland comprises approximately 29,500 dwellings<sup>1</sup>. Auckland is a priority to reconfigure and grow Kāinga Ora's housing stock to provide efficient and effective public and affordable housing that is aligned with current and future residential demand in the area, and the country as a whole.
- 6. Kāinga Ora has a shared interest in the community as a key stakeholder, alongside local authorities. Kāinga Ora's interests lie in the provision of public housing to persons who are unable to be sustainably housed in private sector accommodation, and in leading and co-ordinating residential and urban development projects. Kāinga Ora works with local authorities to ensure that appropriate services and infrastructure are delivered for its developments.
- 7. In addition to its role as a public housing provider, Kāinga Ora also has a significant role as a landowner, landlord, rate payer and developer of residential housing. Strong relationships between local authorities and central government are key to delivering government's priorities on increasing housing supply.
- 8. Policy decisions made at both central and local government level have impacts on housing affordability. The challenge of providing affordable housing will require close collaboration between central and local government to address planning and governance issues to reduce the cost of construction, land supply constraints, infrastructure provisions and capacity as well as an improved urban environment.
- 9. Kāinga Ora is interested in all issues that may affect the supply and affordability of housing. These include the provision of services and infrastructure and how this may impact on Kāinga Ora existing and planned housing, community development and Community Group Housing ("CGH") suppliers.

<sup>&</sup>lt;sup>1</sup> As of March 2021; https://kaingaora.govt.nz/publications/housing-statistics/

- 10. In addition to the above, Kāinga Ora will play a greater role in urban development in New Zealand. The legislative functions of Kāinga Ora, as outlined in the Kāinga Ora Act, illustrate this broad mandate and outline two key roles of Kāinga Ora in that regard:
  - a) initiating, facilitating and/or undertaking development not just for itself, but in partnership or on behalf of others; and
  - b) providing a leadership or coordination role more generally.
- 11. Notably, Kāinga Ora's statutory functions in relation to urban development extend beyond the development of housing (which includes public housing, affordable housing, homes for first time buyers, and market housing) to the development and renewal of urban environments, as well as the development of related commercial, industrial, community, or other amenities, infrastructure, facilities, services or works.

# Scope of Submission

12. The submission relates to the Notice of Requirement ("**NoR**") for a new designation for a new four lane Frequent Transport Network arterial (Project D4) in its entirety.

# The Submission is:

- 13. Kāinga Ora **supports** the NoR **in part**, which seeks establish a designation for a new four lane Frequent Transit Network arterial with separated active transport facilities from Hunua Road in the north to Waihoehoe Road in the south (Project D4). This is subject to Kāinga Ora's relief being granted and matters raised in its submission being addressed.
- 14. In particular, but without limiting the generality of the above:
- a) Kāinga Ora supports in part the proposed NoR Project D4. The NoR's are critical to the delivery of transportation infrastructure that is necessary to give effect to the Drury Ōpāheke Structure Plan but also to support the live zoning sought by the various parties of the Drury Plan Change applications.
- b) Kāinga Ora considers the designation process is appropriate due to their regional significance and the ability of the designation process to avoid unreasonable delay and the relatively certainty it will provide from a regulatory perspective in the wider context of infrastructure delivery in Drury.

- c) Kāinga Ora generally supports the proposed conditions of the designation and the use of the mechanisms outlined to avoid, remedy, or mitigate potential adverse effects, including but not limited to: Stakeholder and Communication Management Plans (SCMP), Construction Traffic Management Plan (CTMP), Cultural Advisory Report, Cultural Monitoring Plan, Heritage and Archaeological Management Plan (HAMP), Urban and Landscape Design Management Plan (ULDMP), Pre-construction survey, Bird Management Plan (BMP), Tree Management Plan (TMP), Construction Environmental Management Plan (CEMP), Construction Noise and Vibration Management Plan (CNVMP), Construction Noise and Vibration Management Plan (CNVMP), Construction Noise and Vibration Management Plan (CNVMP), Construction Noise and Vibration Monitoring Schedule (CNVMS) and Network Utility Management Plan (NUMP).
- d) Kāinga Ora supports as-notified the use of the outlined mechanisms to regularly communicate with the community, stakeholders and land owners/occupiers during construction, including timeframes, including but not limited to: SCMP, CNVMP, CNVMS, CTMP, CEMP, S176(1)(b) RMA approval process.
- 15. Notwithstanding the general support of Project D4, Kāinga Ora opposes in part the proposed spatial extent of the proposed designation (Project D4) where the spatial extent of the designation exceeds the land required for the works. It is likely that urban development may commence adjacent to the proposed alteration to the designation before Project D4 is complete. The timing of urbanisation of the Drury Ōpāheke plan change areas relative to the implementation of the Project is unconfirmed. Although the designation would not preclude the continued use of any affected land, anyone (other than the requiring authority with an earlier designation) would be restricted from carrying out work on the designated land that would prevent or hinder the designated work without first obtaining the requiring authority's consent. Therefore, Kāinga Ora suggest that the extent of land required for construction purposes is confirmed by the requiring authority at this time, which should be limited to only the amount of land necessary for construction purposes.
- 16. Additionally, it is noted in accordance with the definitions of the AUP, the front yard setback is "a line parallel to that front boundary, restriction or <u>designation</u>". Therefore, the front yard for sites adjoining the designation will set back from the designation extent and effect development on these sites. This may lead to unintended outcomes where cumulatively, large areas of land are inefficiently utilised for urban development as a result of the front yard application noted above.
- 17. The proposed alteration to the designation includes land required for temporary works.On completion of the works, the designation boundary will be reviewed and may be

4

removed from any land not required for the on-going operation, maintenance, or mitigation of effects of the project. The removal of any land no longer required for the on-going operation, maintenance or mitigation of effects of the project, should be undertaken as soon as practicable to provide certainty to adjacent land owners. While Kāinga Ora generally supports this notion, it is sought that an indicative timeframe is incorporated into the designation conditions to provide better certainty to affected land owners as to when the requiring authority may seek to remove the designation from their land.

- 18. This has implications on potential development outcomes, as any redevelopment of sites adjoining the designation corridor may become significantly set back from the road frontage, leading to adverse urban design and streetscape outcomes.
- 19. The indicative designs do not appear to include frequent crossing points for pedestrians and/or cyclists across each arterial. Therefore, there is the potential for the proposed arterials to create a severance effect, which would negatively impact on future development of adjoining properties. Kāinga Ora recommend that the indicative design drawings are updated to confirm that access across the designated route is provided for. Otherwise, a condition should be included in the designation to the effect that pedestrian and cycling access be provided across the route to avoid severance of land on either side of the State Highway.
- 20. The indicative design drawings for D4 appear to propose steep slopes on either side of the road corridor as a result of battering slopes for construction purposes; resulting in a slope up to a 1 in 3 gradient. This land is likely to be relinquished once the construction is complete. However, the steepness of the land is likely to result in adverse effects to adjoining property owners as it is too steep for safe vehicular access to the site. Adverse effects associated with potential stormwater runoff may also be exacerbated by a steep gradient. Kāinga Ora seek that any battered slopes on private property be left to a permitted gradient for safe and efficient vehicle access as per the Auckland Unitary Plan (Operative in Part) standards, before land is relinquished from the designation.

# **Relief Sought**

- 21. Kāinga Ora seeks the following decision from Auckland Council on NoR Project D4:
  - (a) That the spatial extent of the NoR is reviewed so that it may be refined to minimise the extent of effected land, or methods are introduced to ensure that

5

land set aside for construction staging does to compromise efficient land use development in the meantime. Only the area of land required for construction and infrastructure should be included in the NoR;

- (b) That the preparation of the Urban and Landscape Design Management Plan (ULDMP) will specifically address and account for land that will be used for temporary works and subsequently removed from the designation upon completion of construction works, so as to ensure an efficient land use outcome is achieved.
- (c) That condition 3 (Designation Review) should include a timeframe on both
  - (i) When the extent of the designation will be reviewed; and
  - (ii) When the Requiring Authority will give notice to Auckland Council in accordance of section 182 of the RMA for the removal of those parts identified above

to provide certainty to adjacent land owners and to ensure that the designation is expeditiously removed, ensuring that land being developed adjacent to the designation is not required to apply a yard setback arbitrarily, which may result in inefficient land use and poor frontage outcomes.

- (d) That the gradient of land adjoining the road corridor should be reviewed and minimised:
  - (i) ensure safe pedestrian and vehicular access can be provided to the adjoining sites, following the completion of construction; and
  - (ii) to ensure no adverse effects associated with potential stormwater runoff from roads to adjoining sites.
- (e) For the avoidance of doubt, the applicant should be complying with the World Health Organisation's community noise standards report in relation to Operational Noise Limits. It is unclear as to whether the NZS noise standards incorporated into the proposed designation conditions comply with these limits.
- (f) The provision of suitable pedestrian and/or cyclist access across the proposed routes should be reviewed and included to avoid severance effects between land on either side of the State Highway.

- (g) Such further or other relief, or other consequential or other amendments, as are considered appropriate and necessary to address the concerns set out herein.
- (h) Any other alternative or consequential relief to give effect to this submission.
- 22. In the absence of the relief sought, Project D4:
  - (a) is contrary to the sustainable management of natural and physical resources and is otherwise inconsistent with Part 2 of the Act;
  - (b) will compromise development outcomes;
  - (c) will in those circumstances impact on the ability of people and communities to provide for their social, economic and cultural wellbeing.
- 23. Kāinga Ora does not consider it can gain an advantage in trade competition through this submission.
- 24. Kāinga Ora wishes to be heard in support of this submission.
- 25. If others make a similar submission, Kāinga Ora would be willing to consider presenting a joint case with them at hearing.

Dated this 21st day of May 2021

**Brendon Liggett** Manager – Development Planning Kāinga Ora Homes and Communities

# ADDRESSES FOR SERVICE:

Campbell Brown Planning Ltd	Kāinga Ora – Homes and Communities
PO Box 147001	PO Box 74598
Auckland	Greenlane, Auckland
Attention: Michael Campbell	Attention: Tammy Billman

Email: michael@campbellbrown.co.nz

Email: developmentplanning@hnzc.govt.nz The following customer has submitted a Notice of Requirement online submission.

#### **Contact details**

Full name of submitter: Susan Andrews

Organisation name: Heritage New Zealand Pouhere Taonga

Full name of your agent:

Email address: sandrews@heritage.org.nz

Contact phone number: 09 302 9920

Postal address:

#### Submission details

Name of requiring authority: Auckland Transport

The designation or alteration: Drury Arterials Network: Ōpāheke North-South FTN Arterial (Auckland Transport)

The specific provisions that my submission relates to are: Please see attached submission.

Do you support or oppose the Notice of Requirement? I or we support the Notice of Requirement.

The reason for my or our views are: Please see attached submission.

I or we seek the following recommendation or decision from Auckland Council: Please see attached submission.

Submission date: 21 May 2021

Supporting documents HNZPT Submission - NoR D4 - (Opaheke North-South) - 21 05 21.pdf

#### Attend a hearing

Do you wish to be heard in support of your submission? Yes

Would you consider presenting a joint case at a hearing if others have made a similar submission? Yes

# Declaration

I accept and agree that:

- by taking part in this public submission process that my submission (including personal details, names and addresses) will be made public,
- I or we must serve a copy of the submission on the person who gave the notice of



HERITAGE NEW ZEALAND Pouhere Taonga

#12

21<sup>st</sup> May 2021

Auckland Council Private Bag 92300 Auckland 1142

Dear Sir or Madam

SUBMISSION OF HERITAGE NEW ZEALAND POUHERE TAONGA TO NOTICE OF REQUIREMENT TO DESIGNATE LAND

To: Auckland Council

Name of submitter: Heritage New Zealand Pouhere Taonga

- 1. This is a submission on a notice of requirement from Auckland Transport for a new designation:
  - For a new four lane Frequent Transit Network arterial with separated active transport facilities from Hunua Road in the north to Waihoehoe Road in the south.
- 2. The specific parts of the application that this Heritage New Zealand submission relates to are:
  - The entire proposal and its effects on historic heritage and Māori cultural values.
- 3. Heritage New Zealand submission is:
  - Heritage New Zealand supports the proposal with amendments.
- 4. The reasons for Heritage New Zealand's position are as follows:
  - Heritage New Zealand Pouhere Taonga (formerly New Zealand Historic Places Trust) is an autonomous Crown Entity with statutory responsibility under the Heritage New Zealand Pouhere Taonga Act 2014 (HNZPTA) for the identification, protection, preservation and conservation of New Zealand's historical and cultural heritage. Heritage New Zealand is New Zealand's lead agency for heritage protection.
  - Heritage New Zealand supports the proposed Heritage and Archaeology Management Plan (HAMP) condition for the designation to undertake further desktop and field research to inform detailed design before construction commences; to confirm methods for identification and assessment of historic heritage and potential historic heritage sites; and to help determine the appropriate forms of mitigation such as interpretation within the designation, including setting out HNZPTA authority requirements.
  - Heritage New Zealand supports the proposed condition requiring a built heritage assessment to be completed of the Brick Utility Building at 31 Ponga Road, and further that it is relocated to an appropriate site within the locality.

- Heritage New Zealand supports the specific recommendations for detailed design and construction work made in the Assessment of Effects on Historic Heritage as overarching principles to be followed:
  - Wherever possible, known (historic heritage) sites should be avoided, (including in relation to temporary construction works areas, such as lay downs, silt fencing, water bunds and spoil heaps).
  - Where archaeological sites are suspected of extending into the works area, further research including non-invasive techniques and possible Section 56 authority investigations under the HNZPTA should be undertaken to clarify site extents and effects of construction.
- Heritage New Zealand considers that minor amendments to the proposed HAMP condition (as detailed in Appendix A), should be made to ensure historic heritage matters are considered and addressed in accordance with the RMA definition of historic heritage, and that archaeological resources are not split out as a separate consideration (whilst acknowledging the need to identify those places that have specific requirements as pre-1900 archaeological sites in accordance with HNZPTA), but are considered in the context of all historic heritage resources that contribute to an understanding and appreciation of New Zealand's history and culture.
- Heritage New Zealand considers that the conditions should include provision for mitigation of adverse effects on historic heritage across the designation via interpretation of the heritage sites and landscapes that will be lost and/or altered by the project works, (including via incorporation into detailed design), to enable increased public awareness and amenity of the historic heritage of the area.
- Interpretation should be inclusive of all layers of histories/narratives represented across the designation relating to the historic heritage of the area, in accordance with the principles of the ICOMOS New Zealand Charter for the Conservation of Places of Cultural Heritage Value, 2010, specifically Principle 2. 'Understanding cultural heritage value'.

#### **Cultural Values**

 Heritage New Zealand supports proposed designation conditions which seek to ensure ongoing involvement of Mana Whenua in project design and construction and the continued recognition of Mana Whenua cultural values throughout the project lifecycle.

This includes provision for Mana Whenua involvement in the preparation of a Cultural Advisory Report, in the development of other management plans (including the HAMP and Urban and Landscape Design Management Plan), and in the preparation of a Cultural Monitoring Plan.

• The AEE states that the Historic Summary prepared by Ngāti Tamaoho has been used as a reference by the project team. While acknowledging the consultation that has occurred to this point and proposals for its continuation, along with the proposed Cultural Advisory Report, Heritage New Zealand considers the delivery of roading projects within the designations should be informed by Cultural Impact Assessments from all Iwi with interests in these areas. The current summary document is not an adequate substitute for the full documentation of Maori cultural values, interest and associations, and the potential impacts of the project on these.

#### 5. Heritage New Zealand seeks the following decision:

- That the Notice of Requirement application be granted subject to amendments to the designation conditions as detailed in Appendix A attached.
- Any alternative, further or consequential relief necessary to address the matters outlined in this submission.

#### 6. Heritage New Zealand wishes to be heard in support of our submission.

7. If others make a similar submission, Heritage New Zealand will consider presenting a joint case with them at the hearing.

Yours sincerely

1 Reynolds

Sherry Reynolds Director Northern Region

Contact Details: Susan Andrews Planner Mid-Northern Area Northern Region HNZPT Email: <u>PlannerMN@heritage.org.nz</u> <u>SAndrews@heritage.org.nz</u>

## **APPENDIX A – DESIGNATION CONDITIONS AMENDMENTS SOUGHT**

#### 22. <u>Historic</u> Heritage and Archaeology Management Plan (HHAMP)

- (a) A HHAMP shall be prepared in consultation with Council, HNZPT and Mana Whenua prior to the Start of Construction for a Stage of Work.
- (b) The objective of the HHAMP is to protect historic heritage and to remedy and mitigate any residual effects as far as practicable appropriate. To achieve the objective, the HHAMP shall identify:
  - methods for the identification and assessment of potential <u>historic built</u> heritage and archaeological places and sites (including built and archaeological sites) within the Designation to inform detailed design.
  - known and potential historic heritage places and archaeological sites and potential archaeological sites within the Designation, including identifying any archaeological sites for which an Archaeological Authority under the HNZPTA will be sought or has been granted;
  - (iii) any unrecorded archaeological sites or post-1900 heritage sites within the Designation, which shall also be documented and recorded in the NZAA SRS (ArchSite) and/or the CHI;
  - (iv) roles, responsibilities and contact details of project personnel, Mana Whenua representatives, and relevant agencies involved with heritage and archaeological matters including surveys, monitoring of project works, compliance with AUP accidental discovery rule, and monitoring of conditions;
  - (v) specific areas to be investigated, monitored and recorded to the extent these are directly affected by the project;
  - (vi) the proposed methodology for investigating and recording post-1900 historic heritage sites (including buildings) that need to be demolished or relocated, including details of their condition, measures to mitigate any adverse effects and timeframe for implementing the proposed methodology, in accordance with the HNZPT <u>Archaeological Gguidelines Series No.</u> <u>1</u> (AGS 1A): Investigation and <u>Rrecording of Bbuildings and Sstanding Sstructures (4 July 2014November 2018)</u>, or any subsequent version; <u>and in relation to built heritage</u>, the <u>International Council on Monuments and Sites New Zealand Charter 2010</u>. This shall include a built heritage assessment of the Brick Utility Building (31 Ponga Road, CHI site 22281);
  - (vii) methods to acknowledge cultural values identified through Condition 8 where archaeological sites also involve Ngā Taonga Tuku Iho (treasures handed down by our ancestors) and where feasible and practicable to do so;
  - (viii) methods for protecting or minimising adverse effects on <u>historic</u> heritage <u>and archaeological</u> <u>places and</u> sites within the Designation during project works as far as practicable</u> <u>appropriate</u>, (for example fencing around <u>historic</u> heritage <u>and archaeological places and</u> sites to protect them from damage during construction);
  - (ix) measures to mitigate adverse effects on historic heritage that enable increased public awareness and amenity if the historic heritage if the area, including interpretation, and donation of found items (as appropriate); and
  - (ix) training requirements and inductions for contractors and subcontractors on <u>historic</u> heritage <u>and archaeological places and</u> sites within the Designation (<u>other than where an</u> <u>archaeological authority is in place</u>), and legal obligations relating to accidental discoveries of human remains and kõiwi; an archaeological site; a Maori cultural artefact/taonga <u>tuturu; or a protected New Zealand object as defined in the Protected Objects Act 1975</u> (<u>including and fossil or sub fossil</u>). The training shall be undertaken prior to the Start of Construction, under the guidance of a Suitably Qualified and Experienced Person and Mana Whenua representatives (to the extent the training relates to cultural values identified under Condition 8).

Advice Note: The requirements for accidental discoveries of heritage items are set out in Rule E11.6.1 of the AUP.



NoR D5 Submissions

The following customer has submitted a Notice of Requirement online submission.

#### **Contact details**

Full name of submitter: Cynthia Kathleen Paterson

Organisation name:

Full name of your agent:

Email address: cyndipaterson@gmail.com

Contact phone number: 021619287

Postal address: 215a Ponga Road RD4 Papakura Auckland 2584

# Submission details

Name of requiring authority: Auckland Transport

The designation or alteration: Drury Arterials Network: Ponga Road and Ōpāheke Road Upgrade (Auckland Transport)

The specific provisions that my submission relates to are:

This notice of requirement will mean that we will completely relinquish the cottage we own which is located on the corner of Jack PATERSON and Ponga Road. This cottage is providing a rental income for my mother who is currently in a retirement home, and it forms a large part of her monthly income which she is reliant on to sustain her in her current environment. The rental we receive is also used to support the on-going maintenance of the farm and dwellings, as we do not have enough land to generate an income from it, but we still face maintenance costs which are associated with rural land ownership. This notice of requirement will also relinquish a parcel of land which we have ring fenced for our proposed, new family residence. As most of the acreage of our property is down on a flood plain or designated native bush, we have very limited options to assign suitable building platforms on our property. This notice of requirement shall result in most likely being forced to vacate our property which has been in my family since before WWII (Jack PATERSON Road was named after my grandfather who used to own this property). The implications of this are devestating to my family and this will also undermine our ability to have our son finish his schooling in Papakura, as we have limited options for re-location to a similar style of property within close proximity to where we currently reside.

Do you support or oppose the Notice of Requirement? I or we oppose the Notice of Requirement

The reason for my or our views are: For the reasons we have stated above.

I or we seek the following recommendation or decision from Auckland Council: Consideration to be given for not acquiring the full amount of land being proposed from us, as outlined in the NOR. We have a significant chunk of land being taken for the purposes of a stormwater system to support the road widening. If this above consideration is not likely, then we expect that as well as full market compensation for the value of the land being acquired, we shall also expect full market value of the projected loss of rental income from our rental property, as well as compensation for any costs associated with re-designation of a consented building platform within the bounds of our property and/or costs associated with having to relocate to another dwelling.

Submission date: 14 May 2021

# Attend a hearing

Do you wish to be heard in support of your submission? Yes

Would you consider presenting a joint case at a hearing if others have made a similar submission? No

# Declaration

I accept and agree that:

- by taking part in this public submission process that my submission (including personal details, names and addresses) will be made public,
- I or we must serve a copy of the submission on the person who gave the notice of requirement as soon as reasonably practicable after submitting to Auckland Council.

The following customer has submitted a Notice of Requirement online submission.

#### **Contact details**

Full name of submitter: Mr Harvey Ronald Joshua Paltridge

Organisation name:

Full name of your agent:

Email address: harveypaltridge@gmail.com

Contact phone number:

Postal address: 56 Opaheke Road Opaheke Papakura 2113

# Submission details

Name of requiring authority: Auckland Transport

The designation or alteration: Drury Arterials Network: Ponga Road and Ōpāheke Road Upgrade (Auckland Transport)

The specific provisions that my submission relates to are:

The use of my property by Auckland Transport (56 Opaheke Road, Lot 1 DP 518086) SG Reference Number 508331. And for the purpose of this submission the reference to the property on form 18, drawing number SGA-PA-01. The number referencing the property stated above is 606018.

Do you support or oppose the Notice of Requirement? I or we oppose the Notice of Requirement

The reason for my or our views are:

It would completely inhibit the use of my property for securely parking of my Personal and trade vehicle, which is required by my company to be kept off the road by the policies held on them. Prohibit the delivery of Gas bottles and goods for the home. The designation would also impact, and cause a loss of income from providing accommodation to current long term flatmates who have had numerous issues with vehicle break in's at the property already.

I or we seek the following recommendation or decision from Auckland Council: I seek a decision from Auckland Council to; refrain from ANY use of my property, 56 Opaheke Road, prior to, during and after, the proposed period of construction. Including but not Limited to; any storage, site access, site offices prior to and/or during construction. And/or any such time afterwards. If it was to be used, I would be seeking compensation of, or the equivalent to, \$700 p/w as a rental payment for land use, for the period the designation is held over the property [56 Opaheke Road], prior to, during and after construction, for use and loss of Income from boarders/flatmates and the Inconvenience caused. Any damage to stormwater pipes, within or adjacent to, including outlets (if any) to the kerb, must be repaired at the cost of Auckland Transport and/or Waka Kotahi. Driveway on council side to be repoured at project completion. Driveway within property to be repoured at project completion. Any damage to existing retention tank to be rectified with a replacement, and repair to any piping associated. A complete landscaping of the area under designation including leveling of lawns, all bare areas re top-soiled, re-seeded and watered at the cost of Auckland Council and/or Waka Kotahi NZ Transport Agency, to a design agreed to by myself [Mr Harvey Ronald Joshua Paltridge]. Full compensation for any damage to property including but not limited to; water pipes, storm water, house exterior and settling of land during this period, causing damage to house and/or property. Footing of house to be inspected prior to project commencement, and after completion of project. In which case, any damage, change, or settling in this period must be rectified and repaired at the cost of party/parties involved in co-coordinating the project, which for the purpose of this submission is Auckland Transport and Waka Kotahi NZ Transport Agency. Any legal fee's as a result of this submission and/or project, incurred by the owner of the property [For the purpose of this submission, Mr Harvey Ronald Joshua Paltridge], are to be re-imbursed in full by Auckland Council, and/or Waka Kotahi NZ Transport Agency.

Submission date: 17 May 2021

# Attend a hearing

Do you wish to be heard in support of your submission? No

# Declaration

I accept and agree that:

- by taking part in this public submission process that my submission (including personal details, names and addresses) will be made public,
- I or we must serve a copy of the submission on the person who gave the notice of requirement as soon as reasonably practicable after submitting to Auckland Council.

# Before you fill out the attached submission form, you should know:

By taking part in this public submission process your submission will be made public. The information requested on this form is required by the Resource Management Act 1991 as any further submission supporting or opposing this submission is required to be forwarded to you as well as Auckland Council. Your name, address, telephone number, email address, signature (if applicable) and the content of your submission will be made publicly available in Auckland Council documents and on our website. These details are collected to better inform the public about all consents which have been issued through the Council.

Please note that your submission (or part of your submission) may be struck out if the authority is satisfied that at least one of the following applies to the submission (or part of the submission):

- It is frivolous or vexatious.
- It discloses no reasonable or relevant case.
- It would be an abuse of the hearing process to allow the submission (or the part) to be taken further.
- It contains offensive language.
- It is supported only by material that purports to be independent expert evidence, but has been prepared by a person who is not independent or who does not have sufficient specialised knowledge or skill to give expert advice on the matter.

#03

# Submission on a requirement for a designation or an alteration to a designation subject to full or limited notification

Sections 168A,169, 181, 189A, 190, and 195A of the Resource Management Act 1991 FORM 21  $\,$ 



		For office use only
-	itaryplan@aucklandcouncil.govt.nz or	Submission No:
post to :	1	Receipt Date:
Attn: Planning Technician		
Auckland Council Level 24, 135 Albert Street		
Private Bag 92300		
Auckland 1142		
Submitter details		
Full Name or Name of Age	nt (if applicable)	
Mr/Mrs/Miss/Ms(Full Name)	Nick Roberts - Barker and Asso	ciates
Organisation Name (if submission is made on behalf of Organisation) Kiwi Property No.2 Limited		
Address for service of Sub	mitter Kiwi Property no.2 Limite c/- Barker and Associate	

Telephone:	029 666 8330	Fax/Email:	nickr@barker.co.nz

PO Box 1986, Shortland Street, Auckland 1140

Contact Person: (Name and designation if applicable)

# This is a submission on a notice of requirement:

By:: Name of Requiring Authority

Auckland Transport

For: A new designation or alteration to an existing designation (describe)

NoR D5: Ponga Road and Opāheke Road Upgrade

# The specific parts of the above notice of requirement that my submission relates to are: (give details):

As set out in the attached submission.

 $\nabla$ 

 $\mathbf{\nabla}$ 

(continue on a separate sheet if necessary)

I seek the following recommendation or decision from the Council (give precise details including the general nature of any conditions sought).

As set out in the attached submission.

I wish to be heard in support of my submissionI do not wish to be heard in support of my submissionIf others make a similar submission, I will consider presenting a joint case with them at a hearing

Signature of Submitter (or person authorised to sign on behalf of submitter)

19/05/2021

Date

Notes to person making submission:

If you are making a submission to the Environmental Protection Authority, you should use Form 16B.

You must serve a copy of your submission on the person who gave the notice of requirement as soon as reasonably practicable after you have served your submission on the Council (unless the Council itself, as requiring authority, gave the notice of requirement)

If your submission relates to a notice of requirement for a designation or alteration to a designation and you are a trade competitor of the requiring authority, you may make a submission only if you are directly affected by an effect of the activity to which the requirement relates that:

- (a) Adversely affects the environment, and
- (b) Does not relate to trade competition or the effects of trade competition.

# Submission on a Requirement for a Designation or an Alteration to a Designation

To: Auckland Council

# SUBMITTER DETAILS

Name of Submitter: Kiwi Property no.2 Limited ("Kiwi Property")

- Kiwi Property makes this submission on a new designation to widen sections of Ponga Road and Öpāheke Road to two lane arterials with active transport facilities, and to upgrade the Öpāheke Road / Settlement Road intersection ("NOR D5") lodged by Auckland Transport in accordance with Sections 168A,169, 181, 189A, 190, and 195A of the Resource Management Act (RMA) 1991 as follows.
- 2. Kiwi Property could not gain advantage in trade competition through this submission.
- 3. Kiwi Property is directly affected by effects of the subject matters of the submission that
  - a. adversely affects the environment; and
  - b. do not relate to trade competition or the effects of trade competition.
- 4. Kiwi Property wishes to be heard in support of their submission.
- 5. If any other submitters make a similar submission, Kiwi Property will consider presenting a joint case with them at the hearing.

# **OVERVIEW OF KIWI PROPERTY**

- 6. Kiwi Property is one of the leading property development and investment companies in New Zealand. Over the last 30 years Kiwi Property has developed a number of New Zealand's largest developments and currently owns and manage multiple large-scale retail and office developments in Auckland including existing centres such as Sylvia Park, Lynn Mall and The Base (Hamilton). Kiwi Property focuses on delivering the best retail and workplace experiences possible.
- 7. Kiwi Property has an interest in the Drury Arterials Network that is greater than the interest of the general public. Kiwi Property has a significant landholding of 52 hectares of land on Flanagan Road, Fitzgerald Road and Brookfield Road, Drury that would be directly affected by the Drury Arterials Network. By way of background, Kiwi Property has requested a



**Urban & Environmental** 

private Plan Change (**PC48**) to the AUP to rezone 95 hectares of Future Urban zoned land in Drury East to a mix of Business - Metropolitan Centre, Business - Mixed Use and Open Space-Informal Recreation zones. The Drury Arterials Network NORs therefore have the potential to give rise to adverse effects that would directly affect Kiwi Property given the proximity of Kiwi Property's land interests to NOR D5 and PC48.

# SCOPE OF SUBMISSION

- 8. The submission relates to NOR D5 as a whole.
- 9. Kiwi Property generally supports the purpose and intent of the Drury Arterials Network as they would support the future urbanisation and development of Drury. However, Kiwi Property **opposes** NOR D5 for the reasons below which include but are not limited to:
  - a. The extent of the designation boundary, which extends far beyond the anticipated extent of works. It is recognised that an extended designation boundary is required to accommodate the road widening and associated works, such as cut/fill batters, proposed wetlands and site compound and construction areas. However, in some locations, the proposed designation boundary appears to unnecessarily extend up to 18m beyond the area identified in the NOR D5 documentation as required for road widening and associated works. Rationale for the extent of the designation boundaries could not be found within the AEE. As a consequence of a such a wide proposed designation boundary, there is the unnecessary exercise and cost of acquiring additional land take where this may not be required. This will also unduly restrict the future development potential of a significant portion of land in this part of Drury because no person may do anything in relation to the designated land without the written consent of the requiring authority (as section 176 of the RMA would apply).

# RELIEF SOUGHT

- 10. Kiwi Property seeks the following relief on NOR D5:
  - a. That the extent of the designation boundary of NOR D5 be reviewed and reduced; and
  - b. That Schedule 1 of the proposed conditions of NOR D5 be amended following review of the extent of the designation boundary.



# Address for Service:

Barker & Associates Ltd Attn: Nick Roberts PO Box 1986 Shortland Street Auckland 1140

Contact Number: 029 666 8330 Email: <u>nickr@barker.co.nz</u>

**Copied to:** Kiwi Property No.2 Limited c/- David Schwartfeger, Development Manager Email: <u>David.Schwartfeger@kp.co.nz</u>



#03

# Before you fill out the attached submission form, you should know:

By taking part in this public submission process your submission will be made public. The information requested on this form is required by the Resource Management Act 1991 as any further submission supporting or opposing this submission is required to be forwarded to you as well as Auckland Council. Your name, address, telephone number, email address, signature (if applicable) and the content of your submission will be made publicly available in Auckland Council documents and on our website. These details are collected to better inform the public about all consents which have been issued through the Council.

Please note that your submission (or part of your submission) may be struck out if the authority is satisfied that at least one of the following applies to the submission (or part of the submission):

- It is frivolous or vexatious.
- It discloses no reasonable or relevant case.
- It would be an abuse of the hearing process to allow the submission (or the part) to be taken further.
- It contains offensive language.
- It is supported only by material that purports to be independent expert evidence, but has been prepared by a person who is not independent or who does not have sufficient specialised knowledge or skill to give expert advice on the matter.

#04

# Submission on a requirement for a designation or an alteration to a designation subject to full or limited notification

Sections 168A,169, 181, 189A, 190, and 195A of the Resource Management Act 1991 FORM 21



Send your submission to <u>unitaryplan@aucklandcouncil.govt.nz</u> or post to :			n@aucklan	Submission No:	
				Receipt Date:	
Auckla Level Private	Planning Teo and Council 24, 135 Albe e Bag 92300 and 1142	ert Street			
<u>Subr</u>	<u>nitter deta</u>	ails			
Full N	ame or Nar	ne of Agent (if ap	plicable)		
Mr/Mr Name	s/Miss/Ms(F )	ull Nick F	Roberts -	Barker and Ass	ociates
Orgar	nisation Nar	ne (if submissio	n is made	on behalf of Orga	nisation) Oyster Capital
Addre	ess for serv	ice of Submitter		er and Associate	es (Attn: Nick Roberts) Street, Auckland 1140
Telepl	none:	029 666 8330		Fax/Email: ni	ckr@barker.co.nz
Conta	ct Person: (I	Name and designa	ation if appli	icable)	
This i	s a submiss	sion on a notice o	of requiren	nent:	
By::	Name of R	equiring Authority	Auckland Transport		
For:		ignation or alteration designation (desc			

For office use only

The specific parts of the above notice of requirement that my submission relates to are: (give details):

As set out in the attached submission.

My submission is: In support of the notice of requirement ☐ Neutral ☐	In opposition to the notice of Requirement 🔽
The reasons for my views are:	
As set out in the attached submission.	

 $\nabla$ 

 $\nabla$ 

(continue on a separate sheet if necessary)

I seek the following recommendation or decision from the Council (give precise details including the general nature of any conditions sought).

As set out in the attached submission.

I wish to be heard in support of my submission I do not wish to be heard in support of my submission If others make a similar submission, I will consider presenting a joint case with them at a hearing

Signature of Submitter (or person authorised to sign on behalf of submitter)

19.05.2021

Date

Notes to person making submission:

If you are making a submission to the Environmental Protection Authority, you should use Form 16B.

You must serve a copy of your submission on the person who gave the notice of requirement as soon as reasonably practicable after you have served your submission on the Council (unless the Council itself, as requiring authority, gave the notice of requirement)

If your submission relates to a notice of requirement for a designation or alteration to a designation and you are a trade competitor of the requiring authority, you may make a submission only if you are directly affected by an effect of the activity to which the requirement relates that:

- (a) Adversely affects the environment, and
- (b) Does not relate to trade competition or the effects of trade competition.

# Submission on a Requirement for a Designation or an Alteration to a Designation

Attn: Planning Technician Auckland Council Level 24, 135 Albert Street Private Bag 92300 Auckland 1142

# Name of Submitter: Oyster Capital Limited ("Oyster")

- 2. Oyster could not gain advantage in trade competition through this submission.
- 3. Oyster is directly affected by effects of the subject matters of the submission that
  - a. Adversely affects the environment; and
  - b. Do not relate to trade competition or the effects of trade competition.
- 4. Oyster wish to be heard in support of their submission.
- 5. If any other submitters make a similar submission, Oyster will consider presenting a joint case with them at the hearing.

# **Overview of Oyster**

- 6. Oyster is a proudly New Zealand owned company specialising in the predevelopment and development of land for both residential and commercial property projects across New Zealand. Oyster was formed in 2003, has since continuously and successfully delivered a number of master-planned greenfield residential subdivisions, including residential developments in Whenuapai, Beachlands and Bishop Hill.
- 7. Oyster has an interest in in the Drury Arterials Network that is greater than the interest of the general public. Oyster has unconditional and conditional sale and purchase agreements in place for a significant landholding of approximately 34.65 hectares of land at 76, 76A, 116, 136 and 140 Waihoehoe Road, Drury East. In addition, by way of background, Oyster has also submitted private plan change 50 ("PC50") to rezone 48.9 hectares of Future Urban Zone land (inclusive of the 34.65 hectares noted above) to Residential Terrace Housing and Apartment Building.



**Urban & Environmental** 

8. For the reasons given above, Oyster has an interest in the NOR D5 that is greater than the interest of the general public, given the proximity of Oyster's landholding on Waihoehoe Road adjacent to NOR D5 and the PC50 area. It is considered that NOR D5 has the potential to give rise to adverse effects on the environment that would directly affect Oyster.

# **Scope of Submission**

- 9. The submission relates to NOR D5 as a whole.
- 10. Oyster generally supports the purpose and overall intent of the Drury Arterials Network as they would support the future urbanisation and development of Drury. However, Oyster opposes the extent of the designation boundary, which extends far beyond the anticipated extent of works. It is recognised that an extended designation boundary may in some areas be required to accommodate the road widening and associated works, such as cut/fill batters, proposed wetlands and site compound and construction areas. However, in some locations, the proposed designation boundary appears to unnecessarily extend up to 18m beyond the area identified in the NOR D5 documentation as required for road widening and associated works. Rationale for the extent of the designation boundary, there is the unnecessary exercise and cost of acquiring additional land take. This will also unduly restrict the future development potential of a significant portion of land in this part of Drury which would any person to do anything in relation to the designated land without the written consent of the requiring authority (as section 176 of the RMA would apply).

# **Decision Sought**

- 11. Oyster seeks the following relief on NOR D5:
  - a. That the extent of the designation boundary of NOR D5 be reviewed; and
  - b. That Schedule 1 of the proposed conditions of NOR D5 be amended following review of the extent of the designation boundary.

# Address for Service:

Barker & Associates Ltd Attn: Nick Roberts PO Box 1986 Shortland Street Auckland 1140



Contact Number: 029 666 8330 Email: <u>nickr@barker.co.nz</u>

**Copied to:** Oyster Capital Limited c/- Andrew McCarthy, Planning and Development Manager Email: <u>andrew@oystercapital.co.nz</u>



The following customer has submitted a Notice of Requirement online submission.

#### **Contact details**

Full name of submitter: Lynette Therese Erceg

Organisation name:

Full name of your agent: Alan Webb, Barrister

Email address: webb@quaychambers.co.nz

Contact phone number: 021629964 093741653

Postal address: c/- Quay Chambers Po Box 106215 Auckland Auckland 1143

# Submission details

Name of requiring authority: Auckland Transport

The designation or alteration: Drury Arterials Network: Ponga Road and Ōpāheke Road Upgrade (Auckland Transport)

The specific provisions that my submission relates to are: All

Do you support or oppose the Notice of Requirement? I or we oppose the Notice of Requirement.

The reason for my or our views are: It will have an adverse effect on my property. It is otherwise not a sustainable use of natural or physical resources.

I or we seek the following recommendation or decision from Auckland Council: It either be declined in its current form or altered.

Submission date: 20 May 2021

#### Attend a hearing

Do you wish to be heard in support of your submission? Yes

Would you consider presenting a joint case at a hearing if others have made a similar submission? Yes

# Declaration

I accept and agree that:

- by taking part in this public submission process that my submission (including personal details, names and addresses) will be made public,
- I or we must serve a copy of the submission on the person who gave the notice of requirement as soon as reasonably practicable after submitting to Auckland Council.

The following customer has submitted a Notice of Requirement online submission.

#### **Contact details**

Full name of submitter: HAYES FAMILY TRUST

Organisation name:

Full name of your agent: JULIAN DAWSON

Email address: JULIAN@RMALAWYER.CO.NZ

Contact phone number: 0274200223

Postal address: PO BOX 531 REGENT WHANGAREI 0140

#### Submission details

Name of requiring authority: Auckland Transport

The designation or alteration: Drury Arterials Network: Ponga Road and Ōpāheke Road Upgrade (Auckland Transport)

The specific provisions that my submission relates to are: See attached

Do you support or oppose the Notice of Requirement? I or we oppose the Notice of Requirement.

The reason for my or our views are: See attached

I or we seek the following recommendation or decision from Auckland Council: See attached

Submission date: 20 May 2021

Supporting documents Maurice Hayes - NoR Submission (final).pdf

#### Attend a hearing

Do you wish to be heard in support of your submission? Yes

Would you consider presenting a joint case at a hearing if others have made a similar submission? No

#### Declaration

I accept and agree that:

• by taking part in this public submission process that my submission (including personal details, names and addresses) will be made public,

I or we must serve a copy of the submission on the person who gave the notice of requirement as soon as reasonably practicable after submitting to Auckland Council.

IN THE MATTER OF

The Resource Management Act 1991 ("the Act")

<u>AND</u>

IN THE MATTER OF

The Notice of Requirement By Auckland Transport and Waka Kotahi for the Drury Arterial Network: Ponga Road to Opaheke Road Upgrade (D5)

Submission in Opposition by Maurice Hayes

DATED 20<sup>th</sup> May 2021



BARRIST

e julian@rmalawyer.co.nz Auckland Office:28 Customs Street East, Britomart, m 0274 200 223 Auckland

Northland Office:21 Norfolk Street East, Britomart, Auckland Northland Office:21 Norfolk Street, Regent, Whang rei 0112

post PO Box 531, Whangarei 0140

# To Auckland Council

1. Name of submitter:

Carter Desmond Hayes and Ian Harold Wedding as Trustees of Hayes Family Trust.

2. This is a submission on the:

Notice of Requirement by Auckland Transport and Waka Kotahi for the Drury Arterial Network:Ponga Road to Opaheke Road Upgrade (D5) ("the Notice of Requirement").

- 3. I could **NOT** gain an advantage in trade competition through this submission.
- 4. The specific provisions of the Notice of Requirement that my submission relates to are:
  - (a) The portion of the of the Notice of Requirement relating to the Ponga Road to Opaheke Road Upgrade (D5), Opaheke segment; and
  - (b) As it relates to my property at 174 Opaheke Road (Record of Title NA62B/158).
- 5. My submission **OPPOSSES** the Notice of Requirement in its entirety and/or as it relates to:
  - (a) The portion of the of the Notice of Requirement in the Opaheke segment; and
  - (b) As it relates to my property at 174 Opaheke Road (Record of Title NA62B/158).
- 6. The **reasons** for my submission are:
  - 6.1 My property is 4.3213 hectares and is currently zoned Future Urban Zone under the Auckland Unitary Plan. Our property is within the Opaheke Road Rural Upgrade section of D5.
  - 6.2 The Notice of Requirement falls over my frontage to Opaheke Road frontage on the southern boundary. Over this section, it is proposed to widen the road to a 24m urban

arterial<sup>1</sup> and the Bridge Construction Area and bridge is on my eastern boundary. We are one of 60 privately owned properties affected by the NoR.

- A lapsing period of 20 years is being sought with the upgrading work estimated to take
   2 to 2.5 years to complete<sup>2</sup>.
- 6.4 My property is subdivisible at present. However, the NoR together with the additional setback required, imposes an unjustified planning blight on my property. This compromises my ability to develop or subdivide the property now and for a considerable period in the future.
- 6.5 Uncertainty around implementation and completion of the road upgrading for a period of 20 years or longer imposes significant, and unjustified, uncertainty. Notably, AT and Waka Kotahi have not considered the impact of this extended lapsing period on the community or individual properties.
- 6.6 There will be significant effects caused during construction, which could last for 2.5years. The effects of noise, traffic, dust and vibration on then existing houses has not been considered.
- 6.7 The operational effects on the balance of my property, and any future residences, from an increase in traffic and noise particularly from the arterial road will be significant and adverse.
- 6.8 Other than their standard form letter, Supporting Growth has not consulted with me.They are apparently unaware of the economic implications of the Notice of Requirement and the freezing effect it now has.
- 6.9 In summary, our concerns are:
  - (a) The NoR is a planning blight on my property that means developing or subdividing the property has been significantly compromised; if it is possible at all;
  - (b) The extended lapsing period of 20 years has not been justified and exaggerates the planning blight visited on me;

<sup>&</sup>lt;sup>1</sup> AEE at 34.1.2

<sup>&</sup>lt;sup>2</sup> AEE at 34.4.2

- (c) The AEE fails to consider such effects on individual properties;
- (d) There will be significant and unavoidable impact on the balance of my property.

#### 7. I seek the following decision from the local authority:

- (a) That my property be excluded from the Notice of Requirement and an alternative route identified;
- (b) That provision for access to my property, protecting my ability to subdivide now be identified;
- (c) That the Public Works Act acquisition process now be commenced; and
- (d) Such other consequential relief as may be necessary to recognise these concerns.
- 8. I do wish to be heard in support of my submission.

Wawson.

Signed by Julian Dawson – Barrister, for and on behalf of Hayes Family Trust

Dated 20<sup>th</sup> May 2021

The address for service of the submitter is:

c/ Mr Julian Dawson – Barrister

21 Norfolk Street, Regent, Whangarei 0140

Post: PO Box 531, Whangarei 0140

**Phone:** (0274) 200 223

Email: julian@rmalawyer.co.nz

Submission on a requirement for a designation alteration to a designation subject to full or line notification Sections 168A, 169, 181, 189A, 190, and 195A of the Resource Management FORM 21	imited Auckland
Send your submission to <u>unitaryplan@aucklandcouncil.govt.nz</u> or	For office use only Submission No:
post to : Attn: Planning Technician Auckland Council Level 24, 135 Albert Street Private Bag 92300 Auckland 1142	Receipt Date:
Submitter details	
Full Name or Name of Agent (if applicable) Mr/Mrs/Miss/Ms(Full Name) Mr A F McMaster & Mrら K P	MCNIASTER
Organisation Name (if submission is made on behalf of Organ	isation)
Address for service of Submitter 223 Opaheke Road, Drury	
Telephone:       027 526 8680       Fax/Email:       I         Contact Person:       (Name and designation if applicable)	Email: snaj@xtra.co.nz
This is a submission on a notice of requirement:	4
By:: Name of Requiring Authority Auckland Transpor	
For: A new designation or alteration to an existing designation (describe)	oad and Öpäheke Road Upgrade
The specific parts of the above notice of requirement that my s	submission relates to are: (give details):
Proposed road widening fronting our property at 223 Opahek	e Road and the subsequent boundary adjustment
and landtake bringing the public roadway within 3m of our ex	isting house and master bedroom/ windows.
My submission is: In support of the notice of requirement In oppositi Neutral	ion to the notice of Requirement X
The reasons for my views are:	
The proposed road widening will bring the public road to within a feature	ew meters of our main bedroom and windows.
This will impact on our privacy, our comfort with increased noise lo	evels and our ability to enjoy the existing living

Page 142

disturbed access, etc. In the long-term we are concerned with significant noise impacts from the proximity of the public

road area, visually our outlook will be impacted, we will most likely experience increased pollution from airbourne dust

road pollutants. Our accessibility may be impacted with increased vehicle and pedestrian traffic in front of our property. All of the above will impact the value of our property in the immediate short-term and will compromise

our development potential in the long-term.

(continue on a separate sheet if necessary)

I seek the following recommendation or decision from the Council (give precise details including the general nature of any conditions sought).

Council either declines the proposal in its current form, or imposes conditions which will specifically require noise protection measures for our property, dust and pollution control and requires the design to ensure suitable and safe

clearance distances are required between the proposed road boundary and our existing dwelling. This may require

alterations to our house, if the design of the works remains unchanged and this should be at the cost of the road widening project. Conditions should be required to ensure any land taken should be at fair market value and allow for any loss in land value, amenity and long-term development potential of our property.

I wish to be heard in support of my submission

I do not wish to be heard in support of my submission

If others make a similar submission, I will consider presenting a joint case with them at a hearing

Signature of Submitter (or person authorised to sign on behalf of submitter)

19 May 2021

Date

Notes to person making submission:

If you are making a submission to the Environmental Protection Authority, you should use Form 16B.

You must serve a copy of your submission on the person who gave the notice of requirement as soon as reasonably practicable after you have served your submission on the Council (unless the Council itself, as requiring authority, gave the notice of requirement)

If your submission relates to a notice of requirement for a designation or alteration to a designation and you are a trade competitor of the requiring authority, you may make a submission only if you are directly affected by an effect of the activity to which the requirement relates that:

(a) Adversely affects the environment, and

(b) Does not relate to trade competition or the effects of trade competition.

# Before you fill out the attached submission form, you should know:

By taking part in this public submission process your submission will be made public. The information requested on this form is required by the Resource Management Act 1991 as any further submission supporting or opposing this submission is required to be forwarded to you as well as Auckland Council. Your name, address, telephone number, email address, signature (if applicable) and the content of your submission will be made publicly available in Auckland Council documents and on our website. These details are collected to better inform the public about all consents which have been issued through the Council.

Please note that your submission (or part of your submission) may be struck out if the authority is satisfied that at least one of the following applies to the submission (or part of the submission):

- It is frivolous or vexatious.
- It discloses no reasonable or relevant case.
- It would be an abuse of the hearing process to allow the submission (or the part) to be taken further.
- It contains offensive language.
- It is supported only by material that purports to be independent expert evidence, but has been prepared by a person who is not independent or who does not have sufficient specialised knowledge or skill to give expert advice on the matter.

#08

# Submission on a requirement for a designation or an alteration to a designation subject to full or limited notification

Sections 168A,169, 181, 189A, 190, and 195A of the Resource Management Act 1991 FORM 21  $\,$ 



Send your submission to <u>unitaryplan@aucklandcouncil.govt.nz</u> or post to :	Submission No:	
	Receipt Date:	
Attn: Planning Technician Auckland Council		
Level 24, 135 Albert Street Private Bag 92300		
Auckland 1142		
Submitter details		
Full Name or Name of Agent (if applicable)		
Mr/Mrs/Miss/Ms(Full Name) Barker and Associates (Attn: Nick Roberts)		
Organisation Name (if submission is made on behalf of Organisation) Fletcher Residential Limited		
Address for service of Submitter Fletcher Residential Limited		
c/- Barker and Assoc	ates (Attn: Nick Roberts) and Street, Auckland 1140	
Telephone: +6429 666 8330 Fax/Email: nickr@barker.co.nz		
Contact Person: (Name and designation if applicable)		
This is a submission on a notice of requirement:		
By:: Name of Requiring Authority Auckland Transpo	rt	
For:A new designation or alteration to an existing designation (describe)NoR D5: Ponga R	oad and Ōpāheke Road Upgrade	
The specific parts of the above notice of requirement that my submission relates to are: (give details):		
Refer to attached submission.		

For office use only

In opposition to the notice of Requirement  $\square$ 

The reasons for my views are: As set out in the attached submission.

My submission is:

Neutral

In support of the notice of requirement  $\Box$ 

#08

(continue on a separate sheet if necessary)

I seek the following recommendation or decision from the Council (give precise details including the general nature of any conditions sought).

As set out in the attached submission.

I wish to be heard in support of my submissionI do not wish to be heard in support of my submissionIf others make a similar submission, I will consider presenting a joint case with them at a hearing

Signature of Submitter (or person authorised to sign on behalf of submitter)

21/05/2021

Date

Notes to person making submission:

If you are making a submission to the Environmental Protection Authority, you should use Form 16B.

You must serve a copy of your submission on the person who gave the notice of requirement as soon as reasonably practicable after you have served your submission on the Council (unless the Council itself, as requiring authority, gave the notice of requirement)

If your submission relates to a notice of requirement for a designation or alteration to a designation and you are a trade competitor of the requiring authority, you may make a submission only if you are directly affected by an effect of the activity to which the requirement relates that:

- (a) Adversely affects the environment, and
- (b) Does not relate to trade competition or the effects of trade competition.

# Submission on a Requirement for a Designation or an Alteration to a Designation

Attn: Planning Technician Auckland Council Level 24, 135 Albert Street Private Bag 92300 Auckland 1142

**Name of Submitter:** Fletcher Residential Limited ("Fletcher Living")

- Fletcher Living makes this submission on a new designation to widen sections of Ponga Road and Öpāheke Road to two lane arterials with active transport facilities, and to upgrade the Öpāheke Road / Settlement Road intersection ("NOR D5") lodged by Auckland Transport in accordance with Sections 168A, 169, 181, 189A, 190, and 195A of the Resource Management Act (RMA) 1991 as follows.
- 2. Fletcher Living could not gain advantage in trade competition through this submission.
- 3. Fletcher Living is directly affected by effects of the subject matters of the submission that
  - a. Adversely affects the environment; and
  - b. Do not relate to trade competition or the effects of trade competition.
- 4. Fletcher Living wish to be heard in support of their submission.
- 5. If any other submitters make a similar submission, Fletcher Living will consider presenting a joint case with them at the hearing.

#### **Overview of Fletcher Living**

- 6. Fletcher Living is the residential development and delivery arm of Fletcher Building. It is one of the largest developers of new residential communities in New Zealand, having built and sold thousands of homes in the last five years, providing a significant contribution to housing supply across Auckland and Canterbury.
- Fletcher Living has an interest in the Drury Arterials Network that is greater than the interest of the general public as Fletcher Living is the build partner for Oyster Capital, which has sale and purchase agreements in place for a significant landholding at 76, 76A, 116, 136 and 140 Waihoehoe Road.

#### Scope of Submission

8. The submission relates to NOR D5 as a whole.



**Urban & Environmental** 

9. Fletcher Living generally supports the purpose and overall intent of the Drury Arterials Network as they would support the future urbanisation and development of Drury. However, Fletcher Living opposes the extent of the designation boundary, which extends far beyond the anticipated extent of works. It is recognised that an extended designation boundary may in some areas be required to accommodate the road widening and associated works, such as cut/fill batters, proposed wetlands and site compound and construction areas. However, in some locations, the proposed designation boundary appears to unnecessarily extend up to 18m beyond the area identified in the NOR D5 documentation as required for road widening and associated works. Rationale for the extent of the designation boundaries could not be found within the AEE. As a consequence of a such a wide designation boundary, there is the unnecessary exercise and cost of acquiring additional land take. This will also unduly restrict the future development potential of a significant portion of land in this part of Drury as Section 176 of the RMA would apply, which prevents any person from subdividing or changing the character, intensity, scale or use of the designated land without the written consent of the requiring authority.

## **Decision Sought**

- 10. Fletcher Living seeks the following relief on NOR D5:
  - a. That the extent of the designation boundary of NOR D5 be reviewed; and
  - b. That Schedule 1 of the proposed conditions of NOR D5 be amended following review of the extent of the designation boundary.

# Address for Service:

Barker & Associates Ltd Attn: Nick Roberts PO Box 1986 Shortland Street Auckland 1140

Contact Number: 029 666 8330 Email: <u>nickr@barker.co.nz</u>

**Copied to:** Fletcher Residential Limited c/- Mitchell Tweedie, Development Manager Email: <u>mtweedie@frl.co.nz</u>





The following customer has submitted a Notice of Requirement online submission.

#### **Contact details**

Full name of submitter: Aaron Abercrombie

Organisation name: Bellfield Estate Limited

Full name of your agent: Aaron Abercrombie

Email address: aaron.abercrombie@gypproperties.com

Contact phone number: 0212720778

Postal address: P.O. Box 51013 Pakuranga Auckland 2140

#### Submission details

Name of requiring authority: Auckland Transport

The designation or alteration: Drury Arterials Network: Ponga Road and Ōpāheke Road Upgrade (Auckland Transport)

The specific provisions that my submission relates to are: Timing, construction methodology, impacts on access etc

Do you support or oppose the Notice of Requirement? I or we are neutral to the Notice of Requirement.

The reason for my or our views are:

We have undertaken a review of the information provided in the notification and whilst we are fully supportive of upgrades to roading and amenity that provide for better accessibility and greater safety, there is currently insufficient information contained within the documentation for us to fully understand the impact on our property, the completed stages, future stages and the future residents. The significant changes being made need to fully considered in relation to the approved Masterplan Concept and our integrated development scheme. We specifically note that there is a proposed round-a-bout at the intersection of Bellfield Rd and the main entrance (Otuwairoa Esp) to our property. We need to fully understand the design requirements of the proposal, impacts of timing of the works, construction methodology, ongoing accessibility the impact on our "Neighbourhood Centre" lot which boarders Bellfield Rd/Otuwairoa Esp. The Neighbourhood Centre is a critical element in providing amenity to the Bellfield Estate Subdivision and as such any impacts will need top be fully undertsod and mitigated Furthermore, we note that there are proposed works to be carried out within Opaheke Park, these appear to be related to storm water works. Bellfield Estate Ltd has a Development Agreement with Auckland Council and we need to ensure that nothing from your proposed works, impacts the current approved design or the contracted legal obligations under the agreement. These obligations have significant financial, timing and legal implications as between ourselves and Auckland Council therefore we need to be fully consulted in respect to any matters that impact Opaheke Park. As you can see from the above points, we are directly impacted by these proposed works and request that we are kept fully informed, consulted and provided information as it is available with sufficient time to be able to review fully and provide feedback. We want to be able to make submissions at the Hearing.

I or we seek the following recommendation or decision from Auckland Council:

We request that we are kept fully informed, consulted and provided information as it is available with sufficient time to be able to review fully and provide feedback. We want to be able to make submissions at the Hearing.

Submission date: 21 May 2021

# Attend a hearing

Do you wish to be heard in support of your submission? Yes

Would you consider presenting a joint case at a hearing if others have made a similar submission? No

# Declaration

I accept and agree that:

- by taking part in this public submission process that my submission (including personal details, names and addresses) will be made public,
- I or we must serve a copy of the submission on the person who gave the notice of requirement as soon as reasonably practicable after submitting to Auckland Council.

# Firstgas

Submission by Firstgas Ltd

Drury Arterial Network - Ponga Road and Ōpāheke Road Upgrade // Ōpāheke North-South FTN Arterial // Waihoehoe Road East Upgrade // Jesmond to Waihoehoe West FTN Upgrade // Alteration to Designation 6707 State Highway 22 Upgrade

21 May 2021



# Submission on Drury Arterial Network – Notice of Requirement

# **Submitter Details**

Submitter:	Firstgas Limited
Address for service of submitter:	c/- Beca Limited, PO Box 264, Taranaki Mail Centre, New Plymouth 4340
Telephone // Mobile:	06 759 5744 // 027 463 3031
Email:	john.mccall@beca.com
Contact Person:	John McCall, Senior Planner

# **Submission**

- This submission relates to the five Notice of Requirements ("NoR"s) in relation to the Drury Arterial Network ("Project") – specifically, NoR D1 – D5.
- Firstgas Ltd's ("Firstgas") transmission lines and associated infrastructure are located within the Project area.
- This submission relates to parts of the project which potentially impact on the safe, efficient and effective operation, maintenance, replacement, upgrade, removal and/or development of the gas network within the Project area, as well as the ability to access that network.

# **General View**

- Firstgas neither supports nor opposes the project.
- While further design refinement is required and much of the detail pertaining to enabling and protecting Firstgas's assets within the Project area is yet to be discussed and agreed through detailed design, Firstgas is generally supportive of the framework presented in the Application for managing the effects on its assets, specifically:
  - (a) That the Project provides for the safe, efficient, and effective operation, maintenance, replacement, upgrade, removal and / or development of the gas transmission network (including ancillary equipment) within the Project area both during construction and the longer term;
  - (b) The provision of access for maintenance at all reasonable times, or emergency works at all times during construction activities is afforded to network utility operators through the Network Utilities Management Plan ("NUMP"); and
  - (c) The protection of the gas transmission network (including ancillary equipment) from third party land use and development both during construction and the longer term.

# **Decision Requested**

 Firstgas seeks that if approved, a framework for both enabling and protecting the gas transmission network (including ancillary equipment) is established. Firstgas notes such a framework is generally provided for in the Application (as discussed further in this submission).

# **Public Hearing**

 At this stage, and to protect its interests in the process, Firstgas would like to present its views at a public hearing.



• Firstgas is not a trade competitor.

# Firstgas Ltd: Submission Documentation (NoR D1 – D5)

# 1 Introduction to Firstgas Ltd

Following the purchase of the gas transmission network from Vector Gas Ltd on 20 April 2016, Firstgas is now the owner and operator of approximately 2500km of high-pressure natural gas transmission pipelines throughout the North Island.

Pursuant to section 167 of the Resource Management Act 1991 ('RMA') (and section 15 of the Interpretation Act 1999), the Minister for the Environment gave notice on 5 July 2016 that the Amendment of Resource Management (Approval of National Gas Corporation of New Zealand Ltd as a Requiring Authority) Notice 1994, dated 22 July 2009 has been amended by replacing "Vector Gas Limited" with "Firstgas Limited". A copy of this notice can be supplied on request.

Firstgas' below ground gas transmission pipelines, supported by ancillary above-ground infrastructure, deliver gas from production stations in Taranaki through to various towns and locations throughout the North Island.

# 2 Understanding of the Project

Waka Kotahi NZ (formally the 'New Zealand Transport Agency') and Auckland Transport (**"AT**") have lodged five NoRs for the Project. These NoRs propose to alter an existing designation (no. 6707) for State Highway 22 in Drury (hereafter referred to as **"NoR D1**") and propose four new designations (referred to as **"NoR D2 – D5**") for future strategic transport corridors to support the planned urban growth in the Drury-Ōpāheke area of Auckland.

Firstgas understands the need for this route protection and agrees that it is critical to avoid a lack of certainty around private development investment, avoid disruption to future communities (e.g. if the infrastructure is developed following urbanisation) and / or avoid a loss in ability to influence good urban form.

However, as noted in the Drury Arterial Network Assessment of Effects on the Environment (Volume 2) report dated January 2021 (the "**Application**"), the Project will affect a range of utility providers including Firstgas.

Of note is the proposal to alter / relocate and potentially realign the existing Firstgas designation (no. 9104) which currently runs parallel to, and within, proposed NoR D4. However, Firstgas acknowledges it has been identified<sup>1</sup> as a Requiring Authority for which approval will be sought under section 177(1)(a) of the Resource Management Act 1991 ("**RMA**"), prior to any works being undertaken within its designation (no. 9104).

Firstgas understands that future design refinement is required and any potential impacts on utilities will be managed. In addition, the Application acknowledges that the requirement for ongoing

<sup>&</sup>lt;sup>1</sup> Drury Arterial Network Assessment of Effects on the Environment (Volume 2) – Section 3.5, Table 3-3



engagement with affected utility providers (including Firstgas) will be covered in the designation conditions.

# 3 Firstgas assets within the Project area

Firstgas is the Requiring Authority for an area of land designated within the Auckland Unitary Plan as No. 9104 (identified as a gas transmission pipeline). The designation traverses Mill Road (Waikato District Council boundary), Pukekohe to 65 Highbrook Drive, East Tamaki. The designation includes both the underground gas transmission pipeline and above ground ancillary infrastructure. The 'purpose' of Designation 9104 is:

- The operation, maintenance, upgrade and renewal of the existing 350mm diameter gas transmission pipeline and all ancillary structures and activities associated with these works for transportation of natural gas; and
- The design, construction, operation, maintenance and renewal of a new pipeline generally alongside the existing pipeline and all ancillary structures and activities associated with these works for transportation of natural gas.

In addition to the aforementioned designation, Firstgas assets within the proposed Project area include both an aboveground valve site at 211 Waihoehoe Road (subject to NoR D3) and an additional gas transmission line which intersects both NoR D2 (Bremner Road) and NoR D1 (State Highway 22). It is noted that this gas transmission line is not designated. Protection is afforded to this gas transmission line via an easement only.

Firstgas is continuing discussions with Waka Kotahi and AT regarding the proposed programme of works. To date, these discussions have included the opportunity to review and provide comments on both the draft General Arrangement Drawings and draft condition for the NUMP for consideration.

# 4 Firstgas operating standards and codes

Firstgas has an obligation to ensure the safety of the pipeline network and the people living and working near this network. It operates under industry codes and standards which are strictly adhered to considering the nature of its assets and operations. Compliance with the technical requirements specified in these codes and standard ensures the protection and integrity of the pipeline is maintained.

Pipelines are required to meet the safety and operational requirements of the Health and Safety in Employment (Pipelines) Regulations 1999 and the operating code Standard AS2885 Pipelines – Gas and Liquid Petroleum (AS2885). In addition, Firstgas also have a number of in-house developed safety procedures that are applied to complete work that is commensurate with its' legislative requirements.

Adherence to these requirements ensures that Firstgas' maintenance and minor upgrading related activities will be undertaken safely - including for any works to relocate pipelines. Any changes to Firstgas' gas transmission network are required to be notified to Ministry of Business, Innovation & Employment under the requirements of the existing gas transmission pipeline authorisation.

Third party interference is one of the main risks to the safety and integrity of the underground pipelines. Activities which may affect the gas pipelines should take into account the location and protection requirements of the pipelines. Activities in the vicinity of gas transmission pipeline and ancillary equipment should be carried out in such a way so as not to compromise the safe and efficient operation of the gas transmission network.



The safety of its employees', contractors and the general public is of paramount importance to Firstgas.

# 5 Submission

Firstgas neither supports nor opposes the Project. Further design refinement is required and much of the detail pertaining to enabling and protecting Firstgas's assets within the Project area will be discussed and agreed through detailed design.

However, Firstgas is generally supportive of the framework presented in the Application for managing the effects on utility providers. In particular, Firstgas supports:

- Recognition that the written consent of Firstgas (as the Requiring Authority for designation no. 9104) will be required under section 177(1)(a) of the RMA prior to any works being undertaken within its designation<sup>1</sup>.
- 2) Confirmation that there are potential issues for the management and operation of the highpressure transmission pipelines within the Project area – notably the planned growth surrounding these assets<sup>2</sup>.
- Acknowledgement that engagement with Firstgas will continue particularly at the detailed design stage<sup>2</sup>.
- 4) In principle, the proposed process for managing effects on the gas transmission network via a NUMP – subject to refinement of conditions through the ongoing engagement up to and during the detail design stage. Firstgas acknowledges that the NUMP will set out a process to be followed for Firstgas and Waka Kotahi / AT to work together during the detailed design and construction phases of the Project to manage construction and ongoing operational effects on the gas transmission network. In particular, Firstgas supports the proposed condition in the NUMP pertaining to the provision of access for maintenance at all reasonable times, or emergency works at all times during construction activities<sup>3</sup>.

Therefore, in principle, Firstgas **supports** the strategic objective of the Project and the framework presented in the Application regarding the management of effects on utility providers.

In the interest of transparency, the primary concerns of Firstgas regarding this Project are:

- The maintenance of Firstgas' ability to ensure the safety of the pipeline network and the people living and working near this network (including the ability to undertake any operational and / or maintenance works without hinderance). This includes the provision of access for both maintenance and emergency works.
- The management of any adverse effects of development or activities in close proximity to the existing gas network to the extent that adverse effects on the network are avoided or mitigated.

<sup>&</sup>lt;sup>3</sup> Drury Arterial Network Assessment of Effects on the Environment (Volume 2) – Section 9.10.2.



<sup>&</sup>lt;sup>2</sup> Drury Arterial Network Assessment of Effects on the Environment (Volume 2) – Section 5.2.2.6.

- 3) In the event of the requirement to realign / relocate infrastructure, that a robust conditioned process (including agreements) is provided. It is Firstgas' expectation that its own contractors will undertake pipeline relocation works as a result of the nature of the work.
- 4) Any costs arising from the physical works, easement establishment, designation variations etc. associated with the Project are not allocated to Firstgas.

It is considered that adherence to the framework presented in the Application for managing the effects on utility providers will address these concerns.

Dear sirs,

I received this notice as an occupier affected.

I tried the council website for information but couldnt get through. I tried to phone the contact referred to on the notice Nicholas Nau but the switchboard asked me why i was ringing and wouldnt put me through, The switchboard then told me that " Nicholas Nau" is not a person who is on the register.

We already have the appalling situation of massive volumes of heavy trucks pouring through Settlement/ Beach roads on the way to the motorway, This is in the middle of papakura residential area close to the papakura cbd.

This is highly offensive to papakura residents, noise, dust, clouds of fuel fumes, screeching truck air brakes, and running into late at night, and starting early in the morning.

This is entirely incompatible with the papakura residential area.

I would object to any upgrade of opaheke which purports to become a feeder road through papakura residential areas for the benefit of the huge drury/ramarama developments.

It would be inappropriate to denigrate the papakura residential areas by directing large volumes of traffic through papakura residential streets. The new developments should have their own access roads to the motorway and not through papakura residential existing streets.

Thankyou, yours faithfully, Gordon Mackay, 3/18 king edward ave, papakura, (09)2992881. gordonmackay@xtra.co.nz



# SUBMISSION ON NOR PROJECT D5 – PONGA ROAD AND ŌPĀHEKE ROAD UPGRADE (AUCKLAND TRANSPORT) BY KĀINGA ORA HOMES AND COMMUNITIES

TO: Auckland Council Private Bag 92300 Victoria Street West Auckland 1010 Submission via email: unitaryplan@aucklandcouncil.govt.nz

**KĀINGA ORA HOMES AND COMMUNITIES** ("**Kāinga Ora**") at the address for service set out below makes the following submission on Project D5 – Proposed Designation for the Ponga Road and Ōpāheke Road upgrade (Auckland Transport).

# Background

- Kāinga Ora was established in 2019 under the Kāinga Ora-Homes and Communities Act 2019. Kāinga Ora consolidates Housing New Zealand Corporation, HLC (2017) Ltd and parts of the KiwiBuild Unit. Under the Crown Entities Act 2004, Kāinga Ora is listed as a Crown entity and is required to give effect to Government policies.
- 2. Kāinga Ora is now the Government's delivery entity for housing and urban development. Kāinga Ora will therefore work across the entire housing spectrum to build complete, diverse communities that enable New Zealanders from all backgrounds to have similar opportunities in life. As a result, Kāinga Ora has two core roles:
  - (a) being a world class public housing landlord; and
  - (b) leading and co-ordinating urban development projects.
- 3. Kāinga Ora's statutory objective requires it to contribute to sustainable, inclusive, and thriving communities that:
  - (a) provide people with good quality, affordable housing choices that meet diverse needs; and
  - (b) support good access to jobs, amenities and services; and

- (c) otherwise sustain or enhance the overall economic, social, environmental and cultural well-being of current and future generations.
- 4. Kāinga Ora is focused on delivering quality urban developments by accelerating the availability of build-ready land, and building a mix of housing including public housing, affordable housing, homes for first home buyers, and market housing of different types, sizes and tenures.
- 5. The public housing portfolio managed by Kāinga Ora in Auckland comprises approximately 29,500 dwellings<sup>1</sup>. Auckland is a priority to reconfigure and grow Kāinga Ora's housing stock to provide efficient and effective public and affordable housing that is aligned with current and future residential demand in the area, and the country as a whole.
- 6. Kāinga Ora has a shared interest in the community as a key stakeholder, alongside local authorities. Kāinga Ora's interests lie in the provision of public housing to persons who are unable to be sustainably housed in private sector accommodation, and in leading and co-ordinating residential and urban development projects. Kāinga Ora works with local authorities to ensure that appropriate services and infrastructure are delivered for its developments.
- 7. In addition to its role as a public housing provider, Kāinga Ora also has a significant role as a landowner, landlord, rate payer and developer of residential housing. Strong relationships between local authorities and central government are key to delivering government's priorities on increasing housing supply.
- 8. Policy decisions made at both central and local government level have impacts on housing affordability. The challenge of providing affordable housing will require close collaboration between central and local government to address planning and governance issues to reduce the cost of construction, land supply constraints, infrastructure provisions and capacity as well as an improved urban environment.
- 9. Kāinga Ora is interested in all issues that may affect the supply and affordability of housing. These include the provision of services and infrastructure and how this may impact on Kāinga Ora existing and planned housing, community development and Community Group Housing ("CGH") suppliers.

2

<sup>&</sup>lt;sup>1</sup> As of March 2021; https://kaingaora.govt.nz/publications/housing-statistics/

- 10. In addition to the above, Kāinga Ora will play a greater role in urban development in New Zealand. The legislative functions of Kāinga Ora, as outlined in the Kāinga Ora Act, illustrate this broad mandate and outline two key roles of Kāinga Ora in that regard:
  - a) initiating, facilitating and/or undertaking development not just for itself, but in partnership or on behalf of others; and
  - b) providing a leadership or coordination role more generally.
- 11. Notably, Kāinga Ora's statutory functions in relation to urban development extend beyond the development of housing (which includes public housing, affordable housing, homes for first time buyers, and market housing) to the development and renewal of urban environments, as well as the development of related commercial, industrial, community, or other amenities, infrastructure, facilities, services or works.

# Scope of Submission

12. The submission relates to Notice of Requirement ("**NoR**") for a new designation to widen sections of Ponga Road and Ōpāheke Road to two lane arterials, and to upgrade the Ōpāheke Road / Settlement Road intersection (Project D5) in its entirety.

# The Submission is:

- 13. Kāinga Ora **supports** the NoR **in part**, which seeks establish to a new designation designation to widen sections of Ponga Road and Ōpāheke Road to two lane arterials with active transport facilities, and to upgrade the Ōpāheke Road / Settlement Road intersection (Project D5). This is subject to Kāinga Ora's relief being granted and matters raised in its submission being addressed.
- 14. In particular, but without limiting the generality of the above:
- a) Kāinga Ora supports in part the proposed NoR Project D5. The NoR's are critical to the delivery of transportation infrastructure that is necessary to give effect to the Drury Ōpāheke Structure Plan but also to support the live zoning sought by the various parties of the Drury Plan Change applications.
- b) Kāinga Ora considers the designation process is appropriate due to their regional significance and the ability of the designation process to avoid unreasonable delay and

the relatively certainty it will provide from a regulatory perspective in the wider context of infrastructure delivery in Drury.

- c) Kāinga Ora generally supports the proposed conditions of the designation and the use of the mechanisms outlined to avoid, remedy, or mitigate potential adverse effects, including but not limited to: Stakeholder and Communication Management Plans (SCMP), Construction Traffic Management Plan (CTMP), Cultural Advisory Report, Cultural Monitoring Plan, Heritage and Archaeological Management Plan (HAMP), Urban and Landscape Design Management Plan (ULDMP), Pre-construction survey, Bird Management Plan (BMP), Tree Management Plan (TMP), Construction Environmental Management Plan (CEMP), Construction Noise and Vibration Management Plan (CNVMP), Construction Noise and Vibration Monitoring Schedule (CNVMS) and Network Utility Management Plan (NUMP).
- d) Kāinga Ora supports as-notified the use of the outlined mechanisms to regularly communicate with the community, stakeholders and land owners/occupiers during construction, including timeframes, including but not limited to: SCMP, CNVMP, CNVMS, CTMP, CEMP, S176(1)(b) RMA approval process.
- 15. Notwithstanding the general support of Project D5, Kāinga Ora opposes in part the proposed spatial extent of the proposed designation (Project D5) where the spatial extent of the designation exceeds the land required for the works. It is likely that urban development may commence adjacent to the proposed alteration to the designation before Project D5 is complete. The timing of urbanisation of the Drury Ōpāheke plan change areas relative to the implementation of the Project is unconfirmed. Although the designation would not preclude the continued use of any affected land, anyone (other than the requiring authority with an earlier designation) would be restricted from carrying out work on the designated land that would prevent or hinder the designated work without first obtaining the requiring authority's consent. Therefore, Kāinga Ora suggest that the extent of land required for construction purposes is confirmed by the requiring authority at this time, which should be limited to only the amount of land necessary for construction purposes.
- 16. Additionally, it is noted in accordance with the definitions of the AUP, the front yard setback is "a line parallel to that front boundary, restriction or <u>designation</u>". Therefore, the front yard for sites adjoining the designation will set back from the designation extent and effect development on these sites. This may lead to unintended outcomes where cumulatively, large areas of land are inefficiently utilised for urban development as a result of the front yard application noted above.

- 17. The proposed alteration to the designation includes land required for temporary works. On completion of the works, the designation boundary will be reviewed and may be removed from any land not required for the on-going operation, maintenance, or mitigation of effects of the project. The removal of any land no longer required for the on-going operation, maintenance or mitigation of effects of the project, should be undertaken as soon as practicable to provide certainty to adjacent land owners. While Kāinga Ora generally supports this notion, it is sought that an indicative timeframe is incorporated into the designation conditions to provide better certainty to affected land owners as to when the requiring authority may seek to remove the designation from their land.
- 18. This has implications on potential development outcomes, as any redevelopment of sites adjoining the designation corridor may become significantly set back from the road frontage, leading to adverse urban design and streetscape outcomes.
- 19. The indicative designs do not appear to include frequent crossing points for pedestrians and/or cyclists across each arterial. Therefore, there is the potential for the proposed arterials to create a severance effect, which would negatively impact on future development of adjoining properties. Kāinga Ora recommend that the indicative design drawings are updated to confirm that access across the designated route is provided for. Otherwise, a condition should be included in the designation to the effect that pedestrian and cycling access be provided across the route to avoid severance of land on either side of the State Highway.
- 20. The indicative design drawings for D5 appear to propose steep slopes on either side of the road corridor as a result of battering slopes for construction purposes; resulting in a slope up to a 1 in 3 gradient. This land is likely to be relinquished once the construction is complete. However, the steepness of the land is likely to result in adverse effects to adjoining property owners as it is too steep for safe vehicular access to the site. Adverse effects associated with potential stormwater runoff may also be exacerbated by a steep gradient. Kāinga Ora seek that any battered slopes on private property be left to a permitted gradient for safe and efficient vehicle access as per the Auckland Unitary Plan (Operative in Part) standards, before land is relinquished from the designation.

# **Relief Sought**

21. Kāinga Ora seeks the following decision from Auckland Council on NoR Project D5:

- (a) That the spatial extent of the NoR is reviewed so that it may be refined to minimise the extent of effected land, or methods are introduced to ensure that land set aside for construction staging does to compromise efficient land use development in the meantime. Only the area of land required for construction and infrastructure should be included in the NoR;
- (b) That the preparation of the Urban and Landscape Design Management Plan (ULDMP) will specifically address and account for land that will be used for temporary works and subsequently removed from the designation upon completion of construction works, so as to ensure an efficient land use outcome is achieved.
- (c) That condition 3 (Designation Review) should include a timeframe on both
  - (i) When the extent of the designation will be reviewed; and
  - (ii) When the Requiring Authority will give notice to Auckland Council in accordance of section 182 of the RMA for the removal of those parts identified above

to provide certainty to adjacent land owners and to ensure that the designation is expeditiously removed, ensuring that land being developed adjacent to the designation is not required to apply a yard setback arbitrarily, which may result in inefficient land use and poor frontage outcomes.

- (d) That the gradient of land adjoining the road corridor should be reviewed and minimised to ensure:
  - safe pedestrian and vehicular access can be provided to the adjoining sites, following the completion of construction.
  - (ii) no adverse effects associated with potential stormwater runoff from roads to adjoining sites.
- (e) For the avoidance of doubt, the applicant should be complying with the World Health Organisation's community noise standards report in relation to Operational Noise Limits. It is unclear as to whether the NZS noise standards incorporated into the proposed designation conditions comply with these limits.

- (f) The provision of suitable pedestrian and/or cyclist access across the proposed routes should be reviewed and included to avoid severance effects between land on either side of the State Highway.
- (g) Such further or other relief, or other consequential or other amendments, as are considered appropriate and necessary to address the concerns set out herein.
- (h) Any other alternative or consequential relief to give effect to this submission.
- 22. In the absence of the relief sought, Project D5:
  - (a) is contrary to the sustainable management of natural and physical resources and is otherwise inconsistent with Part 2 of the Act;
  - (b) will compromise development outcomes;
  - (c) will in those circumstances impact on the ability of people and communities to provide for their social, economic and cultural wellbeing.
- 23. Kāinga Ora does not consider it can gain an advantage in trade competition through this submission.
- 24. Kāinga Ora wishes to be heard in support of this submission.
- 25. If others make a similar submission, Kāinga Ora would be willing to consider presenting a joint case with them at hearing.

Dated this 21st day of May 2021

Brendon Liggett

Brendon Liggett Manager – Development Planning Kāinga Ora Homes and Communities

# ADDRESSES FOR SERVICE:

7

Campbell Brown Planning Ltd PO Box 147001 Auckland Attention: Michael Campbell Email: <u>michael@campbellbrown.co.nz</u> Kāinga Ora – Homes and Communities PO Box 74598 Greenlane, Auckland Attention: Tammy Billman Email: developmentplanning@hnzc.govt.nz The following customer has submitted a Notice of Requirement online submission.

#### **Contact details**

Full name of submitter: Susan Andrews

Organisation name: Heritage New Zealand Pouhere Taonga

Full name of your agent:

Email address: sandrews@heritage.org.nz

Contact phone number: 09 302 9920

Postal address:

#### Submission details

Name of requiring authority: Auckland Transport

The designation or alteration: Drury Arterials Network: Ponga Road and Ōpāheke Road Upgrade (Auckland Transport)

The specific provisions that my submission relates to are: Please see attached submission.

Do you support or oppose the Notice of Requirement? I or we support the Notice of Requirement.

The reason for my or our views are: Please see attached submission.

I or we seek the following recommendation or decision from Auckland Council: Please see attached submission.

Submission date: 21 May 2021

Supporting documents HNZPT Submission - NoR D5 - (Ponga and Opaheke) - 21 05 21.pdf

#### Attend a hearing

Do you wish to be heard in support of your submission? Yes

Would you consider presenting a joint case at a hearing if others have made a similar submission? Yes

#### Declaration

I accept and agree that:

- by taking part in this public submission process that my submission (including personal details, names and addresses) will be made public,
- I or we must serve a copy of the submission on the person who gave the notice of

requirement as soon as reasonably practicable after submitting to Auckland Council.



21<sup>st</sup> May 2021

Auckland Council Private Bag 92300 Auckland 1142

Dear Sir or Madam

SUBMISSION OF HERITAGE NEW ZEALAND POUHERE TAONGA TO NOTICE OF REQUIREMENT TO DESIGNATE LAND

To: Auckland Council

Name of submitter: Heritage New Zealand Pouhere Taonga

- 1. This is a submission on a notice of requirement from Auckland Transport for a new designation:
  - To widen sections of Ponga Road and Ōpāheke Road to two lane arterials with active transport facilities, and to upgrade the Ōpāheke Road / Settlement Road intersection.
- 2. The specific parts of the application that this Heritage New Zealand submission relates to are:
  - The entire proposal and its effects on historic heritage and Māori cultural values.
- 3. Heritage New Zealand submission is:
  - Heritage New Zealand supports the proposal with amendments.
- 4. The reasons for Heritage New Zealand's position are as follows:
  - Heritage New Zealand Pouhere Taonga (formerly New Zealand Historic Places Trust) is an autonomous Crown Entity with statutory responsibility under the Heritage New Zealand Pouhere Taonga Act 2014 (HNZPTA) for the identification, protection, preservation and conservation of New Zealand's historical and cultural heritage. Heritage New Zealand is New Zealand's lead agency for heritage protection.
  - Heritage New Zealand supports the proposed Heritage and Archaeology Management Plan (HAMP) condition for the designation to undertake further desktop and field research to inform detailed design before construction commences; to confirm methods for identification and assessment of historic heritage and potential historic heritage sites; and to help determine the appropriate forms of mitigation such as interpretation within the designation, including setting out HNZPTA authority requirements.
  - Heritage New Zealand supports the specific recommendations for detailed design and construction work made in the Assessment of Effects on Historic Heritage as overarching principles to be followed:

#13

- Wherever possible, known (historic heritage) sites should be avoided, (including in relation to temporary construction works areas, such as lay downs, silt fencing, water bunds and spoil heaps).
- Where archaeological sites are suspected of extending into the works area, further research including non-invasive techniques and possible Section 56 authority investigations under the HNZPTA should be undertaken to clarify site extents and effects of construction.
- Heritage New Zealand considers that minor amendments to the proposed HAMP condition (as detailed in Appendix A), should be made to ensure historic heritage matters are considered and addressed in accordance with the RMA definition of historic heritage, and that archaeological resources are not split out as a separate consideration (whilst acknowledging the need to identify those places that have specific requirements as pre-1900 archaeological sites in accordance with HNZPTA), but are considered in the context of all historic heritage resources that contribute to an understanding and appreciation of New Zealand's history and culture.
- Heritage New Zealand considers that the conditions should include provision for mitigation of adverse effects on historic heritage across the designation via interpretation of the heritage sites and landscapes that will be lost and/or altered by the project works, (including via incorporation into detailed design), to enable increased public awareness and amenity of the historic heritage of the area.
- Interpretation should be inclusive of all layers of histories/narratives represented across the designation relating to the historic heritage of the area, in accordance with the principles of the ICOMOS New Zealand Charter for the Conservation of Places of Cultural Heritage Value, 2010, specifically Principle 2. 'Understanding cultural heritage value'.

#### **Cultural Values**

• Heritage New Zealand supports proposed designation conditions which seek to ensure ongoing involvement of Mana Whenua in project design and construction and the continued recognition of Mana Whenua cultural values throughout the project lifecycle.

This includes provision for Mana Whenua involvement in the preparation of a Cultural Advisory Report, in the development of other management plans (including the HAMP and Urban and Landscape Design Management Plan), and in the preparation of a Cultural Monitoring Plan.

The AEE states that the Historic Summary prepared by Ngāti Tamaoho has been used as a reference by the project team. While acknowledging the consultation that has occurred to this point and proposals for its continuation, along with the proposed Cultural Advisory Report, Heritage New Zealand considers the delivery of roading projects within the designations should be informed by Cultural Impact Assessments from all Iwi with interests in these areas. The current summary document is not an adequate substitute for the full documentation of Maori cultural values, interest and associations, and the potential impacts of the project on these.

- 5. Heritage New Zealand seeks the following decision:
  - That the Notice of Requirement application be granted subject to amendments to the designation conditions as detailed in Appendix A attached.
  - Any alternative, further or consequential relief necessary to address the matters outlined in this submission.
- 6. Heritage New Zealand wishes to be heard in support of our submission.
- 7. If others make a similar submission, Heritage New Zealand will consider presenting a joint case with them at the hearing.

Yours sincerely

1 Reynold

Sherry Reynolds Director Northern Region

Contact Details: Susan Andrews Planner Mid-Northern Area Northern Region HNZPT Email: <u>PlannerMN@heritage.org.nz</u> <u>SAndrews@heritage.org.nz</u>

#### **APPENDIX A – DESIGNATION CONDITIONS AMENDMENTS SOUGHT**

#### 22. <u>Historic Heritage and Archaeology</u> Management Plan (HHAMP)

- (a) A HHAMP shall be prepared in consultation with Council, HNZPT and Mana Whenua prior to the Start of Construction for a Stage of Work.
- (b) The objective of the HHAMP is to protect historic heritage and to remedy and mitigate any residual effects as <u>far as practicable appropriate</u>. To achieve the objective, the HHAMP shall identify:
  - methods for the identification and assessment of potential <u>historic built</u> heritage and archaeological places and sites (including built and archaeological sites) within the Designation to inform detailed design.
  - known <u>and potential historic</u> heritage places and <u>archaeological sites and potential</u> archaeological sites within the Designation, including identifying any archaeological sites for which an Archaeological Authority under the HNZPTA will be sought or has been granted;
  - (iii) any unrecorded archaeological sites or post-1900 heritage sites within the Designation, which shall also be documented and recorded in the NZAA SRS (ArchSite) and/or the CHI;
  - (iv) roles, responsibilities and contact details of project personnel, Mana Whenua representatives, and relevant agencies involved with heritage and archaeological matters including surveys, monitoring of project works, compliance with AUP accidental discovery rule, and monitoring of conditions;
  - (v) specific areas to be investigated, monitored and recorded to the extent these are directly affected by the project;
  - (vi) methods for the removal and storage of the stone marking of the World War II Opāheke East Camp during project works and identification of a suitable location to place it once project works are complete;
  - (vii) the proposed methodology for investigating and recording post-1900 <u>historic</u> heritage sites (including buildings) that need to be demolished or relocated, including details of their condition, measures to mitigate any adverse effects and timeframe for implementing the proposed methodology, in accordance with the HNZPT <u>Archaeological Gg</u>uidelines <u>Series No.</u> <u>1</u> (AGS 1A): Investigation and <u>R</u>recording of <u>Bb</u>uildings and <u>S</u>standing <u>S</u>structures (<u>4 July</u> <u>2014November 2018</u>), or any subsequent version; <u>and in relation to built heritage, the</u> <u>International Council on Monuments and Sites New Zealand Charter 2010;</u>
  - (viii) methods to acknowledge cultural values identified through Condition 8 where archaeological sites also involve Ngā Taonga Tuku Iho (treasures handed down by our ancestors) and where feasible and practicable to do so;
  - (ix) methods for protecting or minimising adverse effects on <u>historic</u> heritage and archaeological <u>places and</u> sites within the Designation during project works as far as practicable <u>appropriate</u>, (for example fencing around <u>historic</u> heritage <u>and archaeological places and</u> sites to protect them from damage during construction);
  - (x) measures to mitigate adverse effects on historic heritage that enable increased public awareness and amenity if the historic heritage if the area, including interpretation, and donation of found items (as appropriate); and
  - (xi) training requirements and inductions for contractors and subcontractors on <u>historic</u> heritage <u>and archaeological places and</u> sites within the Designation (<u>other than where an</u> <u>archaeological authority is in place</u>), and legal obligations relating to accidental discoveries of human remains and kōiwi; an archaeological site; a Maori cultural artefact/taonga <u>tuturu; or a protected New Zealand object as defined in the Protected Objects Act 1975</u> (<u>including and fossil or sub fossil</u>). The training shall be undertaken prior to the Start of Construction, under the guidance of a Suitably Qualified and Experienced Person and Mana Whenua representatives (to the extent the training relates to cultural values identified under Condition 8).

Advice Note: The requirements for accidental discoveries of heritage items are set out in Rule E11.6.1 of the AUP.

#### Papakura Local Board views

#### 23 Local Board views on Notices of Requirement for the Drury Arterial Network

A memo was tabled at the meeting with additional information relating to Tui Street, Drury.

A copy has been placed on the official minutes and is available on the Auckland Council website as a minutes attachment.

Resolution number PPK/2021/112

MOVED by Chairperson B Catchpole, seconded by Member G Hawkins:

#### That the Papakura Local Board:

- a) provide the following local board views on the Notices of Requirement for the Drury Arterial Network, being an alteration to Designation 6707 and four new designations
  - 1) The board supports the notices of requirement for the Drury Arterial Network.
  - 2) The board believe if four lane arterials are proposed, plans should be put in place now for the designation to include slip roads for future developments similar to that on Te Irirangi Drive.
  - 3) The board has concerns about the proposal to change the currently signalised Opāheke Road and Settlement Road intersection into a roundabout. The board believes the volumes of traffic on Settlement Road will not allow the Opāheke Road traffic to cross the intersection and vice versa once development occurs in Opāheke.
  - 4) The board requests Auckland Transport further investigate solutions for the Drury Domain car park. The board notes that the topography of this location is significantly higher than the rugby club, the library, the community hall and cenotaph. The board therefore requests that this also be taken into consideration at design stage in order to provide easy multi-modal access to these facilities.
  - 5) The board has concerns about the proposed left only turn when travelling south into Tui Street and left only out of Tui Street as many users of the Domain come from different directions and questions how these people will easily and safely access Tui Street. This would force people to do a u-turn manoeuvre if wishing to head north coming out of Tui Street.
  - 6) The board requests the Parks and Community Facilities staff explore potential mitigation options, taking into account that it would require relocating the existing playground to another location within the Drury Domain and that any costs for this relocation to be borne by the applicant.
  - 7) The board requests that the applicant be required to replace or replant any existing vegetation removed to align with the board's Urban Ngahere project.
- b) appoint Brent Catchpole (Chairperson) and Jan Robinson (Deputy Chairperson) to speak to the local board views at a hearing on the Notices of Requirement.
- c) delegate authority to the chairperson of Papakura Local Board to make a replacement appointment in the event the local board member appointed in resolution b) is unable to attend the hearing on the Notices of Requirement.

CARRIED

#### Attachments

A 23 June 2021 - Memo – Drury Arterials Network NoRs

## Franklin Local Board views

## 16 Local Board views on Notices of Requirement for the Drury Arterial Network

Resolution number FR/2021/93

MOVED by Member A Cole, seconded by Deputy Chairperson A Fulljames:

That the Franklin Local Board:

- a) provide the following local board views on the Notices of Requirement for the Drury Arterial Network, being an alteration to Designation 6707 and four new designations:
  - i) The requirement area on State Highway 22 should include sufficient land area to facilitate future treatment of critical intersections including at Great South Road, the intersection of Burberry Road, Jesmond Road and Oira Road
- b) appoint the local board Chair to speak to the local board views at a hearing on the Notices of Requirement
- c) delegate authority to the chairperson of Franklin Local Board to make a replacement appointment in the event the local board member appointed in resolution b) is unable to attend the private plan change hearing.

CARRIED

# **APPENDIX FIVE**

# PROPOSED NOTICE OF REQUIREMENT CONDITIONS

Proposed Conditions for the NoR D2 Designation

# Abbreviations and Definitions

Acronym/Term	Definition
Activity sensitive to noise	For the purpose of Condition 23, an activity sensitive to noise is any dwelling, visitor accommodation, boarding house, marae, papakāinga, integrated residential development, retirement village, supported residential care, care centre, lecture theatre in a tertiary education facility, classroom in an education facility and healthcare facility with an overnight stay facility.
AUP	Auckland Unitary Plan
ARI	Annual Recurrence Interval
Average increase in flood hazard	Flow depth times velocity.
ВМР	Bird Management Plan
BPO or Best Practicable Option	Has the same meaning as in section 2 of the RMA 1991.
СЕМР	Construction Environmental Management Plan
Certification of management plans	Confirmation from the Manager that a plan has been prepared in accordance with the condition to which it relates.
	<ul> <li><u>A management plan shall be deemed certified:</u> <ul> <li>(a) <u>where the Requiring Authority has received written confirmation from Council that a management plan is certified; or</u> <li>(b) <u>twenty working days from the submission of a management plan</u> where no written confirmation of certification has been received.</li> </li></ul> </li> </ul>
Certification of material changes to management plans	Confirmation from the Manager that a <del>plan or</del> material change to a plan has been prepared in accordance with the condition to which it relates.
	<ul> <li>(a) where the Requiring Authority has received written confirmation from Council that a management plan is certified; or</li> <li>(b) five working days from the submission of a management plan where no written confirmation of certification has been received.</li> <li>A material change to a management plan shall be deemed certified:</li> <li>(a) where the Requiring Authority has received written confirmation from</li> </ul>
	<ul> <li>(a) Where the recovering reaction into received wheth commutation neuron Council that the material change to the management plan is certified; or</li> <li>(b) ten working days from the submission of the material change to the management plan where no written confirmation of certification has been received.</li> </ul>
СНІ	Auckland Council Cultural Heritage Inventory
CNVMP	Construction Noise and Vibration Management Plan
CNVMP Schedule or Schedule	A schedule to the CNVMP

Completion of Construction	When construction of the project (or part of the project) is complete and it is available for use.	
Construction Works	Activities undertaken to construct the project excluding Enabling Works.	
Council	Auckland Council	
CPTED	Crime prevention through environmental design	
СТМР	Construction Traffic Management Plan	
<u>Effect</u>	Has the same meaning as in section 3 of the RMA 1991	
EIANZ Guidelines	Ecological Impact Assessment: EIANZ guidelines for use in New Zealand: terrestrial and freshwater ecosystems, second edition, dated May 2018.	
Enabling works	<ul> <li>Includes, but is not limited to, the following and similar activities:</li> <li>geotechnical investigations (including trial embankments);</li> <li>archaeological site investigations;</li> <li>formation of access for geotechnical investigations;</li> <li>establishment of site yards, site entrances and fencing;</li> <li>constructing and sealing site access roads;</li> <li>demolition or removal of buildings and structures;</li> <li>relocation of services; and</li> <li>establishment of mitigation measures (such as erosion and sediment control measures, temporary noise walls, earth bunds and planting).</li> </ul>	
Flood prone area	A potential ponding area that relies on a single culvert for drainage and does not have an overland flow path.	
Habitable floor	Any room (floor) in an authorised building <u>existing at the start of detailed</u> <u>design for a Stage of Work which is</u> used for residential living activity, excluding a laundry, bathroom, toilet or any room used solely as an entrance hall, passageway or garage.	
Habitable floor level that has existing flooding	Where the flood level using the pre project model scenario is above the existing authorised the habitable floor level.	
HA <u>H</u> MP	Historic Heritage and Archaeology Management Plan	
Heavy Vehicle	A motor vehicle having a gross laden weight exceeding 3500 kg	
HNZPT	Heritage New Zealand Pouhere Taonga	
HNZPTA	Heritage New Zealand Pouhere Taonga Act 2014	
Manager	The Manager – Resource Consents of the Auckland Council, or authorised delegate.	
Maximum Probable Development	Design case for consideration of future flows allowing for development within a catchment that takes into account the maximum impervious surface limits of the current zone or, if the land is zoned Future Urban in the Auckland Unitary Plan, the probable level of development arising from zone changes.	
MID	Maintenance in Design	

Network Utility Operator	Has the same meaning as set out in section 166 of the RMA.
<del>Ngakoroa</del> <u>Ngākōroa</u> Stream Wetlands	For the purpose of Condition 24 <u>30</u> and 25 <u>31</u> , the Ngakoroa Ngākōroa Stream Wetlands is the area shown in Schedule 2 <u>3</u> .
NOR	Notice of Requirement
NUMP	Network Utilities Management Plan
NZAA	New Zealand Archaeological Association
NZTM	New Zealand Transverse Mercator [coordinates system]
Outline Plan	An outline plan prepared in accordance with section 176A of the RMA.
Project Liaison Person	The person or persons appointed for the duration of the project's Construction Works to be the main point of contact for persons wanting information about the project or affected by the Construction Works.
Pre-project development	Existing site condition prior to the project (including existing buildings and roadways).
Post-project development	Site condition after the project has been completed (including existing and new buildings and roadways).
Protected Premises and Facilities (PPF)	Protected Premises and Facilities as defined in New Zealand Standard NZS 6806:2010: Acoustics – Road-traffic noise – New and altered roads.
Requiring Authority	Has the same meaning as section 166 of the RMA and for this Designation is Auckland Transport (AT).
RMA	Resource Management Act (1991)
S <u>e</u> cmp	Stakeholder Engagement and Communications Management Plan
SID	Safety in Design
Stage of Work	Any physical works that require the development of an Outline Plan.
Start of Construction	The time when Construction Works (excluding Enabling Works) start.
Suitably Qualified and Experienced Person	A person (or persons) who can provide sufficient evidence to demonstrate their suitability and competence.
UID	Unique Identifier
ULDMP	Urban and Landscape Design Management Plan
Wetland D2W4	For the purpose of Condition 17, Wetland D2W4 is the area shown in Schedule 2.

# **General Conditions**

# 1. Activity in General Accordance with Plans and Information

- (a) Except as provided for in the conditions below, and subject to final design and Outline Plan(s), works within the designation shall be undertaken in general accordance with the Project Description and Concept Plan in Schedule 1.
- (b) Where there is inconsistency between:
  - (i) the Project Description and Concept Plan in Schedule 1 and the requirements of the following conditions, the conditions shall prevail; and
  - (ii) the Project Description and Concept Plan in Schedule 1, and the management plans under the conditions of the designation, the requirements of the management plans shall prevail.

# 2. Project Information

- (a) A project website, or equivalent virtual information source, shall be established <u>by the Requiring Authority</u> within 12 months of the date on which this designation is included in the AUP <u>and maintained for the duration of the Project</u>. The Project website or virtual information source shall <u>as a minimum</u> include, <u>but not be limited to, making</u> these conditions <u>and finalised management plans required by the conditions publicly available</u>; and <del>shall</del> provideing information on:
  - (i) the status of the project;
  - (ii) anticipated construction timeframes; and
  - (iii) contact details for enquiries <u>and the relevant project Liaison Person.</u>
- (b) At the start of detailed design for a Stage of Work, the project website or virtual information source shall be updated to provide information on the likely date for Start of Construction, and any staging of works.

# 3. Designation Review

- (a) As soon as practicable following <u>Within 6 months of</u> Completion of Construction the Requiring Authority shall:
  - (i) review the extent of the designation to identify any areas of designated land that it no longer requires for the on-going operation, maintenance or mitigation of effects of the project; and
  - (ii) give notice to Auckland Council in accordance with section 182 of the RMA for the removal of those parts of the designation identified above.

# 4. Lapse

In accordance with section 184(1)(c) of the RMA, this designation shall lapse if not given effect to within 15 years from the date on which it is included in the AUP.

# 5. Network Utility Operators (Section 176 Approval)

- (a) Prior to the start of Construction Works, Network Utility Operators with existing infrastructure located within the designation will not require written consent under section 176 of the RMA for the following activities:
  - (i) operation, maintenance and urgent repair works;
  - (ii) minor renewal works to existing network utilities necessary for the on-going provision or security of supply of network utility operations;
  - (iii) minor works such as new service connections; and
  - (iv) the upgrade and replacement of existing network utilities in the same location with the same or similar effects as the existing utility.
- (b) To the extent that a record of written approval is required for the activities listed above, this condition shall constitute written approval.

# Pre-construction Conditions

# 6. Outline Plan(s)

(a) An Outline Plan (or Plans) shall be prepared in accordance with section 176A of the RMA.

Page 4 of 32

- (b) Outline Plans (or Plan) may be submitted in parts or in stages to address particular activities (e.g. design or construction aspects), or a Stage of Work of the project.
- (c) Outline Plans shall include any management plan or plans that are relevant to the management of effects of those activities or Stage of Work, which may include:
  - (i) Network Utilities Management Plan;
  - (ii) Construction Noise and Vibration Management Plan;
  - (iii) Urban and Landscape Design Management Plan;
  - (iv) <u>Historic</u> Heritage and Archaeology Management Plan;
  - (v) Bird Management Plan; and
  - (vi) Tree Management Plan-;
  - (vii) Construction Environmental Management Plan; and
  - (viii) Construction Traffic Management Plan.

# 7. Management Plans

- (a) Any management plan shall:
  - be prepared and implemented in accordance with the relevant management plan condition (refer to Conditions 8 to 27);
  - (ii) be prepared by a Suitably Qualified and Experienced Person(s);
  - (iii) include sufficient detail relating to the management of effects associated with the relevant activities and/or Stage of Work to which it relates;
  - (iv) summarise comments received from Mana Whenua and other stakeholders as required by the relevant management plan condition, along with a summary of where comments have:
    - A. been incorporated; and
    - B. where not incorporated, the reasons why;
  - (v) be submitted as part of an Outline Plan pursuant to s176A of the RMA, with the exception of SECMPs, CEMPs, CTMPs and CNVMP Schedules; and
  - (vi) once finalised, uploaded to the project website or equivalent virtual information source.
- (b) Any management plan developed in accordance with Condition 7(a) may:
  - be submitted in parts or in stages to address particular activities (e.g. design or construction aspects) a Stage of Work of the project, or to address specific activities authorised by the designation;
  - (ii) except for material changes, be amended to reflect any changes in design, construction methods or management of effects without further process; and
  - (iii) if there is a material change required to a management plan which has been submitted with an Outline Plan in accordance with Condition 6, the revised part of the plan shall be submitted to the Council as an update to the Outline Plan or for Certification as soon as practicable following identification of the need for a revision.
- (c) Any material changes to the SECMPs, CEMPs or CTMPs are to be submitted to the Council forinformation.

Advice Note: Material change will include amendment to any base information informing the management plan or any process, procedure or method of the management plan which has the potential to increase adverse effects on a particular value. For clarity changes to personnel and contact schedules do not constitute a material change.

# 8. Cultural Advisory Report

- (a) At least six (6) months prior to the start of detailed design for a Stage of Work, Mana Whenua shall be invited to prepare a Cultural Advisory Report for the project.
- (b) The objective of the Cultural Advisory Report is to assist in understanding and identifying Ngā ngā Taonga taonga Tuku tuku Iho iho no ngā tūpuna ('treasures handed down by our ancestors') affected by the project, to inform theirmanagement and protection. To achieve the objective, Requiring Authority shall invite Mana Whenua to prepare a Cultural Advisory Report that:
  - (i) identifies the cultural sites, landscapes and values that have the potential to be

Page 5 of 32

affectedby the construction and operation of the project;

- (ii) sets out the desired outcomes for management of potential effects on cultural sites, landscapes and values;
- (iii) identifies traditional cultural practices within the area that may be impacted by the project;
- (iv) identifies opportunities for restoration and enhancement of identified cultural sites, landscapes and values within the project area;
- (v) taking into account the outcomes of (i) to (iv) above, identify cultural matters and principles that should be considered in the development of the Urban and Landscape Design Management Plan and <u>Historic</u> Heritage and Archaeological Management Plan, and the Cultural Monitoring Plan referred to in Condition <u>17-21</u>; and
- (vi) identifies and (if possible) nominates traditional names along the project alignment. Noting there may be formal statutory processes outside the project required in any decision- making.
- (c) The desired outcomes for management of potential effects on cultural sites, landscapes and values identified in the Cultural Advisory Report shall be discussed with Mana Whenua and those outcomes reflected in the relevant management plans where practicable.
- (d) Conditions 8(b) and 8(c) above will cease to apply if:
  - (i) Mana Whenua have been invited to prepare a Cultural Advisory Report by a date at least 6 months prior to start of Construction Works; and
  - (ii) Mana Whenua have not provided a Cultural Advisory Report within six months prior to start of Construction Works.

# 9. Urban and Landscape Design Management Plan (ULDMP)

- (a) A ULDMP shall be prepared prior to the Start of Construction for a Stage of Work.
- (b) The objective of the ULDMP(s) is to:
  - (i) enable integration of the project's permanent works into the surrounding landscape and urban context; and
  - ensure that the project's manages potential adverse landscape and visual effects are avoided, remedied or mitigated as far as practicable and it contributes to a quality urban environment.
- (c) The ULDMP shall be prepared with reference to the following documents as they relate to urban arterial streets:
  - (i) Auckland Transport's Urban Roads and Streets Design Guide
  - (ii) <u>Waka Kotahi Urban Design Guidelines: Bridging the Gap (2013) or any subsequent</u> <u>updated version;</u>
  - (iii) Waka Kotahi Landscape Guidelines (2013) or any subsequent updated version; and
  - (iv) Waka Kotahi P39 Standard Specification for Highway Landscape Treatments (2013) or any subsequent updated version.
- (d) To achieve the objective, the ULDMP(s) shall provide details of how the project:
  - (i) is designed to integrate with the adjacent urban (or proposed urban) and landscape context, including the surrounding existing or proposed topography, urban environment (i.e. centres and density of built form), <u>natural environment</u>, landscape character and open space zones;
  - (ii) provides appropriate walking and cycling connectivity to, and interfaces with, existing or proposed adjacent land uses, <u>public transport infrastructure</u> and walking and cycling connections;
  - (iii) promotes inclusive access (where appropriate); and
  - (iv) promotes a sense of personal safety by aligning with best practice guidelines, such as:
    - A. Crime Prevention Through Environmental Design (CPTED) principles;
    - B. Safety in Design (SID) requirements; and
    - C. Maintenance in Design (MID) requirements and anti-vandalism/anti-graffiti

measures.

- 10. (a) The ULDMP(s) shall include:
  - (i) a concept plan which depicts the overall landscape and urban design concept, and explain the rationale for the landscape and urban design proposals;
  - developed design concepts, including principles for walking and cycling facilities and public transport; and
  - (iii) landscape and urban design details that cover the following:
    - A. road design elements such as <u>intersection form</u>, earthworks contouring including cut and fill batters, benching, spoil disposal sites, median width and treatment, roadsidewidth and treatment;
    - B. roadside elements such as lighting, fencing, wayfinding and signage;
    - C. architectural and landscape treatment of all major structures, including bridges and retaining walls;
    - D. architectural and landscape treatment of noise barriers;
    - E. landscape treatment of permanent stormwater control wetlands and swales;
    - F. integration of passenger transport;
    - G. pedestrian and cycle facilities including paths, road crossings and dedicated pedestrian/ cycle bridges or underpasses;
    - H. integration of open space linkages;
    - I. <u>historic heritage items places</u> with reference to the HA<u>H</u>MP in Condition 23<u>4;</u> and
    - <u>J.</u> re-instatement of construction and site compound areas, driveways, accessways and fences.<u>; and</u>
    - K. visual screening of temporary construction areas and site compound areas adjacent to urban properties.
- 11. (a) The ULDMP shall also include the following planting details and maintenance requirements:
  - (i) planting design details including:
    - A. identification of existing trees and vegetation that will be retained with reference to the Tree Management Plan in Condition 26 28. Where practicable, mature trees and native vegetation should be retained;
    - B. street trees, shrubs and ground cover suitable for berms;
    - C. treatment of fill slopes <u>and residual land</u> to integrate with adjacent land use<u>s</u>, streams, riparian margins and open space zones, <u>including ecological</u> <u>linkages identified in the Drury-Ōpāheke Structure Plan or any subsequent</u> <u>plan</u>;
    - D. planting of stormwater wetlands;
    - E. identification of vegetation to be retained and any planting requirements under Conditions-24 27 and 25 28;
    - F. integration of any planting requirements required by conditions of any resource consents for the project; and
    - G. re-instatement planting of construction and site compound areas as appropriate.
  - a planting programme including the staging of planting in relation to the construction programme which shall, as far as practicable, include provision for planting within each planting season following completion of works in each Stage of Work; and
  - (iii) detailed specifications and a two year maintenance plan relating to the following:
    - A. weed control and clearance;
    - B. pest animal management (to support plant establishment);
    - C. ground preparation (top soiling and decompaction);

Page 7 of 32

- D. mulching; and
- E. plant sourcing and planting, including hydroseeding and grassing-, and use of eco-sourced species for restoration purposes; and
- F. restoration planting which remedies the loss of ecosystem services provided by vegetation identified for removal, including the replacement of planting which fails to establish.
- (iv) <u>a maintenance plan in accordance with the Waka Kotahi P39 Standard Specification</u> forHighway Landscape Treatments (2013) or any subsequent updated version.
- (b) Mana Whenua shall be invited to participate in the development of the ULDMP(s) to provide input into relevant cultural landscape and design matters including how desired outcomes for management of potential effects on cultural sites, landscapes and values identified and discussed in accordance with Condition 8 may be reflected in the ULDMP.
- (c) The Parks Planning Team Leader shall be invited to participate in the development of the ULDMP(s) to provide input into open space matters including how desired outcomes for avoiding, remedying or mitigating the Project's adverse effects on open space zoned land and associated linkages may be reflected in the ULDMP.

# 12. Flood Hazard

- (a) Where relevant to the Stage of Work, the project shall be designed to demonstrate that:
  - the unnamed tributary of the Ngakoroa Ngākōroa Stream generally located at NZTM 1772069,5891654 and shown in Schedule 1 is crossed by a bridge; and
  - the existing Norrie Road Bridge crossing the Hingaia Stream generally located at NZTM 1773201, 5891836 and shown in Schedule 1 is removed within 6 months of a new bridge crossing the Hingaia Stream becoming operational.
- (b) The project shall be designed to achieve the following flood risk outcomes:
  - (i) no increase in flood levels for existing authorised habitable floors that are already subject to flooding;
  - (ii) no increase in the number of habitable floors subject to flooding;
  - (iii) no more than a 10% reduction in freeboard for existing authorised habitable floors;
  - (iv) no increase of more than 50mm in flood level on land zoned for urban or future urban development where there is no existing dwelling;
  - (v) no new flood prone areas; and
  - (vi) no more than a 10% average increase of flood hazard (defined as flow depth times velocity) for main access to <del>authorised</del> habitable dwellings <u>existing at the start of detailed design for a Stage of Work</u>.
- (c) Compliance with this condition shall be demonstrated in the Outline Plan, which shall include flood modelling of the pre-project and post-project 100 year ARI flood levels (for Maximum Probable Development land use and including climate change).
- (d) Where the above outcomes can be achieved through alternative measures outside of the designation such as flood stop banks, flood walls, raising existing authorised habitable floor level and new overland flow paths, the Outline Plan shall include confirmation that any necessary landowner and statutory approvals have been obtained for that work.

# 13. Closure of Flanagan Road Intersection with Waihoehoe Road

If the Flanagan Road intersection with Waihoehoe Road requires closure, <u>and no alternative connection</u> <u>has been provided for Flanagan Road</u>, the project shall be designed to provide an alternative connection for Flanagan Road. Where this outcome cannot be achieved within the designation, the Outline Plan shall include confirmation that any necessary landowner and statutory approvals have been obtained for that work.

# 14. <u>Closure of Creek Street Intersection with Bremner Road</u>

The Outline Plan shall demonstrate how the closure of the Creek Street intersection with Bremner Road provides for adequate turning movements for heavy vehicles.

# 15. <u>Realignment of Tui Street</u>

The Outline Plan shall demonstrate how the realignment of Tui Street provides for safe and legible access for the Drury and Districts Rugby Football and Recreation Club and community facilities and the use of the Drury Domain from Tui Street and Great South Road. This shall include the Outline Plan making provision for permanent left turn access from Waihoehoe Road to the realigned Tui Street unless alternative access can be provided and a road safety audit being submitted with the Outline Plan, The road safety audit shall assess the access and safety effects of turning restrictions at the Great South Road/Tui Street intersection, including likely rerouting and potential u-turning movements, and recommend mitigation measures where required, including measures to be implemented as part of the detailed design of the Project.

# 16. Existing property access, on-site parking and manoeuvring areas

Where the accessibility, location and/or design of property vehicle access (including vehicle crossings and accessways), on-site parking and manoeuvring areas which exist at the time the Outline Plan is submitted are altered by the project, the Requiring Authority shall consult with the directly affected landowner regarding the required changes at least 6 months prior to the Start of Construction, and the Outline Plan shall demonstrate how the affected areas will be relocated or reinstated to achieve compliance with relevant AUP standards (or any subsequent standards) or to a similar location and standard to that existing, unless otherwise agreed with the affected landowner.

# 17. Design response to wetland within designation

The Outline Plan shall demonstrate how the Project and associated Construction Works will avoid adverse effects on Wetland D2W4 within the designation (as shown on Drawing No. SGA-EC-DL-010.08 submitted with the application and included in Schedule 2), particularly in relation to the proposed design of the road carriageway and extending the bridge referred to in Condition 12(a)(i).

# **Construction Conditions**

# 18. Construction Environmental Management Plan (CEMP)

- (a) A CEMP shall be prepared prior to the Start of Construction for a Stage of Work.
- (b) A CEMP shall be implemented during the Stage of Work to which it relates
- (c) The objective of the CEMP is to set out the management procedures and construction methods to be undertaken to, avoid, remedy or mitigate any adverse effects associated with Construction Works as far as practicable. To achieve the objective, the CEMP shall include:
  - (i) the roles and responsibilities of staff and contractors;
  - (ii) details of the site or project manager and the project Liaison Person, including their contact details (phone and email address);
  - (iii) the Construction Works programmes and the staging approach, and the proposed hours of work;
  - (iv) the proposed site layouts (including construction yards), locations of refuelling activities and construction lighting;
  - (v) methods for controlling dust and the removal of debris and demolition of construction materials from public roads or places;
  - (vi) methods for providing for the health and safety of the general public;
  - (vii) measures to mitigate flood hazard effects such as siting stockpiles out of floodplains, minimising obstruction to flood flows, actions to respond to warnings of heavy rain;
  - (viii) procedures for incident management;
  - (ix) procedures for the refuelling and maintenance of plant and equipment to avoid

Page 9 of 32

discharges of fuels or lubricants to Watercourses;

- (x) measures to address the storage of fuels, lubricants, hazardous and/or dangerous materials, along with contingency procedures to address emergency spill response(s) and clean up;
- (xi) procedures for responding to complaints about Construction Works; and
- (xii) methods for amending and updating the CEMP as required.
- (b) Any CEMP prepared for a Stage of Work shall be submitted to Council for information at least ten working days before the Start of Construction for a Stage of Work.

# 19. Stakeholder Engagement and Communications Management Plan (SECMP)

- (a) A SECMP shall be prepared in consultation with Council at least 6 months prior to the Start of Construction for a Stage of Work.
- (b) A SECMP shall be implemented during the Stage of Work to which it relates.
- (c) The objective of the SCMP is to identify how the public and stakeholders (including directly affected and adjacent owners and occupiers of land) will be <u>engaged and</u> communicated with throughout the ConstructionWorks. To achieve the objective, the SECMP shall include:
  - the contact details for the project Liaison Person. These details shall be on the project website, or equivalent virtual information source, and prominently displayed at the main entrance(s) to the site(s);
  - (ii) the procedures for ensuring that there is a contact person available for the duration of Construction Works, for public enquiries or complaints about the Construction Works;
  - (iii) methods for engaging with Mana Whenua, to be developed in consultation with Mana Whenua;
  - (iv) a list of stakeholders, organisations, businesses <u>(including representative groups)</u> and persons who will becommunicated <u>engaged</u> with <u>such as directly affected landowners</u> <u>and immediately adjoining landowners</u>, <u>educational facilities</u>; <u>community groups and</u> <u>facilities</u>, <u>residents</u>' <u>organisations</u>, <u>Council and the Franklin and Papakura Local</u> <u>Boards.</u>;
  - (v) methods to communicate <u>key project milestone and</u> the proposed hours of construction activities including outside of normal working hours and on weekends and public holidays, to <u>the parties identified in (iv) above surrounding businesses and</u> residential communities; and
  - (vi) linkages and cross-references to <u>engagement, consultation and</u> communication methods set out in other conditions and management plans where relevant.
- (d) Any SECMP prepared for a Stage of Work shall be submitted to Council for information ten working days prior to the Start of Construction for a Stage of Work.

# 20. Complaints Register

- (a) At all times during Construction Works, a record of any complaints received about the Construction Works shall be maintained. The record shall include:
  - (i) the date, time and nature of the complaint;
  - the name, phone number and address of the complainant (unless the complainant wishes to remain anonymous);
  - (iii) measures taken to respond to the complaint (including a record of the response provided to the complainant) or confirmation of no action if deemed appropriate;
     (iv) the outcome of the investigation into the complaint; and
  - (iv) the outcome of the investigation into the complaint; and
     (v) the weather conditions at the time of the complaint (as far as reasonably practicable), including wind direction and approximate wind speed if the complaint relates to air quality or noise and where weather conditions are relevant to the nature of the complaint; and
  - (vi) any other activities in the area, unrelated to the project that may have contributed to the complaint, such as non-project construction, fires, traffic accidents or unusually dusty conditions generally.
- (b) <u>The Requiring Authority will acknowledge receipt of a complaint related to Construction Works within 24</u> hours and shall respond in full to such complaint as soon as practicable and no later than 10 Days after

the complaint was received, except where urgency is indicated, in which case the Requiring Authority shall use its best endeavors to respond within 2 hours.

(c) A copy of the Complaints Register required by this condition shall be made available to the Manager upon request as soon as practicable after the request is made.

# 21. Cultural Monitoring Plan

- (a) Prior to the start of Construction Works, a Cultural Monitoring Plan shall be prepared by a Suitably Qualified and Experienced Person(s) identified in collaboration with Mana Whenua.
- (b) The objective of the Cultural Monitoring Plan is to identify methods for undertaking cultural monitoring to assist with management of any cultural effects during Construction Works.
- (c) The Cultural Monitoring Plan shall include:
  - requirements for formal dedication or cultural interpretation to be undertaken prior to start of Construction Works in areas identified as having significance to Mana Whenua;
  - (ii) requirements and protocols for cultural inductions for contractors and subcontractors;
     (iii) identification of activities, sites and areas where cultural monitoring is required during particular Construction Works;
  - (iv) identification of personnel to undertake cultural monitoring, including any geographic definition of their responsibilities; and
  - (v) details of personnel to assist with management of any cultural effects identified during cultural monitoring, including implementation of any accidental discovery protocols under condition 23 29.
- (d) If Enabling Works involving soil disturbance are undertaken prior to the start of Construction Works, an Enabling Works Cultural Monitoring Plan shall be prepared by a Suitably Qualified and Experienced Person identified in collaboration with Mana Whenua. This plan may be prepared as a standalone Enabling Works Cultural Monitoring Plan or be included in the main Construction Works Cultural Monitoring Plan.

**Advice Note:** Where appropriate, the Cultural Monitoring Plan shall align with the requirements of other conditions of the designation and resource consents for the project which require monitoring during Construction Works.

# 22. Construction Traffic Management Plan (CTMP)

- (a) A CTMP shall be prepared in consultation with the Parks Planning Team Leader prior to the Start of Construction for a Stage of Work <u>based on traffic volumes and movements and the transport</u> <u>network that is in place immediately prior to the start of Construction Works and shall take into</u> <u>account any other transport works that are planned to occur during the Construction Works</u>.
- (b) A CTMP shall be implemented during the Stage of Work to which it relates.
- (c) The objective of the CTMP is to avoid, remedy or mitigate, as far as practicable, adverse construction traffic effects. To achieve this objective, the CTMP shall include:
  - (i) methods to manage the effects of temporary traffic management activities on traffic <u>and</u> <u>minimise delays to road users during peak traffic periods, and particularly public transport</u> <u>at all times, especially bus travel times;</u>
  - (ii) measures to ensure the safety of all transport users;
  - (iii) the estimated numbers, frequencies, routes and timing of traffic movements, including any specific non-working or non-movement hours to manage vehicular and pedestrian traffic near <u>open spaces and</u> schools or to manage traffic congestion;
  - (iv) site access routes and access points for heavy vehicles, the size and location of parking areas for plant, construction vehicles and the vehicles of workers and visitors;
  - identification of detour routes and other methods to ensure the safe management and maintenance of traffic flows, including pedestrians and cyclists, on existing roads, with road closures to be carried out at times of lowest traffic;
  - (vi) <u>methods to maintain access, turnaround locations and set down areas for bus</u> routes (including school buses);

Page 11 of 32

- (vii) methods to maintain <u>public and private</u> vehicle access to property and/or private roads where practicable,or to provide alternative access arrangements when it will not be;
- (viii) the management approach to loads on heavy vehicles, including covering loads of fine material, the use of wheel-wash facilities at site exit points and the timely removal of any material deposited or spilled on public roads; and
- (ix) methods that will be undertaken to communicate traffic management measures to affected road users (e.g. residents/public/stakeholders/emergency services).in addition to the consultation requirements set out in Condition 19.
- (d) Auditing, monitoring and reporting requirements relating to traffic management activities shall beundertaken in accordance with the Waka Kotahi Code of Practice for Temporary Traffic Management.

(c) Any CTMP prepared for a Stage of Work shall be submitted to Council for information ten working days prior to the Start of Construction for a Stage of Work.

#### 23. Construction Noise Standards

(a) Construction noise shall be measured and assessed in accordance with NZS6803:1999 Acoustics – Construction Noise and shall comply with the noise standards set out in the following table as far as practicable:

Day of week	Time period	LAeq(15min)	LAFmax	
	Occupied activity sensitiv	ve to noise		
Weekday	0630h - 0730h	55 dB	75 dB	
	0730h - 1800h	70 dB	85 dB	
	1800h - 2000h	65 dB	80 dB	
	2000h - 0630h	45 dB	75 dB	
Saturday	0630h - 0730h	55 dB	75 dB	
	0730h - 1800h	70 dB	85 dB	
	1800h - 2000h	45 dB	75 dB	
	2000h - 0630h	45 dB	75 dB	
Sunday and Public	0630h - 0730h	45 dB	75 dB	
Holidays	0730h - 1800h	55 dB	85 dB	
	1800h - 2000h	45 dB	75 dB	
	2000h - 0630h	45 dB	75 dB	
Other occupied buildings				
All	0730h – 1800h	70 dB		
	1800h – 0730h	75 dB		

#### Table 19 23.1: Construction noise standards

Where compliance with the noise standards set out in the Table  $\frac{19}{23}$ .1 above is not practicable, and unless otherwise provided for in the CNVMP, then the methodology in Condition  $\frac{22}{26}$  shall apply.

# 24. Construction Vibration Standards

(a) Construction vibration shall be measured in accordance with ISO 4866:2010 Mechanical vibration and shock – Vibration of fixed structures – Guidelines for the measurement of vibrations and evaluation of their effects on structures and shall comply with the vibration standards set out in thefollowing table as far as practicable.

Receiver	Details	Category A <u>*</u>	Category B <u>**</u>
Occupied Activities sensitive to noise	Night-time 2000h - 0630h	0.3mm/s ppv	2mm/s ppv
	Daytime 0630h - 2000h	2mm/s ppv	5mm/s ppv
Other occupied buildings	Daytime 0630h - 2000h	2mm/s ppv	5mm/s ppv
All other buildings	At all other times	Tables 1 and 3 of 3:1999	DIN4150-

#### Table 20-24.1 Construction vibration criteria

\*Category A criteria adopted from Rule E25.6.30.1 of the AUP

\*\*Category B criteria are based on DIN 4150-3:1999 building damage criteria for daytime

(b) Where compliance with the vibration standards set out in Table <u>20 24</u>.1 above is not practicable, and unless otherwise provided for in the CNVMP-as required by Condition <u>21(c)(x)</u>, then the methodology in Condition <u>22 26</u> shall apply.

# 25. Construction Noise and Vibration Management Plan (CNVMP)

- (a) A CNVMP shall be prepared prior to the Start of Construction for a Stage of Work.
- (b) A CNVMP shall be implemented during the Stage of Work to which it relates.
- (c) The objective of the CNVMP is to provide a framework for the development and implementation of the Best Practicable Option for the management of preventing or minimising construction noise and vibration effects to achieve the construction noise and vibration standards set out in Conditions 19 23 and 20 24 to the extent practicable. To achieve this objective, the CNVMP shall be prepared in accordance with Annex E2 of the New Zealand Standard NZS6803:1999 'Acoustics Construction Noise' (NZS6803:1999) and shall as a minimum, address the following:
  - (i) description of the works and anticipated equipment/processes;
  - (ii) hours of operation, including times and days when construction activities would occur;
  - (iii) the construction noise and vibration standards for the project;
  - (iv) identification of receivers where noise and vibration standards apply;
  - (v) <u>a hierarchy of management and mitigation options, including prioritisng the management of construction activities to avoid night works and other sensitive times; and-</u>
  - (vi) identification of the Best Practicable Option;
  - (vii) methods and frequency for monitoring and reporting on construction noise and vibration;
  - (viii) procedures for communication and engagement with nearby residents and stakeholders, including notification of proposed construction activities, the period of construction activities, and management of noise and vibration complaints;
  - (ix) contact details of the project Liaison Person;
  - (x) procedures for the regular training of the operators of construction equipment to minimise noise and vibration as well as expected construction site behaviours for all workers;
  - (xi) identification of areas where compliance with the noise (Condition <u>1923</u>) and/or vibration standards (Condition <u>20-24</u> Category A or Category B) will not be practicable and the specific management controls to be implemented <u>where the methodology in Condition 26</u> <u>does not apply</u> and consultation requirements with owners and occupiers of affected sites;

Page 13 of 32

- (xii) procedures and requirements for the preparation of a Schedule to the CNVMP (Schedule) for those areas where compliance with the noise (Condition 19-23) and/or vibration standards(Condition 20 24 Category B) will not be practicable and where sufficient-information is not available at the time of the CNVMP to determine the area specific-management controls (Condition 18 (c)(x));
- (xiii) procedures for:
  - A. communicating with affected receivers, where measured or predicted vibration from construction activities exceeds the <u>Category A</u> vibration criteria of Condition <del>20</del> <u>24</u>; and
  - B. assessing, mitigating and monitoring vibration where measured or predicted vibration from construction activities exceeds the Category B <u>A</u> vibration criteria of Condition 29 <u>24</u>, including the requirement to undertake building condition surveys before and after works to determine whether any damage has occurred as a result of construction vibration; and
- (xiv) requirements for review and update of the CNVMP.

# 26. Schedule to a CNVMP

- (a) Unless otherwise provided for in a CNVMP, a <u>A</u> Schedule to the CNVMP (Schedule) shall be prepared in consultation with the owners and occupiers of sites subject to the Schedule, when:
  - (i) construction noise is either predicted or measured to exceed the noise standards in Condition 19, except where the exceedance of the L<sub>Aeq</sub> criteria is no greater than 5 decibelsand does not exceed:
    - A. 0630 2000: 2 period of up to 2 consecutive weeks in any 2 months; or
    - B. 2000 0630: 1 period of up to 2 consecutive nights in any 10 days;
  - (ii) construction vibration is either predicted or measured to exceed the Category B standard at the receivers in Condition <u>20-24</u>.
- (b) The objective of the Schedule is to set out the Best Practicable Option <u>measures</u> for the management of <u>preventing or minimising</u> noise and/or vibration effects for the duration of the construction activity to which <u>it relates</u> beyond those measures set out in the CNVMP. The Schedule shall <u>as a minimum set out</u> include details such as:
  - (i) construction activity location, start and finish times;
  - (ii) the nearest neighbours to the construction activity;
  - (iii) the predicted noise and/or vibration level for all receivers where the levels are predicted or measured to exceed the applicable standards in Conditions 19-23 and 20 24 and the duration of the exceedance;
  - (iv) the proposed mitigation <u>options that have been selected</u>, and the options that have been <u>discounted as being impracticable and the reasons why:</u>
  - (v) the proposed communication with neighbours documentation of the consultation undertaken with owners and occupiers of sites subject to the Schedule, and how consultation has and has not been taken into account. The consultation shall be in addition to the requirements set out in Condition 19; and
  - (vi) location, times and types of monitoring.
- (c) When construction vibration from a construction activity is either predicted or measured to exceed the Category B standard at the receivers in Condition 24, the construction activity shall not commence until a Suitably Qualified and Experienced Person has undertaken a building condition survey (provided the owner and/or occupier has agreed to such survey). The building condition survey shall as a minimum include, but not be limited to, the following:
  - (i) <u>determination of building classification: commercial, industrial, residential or a historic or</u> <u>sensitive structure;</u>
  - (ii) determination of building specific vibration damage risk thresholds; and
  - (iii) recording (including photographs) the major features of the buildings, including location and associated built heritage structures if within a historic heritage site identified in Condition 28(e)(x), type, construction (including foundation type), age and present condition, including existing levels of any aesthetic damage or structural damage.
- (d) The building condition survey and specific Best Practicable Option measures to prevent and minimise vibration effects for the duration of the construction activity to which it relates beyond those measures set

out in the CNVMP shall be added as a Schedule. The Schedule shall be prepared in consultation with the owners and occupiers of buildings subject to the Schedule, and as a minimum, contain the information set out in (b) above and the findings of the building pre-condition survey.

- (e) Vibration monitoring shall be undertaken and continue throughout the construction activity covered by the Schedule. Following completion of the activity, a building condition survey shall be undertaken to determine if any damage has occurred as a result of construction vibration, and any such damage shall be repaired by the Requiring Authority
- (f) The Schedule shall be submitted to the Manager Council for certification at least 5 working days, except in unforeseen circumstances, in advance of Construction Works that are covered by the scope of the Schedule and shall form part of the CNVMP.
- (g) Where material changes are made to a certified Schedule, the Requiring Authority shall consult the owners and/or occupiers of sites and buildings subject to the Schedule prior to submitting the amended Schedule to the Manager for certification in accordance with (f) above. The amended Schedule shall document the consultation undertaken with those owners and occupiers, and how consultation outcomes have and have not been taken into account.

# 27. Historic Heritage Outcomes

- (a) <u>The Requiring Authority shall design and implement the construction, operation and maintenance of the</u> <u>Project to achieve the following historic heritage outcomes:</u>
  - (i) <u>To deliver positive historic heritage opportunities and outcomes.</u>
  - (ii) To avoid as far as practicable, adverse effects on historic heritage places.
  - (iii) <u>Where avoidance of adverse effects cannot be achieved; remedy or mitigate all adverse effects</u> on historic heritage places as far as practicable.
- (b) <u>To achieve the outcomes listed in (a) above, the Requiring Authority shall engage a suitably qualified and experienced person or persons (the nominated heritage specialist(s)) to supervise Construction Works affecting historic heritage places, and these details shall be provided to the Manager (in consultation with the Manager: Heritage Unit) prior to Construction Works commencing.</u>

# 28. <u>Historic</u> Heritage and Archaeology Management Plan (HAHMP)

- (a) A HAHMP shall be prepared by the nominated heritage specialist(s) in consultation with Council, and HNZPT and in engagement with Mana Whenua prior to the Start of Construction for a Stage of Work and provided to the Manager (in consultation with the Manager: Heritage Unit) for certification.
- (b) The objective of the HA<u>H</u>MP is to protect historic heritage and to remedy and mitigate any residualeffects as far as practicable set out methods and procedures to achieve the historic heritage outcomes listed in Condition 27(a) above.
- (c) The HHMP shall be prepared with up-to-date information. This additional information shall be provided to council prior to the lodgment of the HHMP to streamline the certification process. This includes, but not limited to:
  - (i) Any archaeological assessments, heritage impact or cultural assessments, granted authorities, final archaeological reports and updated site record forms (CHI and New Zealand Archaeological Association ArchSite) prepared/submitted since time of the granting of any designation;
  - (ii) Additional areas of survey and investigation undertaken as part of the project; and
  - (iii) Further assessment and field survey of historic heritage by the nominated heritage specialist(s) which include (but are not limited to) the following:
    - A. Definition of the extent of the site of the Runciman homestead and farm buildings (NZAA R12/1131, CHI 22177) using non-invasive techniques or exploratory investigation
    - B. Historic tauranga waka site (NZAA R12/1131, 22177)
    - C. Ngākōroa Stream bridge site (NZAA R12/1171, CHI 23172)
    - D. Commissariat redoubt and wharf site, including related features including beyond the defensive perimeter (NZAA R12/756, CHI 319, 14072, AUPOIP UID 2173)

- E. Norrie Road Hingaia Stream bridge site (NZAA R12/1152, CHI 23078)
- F. Drury Post Office store, bakehouse and residence sites (NZAA R12/1143, CHI 23071; NZAA R12/1149, CHI 23075)
- G. Commercial buildings site/s, 236 Great South Road (no site number/s)
- H. St John's Church and graveyard (NZAA R12/1129, CHI 2458, HNZPT list 2596, AUPOIP UID 707)
- I. Aroha Cottage/paymaster's house (CHI 2455, HNZPT list 692, AUPOIP UID 704)
- J. Former Drury creamery and casein factory (CHI 15102)
- K. Former railway worker's residence (CHI 22288)

(iv) If removal of the former Drury creamery and casein factory building cannot be avoided as part of the detailed design of the Project, then:

- <u>A.</u> In the first instance, options for relocation of parts or all of the building within the local area shall <u>be investigated</u>
- B. If relocation options can be shown to have been exhausted, the building shall be demolished, subject to archaeological deconstruction by a suitably qualified and experienced buildings archaeologist (including salvaging historic materials in reusable condition where possible) and recorded in accordance with Level I of *HNZPT Archaeological Guidelines Series No. 1 (AGS 1)*: *Investigation and recording of buildings and standing structures* (November 2018), or any subsequent version
- C. The Manager and the Manager: Heritage Unit shall be advised in writing at least 10 working days prior to the relocation or demolition of the building with accompanying records demonstrating compliance with A. and B. above and Condition 28(e)(vii).
- (d) The HHMP shall be consistent with all relevant statutory requirements, including the conditions of any Archaeological Authority granted by HNZPT for the Project.
- (e) To achieve the objective <u>stated in (b) above</u>, the HA<u>H</u>MP shall <u>as a minimum</u> identify <u>and</u> <u>include</u>:
  - (i) any adverse direct and indirect effects on historic heritage sites and measures to appropriately avoid, remedy or mitigate any such effects, including a tabulated summary of these effects and measures;
  - (ii) methods for the identification and assessment of potential built <u>historic</u> heritage and archaeological sites <u>places</u> within the Designation to inform detailed design;
  - (iii) known <u>historic</u> heritage places and <u>archaeological sites and</u> potential archaeological sites within the Designation, including identifying any archaeological sites for which an Archaeological Authority under the HNZPTA will be sought or has been granted;
  - (iv) any unrecorded archaeological sites or post-1900 heritage sites within the Designation, which shall also be documented and recorded;
  - (v) roles, responsibilities and contact details of Project personnel, <u>Council and NZHPT</u> <u>representatives</u>, Mana Whenua representatives, and relevant agencies involved with heritage and archaeological matters including surveys, monitoring of <del>Project</del> <u>Construction</u> <u>wW</u>orks, compliance with AUP accidental discovery rule, and monitoring of conditions;
  - (vi) specific areas to be investigated, monitored and recorded to the extent these are directly affected by the Project. This shall include non-invasive techniques or exploratory investigation to clarify the extent of the Runciman's Homestead site (NZAA R12/1131);
  - (vii) the proposed methodology for investigating and recording post-1900 <u>historic</u> heritage <u>sites places</u> (including buildings) that need to be <u>destroyed</u>, demolished or relocated, including details of their condition, measures to mitigate any adverse effects and timeframe for implementing the proposed methodology, in accordance with the:
    - <u>A.</u> International Council on Monuments and Sites New Zealand Charter 2010 or any subsequent version; and
    - <u>B.</u> HNZPT <u>Archaeological <del>g</del></del>Guidelines Series No. 1 (AGS 1A)</u>: Investigation and <u>R</u>recording of <u>B</u>buildings and <u>S</u>standing <u>S</u>structures (4 July 2014 <u>November 2018</u>), or any subsequent version. This shall include a built heritage assessment of:
      - A. the former Drury Creamery and Casein Factory (12 Norrie Road, CHI site 15102); and

Page 16 of 32

B. the former railway worker's residence (18 Waihoehoe Road, CHI site 22288);

- (viii) methods to acknowledge cultural values identified through Condition 8 where archaeological sites also involve Ngā ngā Taonga taonga Tuku tuku Iho iho no ngā tūpuna (treasures handed down by ourancestors) and where feasible and practicable to do so;
- (ix) methods for protecting avoiding, remedying or minimising mitigating adverse effects on historic heritage places and archaeological sites within the Designation identified as part of the detailed design of the Project and during Project Construction Works as far as practicable<sub>r</sub>. These shall include, but are not limited to:
  - <u>A.</u> (for example security fencing <u>or hoardings</u> around <u>historic</u> heritage and <u>archaeological sites places</u> to protect them from damage during construction <u>or</u> <u>unauthorised access</u>);
  - <u>B.</u> using geotextile fabric and aggregate in construction compound areas not being earthworked, <u>and removal and reinstatement upon completing Construction Works;</u>
  - <u>C.</u> <u>using construction methods that minimise vibration or other potentially adverse</u> <u>effects; and</u>
  - D. methods to recover or record any submerged artefacts or structural remains on the bed of the Ngākōroa Stream in the vicinity of the historic tauranga waka site; Ngākōroa Stream bridge site, or the sites of the Commissariat/Drury/Runciman wharves; and the bed of the Hingaia Stream at the Hingaia Stream bridge site.
- (x) in addition to complying with Condition 26 and (ix)C. above, methods to protect\_avoid\_or minimise\_damage\_adverse physical effects (including, but not limited to structural or other damage, cracking, slumping, subsidence, collapse or breakage) to the Aroha Cottage/paymaster's house (CHI 2455, HNZPT list 692, AUPOIP UID 704) and St Johns Anglican Church and Cemetery graveyard(NZAA R12/1129, CHI 2458, HNZPT list 2596, AUP Scheduled Site UID 707) during Construction Project Works as far as practicable based on pre\_construction advisce from a specialist heritage conservator; and-
- (xi) training requirements and inductions for contractors and subcontractors on <u>historic</u> heritage and archaeological sites <u>places</u> within the Designation, methods and procedures in the HHMP, and legal obligations relating to accidental discoveries, <u>the AUP Accidental Discovery Rule</u> (E11.6.1) and accidental discovery protocols in Condition 29 below. The training shall be undertaken prior to the Start of Construction, under the guidance of <u>a Suitably Qualified and Experienced Person</u> the nominated heritage specialist(s) and Mana Whenua representatives (to the extent the training relates to cultural values identified under Condition 8).
- (xii) measures to mitigate adverse effects on historic heritage sites that achieve positive historic heritage outcomes. Measures may include, but not be limited to: increased public awareness and amenity of historic heritage sites and places, interpretation, repatriation, donation of historic heritage material to suitable repositories, publication of heritage stories, and active conservation/restoration of heritage features;
- (xiii) definitions of terms used to identify and assess historic heritage places and alignment with relevant statutory definitions as far as practicable;
- (xiv) reporting requirements for historic heritage places during and after the completion of Construction Works and at the completion of projects works, including a plan for dissemination of reports resulting from these requirements; and
- (xv) measures for the interim stabilisation/conservation (where necessary), storage and curation of objects and artefacts (including taonga tūturu) and any other physical or documentary material that forms part of the wider historic heritage places archive
- (e) The council and descendants of the individuals interred (where applicable) shall be advised in writing at least 10 working days prior to removal or relocation of grave markers or building fabric from the St John's Anglican Church and graveyard site if this is required to achieve compliance with Condition 28(e)(x).
- (f) Any material changes made to the HHMP either prior to or during Construction Works shall be prepared by the nominated heritage specialist(s) and submitted to the Manager (in consultation with the Manager: Heritage Unit) for certification.

#### Advice Notes:

The requirements for accidental discoveries of heritage items are set out in Rule E11.6.1 of the AUP and in the Waka Kotahi Minimum Standard P45 Accidental Archaeological Discovery Specification, or any subsequent version.

- The council acknowledges that the HHMP is intended to provide flexibility both for the Requiring Authority and the council for the management of historic heritage places. Accordingly, the HHMP may need to be reviewed over time. Any reviews should be in accordance with the stated objectives of the HHMP and limited to the scope of this Designation.
- 2. Certification of the HHMP by the council relates only to those aspects of the management plan that are relevant under the Resource Management Act 1991. The certification does not amount to an approval or acceptance of suitability by the council of any elements of the management plan that relate to other legislation, for example, but not limited to, the HNZPTA.
- 3. <u>The historic heritage places archive consists of the records and finds made during Construction</u> Works, including written or drawn documentation, digital files, and artefacts and materials such as taonga tūturu.

# 29. <u>Accidental discovery during construction works and historic heritage documenting requirements</u> (including post-construction)

- (a) Prior to the start of Construction for a Stage of Works, the Requiring Authority shall prepare an Accidental Discovery Protocol for any accidental historic heritage discoveries which occur during Construction Works. The protocol:
  - (i) Shall be consistent with the Waka Kotahi NZ Transport Agency Minimum Standard P45 Accidental Archaeological Discovery Specification, or any subsequent version and the Auckland Unitary Plan Accidental Discovery Rule (E11 Land disturbance regional – E11.6.1) or any amended version of this rule;
  - (ii) Shall be prepared in engagement with Mana Whenua and consultation with Auckland Council and HNZPT and modified as necessary to reflect the site-specific project detail. The Requiring Authority shall undertake engagement and consultation for a period of not less than 30 days; and
  - (iii) Shall be implemented for the duration of Construction Works.
- (b) Electronic copies of all historic heritage reports relating to historic heritage investigations (evaluation, excavation and monitoring etc.), including interim reports, shall be submitted to the Manager (in consultation with the Manager: Heritage Unit) within 12 months of being produced.
- (c) The nominated heritage specialist(s) shall record and log any heritage discovery and on-going compliance with the conditions of this Designation. This log shall be provided to the Manager: Compliance Monitoring (in consultation with the Manager: Heritage Unit) guarterly.
- (d) In the event that any unrecorded historic heritage sites are exposed as a result of the work, these shall be recorded and documented by a suitably qualified and experienced person for inclusion in the CHI. The information and documentation shall be forwarded to the Manager: Heritage Unit (heritageconsents@aucklandcouncil.govt.nz) or other address nominated by the Manager: Heritage within twelve months of the works being completed on site.
- (e) Within 12 months of Construction Works being completed, the nominated heritage specialist(s) shall prepare and submit a report to the Manager (in consultation with the Manager: Heritage Unit) which includes the log required by (c) above and certify that all Construction Works have been completed in accordance with the Conditions of this Designation.

# 30. Pre-Construction Wetland Bird Survey

- (a) Prior to the Start of Construction for a Stage of Work within 500m of the Ngakoroa Ngākōroa Stream Wetlands, a survey and assessment of Threatened or At-Risk wetland birds and their habitat in thearea shown in Schedule-2 <u>3</u> shall be undertaken by a Suitably Qualified and Experienced Person.
- (b) The purpose of the survey and assessment is to:
  - (i) confirm the ecological value of the Ngakoroa Ngākōroa Stream Wetlands for Threatened or At-Risk wetland birds; and
  - (ii) confirm whether the project will or may have a moderate or greater level of ecological effect on Threatened or At-Risk wetland birds and their habitat prior to implementation of impact management measures, as determined in accordance with the EIANZ Guidelinesfor Use in Page 18 of 32

New Zealand: Terrestrial and Freshwater Ecosystems (May 2018) or subsequent revision.

(c) If the wetland bird survey in (a) above confirms that the project will or may have a moderate or greater level of ecological effect on Threatened or At-Risk wetland birds without impact management, then Condition <del>25</del> <u>31</u> applies.

#### 31. Bird Management Plan (BMP)

- (a) If required under Condition 24 <u>30</u>, prior to the start of construction for a Stage of Work within 500m of the Ngakoroa Stream Wetlands, a BMP shall be prepared and implemented.
- (b) The objective of the BMP is to avoid and/or minimise impacts of construction activities on Threatened or At-Risk wetland birds in the Ngakoroa Ngākōroa Stream Wetlands. The BMP shall set out themethods that will be used to achieve this objective. These methods may include:
  - (i) commencing Construction Works outside of the wetland bird breeding season (September to February) where practicable, in order to discourage bird nesting in the construction areas within the designation;
  - (ii) a nesting bird survey of Threatened or At-Risk wetland birds undertaken by a Suitably Qualified and Experienced Person. This should occur prior to any Construction Works taking place within a 50m radius of the Ngakoroa Ngākōroa Stream Wetlands (including establishment of construction areas adjacent to the Ngakoroa Ngākōroa Stream Wetlands). Surveys should be repeated at the beginning of each wetland bird breeding season and following periods of construction inactivity;
  - (iii) protection and buffer measures if nesting Threatened or At-Risk Wetland birds are identified within 50m of any construction area (including laydown areas). This could include:
    - A. a 20 m buffer area around the nest location and retaining vegetation. The buffer areas should be demarcated where necessary to protect birds from encroachment. This might include the use of marker poles, tape and signage;
    - B. monitoring of the nesting Threatened or At-Risk wetland birds by a Suitably Qualified and Experienced Person. Construction works within the 20m nesting buffer areas should not occur until the Threatened or At-Risk wetland birds have fledged from the nest location (approximately 30 days from egg laying to fledging) as confirmed by a Suitably Qualified and Experienced Person; and
    - C. minimising the disturbance from the works if construction works are required within 50 m of a nest, as advised by a Suitably Qualified and Experienced Person;
  - (iv) a 10m setback where practicable, between the edge of the <u>Ngakoroa Ngākōroa</u> Stream Wetlands and the construction area (along the edge of the stockpile/laydown area). This could be achievedby retaining existing vegetation or by planting unvegetated areas with native coastal forest/riparian/wetland species (as appropriate). Marker poles, tape and signage could also be used to clearly delineate the wetland area to prevent encroachment; and
  - (v) minimising light spill from construction areas into the Ngakoroa Ngākōroa Stream Wetlands.
- (c) The BMP shall be consistent with any ecological management measures to be undertaken incompliance with conditions of any resource consents granted for the project.

#### Advice Note:

Depending on the potential effects of the project, the resource consents for the project may include the following monitoring and management plans:

- (a) Stream and/or wetland restoration plans;
- (b) Vegetation restoration plans; and
- (c) Fauna management plans (e.g. herpetofauna, bats).

#### 32. Tree Management Plan

(a) Prior to the Start of Construction for a Stage of Work, a Tree Management Plan shall be prepared in

Page **19** of **3**2

#### consultation with the Parks Planning Team Leader.

- (b) The objective of the Tree Management Plan is to manage effects of construction activities on trees identified in Schedule 3 <u>4.</u>
- (c) The Tree Management Plan shall:
  - (i) confirm that the trees listed in Schedule 3 4 still exist; and
  - demonstrate how the design and location of project works has avoided, remedied or mitigated any effects on any tree listed in Schedule 3 <u>4</u>. This may include:
    - A. planting to replace trees that require removal (with reference to the ULDMP planting design details in Condition 11);
    - B. tree protection zones and tree protection measures such as protective fencing, ground protection and physical protection of roots, trunks and branches; and
    - C. methods for work within the rootzone of trees that are to be retained in line with accepted arboricultural standards.
  - (iii) demonstrate how the tree management measures (outlined in A C above) are consistent with conditions of any resource consents granted for the project in relation to managing construction effects on trees.

#### 33. Network Utility Management Plan (NUMP)

- (a) A NUMP shall be prepared prior to the Start of Construction for a Stage of Work.
- (b) The objective of the NUMP is to set out a framework for protecting, relocating and working inproximity to existing network utilities. The NUMP shall include methods to:
  - (iii) provide access for maintenance at all reasonable times, or emergency works at all times during construction activities;
  - (iv) manage the effects of dust and any other material potentially resulting from construction activities and able to cause material damage, beyond normal wear and tear to overhead transmission lines in the project area; and
  - (v) demonstrate compliance with relevant standards and Codes of Practice including, where relevant, the NZECP 34:2001 New Zealand Electrical Code of Practice for Electrical Safe Distances 2001; and AS/NZS 4853:2012 Electrical hazards on Metallic Pipelines.
- (c) The NUMP shall be prepared in consultation with the relevant Network Utility Operator(s) who have existing assets that are directly affected by the project.
- (d) The NUMP shall describe how any comments from the Network Utility Operator in relation to itsassets have been addressed.
- (e) Any comments received from the Network Utility Operator shall be considered when finalising the NUMP.
- (f) Any amendments to the NUMP related to the assets of a Network Utility Operator shall be prepared in consultation with that asset owner.

# **Operational Conditions**

#### 34. Traffic Noise

For the purposes of Conditions 29-33 to 42 46:

- (a) Building-Modification Mitigation has the same meaning as in NZS 6806;
- (b) Detailed Mitigation Options means the fully detailed design of the Selected Mitigation Options, with all practical issues addressed;
- (c) Habitable Space has the same meaning as in NZS 6806;
- (d) Identified Noise Criteria Category means the Noise Criteria Category for a PPF identified in Schedule 4 <u>5</u>: Identified PPFs Noise Criteria Categories;
- (e) Mitigation has the same meaning as in NZS 6806:2010 Acoustics Road traffic noise New and altered roads;

Page 20 of 32

- (e) Noise Criteria Categories means the groups of preference for sound levels established in accordance with NZS 6806 when determining the Best Practicable Option for noise mitigation (i.e.Categories A, B and C);
- (f) NZS 6806 means New Zealand Standard NZS 6806:2010 Acoustics Road-traffic noise Newand altered roads;
- (g) P40 means Waka Kotahi NZTA P40:2014 Specification for noise mitigation;
- Protected Premises and Facilities (PPFs) means only the premises and facilities identified in Schedule 4: Identified PPFs Noise Criteria Categories;
- Selected Mitigation Options means the preferred mitigation option resulting from a Best Practicable Option assessment undertaken in accordance with NZS 6806; and
- (j) Structural Mitigation has the same meaning as in NZS 6806-; and
- (k) The design year means 2048
- 35. The Noise Criteria Categories identified in Schedule 4 <u>5</u>: Identified PPFs Noise Criteria Categories at each of the PPFs shall be achieved where <u>by adopting the Best pP</u>racticable <u>Option</u> and subject to Conditions <u>28</u> <u>34</u> to <u>42</u> <u>48</u>.

The Noise Criteria Categories do not need to be complied with at a PPF where:

- (a) the PPF no longer exists; or
- (b) <u>written</u> agreement of the landowner has been obtained confirming that the Noise Criteria Category does not need to be met.

Achievement of the Noise Criteria Categories for PPFs shall be by reference to a traffic forecast for a high growth scenario in a the design year at least 10 years after the programmed opening of the Project.

- 36. As part of the detailed design of the project, a Suitably Qualified and Experienced Person shall determine develop the Selected Mitigation Options for the PPFs identified on Schedule 4 5: Identified PPFs Noise Criteria Categories. The Best Practicable Option shall be determined from the Selected Mitigation Options, including noise barriers where practicable and low noise road surfaces on the carriageways of the Project, except where not practicable for engineering or safety reasons.
- **37.** Prior to construction of the Project, a Suitably Qualified and Experienced Person shall determine the Detailed Mitigation Options for the PPFs identified <u>ein</u> Schedule 4 <u>5</u>: Identified PPFs Noise Criteria Categories, taking into account the Selected Mitigation Options.
- 38. If the Detailed Mitigation Options it is not practicable to implement a particular Structural Mitigation measure included in the Selected Mitigation Options, a changed design can be included in the Detailed Mitigation Options if the changed design would result in the Identified Noise Criteria Category remaining the same or changing to a less stringent Category, e.g. from Category A to B or Category B to C, at any relevant PPF, a Suitably Qualified and Experienced Person shall provide confirmation certifies to the Manager that the Detailed Mitigation Option would be consistent with adopting the Best Practicable Option in accordance with NZS 6806 prior to implementation.
- 39. Prior to the Start of Construction for a Stage of Work, a Noise Mitigation Plan shall be prepared by a Suitably Qualified and Experienced Person written in accordance with Chapter 7 of P40 and shall be provided to the Manager for certification information.

The purpose of the Noise Mitigation Plan is to confirm that the Detailed Mitigation Options meet the requirements of Conditions 34 to 48. The Noise Mitigation Plan shall include confirmation that consultation has been undertaken with affected property owners for site specific design requirements and the implementation programme

- 40. The Detailed Mitigation Options shall be implemented prior to completion of construction of the project, with the exception of any low-noise road surfaces, which shall be implemented within twelve months of completion of construction and the Identified Noise Criteria Category at any relevant PPF shall remain the same prior to implementation.
- **41.** Prior to the Start of Construction, a Suitably Qualified and Experienced Person shall identify those PPFs which, following implementation of all the Detailed Mitigation Options, will not be Noise Criteria Categories

Page 21 of 32

A or B and where Building-Modification Mitigation might be required to achieve 40 dB L<sub>Aeq(24h)</sub> inside Habitable Spaces ('Category C Buildings').

If windows must be closed to achieve 40dB LAeq (24h), a mechanical ventilation system will be provided that:

- (a) For habitable rooms for a residential activity, achieve the following requirements:
  - (i) Provide mechanical ventilation to satisfy clause G4 of the New Zealand Building Code; and
  - (ii) Is adjustable by the occupant to control the ventilation rate in increments up to a high air flow setting that provides at least 6 air changes per hour; and
  - (iii) Provides relief for equivalent volumes of spill air; and
  - (iv)Provides cooling and heating that is controllable by the occupant and can maintain the inside temperature between 18°C and 25°C; and
  - (v) Does not generate more than 35dB LAeq(30s) when measured 1 metre away from any grille of diffuser.
- (b) For other spaces, is as determined by a suitably qualified and experienced person.
- **42.** Prior to the Start of Construction in the vicinity of each Category C Building, the Requiring Authority shall write to the owner of the Category C Building requesting entry to assess the noise reduction performance of the existing building envelope. If the building owner agrees to entry within three months of the date of the Requiring Authority's letter, the Requiring Authority shall instruct a Suitably Qualified and Experienced Person to visit the building and assess the noise reduction performance of the existing building envelope.
- **43.** For each Category C Building identified, the Requiring Authority is deemed to have complied with Condition <u>36 42</u> above if:
  - (a) the Requiring Authority's Suitably Qualified and Experienced Person has visited the building and assessed the noise reduction performance of the building envelope; or
  - (b) the building owner agreed to entry, but the Requiring Authority could not gain entry for some reason (such as entry denied by a tenant); or
  - (c) the building owner did not agree to entry within three months of the date of the Requiring Authority's letter sent in accordance with Condition 36 above (including where the owner did not respond within that period); or
  - (d) the building owner cannot, after reasonable enquiry, be found prior to completion of construction of the project.

If any of (b) to (d) above apply to a Category C Building, the Requiring Authority is not required to implement Building-Modification Mitigation to that building.

- 44. Subject to Condition <del>37</del> <u>43</u> above, within six months of the assessment undertaken in accordance withConditions <del>36</del> <u>42</u> and <del>37</del> <u>43</u> the Requiring Authority shall write to the owner of each Category C Building advising:
  - (a) if Building-Modification Mitigation is required to achieve 40 dB LAeq(24h) inside habitable spaces; and
  - (b) the options available for Building-Modification Mitigation to the building, if required; and
  - (c) that the owner has three months to decide whether to accept Building-Modification Mitigation to the building and to advise which option for Building-Modification Mitigation the owner prefers, if the Requiring Authority has advised that more than one option is available.
- **45.** Once an agreement on Building-Modification Mitigation is reached between the Requiring Authority and the owner of a Category C Building, the mitigation shall be implemented, including any third party authorisations required, in a reasonable and practical timeframe agreed between the Requiring Authority and the owner.
- **46.** Subject to Condition 37 <u>43</u>, where Building-Modification Mitigation is required, the Requiring Authority isdeemed to have complied with Condition <u>39 45</u> if:

Page 22 of 32

- (a) the Requiring Authority has completed Building Modification Mitigation to the building; or
- (b) an alternative agreement for mitigation is reached between the Requiring Authority and the building owner; or
- (c) the building owner did not accept the Requiring Authority's offer to implement Building-Modification Mitigation within three months of the date of the Requiring Authority's letter sent in accordance with Condition <del>37</del> <u>43</u> (including where the owner did not respond within that period); or
- (d) the building owner cannot, after reasonable enquiry, be found prior to completion of construction of the project.
- <u>47.</u> (a) Within twelve months of completion of construction of the Project, <u>the Requiring Authority shall</u> <u>prepare and provide to the Manager</u> a post construction review report written in\_accordance with, <u>taking into account</u> Chapter 8 of P40 Specification for Noise Mitigation 2014, shall be provided to the <u>Manager</u>, which demonstrates compliance with conditions 34-48. The report shall be prepared and certified by a Suitably Qualified and Experienced Person and shall include:
  - (i) <u>a description of, and the results from, a computer noise model of the Project as</u> <u>constructed; and</u>
  - (ii) results of field measurements undertaken in accordance with NZS 6806 at a minimum of six representative PPFs identified in Schedule 4 5 Identified PPFs Noise Criteria Categories to verify the computer noise model.
  - (b) If the reports concludes that the sound levels exceed the Identified Noise Criteria Category at any relevant PPF, the Requiring Authority must, in consultation with the owners and occupiers of sites subject to the exceedance, provide further noise mitigation to reduce noise levels to meet the Identified Noise Criteria Category (subject to reasonable access to allow any mitigation to be implemented), and the details of any mitigation shall be certified to the Manager.
- <u>48.</u> The Detailed Mitigation Options shall be maintained so they retain their noise reduction performance asfar as practicable.

Page 23 of 32

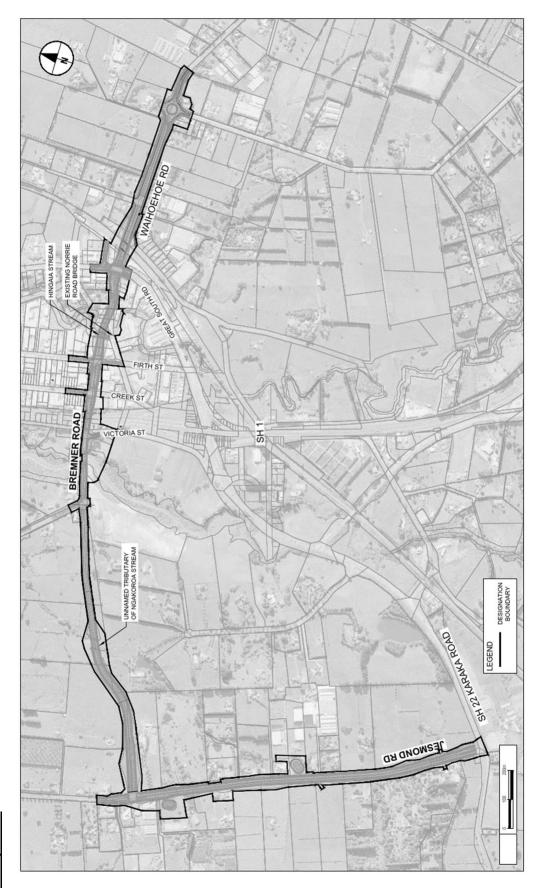
# Schedule 1: General Accordance Plans and Information

# **Project Description**

The proposed work is the construction, operation and maintenance of an arterial transport corridor in Drury from Jesmond Road (from State Highway 22) to Waihoehoe Road east of Fitzgerald Road including active transport facilities and associated infrastructure. The proposed work is shown in the following Concept Plan and includes:

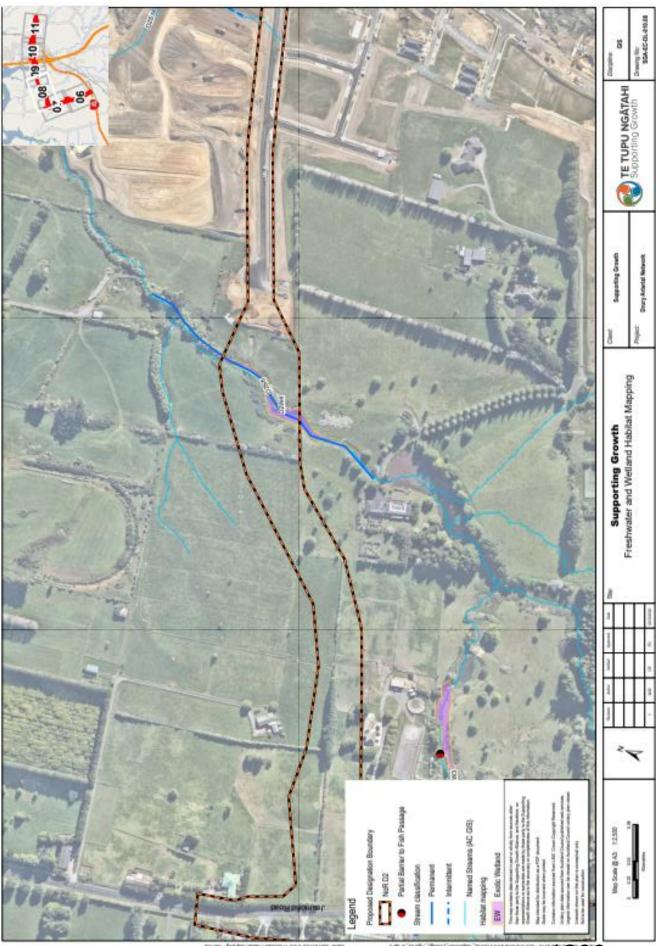
- a. An upgraded and new transport corridor with four lanes, including public transport and activetransport facilities;
- b. Associated works including intersections, bridges, embankments, retaining, culverts, stormwater management systems and realignment of Tui Street;
- c. Changes to local roads, where the proposed work intersects with local roads; and
- Construction activities, including vegetation removal, construction compounds, lay down areas, bridge works area, construction traffic management and the re-grade of driveways.

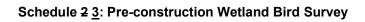
Page 24 of 32

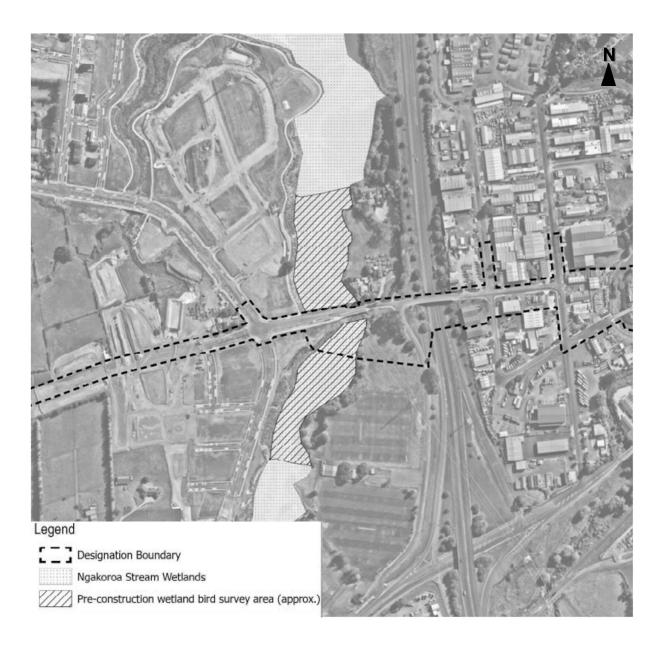


**Concept Plan** 










Page 21 of 32




				I creation (refer to Tree I oretion Blan)	Bassan for protoction in the AIIB
Tree Number	Tree or Group	Number of trees	Species List		(District Plan rules) as at January 2021 when the Notice of Requirement was
27	Hedge / shelter belt	undefined	Cryptomeria japonica	Within 201 Jesmond Road (Lot 1 DP 365133) adjoining the road corridor	Heritage
39	Tree group	თ	Platanus x hispanica 'Acerifolia'	Within the Bremner Road road corridor adjoining 132F Bremner Road (Lot 611 DP 528695), 132E Bremner Road (Lot 610 DP 528695).	Road
40	Tree group	ω	Pinus radiata	Within 20 Victoria Street (Part Allot 37 PSH OF Opaheke). Drury Sports Complex, on the corner of Bremner Road and Victoria Road	Open space
41	Tree group	a	Quercus palustris, Liquidambar styraciflua, Ligustrum lucidum, Fraxinus ornus	Within 20 Victoria Street (Part Allot 37 PSH OF Opaheke). Drury Sports Complex, adjacent to <del>Ngakoroa</del> <u>Ngākōroa</u> Stream.	Open space, Riparian
42	Tree group	ω	Quercus palustris, Liquidambar styraciflua, Populus yunnanensis	Within the Victoria Street Road corridor / Drury Sports Complex	Open space
43	Tree group	4	Quercus robur	Within the State Highway 1 road corridor	Road
44	Tree group	e	Melia azedarach, Podocarpus totara	Within the Creek Street road corridor adjacent to 11 Bremner Road (1/3 SH Lot 1 DP 144254, Factory 1 DP 144254)	Road
45	Tree group	N	Betula pendula	Within the Bremner Road road corridor adjacent to 69 Creek Street (Lot 1 DP 201670)	Road
46	Tree group	e	Salix fragilis, Populus alba	Within the Esplanade Reserve at 19 Norrie Road (Crown Land Survey Office Plan 200).	Open Space
48	Tree group	e	Salix alba, Populus yunnanensis	Within the Cameron Road paper road corridor adjoining 9 Cameron Place (Lot 2 DP 535409).	Road
49	Single Tree	<del></del>	Thuja occidentalis	Within the Cameron Road paper road corridor adjoining 9 Cameron Place (Lot 2 DP 535409).	Road
50	Single Tree	~	Picea sitchensis	Within 9 Cameron Place (Lot 2 DP 535409) adjoining the Norrie Road road corridor.	Heritage
51	Single Tree	<del></del>	Cryptomeria japonica	Within 9 Cameron Place (Lot 2 DP 535409) adjoining the Norrie Road road corridor.	Heritage
52	Tree group	3	Quercus robur	Within the Waihoehoe Road road corridor adjoining 236 Great South Road (Lot 1 DP 205378)	Road
150	Tree group	5	Washingtonia robusta	Within the road corridor adjoining 239-243 Great South Road (Lot 1 DEEDS Whau 72, Lot 5 DEEDS Whau 72)	Road

Schedule 3  $\underline{4}$ : Trees to be Included in the Tree Management Plan

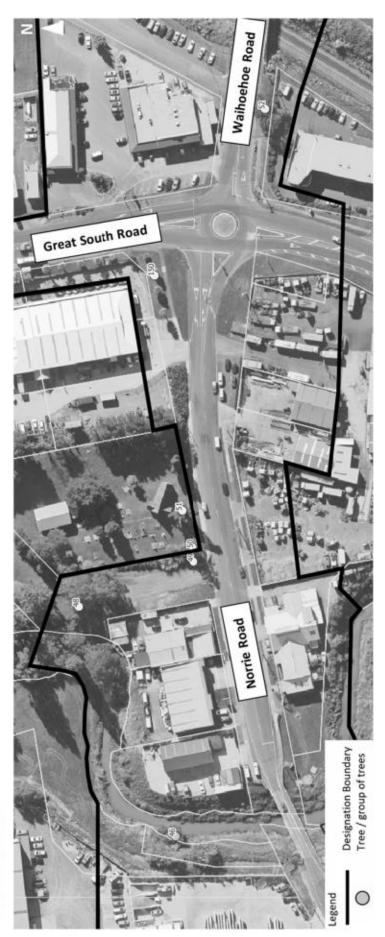
# Tree Location Plan 1











Address	New or Altered Road	Noise Criteria Category
1 Auranga Stage 2 Lot	New	A
2 Auranga Stage 2 Lot	New	A
3 Auranga Stage 2 Lot	New	A
4 Auranga Stage 2 Lot	New	A
5 Auranga Stage 2 Lot	New	A
6 Auranga Stage 2 Lot	New	в
7 Auranga Stage 2 Lot	New	Α
8 Auranga Stage 2 Lot	New	A
9 Auranga Stage 2 Lot	New	A
10 Auranga Stage 2 Lot	New	Α
11 Auranga Stage 2 Lot	New	A
12 Auranga Stage 2 Lot	New	A
13 Auranga Stage 2 Lot	New	A
31 Bremner Road	Altered	A
33 Bremner Road	Altered	A
37 Bremner Road	Altered	A
144 Bremner Road	Altered	A
38 Burberry Road	New	A
2 Cameron Place	Altered	A
4 Cameron Place	Altered	A
6 Cameron Place	Altered	A
8 Cameron Place	Altered	A
10 Cameron Place	Altered	A
12 Cameron Place	Altered	A
14 Cameron Place	Altered	A
3 Fitzgerald Road	Altered	A
5 Fitzgerald Road	Altered	A
7 Fitzgerald Road	Altered	Α
9 Fitzgerald Road (2 PPFs)	Altered	A
15 Fitzgerald Road	Altered	A
21 Fitzgerald Road	Altered	A
28 Fitzgerald Road	Altered	A
86 Fitzgerald Road	Altered	A
113 Fitzgerald Road	Altered	A
8 Flanagan Road	Altered	A
16 Flanagan Road	Altered	A
20 Flanagan Road	Altered	A

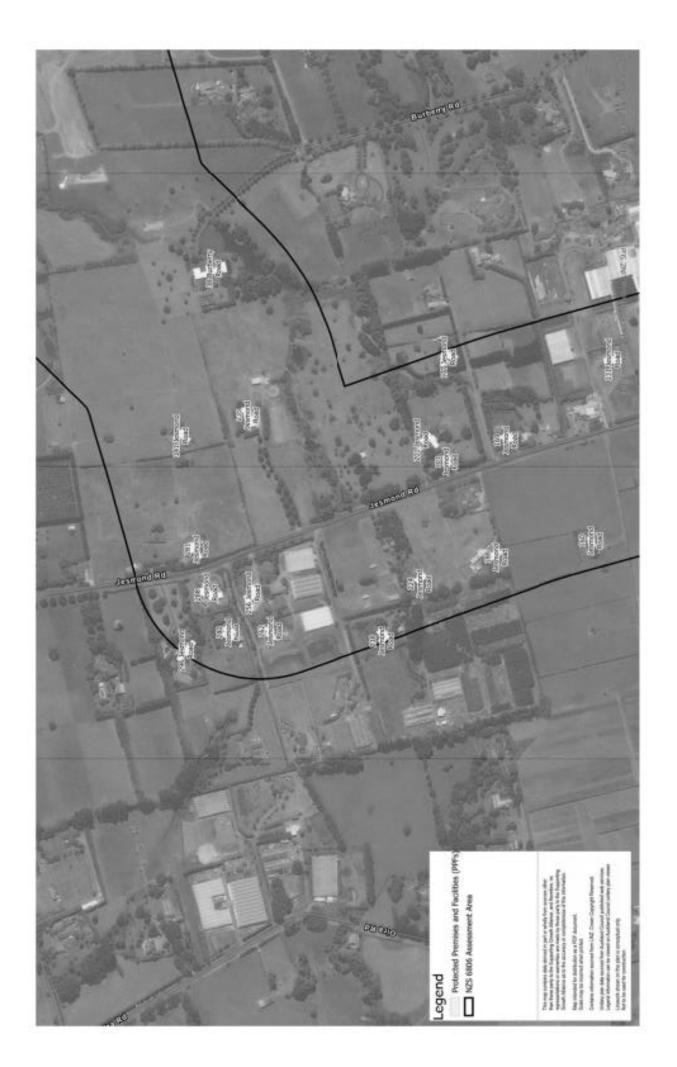
# Schedule 4-5: Identified PPFs Noise Criteria Categories

Address	New or Altered Road	Noise Criteria Category
22 Flanagan Road	Altered	A
24 Flanagan Road	Altered	A
28 Flanagan Road	Altered	A
32 Flanagan Road	Altered	A
36 Flanagan Road	Altered	A
41 Jesmond Road	Altered	A
64 Jesmond Road	Altered	A
84 Jesmond Road	Altered	A
85 Jesmond Road	Altered	A
119 Jesmond Road	Altered	A
121 Jesmond Road	Altered	A
125 Jesmond Road	Altered	A
131 Jesmond Road	Altered	A
160 Jesmond Road	Altered	A
169 Jesmond Road	Altered	A
177 Jesmond Road	Altered	A
188 Jesmond Road	Altered	A
201 Jesmond Road (2 PPFs)	Altered	A
224 Jesmond Road	Altered	A
235 Jesmond Road	New	В
238 Jesmond Road	Altered	A
256 Jesmond Road	Altered	A
262 Jesmond Road	Altered	A
280 Jesmond Road	Altered	A
281 Jesmond Road	Altered	A
288 Jesmond Road	Altered	A
296 Jesmond Road	Altered	A
341 Jesmond Road	New	A
160 Karaka Road	Altered	A
18 Kath Henry Lane	Altered	A
3 Tui Street	Altered	A
28 Waihoehoe Road	Altered	A
31 Waihoehoe Road	Altered	A
35 Walhoehoe Road	Altered	A
44 Waihoehoe Road	Altered	A
45 Waihoehoe Road	Altered	A
67 Walhoehoe Road	Altered	A
71 Waihoehoe Road	Altered	A

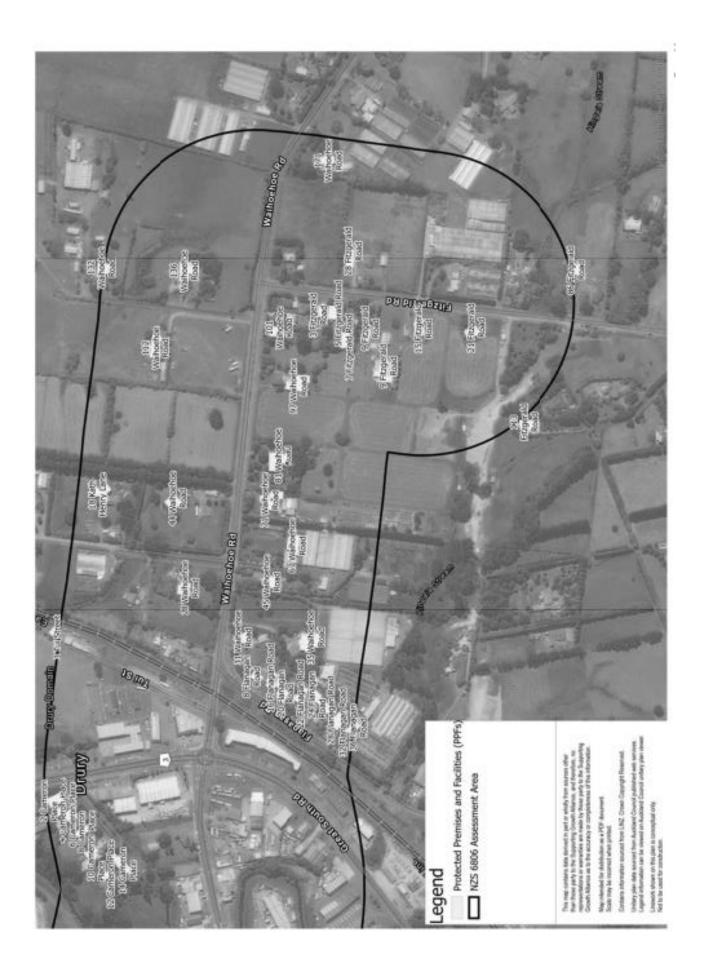
Address	New or Altered Road	Noise Criteria Category
81 Waihoehoe Road	Altered	A
97 Waihoehoe Road	Altered	Α
101 Waihoehoe Road	Altered	Α
112 Waihoehoe Road	Altered	A
132 Waihoehoe Road	Altered	Α
136 Waihoehoe Road	Altered	A
171 Waihoehoe Road	Altered	A











Proposed Conditions for the NoR D3 Designation

# Abbreviations and Definitions

Acronym/Term	Definition
Activity sensitive to noise	For the purpose of Condition 19, an activity sensitive to noise is any dwelling, visitor accommodation, boarding house, marae, papakāinga, integrated residential development, retirement village, supported residential care, care centre, lecture theatre in a tertiary education facility, classroom in an education facility and healthcare facility with an overnight stay facility.
AUP	Auckland Unitary Plan
ARI	Annual Recurrence Interval
Average increase in flood hazard	Flow depth times velocity.
BPO or Best Practicable Option	Has the same meaning as in section 2 of the RMA 1991.
СЕМР	Construction Environmental Management Plan
<u>Certification of</u> management plans	Confirmation from the Manager that a plan has been prepared in accordance with the condition to which it relates.
	A management plan shall be deemed certified:
	<ul> <li>(a) where the Requiring Authority has received written confirmation from Council that a management plan is certified; or</li> <li>(b) twenty working days from the submission of a management plan where no written confirmation of certification has been received.</li> </ul>
Certification of material changes to management plans	Confirmation from the Manager that a <del>plan or</del> material change to a plan has been prepared in accordance with the condition to which it relates.
plano	A management plan shall be deemed certified:
	<ul> <li>(a) where the Requiring Authority has received written confirmation from Council that a management plan is certified; or</li> <li>(b) five working days from the submission of a management plan where no written confirmation of certification has been received.</li> </ul>
	A material change to a management plan shall be deemed certified:
	<ul> <li>(a) where the Requiring Authority has received written confirmation from Council that the material change to the management plan is certified; or</li> </ul>
	<ul> <li>(b) ten working days from the submission of the material change to the management plan where no written confirmation of certification has been received.</li> </ul>
СНІ	Auckland Council Cultural Heritage Inventory
CNVMP	Construction Noise and Vibration Management Plan
CNVMP Schedule or Schedule	A schedule to the CNVMP
Completion of Construction	When construction of the project (or part of the project) is complete and it is available for use.

Construction Works	Activities undertaken to construct the project excluding Enabling Works.	
Council	Auckland Council	
CPTED	Crime prevention through environmental design	
СТМР	Construction Traffic Management Plan	
Effect	Has the same meaning as in section 3 of the RMA 1991	
Enabling works	<ul> <li>Includes, but is not limited to, the following and similar activities:</li> <li>geotechnical investigations (including trial embankments);</li> <li>archaeological site investigations;</li> <li>formation of access for geotechnical investigations;</li> <li>establishment of site yards, site entrances and fencing;</li> <li>constructing and sealing site access roads;</li> <li>demolition or removal of buildings and structures;</li> <li>relocation of services; and</li> <li>establishment of mitigation measures (such as erosion and sediment control measures, temporary noise walls, earth bunds and planting).</li> </ul>	
Flood prone area	A potential ponding area that relies on a single culvert for drainage and does not have an overland flow path.	
Habitable floor	Any room (floor) in an authorised building <u>existing at the start of detailed</u> <u>design for a Stage of Work which is</u> used for residential living activity, excluding a laundry, bathroom, toilet or any room used solely as an entrance hall, passageway or garage.	
Habitable floor level that has existing flooding	Where the flood level using the pre project model scenario is above the existing authorised the habitable floor level.	
HA <u>H</u> MP	Historic Heritage and Archaeology Management Plan	
Heavy Vehicle	A motor vehicle having a gross laden weight exceeding 3500 kg	
HNZPT	Heritage New Zealand Pouhere Taonga	
HNZPTA	Heritage New Zealand Pouhere Taonga Act 2014	
Manager	The Manager – Resource Consents of the Auckland Council, or authorised delegate.	
Maximum Probable Development	Design case for consideration of future flows allowing for development within a catchment that takes into account the maximum impervious surface limits of the current zone or, if the land is zoned Future Urban in the Auckland Unitary Plan, the probable level of development arising from zone changes.	
MID	Maintenance in Design	
Network Utility Operator	Has the same meaning as set out in section 166 of the RMA.	

NOR	Notice of Requirement
NUMP	Network Utilities Management Plan
NZAA	New Zealand Archaeological Association
Outline Plan	An outline plan prepared in accordance with section 176A of the RMA.
Project Liaison Person	The person or persons appointed for the duration of the project's Construction Works to be the main point of contact for persons wanting information about the project or affected by the Construction Works.
Pre-project development	Existing site condition prior to the project (including existing buildings and roadways).
Post-project development	Site condition after the project has been completed (including existing and new buildings and roadways).
Protected Premises and Facilities (PPF)	Protected Premises and Facilities as defined in New Zealand Standard NZS 6806:2010: Acoustics – Road-traffic noise – New and altered roads.
Requiring Authority	Has the same meaning as section 166 of the RMA and for this Designation is Auckland Transport (AT).
RMA	Resource Management Act (1991)
S <u>E</u> CMP	Stakeholder Engagement and Communications Management Plan
SID	Safety in Design
Stage of Work	Any physical works that require the development of an Outline Plan.
Start of Construction	The time when Construction Works (excluding Enabling Works) start.
Suitably Qualified and Experienced Person	A person (or persons) who can provide sufficient evidence to demonstrate their suitability and competence.
ULDMP	Urban and Landscape Design Management Plan

Page 3 of 32

## General Conditions

## 1. Activity in General Accordance with Plans and Information

- (a) Except as provided for in the conditions below, and subject to final design and Outline Plan(s), works within the designation shall be undertaken in general accordance with the Project Description and Concept Plan in Schedule 1.
- (b) Where there is inconsistency between:
  - (i) the Project Description and Concept Plan in Schedule 1 and the requirements of the following conditions, the conditions shall prevail; and
  - (ii) the Project Description and Concept Plan in Schedule 1, and the management plans under the conditions of the designation, the requirements of the management plans shall prevail.

## 2. Project Information

- (a) A project website, or equivalent virtual information source, shall be established <u>by the Requiring</u> <u>Authority</u> within 12 months of the date on which this designation is included in the AUP <u>and</u> <u>maintained for the duration of the Project</u>. The Project website or virtual information source shall <u>as</u> <u>a minimum</u> include, <u>but not be limited to, making</u> these conditions <u>and finalised management plans</u> <u>required by the conditions publicly available</u>; and <del>shall</del> provideing information on:
  - (i) the status of the project;
  - (ii) anticipated construction timeframes; and
  - (iii) contact details for enquiries and the relevant project Liaison Person.
- (b) At the start of detailed design for a Stage of Work, the project website or virtual information source shall be updated to provide information on the likely date for Start of Construction, and any staging of works.

## 3. Designation Review

- (a) As soon as practicable following <u>Within 6 months of</u> Completion of Construction the Requiring Authority shall:
  - (i) review the extent of the designation to identify any areas of designated land that it no longer requires for the on-going operation, maintenance or mitigation of effects of the project; and
  - (ii) give notice to Auckland Council in accordance with section 182 of the RMA for the removal of those parts of the designation identified above.

#### 4. Lapse

In accordance with section 184(1)(c) of the RMA, this designation shall lapse if not given effect to within 15 years from the date on which it is included in the AUP.

#### 5. Network Utility Operators (Section 176 Approval)

- (a) Prior to the start of Construction Works, Network Utility Operators with existing infrastructure located within the designation will not require written consent under section 176 of the RMA for the following activities:
  - (i) operation, maintenance and urgent repair works;
  - (ii) minor renewal works to existing network utilities necessary for the on-going provision or security of supply of network utility operations;
  - (iii) minor works such as new service connections; and
  - (iv) the upgrade and replacement of existing network utilities in the same location with the same or similar effects as the existing utility.
- (b) To the extent that a record of written approval is required for the activities listed above, this condition shall constitute written approval.

# Pre-construction Conditions

#### 6. Outline Plan(s)

- (a) An Outline Plan (or Plans) shall be prepared in accordance with section 176A of the RMA.
- (b) Outline Plans (or Plan) may be submitted in parts or in stages to address particular activities (e.g. design or construction aspects), or a Stage of Work of the project.
- (c) Outline Plans shall include any management plan or plans that are relevant to the management of Page 4 of 32

effects of those activities or Stage of Work, which may include:

- (i) Network Utilities Management Plan;
- (ii) Construction Noise and Vibration Management Plan;
- (iii) Urban and Landscape Design Management Plan; and
- (iv) <u>Historic</u> Heritage and Archaeology Management Plan;
- (vii) Construction Environmental Management Plan; and

(viii) Construction Traffic Management Plan.

# 7. Management Plans

- (a) Any management plan shall:
  - be prepared and implemented in accordance with the relevant management plan condition (refer to Conditions 8 to 23);
  - (ii) be prepared by a Suitably Qualified and Experienced Person(s);
  - (iii) include sufficient detail relating to the management of effects associated with the relevant activities and/or Stage of Work to which it relates;
  - (iv) summarise comments received from Mana Whenua and other stakeholders as required by the relevant management plan condition, along with a summary of where comments have:
    - A. been incorporated; and
    - B. where not incorporated, the reasons why;
  - (v) be submitted as part of an Outline Plan pursuant to s176A of the RMA, with the exception of SECMPs, CEMPs, CTMPs and CNVMP Schedules; and
  - (vi) once finalised, uploaded to the project website or equivalent virtual information source.
- (b) Any management plan developed in accordance with Condition 7(a) may:
  - be submitted in parts or in stages to address particular activities (e.g. design or construction aspects) a Stage of Work of the project, or to address specific activities authorised by the designation;
  - (ii) except for material changes, be amended to reflect any changes in design, construction methods or management of effects without further process; and
  - (iii) if there is a material change required to a management plan which has been submitted with an Outline Plan in accordance with Condition 6, the revised part of the plan shall be submitted to the Council as an update to the Outline Plan or for Certification as soon as practicable following identification of the need for a revision.
- (c) Any material changes to the SECMPs, CEMPs or CTMPs are to be submitted to the Council forinformation.

Advice Note: Material change will include amendment to any base information informing the management plan or any process, procedure or method of the management plan which has the potential to increase adverse effects on a particular value. For clarity changes to personnel and contact schedules do not constitute a material change.

# 8. Cultural Advisory Report

- (a) At least six (6) months prior to the start of detailed design for a Stage of Work, Mana Whenua shall be invited to prepare a Cultural Advisory Report for the project.
- (b) The objective of the Cultural Advisory Report is to assist in understanding and identifying Ngā ngā Taonga taonga Tuku tuku Iho iho no ngā tūpuna ('treasures handed down by our ancestors') affected by the project, to inform theirmanagement and protection. To achieve the objective, Requiring Authority shall invite Mana Whenua to prepare a Cultural Advisory Report that:
  - (i) identifies the cultural sites, landscapes and values that have the potential to be affected by the construction and operation of the project;
  - (ii) sets out the desired outcomes for management of potential effects on cultural sites, landscapes and values;
  - (iii) identifies traditional cultural practices within the area that may be impacted by the project;
  - (iv) identifies opportunities for restoration and enhancement of identified cultural sites, landscapes and values within the project area;
  - taking into account the outcomes of (i) to (iv) above, identify cultural matters and principles that should be considered in the development of the Urban and Landscape Design Management Plan and <u>Historic</u> Heritage and Archaeological Management Plan, and the Cultural Monitoring Plan referred to in Condition-16<u>17</u>; and

Page 5 of 32

- (vi) identifies and (if possible) nominates traditional names along the project alignment. Noting there may be formal statutory processes outside the project required in any decisionmaking.
- (c) The desired outcomes for management of potential effects on cultural sites, landscapes and values identified in the Cultural Advisory Report shall be discussed with Mana Whenua and those outcomes reflected in the relevant management plans where practicable.
- (d) Conditions 8(b) and 8(c) above will cease to apply if:
  - (i) Mana Whenua have been invited to prepare a Cultural Advisory Report by a date at least 6 months prior to start of Construction Works; and
  - (ii) Mana Whenua have not provided a Cultural Advisory Report within six months prior to start of Construction Works.

## 9. Urban and Landscape Design Management Plan (ULDMP)

- (a) A ULDMP shall be prepared prior to the Start of Construction for a Stage of Work.
- (b) The objective of the ULDMP(s) is to:
  - (i) enable integration of the project's permanent works into the surrounding landscape and urban context; and
  - ensure that the project's manages potential adverse landscape and visual effects are avoided, remedied or mitigated as far as practicable and it contributes to a quality urban environment.
- (c) The ULDMP shall be prepared with reference to the following documents as they relate to urban arterial streets:
  - (i) Auckland Transport's Urban Roads and Streets Design Guide
  - (ii) Waka Kotahi Urban Design Guidelines: Bridging the Gap (2013) or any subsequent updated version;
  - (iii) Waka Kotahi Landscape Guidelines (2013) or any subsequent updated version; and
  - (iv) Waka Kotahi P39 Standard Specification for Highway Landscape Treatments (2013) or any subsequent updated version.
- (d) To achieve the objective, the ULDMP(s) shall provide details of how the project:
  - (i) is designed to integrate with the adjacent urban (or proposed urban) and landscape context, including the surrounding existing or proposed topography, urban environment (i.e. centres and density of built form), <u>natural environment</u>, landscape character and open space zones;
  - (ii) provides appropriate walking and cycling connectivity to, and interfaces with, existing or proposed adjacent land uses, <u>public transport infrastructure</u> and walking and cycling connections;
  - (iii) promotes inclusive access (where appropriate); and
  - (iv) promotes a sense of personal safety by aligning with best practice guidelines, such as:
    - A. Crime Prevention Through Environmental Design (CPTED) principles;
    - B. Safety in Design (SID) requirements; and
    - C. Maintenance in Design (MID) requirements and anti-vandalism/anti-graffiti measures.
- 10. (a) The ULDMP(s) shall include:
  - a concept plan which depicts the overall landscape and urban design concept, and explain the rationale for the landscape and urban design proposals;
  - developed design concepts, including principles for walking and cycling facilities and public transport; and
  - (iii) landscape and urban design details that cover the following:
    - A. road design elements such as <u>intersection form</u>, earthworks contouring including cut and fill batters, benching, spoil disposal sites, median width and treatment, roadsidewidth and treatment;
    - B. roadside elements such as lighting, fencing, wayfinding and signage;

- C. architectural and landscape treatment of all major structures, including bridges and retaining walls;
- D. architectural and landscape treatment of noise barriers;
- E. landscape treatment of permanent stormwater control wetlands and swales;
- F. integration of passenger transport;
- G. pedestrian and cycle facilities including paths, road crossings and dedicated pedestrian/ cycle bridges or underpasses;
- H. integration of open space linkages;
- I. <u>historic heritage items places</u> with reference to the HA<u>H</u>MP in Condition 22<u>4;</u> and
- <u>J.</u> re-instatement of construction and site compound areas, driveways, accessways and fences-<u>; and</u>
- K. visual screening of temporary construction areas and site compound areas adjacent to urban properties.
- (a) The ULDMP shall also include the following planting details and maintenance requirements:
   (i) planting design details including:
  - A. street trees, shrubs and ground cover suitable for berms;
  - B. where practicable, mature trees and native vegetation should be retained;
  - C. treatment of fill slopes <u>and residual land</u> to integrate with adjacent land use<u>s</u>, streams, riparian margins and open space zones, <u>including ecological</u> <u>linkages identified in the Drury-Ōpāheke Structure Plan or any subsequent</u> <u>plan</u>;
  - D. planting of stormwater wetlands;
  - E. integration of any planting requirements required by conditions of any resource consents for the project; and
  - F. re-instatement planting of construction and site compound areas as appropriate.
  - a planting programme including the staging of planting in relation to the construction programme which shall, as far as practicable, include provision for planting within each planting season following completion of works in each Stage of Work; and
  - (iii) detailed specifications and a two year maintenance plan relating to the following:
    - A. weed control and clearance;
    - B. pest animal management (to support plant establishment);
    - C. ground preparation (top soiling and decompaction);
    - D. mulching; and
    - E. plant sourcing and planting, including hydroseeding and grassing-, and use of eco-sourced species for restoration purposes; and
    - F. restoration planting which remedies the loss of ecosystem services provided by vegetation identified for removal, including the replacement of planting which fails to establish.
  - (iv) <u>a maintenance plan in accordance with the Waka Kotahi P39 Standard Specification</u> forHighway Landscape Treatments (2013) or any subsequent updated version.
  - (b) Mana Whenua shall be invited to participate in the development of the ULDMP(s) to provide input into relevant cultural landscape and design matters including how desired outcomes for management of potential effects on cultural sites, landscapes and values identified and discussed in accordance with Condition 8 may be reflected in the ULDMP.
  - (c) The Parks Planning Team Leader shall be invited to participate in the development of the ULDMP(s) to provide input into any open space matters including how desired outcomes for avoiding, remedying or mitigating the Project's adverse effects on open space zoned land and associated linkages may be reflected in the ULDMP.

Page 7 of 32

# 12. Flood Hazard

- (a) The project shall be designed to achieve the following flood risk outcomes:
  - (i) no increase in flood levels for existing authorised habitable floors that are already subject to flooding;
  - (ii) <u>no increase in the number of habitable floors subject to flooding;</u>
  - (iii) no more than a 10% reduction in freeboard for existing authorised habitable floors;
  - (iv) no increase of more than 50mm in flood level on land zoned for urban or future urban development where there is no existing dwelling;
  - (v) no new flood prone areas; and
  - (vi) no more than a 10% average increase of flood hazard (defined as flow depth times velocity) for main access to <del>authorised</del> habitable dwellings <u>existing at the start of detailed design for a Stage of Work</u>.
- (b) Compliance with this condition shall be demonstrated in the Outline Plan, which shall include flood modelling of the pre-project and post-project 100 year ARI flood levels (for Maximum Probable Development land use and including climate change).
- (c) Where the above outcomes can be achieved through alternative measures outside of the designation such as flood stop banks, flood walls, raising existing authorised habitable floor level and new overland flow paths, the Outline Plan shall include confirmation that any necessary landowner and statutory approvals have been obtained for that work.

### 13. Existing property access, on-site parking and manoeuvring areas

Where the accessibility, location and/or design of property vehicle access (including vehicle crossings and accessways), on-site parking and manoeuvring areas which exist at the time the Outline Plan is submitted are altered by the project, the Requiring Authority shall consult with the directly affected landowner regarding the required changes at least 6 months prior to the Start of Construction, and the Outline Plan shall demonstrate how the affected areas will be relocated or reinstated to achieve compliance with relevant AUP standards (or any subsequent standards) or to a similar location and standard to that existing, unless otherwise agreed with the affected landowner.

# **Construction Conditions**

#### 14. Construction Environmental Management Plan (CEMP)

- (a) A CEMP shall be prepared prior to the Start of Construction for a Stage of Work.
- (b) A CEMP shall be implemented during the Stage of Work to which it relates
- (c) The objective of the CEMP is to set out the management procedures and construction methods to be undertaken to, avoid, remedy or mitigate any adverse effects associated with Construction Works as far as practicable. To achieve the objective, the CEMP shall include:
  - (i) the roles and responsibilities of staff and contractors;
  - (ii) details of the site or project manager and the project Liaison Person, including their contact details (phone and email address);
  - (iii) the Construction Works programmes and the staging approach, and the proposed hours of work;
  - (iv) the proposed site layouts (including construction yards), locations of refuelling activities and construction lighting;
  - (v) methods for controlling dust and the removal of debris and demolition of construction materials from public roads or places;
  - (vi) methods for providing for the health and safety of the general public;
  - (vii) measures to mitigate flood hazard effects such as siting stockpiles out of floodplains, minimising obstruction to flood flows, actions to respond to warnings of heavy rain;
  - (viii) procedures for incident management;
  - (ix) procedures for the refuelling and maintenance of plant and equipment to avoid discharges of fuels or lubricants to Watercourses;
  - (x) measures to address the storage of fuels, lubricants, hazardous and/or dangerous

materials, along with contingency procedures to address emergency spill response(s) and clean up;

- (xi) procedures for responding to complaints about Construction Works; and
- (xii) methods for amending and updating the CEMP as required.
- (b) Any CEMP prepared for a Stage of Work shall be submitted to Council for information at least ten working days before the Start of Construction for a Stage of Work.

# 15. Stakeholder Engagement and Communications Management Plan (SECMP)

- (a) A SECMP shall be prepared in consultation with Council at least 6 months prior to the Start of Construction for a Stage of Work.
- (b) A SECMP shall be implemented during the Stage of Work to which it relates.
- (c) The objective of the SCMP is to identify how the public and stakeholders (including directly affected and adjacent owners and occupiers of land) will be <u>engaged and</u> communicated with throughout the ConstructionWorks. To achieve the objective, the SECMP shall include:
  - the contact details for the project Liaison Person. These details shall be on the project website, or equivalent virtual information source, and prominently displayed at the main entrance(s) to the site(s);
  - (ii) the procedures for ensuring that there is a contact person available for the duration of Construction Works, for public enquiries or complaints about the Construction Works;
  - (iii) methods for engaging with Mana Whenua, to be developed in consultation with Mana Whenua;
  - (iv) a list of stakeholders, organisations, businesses (including representative groups) and persons who will becommunicated engaged with such as directly affected landowners and immediately adjoining landowners, educational facilities; community groups and facilities, residents' organisations, Council and the Franklin and Papakura Local Boards.;
  - (v) methods to communicate <u>key project milestone and</u> the proposed hours of construction activities including outside of normal working hours and on weekends and public holidays, to <u>the parties identified in (iv) above surrounding businesses and</u><u>residential communities</u>; and
  - (vi) linkages and cross-references to <u>engagement, consultation and</u> communication methods set out in other conditions and management plans where relevant.
- (d) Any SECMP prepared for a Stage of Work shall be submitted to Council for information ten working days prior to the Start of Construction for a Stage of Work.

# 16. Complaints Register

- (a) At all times during Construction Works, a record of any complaints received about the ConstructionWorks shall be maintained. The record shall include:
  - (i) the date, time and nature of the complaint;
  - (ii) the name, phone number and address of the complainant (unless the complainant wishes to remain anonymous);
  - (iii) measures taken to respond to the complaint (including a record of the response provided to the complainant) or confirmation of no action if deemed appropriate;
  - (iv) the outcome of the investigation into the complaint; and
  - (v) the weather conditions at the time of the complaint (as far as reasonably practicable), including wind direction and approximate wind speed if the complaint relates to air quality or noise and where weather conditions are relevant to the nature of the complaint; and
  - (vi) any other activities in the area, unrelated to the project that may have contributed to the complaint, such as non-project construction, fires, traffic accidents or unusually dusty conditions generally.
- (b) <u>The Requiring Authority will acknowledge receipt of a complaint related to Construction Works within</u> <u>24 hours and shall respond in full to such complaint as soon as practicable and no later than 10 Days</u> <u>after the complaint was received, except where urgency is indicated, in which case the Requiring</u> <u>Authority shall use its best endeavors to respond within 2 hours.</u>

Page 9 of 32

(c) A copy of the Complaints Register required by this condition shall be made available to the Manager upon request as soon as practicable after the request is made.

#### 17. Cultural Monitoring Plan

- (a) Prior to the start of Construction Works, a Cultural Monitoring Plan shall be prepared by a Suitably Qualified and Experienced Person(s) identified in collaboration with Mana Whenua.
- (b) The objective of the Cultural Monitoring Plan is to identify methods for undertaking cultural monitoring to assist with management of any cultural effects during Construction Works.
- (c) The Cultural Monitoring Plan shall include:
  - (i) requirements for formal dedication or cultural interpretation to be undertaken prior to start of Construction Works in areas identified as having significance to Mana Whenua;
  - (ii) requirements and protocols for cultural inductions for contractors and subcontractors;
  - (iii) identification of activities, sites and areas where cultural monitoring is required during particular Construction Works;
  - (iv) identification of personnel to undertake cultural monitoring, including any geographic definition of their responsibilities; and
  - (v) details of personnel to assist with management of any cultural effects identified during cultural monitoring, including implementation of any accidental discovery protocols under condition 22 25.
- (d) If Enabling Works involving soil disturbance are undertaken prior to the start of Construction Works, an Enabling Works Cultural Monitoring Plan shall be prepared by a Suitably Qualified and Experienced Person identified in collaboration with Mana Whenua. This plan may be prepared as astandalone Enabling Works Cultural Monitoring Plan or be included in the main Construction WorksCultural Monitoring Plan.

Advice Note: Where appropriate, the Cultural Monitoring Plan shall align with the requirements of other conditions of the designation and resource consents for the project which require monitoring during Construction Works.

#### 18. Construction Traffic Management Plan (CTMP)

- (a) A CTMP shall be prepared prior to the Start of Construction for a Stage of Work <u>based on traffic</u> volumes and movements and the transport network that is in place immediately prior to the start of <u>Construction Works and shall take into account any other transport works that are planned to occur</u> <u>during the Construction Works</u>.
- (b) <u>A CTMP shall be implemented during the Stage of Work to which it relates.</u>
- (c) The objective of the CTMP is to avoid, remedy or mitigate, as far as practicable, adverse construction traffic effects. To achieve this objective, the CTMP shall include:
  - methods to manage the effects of temporary traffic management activities on traffic <u>and</u> <u>minimise delays to road users during peak traffic periods</u>, and <u>particularly public transport</u> <u>at all times</u>, especially bus travel times;
  - (ii) measures to ensure the safety of all transport users;
  - the estimated numbers, frequencies, routes and timing of traffic movements, including any specific non-working or non-movement hours to manage vehicular and pedestrian traffic near <u>open spaces and</u> schools or to manage traffic congestion;
  - (iv) site access routes and access points for heavy vehicles, the size and location of parking areas for plant, construction vehicles and the vehicles of workers and visitors;
  - (v) identification of detour routes and other methods to ensure the safe management and maintenance of traffic flows, including pedestrians and cyclists, on existing roads, with road closures to be carried out at times of lowest traffic;
  - (vi) <u>methods to maintain access, turnaround locations and set down areas for bus</u> routes (including school buses);
  - (vii) methods to maintain <u>public and private</u> vehicle access to property and/or private roads where practicable,or to provide alternative access arrangements when it will not be;

Page 10 of 32

- (viii) the management approach to loads on heavy vehicles, including covering loads of fine material, the use of wheel-wash facilities at site exit points and the timely removal of any material deposited or spilled on public roads; and
- (ix) methods that will be undertaken to communicate traffic management measures to affected road users (e.g. residents/public/stakeholders/emergency services).in addition to the consultation requirements set out in Condition 15.
- (d) Auditing, monitoring and reporting requirements relating to traffic management activities shall beundertaken in accordance with the Waka Kotahi Code of Practice for Temporary Traffic Management.

(c) Any CTMP prepared for a Stage of Work shall be submitted to Council for information ten working days prior to the Start of Construction for a Stage of Work.

## 19. Construction Noise Standards

(a) Construction noise shall be measured and assessed in accordance with NZS6803:1999 Acoustics – Construction Noise and shall comply with the noise standards set out in the following table as far as practicable:

Day of week	Time period	LAeq(15min)	LAFmax
	Occupied activity sensitive to noise		
Weekday	0630h - 0730h	55 dB	75 dB
	0730h - 1800h	70 dB	85 dB
	1800h - 2000h	65 dB	80 dB
	2000h - 0630h	45 dB	75 dB
Saturday	0630h - 0730h	55 dB	75 dB
	0730h - 1800h	70 dB	85 dB
	1800h - 2000h	45 dB	75 dB
	2000h - 0630h	45 dB	75 dB
Sunday and Public	0630h - 0730h	45 dB	75 dB
Holidays	0730h - 1800h	55 dB	85 dB
	1800h - 2000h	45 dB	75 dB
	2000h - 0630h	45 dB	75 dB
Other occupied buildings			
All	0730h – 1800h	70 dB	
	1800h – 0730h	75 dB	

#### Table 18-19.1: Construction noise standards

Where compliance with the noise standards set out in the Table  $18 \underline{19}$ .1 above is not practicable, and unless otherwise provided for in the CNVMP, then the methodology in Condition  $21 \underline{22}$  shall apply.

#### 20. Construction Vibration Standards

(a) Construction vibration shall be measured in accordance with ISO 4866:2010 Mechanical vibration and shock – Vibration of fixed structures – Guidelines for the measurement of vibrations and evaluation of their effects on structures and shall comply with the vibration standards set out in thefollowing table as far as practicable.

## Table 19 20.1 Construction vibration criteria

Receiver	Details	Category A <u>*</u>	Category B <u>**</u>
Occupied Activities sensitive to noise	Night-time 2000h - 0630h	0.3mm/s ppv	2mm/s ppv
	Daytime 0630h - 2000h	2mm/s ppv	5mm/s ppv
Other occupied buildings	Daytime 0630h - 2000h	2mm/s ppv	5mm/s ppv
All other buildings	At all other times	Tables 1 and 3 of DIN4150- 3:1999	

\*Category A criteria adopted from Rule E25.6.30.1 of the AUP

\*\*<u>Category B criteria are based on DIN 4150-3:1999 building damage criteria for daytime</u>

(b) Where compliance with the vibration standards set out in Table <u>19-20</u>.1 above is not practicable, and unless otherwise provided for in the CNVMP-as required by Condition <u>20(c)(x)</u>, then the methodology in Condition <u>21-22</u> shall apply.

#### 21. Construction Noise and Vibration Management Plan (CNVMP)

- (a) A CNVMP shall be prepared prior to the Start of Construction for a Stage of Work.
- (b) A CNVMP shall be implemented during the Stage of Work to which it relates.
- (c) The objective of the CNVMP is to provide a framework for the development and implementation of the Best Practicable Option for the management of preventing or minimising construction noise and vibration effects to achieve the construction noise and vibration standards set out in Conditions 18-19 and 19 20 to the extent practicable. To achieve this objective, the CNVMP shall be prepared in accordance with Annex E2 of the New Zealand Standard NZS6803:1999 'Acoustics Construction Noise' (NZS6803:1999) and shall as a minimum, address the following:
  - (i) description of the works and anticipated equipment/processes;
  - (ii) hours of operation, including times and days when construction activities would occur;
  - (iii) the construction noise and vibration standards for the project;
  - (iv) identification of receivers where noise and vibration standards apply;
  - (v) <u>a hierarchy of management and mitigation options, including prioritisng the management of construction activities to avoid night works and other sensitive times; and-</u>
  - (vi) identification of the Best Practicable Option;
  - (vii) methods and frequency for monitoring and reporting on construction noise and vibration;
  - (viii) procedures for communication and engagement with nearby residents and stakeholders, including notification of proposed construction activities, the period of construction activities, and management of noise and vibration complaints;
  - (ix) contact details of the project Liaison Person;
  - (x) procedures for the regular training of the operators of construction equipment to minimise noise and vibration as well as expected construction site behaviours for all workers;
  - (xi) identification of areas where compliance with the noise (Condition <u>18-19</u>) and/or vibration standards (Condition <u>19 20</u> Category A or Category B) will not be practicable and the specificmanagement controls to be implemented <u>where the methodology in Condition 22</u> <u>does not apply</u> and consultation requirements with owners and occupiers of affected sites;
  - (xii) procedures and requirements for the preparation of a Schedule to the CNVMP (Schedule) for those areas where compliance with the noise (Condition 48-19) and/or vibration standards(Condition 19-20 Category B) will not be practicable and where sufficient information is not available at the time of the CNVMP to determine the area specific management controls (Condition 17 (c)(x));
  - (xiii) procedures for:
    - A. communicating with affected receivers, where measured or predicted vibration from construction activities exceeds the <u>Category A</u> vibration criteria of Condition 19-20;

Page 12 of 32

and

- B. assessing, mitigating and monitoring vibration where measured or predicted vibration from construction activities exceeds the Category B <u>A</u> vibration criteria of Condition <del>19</del> <u>20</u>, including the requirement to undertake building condition surveys before and after works to determine whether any damage has occurred as a result of construction vibration; and
- (xiv) requirements for review and update of the CNVMP.

#### 22. Schedule to a CNVMP

- (a) Unless otherwise provided for in a CNVMP, a <u>A</u> Schedule to the CNVMP (Schedule) shall be prepared in consultation with the owners and occupiers of sites subject to the Schedule, when:
  - (i) construction noise is either predicted or measured to exceed the noise standards in Condition <u>18–19</u>, except where the exceedance of the L<sub>Aeq</sub> criteria is no greater than 5 decibels<sub>and</sub> does not exceed:
    - A. 0630 2000: 2 period of up to 2 consecutive weeks in any 2 months; or
    - B. 2000 0630: 1 period of up to 2 consecutive nights in any 10 days;
  - (ii) construction vibration is either predicted or measured to exceed the Category B standard at the receivers in Condition <u>19-20</u>.
- (b) The objective of the Schedule is to set out the Best Practicable Option <u>measures</u> for the management of <u>preventing or minimising</u> noise and/or vibration effects for the duration of the construction activity to which <u>it relates</u> beyond those measures set out in the CNVMP. The Schedule shall <u>as a minimum set out</u> include details such as:
  - (i) construction activity location, start and finish times;
  - (ii) the nearest neighbours to the construction activity;
  - (iii) the predicted noise and/or vibration level for all receivers where the levels are predicted or measured to exceed the applicable standards in Conditions <del>18</del>-<u>19</u> and <del>19</del> <u>20</u> and the duration of the exceedance;
  - (iv) the proposed mitigation <u>options that have been selected</u>, and the options that have been <u>discounted as being impracticable and the reasons why:</u>
  - (v) the proposed communication with neighbours documentation of the consultation undertaken with owners and occupiers of sites subject to the Schedule, and how consultation has and has not been taken into account. The consultation shall be in addition to the requirements set out in Condition 15; and
  - (vi) location, times and types of monitoring.
- (c) When construction vibration from a construction activity is either predicted or measured to exceed the <u>Category B standard at the receivers in Condition 20, the construction activity shall not commence until a</u> <u>Suitably Qualified and Experienced Person has undertaken a building condition survey (provided the owner</u> <u>and/or occupier has agreed to such survey). The building condition survey shall as a minimum include, but</u> <u>not be limited to, the following:</u>
  - (i) <u>determination of building classification: commercial, industrial, residential or a historic or</u> <u>sensitive structure;</u>
  - (ii) determination of building specific vibration damage risk thresholds; and
  - (iii) recording (including photographs) the major features of the buildings including location, type, construction (including foundation type), age and present condition, including existing levels of any aesthetic damage or structural damage.
- (d) The building condition survey and specific Best Practicable Option measures to prevent and minimise vibration effects for the duration of the construction activity to which it relates beyond those measures set out in the CNVMP shall be added as a Schedule. The Schedule shall be prepared in consultation with the owners and occupiers of buildings subject to the Schedule, and as a minimum, contain the information set out in (b) above and the findings of the building pre-condition survey.
- (e) Vibration monitoring shall be undertaken and continue throughout the construction activity covered by the Schedule. Following completion of the activity, a building condition survey shall be undertaken to determine if any damage has occurred as a result of construction vibration, and any such damage shall be repaired by the Requiring Authority
- (f) The Schedule shall be submitted to the Manager Council for certification at least 5 working days,

except in unforeseen circumstances, in advance of Construction Works that are covered by the scope of the Schedule and shall form part of the CNVMP.

(g) Where material changes are made to a certified Schedule, the Requiring Authority shall consult the owners and/or occupiers of sites and buildings subject to the Schedule prior to submitting the amended Schedule to the Manager for certification in accordance with (f) above. The amended Schedule shall document the consultation undertaken with those owners and occupiers, and how consultation outcomes have and have not been taken into account.

#### 23. Historic Heritage Outcomes

- (a) <u>The Requiring Authority shall design and implement the construction, operation and maintenance of the</u> <u>Project to achieve the following historic heritage outcomes:</u>
  - (i) To deliver positive historic heritage opportunities and outcomes.
  - (ii) To avoid as far as practicable, adverse effects on historic heritage places.
  - (iii) <u>Where avoidance of adverse effects cannot be achieved; remedy or mitigate all adverse effects</u> on historic heritage places as far as practicable.
- (b) <u>To achieve the outcomes listed in (a) above, the Requiring Authority shall engage a suitably qualified and experienced person or persons (the nominated heritage specialist(s)) to supervise Construction Works affecting historic heritage places, and these details shall be provided to the Manager (in consultation with the Manager: Heritage Unit) prior to Construction Works commencing.</u>

#### 24. Historic Heritage and Archaeology Management Plan (HAHMP)

- (a) A HAHMP shall be prepared by the nominated heritage specialist(s) in consultation with Council, and HNZPT and in engagement with Mana Whenua prior to the Start of Construction for a Stage of Work and provided to the Manager (in consultation with the Manager: Heritage Unit) for certification.
- (b) The objective of the HA<u>H</u>MP is to protect historic heritage and to remedy and mitigate any residualeffects as far as practicable set out methods and procedures to achieve the historic heritage outcomes listed in Condition 23(a).
- (c) The HHMP shall be prepared with up-to-date information. This additional information shall be provided to council prior to the lodgment of the HHMP to streamline the certification process. This includes, but not limited to:
  - (i) Any archaeological assessments, heritage impact or cultural assessments, granted authorities, final archaeological reports and updated site record forms (CHI and New Zealand Archaeological Association ArchSite) prepared/submitted since time of the granting of any designation; and
  - (ii) Additional areas of survey and investigation undertaken as part of the project which include (but are not limited to) the following:
    - A. Areas proximate to the historic bullock track or other historic transport route(s)
- (d) <u>The HHMP shall be consistent with all relevant statutory requirements, including the conditions</u> of any Archaeological Authority granted by HNZPT for the Project.
- (e) To achieve the objective <u>stated in (b) above</u>, the HAHMP shall <u>as a minimum</u> identify <u>and</u> <u>include</u>:
  - (i) <u>any adverse direct and indirect effects on historic heritage sites and measures to</u> <u>appropriately avoid, remedy or mitigate any such effects, including a tabulated</u> <u>summary of these effects and measures;</u>
  - (ii) methods for the identification and assessment of potential built <u>historic</u> heritage and archaeological sites <u>places</u> within the Designation to inform detailed design;
  - (iii) known <u>historic</u> heritage places and <u>archaeological sites and</u> potential archaeological sites within the Designation, including identifying any archaeological sites for which an Archaeological Authority under the HNZPTA will be sought or has been granted;
  - (iv) any unrecorded archaeological sites or post-1900 heritage sites within the Designation, which shall also be documented and recorded;
  - (v) roles, responsibilities and contact details of Project personnel, Council and NZHPT

<u>representatives</u>, Mana Whenua representatives, and relevant agencies involved with heritage and archaeological matters including surveys, monitoring of <u>Project</u> <u>Construction</u> <u>wW</u>orks, compliance with AUP accidental discovery rule, and monitoring of conditions;

- (vi) specific areas to be investigated, monitored and recorded to the extent these are directly affected by the Project.
- (vii) the proposed methodology for investigating and recording post-1900 <u>historic</u> heritage <u>sites places</u> (including buildings) that need to be <u>destroyed</u>, demolished or relocated, including details of their condition, measures to mitigate any adverse effects and timeframe for implementing the proposed methodology, in accordance with the:
  - <u>A.</u> <u>International Council on Monuments and Sites New Zealand Charter 2010</u> or any subsequent version; and
  - <u>B.</u> HNZPT <u>Archaeological</u> <u>gG</u>uideline<u>s</u> <u>Series No. 1</u> (AGS 1A): Investigation and <u>Rr</u>ecording of <u>Bb</u>uildings and <u>Ss</u>tanding <u>Ss</u>tructures (4 July 2014 <u>November 2018</u>), or any subsequent version.
- (viii) methods to acknowledge cultural values identified through Condition 8 where archaeological sites also involve Ngā ngā Taonga taonga Tuku tuku Iho iho nō ngā tūpuna (treasures handed down by ourancestors) and where feasible and practicable to do so;
- (ix) methods for protecting avoiding, remedying or minimising mitigating adverse effects on historic heritage places and archaeological sites within the Designation identified as part of the detailed design of the Project and during Project Construction Works as far as practicable, These shall include, but are not limited to:
  - <u>A.</u> (for example security fencing <u>or hoardings</u> around <u>historic</u> heritage and <u>archaeological sites places</u> to protect them from damage during construction <u>or</u> <u>unauthorised access</u>); and
  - <u>B.</u> <u>using construction methods that minimise vibration or other potentially adverse effects.</u>
- (x) training requirements and inductions for contractors and subcontractors on <u>historic</u> heritage and <u>archaeological sites places</u> within the Designation, methods and procedures in the HHMP, and legal obligations relating to accidental discoveries, <u>the AUP Accidental Discovery Rule</u> (E11.6.1) and accidental discovery protocols in Condition 25 below. The training shall be undertaken prior to the Start of Construction, under the guidance of <u>a Suitably Qualified and Experienced Person</u> the nominated heritage specialist(s) and Mana Whenua representatives (to the extent the training relates to cultural values identified under Condition 8).
- (xi) measures to mitigate adverse effects on historic heritage sites that achieve positive historic heritage outcomes. Measures may include, but not be limited to: increased public awareness and amenity of historic heritage sites and places, interpretation, repatriation, donation of historic heritage material to suitable repositories, publication of heritage stories, and active conservation/restoration of heritage features;
- (xii) definitions of terms used to identify and assess historic heritage places and alignment with relevant statutory definitions as far as practicable;
- (xiii) reporting requirements for historic heritage places during and after the completion of Construction Works and at the completion of projects works, including a plan for dissemination of reports resulting from these requirements; and
- (xiv) measures for the interim stabilisation/conservation (where necessary), storage and curation of objects and artefacts (including taonga tūturu) and any other physical or documentary material that forms part of the wider historic heritage places archive
- (f) Any material changes made to the HHMP either prior to or during Construction Works shall be prepared by the nominated heritage specialist(s) and submitted to the Manager (in consultation with the Manager: Heritage Unit) for certification.

# Advice Note<u>s</u>:

The requirements for accidental discoveries of heritage items are set out in Rule E11.6.1 of the AUP and in the Waka Kotahi Minimum Standard P45 Accidental Archaeological Discovery Specification, or any subsequent version.

1. The council acknowledges that the HHMP is intended to provide flexibility both for the Requiring Authority and the council for the management of historic heritage places. Accordingly, the HHMP may need to be reviewed over time. Any reviews should be in accordance with the stated objectives of the HHMP and limited to the scope of this Designation.

- 2. Certification of the HHMP by the council relates only to those aspects of the management plan that are relevant under the Resource Management Act 1991. The certification does not amount to an approval or acceptance of suitability by the council of any elements of the management plan that relate to other legislation, for example, but not limited to, the HNZPTA.
- 3. <u>The historic heritage places archive consists of the records and finds made during Construction</u> Works, including written or drawn documentation, digital files, and artefacts and materials such as <u>taonga tūturu</u>.

#### 25. <u>Accidental discovery during construction works and historic heritage documenting requirements</u> (including post-construction)

- (a) Prior to the start of Construction for a Stage of Works, the Requiring Authority shall prepare an Accidental Discovery Protocol for any accidental historic heritage discoveries which occur during Construction Works. The protocol:
  - (i) Shall be consistent with the Auckland Unitary Plan Accidental Discovery Rule (E11 Land disturbance regional E11.6.1) or any amended version of this rule;
  - (ii) Shall be prepared in engagement with Mana Whenua and consultation with Auckland Council and HNZPT and modified as necessary to reflect the site-specific project detail. The Requiring Authority shall undertake engagement and consultation for a period of not less than 30 days; and
  - (iii) Shall be implemented for the duration of Construction Works.
- (b) <u>Electronic copies of all historic heritage reports relating to historic heritage investigations</u> (evaluation, excavation and monitoring etc.), including interim reports, shall be submitted to the Manager (in consultation with the Manager: Heritage Unit) within 12 months of being produced.
- (c) The nominated heritage specialist(s) shall record and log any heritage discovery and on-going compliance with the conditions of this Designation. This log shall be provided to the Manager: Compliance Monitoring (in consultation with the Manager: Heritage Unit) guarterly.
- (d) In the event that any unrecorded historic heritage sites are exposed as a result of the work, these shall be recorded and documented by a suitably qualified and experienced person for inclusion in the CHI. The information and documentation shall be forwarded to the Manager: Heritage Unit (heritageconsents@aucklandcouncil.govt.nz) or other address nominated by the Manager: Heritage within twelve months of the works being completed on site.
- (e) Within 12 months of Construction Works being completed, the nominated heritage specialist(s) shall prepare and submit a report to the Manager (in consultation with the Manager: Heritage Unit) which includes the log required by (c) above and certify that all Construction Works have been completed in accordance with the Conditions of this Designation.

# 26. Network Utility Management Plan (NUMP)

- (a) A NUMP shall be prepared prior to the Start of Construction for a Stage of Work.
- (b) The objective of the NUMP is to set out a framework for protecting, relocating and working inproximity to existing network utilities. The NUMP shall include methods to:
  - provide access for maintenance at all reasonable times, or emergency works at all times during construction activities;
  - (ii) manage the effects of dust and any other material potentially resulting from construction activities and able to cause material damage, beyond normal wear and tear to overhead transmission lines in the project area; and
  - (iii) demonstrate compliance with relevant standards and Codes of Practice including, where relevant, the NZECP 34:2001 New Zealand Electrical Code of Practice for Electrical Safe Distances 2001; and AS/NZS 4853:2012 Electrical hazards on Metallic Pipelines.
- (c) The NUMP shall be prepared in consultation with the relevant Network Utility Operator(s) who have existing assets that are directly affected by the project.

Page 16 of 32

- (d) The NUMP shall describe how any comments from the Network Utility Operator in relation to itsassets have been addressed.
- (e) Any comments received from the Network Utility Operator shall be considered when finalising the NUMP.
- (f) Any amendments to the NUMP related to the assets of a Network Utility Operator shall be prepared in consultation with that asset owner.

#### **Operational Conditions**

#### 27. Traffic Noise

For the purposes of Conditions 29-33 to 42 46:

- (a) Building-Modification Mitigation has the same meaning as in NZS 6806;
- (b) Detailed Mitigation Options means the fully detailed design of the Selected Mitigation Options, with all practical issues addressed;
- (c) Habitable Space has the same meaning as in NZS 6806;
- (d) Identified Noise Criteria Category means the Noise Criteria Category for a PPF identified in Schedule 4: Identified PPFs Noise Criteria Categories;
- (e) Mitigation has the same meaning as in NZS 6806:2010 Acoustics Road traffic noise New and altered roads;
- (e) Noise Criteria Categories means the groups of preference for sound levels established in accordance with NZS 6806 when determining the Best Practicable Option for noise mitigation (i.e.Categories A, B and C);
- (f) NZS 6806 means New Zealand Standard NZS 6806:2010 Acoustics Road-traffic noise Newand altered roads;
- (g) P40 means Waka Kotahi NZTA P40:2014 Specification for noise mitigation;
- Protected Premises and Facilities (PPFs) means only the premises and facilities identified in Schedule 4: Identified PPFs Noise Criteria Categories;
- Selected Mitigation Options means the preferred mitigation option resulting from a Best Practicable Option assessment undertaken in accordance with NZS 6806; and
- (j) Structural Mitigation has the same meaning as in NZS 6806-; and
- (k) The design year means 2048
- 28. The Noise Criteria Categories identified in Schedule 2: Identified PPFs Noise Criteria Categories at each of the PPFs shall be achieved where by adopting the Best pPracticable Option and subject to Conditions 24 27 to 38 41.

The Noise Criteria Categories do not need to be complied with at a PPF where:

- (a) the PPF no longer exists; or
- (b) <u>written</u> agreement of the landowner has been obtained confirming that the Noise Criteria Category does not need to be met.

Achievement of the Noise Criteria Categories for PPFs shall be by reference to a traffic forecast for a high growth scenario in a the design year at least 10 years after the programmed opening of the Project.

- 29. As part of the detailed design of the project, a Suitably Qualified and Experienced Person shall determine develop the Selected Mitigation Options for the PPFs identified on Schedule 2: Identified PPFs Noise Criteria Categories. The Best Practicable Option shall be determined from the Selected Mitigation Options, including noise barriers where practicable and low noise road surfaces on the carriageways of the Project, except where not practicable for engineering or safety reasons.
- **30.** Prior to construction of the Project, a Suitably Qualified and Experienced Person shall determine the Detailed Mitigation Options for the PPFs identified <u>ein</u> Schedule 2: Identified PPFs Noise Criteria

Categories, taking into account the Selected Mitigation Options.

- 31. If the Detailed Mitigation Options it is not practicable to implement a particular Structural Mitigation measure included in the Selected Mitigation Options, a changed design can be included in the Detailed Mitigation Options if the changed design would result in the Identified Noise Criteria Category remaining the same or changing to a less stringent Category, e.g. from Category A to B or Category B to C, at any relevant PPF, a Suitably Qualified and Experienced Person shall provide confirmation certifies to the Manager that the Detailed Mitigation Option would be consistent with adopting the Best Practicable Option in accordance with NZS 6806 prior to implementation.
- **32.** Prior to the Start of Construction <u>for a Stage of Work</u>, a Noise Mitigation Plan <u>shall be prepared by a</u> <u>Suitably Qualified and Experienced Person</u> written in accordance with Chapter 7 of P40 <u>and</u> shall be provided to the Manager for <u>certification</u> <u>information</u>.

The purpose of the Noise Mitigation Plan is to confirm that the Detailed Mitigation Options meet the requirements of Conditions 27 to 41. The Noise Mitigation Plan shall include confirmation that consultation has been undertaken with affected property owners for site specific design requirements and the implementation programme

- **33.** The Detailed Mitigation Options shall be implemented prior to completion of construction of the project, with the exception of any low-noise road surfaces, which shall be implemented within twelve months of completion of construction and the Identified Noise Criteria Category at any relevant PPF shall remain the same prior to implementation.
- 34. Prior to the Start of Construction, a Suitably Qualified and Experienced Person shall identify those PPFs which, following implementation of all the Detailed Mitigation Options, will not be Noise Criteria Categories A or B and where Building-Modification Mitigation might be required to achieve 40 dB L<sub>Aeq(24h)</sub> inside Habitable Spaces ('Category C Buildings').

If windows must be closed to achieve 40dB LAeq (24h), a mechanical ventilation system will be provided that:

- (a) For habitable rooms for a residential activity, achieve the following requirements:
  - (i) Provide mechanical ventilation to satisfy clause G4 of the New Zealand Building Code; and
  - (ii) Is adjustable by the occupant to control the ventilation rate in increments up to a high air flow setting that provides at least 6 air changes per hour; and
  - (iii) Provides relief for equivalent volumes of spill air; and
  - (iv)Provides cooling and heating that is controllable by the occupant and can maintain the inside temperature between 18°C and 25°C; and
  - (v) Does not generate more than 35dB LAeq(30s) when measured 1 metre away from any grille of diffuser.
- (b) For other spaces, is as determined by a suitably qualified and experienced person.
- **35.** Prior to the Start of Construction in the vicinity of each Category C Building, the Requiring Authority shall write to the owner of the Category C Building requesting entry to assess the noise reduction performance of the existing building envelope. If the building owner agrees to entry within three months of the date of the Requiring Authority's letter, the Requiring Authority shall instruct a Suitably Qualified and Experienced Person to visit the building and assess the noise reduction performance of the existing building envelope.
- **36.** For each Category C Building identified, the Requiring Authority is deemed to have complied with Condition <u>32-35</u> above if:
  - (a) the Requiring Authority's Suitably Qualified and Experienced Person has visited the building and assessed the noise reduction performance of the building envelope; or
  - (b) the building owner agreed to entry, but the Requiring Authority could not gain entry for some reason (such as entry denied by a tenant); or
  - (c) the building owner did not agree to entry within three months of the date of the Requiring Authority's letter sent in accordance with Condition 36 above (including where the owner did not respond within

that period); or

(d) the building owner cannot, after reasonable enquiry, be found prior to completion of construction of the project.

If any of (b) to (d) above apply to a Category C Building, the Requiring Authority is not required to implement Building-Modification Mitigation to that building.

- 37. Subject to Condition 33 36 above, within six months of the assessment undertaken in accordance withConditions 32 35 and 33 36 the Requiring Authority shall write to the owner of each Category C Building advising:
  - (a) if Building-Modification Mitigation is required to achieve 40 dB LAeq(24h) inside habitable spaces; and
  - (b) the options available for Building-Modification Mitigation to the building, if required; and
  - (c) that the owner has three months to decide whether to accept Building-Modification Mitigation to the building and to advise which option for Building-Modification Mitigation the owner prefers, if the Requiring Authority has advised that more than one option is available.
- **38.** Once an agreement on Building-Modification Mitigation is reached between the Requiring Authority and the owner of a Category C Building, the mitigation shall be implemented, including any third party authorisations required, in a reasonable and practical timeframe agreed between the Requiring Authority and the owner.
- **39.** Subject to Condition <del>33</del> <u>36</u>, where Building-Modification Mitigation is required, the Requiring Authority isdeemed to have complied with Condition <del>32</del><u>37</u> if:
  - (a) the Requiring Authority has completed Building Modification Mitigation to the building; or
  - (b) an alternative agreement for mitigation is reached between the Requiring Authority and the building owner; or
  - (c) the building owner did not accept the Requiring Authority's offer to implement Building-Modification Mitigation within three months of the date of the Requiring Authority's letter sent in accordance with Condition <del>33</del> <u>36</u> (including where the owner did not respond within that period); or
  - (d) the building owner cannot, after reasonable enquiry, be found prior to completion of construction of the project.
- 40. (a) Within twelve months of completion of construction of the Project, the Requiring Authority shall prepare and provide to the Manager a post construction review report written in\_accordance with, taking into account Chapter 8 of P40 Specification for Noise Mitigation 2014, shall be provided to the Manager, which demonstrates compliance with conditions 27-41. The report shall be prepared and certified by a Suitably Qualified and Experienced Person and shall include:
  - (i) <u>a description of, and the results from, a computer noise model of the Project as</u> <u>constructed; and</u>
  - (ii) results of field measurements undertaken in accordance with NZS 6806 at a minimum of six representative PPFs identified in Schedule 4 Identified PPFs Noise Criteria Categories to verify the computer noise model.
  - (b) If the reports concludes that the sound levels exceed the Identified Noise Criteria Category at any relevant PPF, the Requiring Authority must, in consultation with the owners and occupiers of sites subject to the exceedance, provide further noise mitigation to reduce noise levels to meet the Identified Noise Criteria Category (subject to reasonable access to allow any mitigation to be implemented), and the details of any mitigation shall be certified to the Manager.
- **<u>41.</u>** The Detailed Mitigation Options shall be maintained so they retain their noise reduction performance asfar as practicable.

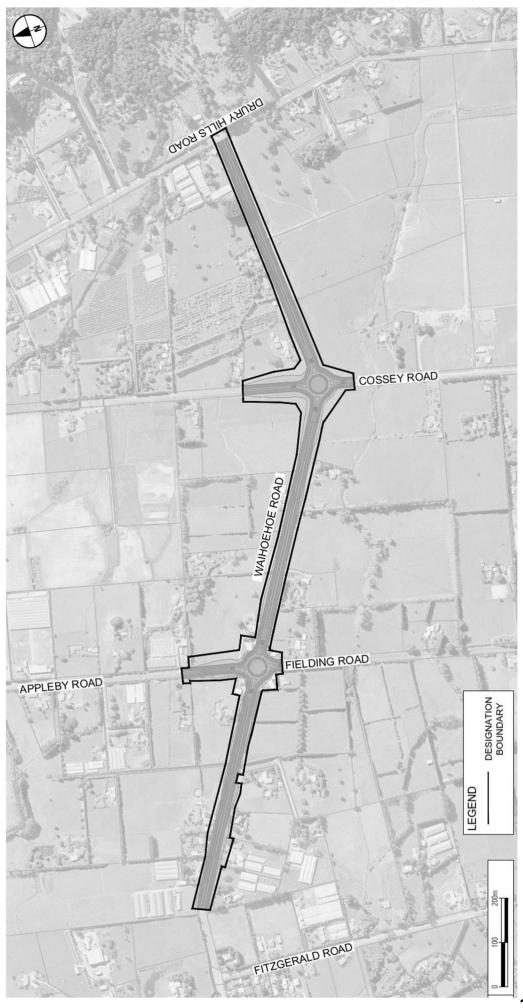
# Schedule 1: General Accordance Plans and Information

# **Project Description**

The proposed work is the construction, operation and maintenance an arterial transport corridor in Drury East along Waihoehoe Road between east of Fitzgerald Road and Drury Hills Road, including active transport facilities, and associated infrastructure. The proposed work is shown in the following Concept Plan and includes:

- (a) Upgrading and widening Waihoehoe Road for two lanes and active transport facilities;
- (b) Associated works including intersections, embankments, retaining, culverts and stormwater management systems;
- (c) Changes to local roads, where the proposed work intersects with local roads; and
- (d) Construction activities, including vegetation removal, construction compounds, lay down areas, construction traffic management and the re-grade of driveways.

Page 20 of 32



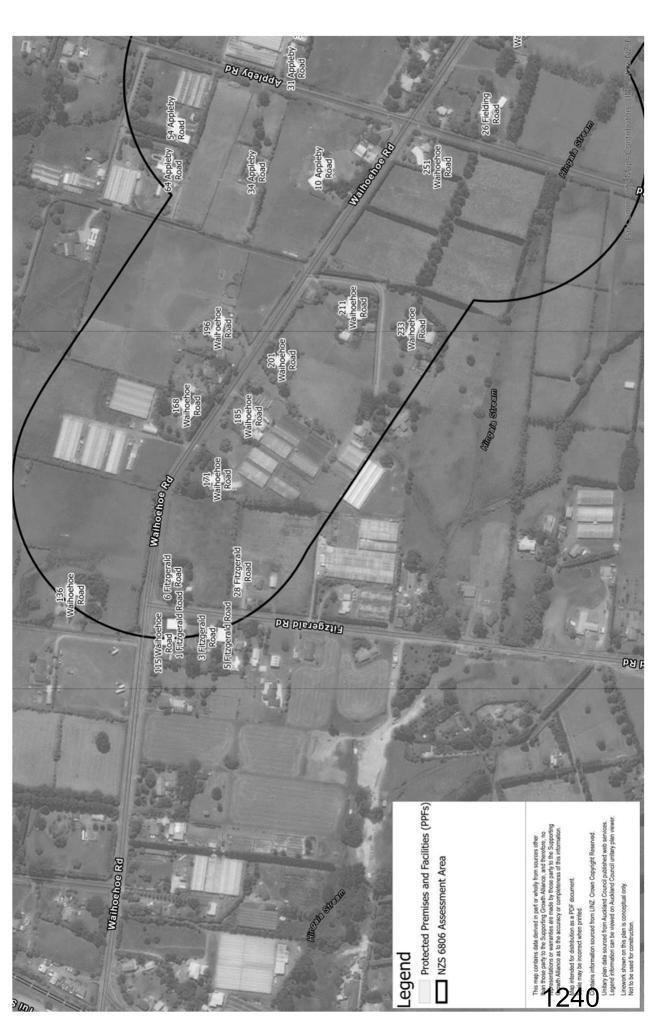
**Concept Plan** 

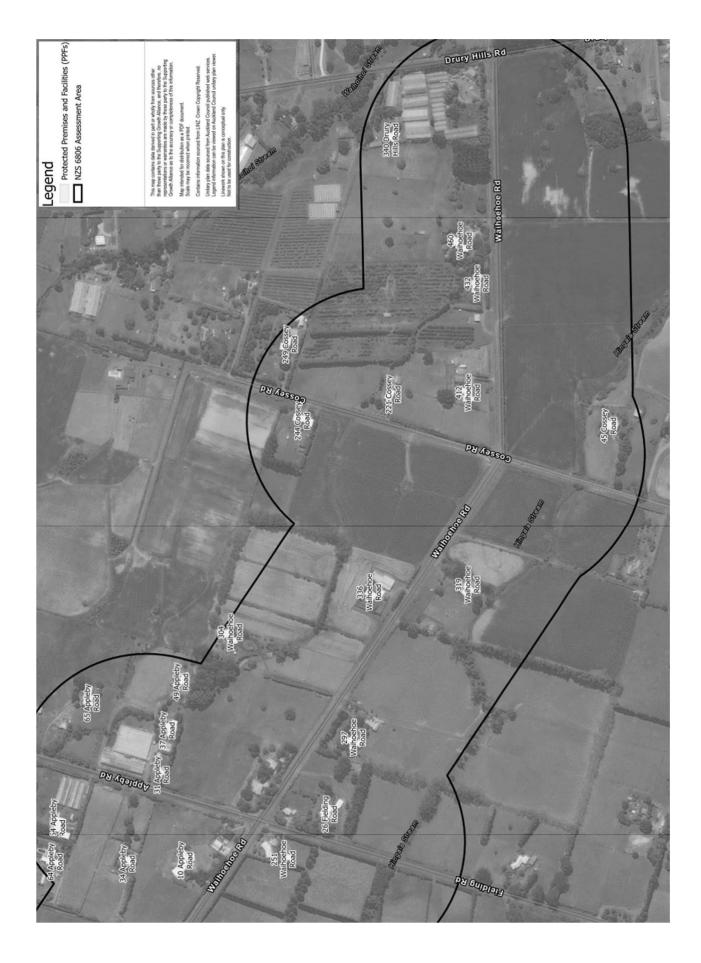
1238

# Schedule 2: Identified PPFs Noise Criteria Categories

Address	New or Altered Road	Noise Criteria Category
10 Appleby Road	Altered	A
31 Appleby Road	Altered	A
34 Appleby Road	Altered	A
37 Appleby Road	Altered	А
49 Appleby Road	Altered	А
54 Appleby Road	Altered	А
64 Appleby Road	Altered	А
65 Appleby Road	Altered	A
45 Cossey Road	Altered	А
221 Cossey Road	Altered	А
244 Cossey Road	Altered	A
249 Cossey Road	Altered	A
340 Drury Hills Road	Altered	A
26 Fielding Road	Altered	A
1 Fitzgerald Road	Altered	Α
3 Fitzgerald Road	Altered	A
5 Fitzgerald Road	Altered	А
6 Fitzgerald Road	Altered	A
28 Fitzgerald Road	Altered	A
115 Waihoehoe Road	Altered	А
136 Waihoehoe Road	Altered	A
168 Waihoehoe Road	Altered	В
171 Waihoehoe Road	Altered	Α
185 Waihoehoe Road	Altered	А
196 Waihoehoe Road	Altered	А
201 Waihoehoe Road	Altered	А
211 Waihoehoe Road	Altered	А
233 Waihoehoe Road	Altered	А
251 Waihoehoe Road	Altered	А
297 Waihoehoe Road	Altered	А
304 Waihoehoe Road	Altered	A
319 Waihoehoe Road	Altered	A
336 Waihoehoe Road	Altered	А
412 Waihoehoe Road	Altered	Α
432 Waihoehoe Road	Altered	A
460 Waihoehoe Road	Altered	A

# **PPF Location Plans**





Proposed Conditions for the NoR D4 Designation

# Abbreviations and Definitions

Acronym/Term	Definition
Activity sensitive to noise	For the purpose of Condition 20, an activity sensitive to noise is any dwelling, visitor accommodation, boarding house, marae, papakāinga, integrated residential development, retirement village, supported residential care, care centre, lecture theatre in a tertiary education facility, classroom in an education facility and healthcare facility with an overnight stay facility.
AUP	Auckland Unitary Plan
ARI	Annual Recurrence Interval
Average increase in flood hazard	Flow depth times velocity.
BPO or Best Practicable Option	Has the same meaning as in section 2 of the RMA 1991.
СЕМР	Construction Environmental Management Plan
Certification of management plans	Confirmation from the Manager that a plan has been prepared in accordance with the condition to which it relates.
	A management plan shall be deemed certified:
	<ul> <li>(a) where the Requiring Authority has received written confirmation from Council that a management plan is certified; or</li> <li>(b) twenty working days from the submission of a management plan where no written confirmation of certification has been received.</li> </ul>
Certification of material changes to management plans	Confirmation from the Manager that a <del>plan or</del> material change to a plan has been prepared in accordance with the condition to which it relates.
μαιιο	A management plan shall be deemed certified:
	<ul> <li>(a) where the Requiring Authority has received written confirmation from Council that a management plan is certified; or</li> <li>(b) five working days from the submission of a management plan where no written confirmation of certification has been received.</li> </ul>
	A material change to a management plan shall be deemed certified:
	<ul> <li>(a) where the Requiring Authority has received written confirmation from Council that the material change to the management plan is certified; or</li> </ul>
	(b) ten working days from the submission of the material change to the management plan where no written confirmation of certification has been received.
СНІ	Auckland Council Cultural Heritage Inventory
CNVMP	Construction Noise and Vibration Management Plan
CNVMP Schedule or Schedule	A schedule to the CNVMP
Completion of Construction	When construction of the project (or part of the project) is complete and it is available for use.

Construction Works	Activities undertaken to construct the project excluding Enabling Works.	
Council	Auckland Council	
CPTED	Crime prevention through environmental design	
СТМР	Construction Traffic Management Plan	
Effect	Has the same meaning as in section 3 of the RMA 1991	
Enabling works	<ul> <li>Includes, but is not limited to, the following and similar activities:</li> <li>geotechnical investigations (including trial embankments);</li> <li>archaeological site investigations;</li> <li>formation of access for geotechnical investigations;</li> <li>establishment of site yards, site entrances and fencing;</li> <li>constructing and sealing site access roads;</li> <li>demolition or removal of buildings and structures;</li> <li>relocation of services; and</li> <li>establishment of mitigation measures (such as erosion and sediment control measures, temporary noise walls, earth bunds and planting).</li> </ul>	
Flood prone area	A potential ponding area that relies on a single culvert for drainage and does not have an overland flow path.	
Habitable floor	Any room (floor) in an authorised building <u>existing at the start of detailed</u> <u>design for a Stage of Work which is</u> used for residential living activity, excluding a laundry, bathroom, toilet or any room used solely as an entrance hall, passageway or garage.	
Habitable floor level that has existing flooding	Where the flood level using the pre project model scenario is above the existing authorised the habitable floor level.	
HA <u>H</u> MP	Historic Heritage and Archaeology Management Plan	
Heavy Vehicle	A motor vehicle having a gross laden weight exceeding 3500 kg	
HNZPT	Heritage New Zealand Pouhere Taonga	
HNZPTA	Heritage New Zealand Pouhere Taonga Act 2014	
Manager	The Manager – Resource Consents of the Auckland Council, or authorised delegate.	
Maximum Probable Development	Design case for consideration of future flows allowing for development within a catchment that takes into account the maximum impervious surface limits of the current zone or, if the land is zoned Future Urban in the Auckland Unitary Plan, the probable level of development arising from zone changes.	
MID	Maintenance in Design	
Network Utility Operator	Has the same meaning as set out in section 166 of the RMA.	

NOR	Notice of Requirement
NUMP	Network Utilities Management Plan
NZAA	New Zealand Archaeological Association
NZTM	New Zealand Transverse Mercator [coordinates system]
Outline Plan	An outline plan prepared in accordance with section 176A of the RMA.
Project Liaison Person	The person or persons appointed for the duration of the project's Construction Works to be the main point of contact for persons wanting information about the project or affected by the Construction Works.
Pre-project development	Existing site condition prior to the project (including existing buildings and roadways).
Post-project development	Site condition after the project has been completed (including existing and new buildings and roadways).
Protected Premises and Facilities (PPF)	Protected Premises and Facilities as defined in New Zealand Standard NZS 6806:2010: Acoustics – Road-traffic noise – New and altered roads.
Requiring Authority	Has the same meaning as section 166 of the RMA and for this Designation is Auckland Transport (AT).
RMA	Resource Management Act (1991)
S <u>E</u> CMP	Stakeholder Engagement and Communications Management Plan
SID	Safety in Design
Stage of Work	Any physical works that require the development of an Outline Plan.
Start of Construction	The time when Construction Works (excluding Enabling Works) start.
Suitably Qualified and Experienced Person	A person (or persons) who can provide sufficient evidence to demonstrate their suitability and competence.
ULDMP	Urban and Landscape Design Management Plan

Page 3 of 32

effects of those activities or Stage of Work, which may include:

- (i) Network Utilities Management Plan;
- (ii) Construction Noise and Vibration Management Plan;
- (iii) Urban and Landscape Design Management Plan; and
- (iv) <u>Historic</u> Heritage and Archaeology Management Plan;
- (vii) Construction Environmental Management Plan; and

(viii) Construction Traffic Management Plan.

### 7. Management Plans

- (a) Any management plan shall:
  - (i) be prepared and implemented in accordance with the relevant management plan condition (refer to Conditions 8 to 23);
  - (ii) be prepared by a Suitably Qualified and Experienced Person(s);
  - (iii) include sufficient detail relating to the management of effects associated with the relevant activities and/or Stage of Work to which it relates;
  - (iv) summarise comments received from Mana Whenua and other stakeholders as required by the relevant management plan condition, along with a summary of where comments have:
    - A. been incorporated; and
    - B. where not incorporated, the reasons why;
  - (v) be submitted as part of an Outline Plan pursuant to s176A of the RMA, with the exception of SECMPs, CEMPs, CTMPs and CNVMP Schedules; and
  - (vi) once finalised, uploaded to the project website or equivalent virtual information source.
- (b) Any management plan developed in accordance with Condition 7(a) may:
  - be submitted in parts or in stages to address particular activities (e.g. design or construction aspects) a Stage of Work of the project, or to address specific activities authorised by the designation;
  - (ii) except for material changes, be amended to reflect any changes in design, construction methods or management of effects without further process; and
  - (iii) if there is a material change required to a management plan which has been submitted with an Outline Plan in accordance with Condition 6, the revised part of the plan shall be submitted to the Council as an update to the Outline Plan or for Certification as soon as practicable following identification of the need for a revision.
- (c) Any material changes to the SECMPs, CEMPs or CTMPs are to be submitted to the Council forinformation.

Advice Note: Material change will include amendment to any base information informing the management plan or any process, procedure or method of the management plan which has the potential to increase adverse effects on a particular value. For clarity changes to personnel and contact schedules do not constitute a material change.

### 8. Cultural Advisory Report

- (a) At least six (6) months prior to the start of detailed design for a Stage of Work, Mana Whenua shall be invited to prepare a Cultural Advisory Report for the project.
- (b) The objective of the Cultural Advisory Report is to assist in understanding and identifying Ngā ngā Taonga taonga Tuku tuku Iho iho no ngā tūpuna ('treasures handed down by our ancestors') affected by the project, to inform theirmanagement and protection. To achieve the objective, Requiring Authority shall invite Mana Whenua to prepare a Cultural Advisory Report that:
  - (i) identifies the cultural sites, landscapes and values that have the potential to be affected by the construction and operation of the project;
  - (ii) sets out the desired outcomes for management of potential effects on cultural sites, landscapes and values;
  - (iii) identifies traditional cultural practices within the area that may be impacted by the project;
  - (iv) identifies opportunities for restoration and enhancement of identified cultural sites, landscapes and values within the project area;
  - taking into account the outcomes of (i) to (iv) above, identify cultural matters and principles that should be considered in the development of the Urban and Landscape Design Management Plan and <u>Historic</u> Heritage and Archaeological Management Plan, and the Cultural Monitoring Plan referred to in Condition <u>17-18</u>; and

Page 5 of 32

- (vi) identifies and (if possible) nominates traditional names along the project alignment. Noting there may be formal statutory processes outside the project required in any decisionmaking.
- (c) The desired outcomes for management of potential effects on cultural sites, landscapes and values identified in the Cultural Advisory Report shall be discussed with Mana Whenua and those outcomes reflected in the relevant management plans where practicable.
- (d) Conditions 8(b) and 8(c) above will cease to apply if:
  - Mana Whenua have been invited to prepare a Cultural Advisory Report by a date at least
     6 months prior to start of Construction Works; and
  - (ii) Mana Whenua have not provided a Cultural Advisory Report within six months prior to start of Construction Works.

### 9. Urban and Landscape Design Management Plan (ULDMP)

- (a) A ULDMP shall be prepared prior to the Start of Construction for a Stage of Work.
- (b) The objective of the ULDMP(s) is to:
  - (i) enable integration of the project's permanent works into the surrounding landscape and urban context; and
  - ensure that the project's manages potential adverse landscape and visual effects are avoided, remedied or mitigated as far as practicable and it contributes to a quality urban environment.
- (c) The ULDMP shall be prepared with reference to the following documents as they relate to urban arterial streets:
  - (i) Auckland Transport's Urban Roads and Streets Design Guide
  - (ii) Waka Kotahi Urban Design Guidelines: Bridging the Gap (2013) or any subsequent updated version;
  - (iii) Waka Kotahi Landscape Guidelines (2013) or any subsequent updated version; and
  - (iv) Waka Kotahi P39 Standard Specification for Highway Landscape Treatments (2013) or any subsequent updated version.
- (d) To achieve the objective, the ULDMP(s) shall provide details of how the project:
  - (i) is designed to integrate with the adjacent urban (or proposed urban) and landscape context, including the surrounding existing or proposed topography, urban environment (i.e. centres and density of built form), <u>natural environment</u>, landscape character and open space zones;
  - (ii) provides appropriate walking and cycling connectivity to, and interfaces with, existing or proposed adjacent land uses, <u>public transport infrastructure</u> and walking and cycling connections;
  - (iii) promotes inclusive access (where appropriate); and
  - (iv) promotes a sense of personal safety by aligning with best practice guidelines, such as:
    - A. Crime Prevention Through Environmental Design (CPTED) principles;
    - B. Safety in Design (SID) requirements; and
    - C. Maintenance in Design (MID) requirements and anti-vandalism/anti-graffiti measures.
- 10. (a) The ULDMP(s) shall include:
  - a concept plan which depicts the overall landscape and urban design concept, and explain the rationale for the landscape and urban design proposals;
  - developed design concepts, including principles for walking and cycling facilities and public transport; and
  - (iii) landscape and urban design details that cover the following:
    - A. road design elements such as <u>intersection form</u>, earthworks contouring including cut and fill batters, benching, spoil disposal sites, median width and treatment, roadsidewidth and treatment;
    - B. roadside elements such as lighting, fencing, wayfinding and signage;

- C. architectural and landscape treatment of all major structures, including bridges and retaining walls;
- D. architectural and landscape treatment of noise barriers;
- E. landscape treatment of permanent stormwater control wetlands and swales;
- F. integration of passenger transport;
- G. pedestrian and cycle facilities including paths, road crossings and dedicated pedestrian/ cycle bridges or underpasses;
- H. integration of open space linkages;
- I. <u>historic heritage items places</u> with reference to the HA<u>H</u>MP in Condition 2<u>25;</u> and
- <u>J.</u> re-instatement of construction and site compound areas, driveways, accessways and fences-<u>; and</u>
- K. visual screening of temporary construction areas and site compound areas adjacent to urban properties.
- (a) The ULDMP shall also include the following planting details and maintenance requirements:
   (i) planting design details including:
  - A. street trees, shrubs and ground cover suitable for berms. Where practicable, mature trees and native vegetation should be retained;
  - B. where practicable, mature trees and native vegetation should be retained;
  - C. treatment of fill slopes <u>and residual land</u> to integrate with adjacent land use<u>s</u>, streams, riparian margins and open space zones, <u>including ecological</u> <u>linkages identified in the Drury-Ōpāheke Structure Plan or any subsequent</u> <u>plan</u>;
  - D. planting of stormwater wetlands;
  - E. integration of any planting requirements required by conditions of any resource consents for the project; and
  - F. re-instatement planting of construction and site compound areas as appropriate.
  - a planting programme including the staging of planting in relation to the construction programme which shall, as far as practicable, include provision for planting within each planting season following completion of works in each Stage of Work; and
  - (iii) detailed specifications and a two year maintenance plan relating to the following:
    - A. weed control and clearance;
    - B. pest animal management (to support plant establishment);
    - C. ground preparation (top soiling and decompaction);
    - D. mulching; and
    - E. plant sourcing and planting, including hydroseeding and grassing-, and use of eco-sourced species for restoration purposes; and
    - <u>F.</u> restoration planting which remedies the loss of ecosystem services provided by vegetation identified for removal, including the replacement of planting which fails to establish.
  - (iv) <u>a maintenance plan in accordance with the Waka Kotahi P39 Standard Specification</u> forHighway Landscape Treatments (2013) or any subsequent updated version.
  - (b) Mana Whenua shall be invited to participate in the development of the ULDMP(s) to provide input into relevant cultural landscape and design matters including how desired outcomes for management of potential effects on cultural sites, landscapes and values identified and discussed in accordance with Condition 8 may be reflected in the ULDMP.
  - (c) The Parks Planning Team Leader shall be invited to participate in the development of the ULDMP(s) to provide input into any open space matters including how desired outcomes for avoiding, remedying or mitigating the Project's adverse effects on open space zoned land and associated linkages may be reflected in the ULDMP.

Page 7 of 32

### 12. Flood Hazard

- (a) Where relevant to the Stage of Work, detailed design shall demonstrate that:
  - (i) the Waipokapū (Hays) Stream generally located at NZTM 1774655, 5894718 and shownin Schedule 1 shall be crossed by a bridge; and
  - (ii) the Waihoehoe Stream generally located at NZTM 1774158, 5892809 and shown in Schedule 1 shall be crossed by a bridge.
- (b) The project shall be designed to achieve the following flood risk outcomes:
  - (i) no increase in flood levels for existing authorised habitable floors that are already subject o flooding;
  - (ii) no increase in the number of habitable floors subject to flooding;
  - (iii) no more than a 10% reduction in freeboard for existing authorised habitable floors;
  - (iv) no increase of more than 50mm in flood level on land zoned for urban or future urban development where there is no existing dwelling;
  - (v) no new flood prone areas; and
  - (vi) no more than a 10% average increase of flood hazard (defined as flow depth times velocity) for main access to <del>authorised</del> habitable dwellings <u>existing at the start of</u> <u>detailed design for a Stage of Work</u>.
- (c) Compliance with this condition shall be demonstrated in the Outline Plan, which shall include flood modelling of the pre-project and post-project 100 year ARI flood levels (for Maximum Probable Development land use and including climate change).
- (d) Where the above outcomes can be achieved through alternative measures outside of the designation such as flood stop banks, flood walls, raising existing authorised habitable floor level and new overland flow paths, the Outline Plan shall include confirmation that any necessary landowner and statutory approvals have been obtained for that work.

### 13. Design response to wetlands within designation

The Outline Plan shall demonstrate how the Project and associated Construction Works will avoid adverse effects on wetlands within the designation, particularly in relation to the proposed alignment and design of the road carriageway, including the provision of bridges within the carriageway design.

### 14. Existing property access, on-site parking and manoeuvring areas

Where the accessibility, location and/or design of property vehicle access (including vehicle crossings and accessways), on-site parking and manoeuvring areas which exist at the time the Outline Plan is submitted are altered by the project, the Requiring Authority shall consult with the directly affected landowner regarding the required changes at least 6 months prior to the Start of Construction, and the Outline Plan shall demonstrate how the affected areas will be relocated or reinstated to achieve compliance with relevant AUP standards (or any subsequent standards) or to a similar location and standard to that existing, unless otherwise agreed with the affected landowner.

### **Construction Conditions**

### 15. Construction Environmental Management Plan (CEMP)

- (a) A CEMP shall be prepared prior to the Start of Construction for a Stage of Work.
- (b) A CEMP shall be implemented during the Stage of Work to which it relates
- (c) The objective of the CEMP is to set out the management procedures and construction methods to be undertaken to, avoid, remedy or mitigate any adverse effects associated with Construction Works as far as practicable. To achieve the objective, the CEMP shall include:
  - (i) the roles and responsibilities of staff and contractors;
  - (ii) details of the site or project manager and the project Liaison Person, including their contact details (phone and email address);
  - (iii) the Construction Works programmes and the staging approach, and the proposed hours of work;

Page 8 of 32

- (iv) the proposed site layouts (including construction yards), locations of refuelling activities and construction lighting;
- (v) methods for controlling dust and the removal of debris and demolition of construction materials from public roads or places;
- (vi) methods for providing for the health and safety of the general public;
- (vii) measures to mitigate flood hazard effects such as siting stockpiles out of floodplains, minimising obstruction to flood flows, actions to respond to warnings of heavy rain;
- (viii) procedures for incident management;
- (ix) procedures for the refuelling and maintenance of plant and equipment to avoid discharges of fuels or lubricants to Watercourses;
- (x) measures to address the storage of fuels, lubricants, hazardous and/or dangerous materials, along with contingency procedures to address emergency spill response(s) and clean up;
- (xi) procedures for responding to complaints about Construction Works; and
- (xii) methods for amending and updating the CEMP as required.
- (b) Any CEMP prepared for a Stage of Work shall be submitted to Council for information at least ten working days before the Start of Construction for a Stage of Work.

### 16. Stakeholder Engagement and Communications Management Plan (SECMP)

- (a) A SECMP shall be prepared in consultation with Council at least 6 months prior to the Start of Construction for a Stage of Work.
- (b) A SECMP shall be implemented during the Stage of Work to which it relates.
- (c) The objective of the SCMP is to identify how the public and stakeholders (including directly affected and adjacent owners and occupiers of land) will be <u>engaged and</u> communicated with throughout the ConstructionWorks. To achieve the objective, the SECMP shall include:
  - the contact details for the project Liaison Person. These details shall be on the project website, or equivalent virtual information source, and prominently displayed at the main entrance(s) to the site(s);
  - the procedures for ensuring that there is a contact person available for the duration of Construction Works, for public enquiries or complaints about the Construction Works;
  - (iii) methods for engaging with Mana Whenua, to be developed in consultation with Mana Whenua;
  - (iv) a list of stakeholders, organisations, businesses <u>(including representative groups)</u> and persons who will becommunicated <u>engaged</u> with <u>such as directly affected landowners</u> and immediately adjoining landowners, educational facilities; community groups and facilities, residents' organisations, Council and the Franklin and Papakura Local <u>Boards.</u>;
  - (v) methods to communicate <u>key project milestone and</u> the proposed hours of construction activities including outside of normal working hours and on weekends and public holidays, to <u>the parties identified in (iv) above</u> surrounding businesses and residential communities; and
  - (vi) linkages and cross-references to <u>engagement, consultation and</u> communication methods set out in other conditions and management plans where relevant.

(d) Any SECMP prepared for a Stage of Work shall be submitted to Council for information ten working days prior to the Start of Construction for a Stage of Work.

### 17. Complaints Register

- (a) At all times during Construction Works, a record of any complaints received about the ConstructionWorks shall be maintained. The record shall include:
  - (i) the date, time and nature of the complaint;
  - (ii) the name, phone number and address of the complainant (unless the complainant wishes to remain anonymous);
  - (iii) measures taken to respond to the complaint (including a record of the response provided to the complainant) or confirmation of no action if deemed appropriate;

- (iv) the outcome of the investigation into the complaint; and
- (v) the weather conditions at the time of the complaint (as far as reasonably practicable), including wind direction and approximate wind speed if the complaint relates to air quality or noise and where weather conditions are relevant to the nature of the complaint; and
- (vi) any other activities in the area, unrelated to the project that may have contributed to the complaint, such as non-project construction, fires, traffic accidents or unusually dusty conditions generally.
- (b) <u>The Requiring Authority will acknowledge receipt of a complaint related to Construction Works within</u> <u>24 hours and shall respond in full to such complaint as soon as practicable and no later than 10 Days</u> <u>after the complaint was received, except where urgency is indicated, in which case the Requiring</u> <u>Authority shall use its best endeavors to respond within 2 hours.</u>
- (c) A copy of the Complaints Register required by this condition shall be made available to the Manager upon request as soon as practicable after the request is made.

### 18. Cultural Monitoring Plan

- (a) Prior to the start of Construction Works, a Cultural Monitoring Plan shall be prepared by a Suitably Qualified and Experienced Person(s) identified in collaboration with Mana Whenua.
- (b) The objective of the Cultural Monitoring Plan is to identify methods for undertaking cultural monitoring to assist with management of any cultural effects during Construction Works.
- (c) The Cultural Monitoring Plan shall include:
  - (i) requirements for formal dedication or cultural interpretation to be undertaken prior to start of Construction Works in areas identified as having significance to Mana Whenua;
  - (ii) requirements and protocols for cultural inductions for contractors and subcontractors;
  - (iii) identification of activities, sites and areas where cultural monitoring is required during particular Construction Works;
  - (iv) identification of personnel to undertake cultural monitoring, including any geographic definition of their responsibilities; and
  - (v) details of personnel to assist with management of any cultural effects identified during cultural monitoring, including implementation of any accidental discovery protocols under condition <u>22 26</u>.
- (d) If Enabling Works involving soil disturbance are undertaken prior to the start of Construction Works, an Enabling Works Cultural Monitoring Plan shall be prepared by a Suitably Qualified and Experienced Person identified in collaboration with Mana Whenua. This plan may be prepared as astandalone Enabling Works Cultural Monitoring Plan or be included in the main Construction WorksCultural Monitoring Plan.

**Advice Note:** Where appropriate, the Cultural Monitoring Plan shall align with the requirements of other conditions of the designation and resource consents for the project which require monitoring during Construction Works.

### 19. Construction Traffic Management Plan (CTMP)

- (a) A CTMP shall be prepared prior to the Start of Construction for a Stage of Work <u>based on traffic</u> volumes and movements and the transport network that is in place immediately prior to the start of Construction Works and shall take into account any other transport works that are planned to occur during the Construction Works.
- (b) <u>A CTMP shall be implemented during the Stage of Work to which it relates.</u>
- (c) The objective of the CTMP is to avoid, remedy or mitigate, as far as practicable, adverse construction traffic effects. To achieve this objective, the CTMP shall include:
  - methods to manage the effects of temporary traffic management activities on traffic <u>and</u> minimise delays to road users during peak traffic periods, and particularly public transport at all times, especially bus travel times;
  - (ii) measures to ensure the safety of all transport users;
  - (iii) the estimated numbers, frequencies, routes and timing of traffic movements, including

any specific non-working or non-movement hours to manage vehicular and pedestrian traffic near <u>open spaces and</u> schools or to manage traffic congestion;

- (iv) site access routes and access points for heavy vehicles, the size and location of parking areas for plant, construction vehicles and the vehicles of workers and visitors;
- (v) identification of detour routes and other methods to ensure the safe management and maintenance of traffic flows, including pedestrians and cyclists, on existing roads, with road closures to be carried out at times of lowest traffic;
- (vi) <u>methods to maintain access, turnaround locations and set down areas for bus</u> routes (including school buses);
- (vii) methods to maintain <u>public and private</u> vehicle access to property and/or private roads where practicable,or to provide alternative access arrangements when it will not be;
- (viii) the management approach to loads on heavy vehicles, including covering loads of fine material, the use of wheel-wash facilities at site exit points and the timely removal of any material deposited or spilled on public roads; and
- (ix) methods that will be undertaken to communicate traffic management measures to affected road users (e.g. residents/public/stakeholders/emergency services).in addition to the consultation requirements set out in Condition 16.
- (d) Auditing, monitoring and reporting requirements relating to traffic management activities shall beundertaken in accordance with the Waka Kotahi Code of Practice for Temporary Traffic Management.

(c) Any CTMP prepared for a Stage of Work shall be submitted to Council for information ten working days prior to the Start of Construction for a Stage of Work.

### 20. Construction Noise Standards

(a) Construction noise shall be measured and assessed in accordance with NZS6803:1999 Acoustics – Construction Noise and shall comply with the noise standards set out in the following table as far as practicable:

Day of week	Time period	L <sub>Aeq</sub> (15min)	L <sub>AFmax</sub>	
	Occupied activity sensitive to noise			
Weekday	0630h - 0730h	55 dB	75 dB	
	0730h - 1800h	70 dB	85 dB	
	1800h - 2000h	65 dB	80 dB	
	2000h - 0630h	45 dB	75 dB	
Saturday	0630h - 0730h	55 dB	75 dB	
	0730h - 1800h	70 dB	85 dB	
	1800h - 2000h	45 dB	75 dB	
	2000h - 0630h	45 dB	75 dB	
Sunday and Public Holidays	0630h - 0730h	45 dB	75 dB	
	0730h - 1800h	55 dB	85 dB	
	1800h - 2000h	45 dB	75 dB	
	2000h - 0630h	45 dB	75 dB	

### Table 18-20.1: Construction noise standards

Page 11 of 32

Other occupied buildings			
All	0730h – 1800h	70 dB	
	1800h – 0730h	75 dB	

Where compliance with the noise standards set out in the Table  $48 \underline{20}$ .1 above is not practicable, and unless otherwise provided for in the CNVMP, then the methodology in Condition  $\underline{21}$ .23 shall apply.

### 21. Construction Vibration Standards

(a) Construction vibration shall be measured in accordance with ISO 4866:2010 Mechanical vibration and shock – Vibration of fixed structures – Guidelines for the measurement of vibrations and evaluation of their effects on structures and shall comply with the vibration standards set out in thefollowing table as far as practicable.

### Table 19-21.1 Construction vibration criteria

Receiver	Details	Category A <u>*</u>	Category B <u>**</u>
Occupied Activities sensitive to noise	Night-time 2000h - 0630h	0.3mm/s ppv	2mm/s ppv
	Daytime 0630h - 2000h	2mm/s ppv	5mm/s ppv
Other occupied buildings	Daytime 0630h - 2000h	2mm/s ppv	5mm/s ppv
All other buildings	At all other times	Tables 1 and 3 of DIN4150- 3:1999	

\*Category A criteria adopted from Rule E25.6.30.1 of the AUP

\*\*Category B criteria are based on DIN 4150-3:1999 building damage criteria for daytime

(b) Where compliance with the vibration standards set out in Table <u>19</u> <u>21</u>.1 above is not practicable, and unless otherwise provided for in the CNVMP-as required by Condition <u>20(c)(x)</u>, then the methodology in Condition <u>21-23</u> shall apply.

### 22. Construction Noise and Vibration Management Plan (CNVMP)

- (a) A CNVMP shall be prepared prior to the Start of Construction for a Stage of Work.
- (b) A CNVMP shall be implemented during the Stage of Work to which it relates.
- (c) The objective of the CNVMP is to provide a framework for the development and implementation of the Best Practicable Option for the management of preventing or minimising construction noise and vibration effects to achieve the construction noise and vibration standards set out in Conditions 18-20 and 19 21 to the extent practicable. To achieve this objective, the CNVMP shall be prepared in accordance with Annex E2 of the New Zealand Standard NZS6803:1999 'Acoustics Construction Noise' (NZS6803:1999) and shall as a minimum, address the following:
  - (i) description of the works and anticipated equipment/processes;
  - (ii) hours of operation, including times and days when construction activities would occur;
  - (iii) the construction noise and vibration standards for the project;
  - (iv) identification of receivers where noise and vibration standards apply;
  - (v) <u>a hierarchy of management and mitigation options, including prioritisng the management of construction activities to avoid night works and other sensitive times; and-</u>
  - (vi) identification of the Best Practicable Option;
  - (vii) methods and frequency for monitoring and reporting on construction noise and vibration;
  - (viii) procedures for communication and engagement with nearby residents and stakeholders, including notification of proposed construction activities, the period of construction activities, and management of noise and vibration complaints;
  - (ix) contact details of the project Liaison Person;

- (x) procedures for the regular training of the operators of construction equipment to minimise noise and vibration as well as expected construction site behaviours for all workers;
- (xi) identification of areas where compliance with the noise (Condition <u>18-20</u>) and/or vibration standards (Condition <u>19 21</u> Category A or Category B) will not be practicable and the specificmanagement controls to be implemented <u>where the methodology in Condition 23</u> <u>does not apply</u> and consultation requirements with owners and occupiers of affected sites;
- (xii) procedures and requirements for the preparation of a Schedule to the CNVMP (Schedule) for those areas where compliance with the noise (Condition 18-20) and/or vibration standards(Condition 19-21 Category B) will not be practicable and where sufficientinformation is not available at the time of the CNVMP to determine the area specific management controls (Condition 17 (c)(x));
- (xiii) procedures for:
  - A. communicating with affected receivers, where measured or predicted vibration from construction activities exceeds the <u>Category A</u> vibration criteria of Condition <del>19</del>-<u>21</u>; and
  - B. assessing, mitigating and monitoring vibration where measured or predicted vibration from construction activities exceeds the Category B <u>A</u> vibration criteria of Condition <del>19</del> <u>21</u>, including the requirement to undertake building condition surveys before and after works to determine whether any damage has occurred as a result of construction vibration; and
- (xiv) requirements for review and update of the CNVMP.

### 23. Schedule to a CNVMP

- (a) Unless otherwise provided for in a CNVMP, a <u>A</u> Schedule to the CNVMP (Schedule) shall be prepared in consultation with the owners and occupiers of sites subject to the Schedule, when:
  - (i) construction noise is either predicted or measured to exceed the noise standards in Condition 18-20, except where the exceedance of the L<sub>Aeq</sub> criteria is no greater than 5 decibels and does not exceed:
    - A. 0630 2000: 2 period of up to 2 consecutive weeks in any 2 months; or
    - B. 2000 0630: 1 period of up to 2 consecutive nights in any 10 days;
  - (ii) construction vibration is either predicted or measured to exceed the Category B standard at the receivers in Condition 19-21.
- (b) The objective of the Schedule is to set out the Best Practicable Option <u>measures</u> for the <u>management of</u> <u>preventing or minimising</u> noise and/or vibration effects <u>for the duration</u> of the construction activity <u>to which</u> <u>it relates</u> beyond those measures set out in the CNVMP. The Schedule shall <u>as a minimum set out</u> include details such as:
  - (i) construction activity location, start and finish times;
  - (ii) the nearest neighbours to the construction activity;
  - (iii) the predicted noise and/or vibration level for all receivers where the levels are predicted or measured to exceed the applicable standards in Conditions <del>18</del>-<u>20</u> and <del>19</del> <u>21</u> and the duration of the exceedance;
  - (iv) the proposed mitigation <u>options that have been selected</u>, and the options that have been <u>discounted as being impracticable and the reasons why:</u>
  - (v) the proposed communication with neighbours documentation of the consultation undertaken with owners and occupiers of sites subject to the Schedule, and how consultation has and has not been taken into account. The consultation shall be in addition to the requirements set out in Condition 16; and
  - (vi) location, times and types of monitoring.
- (c) When construction vibration from a construction activity is either predicted or measured to exceed the Category B standard at the receivers in Condition 21, the construction activity shall not commence until a Suitably Qualified and Experienced Person has undertaken a building condition survey (provided the owner and/or occupier has agreed to such survey). The building condition survey shall as a minimum include, but not be limited to, the following:
  - (i) <u>determination of building classification: commercial, industrial, residential or a historic or</u> <u>sensitive structure;</u>
  - (ii) determination of building specific vibration damage risk thresholds; and

- (iii) recording (including photographs) the major features of the buildings including location, type, construction (including foundation type), age and present condition, including existing levels of any aesthetic damage or structural damage.
- (d) The building condition survey and specific Best Practicable Option measures to prevent and minimise vibration effects for the duration of the construction activity to which it relates beyond those measures set out in the CNVMP shall be added as a Schedule. The Schedule shall be prepared in consultation with the owners and occupiers of buildings subject to the Schedule, and as a minimum, contain the information set out in (b) above and the findings of the building pre-condition survey.
- (e) Vibration monitoring shall be undertaken and continue throughout the construction activity covered by the Schedule. Following completion of the activity, a building condition survey shall be undertaken to determine if any damage has occurred as a result of construction vibration, and any such damage shall be repaired by the Requiring Authority
- (f) The Schedule shall be submitted to the Manager Council for certification at least 5 working days, except in unforeseen circumstances, in advance of Construction Works that are covered by the scope of the Schedule and shall form part of the CNVMP.
- (g) Where material changes are made to a certified Schedule, the Requiring Authority shall consult the owners and/or occupiers of sites and buildings subject to the Schedule prior to submitting the amended Schedule to the Manager for certification in accordance with (f) above. The amended Schedule shall document the consultation undertaken with those owners and occupiers, and how consultation outcomes have and have not been taken into account.

### 24. Historic Heritage Outcomes

- (a) <u>The Requiring Authority shall design and implement the construction, operation and maintenance of the</u> <u>Project to achieve the following historic heritage outcomes:</u>
  - (i) <u>To deliver positive historic heritage opportunities and outcomes.</u>
  - (ii) To avoid as far as practicable, adverse effects on historic heritage places.
  - (iii) <u>Where avoidance of adverse effects cannot be achieved; remedy or mitigate all adverse effects</u> on historic heritage places as far as practicable.
- (b) <u>To achieve the outcomes listed in (a) above, the Requiring Authority shall engage a suitably qualified and experienced person or persons (the nominated heritage specialist(s)) to supervise Construction Works affecting historic heritage places, and these details shall be provided to the Manager (in consultation with the Manager: Heritage Unit) prior to Construction Works commencing.</u>

### 25. <u>Historic</u> Heritage and Archaeology Management Plan (HA<u>H</u>MP)

- (a) A HAHMP shall be prepared by the nominated heritage specialist(s) in consultation with Council, and HNZPT and in engagement with Mana Whenua prior to the Start of Construction for a Stage of Work and provided to the Manager (in consultation with the Manager: Heritage Unit) for certification.
- (b) The objective of the HA<u>H</u>MP is to protect historic heritage and to remedy and mitigate any residualeffects as far as practicable set out methods and procedures to achieve the historic heritage outcomes listed in Condition 24(a).
- (c) The HHMP shall be prepared with up-to-date information. This additional information shall be provided to council prior to the lodgment of the HHMP to streamline the certification process. This includes, but not limited to:
  - (i) Any archaeological assessments, heritage impact or cultural assessments, granted authorities, final archaeological reports and updated site record forms (CHI and New Zealand Archaeological Association ArchSite) prepared/submitted since time of the granting of any designation;
  - (ii) Additional areas of survey and investigation undertaken as part of the project which include (but are not limited to) the following:
    - A. Areas adjoining and proximate to the routes of early roads and pathways.

Page 14 of 32

(iii) Further assessment and field survey of historic heritage by the nominated heritage specialist(s) which include (but are not limited to) the following:

A. Brick utility building, 31 Ponga Road (CHI 22281).

- (iv) If the brick utility building at 31 Ponga Road cannot be avoided as part of the detailed design of the Project, then:
  - <u>A.</u> The building shall be demolished, subject to archaeological deconstruction by a suitably gualified and experienced buildings archaeologist (including salvaging historic materials in reusable condition where possible) and recorded in accordance with Level I of *HNZPT* <u>Archaeological Guidelines Series No. 1 (AGS 1): Investigation and recording of buildings and</u> <u>standing structures (November 2018), or any subsequent version</u>
  - B. The Manager and the Manager: Heritage Unit shall be advised in writing at least 10 working days prior to the demolition of the building with accompanying records demonstrating compliance with A. above and Condition 25(e)(vii).
- (d) <u>The HHMP shall be consistent with all relevant statutory requirements, including the conditions</u> of any Archaeological Authority granted by HNZPT for the Project.
- (e) To achieve the objective <u>stated in (b) above</u>, the HAHMP shall <u>as a minimum</u> identify <u>and</u> <u>include</u>:
  - (i) any adverse direct and indirect effects on historic heritage sites and measures to appropriately avoid, remedy or mitigate any such effects, including a tabulated summary of these effects and measures;
  - (ii) methods for the identification and assessment of potential built <u>historic</u> heritage and archaeological sites <u>places</u> within the Designation to inform detailed design;
  - (iii) known <u>historic</u> heritage places and <u>archaeological sites and</u> potential archaeological sites within the Designation, including identifying any archaeological sites for which an Archaeological Authority under the HNZPTA will be sought or has been granted;
  - (iv) any unrecorded archaeological sites or post-1900 heritage sites within the Designation, which shall also be documented and recorded;
  - (v) roles, responsibilities and contact details of Project personnel, <u>Council and NZHPT</u> <u>representatives</u>, Mana Whenua representatives, and relevant agencies involved with heritage and archaeological matters including surveys, monitoring of <u>Project</u> <u>Construction</u> <u>wW</u>orks, compliance with AUP accidental discovery rule, and monitoring of conditions;
  - (vi) specific areas to be investigated, monitored and recorded to the extent these are directly affected by the Project.
  - (vii) the proposed methodology for investigating and recording post-1900 <u>historic</u> heritage sites <u>places</u> (including buildings) that need to be <u>destroyed</u>, demolished or relocated, including details of their condition, measures to mitigate any adverse effects and timeframe for implementing the proposed methodology, in accordance with the:
    - <u>A.</u> International Council on Monuments and Sites New Zealand Charter 2010 or any subsequent version; and
    - <u>B.</u> HNZPT <u>Archaeological gGuidelines Series No. 1</u> (AGS 1A): Investigation and <u>Rrecording of Bbuildings and Sstanding Sstructures</u> (4 July 2014 <u>November 2018</u>), or any subsequent version. This shall include a built heritage assessment of the Brick Utility Building (31 Ponga Road, CHI site 22281);
  - (viii) methods to acknowledge cultural values identified through Condition 8 where archaeological sites also involve Ngā ngā Taonga taonga Tuku tuku Iho iho no ngā tūpuna (treasures handed down by ourancestors) and where feasible and practicable to do so;
  - (ix) methods for protecting avoiding, remedying or minimising mitigating adverse effects on historic heritage places and archaeological sites within the Designation identified as part of the detailed design of the Project and during Project Construction Works as far as practicable, These shall include, but are not limited to:
    - <u>A.</u> (for example security fencing <u>or hoardings</u> around <u>historic</u> heritage and <u>archaeological sites places</u> to protect them from damage during construction <u>or</u> <u>unauthorised access</u>); and

- <u>B.</u> <u>using construction methods that minimise vibration or other potentially adverse effects.</u>
- (x) training requirements and inductions for contractors and subcontractors on <u>historic</u> heritage and <u>archaeological sites places</u> within the Designation, methods and procedures in the HHMP, and legal obligations relating to accidental discoveries, <u>the AUP Accidental Discovery Rule (E11.6.1) and accidental discovery protocols in Condition 26 below</u>. The training shall be undertaken prior to the Start of Construction, under the guidance of <u>a Suitably Qualified and Experienced Person the nominated heritage specialist(s)</u> and Mana Whenua representatives (to the extent the training relates to cultural values identified under Condition 8).
- (xi) measures to mitigate adverse effects on historic heritage sites that achieve positive historic heritage outcomes. Measures may include, but not be limited to: increased public awareness and amenity of historic heritage sites and places, interpretation, repatriation, donation of historic heritage material to suitable repositories, publication of heritage stories, and active conservation/restoration of heritage features;
- (xii) definitions of terms used to identify and assess historic heritage places and alignment with relevant statutory definitions as far as practicable;
- (xiii) reporting requirements for historic heritage places during and after the completion of Construction Works and at the completion of projects works, including a plan for dissemination of reports resulting from these requirements; and
- (xiv) measures for the interim stabilisation/conservation (where necessary), storage and curation of objects and artefacts (including taonga tūturu) and any other physical or documentary material that forms part of the wider historic heritage places archive
- (f) Any material changes made to the HHMP either prior to or during Construction Works shall be prepared by the nominated heritage specialist(s) and submitted to the Manager (in consultation with the Manager: Heritage Unit) for certification.

### Advice Notes:

## The requirements for accidental discoveries of heritage items are set out in Rule E11.6.1 of the AUP and in the Waka Kotahi Minimum Standard P45 Accidental Archaeological Discovery Specification, or any subsequent version.

- The council acknowledges that the HHMP is intended to provide flexibility both for the Requiring Authority and the council for the management of historic heritage places. Accordingly, the HHMP may need to be reviewed over time. Any reviews should be in accordance with the stated objectives of the HHMP and limited to the scope of this Designation.
- 2. Certification of the HHMP by the council relates only to those aspects of the management plan that are relevant under the Resource Management Act 1991. The certification does not amount to an approval or acceptance of suitability by the council of any elements of the management plan that relate to other legislation, for example, but not limited to, the HNZPTA.
- 3. The historic heritage places archive consists of the records and finds made during Construction Works, including written or drawn documentation, digital files, and artefacts and materials such as taonga tūturu.

### 26. <u>Accidental discovery during construction works and historic heritage documenting requirements</u> (including post-construction)

- (a) Prior to the start of Construction for a Stage of Works, the Requiring Authority shall prepare an Accidental Discovery Protocol for any accidental historic heritage discoveries which occur during Construction Works. The protocol:
  - (i) Shall be consistent with the Auckland Unitary Plan Accidental Discovery Rule (E11 Land disturbance regional E11.6.1) or any amended version of this rule;
  - (ii) Shall be prepared in engagement with Mana Whenua and consultation with Auckland Council and HNZPT and modified as necessary to reflect the site-specific project detail. The Requiring Authority shall undertake engagement and consultation for a period of not less than 30 days; and
  - (iii) Shall be implemented for the duration of Construction Works.

- (b) <u>Electronic copies of all historic heritage reports relating to historic heritage investigations</u> (evaluation, excavation and monitoring etc.), including interim reports, shall be submitted to the Manager (in consultation with the Manager: Heritage Unit) within 12 months of being produced.
- (c) <u>The nominated heritage specialist(s) shall record and log any heritage discovery and on-going</u> compliance with the conditions of this Designation. This log shall be provided to the Manager: <u>Compliance Monitoring (in consultation with the Manager: Heritage Unit) guarterly.</u>
- (d) In the event that any unrecorded historic heritage sites are exposed as a result of the work, these shall be recorded and documented by a suitably qualified and experienced person for inclusion in the CHI. The information and documentation shall be forwarded to the Manager: Heritage Unit (heritageconsents@aucklandcouncil.govt.nz) or other address nominated by the Manager: Heritage within twelve months of the works being completed on site.
- (e) Within 12 months of Construction Works being completed, the nominated heritage specialist(s) shall prepare and submit a report to the Manager (in consultation with the Manager: Heritage Unit) which includes the log required by (c) above and certify that all Construction Works have been completed in accordance with the Conditions of this Designation.

### 27. Network Utility Management Plan (NUMP)

- (a) A NUMP shall be prepared prior to the Start of Construction for a Stage of Work.
- (b) The objective of the NUMP is to set out a framework for protecting, relocating and working inproximity to existing network utilities. The NUMP shall include methods to:
  - provide access for maintenance at all reasonable times, or emergency works at all times during construction activities;
  - (ii) manage the effects of dust and any other material potentially resulting from construction activities and able to cause material damage, beyond normal wear and tear to overhead transmission lines in the project area; and
  - (iii) demonstrate compliance with relevant standards and Codes of Practice including, where relevant, the NZECP 34:2001 New Zealand Electrical Code of Practice for Electrical Safe Distances 2001; and AS/NZS 4853:2012 Electrical hazards on Metallic Pipelines.
- (c) The NUMP shall be prepared in consultation with the relevant Network Utility Operator(s) who have existing assets that are directly affected by the project.
- (d) The NUMP shall describe how any comments from the Network Utility Operator in relation to its assets have been addressed.
- (e) Any comments received from the Network Utility Operator shall be considered when finalising the NUMP.
- (f) Any amendments to the NUMP related to the assets of a Network Utility Operator shall be prepared in consultation with that asset owner.

### **Operational Conditions**

#### 28. Traffic Noise

For the purposes of Conditions 25-29 to 38 42:

- (a) Building-Modification Mitigation has the same meaning as in NZS 6806;
- (b) Detailed Mitigation Options means the fully detailed design of the Selected Mitigation Options, with all practical issues addressed;
- (c) Habitable Space has the same meaning as in NZS 6806;
- (d) Identified Noise Criteria Category means the Noise Criteria Category for a PPF identified in Schedule 4 <u>2</u>: Identified PPFs Noise Criteria Categories;
- (e) Mitigation has the same meaning as in NZS 6806:2010 Acoustics Road-traffic noise New and altered roads;
- (e) Noise Criteria Categories means the groups of preference for sound levels established in

accordance with NZS 6806 when determining the Best Practicable Option for noise mitigation (i.e.Categories A, B and C);

- (f) NZS 6806 means New Zealand Standard NZS 6806:2010 Acoustics Road-traffic noise Newand altered roads;
- (g) P40 means Waka Kotahi NZTA P40:2014 Specification for noise mitigation;
- Protected Premises and Facilities (PPFs) means only the premises and facilities identified in Schedule 4 <u>2</u>: Identified PPFs Noise Criteria Categories;
- Selected Mitigation Options means the preferred mitigation option resulting from a Best Practicable Option assessment undertaken in accordance with NZS 6806; and
- (j) Structural Mitigation has the same meaning as in NZS 6806-; and
- (k) The design year means 2048
- 29. The Noise Criteria Categories identified in Schedule 4 <u>2</u>: Identified PPFs Noise Criteria Categories at each of the PPFs shall be achieved where by adopting the Best pPracticable Option and subject to Conditions <u>24 28</u> to <u>38 42</u>.

The Noise Criteria Categories do not need to be complied with at a PPF where:

- (a) the PPF no longer exists; or
- (b) <u>written</u> agreement of the landowner has been obtained confirming that the Noise Criteria Category does not need to be met.

Achievement of the Noise Criteria Categories for PPFs shall be by reference to a traffic forecast for a high growth scenario in a the design year at least 10 years after the programmed opening of the Project.

- 30. As part of the detailed design of the project, a Suitably Qualified and Experienced Person shall determine develop the Selected Mitigation Options for the PPFs identified ein Schedule 4 <u>2</u>: Identified PPFs Noise Criteria Categories. <u>The Best Practicable Option shall be determined from the Selected Mitigation Options, including noise barriers where practicable and low noise road surfaces on the carriageways of the Project, except where not practicable for engineering or safety reasons.</u>
- 31. Prior to construction of the Project, a Suitably Qualified and Experienced Person shall determine the Detailed Mitigation Options for the PPFs identified ein Schedule 4 <u>2</u>: Identified PPFs Noise Criteria Categories, taking into account the Selected Mitigation Options.
- 32. If the Detailed Mitigation Options it is not practicable to implement a particular Structural Mitigation measure included in the Selected Mitigation Options, a changed design can be included in the Detailed Mitigation Options if the changed design would result in the Identified Noise Criteria Category remaining the same or changing to a less stringent Category, e.g. from Category A to B or Category B to C, at any relevant PPF, a Suitably Qualified and Experienced Person shall provide confirmation certifies to the Manager that the Detailed Mitigation Option would be consistent with adopting the Best Practicable Option in accordance with NZS 6806 prior to implementation.
- 33. Prior to the Start of Construction for a Stage of Work, a Noise Mitigation Plan shall be prepared by a Suitably Qualified and Experienced Person written in accordance with Chapter 7 of P40 and shall be provided to the Manager for certification information.

The purpose of the Noise Mitigation Plan is to confirm that the Detailed Mitigation Options meet the requirements of Conditions 28 to 42. The Noise Mitigation Plan shall include confirmation that consultation has been undertaken with affected property owners for site specific design requirements and the implementation programme

- **34.** The Detailed Mitigation Options shall be implemented prior to completion of construction of the project, with the exception of any low-noise road surfaces, which shall be implemented within twelve months of completion of construction and the Identified Noise Criteria Category at any relevant PPF shall remain the same prior to implementation.
- 35. Prior to the Start of Construction, a Suitably Qualified and Experienced Person shall identify those PPFs which, following implementation of all the Detailed Mitigation Options, will not be Noise Criteria Categories A or B and where Building-Modification Mitigation might be required to achieve 40 dB L<sub>Aeq(24h)</sub> inside

Page 18 of 32

Habitable Spaces ('Category C Buildings').

If windows must be closed to achieve 40dB LAeq (24h), a mechanical ventilation system will be provided that:

- (a) For habitable rooms for a residential activity, achieve the following requirements:
  - (i) Provide mechanical ventilation to satisfy clause G4 of the New Zealand Building Code; and
  - (ii) Is adjustable by the occupant to control the ventilation rate in increments up to a high air flow setting that provides at least 6 air changes per hour; and
  - (iii) Provides relief for equivalent volumes of spill air; and
  - (iv)Provides cooling and heating that is controllable by the occupant and can maintain the inside temperature between 18°C and 25°C; and
  - (v) Does not generate more than 35dB LAeq(30s) when measured 1 metre away from any grille of diffuser.

(b) For other spaces, is as determined by a suitably qualified and experienced person.

- **36.** Prior to the Start of Construction in the vicinity of each Category C Building, the Requiring Authority shall write to the owner of the Category C Building requesting entry to assess the noise reduction performance of the existing building envelope. If the building owner agrees to entry within three months of the date of the Requiring Authority's letter, the Requiring Authority shall instruct a Suitably Qualified and Experienced Person to visit the building and assess the noise reduction performance of the existing building envelope.
- **37.** For each Category C Building identified, the Requiring Authority is deemed to have complied with Condition <u>32-36</u> above if:
  - (a) the Requiring Authority's Suitably Qualified and Experienced Person has visited the building and assessed the noise reduction performance of the building envelope; or
  - (b) the building owner agreed to entry, but the Requiring Authority could not gain entry for some reason (such as entry denied by a tenant); or
  - (c) the building owner did not agree to entry within three months of the date of the Requiring Authority's letter sent in accordance with Condition 36 above (including where the owner did not respond within that period); or
  - (d) the building owner cannot, after reasonable enquiry, be found prior to completion of construction of the project.

If any of (b) to (d) above apply to a Category C Building, the Requiring Authority is not required to implement Building-Modification Mitigation to that building.

- 38. Subject to Condition 33 37 above, within six months of the assessment undertaken in accordance withConditions 32 36 and 33 37 the Requiring Authority shall write to the owner of each Category C Building advising:
  - (a) if Building-Modification Mitigation is required to achieve 40 dB LAeq(24h) inside habitable spaces; and
  - (b) the options available for Building-Modification Mitigation to the building, if required; and
  - (c) that the owner has three months to decide whether to accept Building-Modification Mitigation to the building and to advise which option for Building-Modification Mitigation the owner prefers, if the Requiring Authority has advised that more than one option is available.
- **39.** Once an agreement on Building-Modification Mitigation is reached between the Requiring Authority and the owner of a Category C Building, the mitigation shall be implemented, including any third party authorisations required, in a reasonable and practical timeframe agreed between the Requiring Authority and the owner.
- **40.** Subject to Condition 33 <u>37</u>, where Building-Modification Mitigation is required, the Requiring Authority isdeemed to have complied with Condition 32 <u>38</u> if:

(a) the Requiring Authority has completed Building Modification Mitigation to the building; or

Page 19 of 32

- (b) an alternative agreement for mitigation is reached between the Requiring Authority and the building owner; or
- (c) the building owner did not accept the Requiring Authority's offer to implement Building-Modification Mitigation within three months of the date of the Requiring Authority's letter sent in accordance with Condition <del>33</del> <u>37</u> (including where the owner did not respond within that period); or
- (d) the building owner cannot, after reasonable enquiry, be found prior to completion of construction of the project.
- <u>41.</u> (a) Within twelve months of completion of construction of the Project, <u>the Requiring Authority shall</u> <u>prepare and provide to the Manager</u> a post construction review report written in accordance with, <u>taking into account</u> Chapter 8 of P40 Specification for Noise Mitigation 2014, shall be provided to the Manager, which demonstrates compliance with conditions 28-42. The report shall be prepared and certified by a Suitably Qualified and Experienced Person and shall include:
  - (i) <u>a description of, and the results from, a computer noise model of the Project as</u> <u>constructed; and</u>
  - (ii) results of field measurements undertaken in accordance with NZS 6806 at a minimum of six representative PPFs identified in Schedule 2 Identified PPFs Noise Criteria Categories to verify the computer noise model.
  - (b) If the reports concludes that the sound levels exceed the Identified Noise Criteria Category at any relevant PPF, the Requiring Authority must, in consultation with the owners and occupiers of sites subject to the exceedance, provide further noise mitigation to reduce noise levels to meet the Identified Noise Criteria Category (subject to reasonable access to allow any mitigation to be implemented), and the details of any mitigation shall be certified to the Manager.
  - **42.** The Detailed Mitigation Options shall be maintained so they retain their noise reduction performance asfar as practicable.

Page 20 of 32

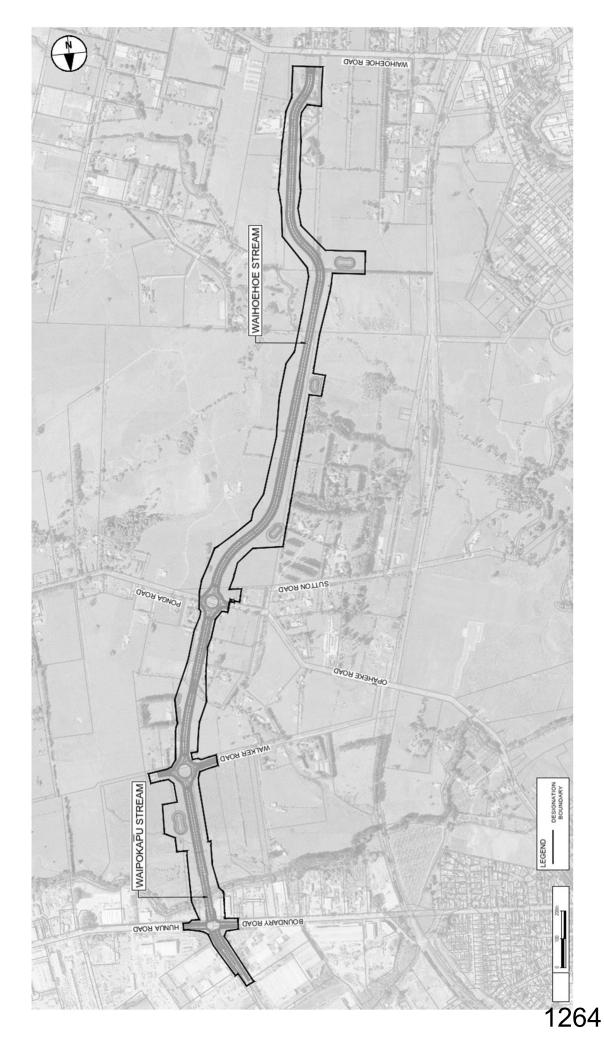
### Schedule 1: General Accordance Plans and Information

### **Project Description**

The proposed work is the construction, operation and maintenance of an arterial transport corridor in Drury-Ōpāheke between Waihoehoe Road and Hunua Road including active transport facilities and associated infrastructure. The proposed work is shown in the following Concept Plan and includes:

- (a) A new arterial transport corridor with four lanes, including public transport and active transport facilities;
- (b) Associated works including intersections, bridges, embankments, retaining, culverts and stormwater management systems;
- (c) Changes to local roads, where the proposed work intersects with local roads; and
- (d) Construction activities, including vegetation removal, construction compounds, lay down areas, bridge works area, construction traffic management and the re-grade of driveways.

Page 21 of 32



<u>Concept Plan</u>


### Schedule 2: Identified PPFs Noise Criteria Categories


Address	New or Altered Road	Noise Criteria Category
1 Fitzgerald Road	Altered	В
3 Fitzgerald Road	Altered	А
5 Fitzgerald Road	Altered	А
6 Fitzgerald Road	Altered	А
7 Fitzgerald Road	Altered	А
28 Fitzgerald Road	Altered	А
106 Harry Dodd Road	Altered	А
2 Ponga Road	New	A
6 Ponga Road	New	В
28 Ponga Road	Altered	А
36 Ponga Road	New	В
48 Ponga Road	Altered	А
61 Ponga Road	Altered	A
68 Ponga Road	New	В
70 Ponga Road	Altered	А
94 Ponga Road	New	А
201 Sutton Road	New	В
237 Sutton Road	New	А
249 Sutton Road	New	A
285 Sutton Road	New	А
97 Waihoehoe Road	Altered	А
101 Waihoehoe Road	Altered	В
112 Waihoehoe Road	New	А
115 Waihoehoe Road	Altered	В
95 Walker Road	New	А
105 Walker Road	New	А
115 Walker Road	New	A

# **PPF Location Plans**









Proposed Conditions for the NoR D5 Designation

### Abbreviations and Definitions

Acronym/Term	Definition		
Activity sensitive to noise	For the purpose of Condition 19, an activity sensitive to noise is any dwelling, visitor accommodation, boarding house, marae, papakāinga, integrated residential development, retirement village, supported residential care, care centre, lecture theatre in a tertiary education facility, classroom in an education facility and healthcare facility with an overnight stay facility.		
AUP	Auckland Unitary Plan		
ARI	Annual Recurrence Interval		
Average increase in flood hazard	Flow depth times velocity.		
BPO or Best Practicable Option	Has the same meaning as in section 2 of the RMA 1991.		
СЕМР	Construction Environmental Management Plan		
<u>Certification of</u> management plans	Confirmation from the Manager that a plan has been prepared in accordance with the condition to which it relates.		
	A management plan shall be deemed certified:		
	<ul> <li>(a) where the Requiring Authority has received written confirmation from Council that a management plan is certified; or</li> <li>(b) twenty working days from the submission of a management plan where no written confirmation of certification has been received.</li> </ul>		
Certification of material changes to management plans	Confirmation from the Manager that a <del>plan or</del> material change to a plan has been prepared in accordance with the condition to which it relates.		
Praire -	A management plan shall be deemed certified:		
	<ul> <li>(a) where the Requiring Authority has received written confirmation from Council that a management plan is certified; or</li> <li>(b) five working days from the submission of a management plan where</li> </ul>		
	no written confirmation of certification has been received. A material change to a management plan shall be deemed certified:		
	<ul> <li>(a) where the Requiring Authority has received written confirmation from Council that the material change to the management plan is certified; or</li> <li>(b) ten working days from the submission of the material change to the</li> </ul>		
	management plan where no written confirmation of certification has been received.		
СНІ	Auckland Council Cultural Heritage Inventory		
CNVMP	Construction Noise and Vibration Management Plan		
CNVMP Schedule or Schedule	A schedule to the CNVMP		
Completion of Construction	When construction of the project (or part of the project) is complete and it is available for use.		

Construction Works	Activities undertaken to construct the project excluding Enabling Works.		
Council	Auckland Council		
CPTED	Crime prevention through environmental design		
СТМР	Construction Traffic Management Plan		
Effect	Has the same meaning as in section 3 of the RMA 1991		
Enabling works	<ul> <li>Includes, but is not limited to, the following and similar activities:</li> <li>geotechnical investigations (including trial embankments);</li> <li>archaeological site investigations;</li> <li>formation of access for geotechnical investigations;</li> <li>establishment of site yards, site entrances and fencing;</li> <li>constructing and sealing site access roads;</li> <li>demolition or removal of buildings and structures;</li> <li>relocation of services; and</li> <li>establishment of mitigation measures (such as erosion and sediment control measures, temporary noise walls, earth bunds and planting).</li> </ul>		
Flood prone area	A potential ponding area that relies on a single culvert for drainage and does not have an overland flow path.		
Habitable floor	Any room (floor) in an authorised building <u>existing at the start of detailed</u> <u>design for a Stage of Work which is</u> used for residential living activity, excluding a laundry, bathroom, toilet or any room used solely as an entrance hall, passageway or garage.		
Habitable floor level that has existing flooding	Where the flood level using the pre project model scenario is above the existing authorised the habitable floor level.		
HA <u>H</u> MP	Historic Heritage <del>and Archaeology</del> Management Plan		
Heavy Vehicle	A motor vehicle having a gross laden weight exceeding 3500 kg		
HNZPT	Heritage New Zealand Pouhere Taonga		
HNZPTA	Heritage New Zealand Pouhere Taonga Act 2014		
Manager	The Manager – Resource Consents of the Auckland Council, or authorised delegate.		
Maximum Probable Development	Design case for consideration of future flows allowing for development within a catchment that takes into account the maximum impervious surface limits of the current zone or, if the land is zoned Future Urban in the Auckland Unitary Plan, the probable level of development arising from zone changes.		
MID	Maintenance in Design		
Network Utility Operator	Has the same meaning as set out in section 166 of the RMA.		

NOR	Notice of Requirement		
NUMP	Network Utilities Management Plan		
NZAA	New Zealand Archaeological Association		
NZTM	New Zealand Transverse Mercator [coordinates system]		
Outline Plan	An outline plan prepared in accordance with section 176A of the RMA.		
Project Liaison Person	The person or persons appointed for the duration of the project's Construction Works to be the main point of contact for persons wanting information about the project or affected by the Construction Works.		
Pre-project development	Existing site condition prior to the project (including existing buildings and roadways).		
Post-project development	Site condition after the project has been completed (including existing and new buildings and roadways).		
Protected Premises and Facilities (PPF)	Protected Premises and Facilities as defined in New Zealand Standard NZS 6806:2010: <i>Acoustics – Road-traffic noise – New and altered roads.</i>		
Requiring Authority	Has the same meaning as section 166 of the RMA and for this Designation is Auckland Transport (AT).		
RMA	Resource Management Act (1991)		
S <u>e</u> cmp	Stakeholder Engagement and Communications Management Plan		
SID	Safety in Design		
Stage of Work	Any physical works that require the development of an Outline Plan.		
Start of Construction	The time when Construction Works (excluding Enabling Works) start.		
Suitably Qualified and Experienced Person	A person (or persons) who can provide sufficient evidence to demonstrate their suitability and competence.		
ULDMP	Urban and Landscape Design Management Plan		

Page **3** of **32** 

### General Conditions

### 1. Activity in General Accordance with Plans and Information

- (a) Except as provided for in the conditions below, and subject to final design and Outline Plan(s), works within the designation shall be undertaken in general accordance with the Project Description and Concept Plan in Schedule 1.
- (b) Where there is inconsistency between:
  - (i) the Project Description and Concept Plan in Schedule 1 and the requirements of the following conditions, the conditions shall prevail; and
  - (ii) the Project Description and Concept Plan in Schedule 1, and the management plans under the conditions of the designation, the requirements of the management plans shall prevail.

### 2. Project Information

- (a) A project website, or equivalent virtual information source, shall be established by the Requiring <u>Authority</u> within 12 months of the date on which this designation is included in the AUP <u>and maintained</u> for the duration of the Project. The Project website or virtual information source shall <u>as a minimum</u> include, <u>but not be limited to, making</u> these conditions <u>and finalised management plans required by the</u> <u>conditions publicly available</u>; and <del>shall</del> provideing information on:
  - (i) the status of the project;
  - (ii) anticipated construction timeframes; and
  - (iii) contact details for enquiries <u>and the relevant project Liaison Person.</u>
- (b) At the start of detailed design for a Stage of Work, the project website or virtual information sourceshall be updated to provide information on the likely date for Start of Construction, and any staging of works.

### 3. Designation Review

- (a) As soon as practicable following <u>Within 6 months of</u> Completion of Construction the Requiring Authority shall:
  - (i) review the extent of the designation to identify any areas of designated land that it no longer requires for the on-going operation, maintenance or mitigation of effects of the project; and
  - (ii) give notice to Auckland Council in accordance with section 182 of the RMA for the removal of those parts of the designation identified above.

### 4. Lapse

In accordance with section 184(1)(c) of the RMA, this designation shall lapse if not given effect to within  $\frac{20}{15}$  years from the date on which it is included in the AUP.

### 5. Network Utility Operators (Section 176 Approval)

- (a) Prior to the start of Construction Works, Network Utility Operators with existing infrastructure located within the designation will not require written consent under section 176 of the RMA for the following activities:
  - (i) operation, maintenance and urgent repair works;
  - (ii) minor renewal works to existing network utilities necessary for the on-going provision or security of supply of network utility operations;
  - (iii) minor works such as new service connections; and
  - (iv) the upgrade and replacement of existing network utilities in the same location with the sameor similar effects as the existing utility.
- (b) To the extent that a record of written approval is required for the activities listed above, this conditionshall constitute written approval.

### **Pre-construction Conditions**

### 6. Outline Plan(s)

- (a) An Outline Plan (or Plans) shall be prepared in accordance with section 176A of the RMA.
- (b) Outline Plans (or Plan) may be submitted in parts or in stages to address particular activities (e.g. design or construction aspects), or a Stage of Work of the project.
- (c) Outline Plans shall include any management plan or plans that are relevant to the management of

effects of those activities or Stage of Work, which may include:

- (i) Network Utilities Management Plan;
- (ii) Construction Noise and Vibration Management Plan;
- (iii) Urban and Landscape Design Management Plan;
- (iv) <u>Historic</u> Heritage and Archaeology Management Plan; and
- (v) Tree Management Plan-;
- (vii) Construction Environmental Management Plan; and
- (viii) Construction Traffic Management Plan.

### 7. Management Plans

- (a) Any management plan shall:
  - be prepared and implemented in accordance with the relevant management plan condition (refer to Conditions 8 to 23);
  - (ii) be prepared by a Suitably Qualified and Experienced Person(s);
  - (iii) include sufficient detail relating to the management of effects associated with the relevant activities and/or Stage of Work to which it relates;
  - (iv) summarise comments received from Mana Whenua and other stakeholders as required by the relevant management plan condition, along with a summary of where comments have:
    - A. been incorporated; and
    - B. where not incorporated, the reasons why;
  - (v) be submitted as part of an Outline Plan pursuant to s176A of the RMA, with the exception of SECMPs, CEMPs, CTMPs and CNVMP Schedules; and
  - (vi) once finalised, uploaded to the project website or equivalent virtual information source.
- (b) Any management plan developed in accordance with Condition 7(a) may:
  - be submitted in parts or in stages to address particular activities (e.g. design or construction aspects) a Stage of Work of the project, or to address specific activities authorised by the designation;
  - (ii) except for material changes, be amended to reflect any changes in design, construction methods or management of effects without further process; and
  - (iii) if there is a material change required to a management plan which has been submitted with an Outline Plan in accordance with Condition 6, the revised part of the plan shall be submitted to the Council as an update to the Outline Plan or for Certification as soon as practicable following identification of the need for a revision.
- (c) Any material changes to the SECMPs, CEMPs or CTMPs are to be submitted to the Council for information.

Advice Note: Material change will include amendment to any base information informing the management plan or any process, procedure or method of the management plan which has the potential to increase adverse effects on a particular value. For clarity changes to personnel and contact schedules do not constitute a material change.

### 8. Cultural Advisory Report

- (a) At least six (6) months prior to the start of detailed design for a Stage of Work, Mana Whenua shallbe invited to prepare a Cultural Advisory Report for the project.
- (b) The objective of the Cultural Advisory Report is to assist in understanding and identifying Ngā ngā Taonga taonga Tuku tuku lho iho no ngā tūpuna ('treasures handed down by our ancestors') affected by the project, to inform theirmanagement and protection. To achieve the objective, Requiring Authority shall invite Mana Whenua to prepare a Cultural Advisory Report that:
  - (i) identifies the cultural sites, landscapes and values that have the potential to be affected by the construction and operation of the project;
  - (ii) sets out the desired outcomes for management of potential effects on cultural sites, landscapes and values;
  - (iii) identifies traditional cultural practices within the area that may be impacted by the project;
  - (iv) identifies opportunities for restoration and enhancement of identified cultural sites, landscapes and values within the project area;
  - taking into account the outcomes of (i) to (iv) above, identify cultural matters and principles that should be considered in the development of the Urban and Landscape Design Management Plan and <u>Historic</u> Heritage and Archaeological Management Plan, and the Cultural Monitoring Plan referred to in Condition 17; and

Page 5 of 32

- (vi) identifies and (if possible) nominates traditional names along the project alignment. Noting there may be formal statutory processes outside the project required in any decision- making.
- (c) The desired outcomes for management of potential effects on cultural sites, landscapes and values identified in the Cultural Advisory Report shall be discussed with Mana Whenua and those outcomes reflected in the relevant management plans where practicable.
- (d) Conditions 8(b) and 8(c) above will cease to apply if:
  - (i) Mana Whenua have been invited to prepare a Cultural Advisory Report by a date at least6 months prior to start of Construction Works; and
  - (ii) Mana Whenua have not provided a Cultural Advisory Report within six months prior to start of Construction Works.

### 9. Urban and Landscape Design Management Plan (ULDMP)

- (a) A ULDMP shall be prepared prior to the Start of Construction for a Stage of Work.
- (b) The objective of the ULDMP(s) is to:
  - (i) enable integration of the project's permanent works into the surrounding landscape and urban context; and
  - (ii) ensure that the project's manages potential adverse landscape and visual effects are avoided, remedied or mitigated as far as practicable and it contributes to a quality urban environment.

### (c) The ULDMP shall be prepared with reference to the following documents as they relate to urban arterial streets:

- (i) Auckland Transport's Urban Roads and Streets Design Guide
- (ii) Waka Kotahi Urban Design Guidelines: Bridging the Gap (2013) or any subsequent updated version;
- (iii) Waka Kotahi Landscape Guidelines (2013) or any subsequent updated version; and
- (iv) Waka Kotahi P39 Standard Specification for Highway Landscape Treatments (2013) orany subsequent updated version.
- $(\underline{d})$  To achieve the objective, the ULDMP(s) shall provide details of how the project:
  - (i) is designed to integrate with the adjacent urban (or proposed urban) and landscape context, including the surrounding existing or proposed topography, urban environment(i.e. centres and density of built form), <u>natural environment</u>, landscape character and open space zones;
  - (ii) provides appropriate walking and cycling connectivity to, and interfaces with, existing or proposed adjacent land uses, <u>public transport infrastructure</u> and walking and cycling connections;
  - (iii) promotes inclusive access (where appropriate); and
  - (iv) promotes a sense of personal safety by aligning with best practice guidelines, such as:
    - A. Crime Prevention Through Environmental Design (CPTED) principles;
    - B. Safety in Design (SID) requirements; and
    - C. Maintenance in Design (MID) requirements and anti-vandalism/anti-graffiti measures.
- **10.** (a) The ULDMP(s) shall include:
  - a concept plan which depicts the overall landscape and urban design concept, and explain the rationale for the landscape and urban design proposals;
  - developed design concepts, including principles for walking and cycling facilities and public transport; and
  - (iii) landscape and urban design details that cover the following:
    - road design elements such as <u>intersection form</u>, earthworks contouring including cut and fill batters, benching, spoil disposal sites, median width and treatment, roadsidewidth and treatment;
    - B. roadside elements such as lighting, fencing, wayfinding and signage;
    - C. architectural and landscape treatment of all major structures, including bridges Page 6 of 32

and retaining walls;

- D. architectural and landscape treatment of noise barriers;
- E. landscape treatment of permanent stormwater control wetlands and swales;
- F. integration of passenger transport;
- G. pedestrian and cycle facilities including paths, road crossings and dedicated pedestrian/ cycle bridges or underpasses;
- H. integration of open space linkages;
- I. <u>historic heritage items places</u> with reference to the HAHMP in Condition 224; and
- <u>J.</u> re-instatement of construction and site compound areas, driveways,accessways and fences-<u>; and</u>
- K. visual screening of temporary construction areas and site compound areas adjacent to urban properties.
- **11.** (a) The ULDMP shall also include the following planting details and maintenance requirements:
  - (i) planting design details including:
    - A. identification of existing trees and vegetation that will be retained with reference to the Tree Management Plan in Condition <u>23-26</u>. Where practicable, mature trees and native vegetation should be retained;
    - B. street trees, shrubs and ground cover suitable for berms;
    - C. treatment of fill slopes <u>and residual land</u> to integrate with adjacent land use<u>s</u>, streams, riparian margins and open space zones, <u>including ecological linkages</u> <u>identified in the Drury-Ōpāheke Structure Plan or any subsequent plan</u>;
    - D. planting of stormwater wetlands;
    - E. identification of any planting requirements under Condition 26;
    - F. integration of any planting requirements required by conditions of any resource consents for the project; and
    - <u>G.</u> re-instatement planting of construction and site compound areas as appropriate.
  - a planting programme including the staging of planting in relation to the construction programme which shall, as far as practicable, include provision for planting within each planting season following completion of works in each Stage of Work; and
  - (iii) detailed specifications and a two year maintenance plan relating to the following:
    - A. weed control and clearance;
    - B. pest animal management (to support plant establishment);
    - C. ground preparation (top soiling and decompaction);
    - D. mulching; and
    - E. plant sourcing and planting, including hydroseeding and grassing.<u>, and use of eco-</u> sourced species for restoration purposes; and
    - F. restoration planting which remedies the loss of ecosystem services provided by vegetation identified for removal, including the replacement of planting which fails to establish.
  - (iv) <u>a maintenance plan in accordance with the Waka Kotahi P39 Standard Specification for</u> <u>Highway Landscape Treatments (2013) or any subsequent updated version.</u>
  - (b) Mana Whenua shall be invited to participate in the development of the ULDMP(s) to provide input into relevant cultural landscape and design matters including how desired outcomes for management of potential effects on cultural sites, landscapes and values identified and discussed in accordance with Condition 8 may be reflected in the ULDMP.
  - (c) The Parks Planning Team Leader shall be invited to participate in the development of the ULDMP(s) to provide input into open space matters including how desired outcomes for avoiding, remedying or mitigating the Project's adverse effects on open space zoned land and associated linkages may be reflected in the ULDMP.

Page 7 of 32

### 12. Flood Hazard

- (a) Where relevant to the Stage of Work, the project shall be designed to demonstrate that the Mangapū Stream (Symonds Stream) generally located at NZTM 1775480, 5893662 and shown inSchedule 1 shall be crossed by a bridge.
- (b) The project shall be designed to achieve the following flood risk outcomes:
  - (i) no increase in flood levels for existing authorised habitable floors that are already subject o flooding;
  - (ii) no increase in the number of habitable floors subject to flooding;
  - (iii) no more than a 10% reduction in freeboard for existing authorised habitable floors;
  - (iv) no increase of more than 50mm in flood level on land zoned for urban or future urban development where there is no existing dwelling;
  - (v) no new flood prone areas; and
  - (vi) no more than a 10% average increase of flood hazard (defined as flow depth times velocity) for main access to authorised habitable dwellings existing at the start of detailed design for a Stage of Work.
- (c) Compliance with this condition shall be demonstrated in the Outline Plan, which shall include flood modelling of the pre-project and post-project 100 year ARI flood levels (for Maximum Probable Development land use and including climate change).
- (d) Where the above outcomes can be achieved through alternative measures outside of the designation such as flood stop banks, flood walls, raising existing authorised habitable floor level and new overland flow paths, the Outline Plan shall include confirmation that any necessary landowner and statutory approvals have been obtained for that work.

### 13. Existing property access, on-site parking and manoeuvring areas

Where the accessibility, location and/or design of property vehicle access (including vehicle crossings and accessways), on-site parking and manoeuvring areas which exist at the time the Outline Plan is submitted are altered by the project, the Requiring Authority shall consult with the directly affected landowner regarding the required changes at least 6 months prior to the Start of Construction, and the Outline Plan shall demonstrate how the affected areas will be relocated or reinstated to achieve compliance with relevant AUP standards (or any subsequent standards) or to a similar location and standard to that existing, unless otherwise agreed with the affected landowner.

### **Construction Conditions**

### 14. Construction Environmental Management Plan (CEMP)

- (a) A CEMP shall be prepared prior to the Start of Construction for a Stage of Work.
- (b) A CEMP shall be implemented during the Stage of Work to which it relates
- (c) The objective of the CEMP is to set out the management procedures and construction methods to be undertaken to, avoid, remedy or mitigate any adverse effects associated with Construction Works as far as practicable. To achieve the objective, the CEMP shall include:
  - (i) the roles and responsibilities of staff and contractors;
  - (ii) details of the site or project manager and the project Liaison Person, including their contact details (phone and email address);
  - (iii) the Construction Works programmes and the staging approach, and the proposed hours of work;
  - (iv) the proposed site layouts (including construction yards), locations of refuelling activities and construction lighting;
  - (v) methods for controlling dust and the removal of debris and demolition of construction materials from public roads or places;
  - (vi) methods for providing for the health and safety of the general public;
  - (vii) measures to mitigate flood hazard effects such as siting stockpiles out of floodplains, minimising obstruction to flood flows, actions to respond to warnings of heavy rain;
  - (viii) procedures for incident management;
  - (ix) procedures for the refuelling and maintenance of plant and equipment to avoid

Page 8 of 32

discharges of fuels or lubricants to Watercourses;

- (x) measures to address the storage of fuels, lubricants, hazardous and/or dangerous materials, along with contingency procedures to address emergency spill response(s) and clean up;
- (xi) procedures for responding to complaints about Construction Works; and
- (xii) methods for amending and updating the CEMP as required.
- (b) Any CEMP prepared for a Stage of Work shall be submitted to Council for information at least ten working days before the Start of Construction for a Stage of Work.

### 15. Stakeholder Engagement and Communications Management Plan (SECMP)

- (a) A SECMP shall be prepared in consultation with Council at least 6 months prior to the Start of Construction for a Stage of Work.
- (b) A SECMP shall be implemented during the Stage of Work to which it relates.
- (c) The objective of the SCMP is to identify how the public and stakeholders (including directly affected and adjacent owners and occupiers of land) will be <u>engaged and</u> communicated with throughout the ConstructionWorks. To achieve the objective, the SECMP shall include:
  - the contact details for the project Liaison Person. These details shall be on the project website, or equivalent virtual information source, and prominently displayed at the main entrance(s) to the site(s);
  - (ii) the procedures for ensuring that there is a contact person available for the duration of Construction Works, for public enquiries or complaints about the Construction Works;
  - (iii) methods for engaging with Mana Whenua, to be developed in consultation with Mana Whenua;
  - (iv) a list of stakeholders, organisations, businesses <u>(including representative groups)</u> and persons who will becommunicated <u>engaged</u> with <u>such as directly affected landowners</u> <u>and immediately adjoining landowners</u>, <u>educational facilities</u>; <u>community groups and</u> <u>facilities</u>, <u>residents' organisations</u>, <u>Council and the Franklin and Papakura Local</u> <u>Boards.</u>;
  - (v) methods to communicate <u>key project milestone and</u> the proposed hours of construction activities including outside of normal working hours and on weekends and public holidays, to <u>the parties identified in (iv) above surrounding businesses and</u> residential communities; and
  - (vi) linkages and cross-references to <u>engagement, consultation and</u> communication methods set out in other conditions and management plans where relevant.
- (d) Any SECMP prepared for a Stage of Work shall be submitted to Council for information ten working days prior to the Start of Construction for a Stage of Work.

### 16. Complaints Register

- (a) At all times during Construction Works, a record of any complaints received about the ConstructionWorks shall be maintained. The record shall include:
  - (i) the date, time and nature of the complaint;
  - the name, phone number and address of the complainant (unless the complainant wishes to remain anonymous);
  - (iii) measures taken to respond to the complaint (including a record of the response provided to the complainant) or confirmation of no action if deemed appropriate;
  - (iv) the outcome of the investigation into the complaint; and
     (v) the weather conditions at the time of the complaint (as far as reasonably practicable),
  - including wind direction and approximate wind speed if the complaint relates to air quality or noise and where weather conditions are relevant to the nature of the complaint; and any other activities in the area, unrelated to the project that may have contributed to the
  - (vi) any other activities in the area, unrelated to the project that may have contributed to the complaint, such as non-project construction, fires, traffic accidents or unusually dusty conditions generally.
- (b) <u>The Requiring Authority will acknowledge receipt of a complaint related to Construction Works within</u> 24 hours and shall respond in full to such complaint as soon as practicable and no later than 10 Days

after the complaint was received, except where urgency is indicated, in which case the Requiring Authority shall use its best endeavors to respond within 2 hours.

(c) A copy of the Complaints Register required by this condition shall be made available to the Manager upon request as soon as practicable after the request is made.

### 17. Cultural Monitoring Plan

- (a) Prior to the start of Construction Works, a Cultural Monitoring Plan shall be prepared by a Suitably Qualified and Experienced Person(s) identified in collaboration with Mana Whenua.
- (b) The objective of the Cultural Monitoring Plan is to identify methods for undertaking cultural monitoring to assist with management of any cultural effects during Construction Works.
- (c) The Cultural Monitoring Plan shall include:
  - (i) requirements for formal dedication or cultural interpretation to be undertaken prior to start of Construction Works in areas identified as having significance to Mana Whenua;
  - (ii) requirements and protocols for cultural inductions for contractors and subcontractors;
  - (iii) identification of activities, sites and areas where cultural monitoring is required during particular Construction Works;
  - (iv) identification of personnel to undertake cultural monitoring, including any geographic definition of their responsibilities; and
  - (v) details of personnel to assist with management of any cultural effects identified during cultural monitoring, including implementation of any accidental discovery protocols under condition 22 25.
- (d) If Enabling Works involving soil disturbance are undertaken prior to the start of Construction Works, an Enabling Works Cultural Monitoring Plan shall be prepared by a Suitably Qualified and Experienced Person identified in collaboration with Mana Whenua. This plan may be prepared as astandalone Enabling Works Cultural Monitoring Plan or be included in the main Construction WorksCultural Monitoring Plan.

**Advice Note:** Where appropriate, the Cultural Monitoring Plan shall align with the requirements of other conditions of the designation and resource consents for the project which require monitoring during Construction Works.

### 18. Construction Traffic Management Plan (CTMP)

- (a) A CTMP shall be prepared prior to the Start of Construction for a Stage of Work <u>based on traffic</u> volumes and movements and the transport network that is in place immediately prior to the start of <u>Construction Works and shall take into account any other transport works that are planned to occur</u> <u>during the Construction Works</u>.
- (b) <u>A CTMP shall be implemented during the Stage of Work to which it relates.</u>
- (c) The objective of the CTMP is to avoid, remedy or mitigate, as far as practicable, adverse construction traffic effects. To achieve this objective, the CTMP shall include:
  - methods to manage the effects of temporary traffic management activities on traffic <u>and</u> minimise delays to road users during peak traffic periods, and particularly public transport at all times, especially bus travel times;
  - (ii) measures to ensure the safety of all transport users;
  - (iii) the estimated numbers, frequencies, routes and timing of traffic movements, including any specific non-working or non-movement hours to manage vehicular and pedestrian traffic near <u>open spaces and</u> schools or to manage traffic congestion;
  - (iv) site access routes and access points for heavy vehicles, the size and location of parking areas for plant, construction vehicles and the vehicles of workers and visitors;
  - (v) identification of detour routes and other methods to ensure the safe management and maintenance of traffic flows, including pedestrians and cyclists, on existing roads, with road closures to be carried out at times of lowest traffic;
  - (vi) <u>methods to maintain access, turnaround locations and set down areas for bus</u> routes (including school buses);

Page 10 of 32

- (vii) methods to maintain <u>public and private</u> vehicle access to property and/or private roads where practicable,or to provide alternative access arrangements when it will not be;
- (viii) the management approach to loads on heavy vehicles, including covering loads of fine material, the use of wheel-wash facilities at site exit points and the timely removal of any material deposited or spilled on public roads; and
- (ix) methods that will be undertaken to communicate traffic management measures to affected road users (e.g. residents/public/stakeholders/emergency services).in addition to the consultation requirements set out in Condition 15.
- (d) Auditing, monitoring and reporting requirements relating to traffic management activities shall beundertaken in accordance with the Waka Kotahi Code of Practice for Temporary Traffic Management.

(c) Any CTMP prepared for a Stage of Work shall be submitted to Council for information ten working days prior to the Start of Construction for a Stage of Work.

### 19. Construction Noise Standards

(a) Construction noise shall be measured and assessed in accordance with NZS6803:1999 Acoustics – Construction Noise and shall comply with the noise standards set out in the following table as far as practicable:

Day of week	Time period	LAeq(15min)	LAFmax
Occupied activity sensitive to noise			
Weekday	0630h - 0730h	55 dB	75 dB
	0730h - 1800h	70 dB	85 dB
	1800h - 2000h	65 dB	80 dB
	2000h - 0630h	45 dB	75 dB
Saturday	0630h - 0730h	55 dB	75 dB
	0730h - 1800h	70 dB	85 dB
	1800h - 2000h	45 dB	75 dB
	2000h - 0630h	45 dB	75 dB
Sunday and Public	0630h - 0730h	45 dB	75 dB
Holidays	0730h - 1800h	55 dB	85 dB
	1800h - 2000h	45 dB	75 dB
	2000h - 0630h	45 dB	75 dB
Other occupied buildings			
All	0730h – 1800h	70 dB	
	1800h – 0730h	75 dB	

### Table <u>18-19</u>.1: Construction noise standards

Where compliance with the noise standards set out in the Table  $48 \underline{19}$ .1 above is not practicable, and unless otherwise provided for in the CNVMP, then the methodology in Condition  $24 \underline{22}$  shall apply.

## 20. Construction Vibration Standards

(a) Construction vibration shall be measured in accordance with ISO 4866:2010 Mechanical vibration and shock – Vibration of fixed structures – Guidelines for the measurement of vibrations and evaluation of their effects on structures and shall comply with the vibration standards set out in thefollowing table as far as practicable.

Table 19 20.1	Construction	vibration	criteria
			01110110

Receiver	Details	Category A <u>*</u>	Category B**
Occupied Activities sensitive to noise	Night-time 2000h - 0630h	0.3mm/s ppv	2mm/s ppv
	Daytime 0630h - 2000h	2mm/s ppv	5mm/s ppv
Other occupied buildings	Daytime 0630h - 2000h	2mm/s ppv	5mm/s ppv
All other buildings	At all other times	Tables 1 and 3 of 3:1999	DIN4150-

\*Category A criteria adopted from Rule E25.6.30.1 of the AUP

\*\*<u>Category B criteria are based on DIN 4150-3:1999 building damage criteria for daytime</u>

(b) Where compliance with the vibration standards set out in Table <u>19 20</u>.1 above is not practicable, and unless otherwise provided for in the CNVMP-as required by Condition <u>20(c)(x)</u>, then the methodology in Condition <u>21-22</u> shall apply.

## 21. Construction Noise and Vibration Management Plan (CNVMP)

- (a) A CNVMP shall be prepared prior to the Start of Construction for a Stage of Work.
- (b) A CNVMP shall be implemented during the Stage of Work to which it relates.
- (c) The objective of the CNVMP is to provide a framework for the development and implementation of the Best Practicable Option for the management of preventing or minimising construction noise and vibration effects to achieve the construction noise and vibration standards set out in Conditions 18-19 and 19 20 to the extent practicable. To achieve this objective, the CNVMP shall be prepared in accordance with Annex E2 of the New Zealand Standard NZS6803:1999 'Acoustics Construction Noise' (NZS6803:1999) and shall as a minimum, address the following:
  - (i) description of the works and anticipated equipment/processes;
  - (ii) hours of operation, including times and days when construction activities would occur;
  - (iii) the construction noise and vibration standards for the project;
  - (iv) identification of receivers where noise and vibration standards apply;
  - (v) <u>a hierarchy of management and mitigation options, including prioritisng the management of construction activities to avoid night works and other sensitive times; and-</u>
  - (vi) identification of the Best Practicable Option;
  - (vii) methods and frequency for monitoring and reporting on construction noise and vibration;
  - (viii) procedures for communication and engagement with nearby residents and stakeholders, including notification of proposed construction activities, the period of construction activities, and management of noise and vibration complaints;
  - (ix) contact details of the project Liaison Person;
  - (x) procedures for the regular training of the operators of construction equipment to minimise noise and vibration as well as expected construction site behaviours for all workers;

(xi) identification of areas where compliance with the noise (Condition <u>18-19</u>) and/or vibration standards (Condition <u>19 20</u> Category A or Category B) will not be practicable and the specificmanagement controls to be implemented <u>where the methodology in Condition 22</u> <u>does not apply</u> and consultation requirements with owners and occupiers of affected sites;

(xii) procedures and requirements for the preparation of a Schedule to the CNVMP (Schedule) for those areas where compliance with the noise (Condition <del>18-19</del>) and/or vibration standards(Condition <del>19-20</del> Category B) will not be practicable <del>and where sufficient</del>.

Page 12 of 32

information is not available at the time of the CNVMP to determine the area specificmanagement controls (Condition 17 (c)(x));

- (xiii) procedures for:
  - A. communicating with affected receivers, where measured or predicted vibration from construction activities exceeds the <u>Category A</u> vibration criteria of Condition <del>19</del>-<u>20</u>; and
  - B. assessing, mitigating and monitoring vibration where measured or predicted vibration from construction activities exceeds the Category B <u>A</u> vibration criteria of Condition <del>19</del> <u>20</u>, including the requirement to undertake building condition surveys before and after works to determine whether any damage has occurred as a result of construction vibration; and
- (xiv) requirements for review and update of the CNVMP.

#### 22. Schedule to a CNVMP

- (a) Unless otherwise provided for in a CNVMP, a <u>A</u> Schedule to the CNVMP (Schedule) shall be prepared in consultation with the owners and occupiers of sites subject to the Schedule, when:
  - construction noise is either predicted or measured to exceed the noise standards in Condition <u>18–19</u>, except where the exceedance of the L<sub>Aeq</sub> criteria is no greater than 5 decibels<sub>and</sub> does not exceed:
    - A. 0630 2000: 2 period of up to 2 consecutive weeks in any 2 months; or
    - B. 2000 0630: 1 period of up to 2 consecutive nights in any 10 days;
  - (ii) construction vibration is either predicted or measured to exceed the Category B standard at the receivers in Condition 19-20.
- (b) The objective of the Schedule is to set out the Best Practicable Option <u>measures</u> for the management of <u>preventing or minimising</u> noise and/or vibration effects <u>for the duration</u> of the construction activity <u>to which</u> <u>it relates</u> beyond those measures set out in the CNVMP. The Schedule shall <u>as a minimum set out</u> include details such as:
  - (i) construction activity location, start and finish times;
  - (ii) the nearest neighbours to the construction activity;
  - (iii) the predicted noise and/or vibration level for all receivers where the levels are predicted or measured to exceed the applicable standards in Conditions 18-19 and 19 20 and the duration of the exceedance;
  - (iv) the proposed mitigation <u>options that have been selected</u>, and the options that have been <u>discounted as being impracticable and the reasons why;</u>
  - (v) the proposed communication with neighbours documentation of the consultation undertaken with owners and occupiers of sites subject to the Schedule, and how consultation has and has not been taken into account. The consultation shall be in addition to the requirements set out in Condition 15; and
  - (vi) location, times and types of monitoring.
- (c) When construction vibration from a construction activity is either predicted or measured to exceed the Category B standard at the receivers in Condition 20, the construction activity shall not commence until a Suitably Qualified and Experienced Person has undertaken a building condition survey (provided the owner and/or occupier has agreed to such survey). The building condition survey shall as a minimum include, but not be limited to, the following:
  - (i) <u>determination of building classification: commercial, industrial, residential or a historic or</u> <u>sensitive structure;</u>
  - (ii) determination of building specific vibration damage risk thresholds; and
  - (iii) recording (including photographs) the major features of the buildings including location, type, construction (including foundation type), age and present condition, including existing levels of any aesthetic damage or structural damage.
- (d) The building condition survey and specific Best Practicable Option measures to prevent and minimise vibration effects for the duration of the construction activity to which it relates beyond those measures set out in the CNVMP shall be added as a Schedule. The Schedule shall be prepared in consultation with the owners and occupiers of buildings subject to the Schedule, and as a minimum, contain the information set out in (b) above and the findings of the building pre-condition survey.

- (e) Vibration monitoring shall be undertaken and continue throughout the construction activity covered by the Schedule. Following completion of the activity, a building condition survey shall be undertaken to determine if any damage has occurred as a result of construction vibration, and any such damage shall be repaired by the Requiring Authority
- (f) The Schedule shall be submitted to the Manager Council for certification at least 5 working days, except in unforeseen circumstances, in advance of Construction Works that are covered by the scope of the Schedule and shall form part of the CNVMP.
- (g) Where material changes are made to a certified Schedule, the Requiring Authority shall consult the owners and/or occupiers of sites and buildings subject to the Schedule prior to submitting the amended Schedule to the Manager for certification in accordance with (f) above. The amended Schedule shall document the consultation undertaken with those owners and occupiers, and how consultation outcomes have and have not been taken into account.

# 23. Historic Heritage Outcomes

- (a) <u>The Requiring Authority shall design and implement the construction, operation and maintenance of the</u> <u>Project to achieve the following historic heritage outcomes:</u>
  - (i) To deliver positive historic heritage opportunities and outcomes.
  - (ii) <u>To avoid as far as practicable, adverse effects on historic heritage places.</u>
  - (iii) <u>Where avoidance of adverse effects cannot be achieved; remedy or mitigate all adverse effects</u> on historic heritage places as far as practicable.
- (b) <u>To achieve the outcomes listed in (a) above, the Requiring Authority shall engage a suitably qualified and experienced person or persons (the nominated heritage specialist(s)) to supervise Construction Works affecting historic heritage places, and these details shall be provided to the Manager (in consultation with the Manager: Heritage Unit) prior to Construction Works commencing.</u>

# 24. <u>Historic</u> Heritage and Archaeology Management Plan (HAHMP)

- (a) A HAHMP shall be prepared by the nominated heritage specialist(s) in consultation with Council, and HNZPT and in engagement with Mana Whenua prior to the Start of Construction for a Stage of Work and provided to the Manager (in consultation with the Manager: Heritage Unit) for certification.
- (b) The objective of the HA<u>H</u>MP is to protect historic heritage and to remedy and mitigate any residualeffects as far as practicable set out methods and procedures to achieve the historic heritage outcomes listed in Condition 23(a).
- (c) The HHMP shall be prepared with up-to-date information. This additional information shall be provided to council prior to the lodgment of the HHMP to streamline the certification process. This includes, but not limited to:
  - (i) Any archaeological assessments, heritage impact or cultural assessments, granted authorities, final archaeological reports and updated site record forms (CHI and New Zealand Archaeological Association ArchSite) prepared/submitted since time of the granting of any designation;
  - (ii) Additional areas of survey and investigation undertaken as part of the project; and
  - (iii) Further assessment and field survey of historic heritage by the nominated heritage specialist(s) which include (but are not limited to) the following:
    - A. The site of the Opaheke railway station;
    - B. Opaheke East and West WWII camps (CHI 17016 and 17017); and
    - C. <u>Non-invasive techniques to determine if any graves or other features associated with the</u> <u>Presbyterian section of the Papakura Cemetery are present within the extent of the</u> <u>Designation and are affected by Construction Works.</u>
- (d) The HHMP shall be consistent with all relevant statutory requirements, including the conditions of any Archaeological Authority granted by HNZPT for the Project.
- (e) To achieve the objective stated in (b) above, the HAHMP shall as a minimum identify and

include:

- (i) any adverse direct and indirect effects on historic heritage sites and measures to appropriately avoid, remedy or mitigate any such effects, including a tabulated summary of these effects and measures;
- (ii) methods for the identification and assessment of potential <u>built historic</u> heritage and archaeological sites <u>places</u> within the Designation to inform detailed design;
- (iii) known <u>historic</u> heritage places and <u>archaeological sites and</u> potential archaeological sites within the Designation, including identifying any archaeological sites for which an Archaeological Authority under the HNZPTA will be sought or has been granted;
- (iv) any unrecorded archaeological sites or post-1900 heritage sites within the Designation, which shall also be documented and recorded;
- (v) roles, responsibilities and contact details of Project personnel, <u>Council and NZHPT</u> <u>representatives</u>, Mana Whenua representatives, and relevant agencies involved with heritage and archaeological matters including surveys, monitoring of <u>Project</u> <u>Construction</u> <u>wW</u>orks, compliance with AUP accidental discovery rule, and monitoring of conditions;
- (vi) specific areas to be investigated, monitored and recorded to the extent these are directly affected by the Project;
- (vii)methods for the removal and storage of the stone marking of the World War II Ōpāheke EastCamp during project works and identification of a suitable location to place it once project works are complete, <u>in consultation with parties involved in the</u> <u>erection of the stone in its existing location</u>;
- (viii) the proposed methodology for investigating and recording post-1900 <u>historic</u> heritage <u>sites places</u> (including buildings) that need to be <u>destroyed</u>, demolished or relocated, including details of their condition, measures to mitigate any adverse effects and timeframe for implementing the proposed methodology, in accordance with the:
  - <u>A.</u> International Council on Monuments and Sites New Zealand Charter 2010 or any subsequent version; and
  - <u>B.</u> HNZPT <u>Archaeological gGuidelines Series No. 1</u> (AGS 1A): Investigation and <u>Rrecording of Bbuildings and Sstanding Sstructures (4 July 2014</u> <u>November 2018</u>), or any subsequent version. This shall include a built heritage assessment of the Brick Utility Building (31 Ponga Road, CHI site 22281);
- (ix) methods to acknowledge cultural values identified through Condition 8 where archaeological sites also involve Ngā ngā Taonga taonga Tuku tuku Iho iho no ngā tūpuna (treasures handed down by ourancestors) and where feasible and practicable to do so;
- (x) methods for protecting avoiding, remedying or minimising mitigating adverse effects on <u>historic</u> heritage <u>places</u> and archaeological sites within the <u>Designation</u> identified as part of <u>the detailed design of the Project and</u> during <u>Project Construction</u> Works as far as practicable, <u>These shall include, but are not limited to:</u>
  - <u>A.</u> (for example security fencing <u>or hoardings</u> around <u>historic</u> heritage and <u>archaeological sites places</u> to protect them from damage during construction <u>or</u> <u>unauthorised access</u>); and
  - <u>B.</u> using construction methods that minimise vibration or other potentially adverse effects.
- (xi) training requirements and inductions for contractors and subcontractors on <u>historic</u> heritage and archaeological sites <u>places</u> within the Designation, methods and procedures in the HHMP, and legal obligations relating to accidental discoveries, <u>the AUP Accidental Discovery Rule</u> (E11.6.1) and accidental discovery protocols in Condition 25 below. The training shall be undertaken prior to the Start of Construction, under the guidance of <u>a Suitably Qualified and Experienced Person</u> the nominated heritage specialist(s) and Mana Whenua representatives (to the extent the training relates to cultural values identified under Condition 8).
- (xii) measures to mitigate adverse effects on historic heritage sites that achieve positive historic heritage outcomes. Measures may include, but not be limited to: increased public awareness and amenity of historic heritage sites and places, interpretation, repatriation, donation of historic heritage material to suitable repositories, publication of heritage stories, and active conservation/restoration of heritage features;
- (xiii) definitions of terms used to identify and assess historic heritage places and alignment with

relevant statutory definitions as far as practicable;

- (xiv) reporting requirements for historic heritage places during and after the completion of Construction Works and at the completion of projects works, including a plan for dissemination of reports resulting from these requirements; and
- (xv) measures for the interim stabilisation/conservation (where necessary), storage and curation of objects and artefacts (including taonga tūturu) and any other physical or documentary material that forms part of the wider historic heritage places archive
- (f) Any material changes made to the HHMP either prior to or during Construction Works shall be prepared by the nominated heritage specialist(s) and submitted to the Manager (in consultation with the Manager: Heritage Unit) for certification.

## Advice Note<u>s</u>:

The requirements for accidental discoveries of heritage items are set out in Rule E11.6.1 of the AUP and in the Waka Kotahi Minimum Standard P45 Accidental Archaeological Discovery Specification, or any subsequent version.

- 1. The council acknowledges that the HHMP is intended to provide flexibility both for the Requiring Authority and the council for the management of historic heritage places. Accordingly, the HHMP may need to be reviewed over time. Any reviews should be in accordance with the stated objectives of the HHMP and limited to the scope of this Designation.
- 2. Certification of the HHMP by the council relates only to those aspects of the management plan that are relevant under the Resource Management Act 1991. The certification does not amount to an approval or acceptance of suitability by the council of any elements of the management plan that relate to other legislation, for example, but not limited to, the HNZPTA.
- 3. <u>The historic heritage places archive consists of the records and finds made during Construction</u> Works, including written or drawn documentation, digital files, and artefacts and materials such as <u>taonga tūturu</u>.

## 25. <u>Accidental discovery during construction works and historic heritage documenting requirements</u> (including post-construction)

- (a) Prior to the start of Construction for a Stage of Works, the Requiring Authority shall prepare an Accidental Discovery Protocol for any accidental historic heritage discoveries which occur during Construction Works. The protocol:
  - (i) Shall be consistent with the Auckland Unitary Plan Accidental Discovery Rule (E11 Land disturbance regional E11.6.1) or any amended version of this rule;
  - (ii) Shall be prepared in engagement with Mana Whenua and consultation with Auckland Council and HNZPT and modified as necessary to reflect the site-specific project detail. The Requiring Authority shall undertake engagement and consultation for a period of not less than 30 days; and
  - (iii) Shall be implemented for the duration of Construction Works.
- (b) <u>Electronic copies of all historic heritage reports relating to historic heritage investigations</u> (evaluation, excavation and monitoring etc.), including interim reports, shall be submitted to the Manager (in consultation with the Manager: Heritage Unit) within 12 months of being produced.
- (c) The nominated heritage specialist(s) shall record and log any heritage discovery and on-going compliance with the conditions of this Designation. This log shall be provided to the Manager: Compliance Monitoring (in consultation with the Manager: Heritage Unit) quarterly.
- (d) In the event that any unrecorded historic heritage sites are exposed as a result of the work, these shall be recorded and documented by a suitably qualified and experienced person for inclusion in the CHI. The information and documentation shall be forwarded to the Manager: Heritage Unit (heritageconsents@aucklandcouncil.govt.nz) or other address nominated by the Manager: Heritage within twelve months of the works being completed on site.
- (e) Within 12 months of Construction Works being completed, the nominated heritage specialist(s) shall prepare and submit a report to the Manager (in consultation with the Manager: Heritage Unit) which includes the log required by (c) above and certify that all Construction Works have been completed

in accordance with the Conditions of this Designation.

#### 26. Tree Management Plan

- (a) Prior to the Start of Construction for a Stage of Work, a Tree Management Plan shall be prepared.
- (b) The objective of the Tree Management Plan is to manage effects of construction activities on trees identified in Schedule 2.
- (c) The Tree Management Plan shall:
  - (i) confirm that the trees listed in Schedule 2 still exist; and
  - demonstrate how the design and location of project works has avoided, remedied ormitigated any effects on any tree listed in Schedule 2. This may include:
    - A. planting to replace trees that require removal (with reference to the ULDMP plantingdesign details in Condition 11);
    - B. tree protection zones and tree protection measures such as protective fencing, groundprotection and physical protection of roots, trunks and branches; and
    - C. methods for work within the rootzone of trees that are to be retained in line with acceptedarboricultural standards.
  - (iii) demonstrate how the tree management measures (outlined in A C above) are consistent with conditions of any resource consents granted for the project in relation to managing construction effects on trees.

## 27. Network Utility Management Plan (NUMP)

- (a) A NUMP shall be prepared prior to the Start of Construction for a Stage of Work.
- (b) The objective of the NUMP is to set out a framework for protecting, relocating and working inproximity to existing network utilities. The NUMP shall include methods to:
  - provide access for maintenance at all reasonable times, or emergency works at all times during construction activities;
  - manage the effects of dust and any other material potentially resulting from construction activities and able to cause material damage, beyond normal wear and tear to overhead transmission lines in the project area; and
  - (iii) demonstrate compliance with relevant standards and Codes of Practice including, where relevant, the NZECP 34:2001 New Zealand Electrical Code of Practice for Electrical Safe Distances 2001; and AS/NZS 4853:2012 Electrical hazards on Metallic Pipelines.
- (c) The NUMP shall be prepared in consultation with the relevant Network Utility Operator(s) who have existing assets that are directly affected by the project.
- (d) The NUMP shall describe how any comments from the Network Utility Operator in relation to its assets have been addressed.
- (e) Any comments received from the Network Utility Operator shall be considered when finalising the NUMP.
- (f) Any amendments to the NUMP related to the assets of a Network Utility Operator shall be prepared in consultation with that asset owner.

#### **Operational Conditions**

## 28. Traffic Noise

For the purposes of Conditions 26-29 to 39 42:

- (a) Building-Modification Mitigation has the same meaning as in NZS 6806;
- (b) Detailed Mitigation Options means the fully detailed design of the Selected Mitigation Options, with all practical issues addressed;
- (c) Habitable Space has the same meaning as in NZS 6806;
- (d) Identified Noise Criteria Category means the Noise Criteria Category for a PPF identified in

Page 17 of 32

Schedule 3: Identified PPFs Noise Criteria Categories;

- (e) Mitigation has the same meaning as in NZS 6806:2010 Acoustics Road-traffic noise New and altered roads;
- (e) Noise Criteria Categories means the groups of preference for sound levels established in accordance with NZS 6806 when determining the Best Practicable Option for noise mitigation (i.e.Categories A, B and C);
- (f) NZS 6806 means New Zealand Standard NZS 6806:2010 Acoustics Road-traffic noise Newand altered roads;
- (g) P40 means Waka Kotahi NZTA P40:2014 Specification for noise mitigation;
- Protected Premises and Facilities (PPFs) means only the premises and facilities identified in Schedule 3: Identified PPFs Noise Criteria Categories;
- Selected Mitigation Options means the preferred mitigation option resulting from a Best Practicable Option assessment undertaken in accordance with NZS 6806; and
- (j) Structural Mitigation has the same meaning as in NZS 6806-; and
- (k) The design year means 2048
- 29. The Noise Criteria Categories identified in Schedule 3: Identified PPFs Noise Criteria Categories at each of the PPFs shall be achieved where by adopting the Best pPracticable Option and subject to Conditions 25 28 to 39 42.

The Noise Criteria Categories do not need to be complied with at a PPF where:

- (a) the PPF no longer exists; or
- (b) <u>written</u> agreement of the landowner has been obtained confirming that the Noise Criteria Category does not need to be met.

Achievement of the Noise Criteria Categories for PPFs shall be by reference to a traffic forecast for a high growth scenario in a the design year at least 10 years after the programmed opening of the Project.

- 30. As part of the detailed design of the project, a Suitably Qualified and Experienced Person shall determine develop the Selected Mitigation Options for the PPFs identified on Schedule 3: Identified PPFs Noise Criteria Categories. The Best Practicable Option shall be determined from the Selected Mitigation Options, including noise barriers where practicable and low noise road surfaces on the carriageways of the Project, except where not practicable for engineering or safety reasons.
- **31.** Prior to construction of the Project, a Suitably Qualified and Experienced Person shall determine the Detailed Mitigation Options for the PPFs identified <u>ein</u> Schedule 3: Identified PPFs Noise Criteria Categories, taking into account the Selected Mitigation Options.
- 32. If the Detailed Mitigation Options it is not practicable to implement a particular Structural Mitigation measure included in the Selected Mitigation Options, a changed design can be included in the Detailed Mitigation Options if the changed design would result in the Identified Noise Criteria Category remaining the same or changing to a less stringent Category, e.g. from Category A to B or Category B to C, at any relevant PPF, a Suitably Qualified and Experienced Person shall provide confirmation certifies to the Manager that the Detailed Mitigation Option would be consistent with adopting the Best Practicable Option in accordance with NZS 6806 prior to implementation.
- 33. Prior to the Start of Construction for a Stage of Work, a Noise Mitigation Plan shall be prepared by a Suitably Qualified and Experienced Person written in accordance with Chapter 7 of P40 and shall be provided to the Manager for certification information.

The purpose of the Noise Mitigation Plan is to confirm that the Detailed Mitigation Options meet the requirements of Conditions 26-29 to 39-42. The Noise Mitigation Plan shall include confirmation that consultation has been undertaken with affected property owners for site specific design requirements and the implementation programme

**34.** The Detailed Mitigation Options shall be implemented prior to completion of construction of the project, with the exception of any low-noise road surfaces, which shall be implemented within twelve months of completion of construction and the Identified Noise Criteria Category at any relevant PPF shall remain

Page 18 of 32

#### the same prior to implementation.

**35.** Prior to the Start of Construction, a Suitably Qualified and Experienced Person shall identify those PPFs which, following implementation of all the Detailed Mitigation Options, will not be Noise Criteria Categories A or B and where Building-Modification Mitigation might be required to achieve 40 dB L<sub>Aeq(24h)</sub> inside Habitable Spaces ('Category C Buildings').

If windows must be closed to achieve 40dB LAeq (24h), a mechanical ventilation system will be provided that:

- (a) For habitable rooms for a residential activity, achieve the following requirements:
  - (i) Provide mechanical ventilation to satisfy clause G4 of the New Zealand Building Code; and
  - (ii) Is adjustable by the occupant to control the ventilation rate in increments up to a high air flow setting that provides at least 6 air changes per hour; and
  - (iii) Provides relief for equivalent volumes of spill air; and
  - (iv)Provides cooling and heating that is controllable by the occupant and can maintain the inside temperature between 18°C and 25°C; and
  - (v) Does not generate more than 35dB LAeq(30s) when measured 1 metre away from any grille of diffuser.
- (b) For other spaces, is as determined by a suitably qualified and experienced person.
- 36. Prior to the Start of Construction in the vicinity of each Category C Building, the Requiring Authority shall write to the owner of the Category C Building requesting entry to assess the noise reduction performance of the existing building envelope. If the building owner agrees to entry within three months of the date of the Requiring Authority's letter, the Requiring Authority shall instruct a Suitably Qualified and Experienced Person to visit the building and assess the noise reduction performance of the existing building envelope.
- **37.** For each Category C Building identified, the Requiring Authority is deemed to have complied with Condition <u>33-36</u> above if:
  - (a) the Requiring Authority's Suitably Qualified and Experienced Person has visited the building and assessed the noise reduction performance of the building envelope; or
  - (b) the building owner agreed to entry, but the Requiring Authority could not gain entry for some reason (such as entry denied by a tenant); or
  - (c) the building owner did not agree to entry within three months of the date of the Requiring Authority's letter sent in accordance with Condition 36 above (including where the owner did not respond within that period); or
  - (d) the building owner cannot, after reasonable enquiry, be found prior to completion of construction of the project.

If any of (b) to (d) above apply to a Category C Building, the Requiring Authority is not required to implement Building-Modification Mitigation to that building.

- 38. Subject to Condition 34 37 above, within six months of the assessment undertaken in accordance withConditions 33 36 and 3437 the Requiring Authority shall write to the owner of each Category C Building advising:
  - (a) if Building-Modification Mitigation is required to achieve 40 dB LAeq(24h) inside habitable spaces; and
  - (b) the options available for Building-Modification Mitigation to the building, if required; and
  - (c) that the owner has three months to decide whether to accept Building-Modification Mitigation to the building and to advise which option for Building-Modification Mitigation the owner prefers, if the Requiring Authority has advised that more than one option is available.
- **39.** Once an agreement on Building-Modification Mitigation is reached between the Requiring Authority and the owner of a Category C Building, the mitigation shall be implemented, including any third party authorisations required, in a reasonable and practical timeframe agreed between the Requiring

Page 19 of 32

Authority and the owner.

- **40.** Subject to Condition 34 <u>37</u>, where Building-Modification Mitigation is required, the Requiring Authority isdeemed to have complied with Condition 36-39 if:
  - (a) the Requiring Authority has completed Building Modification Mitigation to the building; or
  - (b) an alternative agreement for mitigation is reached between the Requiring Authority and the building owner; or
  - (c) the building owner did not accept the Requiring Authority's offer to implement Building-Modification Mitigation within three months of the date of the Requiring Authority's letter sent in accordance with Condition 34 <u>37</u> (including where the owner did not respond within that period); or
  - (d) the building owner cannot, after reasonable enquiry, be found prior to completion of construction of the project.
- <u>41.</u> (a) Within twelve months of completion of construction of the Project, <u>the Requiring Authority shall prepare</u> and provide to the Manager a post construction review report written in\_accordance with, taking into account Chapter 8 of P40 Specification for Noise Mitigation 2014, shall be provided to the Manager, which demonstrates compliance with conditions 29-42. The report shall be prepared and certified by a Suitably Qualified and Experienced Person and shall include:
  - (i) <u>a description of, and the results from, a computer noise model of the Project as</u> <u>constructed; and</u>
  - (ii) results of field measurements undertaken in accordance with NZS 6806 at a minimum of six representative PPFs identified in Schedule 3 Identified PPFs Noise Criteria Categories to verify the computer noise model.
  - (b) If the reports concludes that the sound levels exceed the Identified Noise Criteria Category at any relevant PPF, the Requiring Authority must, in consultation with the owners and occupiers of sites subject to the exceedance, provide further noise mitigation to reduce noise levels to meet the Identified Noise Criteria Category (subject to reasonable access to allow any mitigation to be implemented), and the details of any mitigation shall be certified to the Manager.
- **42.** The Detailed Mitigation Options shall be maintained so they retain their noise reduction performance asfar as practicable.

Page 20 of 32

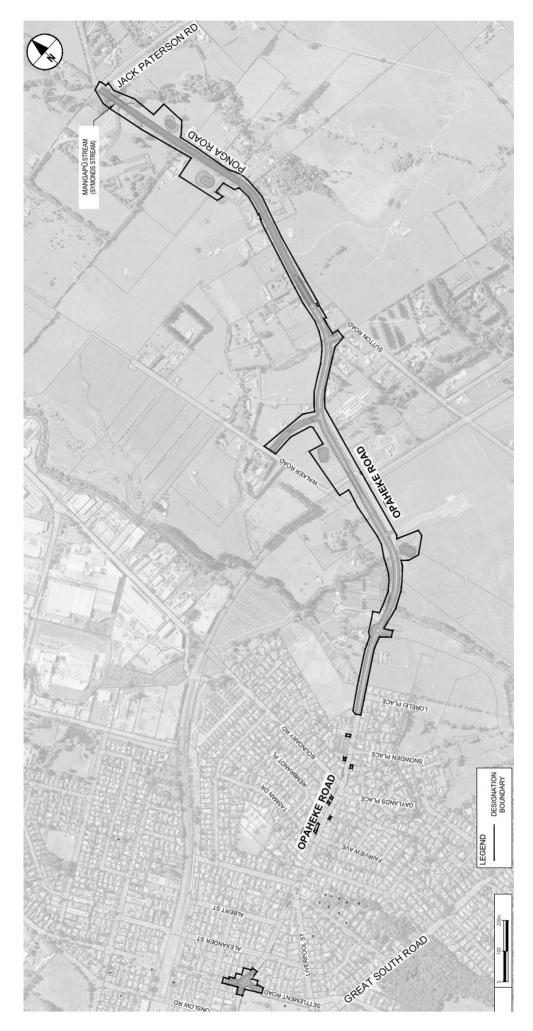
# Schedule 1: General Accordance Plans and Information

# **Project Description**

The proposed work is the construction, operation and maintenance an arterial transport corridor in Ōpāheke along Ponga Road and Ōpāheke Road from Jack Paterson Road to Settlement Road including active transport facilities and associated infrastructure. The proposed work is shown in the following Concept Plan and includes:

- (a) An upgraded transport corridor with two lanes and active transport facilities;
- (b) Associated works including intersections, bridges, embankments, retaining, culverts and stormwater management systems;
- (c) Changes to local roads, where the proposed work intersects with local roads, including a new connection between Walker Road and Ōpāheke Road; and
- (d) Construction activities, including vegetation removal, construction compounds, lay down areas, bridge works area, construction traffic management and the re-grade of driveways.

Page 21 of 32




<u>Concept Plan</u>

1293

Tree Number	Tree or Group	Number of trees	Species List	Location (refer to Tree Location Plan)	Reason for protection in the AUP (District Plan rules) as at January 2021 when the Notice of Requirement was lodged
128	Tree group	4	Taxodium distichum	Within 165 Opaheke Road (Part Allot 52 PSH OF Opaheke) adjacent to the road corridor	Road
129	Tree group	3	Taxodium distichum, Cryptomeria japonica	Within 165 Opaheke Road (Part Allot 52 PSH OF Opaheke) adjacent to the road corridor	Road
130	Tree group	4	Populus nigra	West of Hays Stream Bridge within riparian margin	Open space, Riparian
226	Tree group	4	Betula pendula, Knightia excelsa, Michelia figo, Schinus terebinthifolius	Within the Opaheke Road road corridor outside 2 Loralei Place (Lot 4 DP 83044)	Road
227	Single Tree	1	Fraxinus angustifolia subsp. oxycarpa 'Raywood'	Within the Opaheke Road road corridor outside 97 Opaheke Road (Lot 1 DP 83044)	Road

# Schedule 2: Trees to be Included in the Tree Management Plan

# Tree Location Plan



# Schedule 3: Identified PPFs Noise Criteria Categories

Address	New or Altered Road	Noise Criteria Category
4 Alexander Street	Altered	A
1/6 Alexander Street	Altered	А
2/6 Alexander Street	Altered	А
3/6 Alexander Street	Altered	A
8 Alexander Street	Altered	А
8 A Alexander Street	Altered	A
8 B Alexander Street	Altered	A
1/9 Alexander Street	Altered	A
2/9 Alexander Street	Altered	A
1/11 Alexander Street	Altered	A
2/11 Alexander Street	Altered	A
1/12 Alexander Street	Altered	A
2/12 Alexander Street	Altered	A
3/12 Alexander Street	Altered	A
1/13 Alexander Street	Altered	A
2/13 Alexander Street	Altered	A
3/13 Alexander Street	Altered	A
1/14 Alexander Street	Altered	A
2/14 Alexander Street	Altered	A
3/14 Alexander Street	Altered	A
1/15 Alexander Street	Altered	А
2/15 Alexander Street	Altered	A
1/16 Alexander Street	Altered	A
16 Alexander Street	Altered	A
16B Alexander Street	Altered	A
1/17 Alexander Street	Altered	А
Bellfield Unit 1	Altered	A
Bellfield Unit 2	Altered	A
Bellfield Unit 3	Altered	A
Bellfield Unit 4	Altered	A
Bellfield Unit 5	Altered	A
Bellfield Unit 6	Altered	A
Bellfield Unit 7	Altered	A
Bellfield Unit 8	Altered	A
Bellfield Unit 9	Altered	A
Bellfield Unit 10	Altered	A
Bellfield Unit 11	Altered	A

Address	New or Altered Road	Noise Criteria Category
Belfield Unit 12	Altered	A
Belfield Unit 13	Altered	A
Belfield Unit 14	Altered	A
Belfield Unit 15	Altered	A
Belfield Unit 16	Altered	A
Belfield Unit 17	Altered	A
Belifield Unit 18	Altered	A
Belfield Unit 29	Altered	A
Belfield Unit 30	Altered	A
Belfield Unit 31	Altered	A
Belfield Unit 32	Altered	В
Belfield Unit 33	Altered	A
Belfield Unit 34	Altered	A
Belfield Unit 35	Altered	A
Belfield Unit 77	Altered	A
Belfield Unit 78	Altered	A
Belfield Unit 79	Altered	A
Belifield Unit 80	Altered	A
Belfield Unit 81	Altered	A
Belfield Unit 82	Altered	A
Belifield Unit 83	Altered	A
Belfield Unit 84	Altered	A
Belfield Unit 85	Altered	A
Belifield Unit 86	Altered	A
Belfield Unit 87	Altered	A
Belifield Unit 88	Altered	A
Belfield Unit 89	Altered	A
Belfield Unit 90	Altered	A
Belifield Unit 91	Altered	A
Belfield Unit 98	Altered	В
Belfield Unit 99	Altered	В
7 Boundary Road	Altered	A
9 Boundary Road	Altered	A
11 Boundary Road	Altered	A
11A Boundary Road	Altered	A
17 Boundary Road	Altered	A
19 Boundary Road	Altered	A
1/19 Boundary Road	Altered	A

Address	New or Altered Road	Noise Criteria Category
2/19 Boundary Road	Altered	A
1/13 King Edward Avenue	Altered	A
1/14 King Edward Avenue	Altered	A
2/14 King Edward Avenue	Altered	A
3/14 King Edward Avenue	Altered	A
1/16 King Edward Avenue	Altered	A
2/16 King Edward Avenue	Altered	A
3/16 King Edward Avenue	Altered	A
4/16 King Edward Avenue	Altered	A
5/16 King Edward Avenue	Altered	A
1/17 King Edward Avenue	Altered	В
1/18 King Edward Avenue	Altered	A
2/18 King Edward Avenue	Altered	A
3/18 King Edward Avenue	Altered	A
4/18 King Edward Avenue	Altered	A
5/18 King Edward Avenue	Altered	A
19 King Edward Avenue	Altered	Α
1/21 King Edward Avenue	Altered	A
2/21 King Edward Avenue	Altered	A
1/22 King Edward Avenue	Altered	A
2/22 King Edward Avenue	Altered	A
1/23 King Edward Avenue	Altered	A
2/23 King Edward Avenue	Altered	Α
24 King Edward Avenue	Altered	A
1/25 King Edward Avenue	Altered	A
1 Korakora Lane	Altered	Α
3 Korakora Lane	Altered	A
5 Korakora Lane	Altered	A
7 Korakora Lane	Altered	A
9 Korakora Lane	Altered	A
11 Korakora Lane	Altered	A
13 Korakora Lane	Altered	A
15 Korakora Lane	Altered	A
17 Korakora Lane	Altered	A
19 Korakora Lane	Altered	A
5 Leatham Crescent	Altered	A
7 Leatham Crescent	Altered	A
9 Leatham Crescent	Altered	A

Address	New or Altered Road	Noise Criteria Category
11 Leatham Crescent	Altered	A
13 Leatham Crescent	Altered	A
15 Leatham Crescent	Altered	A
17 Leatham Crescent	Altered	A
19 Leatham Crescent	Altered	A
1 Lorelei Place	Altered	A
2 Lorelei Place	Altered	A
3 Lorelei Place	Altered	A
4 Lorelei Place	Altered	A
5 Lorelei Place	Altered	A
6 Lorelei Place	Altered	A
7 Lorelei Place	Altered	A
8 Lorelei Place	Altered	A
9 Lorelei Place	Altered	A
10 Lorelei Place	Altered	A
11 Lorelei Place	Altered	A
12 Lorelei Place	Altered	A
13 Lorelei Place	Altered	A
14 Lorelei Place	Altered	A
15 Lorelei Place	Altered	A
16 Lorelei Place	Altered	A
17 Lorelei Place	Altered	A
18 Lorelei Place	Altered	A
19 Lorelei Place	Altered	A
20 Lorelei Place	Altered	A
22 Lorelei Place	Altered	А
24 Lorelei Place	Altered	A
26 Lorelei Place	Altered	А
28 Lorelei Place	Altered	А
30 Lorelei Place	Altered	A
32 Lorelei Place	Altered	A
34 Lorelei Place	Altered	А
1 Onslow Road	Altered	A
2 Onslow Road	Altered	A
1/3 Onslow Road	Altered	A
12 Opaheke Road	Altered	A
15 Opaheke Road	Altered	A
1/19 Opaheke Road	Altered	A

Address	New or Altered Road	Noise Criteria Category
2/19 Opaheke Road	Altered	A
3/19 Opaheke Road	Altered	A
4/19 Opaheke Road	Altered	A
20 Opaheke Road	Altered	в
20A Opaheke Road	Altered	A
1/21 Opaheke Road	Altered	A
2/21 Opaheke Road	Altered	A
22 Opaheke Road	Altered	A
1/23 Opaheke Road	Altered	A
2/23 Opaheke Road	Altered	A
72 Opaheke Road	Altered	A
74A Opaheke Road	Altered	A
74B Opaheke Road	Altered	A
74C Opaheke Road	Altered	A
74D Opaheke Road	Altered	A
76A Opaheke Road	Altered	A
76B Opaheke Road	Altered	A
76C Opaheke Road	Altered	A
78A Opaheke Road	Altered	A
78B Opaheke Road	Altered	A
78C Opaheke Road	Altered	A
78D Opaheke Road	Altered	A
80 Opaheke Road	Altered	A
81 Opaheke Road	Altered	A
1/82 Opaheke Road	Altered	A
2/82 Opaheke Road	Altered	A
84A Opaheke Road	Altered	A
84B Opaheke Road	Altered	A
84C Opaheke Road	Altered	A
84D Opaheke Road	Altered	A
86 Opaheke Road	Altered	A
86A Opaheke Road	Altered	A
86B Opaheke Road	Altered	A
87 Opaheke Road	Altered	A
88 Opaheke Road	Altered	A
89 Opaheke Road	Altered	A
91 Opaheke Road	Altered	A
93 Opaheke Road	Altered	A

Address	New or Altered Road	Noise Criteria Category
95 Opaheke Road	Altered	A
97 Opaheke Road	Altered	A
106 Opaheke Road	Altered	A
114 Opaheke Road (2 PPFs)	Altered	A
122 Opaheke Road	Altered	A
156 Opaheke Road	Altered	A
174 Opaheke Road	Altered	A
211 Opaheke Road	Altered	A
216 Opaheke Road (2 PPFs)	Altered	A
231 Opaheke Road	Altered	A
235 Opaheke Road (2 PPFs)	Altered	A
28 Ponga Road	Altered	A
36 Ponga Road	Altered	A
48 Ponga Road	Altered	A
61 Ponga Road	Altered	A
68 Ponga Road	Altered	A
70 Ponga Road	Altered	A
74 Ponga Road	Altered	A
94 Ponga Road	Altered	A
101 Ponga Road (2 PPFs)	Altered	A
109 Ponga Road	Altered	A
117 Ponga Road (2 PPFs)	Altered	A
120 Ponga Road	Altered	A
125 Ponga Road	Altered	A
126 Ponga Road	Altered	A
145 Ponga Road	Altered	A
174 Ponga Road	Altered	A
215 Ponga Road	Altered	A
221 Ponga Road	Altered	A
233 Ponga Road	Altered	A
1/7 Settlement Road	Altered	A
3/7 Settlement Road	Altered	В
4/7 Settlement Road	Altered	В
1/9 Settlement Road	Altered	A
2/9 Settlement Road	Altered	A
3/9 Settlement Road	Altered	A
1/11 Settlement Road	Altered	A
2/11 Settlement Road	Altered	A

Address	New or Altered Road	Noise Criteria Category
3/11 Settlement Road	Altered	A
13 Settlement Road	Altered	A
13A Settlement Road	Altered	A
1/14 Settlement Road	Altered	В
2/14 Settlement Road	Altered	В
1/15 Settlement Road	Altered	A
2/15 Settlement Road	Altered	A
1/16 Settlement Road	Altered	A
2/16 Settlement Road	Altered	A
3/16 Settlement Road	Altered	В
1/17 Settlement Road	Altered	B
20B Settlement Road	Altered	A
21 Settlement Road	Altered	A
1/23 Settlement Road	Altered	A
2/23 Settlement Road	Altered	A
25 Settlement Road	Altered	A
1/27 Settlement Road	Altered	A
2/27 Settlement Road	Altered	A
29 Settlement Road	Altered	В
1 Snowden Place	Altered	A
2 Snowden Place	Altered	A
3 Snowden Place	Altered	A
4 Snowden Place	Altered	A
5 Snowden Place	Altered	A
6 Snowden Place	Altered	A
7 Snowden Place	Altered	A
8 Snowden Place	Altered	A
10 Snowden Place	Altered	A
12 Snowden Place	Altered	A
14 Snowden Place	Altered	A
282 Sutton Road	Altered	A
300 Sutton Road	Altered	A
2 Tautaiao Lane	Altered	A
4 Tautaiao Lane	Altered	A
6 Tautaiao Lane	Altered	A
8 Tautaiao Lane	Altered	A
10 Tautaiao Lane	Altered	A
12 Tautaiao Lane	Altered	A

Address	New or Altered Road	Noise Criteria Category
14 Tautaiao Lane	Altered	Α
16 Tautaiao Lane	Altered	Α
18 Tautaiao Lane	Altered	Α
20 Tautaiao Lane	Altered	Α
22 Tautaiao Lane	Altered	Α
24 Tautaiao Lane	Altered	Α
95 Walker Road (2 PPFs)	Altered	Α
110 Walker Road	Altered	Α
120 Walker Road	Altered	Α









