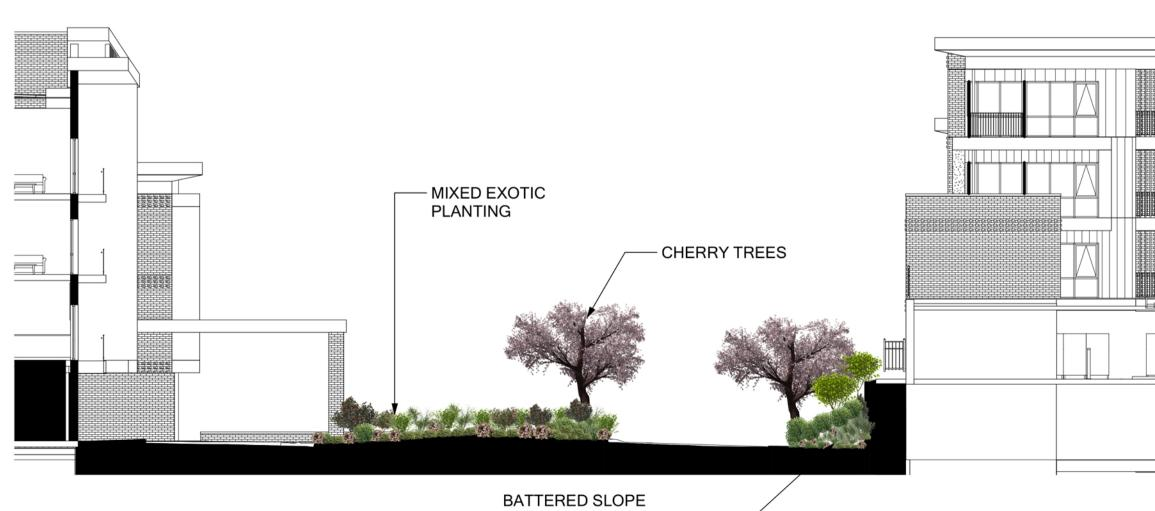




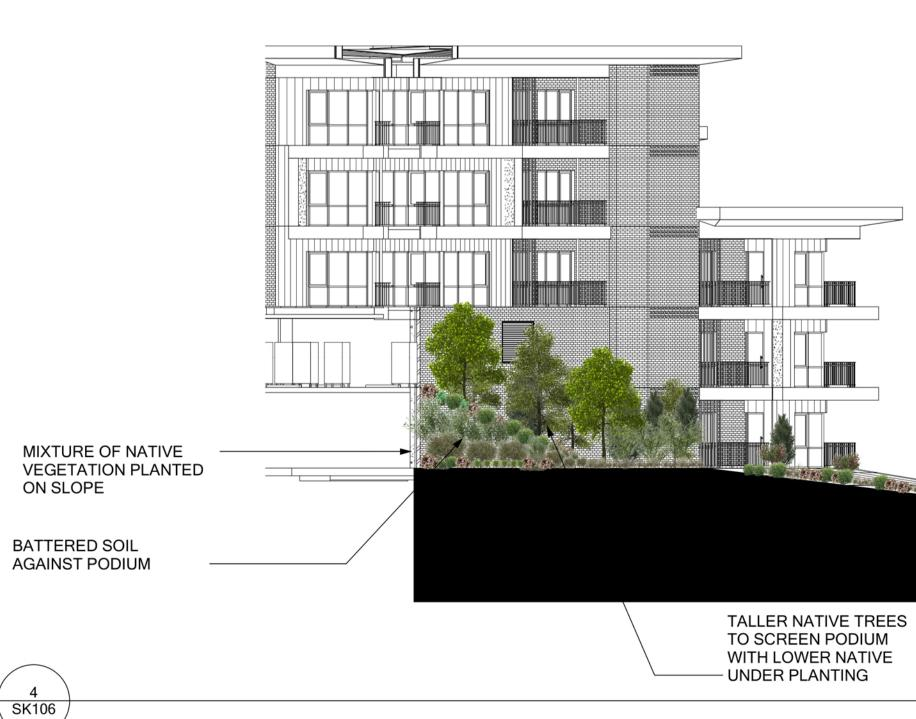


2 SK106

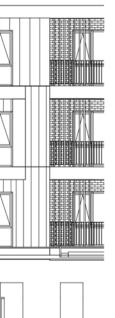


BATTERED SLOPE SCREENED BY MIXED EXOTIC PLANTING

. BATTERED SOIL AGAINST PODIUM WITH LOWER NATIVE - UNDER PLANTING (3 SK106



LS01 ELEVATION 1:150 @A1





(4) SK106



Design Squared Landscape Architects Ltd 207 Durham Street South Christchurch Central Christchurch, New Zealand

- m 0274 511 486
- e office@design2.co.nz w www.design2.co.nz

All rights reserved. This work remains the property of Design Squared Landscape Architects Ltd and cannot be reproduced or copied in whole or in part by any means without the written permission of Design Squared Landscape Architects Ltd. Any licence express or implied, to the terms of the use of this document for any purpose whatsoever is restricted to the terms of the written agreement between Design Squared Landscape Architects Ltd and the instructing party.

Rev	Description	Ву	Date
3	CONSENT ISSUE	AC	29/10/2019

NOTES:

TALLER NATIVE TREES TO SCREEN PODIUM

LS03 ELEVATION 1:150 @A1

- MIXTURE OF NATIVE VEGETATION PLANTED

- ARTIFICIAL TURF

ON SLOPE

CONSULTANTS:



Project Name: KOHIMARAMA RETIREMENT VILLAGE

Drawing Title: BUILDING ELEVATIONS

SCALE: 1:150 @ A1

SK106



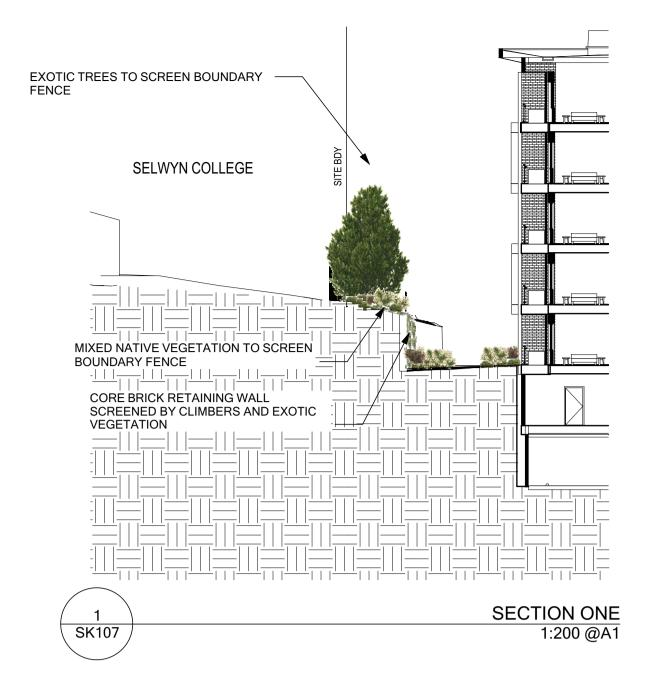
Designed:	Drawn:
AC	AC

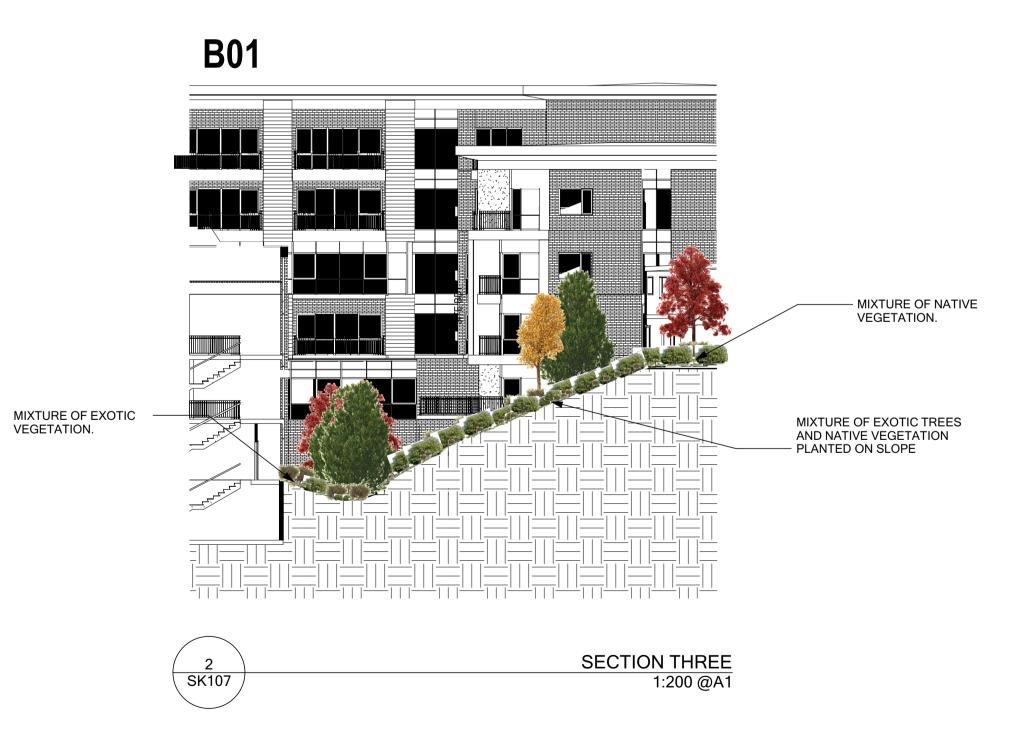
Checked:

LS04 ELEVATION 1:150 @A1

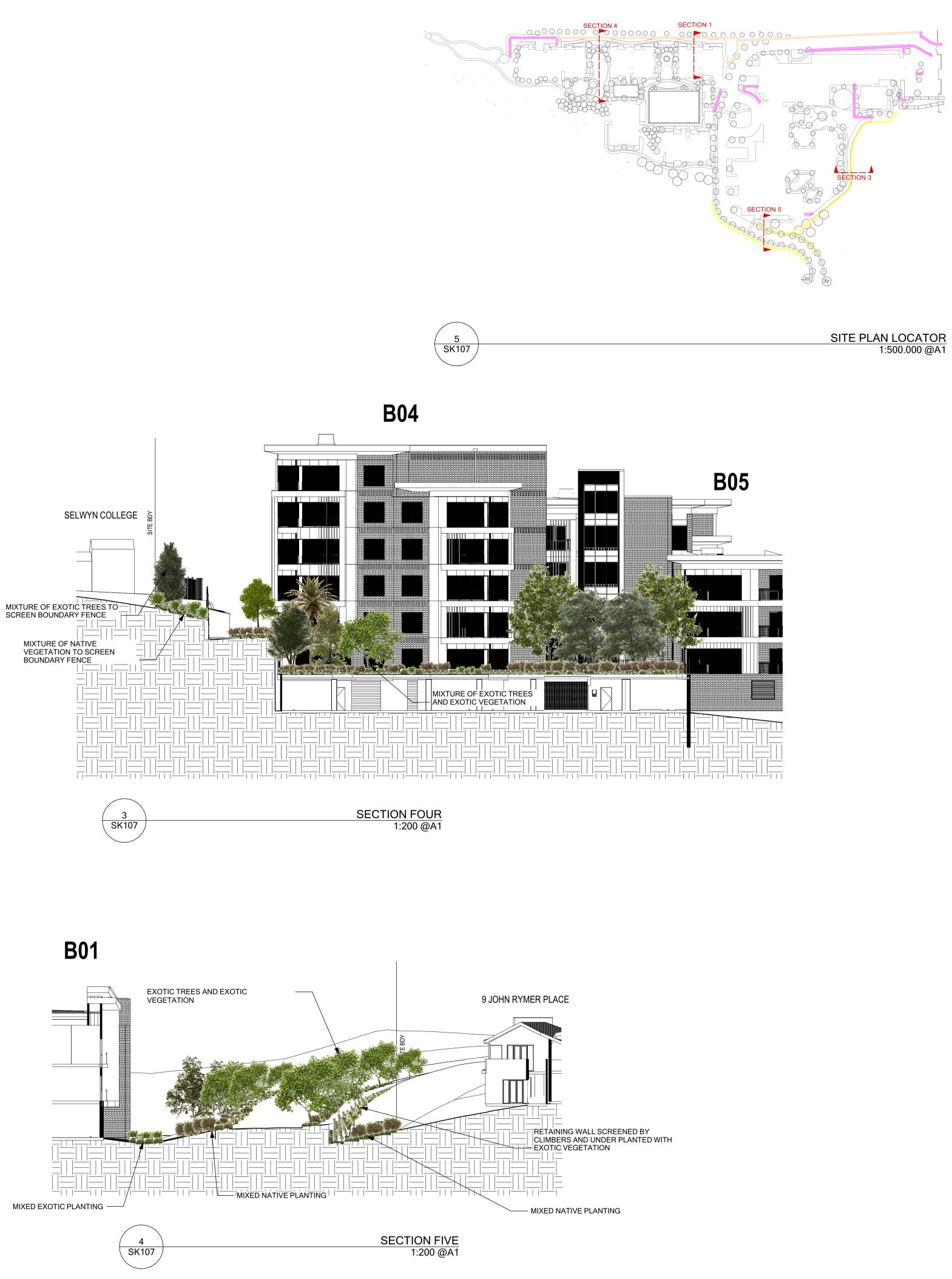


A1





B02





Design Squared Landscape Architects Ltd 207 Durham Street South Christchurch Central Christchurch, New Zealand

- m 0274 511 486
- e office@design2.co.nz w www.design2.co.nz

All rights reserved. This work remains the property of Design Squared Landscape Architects Ltd and cannot be reproduced or copied in whole or in part by any means without the written permission of Design Squared Landscape Architects Ltd. Any licence express or implied, to the terms of the use of this document for any purpose whatsoever is restricted to the terms of the written agreement between Design Squared Landscape Architects Ltd and the instructing party.

Rev	Description	Ву	Date	
1	CONSENT ISSUE	AC	03/02/20	
	CONCEPT DESIGN			

NOTES:

TREES ARE ILLUSTRATED AT 10 YEAR SIZES

CONSULTANTS: Beca Mitchell Dayash



Project Name: Kohimarama Retirement Village

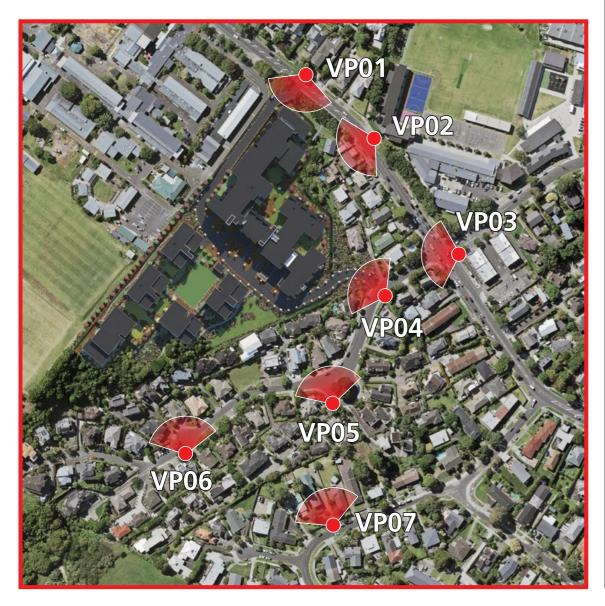
Drawing Title: ELEVATIONS

SCALE: AS NOTED @ A1

SK107

Designed:	Drawn:	Checked:
SD/BP	BP/AC	SD
		A1

VP#	
Viewpoint 01	226 Kohimarama Road
Viewpoint 02	247 Kohimarama Road
Viewpoint 03	Allum Street & Kohimarama Road
Viewpoint 04	New Entry - John Rymer Place
Viewpoint 05	40 John Rymer Place
Viewpoint 06	39 John Rymer Place
Viewpoint 07	25 Whytehead Crescent
Viewpoint 08	81 Whytehead Crescent
Viewpoint 09	Kohimarama Road Reserve
Viewpoint 10	267 St Johns Road











Viewpoint 01

226 Kohimarama Road - Proposed

Ryman Healthcare Kohimarama Retirement Village - Visual Simulation

> Viewpoint 01 226 Kohimarama Road - Existing & Proposed

Easting (NZGD2000 Mt Eden) Northing (NZGD2000 Mt Eden) Elevation (m) Height of Camera (m) Date & Time of Photography Camera Used Orientation of View

406748.98 801952.42 47.86 1.68 18/04/2019 at 12:00 PM Canon EOS 6D 50mm SSW



This page showcases the primary human field of view.

Horizontal Field of View: 124° Vertical Field of View: 55°

Not to be used for visual assessment.

Visual assessments of the human field of view should only be made from the full-size prints.



VP01













247 Kohimarama Road - Proposed

Ryman Healthcare Kohimarama Retirement Village - Visual Simulation

> Viewpoint 02 247 Kohimarama Road - Existing & Proposed

Easting (NZGD2000 Mt Eden) Northing (NZGD2000 Mt Eden) Elevation (m) Height of Camera (m) Date & Time of Photography Camera Used Orientation of View 406811.31 801896.5 45.64 1.68 18/04/2019 at 11:30 AM Canon EOS 6D 50mm WSW



This page showcases the primary human field of view.

Horizontal Field of View: 124° Vertical Field of View: 55°

Not to be used for visual assessment.

Visual assessments of the human field of view should only be made from the full-size prints.



VP02

