

Search Copy



NA16A/1076 **Identifier**

Part-Cancelled

Land Registration District North Auckland

Date Issued 08 May 1970

Prior References

NA871/166

Estate Fee Simple

Area 7.8051 hectares more or less

Allotment 119 Parish of Waipareira and **Legal Description**

Part Allotment 118 Parish of Waipareira

Registered Owners

Redwood Park Country Club Incorporated

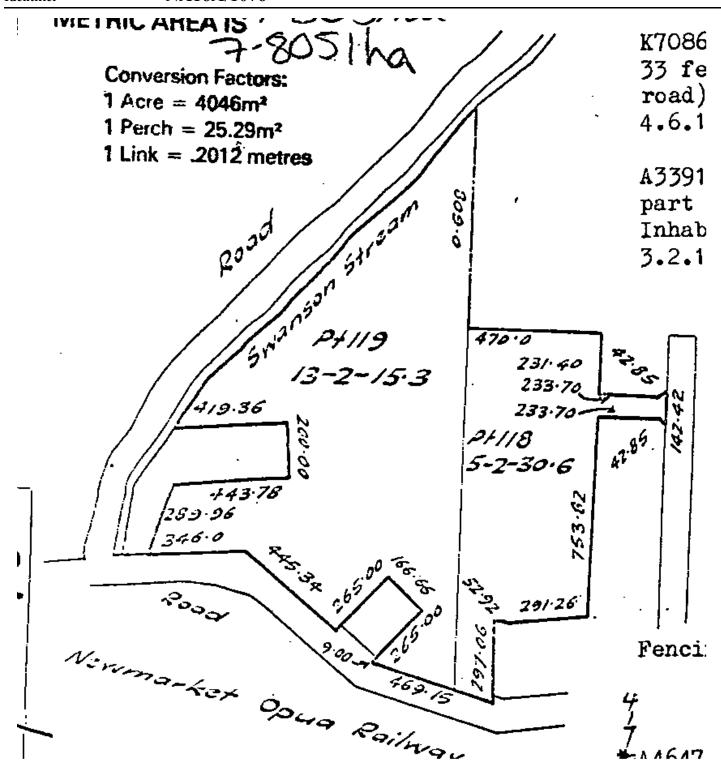
Interests

Subject to water rights (in gross) over part Allotment 118 shown as Lot 1 DP 30637 in favour of the Mayor Councillors and Citizens of the City of Auckland created by Transfer 345280

K70861 Building Line Restriction within 33 feet of middle line of possible future road - 4.6.1958 at 12:00 pm (affects part)

A339144 Compensation Certificate pursuant to Section 19 Public Works Act 1981 by Waitemata County Council -3.2.1969 at 2:10 pm (affects part Allotment 119)

B445121.7 CsT NA54B/480-482 issued for Lots 1, 2 & part Lot 3 DP 99406 - 7.8.1985





Search Copy



Identifier NA23C/415

Land Registration District North Auckland
Date Issued 01 December 1972

Date Issued 01 December 177

Prior References NA921/250

Estate Fee Simple

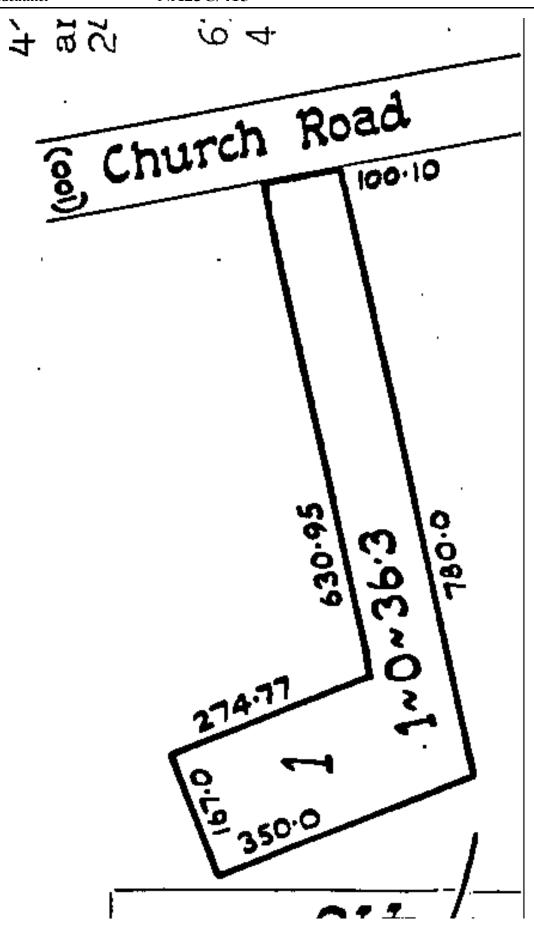
Area 4965 square metres more or less
Legal Description Lot 1 Deposited Plan 68064

Registered Owners

Redwood Park Country Club Incorporated

Interests

B637298.1 Mortgage to Bank of New Zealand - 6.3.1987 at 10.07 am





Search Copy



Identifier NA34/267

Land Registration District North Auckland

Date Issued 17 October 1883

Prior References

NA17/95

Estate Fee Simple

Area 7.6486 hectares more or less

Legal Description Allotment 120 Parish of Waipareira

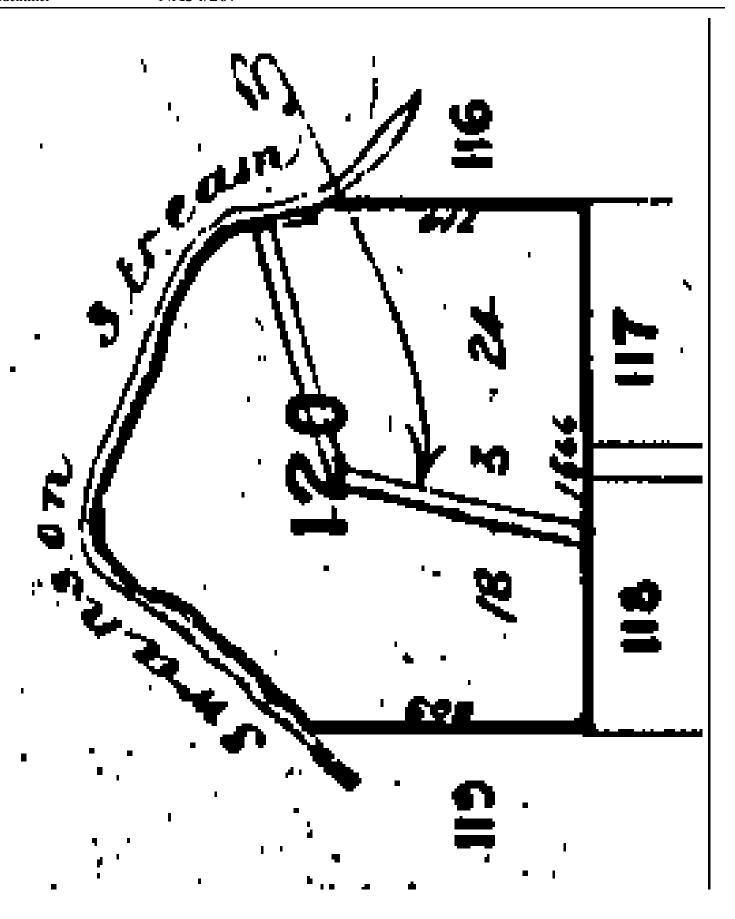
Registered Owners

Redwood Park Country Club Incorporated

Interests

Subject to a Grant of Pipe laying and other rights (in gross) to Thomas McMillan Livingstone over part Lot 2 DP 30637 in favour of The Auckland City Council created by Transfer 345867 - 14.5.1942 at 2.55 pm

K54496 Notice imposing Building Line Restriction - 29.7.1955 at 9.00 am





Search Copy



Identifier NA79D/594

Land Registration District North Auckland

Date Issued 09 August 1990

Prior References NA55B/1294

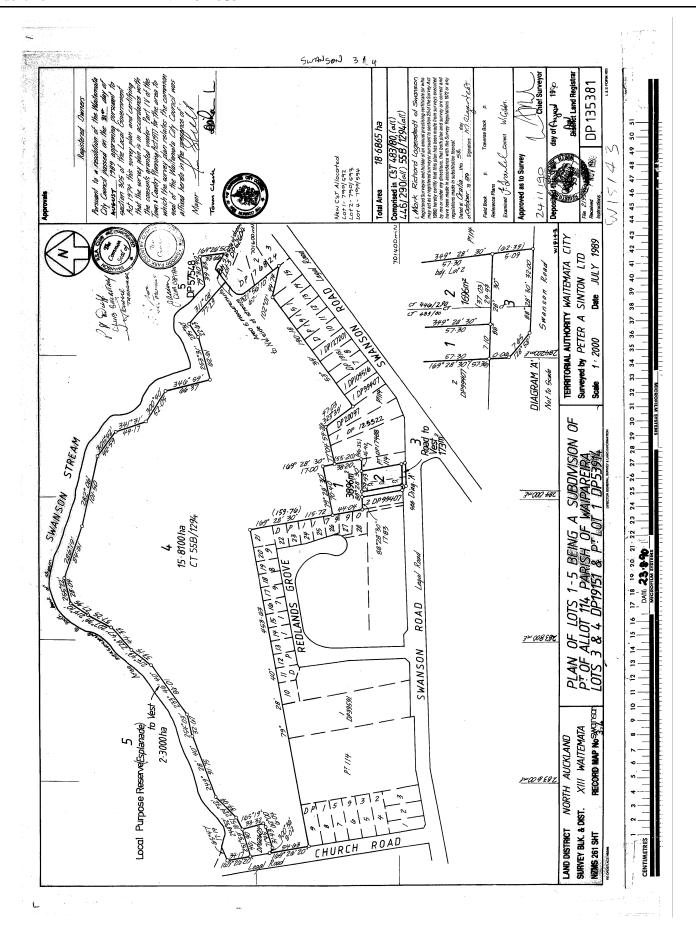
Estate Fee Simple

Area 15.8100 hectares more or less
Legal Description Lot 4 Deposited Plan 135381

Registered Owners

Redwood Park Country Club Incorporated

Interests









Identifier NA81C/624

Land Registration District North Auckland

Date Issued 26 June 1990

Prior References NA61C/413

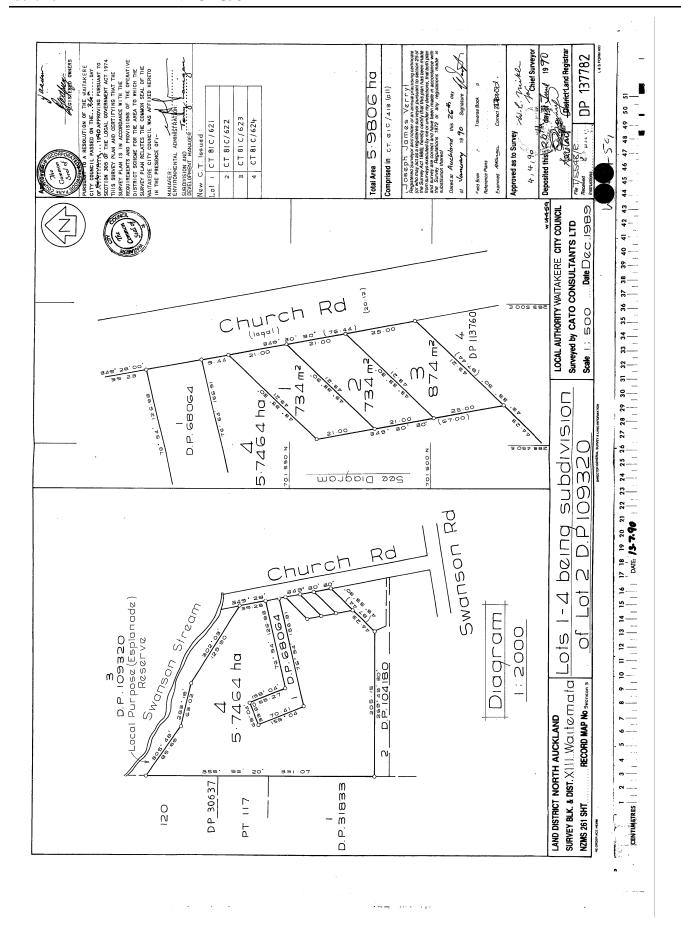
Estate Fee Simple

Area 5.7464 hectares more or less Legal Description Lot 4 Deposited Plan 137782

Registered Owners

Redwood Park Country Club Incorporated

Interests









Part-Cancelled

Identifier NA894/152

Land Registration District North Auckland

Date Issued 27 January 1948

Prior References

NA832/58 NA835/141

Estate Fee Simple

Area 1.9197 hectares more or less

Legal Description Lot 1 Deposited Plan 31833 and Lot 1

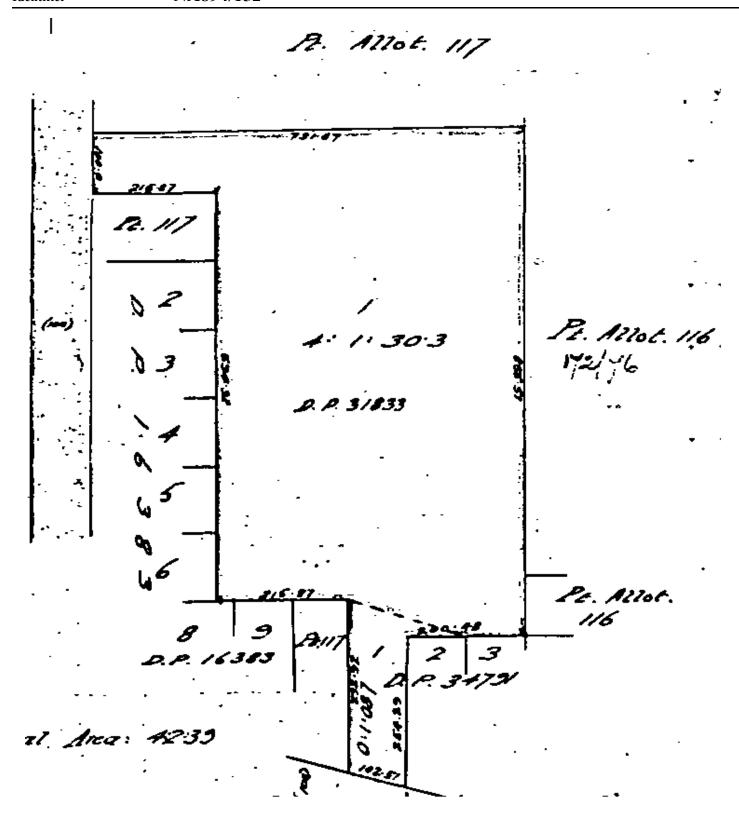
Deposited Plan 34791

Registered Owners

Redwood Park Country Club Incorporated

Interests

B395536.3 Cancelled as to Lot 1 DP 34791 and CT NA56A/990 issued - 26.3.1985 at 9:00 am





Search Copy



Identifier NA1377/71

Land Registration District North Auckland

Date Issued 07 May 1957

Prior References NA355/300

Estate Fee Simple

Area 4866 square metres more or less

Legal Description Part Allotment 117 Parish of Waipareira

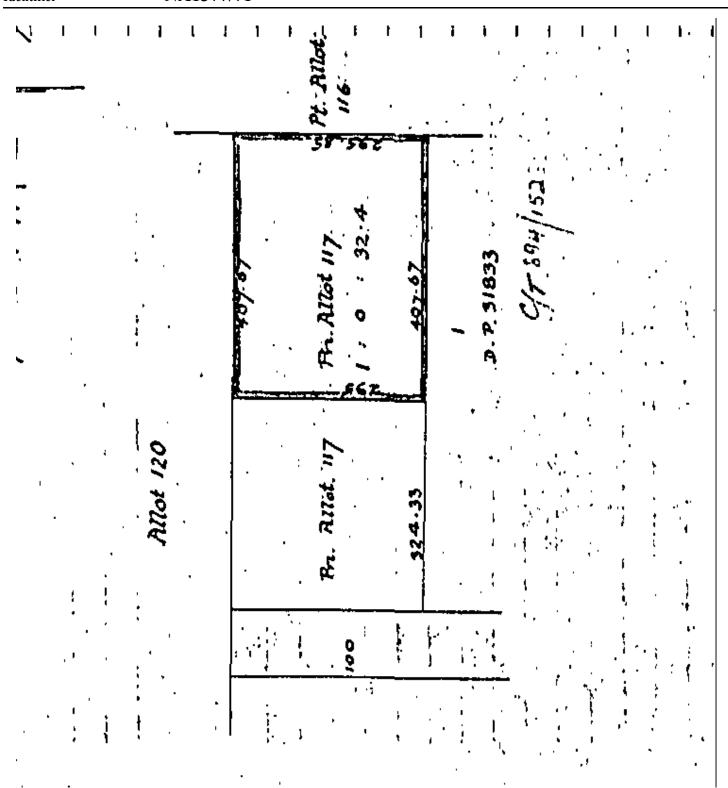
Registered Owners

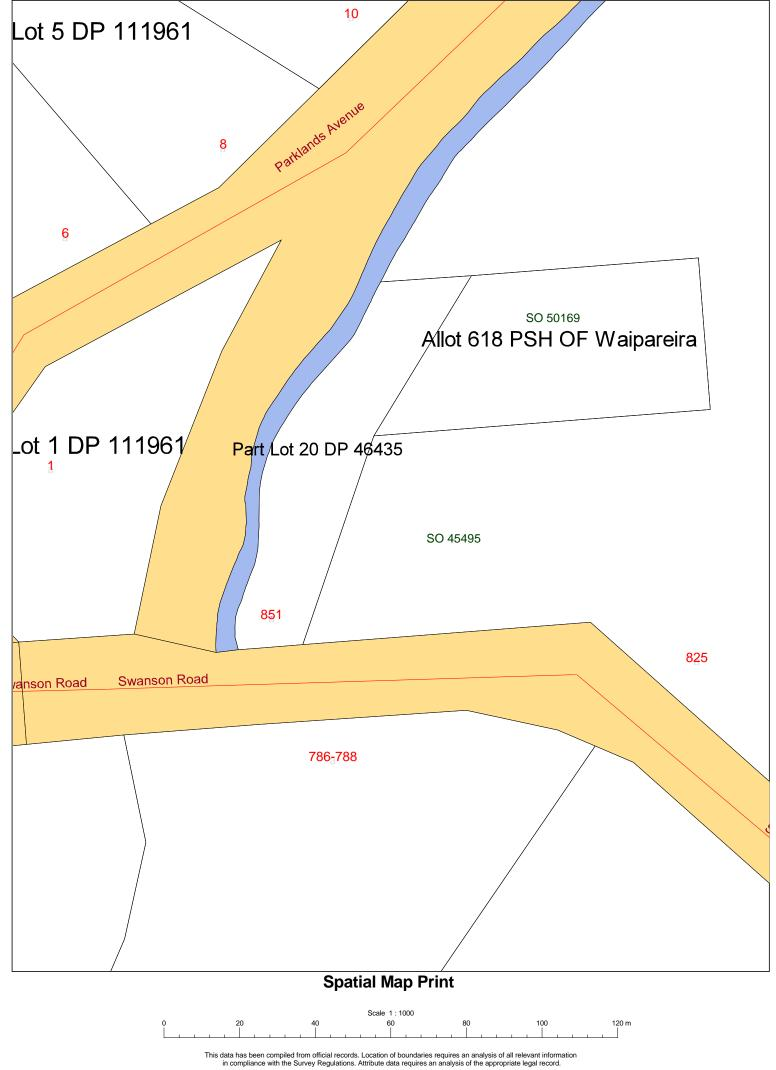
Redwood Park Country Club Incorporated

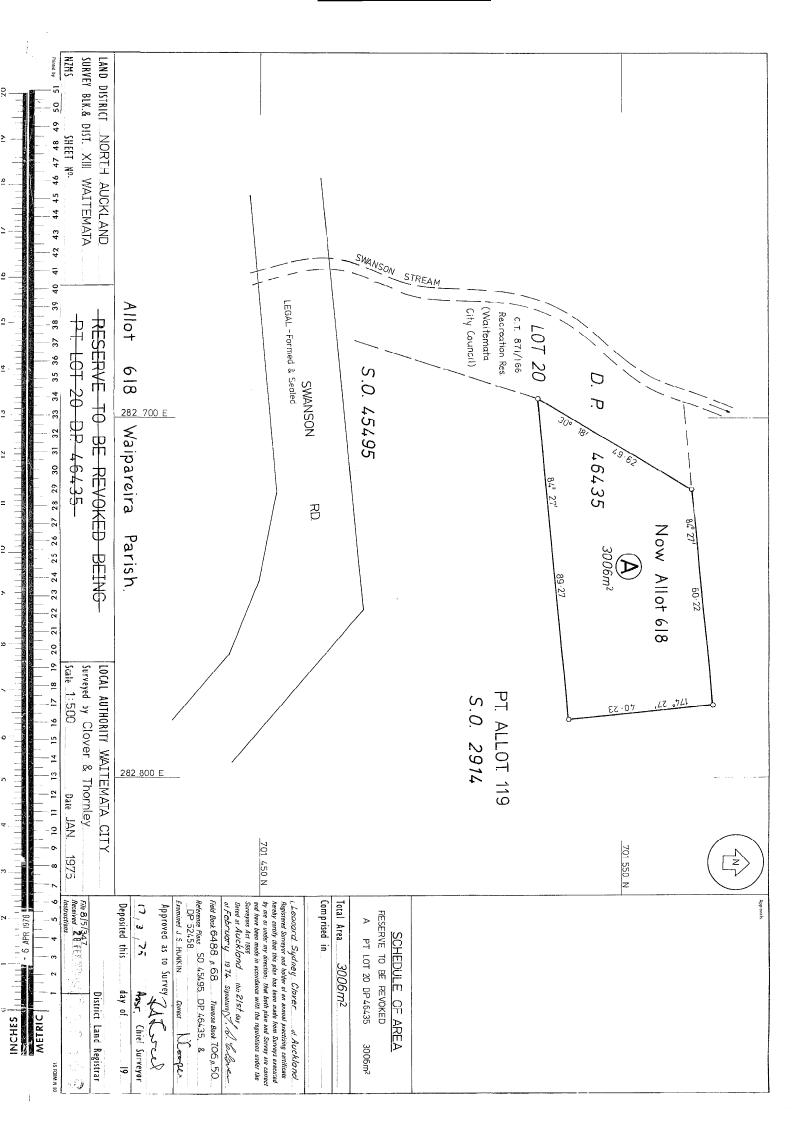
Interests

Fencing Agreement in Transfer 88529

Fencing Agreement in Transfer 587436 - 7.5.1957











View Statutory Action

ParcelAllotment 618 Parish of Waipareira or Part Allotment 119 Parish of VParcel ID5038991Current Purpose Revocation of ReserveParcel Status Current

Statutory ActionTypeRecordedActionStatusNew Zealand Gazette 1975 p 2141Gazette Notice28/07/2022ReferencedCurrent

Statute the, Reserves and Domains Act 1953

Purpose Revocation of Reserve

Name

Comments Revocation of the reservation over a recreation reserve specifying the manner of disposal and how proceeds

of sale shall be utilised

.

*** End of Report ***





View Statutory Action

ParcelPart Lot 20 Deposited Plan 46435 or Part Allotment 119 Parish of War Parcel ID4825316Current Purpose Recreation ReserveParcel Status Current

Statutory ActionTypeRecordedActionStatusDP 46435Vesting on Deposit04/04/2002CreateCurrent

Statute

Purpose Recreation Reserve

Name Comments

*** End of Report ***