Notice of Requirement

Southwest Wastewater Treatment Plant Glenbrook Beach Road Engagement Report

October 2023 Version 2

prepared for Watercare by:

Anshita Jerath



Contents

| Abbreviations | | | |
|---------------|---|----|--|
| Execu | tive Summary | 1 | |
| 1. | Introduction | 2 | |
| 1.1 | Project Background | 2 | |
| 1.2 | Purpose of this Report | | |
| 1.3 | Timeframe and Stages | | |
| 1.4 | Project Objectives | | |
| 2. | Engagement Strategy | 4 | |
| 2.1 | Engagement Approach | 4 | |
| 2.2 | Key Stakeholders | 4 | |
| 2.3 | Project Team | 4 | |
| 3. | Stakeholder Engagement Mana Whenua | 5 | |
| 4. | Stakeholder Engagement Local Board | 9 | |
| 5 . | Stakeholder Engagement Adjacent Property Owners | 9 | |
| 6. | Stakeholder Engagement General Stakeholders | 13 | |
| 7. | Conclusion | 18 | |
| List of | Tables | | |
| Table 3- | -1 Summary of Consultation undertaken with Ngāti Te Ata | 7 | |
| Table 3- | -2 Summary of Consultation undertaken with Ngāti Tamaoho | 8 | |
| Table 5- | -1 Meeting dates with adjacent property owner | 10 | |
| Table 5- | -2: Summary of points from 1:1 meetings with adjacent property owners | 10 | |
| List of | Figures | | |
| | 5:1:Page 3 of 'South-west Wastewater Treatment Plant (WWTP) answers to your questions' Flyer, s nt property owners and wider community June 2023 | | |
| Figure 6 | Figure 6:1:Page one of the SW WWTP webpage, hosted on Watercare's website ² 1 | | |
| Figure 6 | S:2: Page two of the SW WWTP webpage, hosted on Watercare's website ² | 14 | |
| Figure 6 | s:3: Example of flyer, delivered to local residents and emailed to stakeholder list April 2023 | 15 | |
| Figure 6 | 6:4: Example of a display board shown at Community Information Sessions, April 2023 | 16 | |

List of Appendices

Appendix A: Engagement Register

Appendix B: Letters and Flyers released to the public

Abbreviations

| Abbreviations | Full Name |
|---------------|------------------------------|
| AT | Auckland Transport |
| AC | Auckland Council |
| BPO | Best Practice Option |
| NoR | Notice of Requirement |
| RMA | Resource Management Act 1991 |
| SW | Southwest (Auckland) |
| WSL | Watercare Services Limited |
| WWTP | Wastewater Treatment Plant |

Executive Summary

Watercare Services Limited ("Watercare") is responsible for the provision of potable (drinking) water and wastewater services in Auckland. Watercare is a Council-Controlled Organisation of the Auckland Council. The company's vision is to be "trusted by our communities to deliver exceptional performance every day".

Watercare is continually reviewing its activities and identifying maintenance, replacement, upgrading and new infrastructure projects to ensure it meets customer's needs, business objectives, statutory requirements and growth projections.

In this context, Watercare proposes to facilitate the growth identified by Auckland Council in the South-West of metropolitan Auckland by ensuring that there are adequate wastewater services for the growing community. Watercare need to determine a sub-regional wastewater solution for the south-west area and seek resource consents and other approvals for that solution to service the projected growth in Kingseat, Clarks Beach, Glenbrook Beach and Waiuku.

Over the past 5 months (April – August 2023), a comprehensive engagement exercise has taken place to inform and seek feedback from mana whenua, key stakeholders and members of the community around the Southwest Wastewater Treatment Plant (WWTP) being proposed to service the population growth in the South-West of Auckland at 372 Glenbrook Beach Road. The project team met 8 adjacent property owners and had 14 one on one sessions with the individual landowners. In addition to that, six Community Information sessions were organized and over 200 individuals attended those sessions. To ensure the engagement covered the entire Glenbrook Beach Community, more than 580 letters were mailed to every property within a 5km radius of the 372 Glenbrook Beach Road location. Engagement will continue as the application progresses.

The site for Southwest WWTP is to be designated and is the subject of a Notice of Requirement and regional resource consents under the Resource Management Act 1991 ("RMA"). This stakeholder report assists the Notice of Requirement application by providing a full description of the engagement process undertaken, the feedback received and the response from Watercare.

This report sets out the purpose, objectives and statutory obligations for the engagement process; details the objectives of the project; identifies the groups of key stakeholders and affected parties who have been engaged with; and details the methods of engagement. Engagement activities with the Local Board, mana whenua, key stakeholder groups and the wider community occurred at various stages of the Project. The outcomes of these engagement activities are set out in the Appendices.

Engagement will continue post lodgement - records will be maintained through the Engagement Register.

Acknowledgements:

Watercare wishes to acknowledge all those individuals and organisations who have taken the opportunity to be involved and provided valued input through the engagement associated with the Project.

1. Introduction

1.1 Project Background

Watercare proposes to facilitate the growth identified by Auckland Council in Auckland's Southwest growth area (comprising Waiuku, Clarks Beach, Glenbrook Beach and Kingseat) by ensuring that there are adequate wastewater services for the growing community.

In 2015, Watercare started investigating options to manage wastewater in the area in response to the anticipated growth. Through this work, Watercare identified the need for a sub-regional WWTP as the preferred option to service the anticipated population growth (approximately 30,000 people by 2050). A wastewater discharge consent was subsequently granted in 2018 at a new discharge location off Clarks Beach Golf Course.

In addition, the conditions of the discharge consent provide for an ongoing review that included a range of additional matters including requiring Watercare to investigate options "...for wastewater reduction and/or reuse, including Managed Aquifer Recharge and industrial reuse, and any actions taken as a result of those investigations". These reviews may result in a future need for an Advanced Water Treatment (AWT), that will produce water to a potable or near potable standard, to be constructed at the WWTP site following the traditional wastewater treatment process.

After considering Watercare's climate change strategy (introduced in 2019) and other drivers including considerable opportunities for carbon savings, a decision was made to have a fresh look at the WWTP location. The WWTP site selection Options Assessment was carried out between June 2021– July 2022 to determine the most suitable site for a new South-west WWTP. Over 30 options were considered during the long-list and 7 sites were assessed during short list. All engagement relating to that consultation can be found in the Options Assessment Report for the Notice of Requirement. Initially, a site close to Clarks Beach was identified as the most suitable site. However, after unsuccessful discussions with the landowner regarding purchase of the site and further analysis of potential sites, a decision was made to locate the new Southwest Wastewater Treatment Plant (WWTP) at 372 Glenbrook Beach Road.

Over the past 5 months (April – August 2023), a comprehensive engagement exercise has taken place to inform and seek feedback from mana whenua, key stakeholders and members of the community around the Southwest about the selection of the site at 372 Glenbrook Beach Road. Engagement will continue as the project progresses.

1.2 Purpose of this Report

This report records the results of the engagement that Watercare has undertaken in relation to the WWTP.

1.3 Timeframe and Stages

The project consultation was initiated in June 2021 during the site selection phase. In the feasibility stage, Watercare conducted an evaluation of various options and identified over 30 potential locations for the new wastewater treatment plant. Consultation with the community was also undertaken for this process, which included an online MS Teams session (September 2021 due to COVID restrictions) where over 54 members of the local community attended and an in-person session at Clarks Beach (in December 2021) where approximately 30 members attended. Additionally, these Options were presented to the Franklin Local Board, Manukau Harbour Forum and Southwest WWTP Community Liaison Group. Following thorough on-site assessments and a careful review of community input, Watercare identified 162 Clarks Beach Road (referred to as Site B) as the preferred location, a decision communicated to the community in July 2022.

Engagement with the landowner and adjacent property owners also commenced thereafter. The engagement included one on one meetings with adjacent landowners, presentation to the Local Board and meetings with the landowner.

Efforts to secure the 162 Clarks Beach Road site through negotiations proved unsuccessful, encountering complexities in purchasing the property. Pursuing the Public Works Act procedure would have entailed a timeframe of 12–18 months and

increased the risk of project delivery challenges. Consequently, in February 2023, both the community and stakeholders were notified of the shift away from the 162 Clarks Beach Road site. This necessitated a re-evaluation of the other short-listed sites to ensure the project's successful realization.

The project team reassessed the shortlisted sites and the landowner for 372 Glenbrook Beach Road was approached again to see if they remained a willing seller. After the short-listed sites were assessed, site T (372 Glenbrook Beach Road) was recommended as the best site. Consequently, the land was secured and purchased in April 2023. Immediately after the purchase, the Local Board and Mana Whenua were informed of the site change. Additionally, adjacent property neighbours were informed and were given an opportunity to discuss the project one on one with WSL. During May 2023, Community Information sessions were held, for both the Clarks Beach and Glenbrook Beach communities. These sessions served the purpose of concluding initial discussions with the Clarks Beach community and updating the Glenbrook Beach Community on the recent land purchase for the new wastewater treatment plant (WWTP). As the project advanced, a series of Community Information sessions were arranged, accompanied by individual meetings with adjacent property owners. Concurrently, regular interactions were maintained with Mana Whenua, encompassing updates on the project, obtain feedback, and acknowledgment of their site-related values.

A total of six community information sessions were organized and two site visits to the Pukekohe WWTP (as an example of a WWTP in operation). 12 adjacent property owners were approached via hand-delivered letters and eight one-on-one meetings were held with the landowners. In addition, site visits with Mana Whenua were held and presentation was made to the Franklin Local Board.

1.4 Project Objectives

The Project Objectives adopted by Watercare and revised following feedback from mana whenua and stakeholders are:

To provide for the treatment of wastewater in southwest Auckland in a manner that:

- a. Responds to planned growth.
- b. Protects public health.
- c. Provides for flexible implementation including potential wastewater reuse in the future.
- d. Keeps the overall costs of service to customers at sustainable levels.
- e. Helps Watercare achieve its targets for reducing carbon emissions.
- f. Has regard to mana whenua's cultural and spiritual values.

2. Engagement Strategy

2.1 Engagement Approach

372 Glenbrook Beach Rd had not initially been selected as the WWTP location, therefore once this site had been selected in April 2023, the process of identifying and mapping of the stakeholders had to be undertaken promptly.

This process was initially focused on the directly adjacent stakeholders, then affected by proximity and then the wider community. This method enabled the natural dissemination of information sharing and provided respect to those who were more closely connected to the selected location.

A series of community information events took place locally to enable easier access, relatability and support for local business. These events were specifically timed to accommodate stakeholders who commuted to the city, worked on shift, or were unable to attend in the evenings. These events took place on different weeknights at varying times and weekends.

Communication tactics were altered as intelligence was gained as to methods for maximum efficiency and spread. These included Facebook, webpage, signage, word-of-mouth and direct mailouts.

2.2 Key Stakeholders

There is a diverse range of stakeholders and communities involved in and impacted by this project, and it is important that the diversity of their interests and influence is reflected in our analysis.

The Project team communicated with local interested individuals as they became involved during the engagement process. People would either request to be sent information following a newsletter, respond via Watercare's website, or would leave their contact details at an open day.

2.3 Project Team

The Watercare Project team who mainly undertook the engagement with the adjacent property neighbours were:

- Senior Resource Consents Planner Anshita Jerath;
- Manager Resource Consenting Tanvir Bhamji; and
- Stakeholder Liaison advisor Helen Jensen.

A number of subject matter experts also attended the various Community Information Sessions, this included:

- Head of Strategy and Planning Priyan Perera;
- Māori Relationship Advisor Otene Reweti;
- Senior Water/Wastewater Treatment Planner Haydee Allan;
- Senior Project Manager Design Jacob Whitford;
- Lead Water Networks Planner Supun Carthelis;
- Elected Member Relationship Advisor Elizabeth Stewart; and
- Stakeholder Manager Danielle Hamilton

3. Stakeholder Engagement | Mana Whenua

Watercare regards their relationship with mana whenua as a collaborative partnership which recognizes the local iwi or hapū as kaitiaki or guardians of the land.

"The partnership ensures that cultural values, knowledge, and aspirations are respected and integrated into our decision-making processes. This partnership involves the sharing of information, resources, and decision-making to address community and environmental issues. Working together, we can achieve better outcomes for the community, enhance cultural understanding, and promote environmental sustainability.

We recognise the significance of Mātauranga Māori (Māori knowledge systems) and their valuable contribution towards preserving natural resources with a long-term vision. When we develop the servicing strategies and make decisions, these principles provide us with fresh perspectives and opportunities to achieve outcomes that are agreed to by everyone. Through our joint efforts, we can create positive outcomes for the community and safeguard our natural resources for generations to come." 1

The Mana Whenua Kaitiaki Forum was established in 2012 to encourage discussion and guidance, and to share views on the management of water and wastewater. The forum's focus has widened to all Watercare projects affecting the strategic interests of mana whenua across the Auckland region. Watercare recognises and has offered each of the mana whenua entities an opportunity to be involved in projects directly outside the forum or working group.

Watercare has kept iwi groups informed of the Project through the Kaitiaki List, which includes nominated representatives of all 19 mana whenua groups of the Auckland area. The Kaitiaki List was provided with a summary of the Project, and members were invited to specify whether they wished to be kept informed on its progress. The Southwest WWTP project was added in October 2021, during the Options Assessment phase. Five Mana Whenua entities indicated they had an interest in the project, including Ngāti Te Ata, Ngāti Tamaoho, Te Ākitai Waiohua, Ngati Maru and Te Kawerau a Maki. Both Ngāti Te Ata and Ngāti Tamaoho gave feedback during the site selection process in 2021 and 2022 and have been actively engaged with since, predominately via meetings hosted online.

Ngati Maru and Te Kawerau a Maki deferred to other Mana Whenua groups for comment. Engagement with Mana whenua during the Options Assessment phase can be found in the Southwest Assessment of Alternatives Report prepared by Beca in Appendix C.

The project moved from Southwest Options Assessment to Southwest WWTP Designation project in July 2022, after a site was selected. Regular meetings were held with representatives of both Ngāti Te Ata and Ngāti Tamaoho. Refer to tables 3.1 and 3.2 for summary of consultation with both iwi groups.

Furthermore, a detailed record of engagement that have been undertaken with mana whenua during the Designation Project are recorded in the Engagement Register (Appendix A).

The key points that have been raised by Mana Whenua to date in relation to the Project have related to:

- Cultural Significance of the whole area including, Clarks Beach, Glenbrook Beach and Taihiki River
- Assets should be designed to maintain a sufficient distance from the coastal boundary this has been incorporated into the design of the Project and all the structures will be located away from the coastal edge.
- Avoid draining wetlands around the site this has been incorporated into the design of the Project. The Ecological assessment has mapped out the wetlands on site and the design will ensure all structures are located minimum 10m away from the wetlands. Stormwater ponds are also proposed on site.

.

¹ Watercare - Water and wastewater servicing strategies

| Engagement Report | Stakeholder Engagement Mana Whenua 6 |
|---|--|
| | |
| | |
| | |
| | |
| | |
| | |
| | |
| | |
| | |
| | |
| | |
| | |
| | |
| | |
| | |
| | |
| | |
| | |
| | |
| | |
| | |
| | |
| | |
| | |
| site visit comprised of a walkover around 372 Glenbrook Beach Road. N | lo concerns were raised during the site visit. |
| In addition, Te Akitai Waiohua registered interest in the Southwest Proje | |
| Native planting of the site – this has been incorporated into the desproposed around the boundary of the site and this will comprise of | |
| | |
| | |

Table 3-1 Summary of Consultation undertaken with Ngāti Te Ata

| Date | Attendee | Conversation type | Topic | |
|-------------------|--|--|--|--|
| 14.07.2022 | Roimata Minhinnick | Phone | Inform 162 Clarks Beach Road (Site B) preferred Site for WWTP | |
| 15.07.2022 | Roimata Minhinnick | Email | Email Site B preferred site and assessments undertaken | |
| 03.10.22 | Roimata Minhinnick Haydee Allan | Phone | Haydee emailed Roimata - starting Designation work, WWTP technology to be confirmed | |
| 31.10.22 | Roimata Minhinnick Haydee Allan Anshita Jerath Kevin Brian | Site visit to Site B | Site visit and walkover - Roimata provided background to the site/area - and noted that Site B is not a preferred site (worst site) | |
| 09.11.2022 | Roimata Minhinnick Karl Flavell | Site visit to Site B | Ngāti Te Ata went for another site visit to Site B | |
| 10.11.2022 | Roimata Minhinnick | Email to WSL | Roimata has requested Options assessment report for Site B, Operations Management Plan, and details to inform the CVA | |
| 16.11.2022 | Riikii Minhinnick, Priyan Perera, Otene Reweti, Anshita Jerath | Meeting at Waiuku Café | Discussed odour buffer, Site B vs Site C, significance of area / waterways protection, monitoring in the harbour | |
| 23.12.2022 | Roimata Minhinnick | Phone Call | Roimata confirmed that Site B is not preferred from a Cultural Perspective and suggested we relook at the other short-listed sites | |
| Site B to Site | e T | | | |
| 03.03.2023 | Roimata Minhinnick | Phone Call | Spoke to Roimata and confirmed we are re looking at short list options for new WWTP site | |
| 07.03.2023 | Roimata Minhinnick | Email to WSL | Emailed to confirm that Site B is not being pursued, re looking at other shortlisted options | |
| 06.04.2023 | Roimata Minhinnick Otene Reweti Haydee Allan Antoine Foulon Anshita Jerath | Teams Meeting/ Email follow up | Inform 372 Glenbrook Beach Road Site (Site T) is the new site for WWTP, outline reasons and provide maps - second half of meeting was discussions on Technology | |
| 15.04.2023 | Roimata response | Email to WSL | Pleased to hear that Site B (Clarks Beach) site not pursued for WWTP. Information on costs requested and reasons for not pursuing site Z | |
| 25- 26.04.2023 | Karl Flavell | Email to WSL | Email requesting information on Site T including technical assessments and archaeologist information. Confirmed CVA to be provided for this project. | |
| 03.05.2023 | Roimata Minhinnick Karl Flavell | Email to Roi & Karl in response | Sent update on reason for not going to Z The options report + addendum and appendices were also provided – which include details on the long list and short list process | |
| 23.05.2023 | Roimata Minhinnick | Phone conversation with Roimata | Called Roimata for an update - he has queries around carbon and operation cost difference between sites Z & T, would like further information on that and response to the Technology questions | |
| 25.05.2023 | Roimata Minhinnick Otene Reweti Haydee Allan Anshita Jerath | Teams meeting | Discuss with Roimata the 3 Southwest Projects, he requires further info on costs and carbon number. AJ explained carbon numbers in Options Assessment Report, geotech has commenced, prepare CVA | |
| 08.06.2023 | Roimata Minhinnick Anshita Jerath | Email meeting minutes to Roimata | Emailed minutes and asked confirmation on CVA | |
| 14.06.2023 | Riikii Minhinnick Priyan Perera Otene Reweti | Meeting with Rikii in person | Discuss SW Discharge Consent, Designation project | |

| | Tanvir Bhamji | | |
|-------------|--------------------------------------|-------|---|
| 29.0.6.2023 | Roimata Minhinnick Anshita Jerath | Email | Requested information on costs / numbers difference between sites Z and T |

Table 3-2 Summary of Consultation undertaken with Ngāti Tamaoho

| Date | Attendee | Conversation type | Topic |
|----------------|--|--|---|
| 14-Jul-22 | Lucie Rutherfurd Edith Tuhimata Anshita Jerath Haydee Allan | MS teams | Inform Site Selection and rationale |
| 25-Jul-22 | Lucie Rutherfurd Edith Tuhimata Anshita Jerath Haydee Allan | Ms Teams | 162 Clarks Beach Road (Site B) Selected as preferred WWTP site, layout options on site discussed, CVA to commence |
| 5-Oct-22 | Lucie Rutherfurd Edith Tuhimata Anshita Jerath Haydee Allan | Ms teams | Update provided on the Designation project, timeframes for lodgement and overall SW programme |
| 25-Nov-22 | Lucie Rutherfurd Anshita Jerath | Ms Teams | Update on Designation and conveyance (phase 1A) |
| 21-Dec-22 | Lucie Rutherfurd Anshita Jerath Haydee Allan | Ms Teams | Update on Designation - layout plans shown, geotech investigations required for Taihiki river crossing pipe |
| Site B to Site | e T | | |
| 7-Mar-23 | re looking at short list options | Email | Update on Site B - land acquisition delays, re look at short listed Options |
| 28-Mar-23 | Lucie Rutherfurd Beau White Anshita Jerath | Ms Teams Meeting | Update on 372 Glenbrook Beach Road (Site T) procurement |
| 30-Mar-23 | Lucie Rutherfurd Beau White Edith Tuhimata Anshita Jerath | Email | Update on short list options, constraints map for 372 Glenbrook Beach Road and confirm site visit dates |
| 27-Apr-23 | Dennis Kirkwood Beau White Anshita Jerath | Site visit to 372 Glenbrook Beach Road | Walk around site with representatives from Ngāti Tamaoho and Archaeologist. |
| | Mat Campbell | | Archaeologist confirmed no archaeological site recorded on the subject site. |
| 10-May-23 | Lucie Rutherfurd Beau White Edith Tuhimata | Emailed | Emailed Ngāti Tamaoho for meeting – provided an update on the SW projects |
| 13-Jun-23 | Lucie Rutherfurd Edith Tuhimata Anshita Jerath Haydee Allan | Teams Meeting | Discuss SW Phase 2 - options for Taihiki Crossing Discuss Designation project and provide an update. |
| 27-Jun-23 | Lucie Rutherfurd Beau White Edith Tuhimata Anshita Jerath | Email | Archaeology report was emailed as requested |

4. Stakeholder Engagement | Local Board

Information was provided at various and frequent stages to the local ward councillor (Andrew Baker); local MP (Andrew Bayly); and the Franklin Local Board via email and newsletters, primarily to keep elected members informed. Similarly, other Community groups were kept informed through email updates, flyers and community letters.

Members of the Franklin Local Board were invited to community engagement events, while Watercare was invited to present updates on the SW WWTP Scheme and the lodgement timeframe at a meeting with the Franklin Local Board on 4 July 2023.

Stakeholder Engagement | Adjacent Property Owners

Adjacent property owners were approached via hand-delivered letters, where they were invited to one-on-one meetings, local meetings and open days, and urged to call a direct line for a personal discussion with a Watercare representative (see Appendix B). If contact was not made with the property owners, a follow-up letter was sent (see Appendix B).

The adjacent 12 properties were first contacted on 18 April 2023 were:

- 62a Dunsmuir Road
- 450 Glenbrook Beach Road
- 454 Glenbrook Beach Road
- 442 Glenbrook Beach Road
- 424 Glenbrook Beach Road
- 338 Glenbrook Beach Road
- 431 Glenbrook Beach Road
- 429 Glenbrook Beach Road
- 407 Glenbrook Beach Road
- 393A Glenbrook Beach Road
- 381-389 Glenbrook Beach Road
- 375 Glenbrook Beach Road

One-on-one sessions were conducted with adjacent property owners on an organised appointment-basis. Refer to Table 5.1 below for a list of the meeting dates. In addition, those who did not respond were further contacted via letters, emails and phone calls.

Table 5-1 Meeting dates with eight of the twelve adjacent property owners

| Address | Meeting Date/s | WSL Attendees | Method of meeting |
|----------------------|----------------|---|-----------------------------------|
| Glenbrook Beach Road | 28.04.2023 | Anshita Jerath and Helen Jansen | In person -property owner's site |
| Glenbrook Beach Road | 25.05.2023 | Anshita Jerath and Helen Jansen | In person -property owner's site |
| | 20.06.2023 | Anshita Jerath and Boffa Miskell team – Images taken for Visual Simulations | In person -property owner's site |
| | 11.07.2023 | Anshita Jerath and Helen Jansen | In person -property owner's site |
| Glenbrook Beach Road | 28.04.2023 | Anshita Jerath and Helen Jansen | In person -property owner's site |
| | 08.07.2023 | Anshita Jerath and Helen Jansen + WSL Operations Team | Site visit to Pukekohe WWTP |
| Glenbrook Beach Road | 05.05.2023 | Anshita Jerath and Helen Jansen | MS Teams |
| | 20.06.2023 | Anshita Jerath and Boffa Miskell team – images taken for Visual Simulations | In person – Property owner's site |
| Glenbrook Beach Road | 07.07.2023 | Priyan Perera, Anshita Jerath and Helen Jansen | 372 Glenbrook Beah Road site |
| Glenbrook Beach Road | 28.04.2023 | Anshita Jerath and Helen Jansen | In person – property owner's site |
| Glenbrook Beach Road | 01.06.2023 | Tanvir Bhamji and Helen Jansen | In person – property owner's site |
| | 06.06.2023 | Helen Jansen and Boffa Miskell team – images taken for Visual Simulations | In person – property owner's site |
| Glenbrook Beach Road | 01.06.2023 | Tanvir Bhamji and Helen Jansen | Pukekohe WWTP site |
| | 20.06.2023 | Anshita Jerath and Boffa Miskell team – images taken for Visual Simulations | In person – Property owner's site |

Questions and concerns were raised around topics outlined in the following Table (5.1).

Table 5-2: Summary of points from 1:1 meetings with adjacent property owners.

| Topic | Details | WSL Response |
|----------------------------------|--|--|
| Air emissions | - Queries RE: air / odour emissions Concerns around impact to property values. | Odour assessment report is being prepared for submission alongside the designation application. This will be available to public once NoR is lodged. The preliminary Design puts odour-generating processes to be located at a minimum of 200m from the property boundary and 300m from existing neighbouring residential dwellings. The WWTP will be utilising the latest biofilter technology to reduce odour. |
| Discharge consent deadline | - Queries around what happens if WSL don't give effect to the June 2026 discharge date. | - WSL is committed to achieving the consent order commitments by the June 2026 date. |
| Discharge into the harbour | Concerns that discharging into the Harbour would not comply with carbon requirements. Queries around the environmental monitoring of the harbour. | Explanations of assessment criteria. Hydrodynamic Modelling of the discharge into Manukau Harbour was prepared during the Discharge Consent |

| Topic | Details | WSL Response |
|-----------------------------|--|---|
| Public consultation | Queries around notification status of the WWTP works. Request that WSL advise the Residents and Ratepayers Association when the resource | Discharge to the Tasman Sea was ruled out during the discharge consents process due to unfeasibility-further information is available on the Watercare Website. As per the Southwest Discharge Consent decision, WSL is required to undertake monitoring 24 months prior to discharge and continue that monitoring. Discharge is to be on the outgoing tide only, as per the consent conditions. Reuse of treated wastewater in the future will enable less discharge to harbour. WSL will request Auckland Council (AC) to publicly notify the WWTP NOR/Designation application. WSL will inform the community of the NOR lodgement timeframes. |
| | consent is lodged [so that any opposition could occur]. - Traffic concerns raised on the pipeline application from Kahawai Point to existing Waiuku WWTP. Queried if the application would be publicly notified. | The conveyance pipeline has been lodged as a non- notified consent based on the assessments by specialists. AC will assess the application and make its own conclusions on notification. |
| Site selection | Queries around the selection and purchase of Site T [372 Glenbrook Beach Road] over the rest of the sites in the shortlist. Two residents felt that the community was not adequately engaged in the purchase of Site T. Query RE: cost of sites. Request for updated information. | WWTP options report with assessment criteria produced by Beca. 30+ sites were identified and shortlisted to seven with community engagement. Site B (Clarks Beach Rd) was the preferred site late 2021. Breakdown in commercial negotiations halted sale. Remaining site options were re-assessed to find the next best option (Site T). The purchase negotiations for Site T were commercially sensitive and confidential. Site T landowner was a willing seller. Property purchase was confirmed to the public once sale completed. Assessment criteria shared and explained during 1:1 meetings. |
| Traffic | Issues around road height and flooding. Queries around volume and frequency of heavy vehicles. Concerns around traffic disruption and location of access road. | WSL is to work with Auckland Transport (AT) RE: upgrading the culverts; traffic management; site access; works vehicles; ditch works. The conversations with AT are ongoing and the community will be advised of the outcomes. Vehicle movements will be approx. 7 – 10 per week once WWTP is operational (including chemical deliveries). |
| Visual amenity values | Concerns around the visual aspects of the WWTP. Queries around heights of structures and capacity to increase for population growth. Concern that the rural aspect of the area will not be retained, and that the future of the area was not considered. Requests for more mature trees at planting stage to provide for less time before they would mitigate the visual impact of the WWTP building. | Specialists at Boffa Miskell rendered 3D images depicting the current landscape; the WWTP building at 30,000PE with and without planting mitigation; and the WWTP building at 60,000PE with and without planting mitigation. Boundary planting will commence prior to the construction of the WWTP WSL sought permission from three landowners to take photos from their properties, to prepare visual simulations. The images show the views from their property with and without planting. |
| Water reuse | Queries RE: reuse technology. Potential customers for reused water (forestry). | A requirement of the discharge consent was around water reuse technology, as part of future-proofing the WWTP and ensuring less discharge to the Manukau Harbour. Potential for use on golf courses, forestry, and nonfood production farming. |
| Wildlife and wetlands | - Queries RE: stormwater pond on site and the wildlife who occupy it. | WSL currently looking at options regarding the stormwater pond located at the front of the site. Noted that it is part of the overland flow path. The pond to the |

| Topic | Details | WSL Response |
|-------|---|--|
| | Concern around retention and maintenance of wetlands. | north is proposed to be retained for the adjacent landowner's use, and planting has been proposed around the southern end of that pond to screen the WWTP buildings from the northern properties. The ecological constraints map was shared with property owners. Fast-growing exotics will be overtaken when native plantings mature and provide enough of a visual barrier. Native plantings likely to increase biodiversity and quality of wildlife habitat(s). All wastewater will be treated on site, and a conveyance pipeline will be built to carry the treated wastewater from the site to the new outfall at Clarks Beach. No wastewater discharge is proposed from the 372 Glenbrook Beach Road site Security fencing and cameras will be installed around the site to stop any trespassers attempting to undertake duck shooting on the ponds. |

These issues were also addressed in the public information sessions / meetings, after which Watercare compiled and released a flyer with commonly asked questions and their responses (see: Figure 5-1 and Appendix B). This streamlined and simplified the engagement process by ensuring that common concerns were addressed and communicated to all adjacent property owners and other stakeholders. The flyer was sent to those members of the public signed up to receive updates on the Project (approximately 580 individuals).




Figure 5:1:Page 3 of 'South-west Wastewater Treatment Plant (WWTP) answers to your questions' Flyer, sent to adjacent property owners and wider community June 2023.

Stakeholder Engagement | General Stakeholders

Other key stakeholders, community groups and the wider community were engaged with at several times during the Project. The community groups included Manukau Harbour Restoration Society, Glenbrook Residents and Ratepayers Association and Southwest WWTP Community Liaison group. Primarily, groups were kept informed through social media, email updates, the website and community letters. The main opportunity for people to provide feedback to Watercare was through drop-in Community Information Sessions, which are described in more depth below. Additionally, the feedback channel was always open through a dedicated email address that was monitored and managed by the Project team.

Website

The 'Projects around Auckland' section on Watercare's website houses specific web pages on current and proposed infrastructure projects that Watercare is involved in. The web pages designated to the SW WWTP contain an overview of the Project, maps of the local wastewater infrastructure involved in the upgrades, and a list of links to public documents, including the Mitigation Planting Plan². There are also links to other projects in the area, as well as opportunities to sign up for Project updates and to give feedback through an online survey. This page was updated on 21 June 2023 and further updated with new information on 26 July 2023, and links are offered to the public via other forms of engagement, such as during Community Information Sessions.

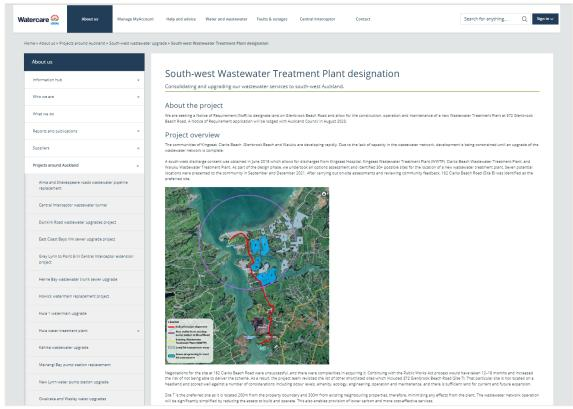


Figure 6:1:Page one of the SW WWTP webpage, hosted on Watercare's website₂.

² Watercare - South-west Wastewater Treatment Plant designation

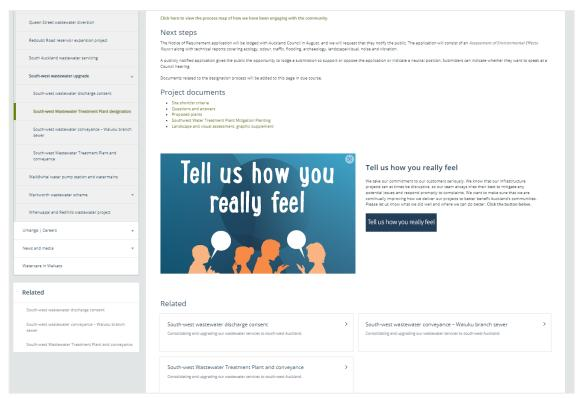


Figure 6:2: Page two of the SW WWTP webpage, hosted on Watercare's website²

Meetings and Presentations

Drop-in Community Information Sessions provided both Watercare and the local community an opportunity for open communication around the Project, throughout the engagement stage (see: Table 6.1). Members of the public, local MP Andrew Bayly and Franklin Local Board members were able to ask the Project team questions in a more informal environment.

Corflute boards were prepared for these events, which comprised of the ecology map, constraints map, indicative layout plan and options criteria. These boards were placed around the hall and were discussed individually with community members to address their questions and concerns.

Table 6-1: Meetings / Community Information Sessions

| Date | Time | Venue | Attendees (approx.) |
|------------------|-----------------|--------------------------------|---------------------|
| 4th May 2023 | 5:00pm – 7:00pm | Camp Morley, Clarks Beach | 20 |
| 11th May 2023 | 5:00pm – 7:00pm | Glenbrook Beach Community Hall | 120 |
| 14th June 2023 | 4:00pm – 8:00pm | Glenbrook Beach Community Hall | 5 |
| 28th June 2023 | 6:00pm – 8:00pm | Glenbrook Beach Community Hall | 6 |
| 1st July 2023 | 2:00pm – 4:00pm | Glenbrook Beach Community Hall | 25 |
| 17th August 2023 | 5:00pm – 7:00pm | Glenbrook Beach Community Hall | 12 |

Site Visits

Two site visits to Pukekohe WWTP on 10 June 2023 and 8 July 2023 were organised for adjoining property landowners to attend. Due to low uptake of neighbours on the second site visit, the invite was extended to other interested community members as well. Five people attended each site visit, and some of the attendees were adjacent property owners.

These site visits offered stakeholders the opportunity to witness the latest technology wastewater treatment process first-hand, whilst asking specific questions of the Watercare Team, and experiencing the surface-level effects of the plant to the local properties.




Figure 6:3: Example of flyer, delivered to local residents and emailed to stakeholder list April 2023.

Flyers

Watercare's engagement team utilised hard- and electronic versions of flyers to update the local community, primarily to notify readers about upcoming events and any updates to the lodgement timeline. These were emailed to the over 500 stakeholders who requested to be updated by email throughout the Project. They were also made available at community information sessions and open days.

Display Boards

Watercare employed display boards at meetings and community information sessions to present a large and detailed amount of information in an easily digestible way. This also helped to focus questions and save time, as meeting attendees were able to view information prior to approaching the Project team. Examples of the display boards are shown below (see: Figure 6-5, Figure 6-6).




Figure 6:4: Example of a display board shown at Community Information Sessions, April 2023




Figure 6:5: Picture of a display board set-up at a Community Information Session run by Watercare, May 2023.

Social Media

As mentioned in the community letters sent by Watercare, social media was an important engagement tool. The primary platform for communicating with local residents about upcoming meetings or community information sessions was the private Glenbrook Beach Residents Page, Glenbrook / Patumahoe Grapevine, Clarks Beach and Waiau Pa Grapevine and Waiuku Grapevine on Facebook. Because the group is limited to Glenbrook Beach area residents (Facebook users were

to submit their address to gain access to the page), engagement was targeted and specific. See below for examples of the Watercare posts on the community group.

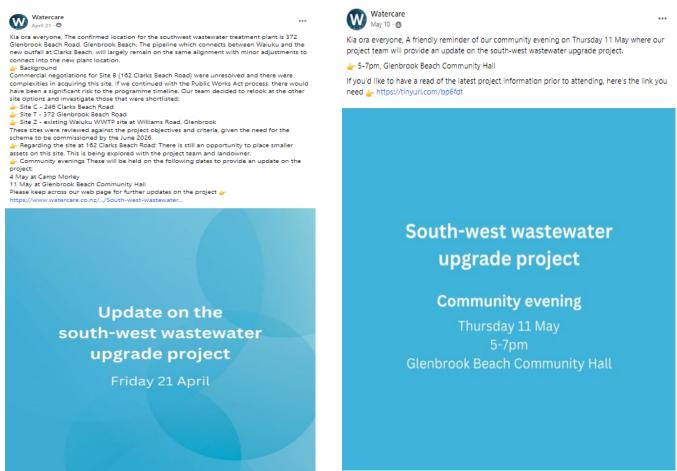


Figure 6:6 Screenshots of FB posts/events in Glenbrook Community Group

7. Conclusion

During the five months (April to August 2023) after the selection of the WWTP site, a comprehensive engagement exercise has taken place to inform and seek feedback from mana whenua, key stakeholders, and members of the community around the WWTP being proposed at 372 Glenbrook Beach Road. A plan was followed, and a record of engagement can be viewed in the Engagement Register (Appendix A). This process enabled people and organisations interested in or potentially affected by the Project the opportunity to become aware of and ask questions about the project.

The Local Board and the majority of members of the community raised concerns around the following subjects:

- Air emissions (concerns around odour discharge);
- Environmental impacts (discharge into the harbour, local wildlife, wetlands);
- Site selection (justification for the use of 372 Glenbrook Beach Road);
- Traffic management (concerns around disruptions and safety);
- Property values (concerns around negative impacts);
- Visual amenity impacts; and
- Water reuse technology.

These issues were addressed both in the community information sessions / public meetings, and in a flyer that was sent around to all members of the public who requested to be kept informed throughout the Project (see: Appendix B).

Information provided through this report is to be used in the AEE to assist the consent applications, while the responses to comments received can be viewed further in the Engagement Register (Appendix A).

Engagement will continue during and post lodgement of the NoR, and records will continue to be maintained through the Engagement Register.

Appendices

Appendix A Engagement Register

Engagement Register

| Date | Group | Activity | Messages | Attendees |
|------------|---|--|--|-----------------------------------|
| 7.03.2023 | Mana Whenua | Update Mana Whenua via phone and email of change in site | Relooking at the short list options | |
| 08.3.2023 | Franklin Local Board | Update to Local Board via email of Site change | Looking at alternative shortlisted sites | |
| 08.3.2023 | Close proximity neighbours - stie B | phone calls, emails - see neighbours consultation tab for details | update on looking at alternative shortlisted sites | |
| 10.3.2023 | Wider Glenbrook Beach Community | Email and notify of Site change | update on looking at alternative shortlisted sites | |
| 17.4.2023 | Franklin LB | advised of 372 Glenbrook Beach Rd purchase | invitation for workshop if required | |
| 18.4.2023 | Letters hand delivered to 12 adjacent property owners of 372 Glenbrook Beach Road | | | |
| 20.4.2023 | Marketo email released | | | |
| 28.04.2023 | 1:1 Meetings with Adjacent properties commenced - ongoing | | Information pack with constraints maps, site layouts provided, discussed project | |
| 04.05.2023 | Community Information Session at Clarks Beach | | | Approximately 20 people attended |
| 11.05.2023 | Community Information Session at Glenbrook Beach Community Hall | Drop in session for community to get an update on the project and site purchase and next steps | | Approximately 120 people attended |
| 05.06.2023 | Letters delivered to approximately 580 households in Glenbrook Beach Area | Drop in session for community to get an update on the project and site purchase and next steps | | |
| 09.06.2023 | Marketo email released | | | |
| 10.06.2023 | Site visit to Pukekohe WWTP No.1 | | | 5 people attended |
| 14.06.2023 | Community Information Session at Glenbrook Beach Community Hall | Provided project update to everyone who could not attend previous sessions | | 5 people attended |
| 28.06.2023 | Community Information Session at Glenbrook Beach Community Hall | Present Landscape plans, visual simulations | | 6 people attended |
| 01.07.2023 | Community Information Session at Glenbrook Beach Community Hall | Present Landscape plans, visual simulations | | 25 people attended |
| 04.07.2023 | Presentation to Franklin Local Board | Presented to the Local Board, update on the SW WWTP Scheme, lodgement timeframes | | Local Board members |
| 08.07.2023 | Site visit to Pukekohe WWTP No. 2 | | | 5 people attended |
| 17.08.2023 | Community Information Session at Glenbrook Beach Community Hall | Final Session prior to lodgement - final landscape plan, screening, visual simulations | | 10 people attended |

Adjacent Property Consultatio

| | | | | ~ | acent Property Consultation | | |
|-------------------------------|---|--|---|--|---|--|-------------------------|
| Oute | By whom | Property Address | Reason for contact | Method of meeting | Comments and notes received | WSL Response | Pukekohe WWTP invite |
| 18.04.23 | Letters hand delivered | Glenbrook Beach Road | Adjacent property letters hand delivered | | Adjacent landowner A Phone call to discuss meeting time | | |
| 28.4.23 | Helen Januen Arabita Jerath | Glentrook Bleach Road | Close groundly registers 1.1 meeting | face to face | Man counts could along the revenige. Chicking Counting grade and Count Section phase bron the WMTD Chicking Counting grade and Counting Counting phase bron the WMTD - Traffic - core marks to General Association phase bron the WMTD - Traffic - core marks to General Association phase bron the Counting Coun | Response ducing the mediage of the control of the c | ¥ |
| 18.04.23 | Letters hand delivered | Glenbrook Bleach Road | Adjacent property letters hand delivered | | Adjust throwner a | | |
| 28.4.22 | designation Helden Jamen Anshita Jerath | Gleebrook Seach Road | Close proximity reighbour 1:1 meeting | face to face | Make conserve valued during the menting — Ordion and property used of the landscores sizes — it was in classed with the landscore sizes — it was in classed of the they don't want to see the WWIP — Total C. — Coperted why Clarks Beach, title was not selected | Assporate shading the menting: An close greening as set all the located 200th from the property boundary and 200th from existing residential develope, Additionally, process and the situated between the control of the effect of | ٧ |
| 28.4.22 | Helen Januen Anshita Jerath | Glerbrock Beach Road | Date can investigate adjustment or World — property search was not for clear and control in the first and of all manuscript search was not forced in the first and of the control Landoners for camera waver through neighbours and requested in meeting. | face to face | Collection (1997) Annual Collection (1997) Ann | Features: The distriction process and desember of charin's are applicated. **Lighted and charing from Charin Seat the time Developed Seat. **Lighted from Charing Seat Charin Seat. **Lighted from Charing Seat. **Lighted Seat | Y |
| 4.5.23 | Helen Jansen Anshita Jerath | Torkar Rd Clarks Reach | Request for information and meeting in person | face to face | Meetine with Lendowser D Questions from the landowser: - Factionals for mostly from Clark like ach use to Glenbrook Bleach and the process that was followed - Hydrodynamic modelling progress | Persponse: - Euglination provided on process followed for site selection and the nationals for moving sites: - Adversed to Wilsterna Environmental Care team for the update on Hydrodynamic model | |
| 18.04.23 5.5.23 | Letters hand delivered Helen Jansen Anshita Jerath Jacob Whitford | Glenbrock Beach Road Glenbrock Beach Road | Adjacent property intern hand delivered Close proximity neighbour 1.1 meeting | Teams Meeting | Additional indexposes: Main concerns shall during the meeting: - Canage to the hallow pageons of a NWTP - Salacking of the size for the pageons of a NWTP - Analyzing the presence of pagey productive land - Resource Commett groups - | Empower The side selection process was explained including the orbinia Discharge connect was explained including the orbinia Discharge connect was explained and the options for discharge were As was abouth of the discharge connect is register at due or an only eithorize on an explaine (side and this WELL is expected to alreve a higher earlier discharge draw and extremely being discharge and and extremely and affects of the discharge connect in service and and affect of clinical states of the discharge and and an explained affect of clinicals intigation convergence pipeline. | Y |
| 15.6.23 20.6.23 | Helen Jansen Anshita Jerath Boffa Miskell Team | Glenbrook Beach Road Glenbrook Beach Road | invited for photos to be taken for 3D imagery Site visit to take photos for 3D Visual Sins | On site | Met the landowner and discussed the best locations to take photos from the size. It was acknowledged that the dwelling is located at the back of the driveway and large trees screen the feature WWTP size. | The proposed WMTP six is not visible due to the distance and existing screen planting. The photos taken for the visuals showed only the driveway and existing planting and the 3D visuals did not proceed. | |
| 18.04.23 | Letters hand delivered | Glenbrook Beach Road | Adjacent property letters hand delivered | | | | |
| 12.5.23 18.5.23 19.5.23 | Helen Jansen | Glenbrook Beach Road | Tried making contact with landowner through phone call, text message and posted another letter. | | по пекропие | | |
| 19.5.23 | Helen Jansen | Glenbrook Beach Road Glenbrook Beach Road | Left message to ring him back as ready to meet. | Phone conversation | Phone conversation: - Landowner requested to know the topic of conversation WSL wanted to have with him. - Main concerns on location of the WWTP on site - Requested comparation for the loss of property value - confirmed will discuss with real extate agent. | | |
| 03.7.23 | Priyan Perera Helen Jansen Anshita Jerath Priyan Perera | Glenbrook Beach Road Glenbrook Beach Road | Texted inviting him to get photos taken from his property for 20 Visuals Rang landowner for meeting Close proximity neighbour 1:1 meeting | Phone conversation Face to Face - met at 372 Glenbrook Beach Road site | Meeting scheduled - Planting plan and SW project to be discussed Main concerns raised during meeting. - The SW WWTP project and rationals for size selection. - Planting and screening of the WWTP from the landowners properly. - The Indicaser required during increasing, however did not want any | Persponse: The Designation process was explained and confirmed we need to lodge to Auckland Council and go through the process. Participe proposed around landowners properly boundary to screen the | |
| | | | | | ** ** The backware requested visual irreneing, however did not want any photos taken from property Adjacent Landowner G | WWTP | |
| 18.04.23 | Letters hand delivered | Glenbrook Beach Road | Adjacent property letters hand delivered | | | *Prior to the 1:1 meeting, we met the landowners at the 11th May Community information Session | Y |
| 25.05.23 | Helen Januen Arabita Jerath | Glerbrook Brach Road | Close greatestly neighbour 1.1 meeting | Face to Face | Note to common valued design by merging. Will Will yam point designed by the low consistion. Choscased file in temporary pergic sale globe by dispressed. Choscased file in temporary pergic sale globe by dispressed. Choscased file sales of the sales file to the behaviour paragraph. Chosc from the Will Paragraph. Choscased file sales of the sales of | Amongone. The companies are self-and by the count of the provided with the fact and open of decreases. The companies project has been larged with Auctioned Counted and the appropriate Scannel with the section and an other self-and counted and the counter and the self-and counted and the counter and the self-and counter and the self-and counter and the self-and counter and c | |
| 15.6.23 20.06.23 | Helen Jansen | Glenbrook Beach Road | invite for photos to be taken for 3D imagery Site visit to take photos for 3D Visual Sims | Face to Face | | | |
| 11.07.23 | Anshita Jerath Bedfa Mikell Taam Helen Jansen Anshita Jerath | Mass Glerbrock Essch Rasd Glerbrock Essch Rasd | The control of the second | Face to Face | "The specialism state places from the locations could need the see "The specialism see a president age of the state of the specialism see a president age of the state of the specialism see a specialism see a special see that a president see a specialism see a special see that a president see a special see a special seed of the 1-th analysis gradual particle seed on a president seed on the 1-th analysis gradual seed on the special seed of the 1-th analysis gradual seed on the special seed of the 1-th analysis seed on the special seed of the state 1-th analysis seed on the special seed of the state 1-th analysis seed on the special seed of the state 1-th analysis seed on the special seed of the state 1-th analysis seed on the special seed of the special seed 1-th analysis seed on the special seed of the special seed 1-th analysis seed on the special seed of the special seed 1-th analysis seed on the special seed 1-th analysis seed on the special seed 1-th analysis seed to the special seed 1-th analysis seed 1-th | Temperate The result insulations were shared with the Indiscence and discussed Fine that insulations were shared with the Indiscence and discussed Finetic plan insulation planes placed on the sense the visual effects. These apparential for the cubest to be upgraded during the conveyance professing—were will discuss with AZ | |
| | | | Į. | | Adjacent Landowner H | | |
| 18.04.23 | Letters hand delivered | Glenbrook Beach Road | Adjacent property letters hand delivered | A delega territoria | | | |
| | Tanvir Shamji | | after the Pularkohe WWTP visit | | Provided overview of SW WWTP Discussed Designation process Odour buffer | Ocious generating assets will be 200m set back from properly boundary and 30m from existing residential properties Requested access to list for photos - for visual simulations. *Landowner allowed access to the for ghotos. | |
| 15.6.23 20.06.23 | Helen Jansen Anshita Jerath Soffa Miskell team | Gleebrock Beach Road Gleebrock Beach Road | lavite for photos so be taken for 20 imagery Site visit to take photos for 30 Visual Sires | Face to Face | See visit Photos were taken from two different locations on site and these were Photos were taken from two different locations on site and these were "the Landowners property in higher than the WRTP Atte and views are cross the site to the sealury. Landowners proposed on the southern and of the proofs to avoid foliciting the Landowners views. | | |
| 07.07.23 28.07.23 | Helen Jansen Anshita Jerath | Glenbrook Beach Road Glenbrook Beach Road | 20 Visuals delivered to owner Discuss the Landscaping pilos | Phone conversation | Discussion: - Landowner confirmed he has no issues and is happy with the proposed planting parties; - Commented that the ponds and holding tanks are not very visible after the planting is undertaken | | |
| 18.04.23 | Letters hand | Glenbrook Beach Road | Adjacent property letters hand delivered | | Adjacent Landowneri | | |
| 30.5.23 1.6.23 | delivered Helen Jansen Helen Jansen Tanvir Shamji | Glenbrook Beach Road Glenbrook Beach Road | Close processity neighbour 1:1 meeting Oppositions for photographer visit reperforg 30 modeling for photographer visit reperforg 30 modeling | Phone convenation face to face | data concern raised during the meeting. Observation parent include, writing that meeting includes the property of the control parent include, writing the control parent includes and planning datase buffer, before includes and the planning datase buffer. The control parent includes a property and data or an area to the WRITT - quantitation and planning datasets are seen the WRITT- quantitation and planning datasets. Lincolarate includes an area of parent datasets of the writing of the control parent datasets. Lincolarate incommend data of property value - does not want any change in season caulty. | Regions: A second of the seco | |
| 7.07.23 | Helen Jansen | Glenbrook Bleach Road | 3D visuals emailed to owner | | **Zeffs Miskel team went to the property and took pictures for the visual simulations. Pictures were taken from three view points. One viewpoint was developed and shared with the landowner. | | |
| 20.07.23 | Anshita Jerath | Glenbrook Beach Road | Called landowner for discussion on Planting plan and | Phone conversation | Necessary | Response: | |
| | | | Called landowner for discussion on Planting plan and visual simulation | - Control of the Cont | Audioacer Turkfamore? - Audioacer Turkfamore (St. bile is tower than his existing - Stacesset the planting proposed and the growth period to mach a sufficient height for coreoling - Segmented a famor along the boundary to screen the WWTP and to avoid overticking - Adjusted turkfamore? | Assportion. They proceed will be undertaken prior to construction of the WWTP-a planting strategy will be provided with the MoSt brigament documents. | |
| 18.04.23 | Letters hand delivered Helen Jansen | Glenbrook Beach Road Glenbrook Beach Road | Adjacent property letters hand delivered emailed landowner for a 1:1 meeting | Email | No response | *This property was one of the short listed sites | $\vdash \exists$ |
| 26.06.23 | | Glenbrook Breach Road | Email from Landowner to answer few questions on the | Email | Email from the landowner: | This proposity was one of the short bland shore. "Charge the Office's assertment phase, we discussed the project with the properly masker." "The manager informed or during the Community information sension that he is the property manager and provided landsweren details - as we did not get a response to the initial hand delivered letter. | |
| 26.06.23 | | Charleson - | project | | - The landowner had guestions around the Designation process and if the Application will be lodged to Auction Council - Queries around land use consents if water permits are required - Public notification of the Designation and or consent | | |
| 27.06.23 | ~osnica Jerath | weennook Beach Road Glenbrook Beach Road | Email response from WSL to address the questions, sequested a meeting Email acknowledgement from landowner and | Email | Response from WLE: - We confirmed the Designation application will be publicly notified and all neglocal consents will be sought at a later date. - Ne water permits are required as part of our Designation application - Meeting in person was proposed. - Meeting in person was proposed and they confirmed they are unable to a stand that Community Information was long to a stand that Community Information was long. | | |
| 20.07.23 | Anshita Jerath | Glenbrook Beach Road | Email acknowledgement from landowner and confirmation that they are unable to meet Emailed landowner for a meeting or catch up to discuss the project. | Email | nor to one question must be associated and they considered using an example of the state of the Community information establish to attend the Community information established to a state of the Community information of the state of the sta | | |
| 18.04.23 | Letters hand delivered Letters hand | Gleebrook Beach Road Gleebrook Beach Road | Attended the 11th May Community Info Session - no response to meeting 1:1 No response to letter | OH | ner adlacent arceerts neliablesur No response to date finors the landowner No response to date finors the landowner | | |
| 18.04.23 | Letters hand delivered | Gleebrook Beach Road | No response to letter | | No response to date from the landowner | | |
| 18.04.23 | delivered Letters hand | Glenbrook Beach Road | No response to letter No response to letter | | No response to date from the landowner | | |

Ngati te ata

| Date | Attendee | Conversation type | Topic | Actions | Follow up |
|------------------|---|---------------------------------|--|---|--|
| 14.07.2022 | Roimata | Phone | Inform Site B selected Site | Email documents | |
| 15.07.2022 | Roimata | Email | Email Site B preferred site and assessments etc | | |
| 03.10.22 | Roimata / Haydee | Phone | Haydee emailed Roimata - starting Designation work, technology | CVA to be prepared and site visit to be held | |
| 31.10.22 | Roimata/Haydee/ Anshita/ Brian | Site visit to Site B | Site visit and walkover - Roimata provided background to the site/area - and noted that Site B is not a preferred site (worst site) | | Follow up site visit to be organized for Ngati Te Ata |
| 09.11.2022 | Roimata / Karl Flavell | Site visit to Site B | Ngati Te Ata went for a site visit to Clarks Beach | | |
| 10.11.2022 | Roimata | Email to WSL | Roimata has requested Assessment report for Site B, Operations Management Plan, CVA information | Assessment criteria provided, no OMP for the site | |
| 16.11.2022 | Riikii, Priyan, Otene, Anshita | Meeting at Waiuku Café | Discussed odour buffer, Site B vs Site C, significance of area / waterways protection, waka got confiscated, meaningful conversations | | |
| 23.12.2022 | Roimata | Phone Call | Roimata confirmed that Site B is not preferred from a Cultural Perspective and suggested we relook at the other short-listed sites | | Follow up in the new year with site update |
| Site B to Site T | | | | | |
| 03.03.2023 | Roimata | Phone Call | Spoke to Roimata re looking at short list options for new site | | |
| 07.03.2023 | Roimata | Email to WSL | Email that Site B is not being pursued, re looking at options | | |
| 06.04.2023 | Roimata, Otene, Haydee, Antoine, Anshita | Teams Meeting/ Email follow up | Inform Site T is the new site for WWTP, outline reasons and provide maps - second half of meeting was discussions on Technology | Response to be provided on costs between the Options | |
| 15.04.2023 | Roimata response | Email to WSL | Information on costs requested and reasons for not pursuing site Z (existing Waiuku WWTP) | Cost bar chart for short list sites to be provided | |
| 25-26.04.2023 | Karl Flavell | Email to WSL | Email requesting information on Site T including technical assessments and archaeologist information. Confirmed CVA to be provided for this project. | · | |
| 03.05.2023 | Roimata, Karl | Email to Roi & Karl in response | Sent update on Reason for not going to Z, options report + addendum and appendices sent | | |
| 23.05.2023 | Roimata | Phone conversation with Roimata | Ask Roi for an update - he has queries around carbon and operation cost difference between sites Z & T, would like further information on that and the Technology questions | | Meeting organized on 25.05.23 as per his availability to go over his queries |
| 25.05.2023 | Roimata, Haydee, Anshita, Otene | Teams meeting | Discuss with Roi the 3 Southwest Projects, he requires further info on costs and carbon number. Al explained carbon numbers in Options Assessment Report, Geotech discussions, prepare CVA | | |
| 08.06.2023 | Anshita, Roimata | Email meeting minutes to Roi | Emailed minutes and asked confirmation on CVA | | |
| 14.06.2023 | Riikii, Priyan, Otene, Tanvir | Meeting with Rikii at Cafe | Discuss SW Discharge Consent, Designation project | | |
| 29.06.2023 | Roimata, Anshita | Email | Requested information on costs / numbers difference between sites Z and T | | |

Ngati Tamaoho

| | 1 | 1 | r | T. | |
|------------------|---|--------------------------------------|---|---|---|
| Date | Attendee | | Topic | Actions | Follow up |
| 14-Jul-22 | Lucie, Edith, Anshita and | MS teams | Inform Site Selection and rationale | Send info on site B | Ngati Tamaoho to prepare CVA |
| 25-Jul-22 | Lucie, Edith, Anshita and Haydee | Ms Teams | Site B Selected, layout options, CVA to commence | Site visit to be organized, concept design plans to be shared | 6-8 weeks to prepare CVA |
| 5-Oct-22 | Edith, Lucie, Anshita, Haydee | Ms teams | Designation Kick off, timeframes, programme | Send list of project breakdown, PO and engagement register | |
| 25-Nov-22 | Lucie, Anshita | Ms Teams | Update on Designation and conveyance (phase 1A) | Queries about support from lwi, wetland/ mitigation planting, connections gueries | Response on connections and capacity at WWTP to be provided |
| | | | | | emailed Lucie response to her queries 29/11/22 |
| 21-Dec-22 | Lucie, Anshita and Haydee | Ms Teams | Update on Designation - layout plans shown, Geotech investigations required for Taihiki river crossing pipe | | Email Ngati Tamaoho summary of each breakdown and timeframes, send plans for CVA |
| Site B to Site T | | | | | |
| 7-Mar-23 | Lucie, Edith and Anshita | Email | Update on Site B - land acquisition delays, re look at Options | | |
| 28-Mar-23 | Lucie, Beau, Anshita | Ms Teams Meeting | Update on Site T procurement | Lucie informed they want to provide another CVA, archaeologist to go for site visit | emailed for tentative 27/04/2023 site visit to the 372 Glenbrook Beach Road site |
| 30-Mar-23 | Lucie, Edith, Beau and Anshita | Email | Update on Short list site | Emailed constraints map and update on the short list sites for WWTP | |
| 27-Apr-23 | Beau, Dennis, Anshita, Mat (Archaeologist) | Site visit to 372 Glenbrook Beach | Walk around site with Archaeologist | Archaeology report to be provided to Ngati Tamaoho | |
| 10-May-23 | Lucie, Beau, Edith | Email | Emailed Ngati Tamaoho for meeting - provide with an update on the projects | | |
| 13-Jun-23 | Lucie | Teams Meeting | Discuss SW Phase 2 - options for Taihiki Crossing | | |
| 27-Jun-23 | Beau, Lucie, Edith, Anshita | Email | Archaeology Report | Archaeology report was sent to representatives of Ngati Tamaoho - no response received | |

Te Akitai Waiohua

| Date | Attendee | Conversation type | Topic | Actions |
|------------|----------------|--|-----------------------------------|-----------------------|
| 5/07/2023 | Jeff Lee, | Site visit to 372 Glenbrook Beach Road | | |
| | Anshita Jerath | | | |
| 10/07/2023 | Jeff Lee | Emailed information on the Southwest project to Te Akitai Waiohua Kaitiaki | Designation project and Southwest | Follow up on feedback |
| | | representative | Scheme | |

Appendix B Letters and Flyers Released to the Public

From: AJerath (Anshita)
To: Roimata Minhinnick

 Cc:
 RWaiwai (Richie); HAllan (Haydee)

 Subject:
 Southwest WWTP - Designation Project

 Date:
 Tuesday, 7 March 2023 6:05:00 pm

Kia ora Roimata.

Thank you for your time on the phone last week. As per our discussion, I wanted to provide you with an update on the Southwest Designation Project.

As you are aware, we carried out an Options Assessment last year to determine the most suitable site for a new Southwest WWTP. The report concluded that 162 Clarks Beach Road Site (Site B) meets the project criteria and objectives and is the most suitable site for a new WWTP. The project team concurred with the Options Assessment and progressed with the land acquisition for the site. We undertook onsite assessments and issued a s18 PWA notice to the landowner for land acquisition of the full site. The commercial negotiations for the site (162 Clarks Beach Road) have not been resolved and there are complexities in acquiring this site. If we continue with the Public Works Act process there will be a significant risk to not be able to complete the scheme by our June 2026 date.

Accordingly we have decided to relook at our options and investigate our other shortlisted sites for a new WWTP. We are currently working through these assessments. I will provide you with further information as we progress.

In regards to your query around technology, I have had a discussion with Haydee and she is in a better position to provide you with the information you require.

As always, happy to discuss if you have any questions.

Nga mihi,

Anshita Jerath | Resource Consent Planner

Watercare Services Limited Mobile: +64 21 581 707

Customer service line: +64 9 442 2222

Postal address: Private Bag 92521, Victoria St West, Auckland 1142, New Zealand **Physical address:** 73 Remuera Road, Remuera, Auckland 1050, New Zealand

From: AJerath (Anshita)

To:Ngāti Tamaoho - Lucie; Edith TuhimataSubject:Southwest WWTP - Designation ProjectDate:Tuesday, 7 March 2023 6:07:00 pm

Kia ora Lucie/Edith,

Thank you for your time on the phone today Lucie. As per our discussion, I wanted to provide you with an update on the Southwest Designation Project.

As you are aware, we carried out an Options Assessment last year to determine the most suitable site for a new Southwest WWTP. The report concluded that 162 Clarks Beach Road Site (Site B) meets the project criteria and objectives and is the most suitable site for a new WWTP. The project team concurred with the Options Assessment and progressed with the land acquisition for the site. We undertook onsite assessments and issued a s18 PWA notice to the landowner for land acquisition of the full site. The commercial negotiations for the site (162 Clarks Beach Road) have not been resolved and there are complexities in acquiring this site. If we continue with the Public Works Act process there will be a significant risk to not be able to complete the scheme by our June 2026 date.

Accordingly we have decided to relook at our options and investigate our other shortlisted sites for a new WWTP. We are currently working through these assessments. I will provide you with further information as we progress.

I understand that Ben may have commenced the CVA for this project. Can you please confirm where the report is at and if we can pause this work for now? Once we have a clearer idea for location, we can restart the CVA report.

As always, happy to discuss if you have any questions.

Nga mihi,

Anshita Jerath | Resource Consent Planner

Watercare Services Limited Mobile: +64 21 581 707

Customer service line: +64 9 442 2222

Postal address: Private Bag 92521, Victoria St West, Auckland 1142, New Zealand **Physical address:** 73 Remuera Road, Remuera, Auckland 1050, New Zealand

From: Southwest Southwest Southwest

Subject: Watercare update. Southwest Wastewater Treatment Plant

Date: Wednesday, 8 March 2023 1:40:53 pm

Kia ora

After having a conversation with you at the end of last year, Watercare would like to provide you with an update on the Southwest Wastewater Treatment Plant Project.

As you are aware, we carried out an Options Assessment last year to determine the most suitable site for a new Southwest WWTP. The report concluded that 162 Clarks Beach Road Site (Site B) meets the project criteria and objectives and is the most suitable site for a new WWTP.

The project team concurred with the Options Assessment and progressed with the land acquisition and assessments for the full site.

The commercial negotiations for the site (162 Clarks Beach Road) have not been resolved and there are complexities in acquiring this site. If we continue with the process for this site, there will be a significant risk to our timeline.

Accordingly, we have decided to relook at our options and investigate our other shortlisted sites for a new WWTP. We are currently working through these assessments.

We will provide you with further information as we progress.

As always, happy to discuss if you have any questions.

Ngā mihi nui

Helen Jansen

Stakeholder Liaison Advisor Hours – 7am-3.30pm WFH – Tuesday / Friday

Watercare Services Limited Mobile: +64 21 855 162

Postal address: Private Bag 92 521, Wellesley Street, Auckland 1141, New Zealand **Physical address:** 73 Remuera Road, Remuera, Auckland 1050, New Zealand



From: Southwest
To: Southwest

Subject: South-West Wastewater Servicing Project - UPDATE - March 2023

Date: Friday, 10 March 2023 3:38:03 pm

Attachments: image001.pnq image003.pnq

Dear resident

South-West Wastewater Servicing Project - UPDATE

We would like to update you on the South-West Wastewater Servicing Project.

As you are aware, we carried out an Options Assessment last year to determine the most suitable site for a new Southwest WWTP. The report concluded that 162 Clarks Beach Road (Site B) met the project criteria and objectives and is the most suitable site for a new WWTP.

We informed you of this decision in July 2022.

The project team concurred with the Options Assessment and progressed with the land acquisition and assessments for the full site.

The commercial negotiations for the site (162 Clarks Beach Road) have not been resolved and there are unforeseen complexities in acquiring this site. If we continue with the process for this site, there will be a significant risk to our timeline.

Accordingly, we have decided to relook at our options and investigate our other shortlisted sites for a new WWTP. We are currently working through these assessments.

As we progress, we will continue to keep you advised and updated.

If you have any questions or queries, please contact us at southwest@water.co.nz

Ngā mihi nui

Strategy & Planning team Watercare Services Limited

Watercare Services Limited

Postal address: Private Bag 92 521, Wellesley Street, Auckland 1141, New Zealand Physical address: 73 Remuera Road, Remuera, Auckland 1050, New Zealand Website: www.watercare.co.nz





Watercare Services Limited

73 Remuera Road, Remuera, Auckland 1050, New Zealand

Private Bag 92521, Victoria Street West, Auckland 1142, New Zealand

Telephone +64 9 442 2222

www.watercare.co.nz

Dear neighbour

13 April 2023

The communities of Kingseat, Clarks Beach, Glenbrook Beach and Waiuku area are developing rapidly, including two partially developed special housing areas. However, due to the lack of capacity in the wastewater network, further development is being constrained until an upgrade is completed.

A new Southwest discharge consent was obtained in June 2018. This consent combines discharges from Glenbrook Beach, Kingseat wastewater treatment plant, Clarks Beach wastewater treatment plant and Waiuku wastewater treatment plant. The discharge consent has a lapse date of 27 June 2026. Therefore, the new wastewater treatment plant needs to be constructed and commissioned by this date.

During 2021, Watercare undertook an options assessment and identified 30+ possible sites for the location of a new wastewater treatment plant (WWTP). These were then shortlisted to seven potential locations which were presented to the community in September and December 2021.

After carrying out on-site assessments and receiving community feedback, Site B, 162 Clarks Beach Road was identified as the preferred site. Purchase negotiations commenced in October 2022.

After several months of negotiations Watercare was unable to achieve a mutually agreeable resolution with this landowner and we became increasingly concerned about achieving the project timeline regarding the consent deadline. Accordingly, we decided to relook at our options and investigate whether another short-listed site is suitable for the new WWTP.

After investigating the other short-listed sites, Site T at 372 Glenbrook Beach Road aligned the most with our project objectives and criteria. Accordingly, we would like to update and inform you that Watercare has recently purchased the 56 hectares site at 372 Glenbrook Beach Road to build a new WWTP.

Although the location for the WWTP will change from what we have previously discussed with the community, the pipeline which connects between Waiuku and the new outfall at Clarks Beach, will largely remain on the same alignment with minor adjustments to connect into the new Wastewater treatment plant location.

We appreciate this information may be a surprise due to the complete change of land use from food production, however, rest assured we have taken your close proximity to the site into consideration.

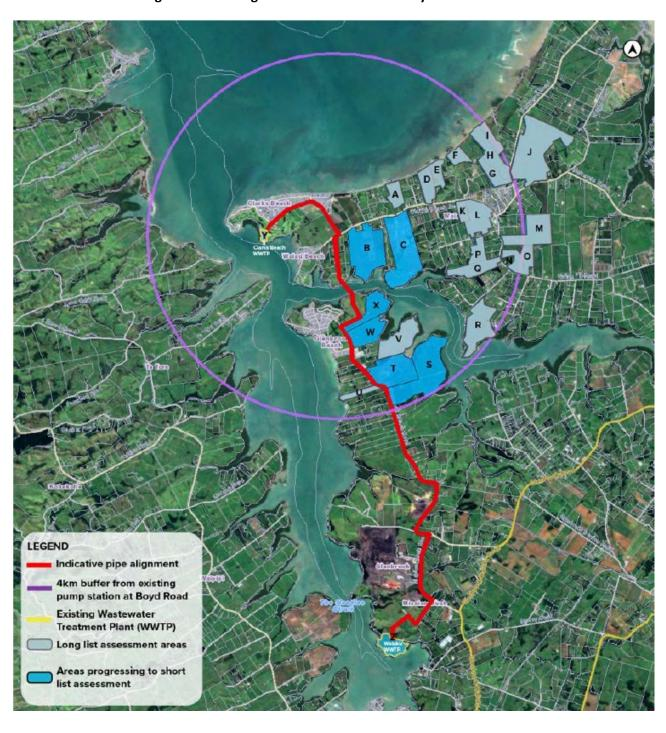
The WWTP will be surrounded by a 200 meter odour buffer zone from the property boundary and 300 metres from the existing residential dwellings, which means that we are unable to build any part of the plant which may produce odour, within this area. .

There is potential that in the future some of this land may be reinstated for food production however, we are unable to confirm that at this stage.

We will also consider the visual impact with the potential of boundary plantings.

We would like to visit with you to discuss how we can best work with you, answer your questions or concerns and keep you advised of our progress.

Please contact me to organise a meeting at a time which best suits you.



Key Benefits

- Provide a long-term sustainable solution to a growing Southwest Franklin area.
- Provide the best practical option for the treatment of wastewater and a disposal method that balances a number of objectives, is affordable and protects our communities.
- Provides the best medium and long-term wastewater servicing solution for the Clarks Beach,
 Glenbrook Beach, Kingseat and Waiuku communities
- Achieve the positive environmental and community outcomes expected of the Southwest Discharge Consent
- Minimise effects from the WWTP within the site with a large buffer zone
- Provide low carbon and cost-efficient services
- Minimise the operational complexity associated with the conveyance network, reduce the septicity and associated odour, and reduce health and safety risks.

Ngā mihi nui

Helen Jansen


Stakeholder Liaison Advisor Hours – 7am-3.30pm WFH – Tuesday / Friday

Watercare Services Limited Mobile: +64 21 855 162

Postal address: Private Bag 92 521, Wellesley Street, Auckland 1141, New Zealand **Physical address:** 73 Remuera Road, Remuera, Auckland 1050, New Zealand



On 21/04/2023 15:55 NZST Watercare Services Ltd <stakeholder@mail.water.co.nz> wrote:



| shortlisted sites map.jpg | |
|---------------------------|--|
| | |
| | |
| | |
| | |
| | |
| | |
| | |
| | |
| | |
| | |
| | |
| | |
| | |
| | |
| | |
| | |
| | |
| | |
| | |
| | |
| | |
| | |
| | |
| | |
| | |
| | |
| | |
| | |
| | |
| | |
| | |

Kia ora

South-west Wastewater Servicing Scheme

As we previously advised, the commercial negotiations for Site B (162 Clarks Beach Road) were unresolved and there were complexities in acquiring the site. If we continued with the Public Works Act process, there would have been a significant risk to the programme timeline.

Accordingly, Watercare decided to relook at the options and investigate the other shortlisted sites for a new SW WWTP. Taking into consideration the level of interest and community response about this project, we revisited the other initially shortlisted sites.

- Site C 246 Clarks Beach Road
- Site T 372 Glenbrook Beach Road and
- Site Z existing Waiuku WWTP site at Williams Road, Glenbrook.

These sites were reviewed against the project objectives and criteria again, given the need for the scheme to be commissioned by the June 2026 date.

We would like to update and inform you that although Watercare will not be acquiring the initially proposed site at 162 Clarks Beach Road for the SW WWTP, there is still an opportunity to place smaller assets on the site. This is being explored with the project team and landowner.

The location of the SW WWTP is to be Site T, 372 Glenbrook Beach Road, Glenbrook Beach.

Although the location for the SW WWTP will change, the pipeline which connects

between Waiuku and the new outfall at Clarks Beach, will largely remain on the same alignment with minor adjustments to connect into the new plant location.

Key Benefits

- Provide a long-term sustainable solution to a growing Southwest Franklin area.
- Provide the best practical option for the treatment of wastewater and a disposal method that balances a number of objectives, is affordable and protects our communities.
- Provides the best medium and long-term wastewater servicing solution for the Clarks Beach, Glenbrook Beach, Kingseat and Waiuku communities
- Achieve the positive environmental and community outcomes expected of the Southwest Discharge Consent
- Minimise the operational complexity associated with the conveyance network, reduce the septicity and associated odour, and reduce health and safety risks.
- Minimise effects from the WWTP within the site with a large buffer zone
- Provide low carbon and cost-efficient services

Community Information Evenings

Community drop-in evenings will be held between 5pm and 7pm,

- · 4 May at Camp Morley, Clarks Beach and
- 11 May at Glenbrook Beach Community Hall, Glenbrook

to provide both communities with more of an update on the South-west Wastewater Servicing Scheme.

There will be no presentations however info boards will be on display and our subject matter experts will be available to answer your questions.

Any questions?

Please email us on Southwest@water.co.nz

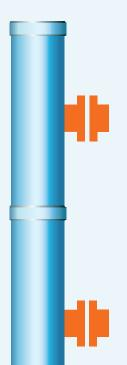




Regards,

PLEASE NOTE: The information contained in this email message and any attached files may be confidential and subject to privilege. If you are not the intended recipient you are notified that any use, disclosure or copying of this email is unauthorised. if you have received this email in error please notify us immediately by reply email and delete the original. Thank you

South-west Wastewater Treatment Plant Community information evening



Watercare would like to discuss the confirmed location of the South-west Wastewater Treatment Plant

When:

Between 5.00pm and 7.00pm Thursday, 4 May 2023

Where:

Camp Morley 171 Clarks Beach Road, Clarks Beach



From: Southwest
To: Southwest

Subject: Watercare. SW WWTP. Clarks Beach community info session

Date: Friday, 5 May 2023 1:21:23 pm

Kia Ora

It was lovely to meet you at the community info session at Camp Morley last evening.

I hope you received answers to your queries and found it useful to be able to speak with the team.

I welcome any further queries or comments you may have, please use this email address for a prompt response.

As a reminder, we have another community info session at Glenbrook Beach Community Hall next Thursday 11 May, 5-7pm where we will talking a little more in depth about the wastewater treatment plant, the conveyance pipeline and the Glenbrook watermain replacement project. You are welcome to also attend this if you wish.

Ngā mihi nui

Helen Jansen

Stakeholder Liaison Advisor Hours – 7am-3.30pm WFH – Tuesday / Friday

Watercare Services Limited Mobile: +64 21 855 162

Postal address: Private Bag 92 521, Wellesley Street, Auckland 1141, New Zealand **Physical address:** 73 Remuera Road, Remuera, Auckland 1050, New Zealand

Website: www.watercare.co.nz



South-west Wastewater Treatment Plant Community information evening



Watercare would like to discuss the confirmed location of the South-west Wastewater Treatment Plant

When:

Between 5.00pm and 7.00pm Thursday, 11 May 2023

Where:

Glenbrook Beach Community Hall Glenbrook Beach Boat Ramp Reserve 35 McLarin Road, Glenbrook





Watercare Services Limited

73 Remuera Road, Remuera, Auckland 1050, New Zealand Private Bag 92521, Victoria Street West,

Auckland 1142, New Zealand

Telephone +64 9 442 2222

www.watercare.co.nz

Dear neighbour

19 May 2023

We left a letter in your mailbox on 18 April inviting you to make contact. We would like to have a personal conversation regarding our recent purchase of the neighbouring land at 372 Glenbrook Beach Road, for the purpose of a wastewater treatment plant.

We note that you have not yet contacted us and would like to encourage you to take this opportunity to speak with us personally – at a place of your choosing which may be your own property – so that we can discuss how we can best work with you, answer your questions or concerns and keep you advised on our progress.

On 11 May we had a community event at the Glenbrook Community Hall to advise the wider community about our plans however our records indicate you may not have attended this event. We are planning to hold more events to engage with the community so maybe one of these may be more convenient.

We have been advised that several community members do not use Facebook, which is our main method of advising people of upcoming events, so we will also be personally emailing invites. As we do not have your contact details, we are unable to make contact you via this method. Please provide your email if you would like to receive project updates.

We look forward to hearing from you at one of the below contacts.

Ngā mihi nui

Helen Jansen

Stakeholder Liaison Advisor

Helen.jansen@water.co.nz or SouthWest@water.co.nz

Watercare Services Limited Mobile: +64 21 855 162

Postal address: Private Bag 92 521, Wellesley Street, Auckland 1141, New Zealand **Physical address:** 73 Remuera Road, Remuera, Auckland 1050, New Zealand

Website: www.watercare.co.nz

From: Southwest To: Southwest

Subject: Exclusive Pukekohe WWTP Site Visit Invite Date: Tuesday, 30 May 2023 4:26:52 pm

Dear neighbour

After two highly successful community information events on 4 and 11 May, we understand there is some curiosity as to how a wastewater treatment plant operates, what it looks like and how any potential odour is managed.

We would therefore like to invite you to an exclusive site visit of the Pukekohe Wastewater Treatment Plant at Parker Lane, Buckland on Saturday 10 June 10-11am.

Due to health and safety best practice, it is recommended that children under 10 not attend please.

Please wear warm clothes and flat, covered shoes.

This is open to only a limited numbers so please RSVP with numbers to attend to southwest@water.co.nz by 6 June.

Ngā mihi nui

Helen Jansen

Stakeholder Liaison Advisor
Hours – 7am-3.30pm WFH – Tuesday / Friday

Watercare Services Limited Mobile: +64 21 855 162

Postal address: Private Bag 92 521, Wellesley Street, Auckland 1141, New Zealand **Physical address:** 73 Remuera Road, Remuera, Auckland 1050, New Zealand

Website: www.watercare.co.nz





Watercare Services Limited

73 Remuera Road, Remuera, Auckland 1050, New Zealand Private Bag 92521, Victoria Street West, Auckland 1142, New Zealand Telephone +64 9 442 2222

Community Information Session - Invite

Dear neighbour

Following our recent community information events on 4 May at Clarks Beach and 11 May at Glenbrook Beach, we know that there are some people who have not had the opportunity to hear about our plans regarding the designation of a wastewater treatment plant at 372 Glenbrook Beach Road.

As we are aware of the high level of interest, we will be at the Glenbrook Beach Community Hall on Wednesday, 14 June 4-8pm, Wednesday 28 June 6-8pm and Saturday, 1 July 2-4pm.

You are welcome to come and have a cuppa and a chat about what we are doing and how this will benefit your wider community.

Further information is available on the Watercare webpage <u>www.watercare.co.nz/southwestwastewater</u>

If you have any queries, please email southwest@water.co.nz or ring Helen on 021 855 162.

Yours faithfully,

Priyan Perera

Head of Strategy and Planning Watercare Services Limited

On Fri, 9 Jun 2023, 14:33 Watercare Services Ltd, <<u>stakeholder@mail.water.co.nz</u>> wrote:



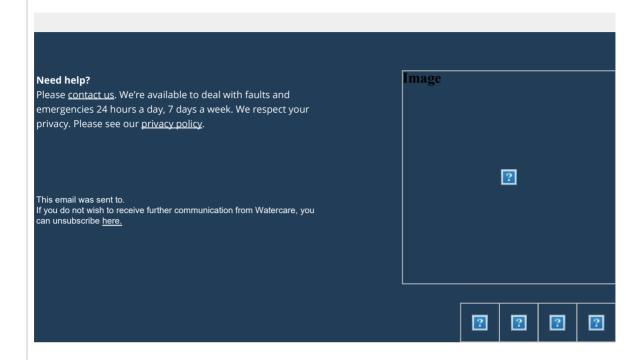
| GBB pond MED cropped2.jpg |
|--|
| |
| |
| |
| |
| |
| |
| |
| |
| |
| |
| |
| |
| |
| |
| |
| |
| |
| |
| |
| |
| |
| |
| |
| |
| |
| |
| Community Information Sessions - Invite |
| |
| Dear neighbour Following our recent community information events on 4 May at Clarks Beach and |
| 11 May at Glenbrook Beach, we know that there are some people who have not had the |
| opportunity to hear about our plans regarding the designation of a wastewater treatment |
| plant at 372 Glenbrook Beach Road. |
| |
| As we are aware of the high level of interest, we will be at the Glenbrook Beach |
| Community Hall on |
| Wednesday, 14 June 4 - 8pm |
| Wednesday, 28 June 6 - 8pm |
| Saturday, 1 July 2 - 4pm |
| You are welcome to come and have a cuppa and a chat about what we are doing and |
| how this will benefit your wider community. |
| now this will beliefle your wider confinding. |

Further information is available on the Watercare webpage

www.watercare.co.nz/southwestwastewater

Any questions?

Please email us on Southwest@water.co.nz



From: Southwest To: Southwest

Subject: Pukekohe WWTP site visit **Date:** Monday, 12 June 2023 7:11:21 pm

Dear neighbour

Thank you for joining us at the Pukekohe Wastewater Treatment Plant for a site visit on Saturday 10 June, and thank you to the WSL team who assisted during their weekend.

The weather was exactly as ordered, which was lovely after all the recent rain spells.

I hope you found value in being able to hear about the process and operation of a WWTP and had opportunities for your questions to be answered.

If you have any outstanding questions, please feel free to contact me on this email and I will endeavour to find out your answers.

We have another series of community information sessions at the Glenbrook Community Hall, 35 McLarin Road coming up.

The first being this Wednesday from 4-8pm, then 28 June 6-8pm and 1 July 2-4pm.

Please feel free to come and join us for a cuppa, meet some of our team and learn more about the things that are important to you regarding our works in the area.

If there is sufficient interest, we may put on another site visit at Pukekohe WWTP, so please feel free to ensure anyone you think may be interested reaches out to me.

Kind regards helen

Ngā mihi nui

Helen Jansen

Stakeholder Liaison Advisor Hours – 7am-3.30pm WFH – Tuesday / Friday

Watercare Services Limited Mobile: +64 21 855 162

Postal address: Private Bag 92 521, Wellesley Street, Auckland 1141, New Zealand **Physical address:** 73 Remuera Road, Remuera, Auckland 1050, New Zealand

Website: www.watercare.co.nz



From: Southwest
To: Southwest
Subject: Photography

Date: Thursday, 15 June 2023 3:04:14 pm

Dear neighbour

We would like to offer the opportunity for photography to be taken from your place, looking at the proposed location of the SW WWTP, so that we can create and provide you with a 3D version of what you could potentially see once the plant is constructed.

This information will provide an opportunity to better understand your outlook and enable us to work together to consider what may suit you and whether you require mitigations such as landscape plantings etc.

We need to take the photo series in good weather conditions, between about 9am and 5pm (dependent on your location) for the appropriate level of visibility. Please respond by COB Friday with at least two options of preference so that we can best utilise the photographers time by booking in several locations in a day.

If you have any questions regarding this, please feel free to contact me.

Kind regards helen

Ngā mihi nui

Helen Jansen

Stakeholder Liaison Advisor Hours – 7am-3.30pm WFH – Tuesday / Friday

Watercare Services Limited Mobile: +64 21 855 162

Postal address: Private Bag 92 521, Wellesley Street, Auckland 1141, New Zealand **Physical address:** 73 Remuera Road, Remuera, Auckland 1050, New Zealand

Website: www.watercare.co.nz



From: Southwest
To: Southwest
Cc: Southwest

Subject: Pukekohe WWTP site visit

Date: Tuesday, 4 July 2023 4:40:35 pm

Dear neighbour

We are pleased to be able to confirm a site visit to Pukekohe Wastewater Treatment Plant, Parker Lane, Buckland this Saturday, 8 July, 10-11am.

Due to health and safety best practice, it is recommended that children under 10 not attend please.

Please wear warm clothes and flat, covered shoes.

If you could park your car in the car park directly to the right of the entrance gate and walk up the track to the portacabin, where we will meet for a health and safety briefing prior to entering the site.

Please arrive no later than 9.45am to enable us to commence the tour directly at 10am.

This is open to only limited numbers so please RSVP with numbers to attend to southwest@water.co.nz by 7 July.

If it is raining, we will need to postpone for a different date which will be advised.

Kind regards helen

Ngā mihi nui

Helen Jansen

Stakeholder Liaison Advisor
Hours – 7am-3.30pm WFH – Tuesday / Friday


Watercare Services Limited Mobile: +64 21 855 162

Postal address: Private Bag 92 521, Wellesley Street, Auckland 1141, New Zealand **Physical address:** 73 Remuera Road, Remuera, Auckland 1050, New Zealand

Website: www.watercare.co.nz



On Thu, 6 Jul 2023 at 9:27 AM, Watercare Services Ltd <<u>stakeholder@mail.water.co.nz</u>> wrote:



| sual screening.jpg | | |
|--------------------|--|--|
| | | |
| | | |
| | | |
| | | |
| | | |
| | | |
| | | |
| | | |
| | | |
| | | |
| | | |
| | | |
| | | |
| | | |
| | | |
| | | |
| | | |
| | | |
| | | |
| | | |
| | | |
| | | |
| | | |

Progress Update regarding the Southwest Wastewater Treatment Plant

Dear neighbour

Following our recent community information sessions, we have received feedback regarding:

- Traffic impacts relating to the construction of the wastewater treatment plant
- Boundary planting to increase visual screening
- Potential odour during operation of the wastewater treatment plant

We have held discussions with the roading authority, Auckland Transport, to ensure the traffic impacts during construction are minimised by ensuring safe entrance and exit points, clear sight lines and management of traffic volumes. This will aim to provide a better experience for the road users.

We will continue to develop the 3D visuals from three different aspects along Glenbrook Beach Road, showing what the wastewater treatment plant will potentially look like once built and after planting. This provides a visual expression of the planting plan for the site. We have received very useful feedback on the planting plan which we are evaluating with our specialist. These can be viewed here.

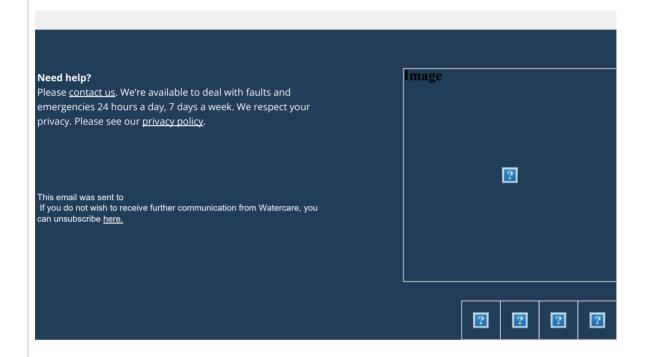
This plant will be utilising the latest technology, which will be located in the centre of the

site, with the odour producing process units enclosed to ensure odour is minimised. We are applying best practice by including a 200m odour buffer from the main process unit to the property boundary. The surrounding existing dwellings will have a 300m separation to the main process units.

Our <u>website</u> provides further information including a comprehensive <u>FAQ</u> document and further documentation relevant to this and the Southwest sub-projects.

Any Questions?

Please email us on southwest@water.co.nz



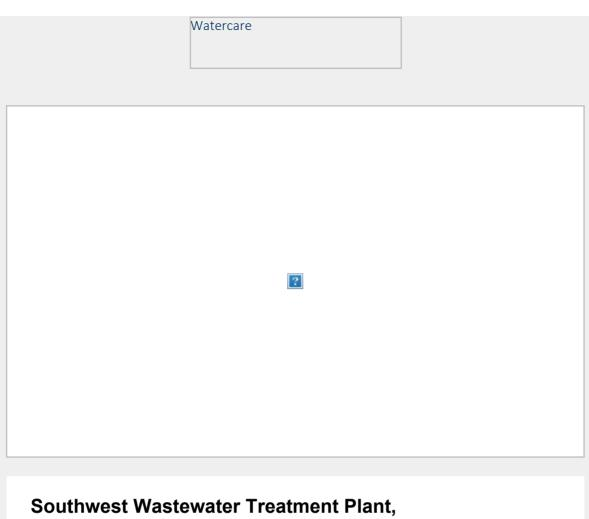


Kia ora everyone, From 5-7pm this Thursday 17 August we'll be holding our final information session for the south-west wastewater upgrade project at Glenbrook Beach Community Hall. It's your chance to ask our team questions and discuss the final landscape plans that have been collated from community conversations. This session is taking place prior to the lodgement of the designation application. We look forward to seeing you there. For more info on the project, click the link
https://tinyurl.com/yc6vrfpy

5-7pm, Thursday 17 August

South-west wastewater upgrade project

Final pre-designation community information session



Southwest Wastewater Treatment Plant, pre-lodgment community information session

Dear neighbour

Over the past few months we have held a series of community information sessions at which we heard and collected your feedback.

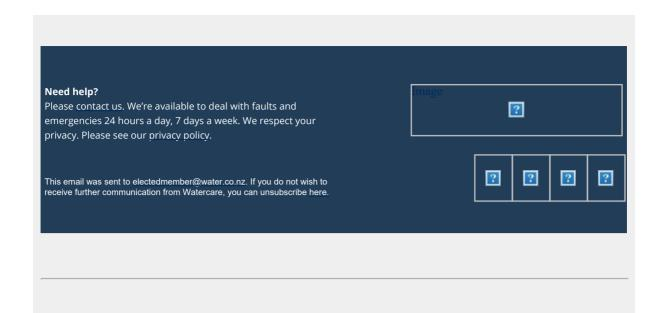
On Thursday, 17 August 5-7pm, we would like to invite you to our last information session at the Glenbrook Beach Community Hall prior to lodgment of the Designation Application.

Staff will be available to answer any of your queries and discuss the final landscape plans which have been collated from community conversations.

Our <u>website</u> provides further information including a comprehensive <u>FAQ</u> document and further documentation relevant to this and the Southwest sub-projects.

Any Questions?

Please email us on southwest@water.co.nz



From: <u>Elizabeth Stewart</u>

To: Alan Cole (Franklin Local Board); Amanda Hopkins (Franklin Local Board); Amanda Kinzett (Franklin Local

Board); Andrew Kay (Franklin Local Board); Angela Fulljames (Franklin Local Board); Gary Holmes (Franklin Local Board); Logan Soole (Franklin Local Board); Malcolm Bell (Franklin Local Board); Sharlene Druyven

(Franklin Local Board)

Cc: Lucy Stallworthy; Councillor Andrew Baker; andrew.bayly@parliament.govt.nz

Subject: FYI: 7/8 UPDATE - Southwest Wastewater Treatment Plant [last community information session]

Date: Monday, 7 August 2023 2:17:00 pm

Kia ora koutou,

The email below has gone out about the last community information session prior to lodgement of the designation application. The event will occur on Thursday, 17 August from 5-7pm.

Once I get the Facebook link and the webpage has been updated I will fire that information through also.

Ngā mihi,

Liz

Elizabeth Stewart | Elected Member Relationship Advisor Kaitohutohu, Tūhono ki ngā Mema kua Pōtingia

External and Strategic Relations

Watercare Services Limited

Mobile: 021 759 152 | Book a time to meet with me

From: Watercare Services Ltd <stakeholder@mail.water.co.nz>

Sent: Monday, August 7, 2023 12:53 PM

To: Elected Member <electedmember@water.co.nz>

Subject: Southwest Wastewater Treatment Plant last community information sessio

CAUTION:External Email!



| Southwest Wastewater Treatment Plant, pre-lodgment community information session |
|---|
| Dear neighbour |
| Over the past few months we have held a series of community information sessions at which we heard and collected your feedback. |
| On Thursday, 17 August 5-7pm, we would like to invite you to our last information session at the Glenbrook Beach Community Hall prior to lodgment of the Designation Application. |
| Staff will be available to answer any of your queries and discuss the final landscape plans which have been collated from community conversations. |
| Our <u>website</u> provides further information including a comprehensive <u>FAQ</u> document and further documentation relevant to this and the Southwest sub-projects. |
| Any Questions? |
| Please email us on southwest@water.co.nz |
| |

