

Boffa Miskell 🥒 www.boffamiskell.co.nz

This plan has been prepared by Boffa Miskell Limited on the specific instructions of our Client. It is solely for our Client's use in accordance with the agreed scope of work. Any use or reliance by a third party is at that party's own risk. Where information has been supplied by the Client or obtained from other external sources, it has been assumed that it is accurate. No liability or responsibility is accepted by Boffa Miskell Limited for any errors or omissions to the extent that they arise from inaccurate information provided by the Client or any external source.

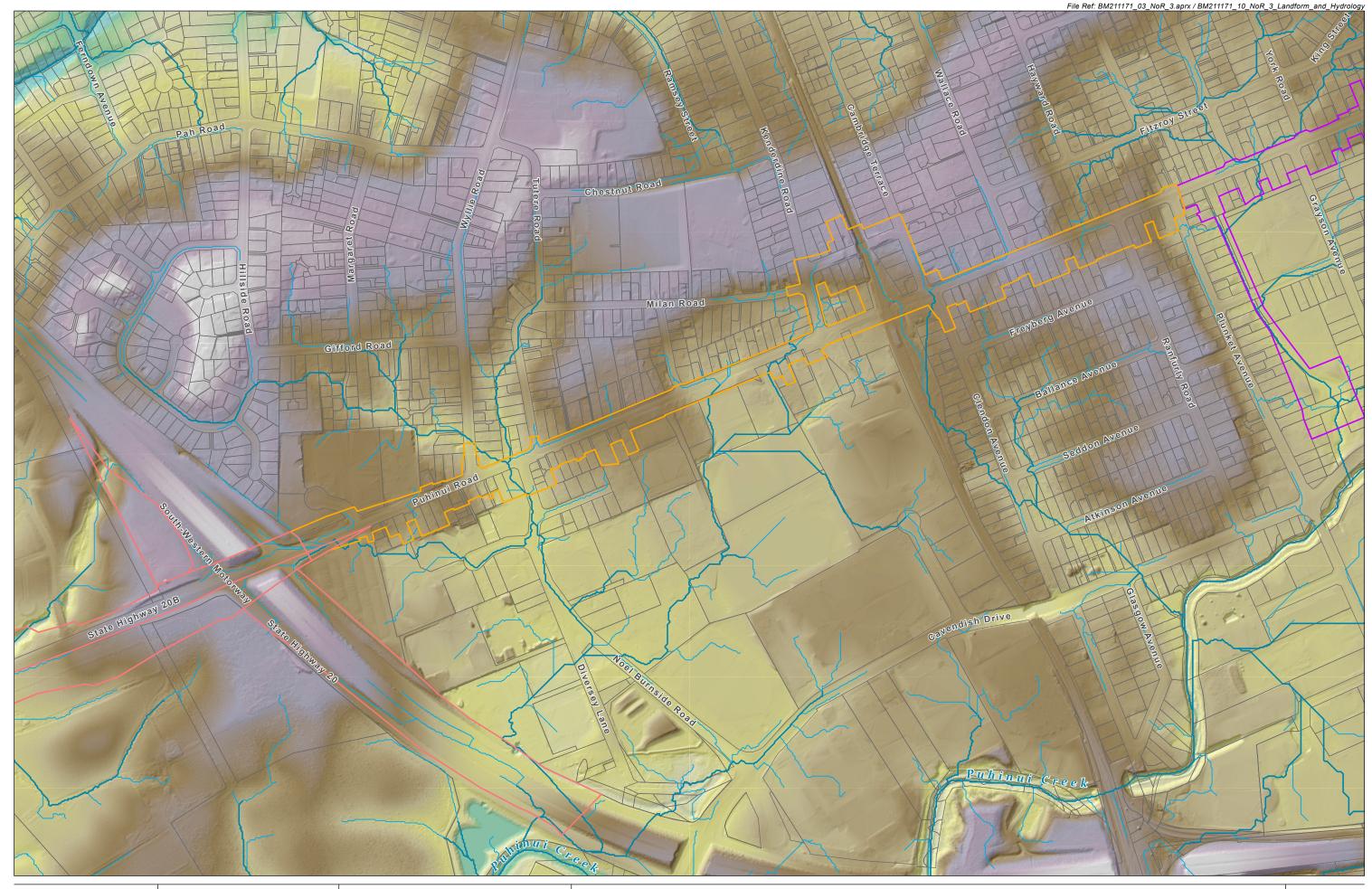


Projection: NZGD 2000 New Zealand Transverse Mercator

NoR 3 Designation NoR 4a/b Designation




AIRPORT TO BOTANY (NoR 3) Site Location Date: 25 November 2022 | Revision: C Plan prepared by Boffa Miskell Limited Project Manager: Chris.Bentley@boffamiskell.co.nz | Drawn: SGa | Checked: TLi



Boffa Miskell 🥒 www.boffamiskell.co.nz

This plan has been prepared by Boffa Miskell Limited on the specific instructions of our Client. It is solely for our Client's use in accordance with the agreed scope of work. Any use or reliance by a third party is at that party's own risk. Where information has been supplied by the Client or obtained from other external sources, it has been assumed that it is accurate. No liability or responsibility is accepted by Boffa Miskell Limited for any errors or omissions to the extent that they arise from inaccurate information provided by the Client or any external source.




Projection: NZGD 2000 New Zealand Transverse Mercator

NoR 3 Designation Land Pare NoR 4a/b Designation Elevation (m) Land Parcels **Overland Flow Paths** - 3 ha and above -4000 m² to 3 ha 4

AIRPORT TO BOTANY (NoR 3) Landform and Hydrology Date: 25 November 2022 | Revision: C Plan prepared by Boffa Miskell Limited Project Manager: Chris.Bentley@boffamiskell.co.nz | Drawn: SGa | Checked: TLi



Boffa Miskell 👝
O
www.boffamiskell.co.nz



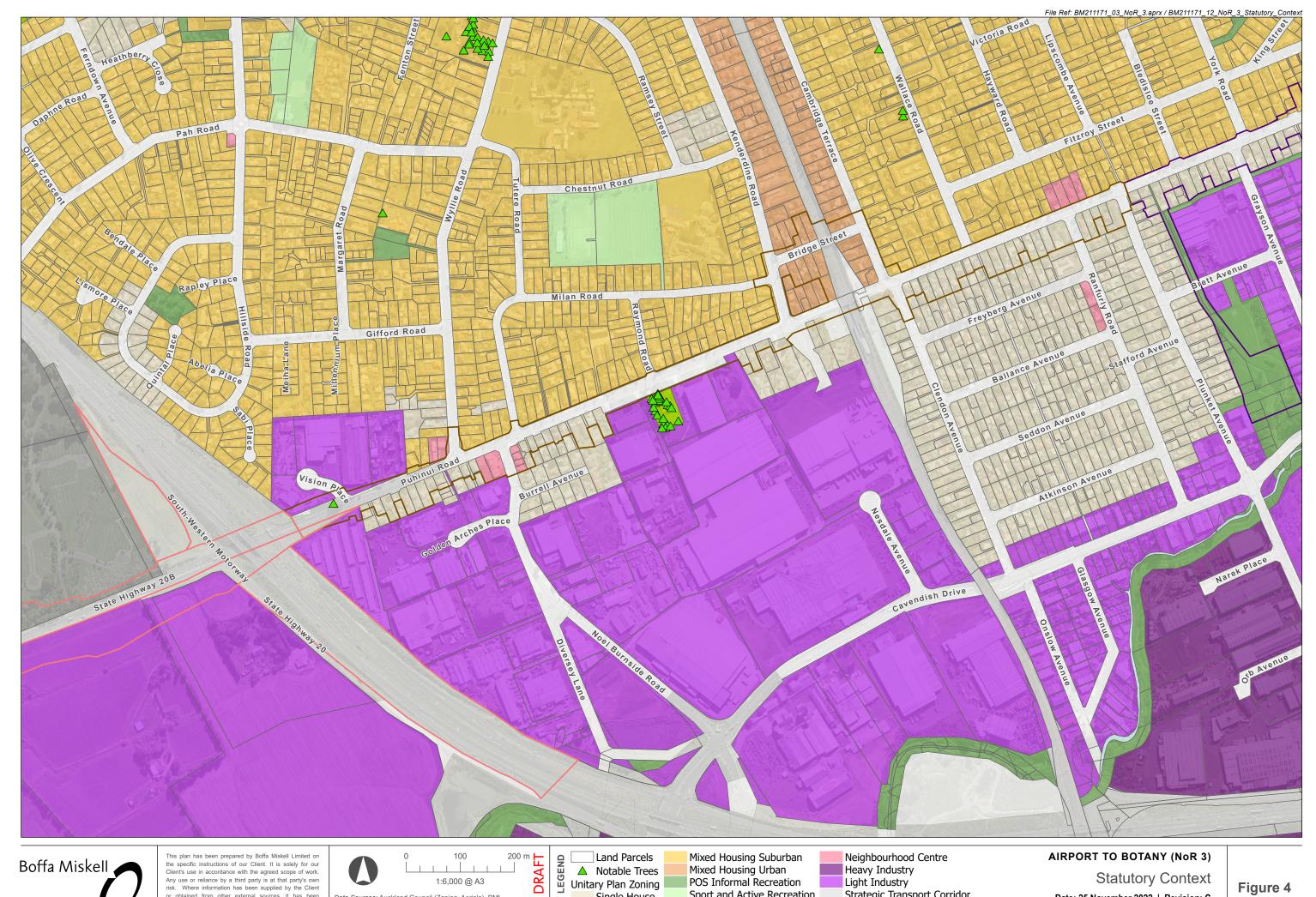
Projection: NZGD 2000 New Zealand Transverse Mercator

 NoR 3 Designation
NoR 4a/b Designation
NoR 2 Designation
Indigenous Open Space Land Parcels

LEGEND

- Exotic
- Group of Trees

AIRPORT TO BOTANY (NoR 3) Vegetation and Open Space Date: 25 November 2022 | Revision: C Plan prepared by Boffa Miskell Limited Project Manager: Chris.Bentley@boffamiskell.co.nz | Drawn: SGa | Checked: TLi







Projection: NZGD 2000 New Zealand Transverse Mercator

Mixed Housing Suburban Mixed Housing Urban POS Informal Recreation Sport and Active Recreation Open Space Community

Neighbourhood Centre Heavy Industry Light Industry Strategic Transport Corridor Special Purpose

AIRPORT TO BOTANY (NoR 3)

Statutory Context Date: 25 November 2022 | Revision: C Plan prepared by Boffa Miskell Limited Project Manager: Chris.Bentley@boffamiskell.co.nz | Drawn: SGa | Checked: TLi





Appendix E NoRs 4a and 4b Figures






New Zealand Government







Projection: NZGD 2000 New Zealand Transverse Mercator

NoR 4a/b Designation

LEGEND



AIRPORT TO BOTANY (NoR 4a/b) Site Location - Map 1 Date: 25 November 2022 | Revision: C Plan prepared by Boffa Miskell Limited Project Manager: Chris.Bentley@boffamiskell.co.nz | Drawn: SGa | Checked: TLi

Figure 1A





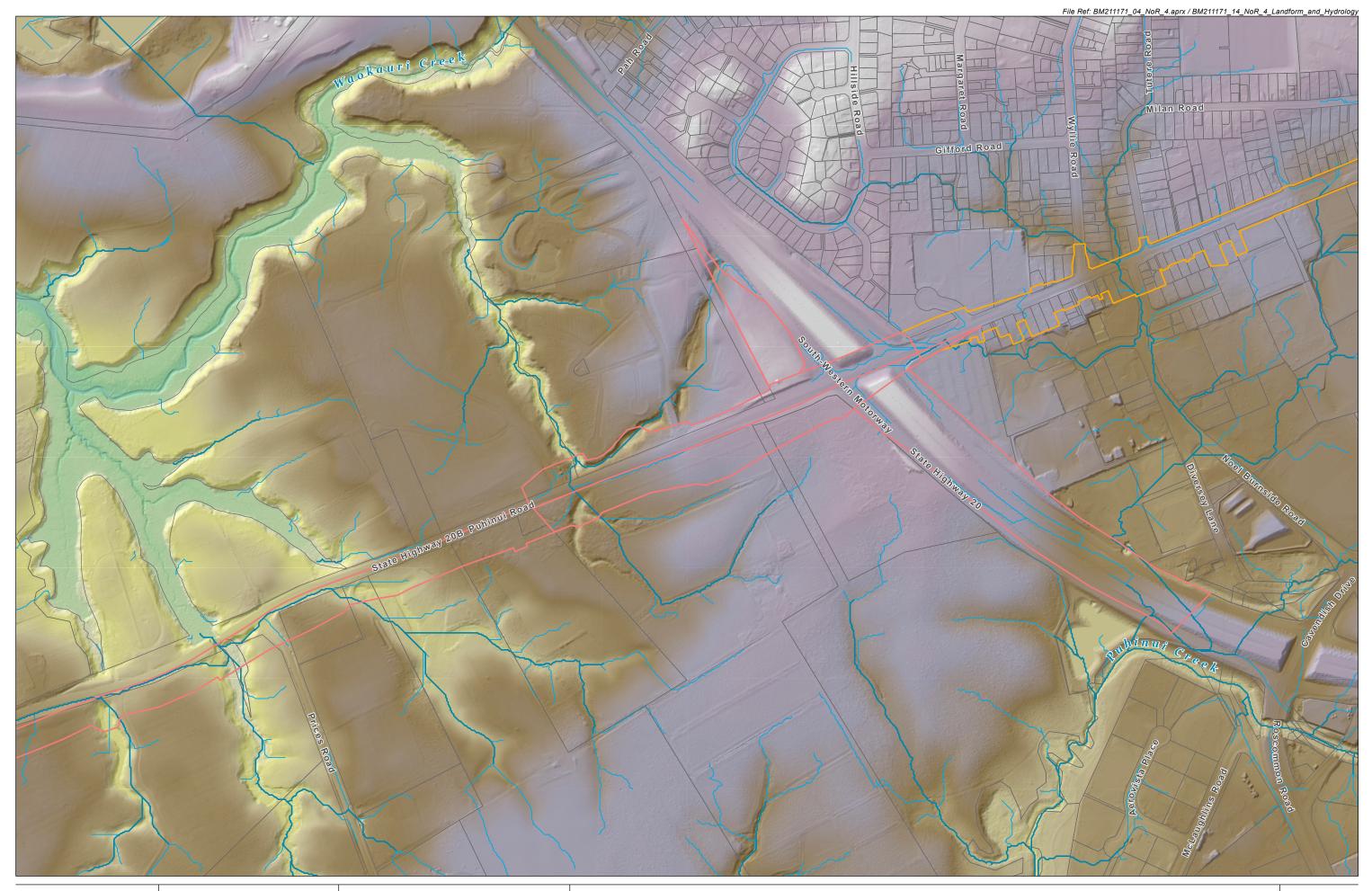
100 1:6,000 @ A3 Data Sources: Auckland Council (Aerials), BML

NoR 4a/b Designation

Projection: NZGD 2000 New Zealand Transverse Mercator


AIRPORT TO BOTANY (NoR 4a/b) Site Location - Map 2 Date: 25 November 2022 | Revision: C Plan prepared by Boffa Miskell Limited Project Manager: Chris.Bentley@boffamiskell.co.nz | Drawn: SGa | Checked: TLi

Figure 2A



Boffa Miskell www.boffamiskell.co.nz

This plan has been prepared by Boffa Miskell Limited on the specific instructions of our Client. It is solely for our Client's use in accordance with the agreed scope of work. Any use or reliance by a third party is at that party's own risk. Where information has been supplied by the Client or obtained from other external sources, it has been assumed that it is accurate. No liability or responsibility is accepted by Boffa Miskell Limited for any errors or omissions to the extent that they arise from inaccurate information provided by the Client or any external source.

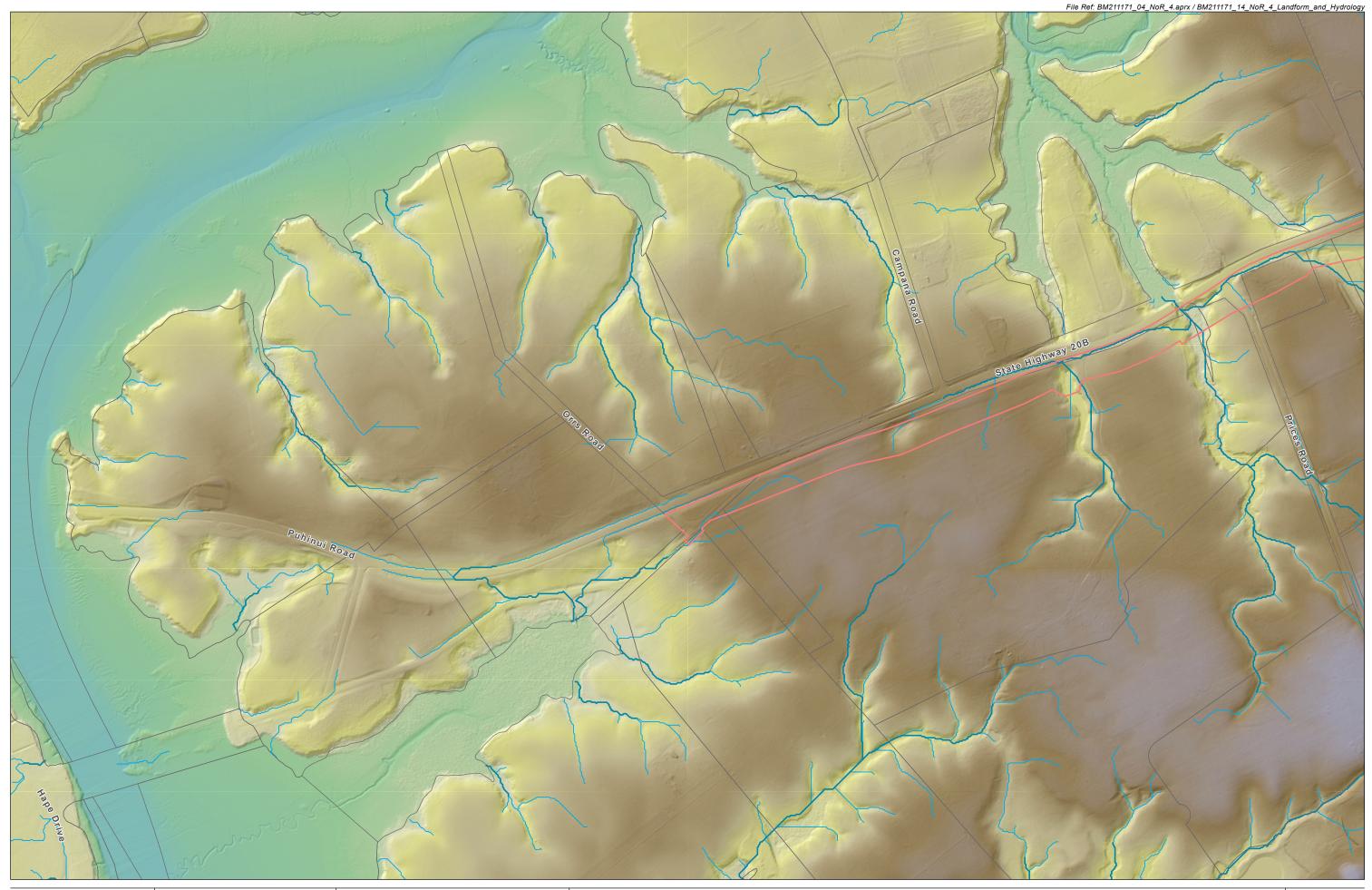


Projection: NZGD 2000 New Zealand Transverse Mercator

NoR 4a/b Design NoR 3 Designation Overland Flow Paths NoR 4a/b Designation Elevation (m) -3 ha and above -4000 m² to 3 ha 0 Land Parcels


AIRPORT TO BOTANY (NoR 4a/b) Landform and Hydrology - Map 1 Date: 25 November 2022 | Revision: C Plan prepared by Boffa Miskell Limited Project Manager: Chris.Bentley@boffamiskell.co.nz | Drawn: SGa | Checked: TLi

Figure 1A



Boffa Miskell www.boffamiskell.co.nz

This plan has been prepared by Boffa Miskell Limited on the specific instructions of our Client. It is solely for our Client's use in accordance with the agreed scope of work. Any use or reliance by a third party is at that party's own risk. Where information has been supplied by the Client or obtained from other external sources, it has been assumed that it is accurate. No liability or any errors or omissions to the extent that they arise from inaccurate information provided by the Client or any erroral source.



Projection: NZGD 2000 New Zealand Transverse Mercator

NoR 4a/b Designation Elevation (m) Overland Flow Paths 3 ha and above 4000 m² to 3 ha Land Parcels


0

AIRPORT TO BOTANY (NoR 4a/b) Landform and Hydrology - Map 2 Date: 25 November 2022 | Revision: C Plan prepared by Boffa Miskell Limited Project Manager: Chris.Bentley@boffamiskell.co.nz | Drawn: SGa | Checked: TLi

Figure 2A







Projection: NZGD 2000 New Zealand Transverse Mercator

NoR 4a/b Designation Tree Surveys NoR 3 Designation A Notable Trees Open Space Land Parcels

LEGEND

• Indigenous • Exotic

AIRPORT TO BOTANY (NoR 4a/b) Vegetation and Open Space - Map 1 Date: 25 November 2022 | Revision: C Plan prepared by Boffa Miskell Limited Project Manager: Chris.Bentley@boffamiskell.co.nz | Drawn: SGa | Checked: TLi

Figure 1C







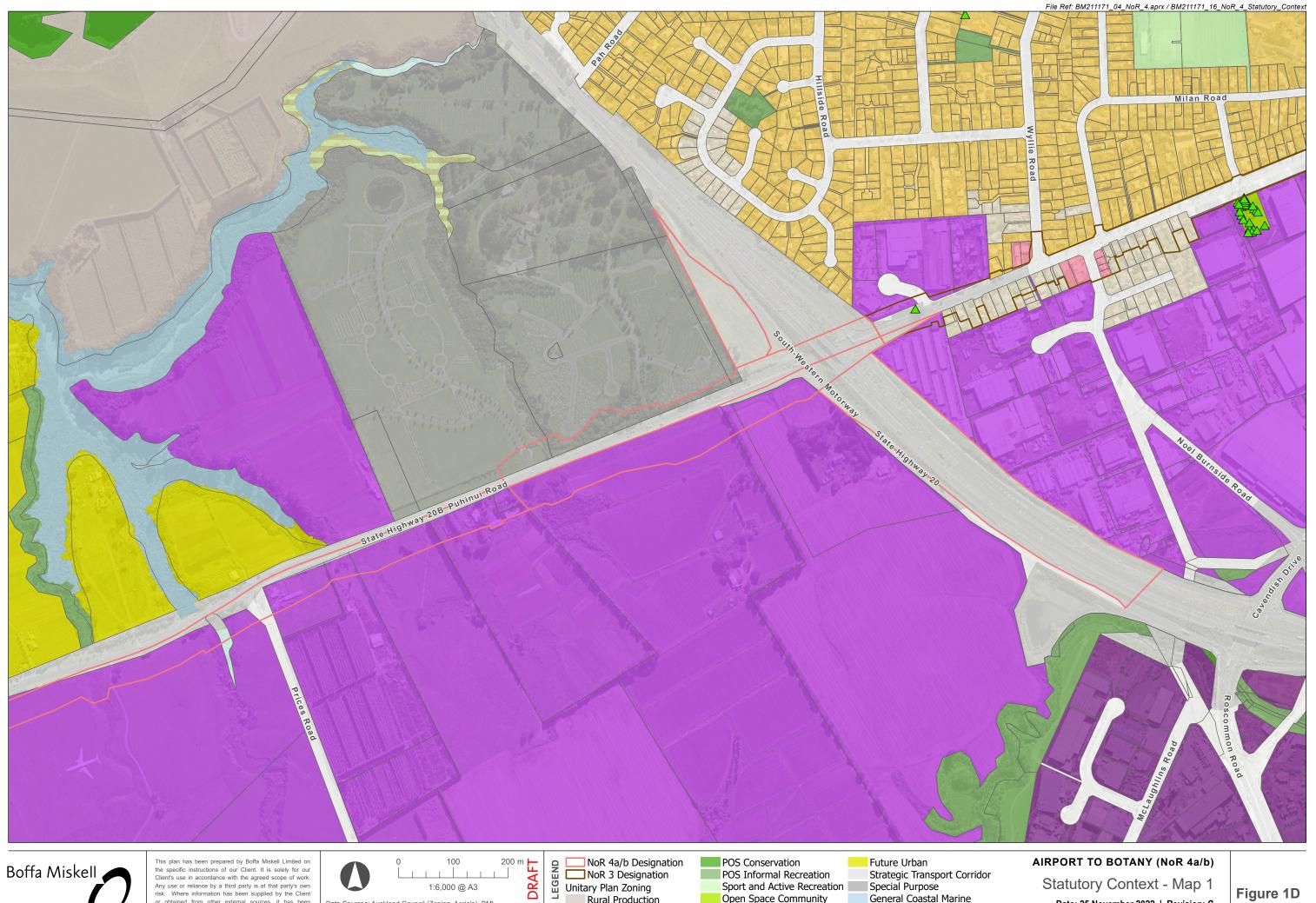
Projection: NZGD 2000 New Zealand Transverse Mercator

NoR 4a/b Designation Open Space Land Parcels


LEGEND

AIRPORT TO BOTANY (NoR 4a/b) Vegetation and Open Space - Map 2 Date: 25 November 2022 | Revision: C Plan prepared by Boffa Miskell Limited Project Manager: Chris.Bentley@boffamiskell.co.nz | Drawn: SGa | Checked: TLi

Figure 2C







Projection: NZGD 2000 New Zealand Transverse Mercator

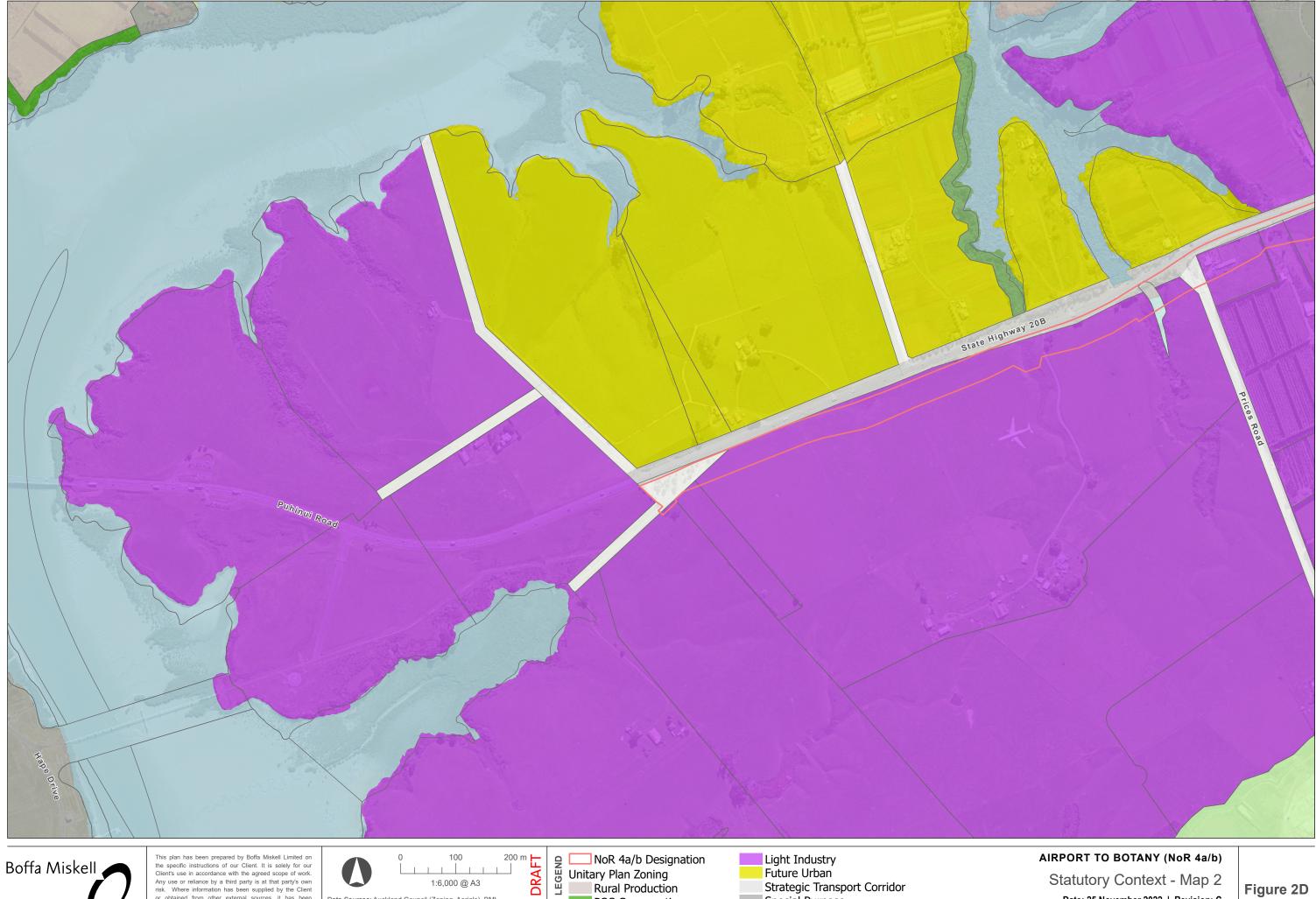
NoR 4a/b Designation NoR 3 Designation Unitary Plan Zoning Rural Production Single House

POS Conservation POS Informal Recreation Sport and Active Recreation Open Space Community Neighbourhood Centre Mixed Housing Suburban Heavy Industry Light Industry

Future Urban Strategic Transport Corridor Special Purpose General Coastal Marine Coastal Transition

AIRPORT TO BOTANY (NoR 4a/b) Statutory Context - Map 1 Date: 25 November 2022 | Revision: C Plan prepared by Boffa Miskell Limited Notable Trees
Project Manager: Chris.Bentley@boffamiskell.co.nz | Drawn: SGa | Checked: TLi

Figure 1D



Boffa Miskell 🥒 www.boffamiskell.co.nz

This plan has been prepared by Boffa Miskell Limited on the specific instructions of our Client. It is solely for our Client's use in accordance with the agreed scope of work. Any use or reliance by a third party is at that party's own risk. Where information has been supplied by the Client or obtained from other external sources, it has been assumed that it is accurate. No liability or responsibility is accepted by Boffa Miskell Limited for any errors or omissions to the extent that they arise from inaccurate information provided by the Client or any external source.



Projection: NZGD 2000 New Zealand Transverse Mercator

- NoR 4a/b Designation Unitary Plan Zoning Rural Production POS Conservation POS Informal Recreation Sport and Active Recreation
- Light Industry Future Urban Strategic Transport Corridor Special Purpose General Coastal Marine Coastal Transition

AIRPORT TO BOTANY (NoR 4a/b)

Statutory Context - Map 2 Date: 25 November 2022 | Revision: C Plan prepared by Boffa Miskell Limited

Figure 2D