

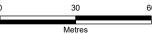
5.3.2 F	reshwate	r Streams	and \	Wetland	Habitat
---------	----------	-----------	-------	---------	---------



Route Option
Designation

Stream classification - Intermittent
Artificial swale/drainage - Permanent ditch







Route Option Designation

Stream classification Habitat mapping
Artificial swale/drainage EW

ditch








- Route Option Designation

Stream classification - Artificial/Piped/Culvert Artificial swale/drainage Permanent ditch

Habitat mapping EW

OW





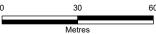


- Route Option Designation

Stream classification Artificial/Piped/Culvert Artificial swale/drainage Permanent ditch

Habitat mapping EW





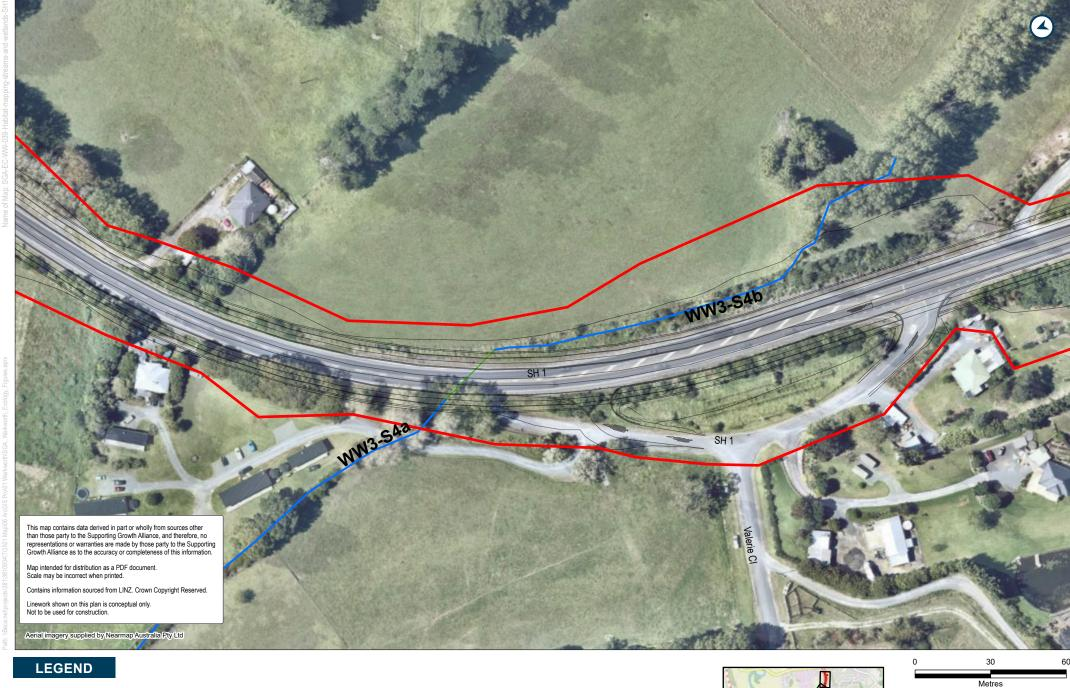


_____ Designation

Route Option

Permanent



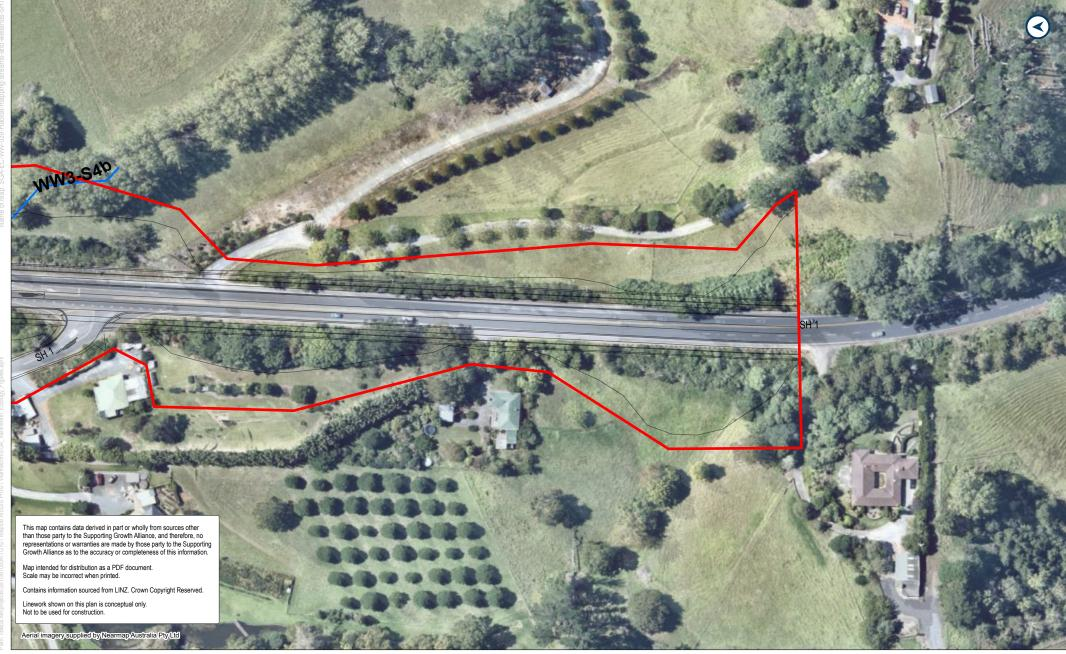


Route Option Designation

Stream classification
——— Artificial/Piped/Culvert

Permanent





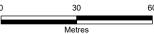




Stream classification

- Permanent





- 5.4 NOR 4: Matakana Road Upgrade
- **5.4.1 Terrestrial Vegetation**

5	4.2	Freshwat	er Streams	and We	tland	Habitat
J.	4.2	riesiiwai	ei Suleailis	allu vve	lianu	парнаі

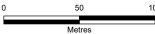


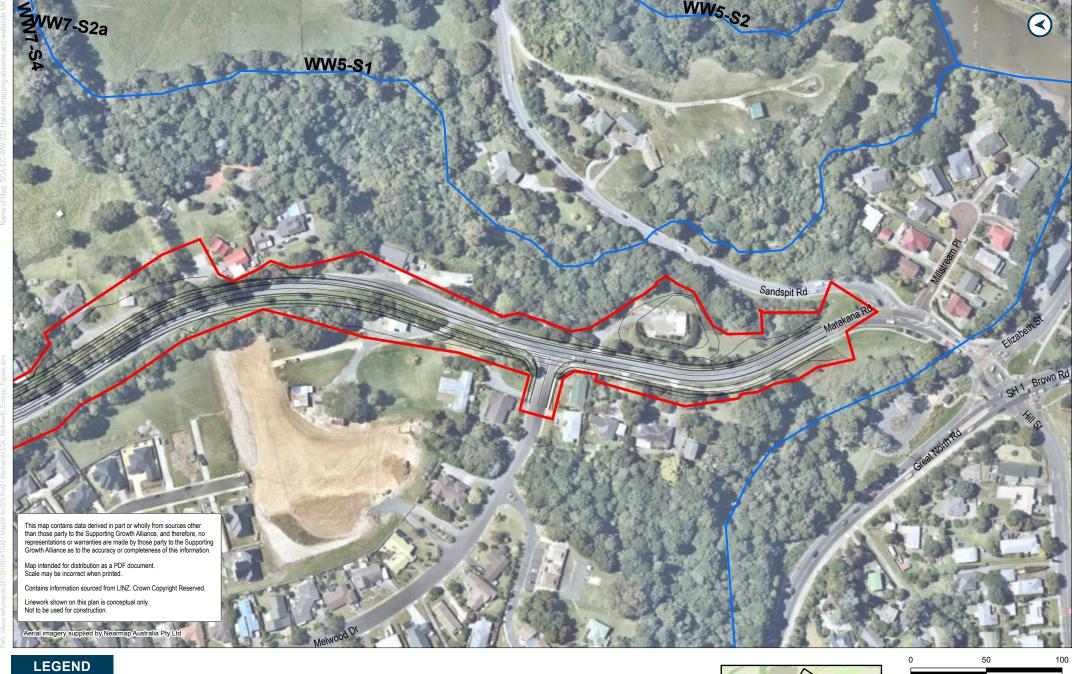
- Route Option Designation

Stream classification - - Ephemeral Artificial swale/drainage _ _ Intermittent ditch

Habitat mapping EW





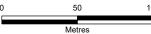


Route Option Designation

Stream classification

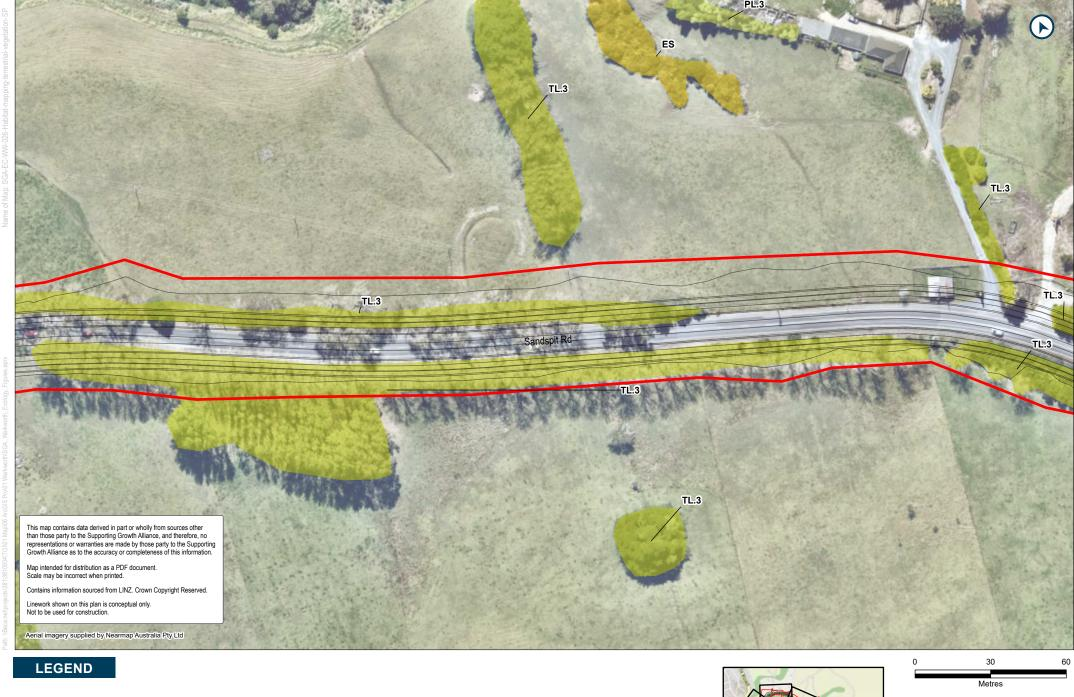
Permanent





- 5.5 NOR 5: Sandspit Road Upgrade
- **5.5.1 Terrestrial Vegetation**





Route Option
Designation

Habitat mapping ES

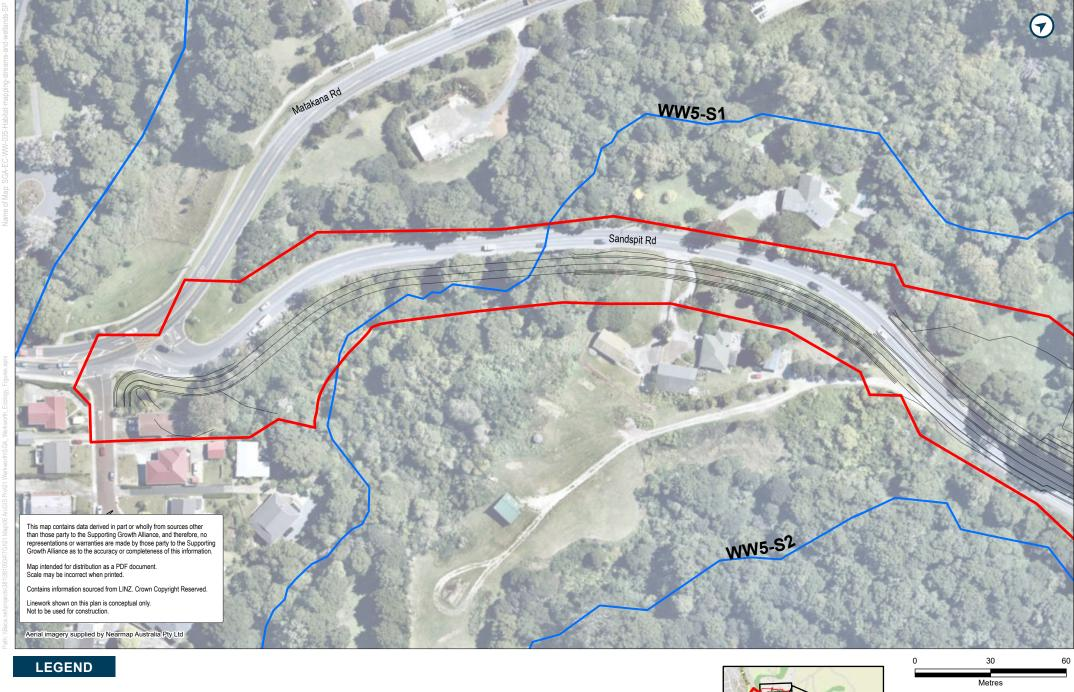
pping

PL.3 TL.3





5	5 2) F	reshwa	ter	Streams	and	Wetland	1 Hahitat
J.	4	4	1 C311W a	LEI	ou cams	anu	vv c liaii	ı ilabilat



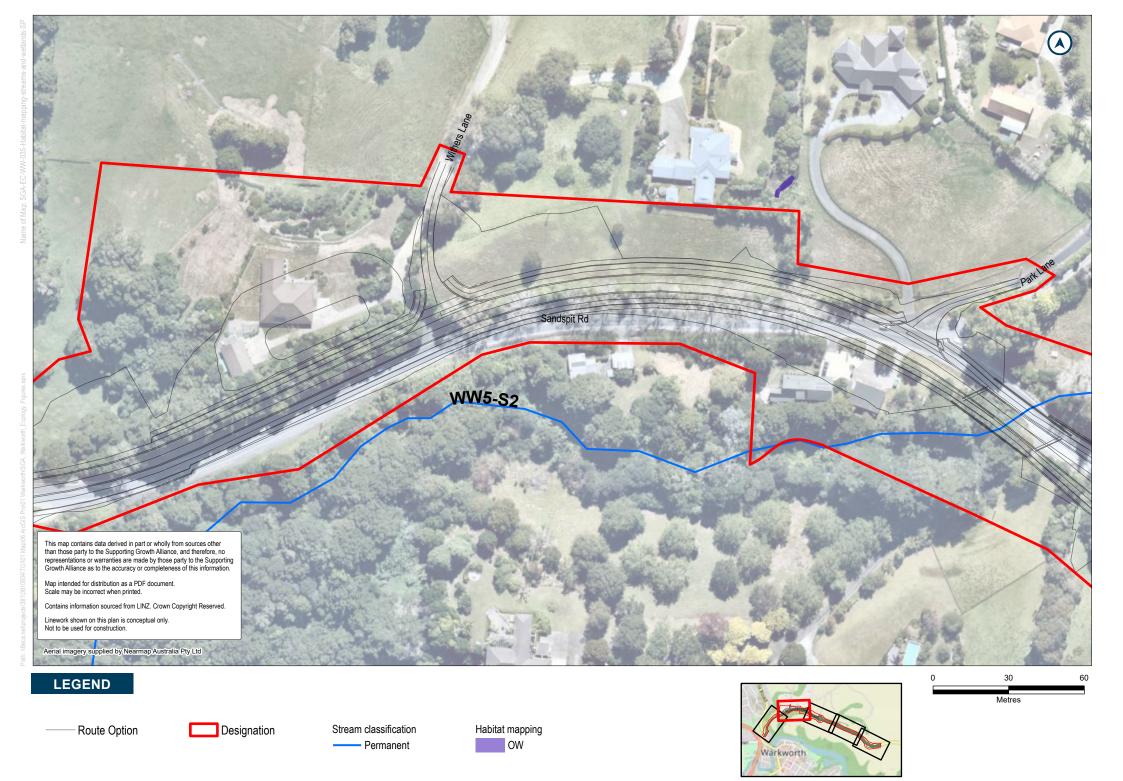
Route Option

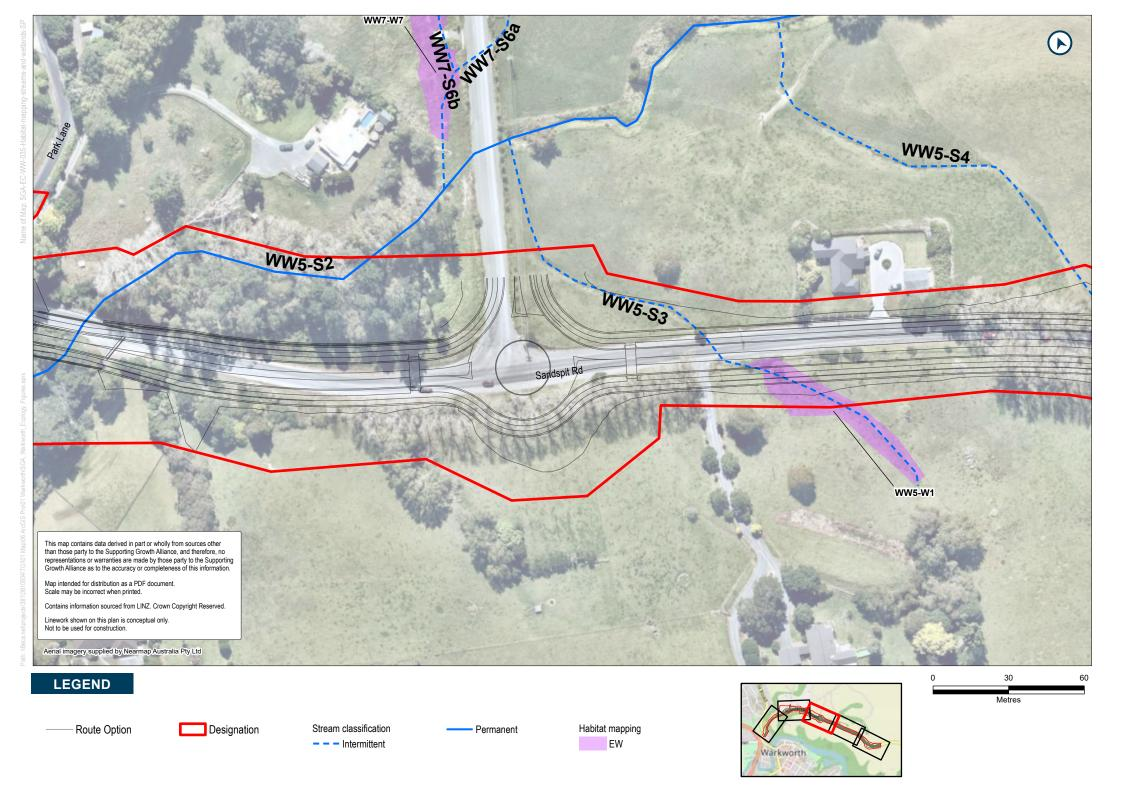
Designation

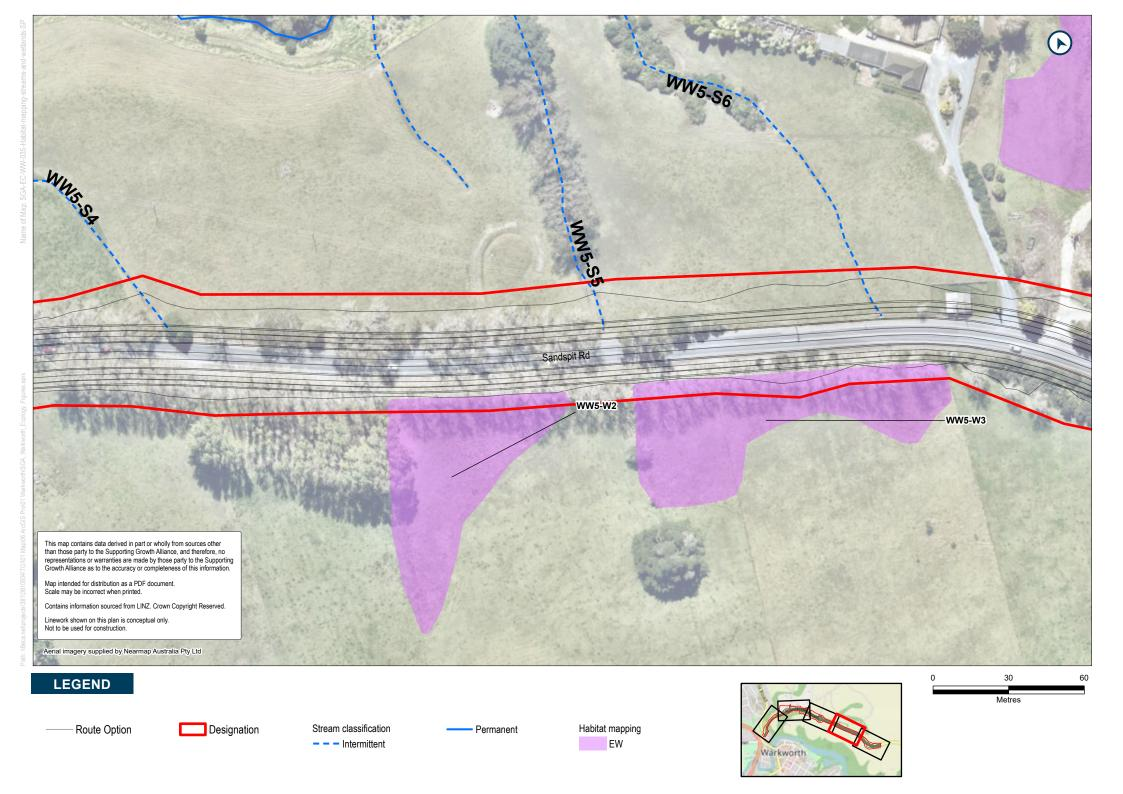
Stream classification

- Permanent











Route Option Designation

Stream classification

Permanent

Habitat mapping EW



- 5.6 NOR 6: New Western Link South
- **5.6.1 Terrestrial Vegetation**