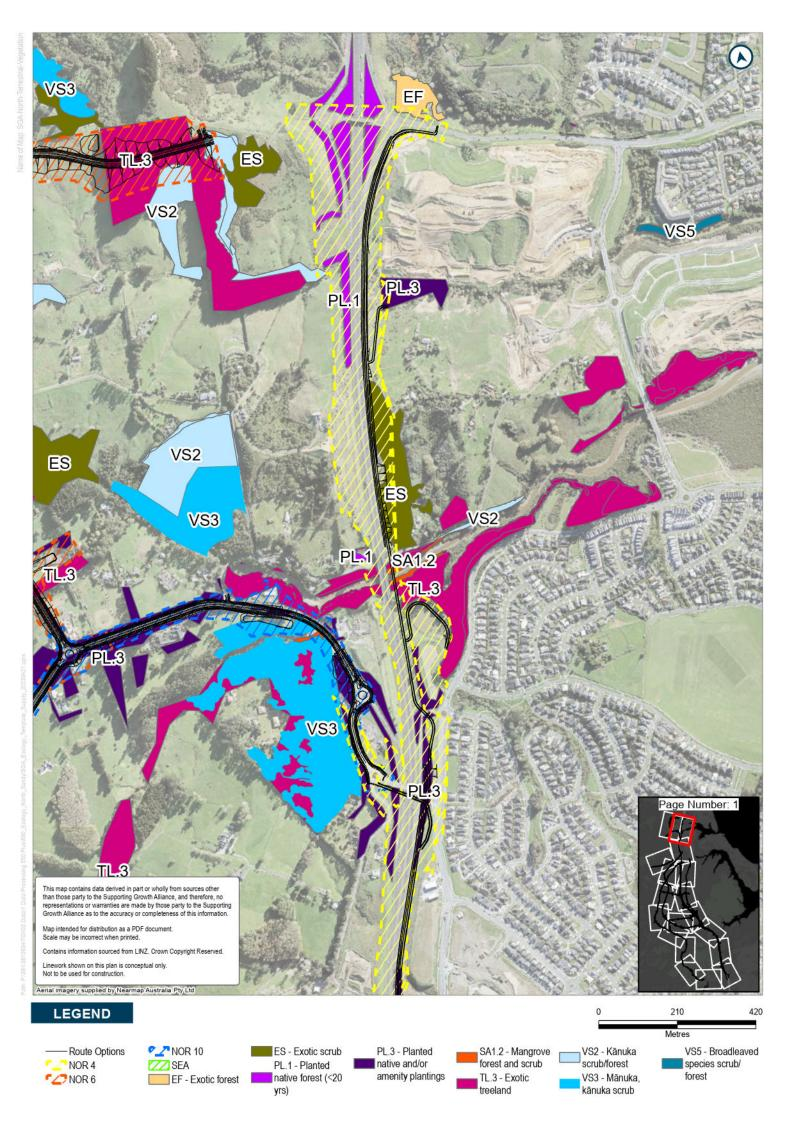
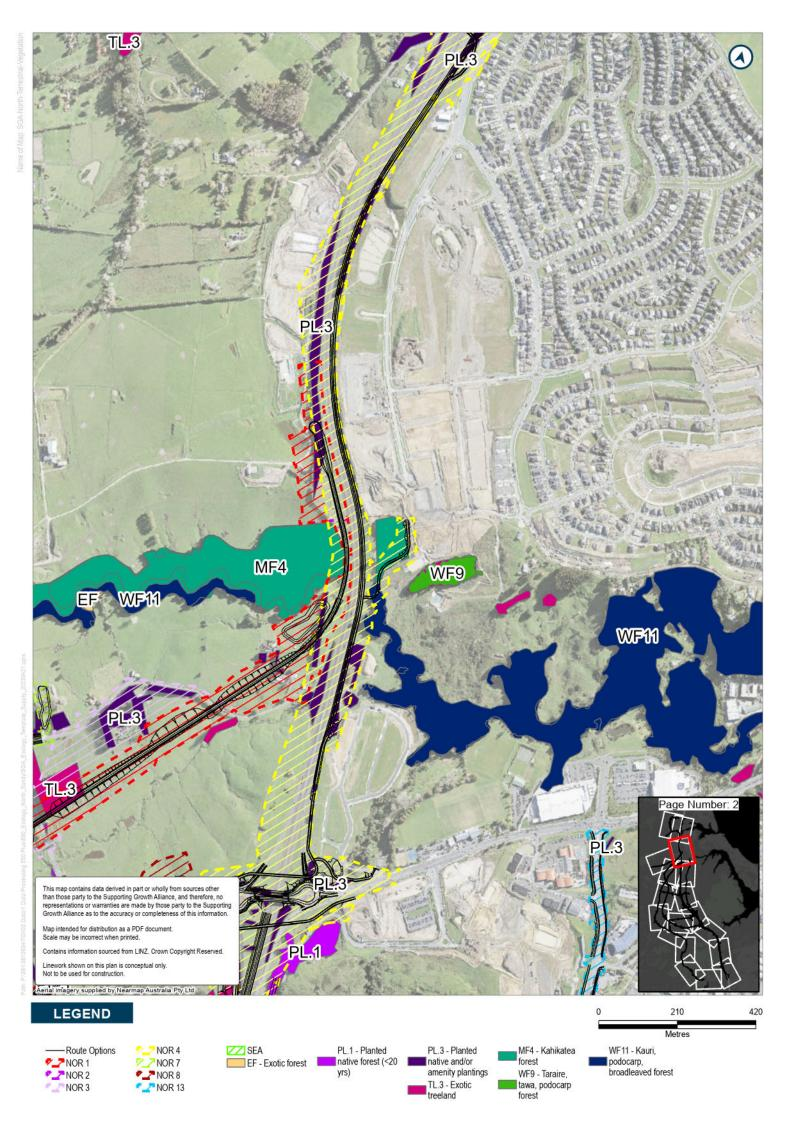
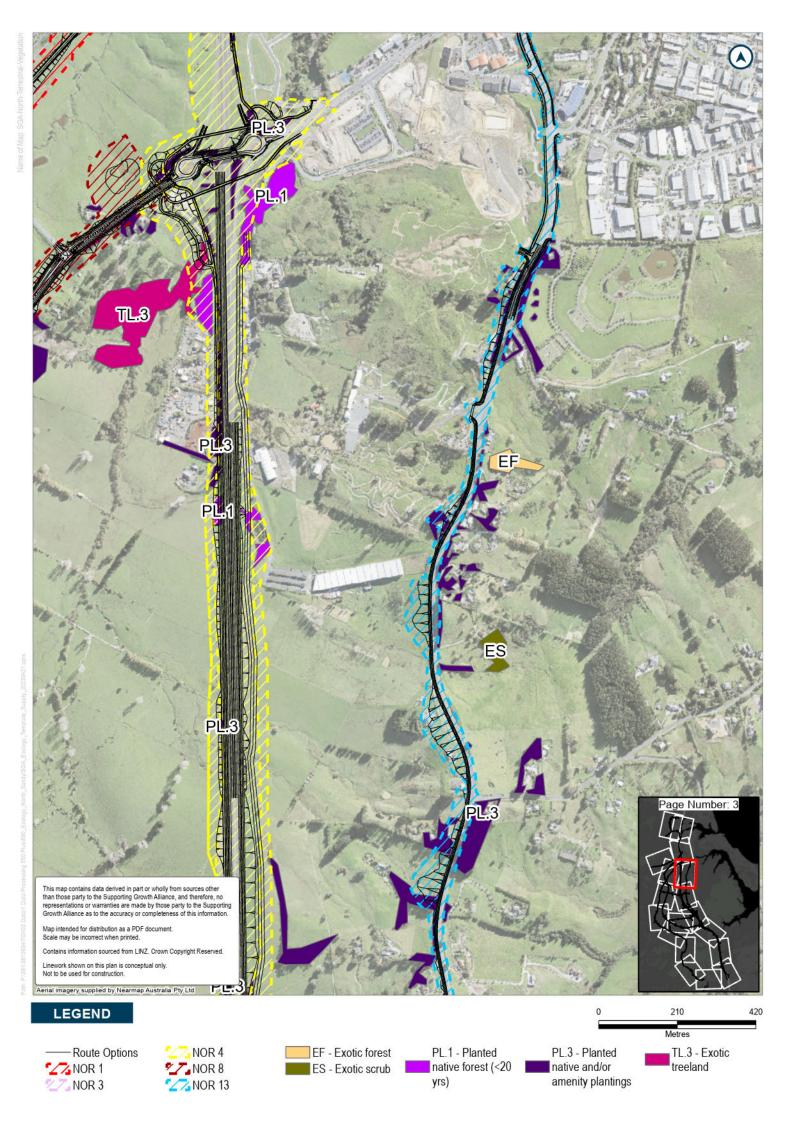
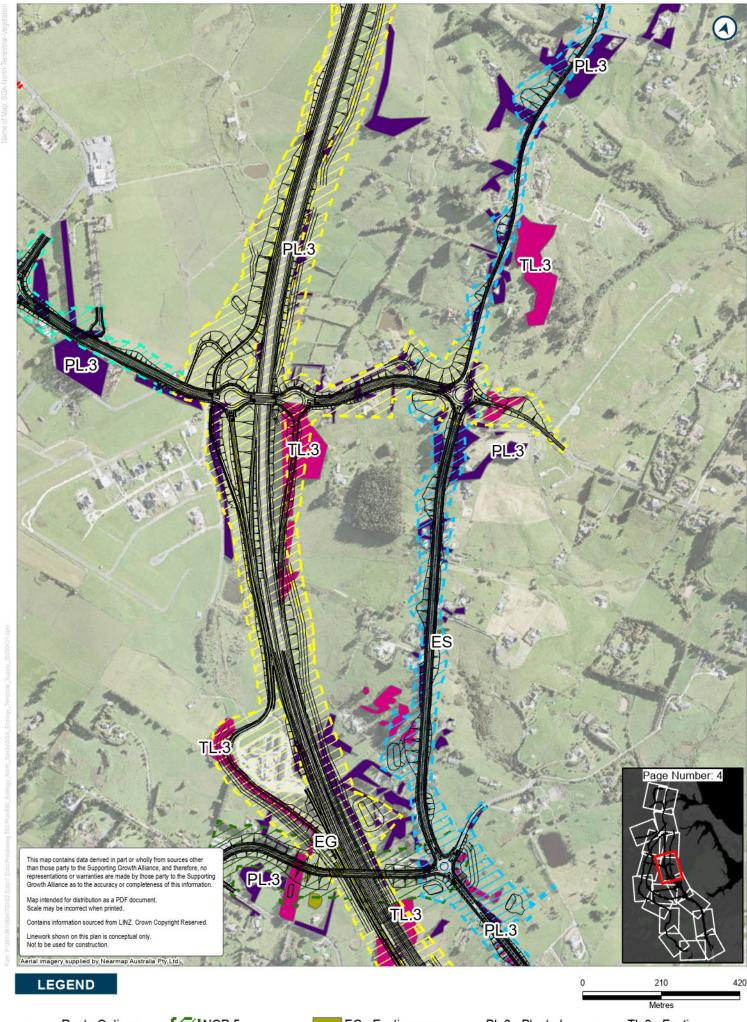
4 Appendix 4 – Ecological Habitat Maps







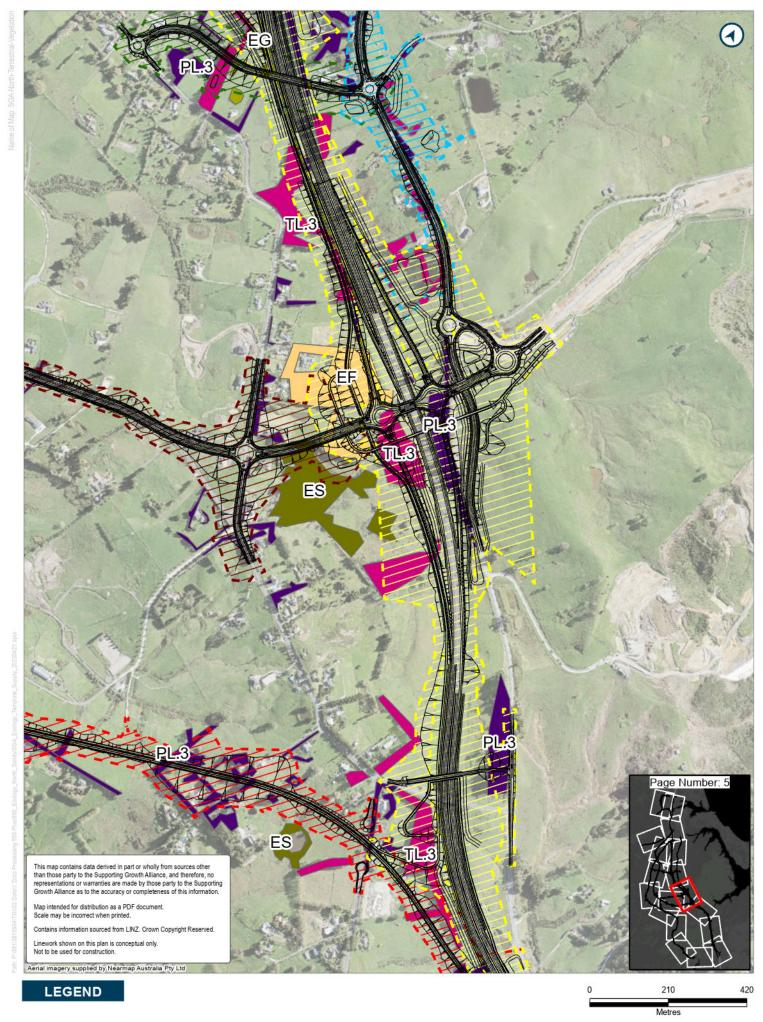


NOR 4

NOR 5 NOR 11 NOR 13

EG - Exotic grass
ES - Exotic scrub

PL.3 - Planted native and/or amenity plantings TL.3 - Exotic treeland



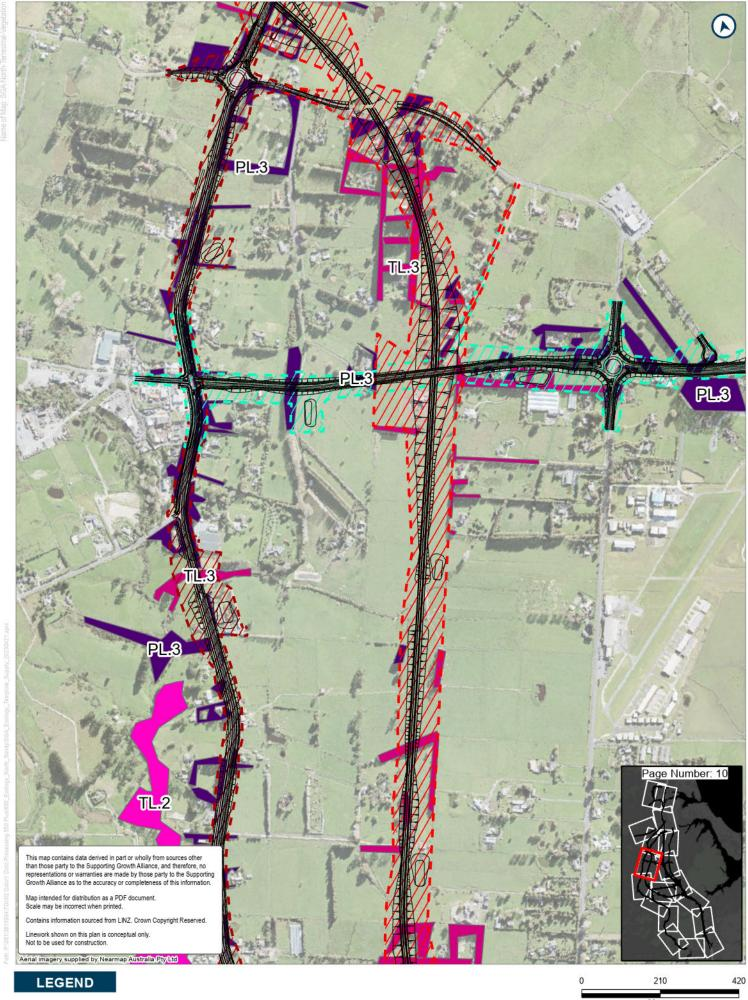
Route Options
27 NOR 1
NOR 4



EF - Exotic forest
EG - Exotic grass
ES - Exotic scrub

PL.3 - Planted
native and/or
amenity plantings

TL.3 - Exotic treeland



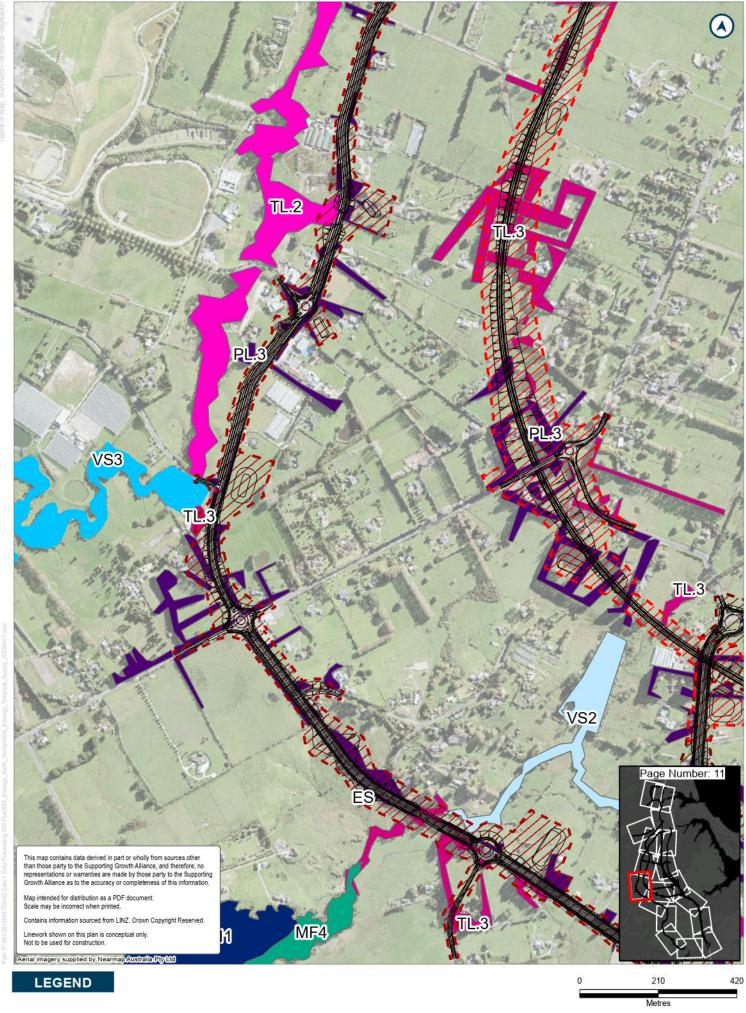
27_ NOR 1

Route Options

27. NOR 8 **27.** NOR 11

PL.3 - Planted native and/or amenity plantings TL.2 - Treeland (native/exotic mix)

TL.3 - Exotic treeland



Route Options

NOR 1

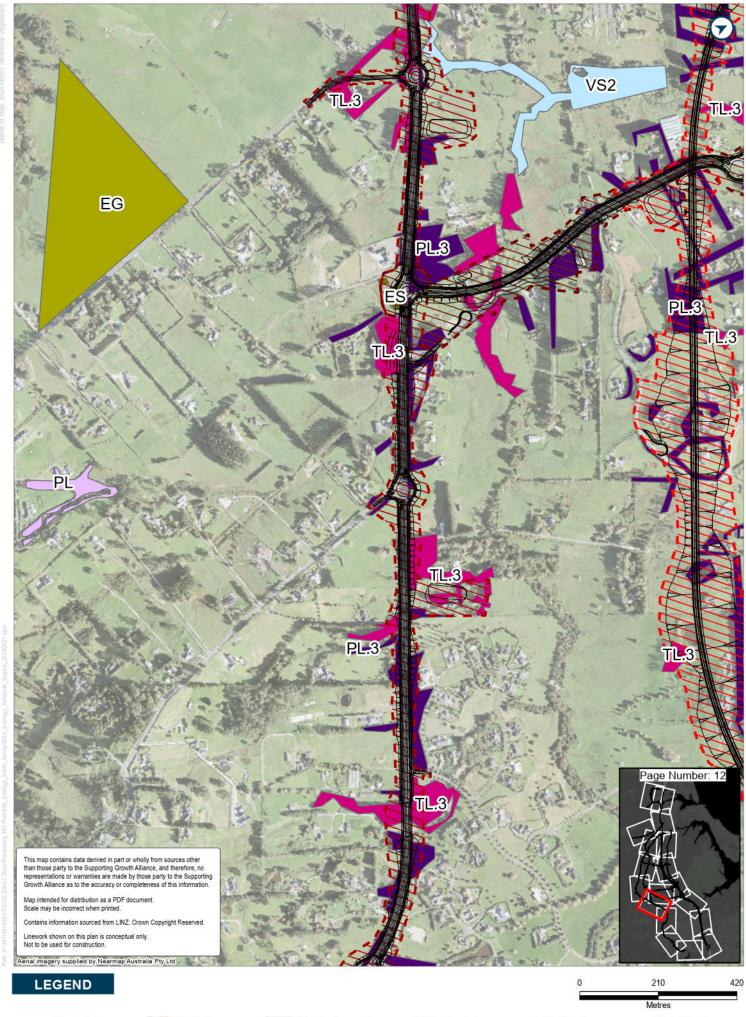
NOR 8



PL.3 - Planted native and/or amenity plantings TL.2 - Treeland (native/exotic mix) TL.3 - Exotic treeland

VS2 - Kānuka scrub/forest VS3 - Mānuka, kānuka scrub

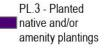
MF4 - Kahikatea WF11 - Kauri, forest podocarp, broadleaved forest



Route Options
NOR 1
NOR 8

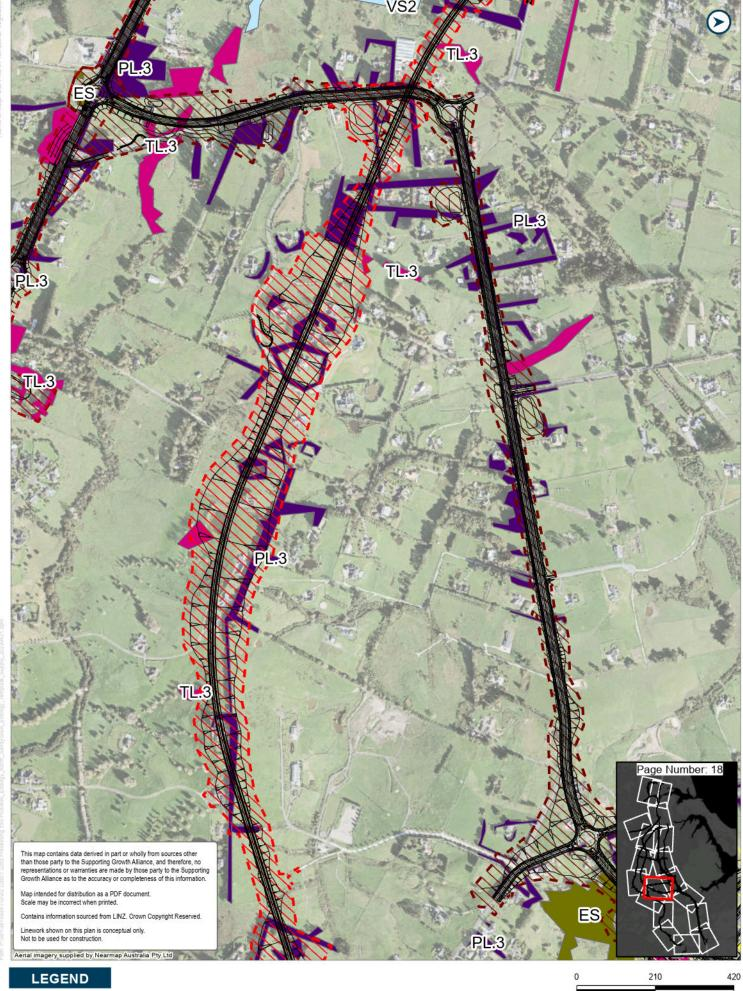






TL.3 - Exotic treeland

VS2 - Kānuka scrub/forest



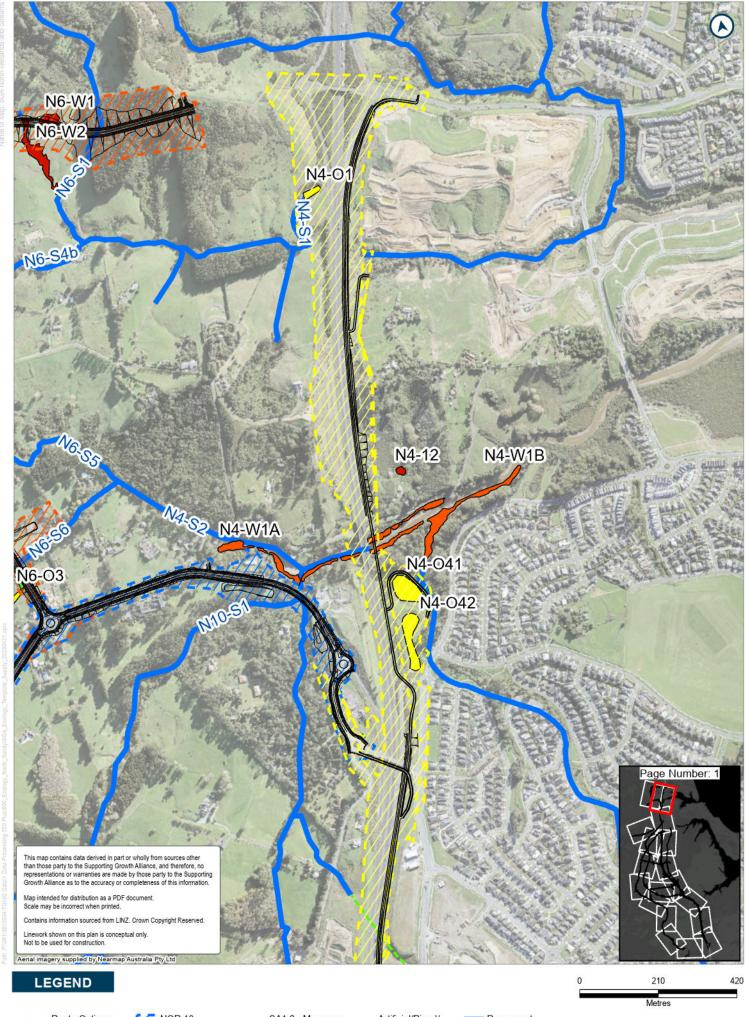
-Route Options

NOR 1

∠ NOR 4

NOR 8 NOR 12 EF - Exotic forest

S - Exotic scrub PL.3 - Planted native and/or amenity plantings TL.3 - Exotic treeland VS2 - Kānuka scrub/forest



Route Options
NOR 4
NOR 6

NOR 10
OW - Open water
EW - Exotic
Wetland

SA1.2 - Mangrove forest and scrub Artificial swale/ drainage ditch ---- Artificial/Piped/
Culvert
---- Bridge
Intermittent

Permanent