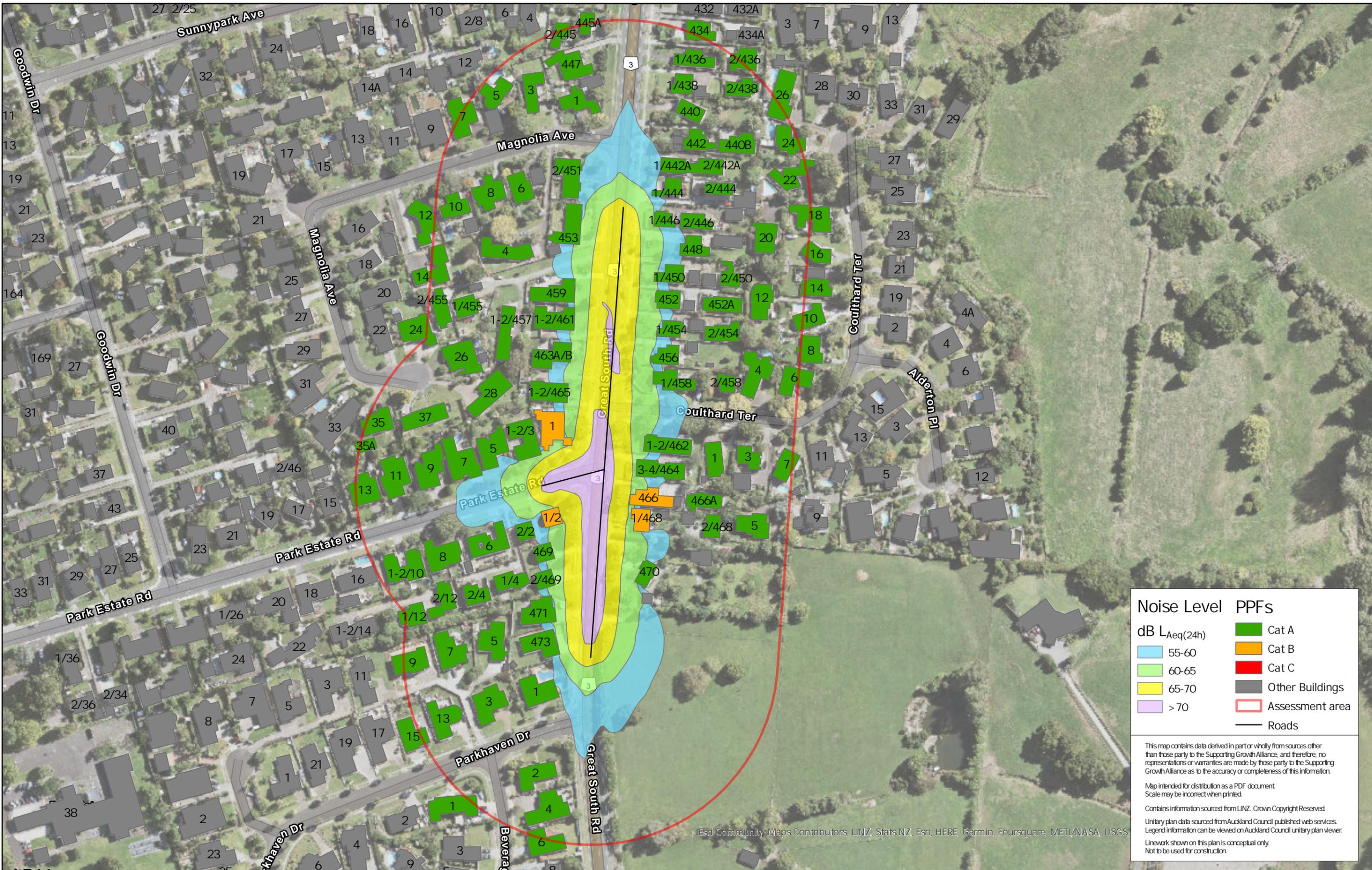


Date Printed: 7/04/2020 8:39AM

Name: allNoR_DoNothing

Path: C:\GIS\SGA_FTNSGA_FTIN_newaprx



Noise Level		PPFs	
dB L _{Aeq} (24h)			
55-60	[Light Blue Box]	Cat A	[Green Box]
60-65	[Light Green Box]	Cat B	[Orange Box]
65-70	[Yellow Box]	Cat C	[Red Box]
> 70	[Purple Box]	Other Buildings	[Grey Box]
		Assessment area	[Red Outline Box]
		Roads	[Black Line]

This map contains data derived in part or wholly from sources other than those party to the Supporting Growth Alliance, and therefore, no representations or warranties are made by those party to the Supporting Growth Alliance as to the accuracy or completeness of this information.


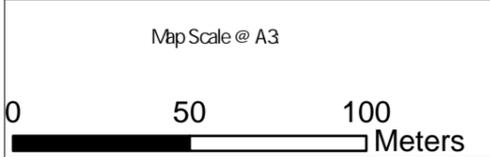
Map intended for distribution as a PDF document. Scale may be incorrect when printed.

Contains information sourced from LINZ. Crown Copyright Reserved.

Unitary plan data sourced from Auckland Council published web services. Legend information can be viewed on Auckland Council unitary plan viewer.

Linework shown on this plan is conceptual only. Not to be used for construction.

Esri, Community Maps Contributors, LINZ, Stats NZ, Esri, HERE, Garmin, Foursquare, METI/NASA, USGS



Revision	Author	Verified	Approved	Date	Title:
1	Author	DRAFT	DRAFT	dd/mm/yyyy	

Supporting Growth
NoR 1-H - Do-nothing Road Traffic Noise
 Working Plans of Te Tupu Ngatahi.
 For the purpose of INTERNAL workshops (not for wider distribution)

Client	Supporting Growth
Project	South FTN Package

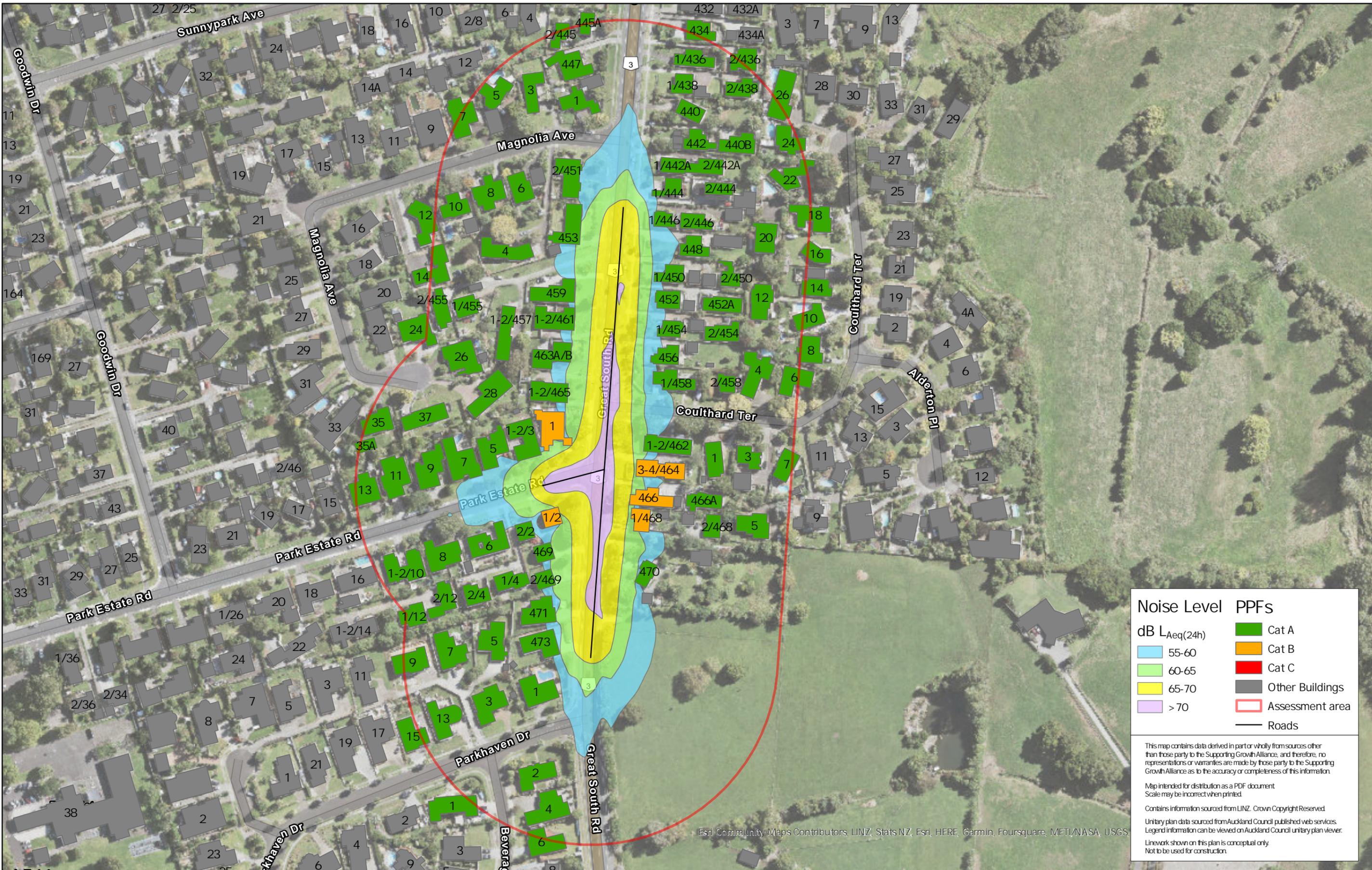


Discipline:	GIS
Drawing No:	SGA-XX-XX-004

Date Printed: 7/04/2020 8:39 AM

Name: allNoR_DoVn

Path: C:\GIS\SGA_FTNSGA_FTIN_newaprx



Noise Level		PPFs	
dB LAeq(24h)			
55-60		Cat A	
60-65		Cat B	
65-70		Cat C	
> 70		Other Buildings	
		Assessment area	
		Roads	

This map contains data derived in part or wholly from sources other than those party to the Supporting Growth Alliance, and therefore, no representations or warranties are made by those party to the Supporting Growth Alliance as to the accuracy or completeness of this information.

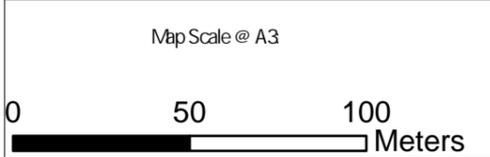
Map intended for distribution as a PDF document
Scale may be incorrect when printed.

Contains information sourced from LINZ. Crown Copyright Reserved.

Unitary plan data sourced from Auckland Council published web services.
Legend information can be viewed on Auckland Council unitary plan viewer.

Linework shown on this plan is conceptual only.
Not to be used for construction.

Esri, Community Maps Contributors, LINZ, Stats NZ, Esri, HERE, Garmin, Foursquare, METI/NASA, USGS



Revision	Author	Verified	Approved	Date	Title:
1	Author	DRAFT	DRAFT	dd/mm/yyyy	

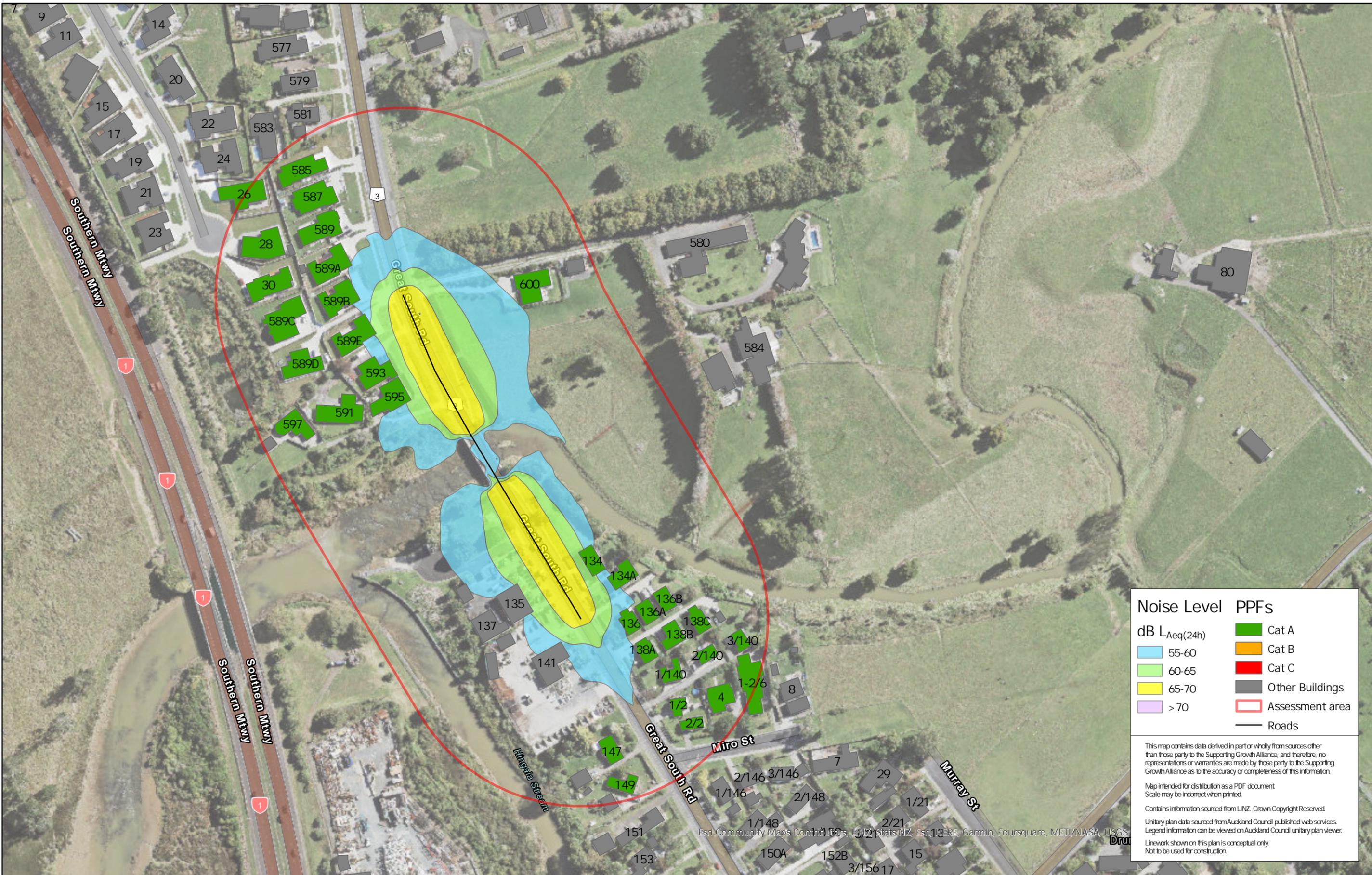
Supporting Growth
NoR 1-H - Do Minimum Road Traffic Noise

Working Plans of Te Tupu Ngatahi.
 For the purpose of INTERNAL workshops (not for wider distribution)

Client	Supporting Growth
Project	South FTN Package



Discipline:	GIS
Drawing No:	SGA-XX-XX-004



Noise Level PPFs	
dB LAeq(24h)	
55-60	Cat A
60-65	Cat B
65-70	Cat C
> 70	Other Buildings
	Assessment area
	Roads

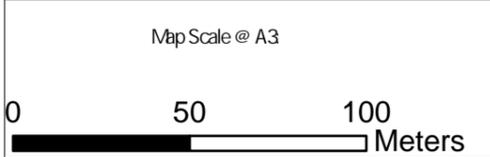
This map contains data derived in part or wholly from sources other than those party to the Supporting Growth Alliance, and therefore, no representations or warranties are made by those party to the Supporting Growth Alliance as to the accuracy or completeness of this information.

Map intended for distribution as a PDF document
Scale may be incorrect when printed.

Contains information sourced from LINZ. Crown Copyright Reserved.

Unitary plan data sourced from Auckland Council published web services.
Legend information can be viewed on Auckland Council unitary plan viewer.

Line work shown on this plan is conceptual only.
Not to be used for construction.



Revision	Author	Verified	Approved	Date
1	Author	DRAFT	DRAFT	dd/mm/yyyy

Supporting Growth
NoR 1-Bridge - Existing Road Traffic Noise

Working Plans of Te Tupu Ngatahi.
 For the purpose of INTERNAL workshops (not for wider distribution)

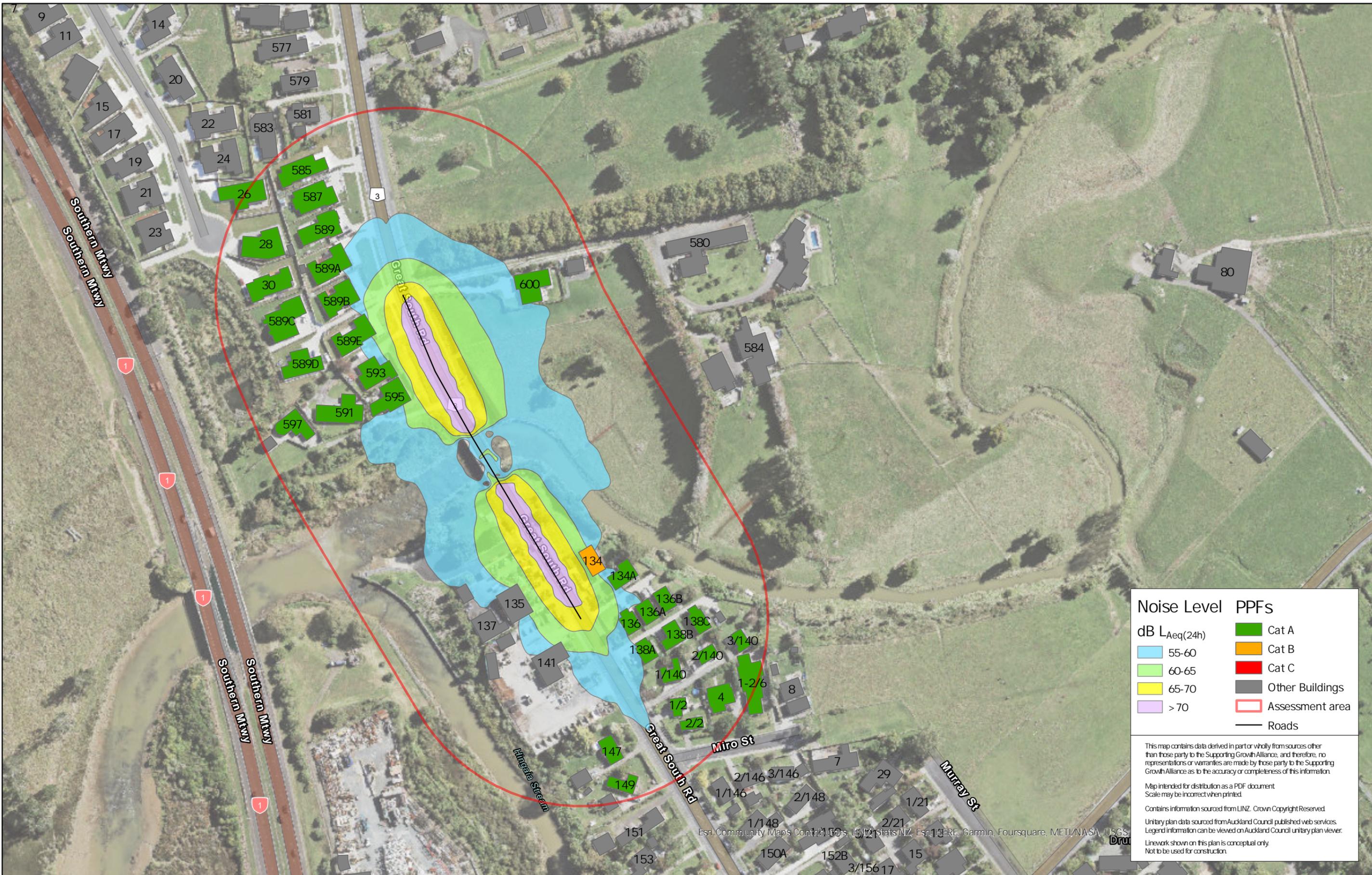
Client: Supporting Growth

Project: South FTN Package



Discipline: GIS

Drawing No: SGA-XX-XX-004



Noise Level	PPFs
dB LAeq(24h)	Cat A
55-60	Cat B
60-65	Cat C
65-70	Other Buildings
> 70	Assessment area
	Roads

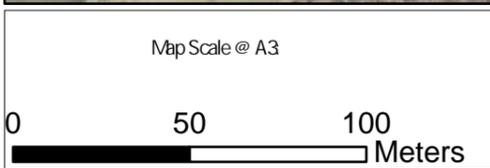
This map contains data derived in part or wholly from sources other than those party to the Supporting Growth Alliance, and therefore, no representations or warranties are made by those party to the Supporting Growth Alliance as to the accuracy or completeness of this information.

Map intended for distribution as a PDF document
Scale may be incorrect when printed.

Contains information sourced from LINZ. Crown Copyright Reserved.

Unitary plan data sourced from Auckland Council published web services.
Legend information can be viewed on Auckland Council unitary plan viewer.

Line work shown on this plan is conceptual only.
Not to be used for construction.



Revision	Author	Verified	Approved	Date
1	Author	DRAFT	DRAFT	dd/mm/yyyy

Supporting Growth
NoR 1-Bridge - Do-nothing Road Traffic Noise

Working Plans of Te Tupu Ngatahi.
 For the purpose of INTERNAL workshops (not for wider distribution)

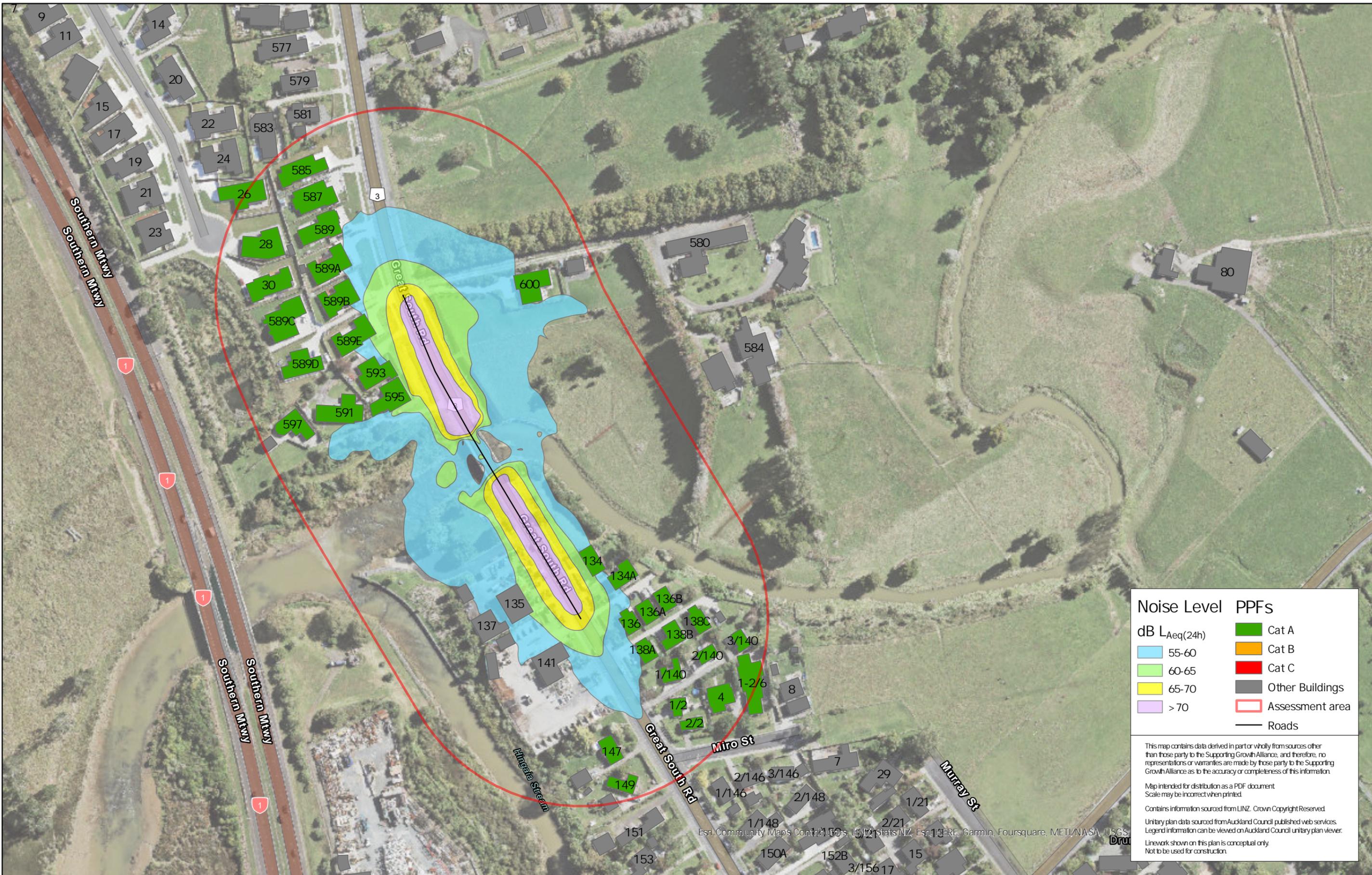
Client: Supporting Growth

Project: South FTN Package



Discipline: GIS

Drawing No: SGA-XX-XX-004



Noise Level		PPFs	
dB L _{Aeq} (24h)		Cat A	
55-60		Cat B	
60-65		Cat C	
65-70		Other Buildings	
> 70		Assessment area	
		Roads	

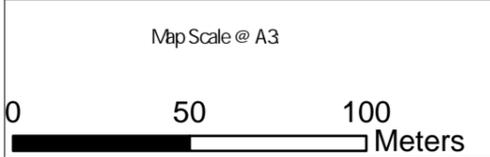
This map contains data derived in part or wholly from sources other than those party to the Supporting Growth Alliance, and therefore, no representations or warranties are made by those party to the Supporting Growth Alliance as to the accuracy or completeness of this information.

Map intended for distribution as a PDF document
Scale may be incorrect when printed.

Contains information sourced from LINZ. Crown Copyright Reserved.

Unitary plan data sourced from Auckland Council published web services.
Legend information can be viewed on Auckland Council unitary plan viewer.

Line work shown on this plan is conceptual only.
Not to be used for construction.



Revision	Author	Verified	Approved	Date
1	Author	DRAFT	DRAFT	dd/mm/yyyy

Supporting Growth
NoR 1-Bridge - Do Minimum Road Traffic Noise

Working Plans of Te Tupu Ngatahi.
 For the purpose of INTERNAL workshops (not for wider distribution)

Client: Supporting Growth
 Project: South FTN Package



Discipline: GIS
 Drawing No: SGA-XX-XX-004

Date Printed: 7/04/2020 8:39AM
Name: allNoR_Existing
Path: C:\GIS\SGA_FTNSGA_FTIN_new\aprx



Noise Level PPFs

dB L _{Aeq(24h)}	Cat A
55-60	Cat B
60-65	Cat C
65-70	Other Buildings
> 70	Assessment area
	Roads


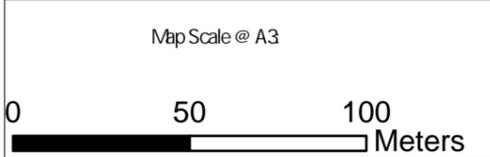
This map contains data derived in part or wholly from sources other than those party to the Supporting Growth Alliance, and therefore, no representations or warranties are made by those party to the Supporting Growth Alliance as to the accuracy or completeness of this information.

Map intended for distribution as a PDF document
Scale may be incorrect when printed.

Contains information sourced from LINZ. Crown Copyright Reserved.

Unitary plan data sourced from Auckland Council published web services.
Legend information can be viewed on Auckland Council unitary plan viewer.

Linework shown on this plan is conceptual only.
Not to be used for construction.



Revision	Author	Verified	Approved	Date
1	Author	DRAFT	DRAFT	dd/mm/yyyy

Supporting Growth
NoR 3 - Existing Road Traffic Noise

Working Plans of Te Tupu Ngatahi.
For the purpose of INTERNAL workshops (not for wider distribution)

Client: Supporting Growth

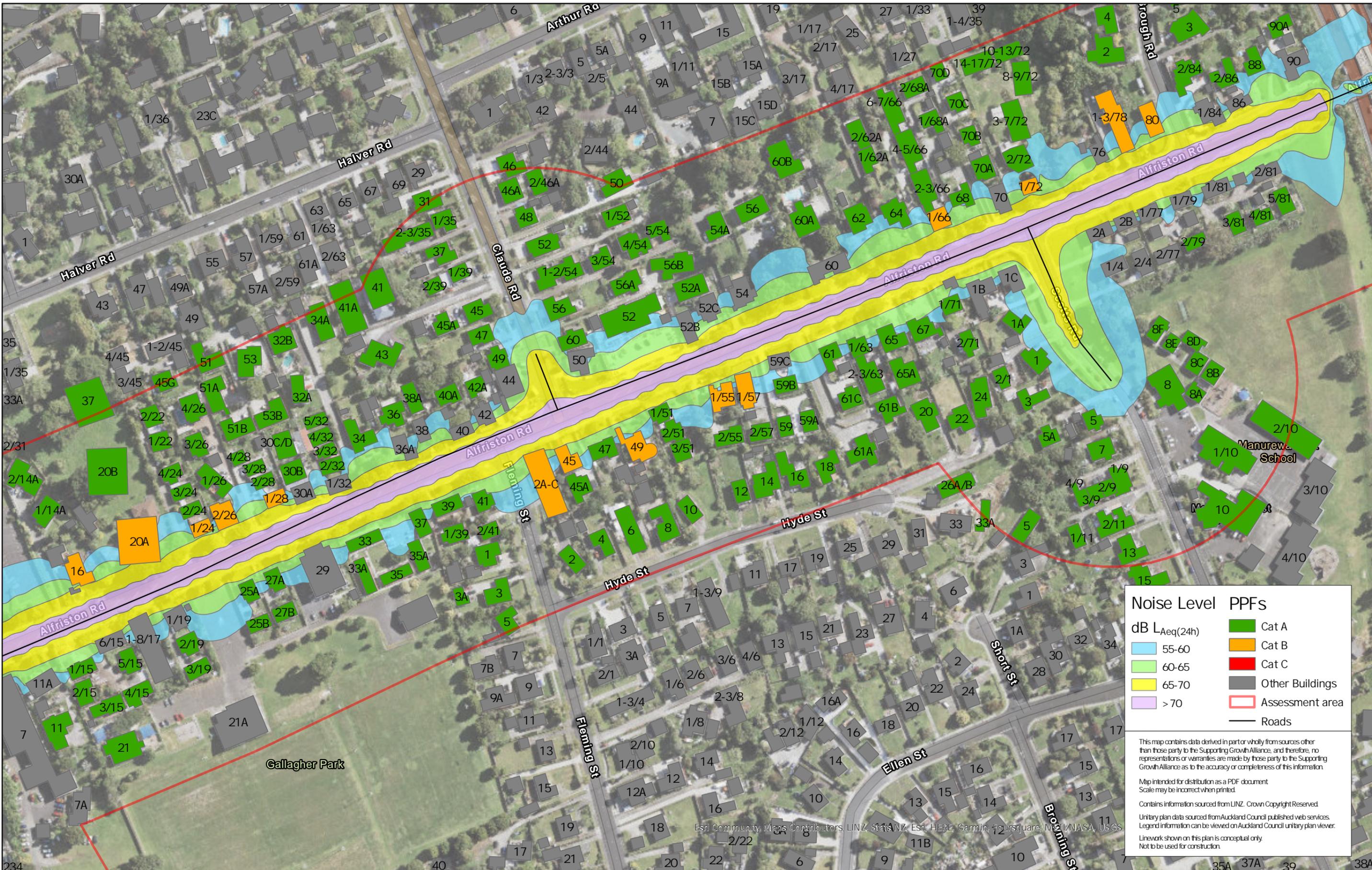
Project: South FTN Package



Discipline: GIS


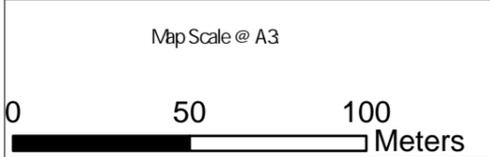
Drawing No: SGA-XX-XX-004

Date Printed: 7/04/2020 8:39AM
 Name: allNoR_DoNothing
 Path: C:\GIS\GISGA_FTNSGA_FTIN_newaprx



Noise Level PPFs	
dB L _{Aeq(24h)}	
55-60	Cat A
60-65	Cat B
65-70	Cat C
> 70	Other Buildings
	Assessment area
	Roads

This map contains data derived in part or wholly from sources other than those party to the Supporting Growth Alliance, and therefore, no representations or warranties are made by those party to the Supporting Growth Alliance as to the accuracy or completeness of this information.
 Map intended for distribution as a PDF document
 Scale may be incorrect when printed.
 Contains information sourced from LINZ. Crown Copyright Reserved.
 Unitary plan data sourced from Auckland Council published web services.
 Legend information can be viewed on Auckland Council unitary plan viewer.
 Linework shown on this plan is conceptual only.
 Not to be used for construction.



Revision	Author	Verified	Approved	Date
1	Author	DRAFT	DRAFT	dd/mm/yyyy

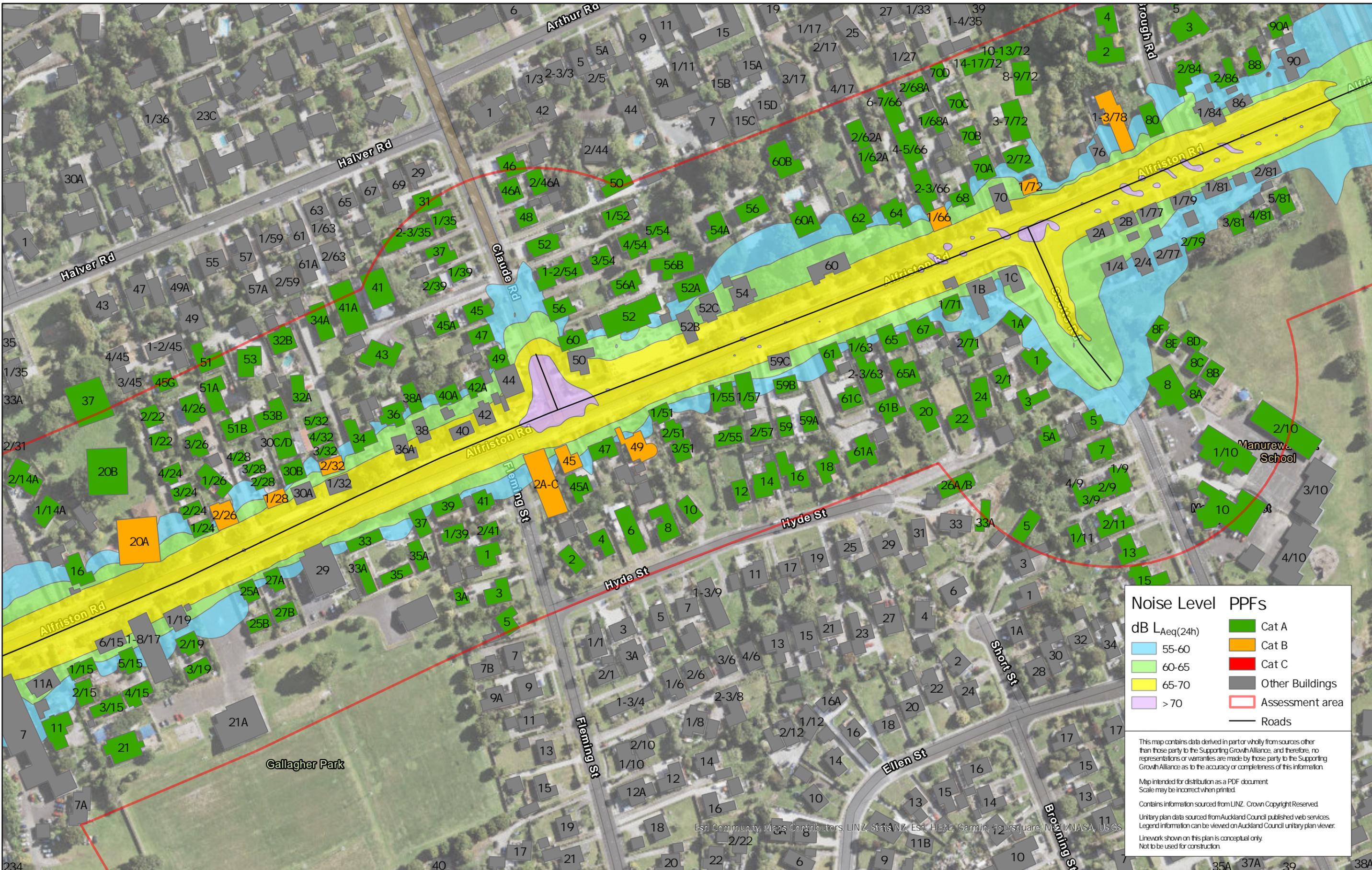
Title: Supporting Growth
 NoR 3 - Do-nothing Road Traffic Noise
 Working Plans of Te Tupu Ngatahi.
 For the purpose of INTERNAL workshops (not for wider distribution)

Client: Supporting Growth
Project: South FTN Package



Discipline: GIS
Drawing No: SGA-XX-XX-004

Date Printed: 7/04/2020 8:39AM
Name: aInoR_DoVIn
Path: C:\GIS\SGA_FTNSGA_FTIN_newaprx



Noise Level PPFs

dB L _{Aeq(24h)}	Cat A
55-60	Cat B
60-65	Cat C
65-70	Other Buildings
> 70	Assessment area
	Roads



This map contains data derived in part or wholly from sources other than those party to the Supporting Growth Alliance, and therefore, no representations or warranties are made by those party to the Supporting Growth Alliance as to the accuracy or completeness of this information.

Map intended for distribution as a PDF document
Scale may be incorrect when printed.

Contains information sourced from LINZ. Crown Copyright Reserved.

Unitary plan data sourced from Auckland Council published web services.
Legend information can be viewed on Auckland Council unitary plan viewer.

Linework shown on this plan is conceptual only.
Not to be used for construction.



Revision	Author	Verified	Approved	Date
1	Author	DRAFT	DRAFT	dd/mm/yyyy

Title: Supporting Growth
NoR 3 - Do Minimum Road Traffic Noise

Working Plans of Te Tupu Ngatahi.
For the purpose of INTERNAL workshops (not for wider distribution)

Client: Supporting Growth

Project: South FTN Package



Discipline: GIS


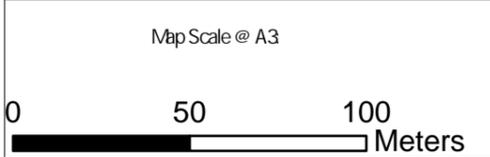
Drawing No: SGA-XX-XX-004

Date Printed: 7/04/2020 8:39AM
 Name: NoR4_Existing(CuPopessRd)
 Path: C:\GIS\SGA_FTNSGA_FTIN_newaprx



Noise Level PPFs	
dB L _{Aeq} (24h)	PPFs
55-60	Cat A
60-65	Cat B
65-70	Cat C
> 70	Other Buildings
	Assessment area
	Roads

This map contains data derived in part or wholly from sources other than those party to the Supporting Growth Alliance, and therefore, no representations or warranties are made by those party to the Supporting Growth Alliance as to the accuracy or completeness of this information.
 Map intended for distribution as a PDF document. Scale may be incorrect when printed.
 Contains information sourced from LINZ. Crown Copyright Reserved.
 Unitary plan data sourced from Auckland Council published web services. Legend information can be viewed on Auckland Council unitary plan viewer.
 Line work shown on this plan is conceptual only. Not to be used for construction.



Revision	Author	Verified	Approved	Date
1	Author	DRAFT	DRAFT	dd/mm/yyyy

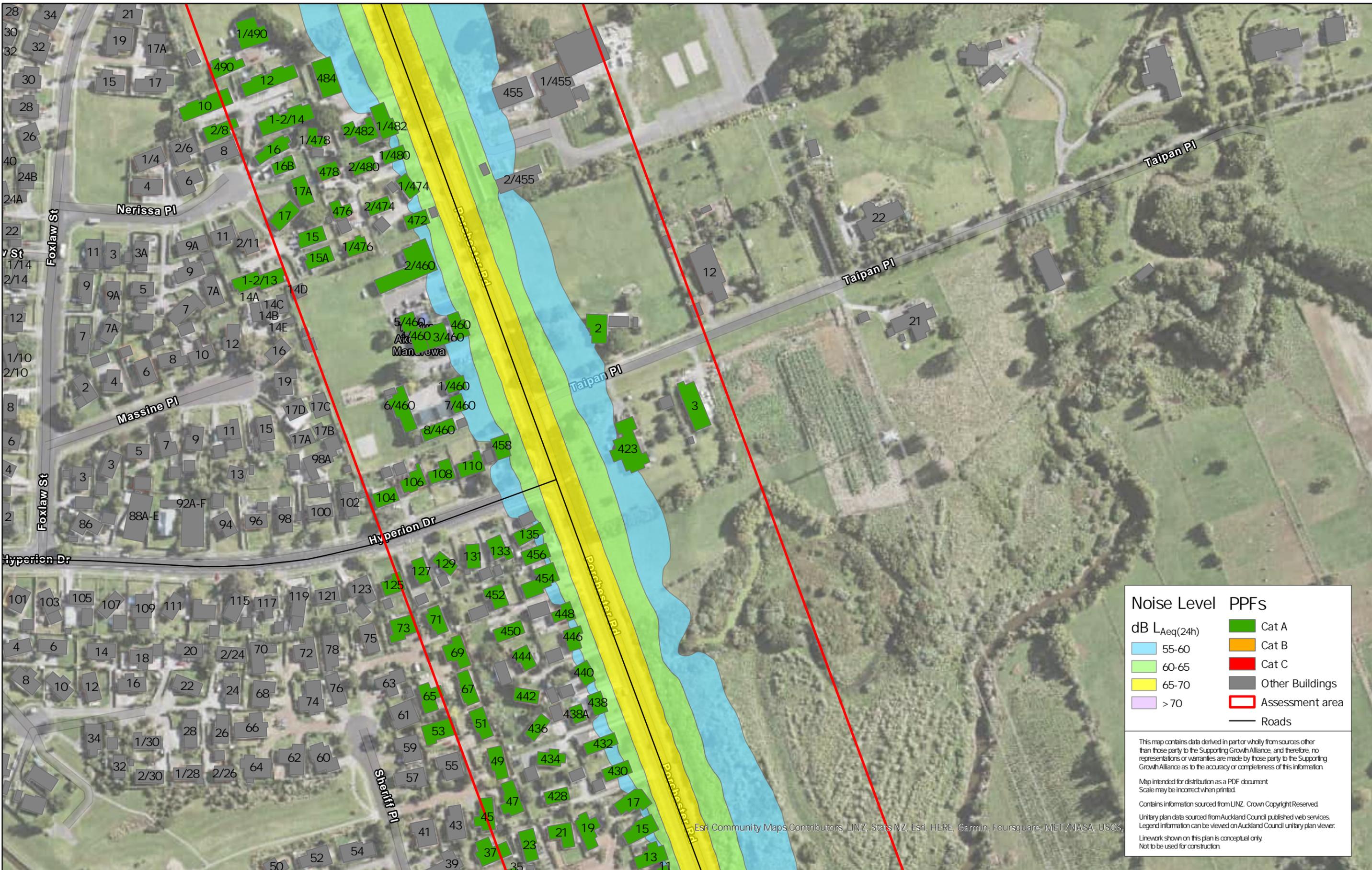
Title: Supporting Growth
NoR 4 - Existing Road Traffic Noise
 Working Plans of Te Tupu Ngatahi.
 For the purpose of INTERNAL workshops (not for wider distribution)

Client: Supporting Growth
Project: South FTN Package





Discipline: GIS
Drawing No: SGA-XX-XX-004

Name: NoR4_Existing(CuPopessRd) Date Printed: 7/04/2020 8:39AM
 Path: C:\GIS\SGA_FTNSGA_FTIN_newaprx



Noise Level PPFs	
dB LAeq(24h)	Cat A
55-60	Cat B
60-65	Cat C
65-70	Other Buildings
> 70	Assessment area
	Roads

This map contains data derived in part or wholly from sources other than those party to the Supporting Growth Alliance, and therefore, no representations or warranties are made by those party to the Supporting Growth Alliance as to the accuracy or completeness of this information.
 Map intended for distribution as a PDF document. Scale may be incorrect when printed.
 Contains information sourced from LINZ. Crown Copyright Reserved.
 Unitary plan data sourced from Auckland Council published web services. Legend information can be viewed on Auckland Council unitary plan viewer.
 Line work shown on this plan is conceptual only. Not to be used for construction.



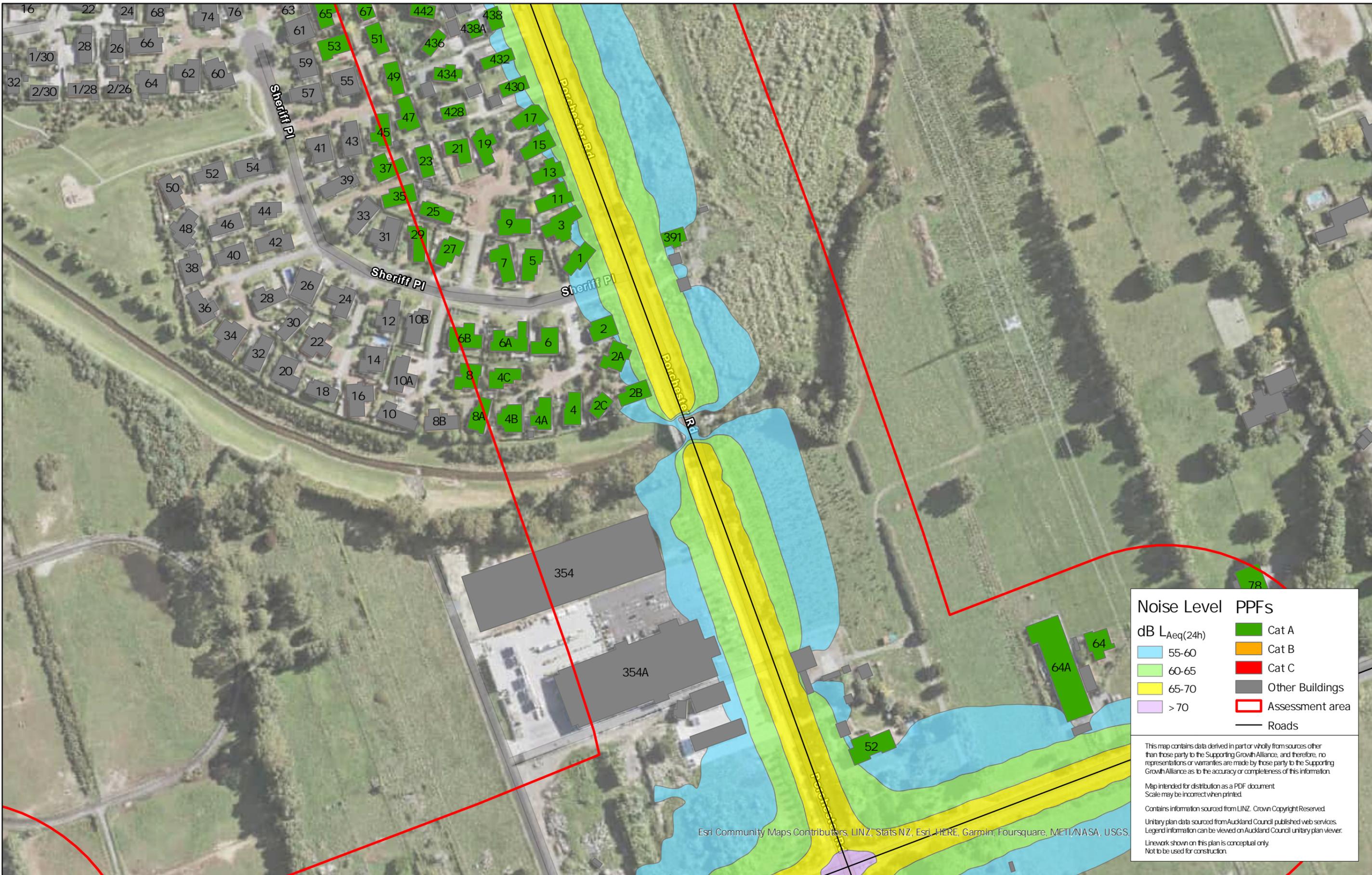
Revision	Author	Verified	Approved	Date	Title
1	Author	DRAFT	DRAFT	dd/mm/yyyy	

Supporting Growth
NoR 4 - Existing Road Traffic Noise
 Working Plans of Te Tupu Ngatahi.
 For the purpose of INTERNAL workshops (not for wider distribution)

Client: Supporting Growth
 Project: South FTN Package



Discipline: GIS
 Drawing No: SGA-XX-XX-004



Noise Level PPFs

dB $L_{Aeq}(24h)$	Cat A
55-60	Cat B
60-65	Cat C
65-70	Other Buildings
> 70	Assessment area
	Roads

This map contains data derived in part or wholly from sources other than those party to the Supporting Growth Alliance, and therefore, no representations or warranties are made by those party to the Supporting Growth Alliance as to the accuracy or completeness of this information.


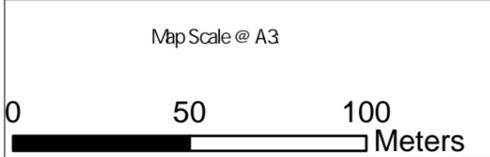
Map intended for distribution as a PDF document
Scale may be incorrect when printed.

Contains information sourced from LINZ. Crown Copyright Reserved.

Unitary plan data sourced from Auckland Council published web services.
Legend information can be viewed on Auckland Council unitary plan viewer.

Linework shown on this plan is conceptual only.
Not to be used for construction.

Esri Community Maps Contributors, LINZ, Stats NZ, Esri, HERE, Garmin, Foursquare, METI/NASA, USGS.



Revision	Author	Verified	Approved	Date
1	Author	DRAFT	DRAFT	dd/mm/yyyy

Supporting Growth
NoR 4 - Existing Road Traffic Noise

Working Plans of Te Tupu Ngatahi.
 For the purpose of INTERNAL workshops (not for wider distribution)

Client: Supporting Growth

Project: South FTN Package



Discipline: GIS

Drawing No: SGA-XX-XX-004


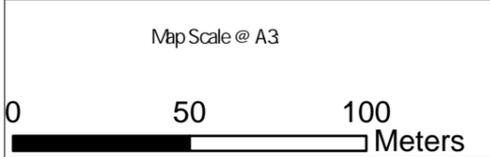
Name: NoR4_Existing(CuPopesRd) Date Printed: 7/04/2020 8:39 AM
 Path: C:\GIS\SGA_FTNSGA_FTIN_new\aprx



Noise Level		PPFs	
dB L _{Aeq(24h)}		■	Cat A
■	55-60	■	Cat B
■	60-65	■	Cat C
■	65-70	■	Other Buildings
■	> 70		Assessment area
			Roads

This map contains data derived in part or wholly from sources other than those party to the Supporting Growth Alliance, and therefore, no representations or warranties are made by those party to the Supporting Growth Alliance as to the accuracy or completeness of this information.
 Map intended for distribution as a PDF document. Scale may be incorrect when printed.
 Contains information sourced from LINZ. Crown Copyright Reserved.
 Unitary plan data sourced from Auckland Council published web services. Legend information can be viewed on Auckland Council unitary plan viewer.
 Linework shown on this plan is conceptual only. Not to be used for construction.

Esri Community Maps Contributors, LINZ, Stats NZ, Esri, HERE, Garmin, Foursquare, METI/NASA, USGS



Revision	Author	Verified	Approved	Date
1	Author	DRAFT	DRAFT	dd/mm/yyyy

Title: Supporting Growth
NoR 4 - Existing Road Traffic Noise
 Working Plans of Te Tupu Ngatahi.
 For the purpose of INTERNAL workshops (not for wider distribution)

Client: Supporting Growth
Project: South FTN Package

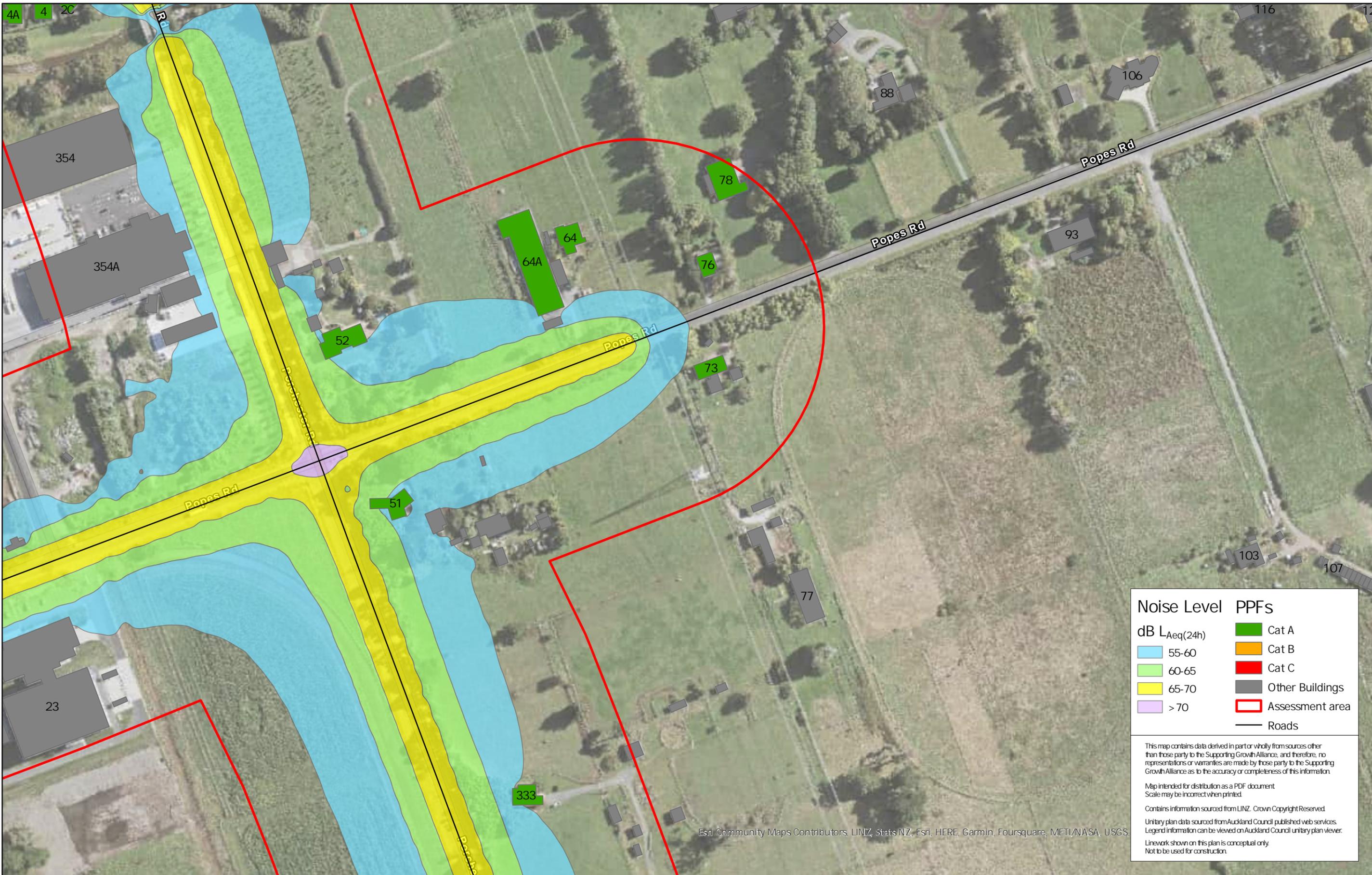


Discipline: GIS
Drawing No: SGA-XX-XX-004

Date Printed: 7/04/2020 8:39AM

Name: NoR4_Existing(C:\PopesRd)

Path: C:\GIS\SGA_FTNSGA_FTIN_new\aprx



Noise Level		PPFs	
dB L _{Aeq} (24h)		Cat A	
55-60		Cat B	
60-65		Cat C	
65-70		Other Buildings	
> 70		Assessment area	
		Roads	

This map contains data derived in part or wholly from sources other than those party to the Supporting Growth Alliance, and therefore, no representations or warranties are made by those party to the Supporting Growth Alliance as to the accuracy or completeness of this information.

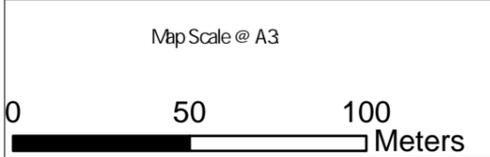
Map intended for distribution as a PDF document
Scale may be incorrect when printed.

Contains information sourced from LINZ. Crown Copyright Reserved.

Unitary plan data sourced from Auckland Council published web services.
Legend information can be viewed on Auckland Council unitary plan viewer.

Linework shown on this plan is conceptual only.
Not to be used for construction.

Esri, Community Maps Contributors, LINZ, Stats NZ, Esri, HERE, Garmin, Foursquare, METI/NASA, USGS



Revision	Author	Verified	Approved	Date
1	Author	DRAFT	DRAFT	dd/mm/yyyy

Supporting Growth
NoR 4 - Existing Road Traffic Noise

Working Plans of Te Tupu Ngatahi.
 For the purpose of INTERNAL workshops (not for wider distribution)

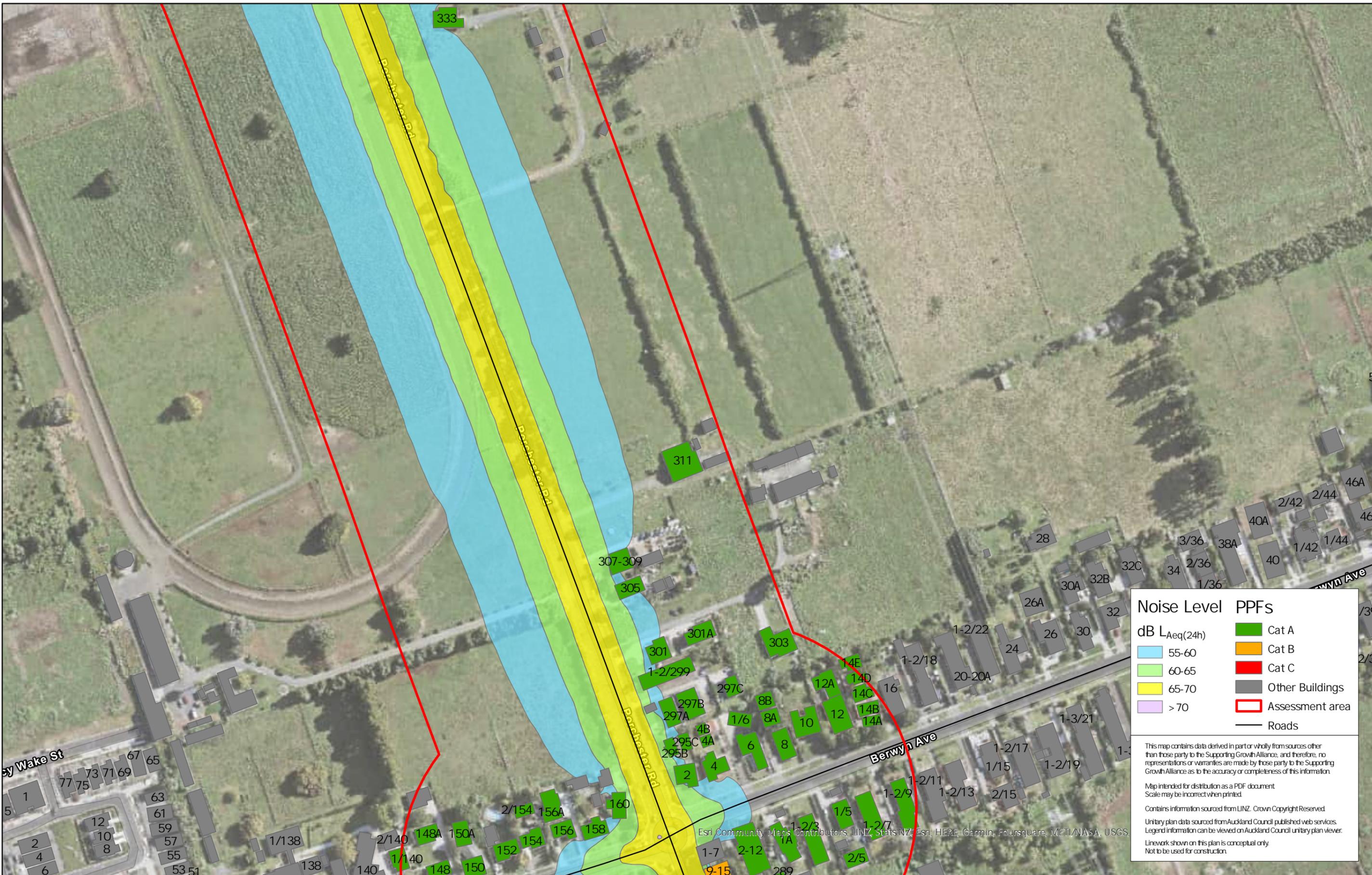
Client: Supporting Growth

Project: South FTN Package



Discipline: GIS

Drawing No: SGA-XX-XX-004



Noise Level PPFs

dB L _{Aeq(24h)}	Cat A
55-60	Cat B
60-65	Cat C
65-70	Other Buildings
> 70	Assessment area
	Roads


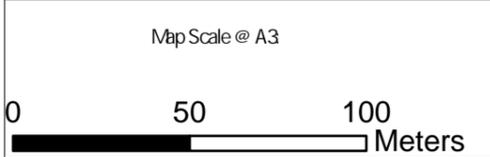
This map contains data derived in part or wholly from sources other than those party to the Supporting Growth Alliance, and therefore, no representations or warranties are made by those party to the Supporting Growth Alliance as to the accuracy or completeness of this information.

Map intended for distribution as a PDF document
Scale may be incorrect when printed.

Contains information sourced from LINZ. Crown Copyright Reserved.

Unitary plan data sourced from Auckland Council published web services.
Legend information can be viewed on Auckland Council unitary plan viewer.

Line work shown on this plan is conceptual only.
Not to be used for construction.



Revision	Author	Verified	Approved	Date
1	Author	DRAFT	DRAFT	dd/mm/yyyy

Supporting Growth
NoR 4 - Existing Road Traffic Noise

Working Plans of Te Tupu Ngatahi.
 For the purpose of INTERNAL workshops (not for wider distribution)

Client: Supporting Growth

Project: South FTN Package



Discipline: GIS

Drawing No: SGA-XX-XX-004