Proposed amendments to Auckland Unitary Plan GIS Viewer (Plan maps)


Whau Local Board area

Notes:


1. Amend the Historic Heritage Overlay Extent of Place maps on the Plan maps as shown

Local Board Area:	Whau
ID:	00176
Place name and/or description	Residence
Subject property:	33 Akehurst Avenue, New Lynn
Legal Description:	LOT 94 DP 8234
Proposed changes:	Delete extent of place from Plan maps.

Proposed extent of place:




Existing extent of place:



Local Board Area:	Whau
ID:	01612
Place name and/or description	Green Bay Mission (former)/Blockhouse Bay Baptist Church
Subject property:	504-506 Blockhouse Bay Road, Blockhouse Bay
Legal Description:	LOT 2 DP 61718; LOT 73 DP 41822; LOT 74 DP 41822; LOT 75 DP 41822; road reserve
Proposed changes:	I extent of place to area shown in blue cross-hatching.

Proposed extent of place:



Existing extent of place:

