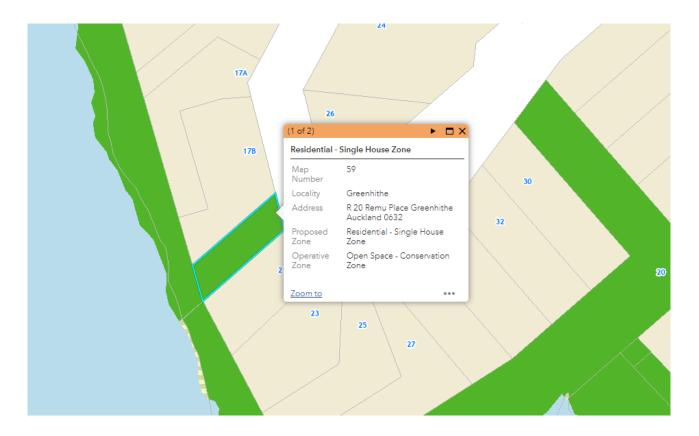
How to use the GIS Viewer?

Operative Plan Change 60 -Open Space (2020) and Other Rezoning Matters









Operative Plan Change 60 – Open Space (2020) and Other Rezoning Matters in the Auckland Unitary Plan (Operative)

View legend

A legend displays the meaning of the symbols used to represent features on the map. Legends consist of examples of the symbols on the map with labels containing explanatory text. Legends have patches that show examples of the map symbols. Often, legend patches are points, straight lines, or rectangles that match the map symbols. The layer author may have customized the legend patches; for example, some areas are represented with patches of another shape, or rivers are drawn with a sinuous rather than a straight line.

The legend opens in the side pane and displays information about each layer that is visible at the current map scale or time range. Not all layers contain legend information.

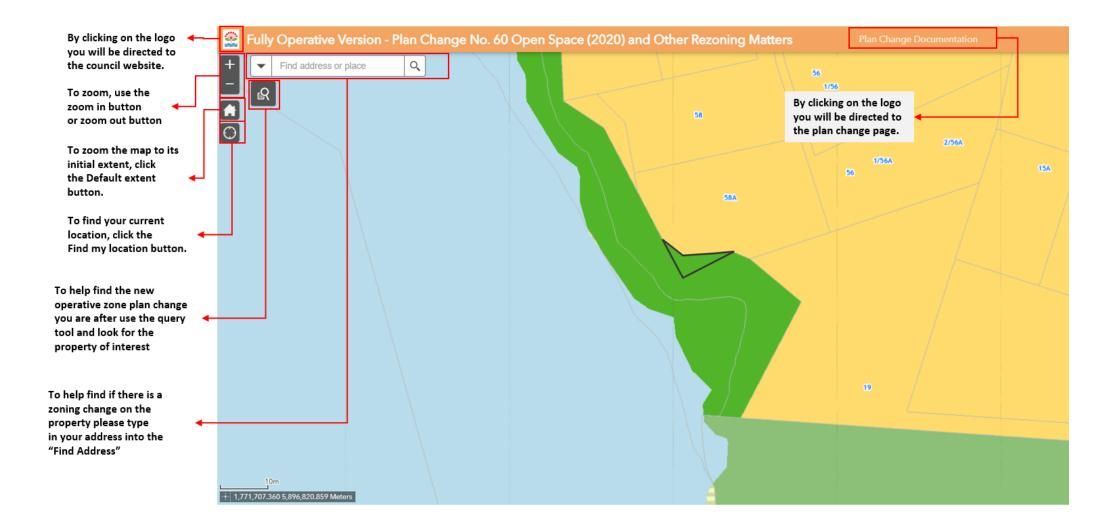
Lege	nd	*	
	rative Version Plan Change 60 - Open e (2020) and Other Rezoning Matters - rol		
P _	Addition of Height Variation Control (19.5m)		
2	Removal of Height Variation Control (19.5m)		
PC60) Open Space Operative - Outline		
\square			
PC60) Open Space Operative - Zones		
	Business - Light Industry Zone		
	Business - Mixed Use Zone		
	Business - Town Centre Zone, Residential - Mixed Housing Urban Zone		
	Open Space - Community Zone		
	Open Space - Conservation Zone		
	Open Space - Informal Recreation Zone		
	Open Space - Sport and Active Recreation Zone		
	Residential - Mixed Housing Suburban Zone		
	Residential - Mixed Housing Urban Zone		
	Residential - Single House Zone		
	Residential - Terrace Housing and Apartment Buildings Zone	t	
	Rural - Rural Coastal Zone, Whangateau to Waiwera coastal area		
\square	Special Purpose - Cemetery Zone		
	Road		
Unita	ary Plan Underlying Zones		
Zones			
	Residential - Large Lot Zone		
	Residential - Rural and Coastal Settlement Zone		
	Residential - Single House Zone		
	Residential - Mixed Housing Suburban Zone		

Address Finder

Find address	Q
--------------	---

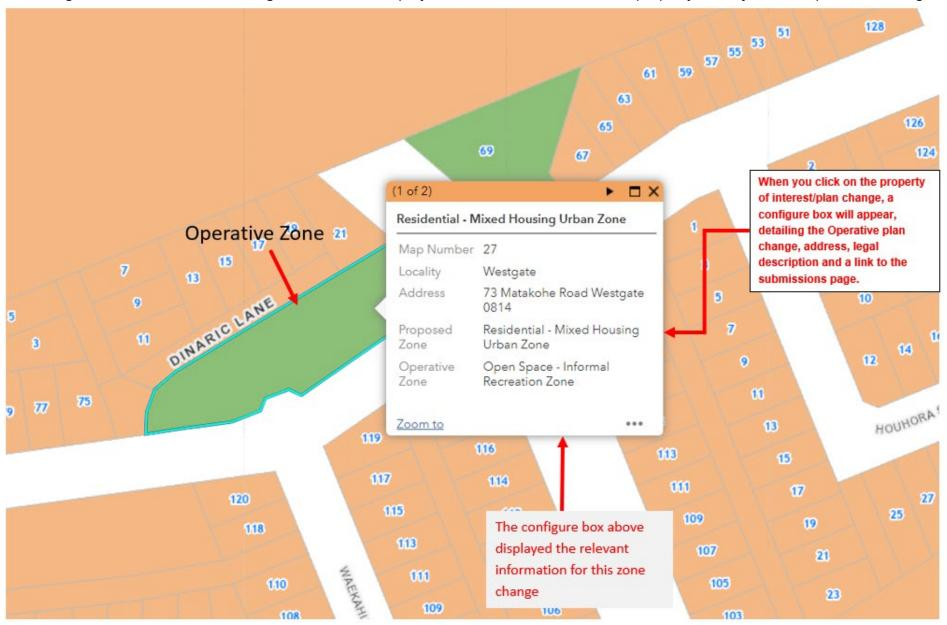
To help find if there is a zone change on the property please type in your address into the "Find Address" box and wait until it appears. Then click on the address. Enter keywords into the <u>search</u> box at the top of Map Viewer to find locations on the map, such as addresses, places, and points of interest.

To zoom, use the Zoom in button + or the Zoom		
out button —, the mouse and scroll wheel, or the		
arrow keys on the keyboard. To zoom in, you can also		
press the Shift key while dragging a box on the map.		
To zoom the map to its initial extent, click		
the Default extent button 🛱. You can also browse		
the map to a predefined extent through a <u>bookmark</u> .		
To find your event to estion which the Find you		
To find your current location, click the Find my		
location button Θ . You may need to authorize the		
site to access your location information. Your results		
may vary based on your connection type, Internet		
service provider, physical location, network, and		
browser.		
The Query widget allows you to retrieve information		
from source data by executing a predefined query. In		
this case, we can retrieve data from the Decision		
open space layer and can manually search for the		
feature you are looking for.		



How to use the GIS Viewer?

The figures below shows the configure box which displays information about the area, property of subject and Operative zoning





Find out more: **phone 09 3**01 0101 or visit **aucklandcouncil.govt.nz**/