

RECORD OF TITLE UNDER LAND TRANSFER ACT 2017 FREEHOLD

Search Copy



Identifier

Land Registration District North Auckland Date Issued 26 July 2019

888401

Prior References

NA777/299

Estate

Fee Simple

Area

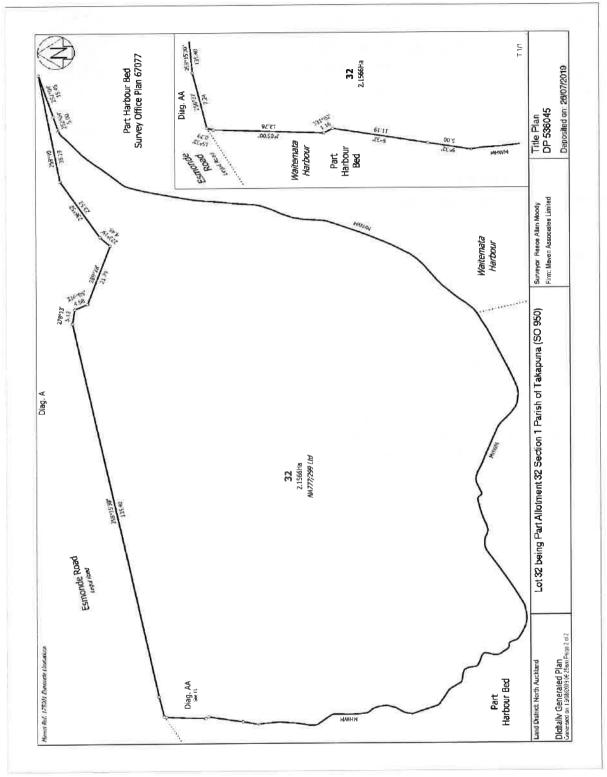
2.1566 hectares more or less Legal Description Lot 32 Deposited Plan 536045

Registered Owners

Harbourside Church Property Trust Board

Interests

A256160 Certifying the line of a trunk sewer - 7.11.1967 at 9.00 am 11685225.3 Mortgage to China Construction Bank (New Zealand) Limited - 5.3.2020 at 4:28 pm 11700074.1 CAVEAT BY XU XIN - 5.3.2020 at 4:47 pm







Title Plan - LT 536045

Survey Number

LT 536045

Surveyor Reference

175001 Esmonde Limitations

Surveyor

Reece Allan Moody

Survey Firm

Maven Associates Limited

Surveyor Declaration I Reece Allan Moody, being a licensed cadastral surveyor, certify that:

(a) this dataset provided by me and its related survey are accurate, correct and in accordance with the

Cadastral Survey Act 2002 and the Rules for Cadastral Survey 2010, and (b)the survey was undertaken by me or under my personal direction.

Declared on 10 May 2019 06:22 AM

Survey Details

Dataset Description Lot 32 being Part Allotment 32 Section 1 Parish of Takapuna (SO 950)

Status

Approved as to Survey

Land District

North Auckland

Survey Class

Class A

Submitted Date

10/05/2019

Survey Approval Date 30/05/2019

Deposit Date

Territorial Authorities

Auckland Council

Comprised In

RT NA777/299 Ltd

Created Parcels

Parcels

Total Area

Lot 32 Deposited Plan 536045

Parcel Intent

Area

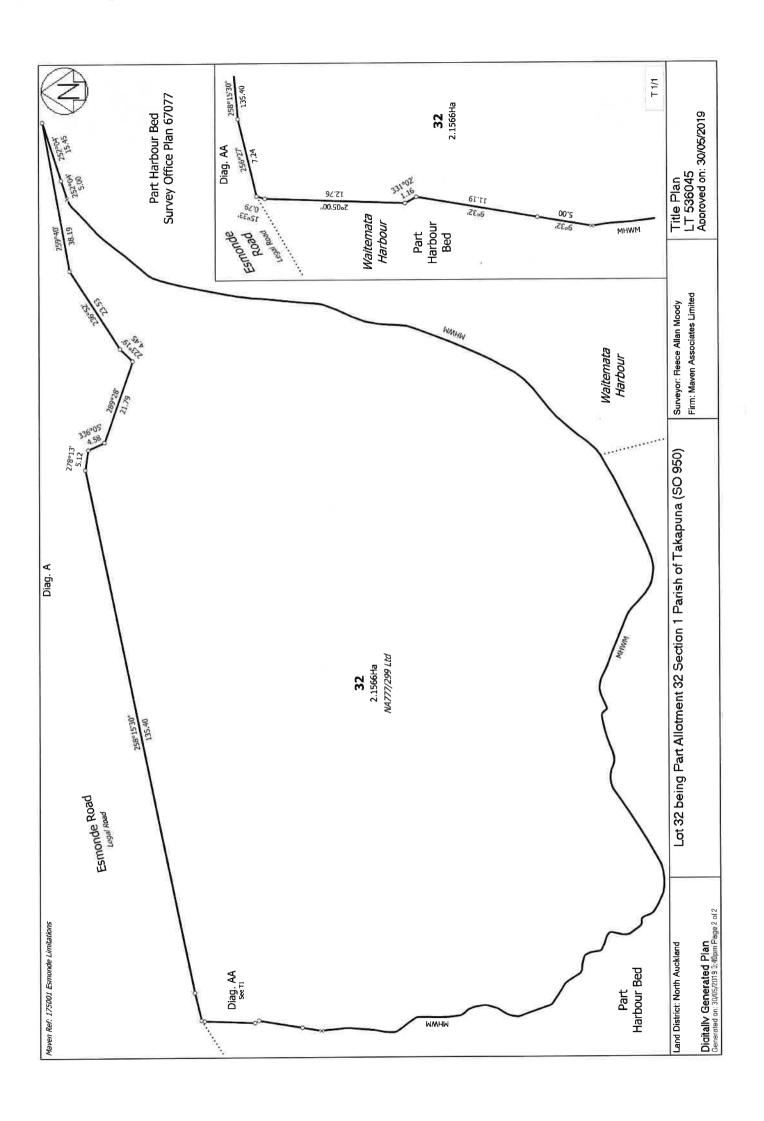
RT Reference

888401

Fee Simple Title

2.1566 Ha

2.1566 Ha







Instrument Type	Mortgage
Instrument No	11685225.3
Status	Registered

Date & Time Lodged 05 March 2020 16:28 Lodged By Russo, Chantelle Ann

Affected Records of Title Land District
888401 North Auckland

Mortgagors

Harbourside Church Property Trust Board

Mortgagees Share

China Construction Bank (New Zealand) Limited

Mortgage Details

Memorandum Number 2015/4326

Priority Amount \$ 54,750,000 plus interest

This mortgage incorporates the provisions of the above memorandum registered pursuant to Section 209 of the Land Transfer Act 2017

Mortgagor Certifications

I certify that I have the authority to act for the Mortgagor and that the party has the legal capacity to authorise me to Voldege this instrument

I certify that I have taken reasonable steps to confirm the identity of the person who gave me authority to lodge this \overline{V} instrument

I certify that any statutory provisions specified by the Registrar for this class of instrument have been complied with $\overline{\mathbf{V}}$ or do not apply

I certify that I hold evidence showing the truth of the certifications I have given and will retain that evidence for the \overline{V} prescribed period

Signature

Signed by Zelda Emily Gower as Mortgagor Representative on 03/03/2020 12:34 PM

Mortgagee Certifications

I certify that I have the authority to act for the Mortgagee and that the party has the legal capacity to authorise me to $\overline{\mathbf{V}}$ lodge this instrument

I certify that I have taken reasonable steps to confirm the identity of the person who gave me authority to lodge this \blacksquare instrument

I certify that any statutory provisions specified by the Registrar for this class of instrument have been complied with $\overline{\mathbf{V}}$ or do not apply

I certify that I hold evidence showing the truth of the certifications I have given and will retain that evidence for the prescribed period





Signature

Signed by Simon James Munday as Mortgagee Representative on 04/03/2020 04:24 PM

*** End of Report ***





Instrument Type Caveat against dealings with land under Section 138 Land Transfer Act 2017

Instrument No 11700074.1 Status Registered

Date & Time Lodged 05 March 2020 16:47
Lodged By Adams, Victoria Frances

Affected Records of Title888401
North Auckland

Registered Owner

Harbourside Church Property Trust Board

Caveator

Xu Xin

Estate or Interest claimed

Agreement for Sale and Purchase dated 26/10/2018 between the Registered Owner Harbourside Church Property Trust Board as vendor and the Caveator Xu Xin as purchaser

Notice

Take notice that the Caveator forbids the registration of any instrument, or the recording of any matter in the register that transfers, charges, or prejudicially affects the estate or interest protected by this caveat until this caveat is withdrawn by the Caveator, removed by order of the High Court, or until the same has lapsed under the provisions of section 143 of the Land Transfer Act 2017.

Address for Service of Caveator

Xu Xin

C/- Brookfields Lawyers

Level 9, Tower One, 205 Queen Street

Auckland

New Zealand

1010

Address for Registered Owner

Harbourside Church Property Trust Board

C/- Simpson Grierson

Level 27, 88 Shortland Street

Auckland

New Zealand

1010

Caveator Certifications





Caveator Certifications

I certify that I have the authority to act for the Caveator and that the party has the legal capacity to authorise me to lodge this instrument

I certify that I have taken reasonable steps to confirm the identity of the person who gave me authority to lodge this instrument

I certify that any statutory provisions specified by the Registrar for this class of instrument have been complied with or do not apply

I certify that I hold evidence showing the truth of the certifications I have given and will retain that evidence for the prescribed period

Signature

Signed by Deborah Jane Miller as Caveator Representative on 28/02/2020 03:02 PM

*** End of Report ***

HCEC A256160 Housing
Cpy - 01/01, Pgs - 012, 19/02/03, 12:48

A256160 HCEC

FIRST SCHEDULE

DESCRIPTION OF TRUNK SEWER NO. 7A SITUATED IN THE CITY OF TAKAPUNA AND IN THE BOROUGH OF EAST COAST BAYS, AND SHOWN ON RECORD PLANS NUMBERED 7A, 12, 14 and 15.

Trunk Sewer No. 7A commences at Manhole 285 in Trunk Sewer No. 7 Sidemouth Street, Mairangi Bay and proceeds in a generally south-easterly direction, following the foreshore of the Hauraki Gulf to Campbells Bay. The trunk sewer then traverses private property to Huntly Road from where it follows Beach Road, generally along the eastern side to Pumping Station No. 10 in Castor Bay.

The trunk sewer consists of 17" diameter reinforced concrete pipes in trench around the foreshore from Manhole 285 to Manhde 292. From Manhole 292 to Manhole 300 the sewer consists of 13½" diameter reinforced concrete pipes in trench, and from this latter manhole to Manhole 306 the sewer consists of 10½" diameter reinforced concrete pipes of similar construction. From Manhole 306 the trunk sewer consists of 9" diameter concrete-lined steel pipes in trench to Pumping station No. 10.

An emergency overflow outfall extends from Manhole 289 in 12" diameter reinforced concrete oipes in trench to below low water.

7. Hu

A 256, 60

FIRST SCHEDULE

DESCRIPTION OF TRUNK SEWER NO. 3 SITUATED IN THE CITY OF TAKAPUNA - RECORD PLANS NUMBERED 34, 35, 43.

Trunk Sewer No. 3 commences at Pumping Station No. 4 and proceeds generally in a southerly and south-easterly direction following the western side of Barry's Point Peninsular, crossing Barry's Point Road approximately four chains north of its inter-section with the motorway link to Esmonde Road. From this point it runs parallel to Esmonde Road on the northern side to cross this road at a point approximately 28 chains from Lake Road. The trunk sewer then follows the eastern shore of Shoal Bay to Harley Road, from where it proceeds in a generally south-easterly direction to Pumping Station No. 3 in Northboro Road, where it terminates.

From the inlet manhole to Pumping Station No. 4 to the north tunnel portal near Hart Road the trunk sewer consists of 31½" dia. reinforced concrete pipes in trench except for the sections between manholes 111 and 112, 112A and 113 and 115 and 118. In these three sections the sewer consists of 31½" dia. prestressed concrete pipe bridges, while between manholes 112 and 112A a siphon has been provided in 21" dia. concrete—lined steel pipes. The trunk sewer consists of 31½" dia. reinforced concrete pipes in tunnel and trench from a point three chains south of Hart Road to manhole 2A at the end of the No. 3 Pump Station delivery main. From this manhole to the Pumping Station the sewer consists of 21" dia. concrete—lined steel pipes in trench.

The emergency overflow for Pumping Station No. 4 consists of 21" dia. Ereinforced concrete pipes in trench in mudflats and extends from manhole 109A generally in a southwesterly direction to discharge into the tidal low water channel, upstream of the Motorway Bridges approximately ten chains west of Barry's Point Road.

7. Ju

SECOND SCHEDULES

DESCRIPTION OF LANDS AFFECTED BY TRUNK SEWER NO. 3.

		Section of Sewer	Lot No.	Plan References	Title References
		Pump Station	6	D.P. 44616	2102/61
		to M.H. 106A	7	"	1830/38
		•	10		1538/98
		M.H. 106A - 106B	11	11	2034/31
	45		14	21	1924/64
		v = 10ce 10ce			
	2	M.H. 106B - 106C	15	1 "	1505/39
			18	"	2097/71
J.			19	"	1987/100
√,			22	"	3A/1050 ~
Show Dominage Mans (In Nam Safe)			23	, ,	3A/1051
<u>}</u>		M.H. 106C - 107	20	D.P. 8038	1104/113
~			21	11	5B/737
ζ			22	"	914/280
			23		916/293
\bigcirc			24		915/220
			25	"	1
7				11	919/273
Ž,			26	,	917/223
		M.H. 107 - 108	1	D.P. 48592	1980/100
≥		•	28	D.P. 8038	917/221
3		•	29	11	917/220
- }			3.0	. "	917/219
ě			31	n	7A/111 ·
F			32	"	1548/18
,			33	63	4B/1439
30		м.н. 108 - 109	34	n	2B/286 🗸
5	١,		35	н	1907/71
	ر ر د				·
1.	22	M.H. 109 - 109A	36	n	2076/34
7502	2	,	Barry's Poin	t Road formed	and in use
2		M.H. 109A - M.H. 111	6	D.P. 39220	1940/32
	*		Pt. 2	D.P. 48604	2C/1478 V
Refer					
4		м.н. 111 - 114			1
				Harbour Bridgmed and in use	
		•	ROAG TOL	med and in use	1 ,
		114 - 115	Pt.72	DEEDS 1166	770/197
			Pt.32	-	777/299 y
				-	2.2/
					pu
		1	1	!	

		Section of Sewer	Lot No.	Plan References	Title References
				References	
		M.H. 115 - 115A	Pt.Bed Shoal Bay	-	355/147
		M.H. 115A - 116	Pt.71	DEEDS 1166	887/99
		M.H. 116 - 116A	32	DEEDS 1166	777/297
	ر ا ا	116A - 117	1 2	D.P. 49064	1917/9 1909/23
(In Man 5.18)	2	M.H. 117 - 117A	2	D.P. 52243	1D/1124
48		M.H. 117A - 118	2 23	D.P. 36609 D.P. 43848	1302/22 1329/36
4		M.H. 118-21	8	D.P. 41527	1559/84
3			3	D.P. 36609	828/42
				D.P, 53361 cmed and in us	Accessway
. 33 . 38			Hait Road IO	1	
ē.		M.H. 121 - 122B tunnel Portal	28	D.P. 4526 D.P. 41527	371/29 1187/99
· ->		cumer rorear	2	D.P. 52967	5D/854 \
8			11	D.P. 35903	921/221
, E			10	"	921/220
· 0_			8	n	921/219
Drainnye Board Plans		· .		formed and in	1 '
	•		14	D.P. 35903	936/20
0			15	"	921/98
			16 3	D.P. 32625	923/127
Ì			4	"	843/150
عمار			5	Ħ	843/154
y.			Jutland Road	formed and in	use
. (1	D.P. 4793	404/234
手			2	"	272/294
$\stackrel{0}{2}$	7		3 11	"	6B/28 VIA 1166 2105 319/13
			12	п	288/95
Refer North	2		Fentham Road	 formed and in	use
d			13	D.P. 4793	982/26
			14	D.P. 58073	1365/37 12A/122
			2	D.F. 30073	12A/123
			2	D.P. 37610	1314/1 1386/51
			Pt.1	D.P. 43714 G	overnment Land
					has. 1911p 1358
					2. The
			-		

45.55

.

Section of Sewer	Lot No.	Plan Reference	Title Reference
	Birchfield R 25 Pt.3		d in use. 1027/185 Government Land Gaz. 1954p 539
M.H. 4A M.H. 3A	2	D.P. 36973	953/244
M.H. 3A Tunnel 2A	4	บ	953/242
Tunnel to P.S. No. 3.	5	и	985/269 Recreation Reserve Gaz. No. 18021
	Pt. Shoal Bay	y No. 3 Pump S	Station 659/274

Goard Company

Rafar


THIRD SCHEDULE.

NO. 3 TRUNK SEWER

A plan indicating the line or location may be inspected at the offices of North Shore Drainage Board

Takapuna City Council.

2. Juz



SECOND SCHEDULE

DESCRIPTION OF LANDS AFFER TO BY TRUNK SEWER NO. 7A.

	•			
	Section of Sewer	Lot No.	Plan Reference	Title
		+	Reference	Reference
	M.H. 285-285A	164	D.P.13311	1817/44
	286	Pt.181	The Spa	1817/43 Reserve
	M.H. 286-287	The Spa	D.P. 1311	645/236
	•	1	D.P. 16953	1132/92
		2	li li	3C/24
		3	It .	942/244
	М.Н. 287-288	4	D.P, 16953	1812/25
		5	ır	1011/271
		6	u u	1011/5
		7	11	1132/288
		8	11	1034/270
		9	. "	1066/243
4	M.H. 288-289	10	11	1044/227
4		11	` #	1034/300
		12	"	2022/72
$\mathring{2}$		The Crescer	nt not formed o	or in use
,	M.H. 289-290	28	D.P. 16953	942/252
		29	n	1111/43
		1	D.P. 56289	1960/81
		31	D.P. 16953	1078/228
	M.H. 290-291	2	D.P. 40394	1329/5
		Pt.170	D.P. 9556	Rec. Res.
	M.H. 291-292	11	D.P. 9556	349/87
		12	н	260/211
		15	11	348/90
		1	D.P. 30585	1004/261
		2	11	783/258
	M.H. 292-293	19	D.P. 9556	348/89
		20	11	348/90
		21	tt	319/16
لخ		22	n n	313/108
		The Esplanad	le formed and :	in use
. 2	M.H. 293-294	32	D.P. 9556	348/85
		33	п	282/158
				2.1
				17
-				

м.н. 249-295 м.н. 295-296	34 4.3 39 1 2 42	D.P. 9556 " " D.P. 29483	30/239 348/82 731/1
м.н. 295-296	2 42		
	*	D.P. 9556	731/1 994/217 313/110
	43 44 Pt.43	D.F. 9550	451/284 364/169 866/220
M.H. 296-297	Pt.45	11	824/1 /
M.H. 297-298	2	D.P. 21506 " D.P. 21315	Reserve 911/36 606/145
M.H. 298-299	Pt. 2	u	631/265 631/266 + 21
	1	formed and in	
M.H. 299-300	1	D.P. 53865	7B/827
M.H. 300-301	Beach Road f	ormed and in u	ıse
	22 23	D.P. 53865	8A/1454 9D/1043
M.H. 301-302	Pt.25 Pt.24	D.P. 9328	662/173 - 662/284
м.н. 302-303	22 1 2 3 3 2 1 1 2	D.P. 9328 D.P. 58192 " " D.P. 47680 " D.P. 44151	662/93 1A/799 2092/25 3A/172 1814/30 1814/32 1814/31 1378/21 1371/71
M.H. 303-304	18	D.P. 9328	748/288
м.н. 305	17 16	II II	740/110 737/123
M.H. 305-306	Pt.15 1 2 1 2	D.P. 56336 D.P. 57066	1335/1 7 9A/335 8B/308 9C/1194 9C/1195
	M.H. 297-298 M.H. 298-299 M.H. 300-301 M.H. 301-302 M.H. 302-303	M.H. 297-298 1	M.H. 297-298 i D.P. 21506 2 1 D.P. 21315 M.H. 298-299 Pt. 2 " Pt. 3 " Huntley Road formed and in u 22 D.P. 53865 M.H. 300-301 Beach Road formed and in u 22 D.P. 53865 M.H. 301-302 Pt. 25 Pt. 24 M.H. 302-303 22 D.P. 9328 1 D.P. 9328 2 " 3 D.P. 58192 2 " 3 D.P. 47680 2 " 1 D.P. 47680 2 " 1 D.P. 44151 2 " M.H. 303-304 M.H. 305 Pt. 15 " D.P. 56336 2 " D.P. 57066

	Section of Sewer	Lot No.	Plan Reference	Title Reference
	M.H. 306 - Rising Main in Beach Road to No. 10 Pumping Station	1 3 1 2 5 6 7	D.P. 44038 " D.P. 29875 " "	1373/40 1390/73 1390/74 737/82 733/5 % 733/57 744/278 794/96 4 D/127 13D/1455
In Rom Site	¥ 3	1 3 10 9 2 1	D.P. 46011 " " 9328 " D.P. 40233 D.P. 51976 D.P. 40233	7B/711 12D 326, 32 7 1642/84 662/95 738/293 7 98 5 862/23 5 1073, 216 2B/803 1073/216
of Blans (1-		1 2 7 6 	D.P. 51976 D.P. 9328 D.P. 9328 D.P. 38175	2B/803 9B/297 839/26 670/116 663/19 Gaz.Not. A 156244
Downage Board		13 12 11 10 Pt.190	D.P. 39174	1608/59
J. 27. 67. 75.		8 7 5 4 3 1 2	D.P. 34672	1603/59 " " " 982/213 962/144
February South	10 2 2	3 4 5 6 7	u n u n	994/96 975/262 974/190 978/190 962/143
		•		(

THIRD SCHEDULE

NO. 7A TRUNK SEWER.

A plan indicating the line or location may be inspected at
the offices of North Shore Drainage Board

East Coast Bays Borough Council

Takapuna City Council.

7. 7 fc

