

Ngāti Maru Ngāti Maru Rūnanga Trust

By email: office@ngatimaru.iwi.nz

Tēnā koe,

RE: Beachlands South – Private Plan Change



Figure 1: Locality plan of Beachlands South private plan change (outlined in red).



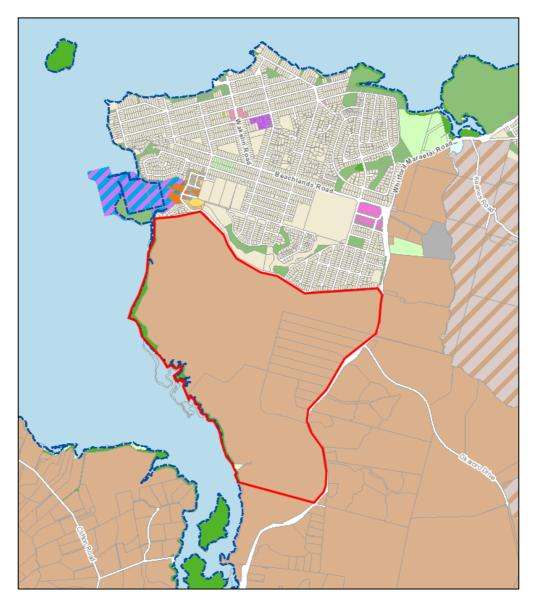


Figure 2: AUP zoning plan of Beachlands South (outlined in red).



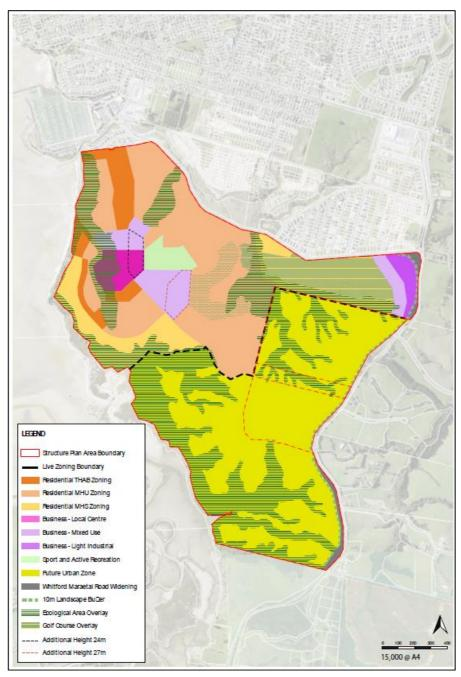


Figure 3: Beachlands South proposed zoning plan.

For the avoidance of doubt, the plan change will facilitate the proposed rezoning only. No development activities will be approved as part of this planning process. All future development



The plan change will be developed with careful consideration to the existing environmental conditions and features and will be well-integrated with the wider Beachlands-Maraetai area and existing Pine Harbour ferry terminal to enable the future development of a well-functioning urban environment. Informing this plan change and urban development opportunity are a series of key outcomes which include:

- Values important to mana whenua are recognised and adopted, including protecting and enhancing the coastal, estuarine, foreshore and ecological areas;
- Mauri Tu & Te Taiao the natural environment of gullies, native bush and coastal edge are protected, restored and regenerated. Significant ecological areas are enhanced, positively impacting upon the wider ecological network and existing Beachlands community;
- Kaitiakitanga the natural environment is looked after by a variety of stakeholders including mana whenua and members of the future community; and
- Whakawhanaungatanga partnerships are created and fostered with community and stakeholders to deliver positive community outcomes.

The Partnership have engaged with Ngai Tai ki Tamaki as a long-term partner for Beachlands South and will continue to evolve this partnership in subsequent planning, consenting and development phases ahead for Beachlands South.

We are consulting and engaging with you as Iwi/Hapū who may have some relationships in the area as we understand that you have registered interest(s) over the land area of the plan change. In light of the partnership arrangements with Ngāi Tai ki Tāmaki for Beachlands South, we would be grateful if you can please confirm if you wish to further engage in this process or if you would be satisfied with deferring to other Iwi interests for comment or further engagement.

Should you have any questions or wish to provide any feedback, please contact Mary Wong at <u>mary.wong@unioenvironmental.co.nz</u>. We would be grateful for your response by 22 December 2021.

Yours faithfully Unio Environmental Ltd



Ngāti Pāoa Ngāti Paoa Iwi Trust

By email: taiao@ngatipaoaiwi.co.nz

Tēnā koe,

RE: Beachlands South – Private Plan Change



Figure 1: Locality plan of Beachlands South private plan change (outlined in red).





Figure 2: AUP zoning plan of Beachlands South (outlined in red).






Figure 3: Beachlands South proposed zoning plan.

For the avoidance of doubt, the plan change will facilitate the proposed rezoning only. No development activities will be approved as part of this planning process. All future development



The plan change will be developed with careful consideration to the existing environmental conditions and features and will be well-integrated with the wider Beachlands-Maraetai area and existing Pine Harbour ferry terminal to enable the future development of a well-functioning urban environment. Informing this plan change and urban development opportunity are a series of key outcomes which include:

- Values important to mana whenua are recognised and adopted, including protecting and enhancing the coastal, estuarine, foreshore and ecological areas;
- Mauri Tu & Te Taiao the natural environment of gullies, native bush and coastal edge are protected, restored and regenerated. Significant ecological areas are enhanced, positively impacting upon the wider ecological network and existing Beachlands community;
- Kaitiakitanga the natural environment is looked after by a variety of stakeholders including mana whenua and members of the future community; and
- Whakawhanaungatanga partnerships are created and fostered with community and stakeholders to deliver positive community outcomes.

The Partnership have engaged with Ngai Tai ki Tamaki as a long-term partner for Beachlands South and will continue to evolve this partnership in subsequent planning, consenting and development phases ahead for Beachlands South.

We are consulting and engaging with you as Iwi/Hapū who may have some relationships in the area as we understand that you have registered interest(s) over the land area of the plan change. In light of the partnership arrangements with Ngāi Tai ki Tāmaki for Beachlands South, we would be grateful if you can please confirm if you wish to further engage in this process or if you would be satisfied with deferring to other Iwi interests for comment or further engagement.

Should you have any questions or wish to provide any feedback, please contact Mary Wong at <u>mary.wong@unioenvironmental.co.nz</u>. We would be grateful for your response by 22 December 2021.

Yours faithfully Unio Environmental Ltd



Ngāti Pāoa Ngāti Paoa Trust Board

By email: <u>NPTB@ngatipaoatrustboard.co.nz</u>

Tēnā koe,

RE: Beachlands South – Private Plan Change



Figure 1: Locality plan of Beachlands South private plan change (outlined in red).





Figure 2: AUP zoning plan of Beachlands South (outlined in red).






Figure 3: Beachlands South proposed zoning plan.

For the avoidance of doubt, the plan change will facilitate the proposed rezoning only. No development activities will be approved as part of this planning process. All future development



The plan change will be developed with careful consideration to the existing environmental conditions and features and will be well-integrated with the wider Beachlands-Maraetai area and existing Pine Harbour ferry terminal to enable the future development of a well-functioning urban environment. Informing this plan change and urban development opportunity are a series of key outcomes which include:

- Values important to mana whenua are recognised and adopted, including protecting and enhancing the coastal, estuarine, foreshore and ecological areas;
- Mauri Tu & Te Taiao the natural environment of gullies, native bush and coastal edge are protected, restored and regenerated. Significant ecological areas are enhanced, positively impacting upon the wider ecological network and existing Beachlands community;
- Kaitiakitanga the natural environment is looked after by a variety of stakeholders including mana whenua and members of the future community; and
- Whakawhanaungatanga partnerships are created and fostered with community and stakeholders to deliver positive community outcomes.

The Partnership have engaged with Ngai Tai ki Tamaki as a long-term partner for Beachlands South and will continue to evolve this partnership in subsequent planning, consenting and development phases ahead for Beachlands South.

We are consulting and engaging with you as Iwi/Hapū who may have some relationships in the area as we understand that you have registered interest(s) over the land area of the plan change. In light of the partnership arrangements with Ngāi Tai ki Tāmaki for Beachlands South, we would be grateful if you can please confirm if you wish to further engage in this process or if you would be satisfied with deferring to other Iwi interests for comment or further engagement.

Should you have any questions or wish to provide any feedback, please contact Mary Wong at <u>mary.wong@unioenvironmental.co.nz</u>. We would be grateful for your response by 22 December 2021.

Yours faithfully Unio Environmental Ltd



Ngāti Tamatera Ngāti Tamatera Settlement Trust

By email: rma@tamatera.iwi.nz/chair@tamatera.iwi.nz

Tēnā koe,

RE: Beachlands South – Private Plan Change



Figure 1: Locality plan of Beachlands South private plan change (outlined in red).





Figure 2: AUP zoning plan of Beachlands South (outlined in red).



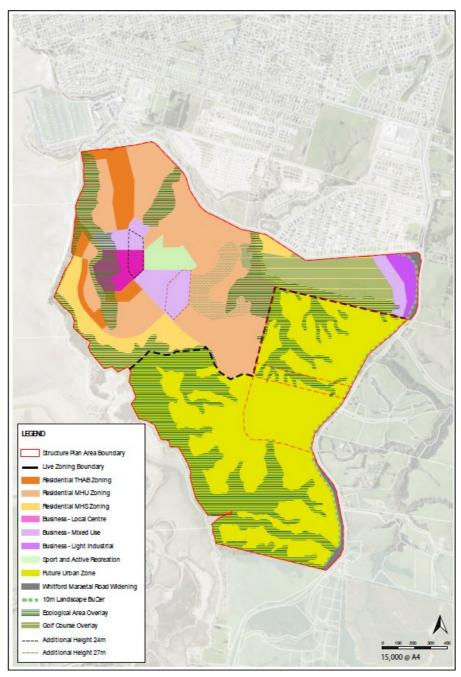


Figure 3: Beachlands South proposed zoning plan.

For the avoidance of doubt, the plan change will facilitate the proposed rezoning only. No development activities will be approved as part of this planning process. All future development



The plan change will be developed with careful consideration to the existing environmental conditions and features and will be well-integrated with the wider Beachlands-Maraetai area and existing Pine Harbour ferry terminal to enable the future development of a well-functioning urban environment. Informing this plan change and urban development opportunity are a series of key outcomes which include:

- Values important to mana whenua are recognised and adopted, including protecting and enhancing the coastal, estuarine, foreshore and ecological areas;
- Mauri Tu & Te Taiao the natural environment of gullies, native bush and coastal edge are protected, restored and regenerated. Significant ecological areas are enhanced, positively impacting upon the wider ecological network and existing Beachlands community;
- Kaitiakitanga the natural environment is looked after by a variety of stakeholders including mana whenua and members of the future community; and
- Whakawhanaungatanga partnerships are created and fostered with community and stakeholders to deliver positive community outcomes.

The Partnership have engaged with Ngai Tai ki Tamaki as a long-term partner for Beachlands South and will continue to evolve this partnership in subsequent planning, consenting and development phases ahead for Beachlands South.

We are consulting and engaging with you as Iwi/Hapū who may have some relationships in the area as we understand that you have registered interest(s) over the land area of the plan change. In light of the partnership arrangements with Ngāi Tai ki Tāmaki for Beachlands South, we would be grateful if you can please confirm if you wish to further engage in this process or if you would be satisfied with deferring to other Iwi interests for comment or further engagement.

Should you have any questions or wish to provide any feedback, please contact Mary Wong at <u>mary.wong@unioenvironmental.co.nz</u>. We would be grateful for your response by 22 December 2021.

Yours faithfully Unio Environmental Ltd



Ngāti Te Ata Te Ara Rangatu o Te Iwi o Ngāti Te Ata Waiohua

By email: taiao@ngatiteata.iwi.nz

Tēnā koe,

RE: Beachlands South – Private Plan Change

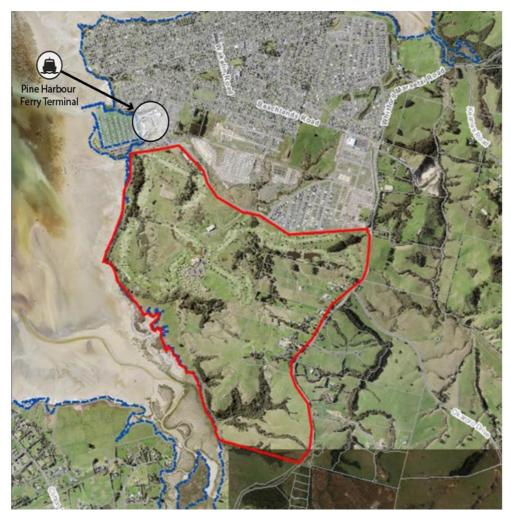


Figure 1: Locality plan of Beachlands South private plan change (outlined in red).






Figure 2: AUP zoning plan of Beachlands South (outlined in red).






Figure 3: Beachlands South proposed zoning plan.

For the avoidance of doubt, the plan change will facilitate the proposed rezoning only. No development activities will be approved as part of this planning process. All future development

UNIO Environmental



The plan change will be developed with careful consideration to the existing environmental conditions and features and will be well-integrated with the wider Beachlands-Maraetai area and existing Pine Harbour ferry terminal to enable the future development of a well-functioning urban environment. Informing this plan change and urban development opportunity are a series of key outcomes which include:

- Values important to mana whenua are recognised and adopted, including protecting and enhancing the coastal, estuarine, foreshore and ecological areas;
- Mauri Tu & Te Taiao the natural environment of gullies, native bush and coastal edge are protected, restored and regenerated. Significant ecological areas are enhanced, positively impacting upon the wider ecological network and existing Beachlands community;
- Kaitiakitanga the natural environment is looked after by a variety of stakeholders including mana whenua and members of the future community; and
- Whakawhanaungatanga partnerships are created and fostered with community and stakeholders to deliver positive community outcomes.

The Partnership have engaged with Ngai Tai ki Tamaki as a long-term partner for Beachlands South and will continue to evolve this partnership in subsequent planning, consenting and development phases ahead for Beachlands South.

We are consulting and engaging with you as Iwi/Hapū who may have some relationships in the area as we understand that you have registered interest(s) over the land area of the plan change. In light of the partnership arrangements with Ngāi Tai ki Tāmaki for Beachlands South, we would be grateful if you can please confirm if you wish to further engage in this process or if you would be satisfied with deferring to other Iwi interests for comment or further engagement.

Should you have any questions or wish to provide any feedback, please contact Mary Wong at <u>mary.wong@unioenvironmental.co.nz</u>. We would be grateful for your response by 22 December 2021.

Yours faithfully Unio Environmental Ltd



Ngāti Whanaunga Ngāti Whanaunga Incorporated

By email: <u>hrenata@ngaatiwhanaunga.maori.nz</u> / <u>mbaker@ngaatiwhanaunga.maori.nz</u>

Tēnā koe,

RE: Beachlands South – Private Plan Change

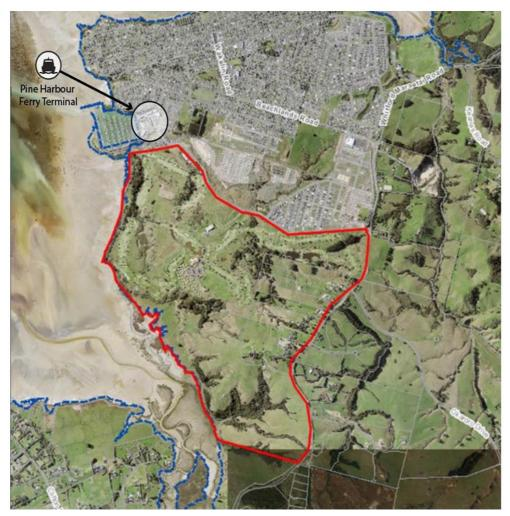


Figure 1: Locality plan of Beachlands South private plan change (outlined in red).






Figure 2: AUP zoning plan of Beachlands South (outlined in red).






Figure 3: Beachlands South proposed zoning plan.

For the avoidance of doubt, the plan change will facilitate the proposed rezoning only. No development activities will be approved as part of this planning process. All future development



The plan change will be developed with careful consideration to the existing environmental conditions and features and will be well-integrated with the wider Beachlands-Maraetai area and existing Pine Harbour ferry terminal to enable the future development of a well-functioning urban environment. Informing this plan change and urban development opportunity are a series of key outcomes which include:

- Values important to mana whenua are recognised and adopted, including protecting and enhancing the coastal, estuarine, foreshore and ecological areas;
- Mauri Tu & Te Taiao the natural environment of gullies, native bush and coastal edge are protected, restored and regenerated. Significant ecological areas are enhanced, positively impacting upon the wider ecological network and existing Beachlands community;
- Kaitiakitanga the natural environment is looked after by a variety of stakeholders including mana whenua and members of the future community; and
- Whakawhanaungatanga partnerships are created and fostered with community and stakeholders to deliver positive community outcomes.

The Partnership have engaged with Ngai Tai ki Tamaki as a long-term partner for Beachlands South and will continue to evolve this partnership in subsequent planning, consenting and development phases ahead for Beachlands South.

We are consulting and engaging with you as Iwi/Hapū who may have some relationships in the area as we understand that you have registered interest(s) over the land area of the plan change. In light of the partnership arrangements with Ngāi Tai ki Tāmaki for Beachlands South, we would be grateful if you can please confirm if you wish to further engage in this process or if you would be satisfied with deferring to other Iwi interests for comment or further engagement.

Should you have any questions or wish to provide any feedback, please contact Mary Wong at <u>mary.wong@unioenvironmental.co.nz</u>. We would be grateful for your response by 22 December 2021.

Yours faithfully Unio Environmental Ltd



Te Ahiwaru - Waiohua Makaurau Marae Māori Trust

By email: <u>kowhaiolsen@makauraumaraemaoritrust.co.nz</u>

Tēnā koe,

RE: Beachlands South – Private Plan Change



Figure 1: Locality plan of Beachlands South private plan change (outlined in red).





Figure 2: AUP zoning plan of Beachlands South (outlined in red).






Figure 3: Beachlands South proposed zoning plan.

For the avoidance of doubt, the plan change will facilitate the proposed rezoning only. No development activities will be approved as part of this planning process. All future development



The plan change will be developed with careful consideration to the existing environmental conditions and features and will be well-integrated with the wider Beachlands-Maraetai area and existing Pine Harbour ferry terminal to enable the future development of a well-functioning urban environment. Informing this plan change and urban development opportunity are a series of key outcomes which include:

- Values important to mana whenua are recognised and adopted, including protecting and enhancing the coastal, estuarine, foreshore and ecological areas;
- Mauri Tu & Te Taiao the natural environment of gullies, native bush and coastal edge are protected, restored and regenerated. Significant ecological areas are enhanced, positively impacting upon the wider ecological network and existing Beachlands community;
- Kaitiakitanga the natural environment is looked after by a variety of stakeholders including mana whenua and members of the future community; and
- Whakawhanaungatanga partnerships are created and fostered with community and stakeholders to deliver positive community outcomes.

The Partnership have engaged with Ngai Tai ki Tamaki as a long-term partner for Beachlands South and will continue to evolve this partnership in subsequent planning, consenting and development phases ahead for Beachlands South.

We are consulting and engaging with you as Iwi/Hapū who may have some relationships in the area as we understand that you have registered interest(s) over the land area of the plan change. In light of the partnership arrangements with Ngāi Tai ki Tāmaki for Beachlands South, we would be grateful if you can please confirm if you wish to further engage in this process or if you would be satisfied with deferring to other Iwi interests for comment or further engagement.

Should you have any questions or wish to provide any feedback, please contact Mary Wong at <u>mary.wong@unioenvironmental.co.nz</u>. We would be grateful for your response by 22 December 2021.

Yours faithfully Unio Environmental Ltd



Te Ākitai Waiohua Te Ākitai Waiohua Iwi Authority

By email: kaitiaki@teaakitai.com

Tēnā koe,

RE: Beachlands South – Private Plan Change



Figure 1: Locality plan of Beachlands South private plan change (outlined in red).





Figure 2: AUP zoning plan of Beachlands South (outlined in red).






Figure 3: Beachlands South proposed zoning plan.

For the avoidance of doubt, the plan change will facilitate the proposed rezoning only. No development activities will be approved as part of this planning process. All future development



The plan change will be developed with careful consideration to the existing environmental conditions and features and will be well-integrated with the wider Beachlands-Maraetai area and existing Pine Harbour ferry terminal to enable the future development of a well-functioning urban environment. Informing this plan change and urban development opportunity are a series of key outcomes which include:

- Values important to mana whenua are recognised and adopted, including protecting and enhancing the coastal, estuarine, foreshore and ecological areas;
- Mauri Tu & Te Taiao the natural environment of gullies, native bush and coastal edge are protected, restored and regenerated. Significant ecological areas are enhanced, positively impacting upon the wider ecological network and existing Beachlands community;
- Kaitiakitanga the natural environment is looked after by a variety of stakeholders including mana whenua and members of the future community; and
- Whakawhanaungatanga partnerships are created and fostered with community and stakeholders to deliver positive community outcomes.

The Partnership have engaged with Ngai Tai ki Tamaki as a long-term partner for Beachlands South and will continue to evolve this partnership in subsequent planning, consenting and development phases ahead for Beachlands South.

We are consulting and engaging with you as Iwi/Hapū who may have some relationships in the area as we understand that you have registered interest(s) over the land area of the plan change. In light of the partnership arrangements with Ngāi Tai ki Tāmaki for Beachlands South, we would be grateful if you can please confirm if you wish to further engage in this process or if you would be satisfied with deferring to other Iwi interests for comment or further engagement.

Should you have any questions or wish to provide any feedback, please contact Mary Wong at <u>mary.wong@unioenvironmental.co.nz</u>. We would be grateful for your response by 22 December 2021.

Yours faithfully Unio Environmental Ltd



Waikato - Tainui Te Whakakitenga o Waikato Incorporated

By email: <u>kahurimu.flavell@tainui.co.nz</u>

Tēnā koe,

RE: Beachlands South – Private Plan Change



Figure 1: Locality plan of Beachlands South private plan change (outlined in red).






Figure 2: AUP zoning plan of Beachlands South (outlined in red).






Figure 3: Beachlands South proposed zoning plan.

For the avoidance of doubt, the plan change will facilitate the proposed rezoning only. No development activities will be approved as part of this planning process. All future development



The plan change will be developed with careful consideration to the existing environmental conditions and features and will be well-integrated with the wider Beachlands-Maraetai area and existing Pine Harbour ferry terminal to enable the future development of a well-functioning urban environment. Informing this plan change and urban development opportunity are a series of key outcomes which include:

- Values important to mana whenua are recognised and adopted, including protecting and enhancing the coastal, estuarine, foreshore and ecological areas;
- Mauri Tu & Te Taiao the natural environment of gullies, native bush and coastal edge are protected, restored and regenerated. Significant ecological areas are enhanced, positively impacting upon the wider ecological network and existing Beachlands community;
- Kaitiakitanga the natural environment is looked after by a variety of stakeholders including mana whenua and members of the future community; and
- Whakawhanaungatanga partnerships are created and fostered with community and stakeholders to deliver positive community outcomes.

The Partnership have engaged with Ngai Tai ki Tamaki as a long-term partner for Beachlands South and will continue to evolve this partnership in subsequent planning, consenting and development phases ahead for Beachlands South.

We are consulting and engaging with you as Iwi/Hapū who may have some relationships in the area as we understand that you have registered interest(s) over the land area of the plan change. In light of the partnership arrangements with Ngāi Tai ki Tāmaki for Beachlands South, we would be grateful if you can please confirm if you wish to further engage in this process or if you would be satisfied with deferring to other Iwi interests for comment or further engagement.

Should you have any questions or wish to provide any feedback, please contact Mary Wong at <u>mary.wong@unioenvironmental.co.nz</u>. We would be grateful for your response by 22 December 2021.

Yours faithfully Unio Environmental Ltd