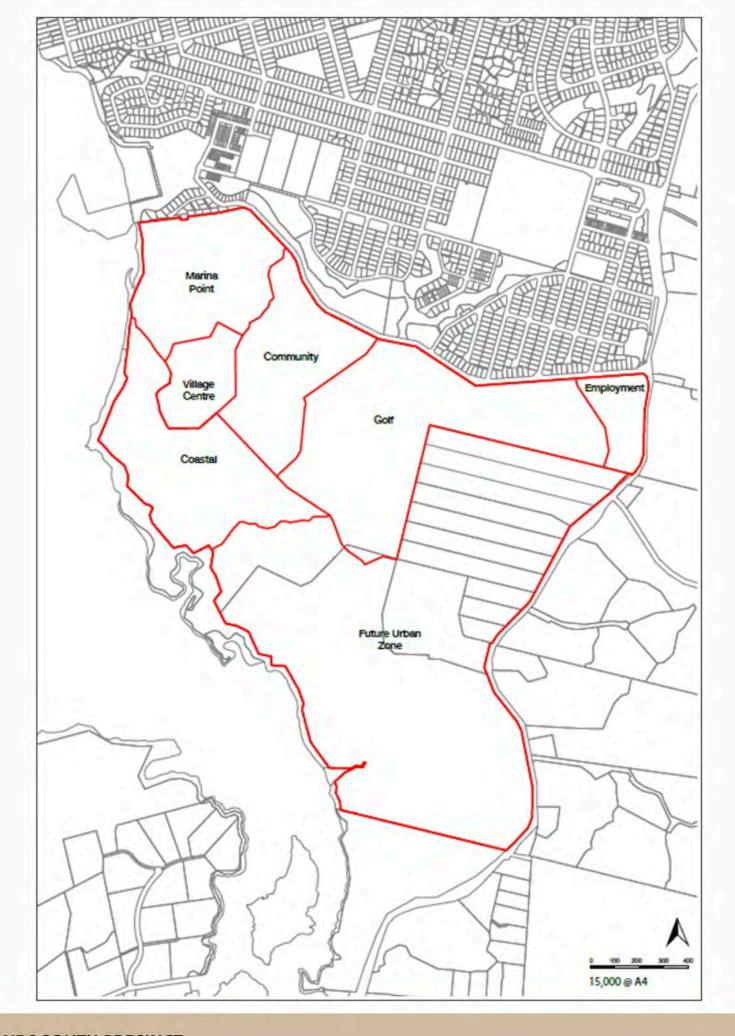



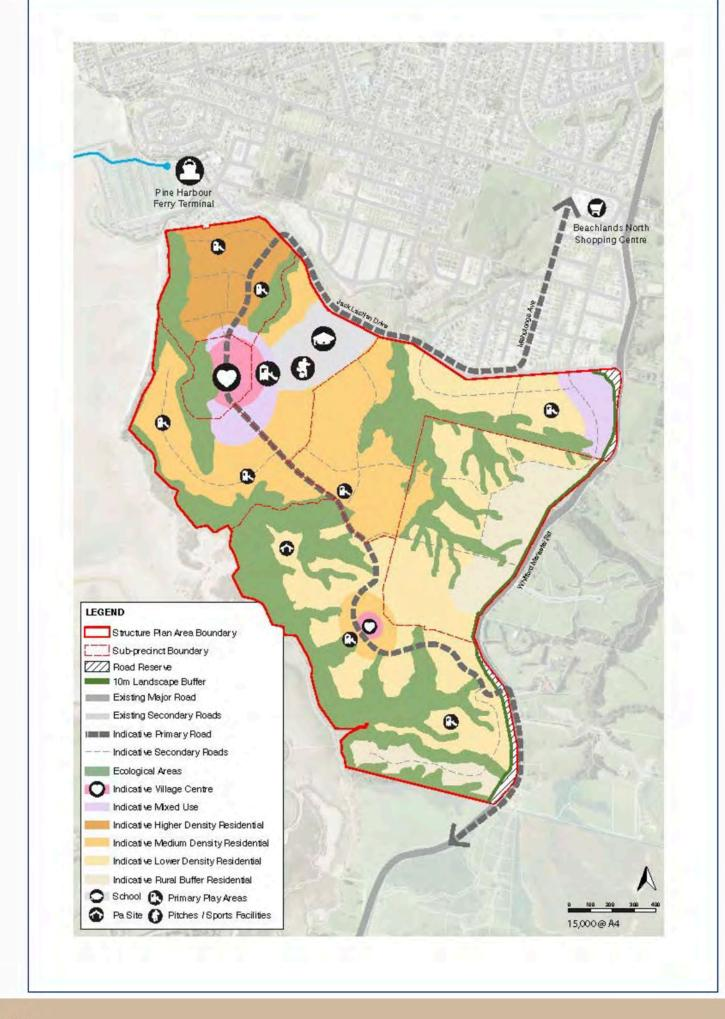
BEACHLANDS SOUTH REZONING PROPOSED ZONING PLAN

Attachment 1.










BEACHLANDS SOUTH REZONING STRUCTURE PLAN STRATEGY Attachment 3.





BEACHLANDS SOUTH REZONING STRUCTURE PLAN CONCEPT Attachment 4.








The Formosa Golf Course fairways near Jack Lachlan Drive







Looking down the fairways and valley near Whitford-Maraetai Road (above) & Looking towards the adjoining lifestyle properties from the centre of the course (below)







The golf course driving range, clubhouse & Rydges accommodation units







The golf course fairways near the Beachlands coastline





The golf course near Pine Harbour Marina (above) & returning near the lower end of Jack Lachlan Drive (below)










The Formosa clubhouse (above left), the abandoned recreation centre (below left) & the water tanks & weed species proliferating near the recreation centre (right)







The southern end of the farm - with views towards the Waikopua Creek estuary & Clifton Road lifestyle area (above)





The southern end of the farm looking towards the Formosa Golf Course & adjoining lifetsyle properties







The lifestyle blocks & future FUZ abutting the farm area (above) & Formosa Golf Course (below)





Lifestyle properties near the northern end of the Formosa Golf Course approaching Jack Lachlan Drive







Looking towards the Beachlands Quarry & its gravel stockpiles directly east of Beachlands Road (above) & looking across intervening countryside towards Maraetai (below)





Looking across Te Puru Park at the edge of Beachlands towards Omana Regional Park & Maraetai







Looking across the farmland near Whitford-Maraetai Road (above) & Okaroro Drive (below) towards the hill country and production forestry south of Maraetai



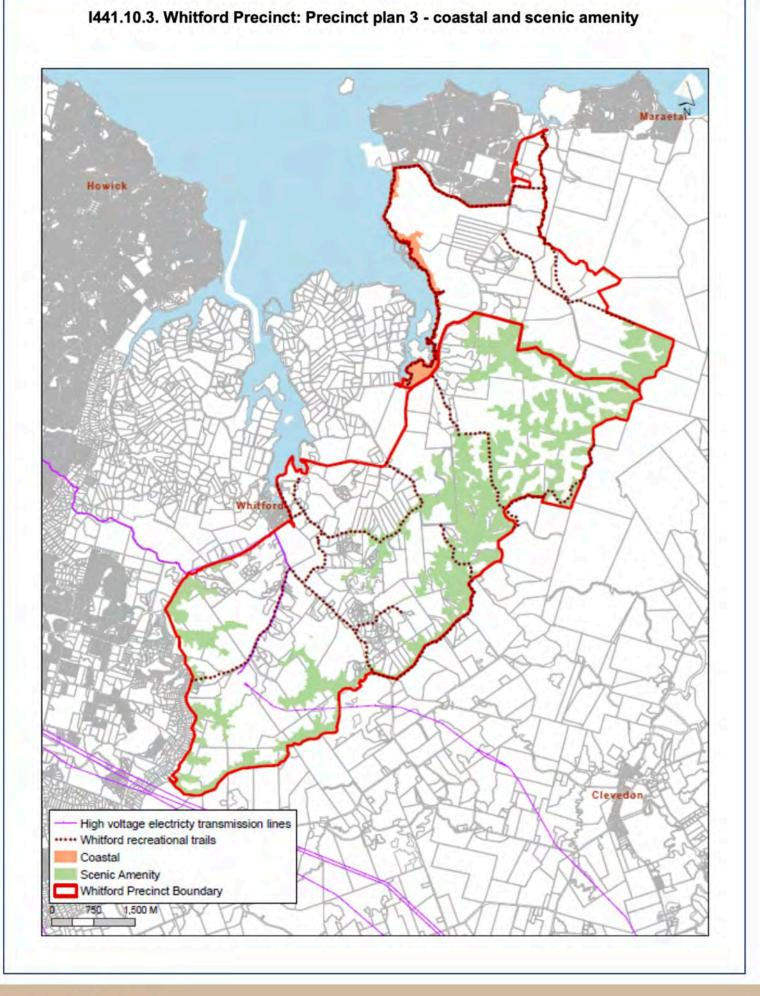


Looking across the farmland south-east of Whitford-Maraetai Road (above) & beyond the lifestyle estate at 631-645 Whitford-Maraetai Road (below)



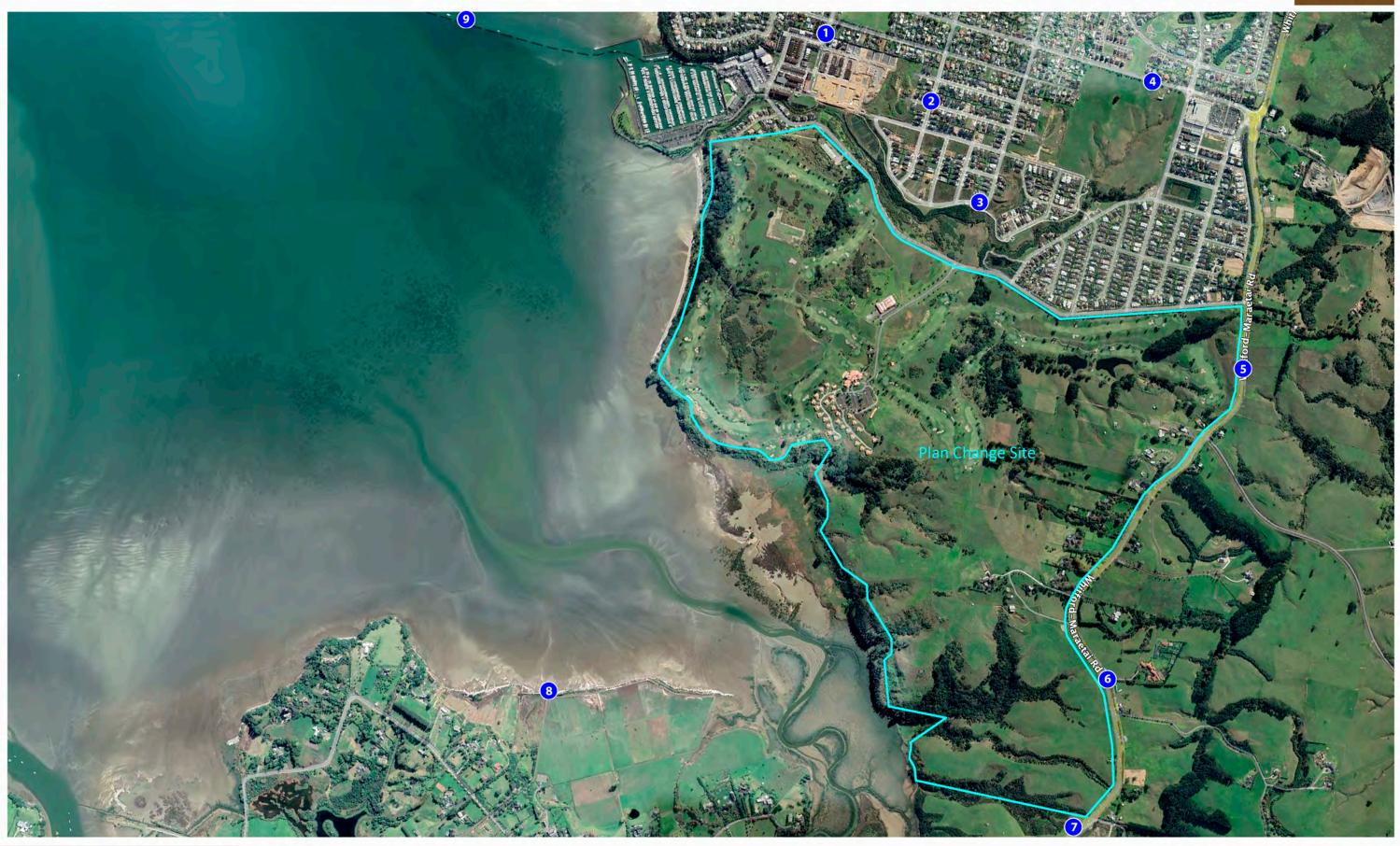


Map of ONLs & ONC Areas showing the green dark green hatched ONL covering much of Omana Regional Park & the lighter green hatched ONC Area around Motukaraka Island



BEACHLANDS SOUTH REZONING WHITFORD PRECINCT PLAN 3 Attachment 20.





BEACHLANDS SOUTH REZONING ASSESSMENT VIEWPOINTS

Attachment 21.



