

Mahere Whakatauira Mana Whakahaere Papa Rēhia ā-Rohe o Hibiscus and Bays

Hibiscus and Bays Local Parks Management Plan

Volume 2, East Coast Bays July 2022



Rārangi Upoko / Table of Contents

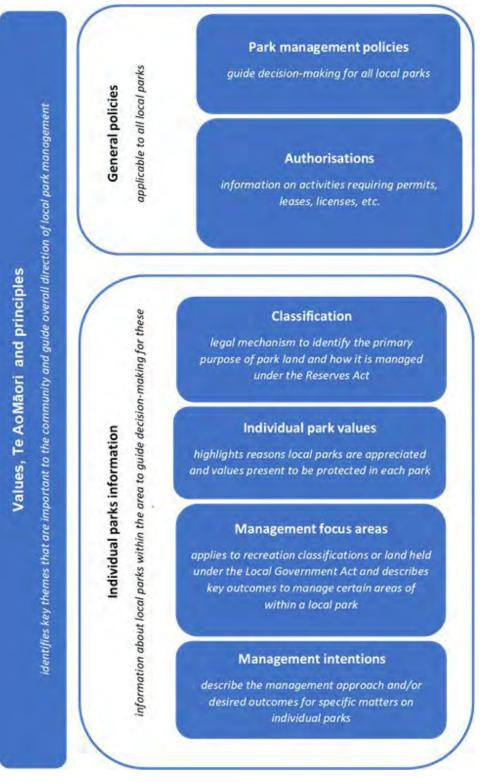
12	Ind	ndividual Parks	5
1	2.1	How to read the individual park sheets	6
1	2.2	2 Map key	10
1	2.3	3 Suburb maps	11
1	2.4	Individual park sheets	
A	Aick	ken Reserve	20
A	Awai	anohi Reserve	24
A	Awai	aruku Reserve	26
A	Awai	aruku Wetland	28
E	Beac	ch Road Park	
E	Brow	wns Bay Beach Reserve	32
E	Brow	wns Bay Creek Reserve	34
E	Brow	wns Bay Village Green	36
E	Bush	hglen Reserve	
C	Cairr	rnbrae Reserve	
C	Cald	dera Reserve	42
C	Caly	ypso Place Accessway	43
C	Cam	npbell Glade Reserve	
C	Cam	npbells Bay (Huntly Road) Reserve	45
C	Cam	npbells Bay Esplanade Reserves	47
C	Cent	itennial Park	
C	Chur	ırchill Reserve	51
C	Chur	rchill to Rothesay Esplanade Reserve	53
C	Clifft	ftop Walkway - Masterton to Beechwood	54
C	Clifft	ftop Walkway - Murrays to Churchill	56
C	Cove	entry Reserve	58
C	Cran	nston Street Reserve	59
0	Debo	oorah Reserve	60
0	Deep	ep Creek Reserve	62
E	Emly	lyn Place Reserve	64
F	itzv	william Drive Reserve	65
F	rey	yberg Park	
C	Gero	ontius Reserve	70

Glenvar Close Reserve	71
Glenvar Glade Reserve	72
Hauraki Heights Reserve / Pinehill Lookout	73
Hebron Reserve	75
Hunters Reserve	76
Jutland Street Reserve	77
Kate Sheppard Reserve	78
Knights Reserve	79
Knights Road Corner Reserve	80
Long Bay / Beach Road Reserve	
Longmead Reserve	83
Mairangi Bay Park	
Mairangi Bay Village Green	
Malters / Helvetia Road Reserve	
Marama Street Reserve	88
Murrays Bay Beach Reserve	89
Northcross Reserve	91
Oaktree Palliser Corner Reserve	93
Oaktree Reserve	95
Okura Esplanade Reserve	
Okura Reserve	97
Okura River Road Reserve	
Penguin Drive Reserve, Leach Reserve and Speedy Bush Reserve	
Penzance Road Reserve	
Portal Place Reserve	
Possum Ladder	
Ridgeline Park	104
Ringwood Reserve	
Rothesay Bay Beach Reserve	
Saddleback Reserve	
Seaford Place Reserve	
Sealy Reserve	110
Seaton Road Reserve	111
Sherwood Reserve	
Sidmouth Street Park	115

Squirrel Lane Reserve	117
Stredwick Reserve	118
Swell Park	120
Taiaotea Reserve and Bayside Drive Reserve	121
Torbay Heights	123
Vaughans Road Reserve	125
Waiake Beach Reserve	126
Watea Road Reserve	128
Winstones Cove	130
Woodridge Reserve	131

12 Ngā Papa Rēhia Tū Takitahi Individual Parks

This section covers the 285 parks in Hibiscus and Bays which are presented in individual sheets in alphabetical order. Please note these need to be read in conjunction with the park management principles and policies in Volume I of this plan.



12.1 Me pēhea te pānui i ngā whārangi papa rēhia takitahi How to read the individual park sheets

The following template explains how the content of the individual park sheets have been populated, including reference documents.

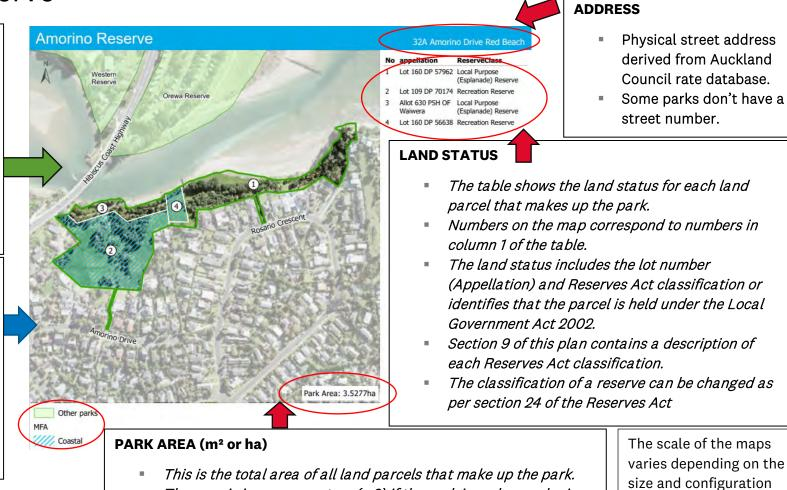
size.

Amorino Reserve

Local parks that are adjacent, or in close proximity to a park will often be visible on the map.

In this example Orewa Reserve and Western Reserve sit on the north side of the estuary from Amorino Reserve.

The hatching shows management focus areas for land classified as recreation reserve or land held under the Local Government Act. In this example the recreation reserve has a Coastal management focus.



The area is in square metres (m2) if the park is under one ha in

of the park.

LEASES & LICENCES

Example: Current or contemplated leases and licences within existing footprints for:

Organised sport and facilities including lawn bowls and petanque (recreation reserve)

- This section identifies the types of leases and licence activities that are contemplated within existing lease area footprints. It will generally reflect the current lease/licence activities on the park and identify the land classification where these types of lease or licence activities can occur i.e., recreation reserve or local purpose (community use) reserve.
- Note: if new future leases types/activities are known/anticipated these will be identified/contemplated in the management intention section.

VALUES KNOWN CULTURAL VALUES

- This section identifies areas of cultural significance to mana whenua. The examples below show the different levels of information how it will be displayed. All examples emphasise the need to discuss potential impacts on cultural values with mana whenua.
- **Example 1:** Area of cultural significance- refer to mana whenua.

KEY RECREATIONAL VALUES

- This section outlines a list of key recreational activities currently associated with the park. The impact on these need to be considered alongside other park values when approving/determining what activities can take place on parks. Refer to the table in Appendix I later in Part D for descriptions of these values.
- This is not an exhaustive list or the only recreational values for a park but is intended to be a start point that indicates known prominent values associated with that park.

This indicates areas that are likely to have significance for mana whenua. For example, many coastal or estuarine areas in Hibiscus and Bays may have been traditional food gathering or fishing areas, transportation routes or part of a wider cultural landscapes. This information is often not recorded or available to the public.

- Example 2: Recorded archeological site(s) of Māori origin – refer to mana whenua. This indicates a recorded Cultural Heritage Inventory (CHI) site of Māori origin. For example, common CHI sites in Hibiscus and Bays are middens, pits and terraces.
- Example 3 Ringditch Pa site (CHI No. 11637) close to the Hillcrest Road boundary extending over lots 11 to 15 - refer to mana whenua.

This indicates in more detail a significant or unique recorded CHI site. This level of detail is only provided for larger or more prominent recorded sites.

- Example 4 Refer to mana whenua. 'Refer to mana whenua' will be displayed when an area or specific site has not been identified. Mana whenua may not always want to indicate or publicise areas or sites of cultural significance. Therefore, it is important to refer to mana whenua to ensure activities on parks can avoid impact on cultural values where no specific information is given in this section.
- Example: Beach access / Connection / Play space

SIGNIFICANT NATURAL VALUES

- **Example 1:** WF11 Kauri podocarp broadleaved forest.
- Example 2: High quality native vegetation including Kauri forest remnant at the east end, which includes mature Kauri – oldest estimated at 300 years.
- This section is predominantly populated from data contained in the *Indigenous terrestrial*

and wetland ecosystems of Auckland 2017.

The document describes 36 terrestrial and wetland ecosystems in the Auckland region and is based on the national ecosystem classification system. The description in example 1 above *WF11 Kauri podocarp broadleaved forest* relates to the relevant section in the document which provides details on ICUN threat status (e.g., least concern, vulnerable, endangered, critically endangers, collapse). as well as distribution, characteristics, threats etc.

- Some parks may have additional information as described in example 2 where additional information on specific or unique known natural values may be useful.
- Note: Most parks by virtue have a variety of natural values the intention of this section is to identify known significant or unique values that may not be covered by the Auckland Unitary Plan Significant Ecological Area overlays.

HERITAGE VALUES

- Example: Historic Structure Military gun emplacement (CHI No. 3234)
- This section identifies recorded Cultural Heritage Inventory sites other than sites listed in the Known Cultural Values Section above. Examples include military structures, monuments, historic trees and places.

OTHER INFORMATION

 This section covers miscellaneous information specific to the park that may impact use or development.

Example: Contaminated Land – Closed Landfill

- Environmental monitoring and asset management, monitoring and inspections to ensure safe use by public.
- Potential constraints on ground intrusive projects and activities and notification of potential hazards.

KEY MANAGEMENT ISSUES

- Example: Stream bank erosion within the park is increasing as intensification of the surrounding residential area grows and more stormwater is discharged into the catchment.
- This section outlines management issues specific to the particular park.
- Note: this is not intended to be an exhaustive list of general park issues. Not all parks have a specific management issues, often issues are common to parks in general or to parks with the same management focus. These issues are generally covered in Part C under the management focus overview in Section 10 or in general policies in Section 11.

MANAGEMENT FOCUS

Examples:

- Informal recreation, see 10.2
- Organised sport and recreation, see 10.5
 Note: The management focus areas only apply to the land classified recreation reserve under the Reserves
 Act 1977 and the land subject to the Local Government Act 2002.
- Refer to Section 10 for a comprehensive explanation of how management focus areas apply to parks.
- Example 1: Maintain the informal recreation and coastal open space character of the park by balancing demands for increasing use of the park, particularly the beach frontage north of Laurence Street, for formal recreational activities and events (including those organised by lessees located on the park).
- Example 2: Consider implementing event free rest periods for parts of the park, or the whole park, to enable parkland to recover and protect causal use of the park during peak summer periods.

MANAGEMENT PRINCIPLES

Refer to **Section** 8

GENERAL POLICIES

Refer to Section 11

MANAGEMENT INTENTION

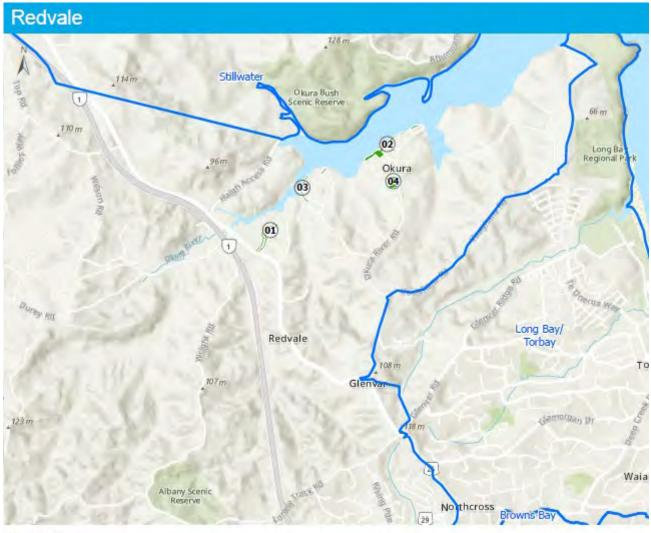
- Management intentions describe the management approach and/or desired outcomes for specific activities, experiences or issues on individual parks.
- This section may also provide direction on how specific activities should be provided for (i.e., maintaining public access to the beach) or what park unique features are intended to be retained, maintained altered or protected. It also may signal development opportunities (if known) that may be considered in the future.

12.2 Pae tohu Map key

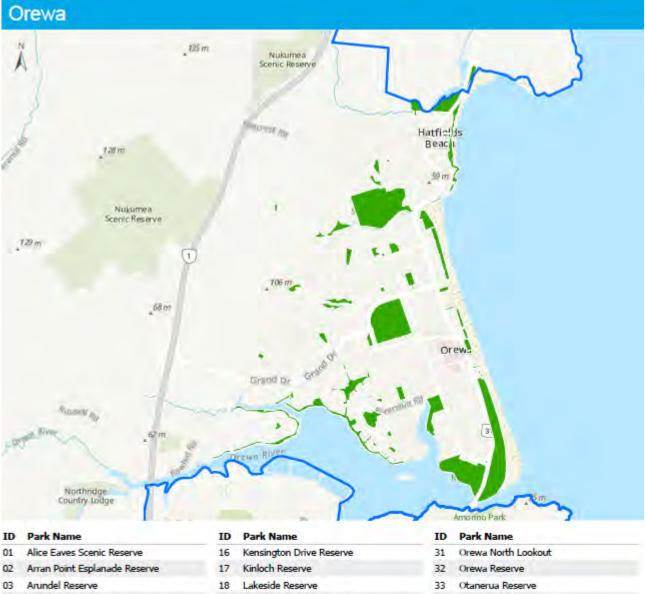
- Other parks
 Subject to Local Government Act
 Other Land Status
 Legal Road
 Crown
 Utility
 Management Focus Areas
 Coastal
 Community use
 Informal recreation
 Organised sport and recreation
 Protection of the natural environment
- Recreation and ecological linkage

12.3 Suburb maps





- ID Park Name
- 01 Awanohi Reserve
- 02 Deborah Reserve
- 03 Okura Esplanade Reserve
- 04 Okura Reserve



- 04 Ascot Way Reserve
- 05 Beachwood Drive Reserve
- 06 Brunton Park
- 07 Centreway Reserve
- 08 Centreway and Florence Avenue Reserve
- 09 Crampton Court Reserve
- 10 Forest Glen Esplanade
- 11 Grant Park
- 12 Grovenor Drive Reserve
- 13 Harvest Avenue Reserve
- 14 Hatfields Beach Reserve
- 15 Jamie Hansen Park

- 19 Landmark Terrace Reserve
- 20 Loop Road Reserve
- 21 Maka Terrace Park and Arran Point to Maka Terrace Accessway
- 22 Maygrove Esplanade Reserve
- 23 Maygrove Reserve
- 24 Moana Reserve
- 25 Moenui Avenue Reserve
- 26 Ngahere Jelas Reserve
- 27 Nickell Place Reserve
- 28 Nukumea Common Reserve
- 29 Ocean View Road Plantation Reserve
- 30 Orewa Marine Parade Reserve

- 34 Parkside Drive Reserve
- 35 Puriri Boulevard Reserve
- 36 Puriri Bush Reserve
- 37 Remembrance Reserve
- 38 Ringi Lane Reserve
- 39 Riverside Road Esplanade Reserve
- 40 Roberta Crescent Reserve
- 41 Settlers Grove Reserve (Eastern)
- 42 Settlers Grove Reserve (Western)
- 43 Victor Eaves Park
- 44 Waldorf Reserve
- 45 Western Reserve

Long Bay/ Torbay

16

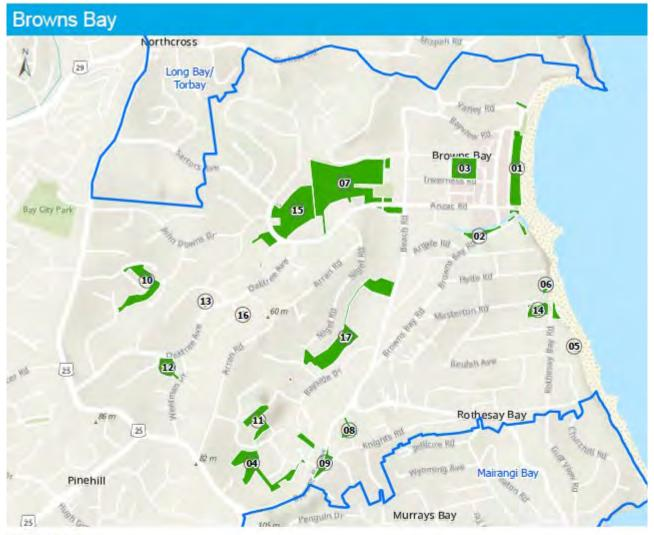
17

Glenvar Glade Reserve

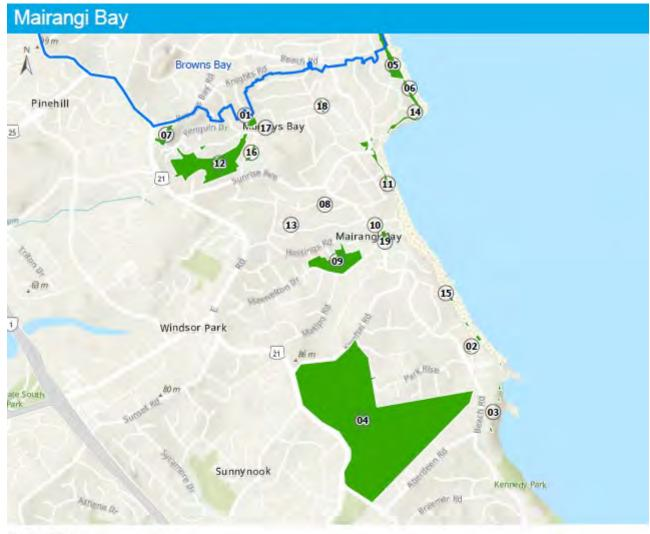
Hebron Reserve



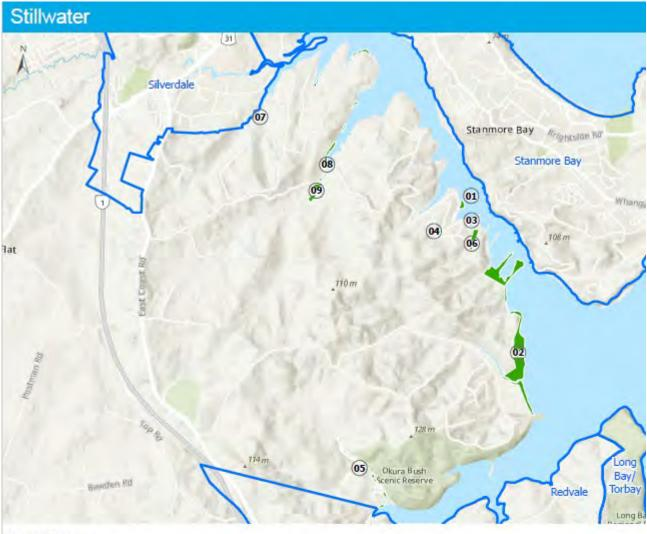
- 33 Winstones Cove
- 34 Woodridge Reserve



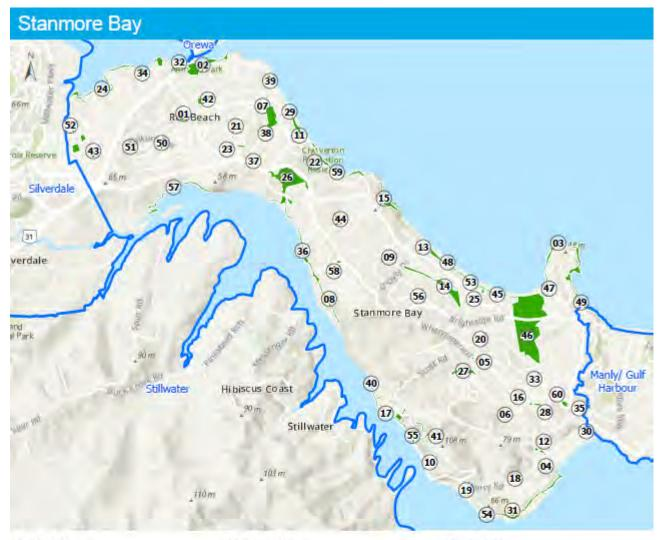
- 01 Browns Bay Beach Reserve
- 02 Browns Bay Creek
- 03 Browns Bay Village Green
- 04 Bushglen Reserve
- 05 Churchill to Rothesay Bay Esplanade Reserve
- 06 Clifftop Walkway Masterton to Beechwood
- 07 Freyberg Park
- 08 Knights Reserve
- 09 Knights Road Corner Reserve
- 10 Longmead Reserve
- 11 Malters / Helvetia Road Reerve
- 12 Oaktree Palliser Corner Reserve
- 13 Oaktree Reserve
- 14 Rothesay Bay Beach Reserve
- 15 Sherwood Reserve
- 16 Squirrel Lane
- 17 Taiaotea Reserve and Bayside Drive Reserve



- 01 Calypso Place Accessway
- 02 Campbells Bay (Huntly Road) Reserve
- 03 Campbells Bay Esplanade Reserve
- 04 Centennial Park
- 05 Churchill Reserve
- 06 Clifftop Walkway Murrays to Churchill
- 07 Hauraki Heights Reserve / Pinehill Lookout
- 08 Jutland Street
- 09 Mairangi Bay Park
- 10 Mairangi Bay Village Green
- 11 Murrays Bay Beach Reserve
- 12 Penguin Drive Reserve, Leach Reserve and Speedy Bush Reserve
- 13 Penzance Road Reserve
- 14 Portal Place Reserve
- 15 Possum Ladder
- 16 Saddleback Reserve
- 17 Seaford Place Reserve
- 18 Seaton Road Reserve
- 19 Sidmouth Street Park



- 01 Buster Elliot Memorial Landing Reserve
- 02 Dacre Historic and Esplanade Reserve
- 03 Duck Creek Reserve
- 04 Inlet Views Reserve
- 05 Okura River Esplanade
- 06 Stillwater Reserve
- 07 Weiti River Foundry Road Esplanade
- 08 Weiti River Lennon Access Road
- Esplanade Reserve
- 09 Willow Lane Reserve



- 01 Albatross Reserve
- 02 Amorino Reserve
- 03 Ardem Lookout Reserve
- 04 Arkles Strand Reserve
- 05 Arklow Reserve
- 06 Barwick Reserve
- 07 Bay Street Reserve
- 08 Blue Heron Rise Esplanade
- 09 Brookvale Reserve
- 10 Bruce Scott Reserve
- 11 Chelverton Reserve
- 12 Cochrane-Mckenzie Reserve
- 13 Cooper Lea Reserve
- 14 D'Oyly/Stanmore Bay Weir Reserve
- 15 Duncansby Lookout and Esplanade
- Reserve
- 16 Elan Reserve
- 17 Fairhaven Walk
- 18 Ferry Road / Hawaiian Parade Junction Reserve
- 19 Ferry Road Reserve
- 20 Francis Avenue Reserve

ID Park Name

- 21 Gilshennan Reserve
- 22 Glenelg Reserve
- 23 Higham Ferrers Reserve
- 24 Jelas / Moffat Esplanade Reserve
- 25 Joydon Place Reserve
- 26 Karaka Cove
- 27 Karepiro Drive Reserve
- 28 Link Crescent Reserve
- 29 Marellen Drive Beach Reserve
- 30 McKenzie Avenue Reserve
- 31 Mollyhawk Reserve
- 32 Orewa Estuary South Bridge Esplanade Reserve
- 33 Palmgreen Reserve and Rata Road Accessway
- 34 Pohutukawa Reserve and Esplanade
- 35 Polkinghome Reserve
- 36 Poplar Road Esplanade Reserve
- 37 Red Beach Lookout Reserve
- 38 Red Beach Park
- 39 Red Beach Waterfront Reserve
- 40 Riverhaven Drive Esplanade

- 41 Riverhaven Drive Reserve
- 42 Rosario Reserve
- 43 Seagate Reserve
- 44 Shadon-Springtime Reserve
- 45 Stanmore Bay East Beach Reserve
- 46 Stanmore Bay Park
- 47 Stanmore Bay Road-Ardem Avenue Accessway
- 48 Stanmore Bay West Beach Reserve
- 49 Swann Beach Reserve
- 50 Taikura Avenue Reserve
- 51 Tatou Pounamu Park
- 52 Totara Views Reserve
- 53 Vipond Road Beach Reserve
- 54 Wade Heads Esplanade
- 55 Wade River Road Reserves
- 56 Waiora Reserve
- 57 Weiti Esplanade Reserve Accessway
- 58 Weiti Views Reserve
- 59 Whale Cove Reserve
- 60 Whangaparaoa Community Centre

12.4 Ngā whārangi papa rēhia tū takitahi Individual park sheets

Aicken Reserve

948 Beach Road Waiake



	No	appellation	ReserveClass
	1	Lot 5 DP 32478	Local Purpose (Esplanade) Reserve
	2	Part Lot 3II DP 3442	Recreation Reserve
The second	3	Lot 4 DP 365659	Local Purpose (Esplanade) Reserve
	4	Part Lot 28 DP 47622	Recreation Reserve
	12.		Martin Carlo Martin Carl

5 Lot 27 DP 47622 Recreation Reserve

MFA Coastal

Aicken Reserve

LEASES & LICENCES

Current and contemplated leases and licences within existing footprints for:

 Organised marine recreation and education activities, meetings, training sessions and community activities including for sailing club, Scouts and Waterwise (Lot 27 DP 47622).

VALUES

KNOWN CULTURAL VALUES

Area of cultural significance - refer to mana whenua.

KEY RECREATIONAL VALUES

- Community events
- Connection
- Organised sport
- Play space
- Water based activities

OTHER INFORMATION

- May be subject to coastal inundation during storm events.
- Deep Creek flows along the length of the northern boundary of the park.

- The wave like shaped area adjacent to the Torbay Sailing Club building is reclaimed stream bed that forms part of the park extent.
- The walkway through the reserve connects
 Deep Creek Road and Beach Road.
- Nearby parks include Waiake Beach Reserve and Waiake Esplanade Reserve

KEY MANAGEMENT ISSUES

- Demand for space and competing use between organised water-based activities and casual users of the park.
- 2. Car parking within the park and along Beach Road is limited. This contributes to vehicle congestion and access issues particularly during sailing club regattas and over the summer months when Waiake Beach Front Reserve is heavily visited.
- Stream bank erosion is increasing as intensification of the surrounding residential area grows and more stormwater is discharged into the Deep Creek catchment.
- 4. At times during periods of heavy rain, stormwater runoff overflows directly into the stream.
- 5. The lack of lighting through the park.

6. Poor drainage due to the parks low- lying location.

MANAGEMENT FOCUS (refer to map)

- Coastal, see 10.1
- Informal recreation, see 10.2 Note: The management focus areas only apply to the land classified recreation reserve under the Reserves Act 1977.

MANAGEMENT PRINCIPLES

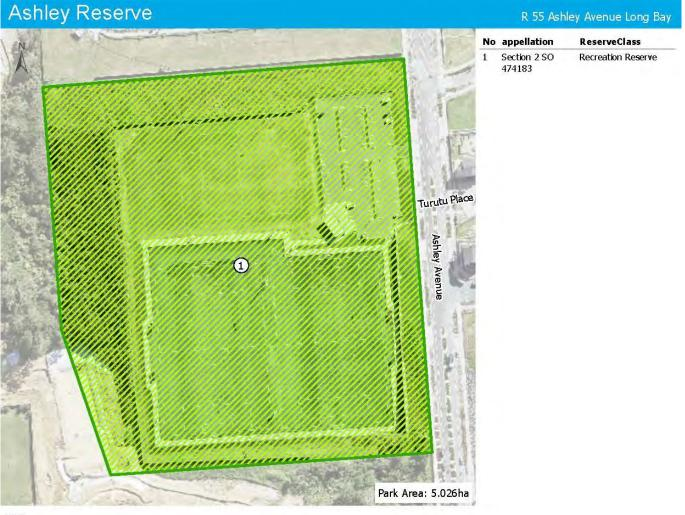
Refer to Section 8

GENERAL POLICIES

Refer to Section 11

MANAGEMENT INTENTION

- Consider opportunities for individual, family and group fitness suitable for a wide range of users.
- 2. Consider opportunities to improve the parks interface with Deep Creek including the connection to and along the stream for recreation and riparian restoration and enhancement.
- 3. Lighting the connection between Deep Creek Road and Beach Road maybe considered.



MFA ///// Organised sport and recreation

Ashley Reserve

VALUES

KNOWN CULTURAL VALUES

Refer to mana whenua.

KEY RECREATIONAL VALUES

- Informal recreation general
- Organised sport

OTHER INFORMATION

 Caldera Reserve and Coventry Reserve are within walking distance of the park. Long Bay Regional Park is also close by.

KEY MANAGEMENT ISSUES

- Heavy demand for use of the park, due to artificial turf and floodlighting, puts pressure on car parking within the park.
- 2. Future residential growth in the surrounding area is expected to increase the intensity of use for organised sport and increasing demand to use the park for casual recreation.

MANAGEMENT FOCUS

Organised sport and recreation, see 10.5

MANAGEMENT PRINCIPLES

Refer to Section 8

GENERAL POLICIES

Refer to Section 11

Awanohi Reserve



1393 East Coast Road Redvale

No	appellation	ReserveClass	
1	Lot 3 DP 128694	Local Purpose (Esplanade) Reserve	
2	Lot 3 DP 151996	Local Purpose (Esplanade) Reserve	
3	Lot 3 DP 154485	Local Purpose (Esplanade) Reserve	

Awanohi Reserve

LEASES & LICENCES

Current and contemplated leases and licences within existing footprints for:

 Organised marine recreation and education activities, meetings, training sessions and community activities including for sailing club, Scouts and Waterwise (Lot 27 DP 47622).

VALUES

KNOWN CULTURAL VALUES

 Area of cultural significance - refer to mana whenua.

KEY RECREATIONAL VALUES

- Community events
- Connection

- Organised sport
- Play space
- Water based activities

OTHER INFORMATION

- May be subject to coastal inundation during storm events.
- Deep Creek flows along the length of the northern boundary of the park.
- The wave like shaped area adjacent to the Torbay Sailing Club building is reclaimed stream bed that forms part of the park extent.
- The walkway through the reserve connects Deep Creek Road and Beach Road.
- Nearby parks include Waiake Beach Reserve and Waiake Esplanade Reserve

KEY MANAGEMENT ISSUES

- Demand for space and competing use between organised water-based activities and casual users of the park.
- 2. Car parking within the park and along Beach Road is limited. This contributes to vehicle congestion and access issues particularly during sailing club regattas and over the summer months when Waiake Beach Front Reserve is heavily visited.
- Stream bank erosion is increasing as intensification of the surrounding residential area grows and more stormwater is discharged into the Deep Creek catchment.
- 4. At times during periods of heavy rain, stormwater runoff overflows directly into the stream.
- 5. The lack of lighting through the park.
- 6. Poor drainage due to the parks low-lying location.

MANAGEMENT FOCUS

- Coastal, see 10.1
- Informal recreation, see 10.2
 Note: The management focus areas only apply to the land classified recreation reserve under the Reserves Act 1977.

MANAGEMENT PRINCIPLES

Refer to Section 8

GENERAL POLICIES

Refer to Section 11

MANAGEMENT INTENTION

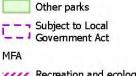
- 1. Consider opportunities for individual, family and group fitness suitable for a wide range of users.
- 2. Consider opportunities to improve the parks interface with Deep Creek including the connection to and along the stream for recreation and riparian restoration and enhancement.
- 3. Lighting the connection between Deep Creek Road and Beach Road maybe considered.

Awaruku Reserve

17 Awaruku Road Torbay



No	appellation	ReserveClass
1	Part Lot 2 DP 65561	Scenic Reserve 19(1) (b)
2	Part Lot 2 DP 65561	subject to Local Government Act 2002
3	Lot 5 DP 151147	Scenic Reserve 19(1) (b)
4	Lot 4 DP 61040	Scenic Reserve 19(1) (a)
5	Lot 3 DP 61040	Scenic Reserve 19(1) (a)



Recreation and ecological linkage

Awaruku Reserve

VALUES

KNOWN CULTURAL VALUES

Refer to mana whenua.

KEY RECREATIONAL VALUES

- Connection
- Informal recreation general
- Nature based activities
- Walking trails

SIGNIFICANT NATURAL VALUES

- VS3 Manuka kanuka scrub.
- WF8 Kahikatea pukatea forest.

Kauri.

OTHER INFORMATION

- Access through the park links Awaruku Road, Moorgreen Heights and Relko Crescent.
- Glenvar Glade Reserve and Coventry Reserve are nearby.

KEY MANAGEMENT ISSUE

 Increased risk of pathogen incursion, such as kauri dieback, infecting kauri and other native vegetation due to the extensive track network through the park and the location of paths next to young kauri.

MANAGEMENT FOCUS

 Recreation and ecological linkage, see 10.4
 Note: The management focus only applies to the land subject to the Local Government Act 2002.

MANAGEMENT PRINCIPLES

Refer to Section 8

GENERAL POLICIES

Refer to Section 11

MANAGEMENT INTENTIONS

 Actively protect and enhance natural values within the park particularly native vegetation, wildlife and associated ecosystems.

- 2. Support opportunities to protect the park from pathogen incursion, such as kauri dieback, including opportunities to improve, realign or relocate paths through the park particularly those near kauri.
- 3. Protect the natural values and character of the park and improve park users' experience and ability to connect with nature.
- Consider opportunities to improve connections through the park between Moorgreen Heights, Relko Crescent and Awaruku Road and deliver on the Hibiscus and Bays Greenways / Local Paths Plan 2016.

Awaruku Wetland



Other Land Status Legal Road Utility MFA Recreation and ecological linkage

Awaruku Wetland

VALUES

KNOWN CULTURAL VALUES

Refer to mana whenua.

KEY RECREATIONAL VALUE

Connection

OTHER INFORMATION

- The park is adjacent to Long Bay Regional Park. Swell Park, Ridgeline Park, Caldera Reserve and Coventry Reserve are also within walking distance.
- Adjoining lots, being Lot 302 DP 457552 (vested as a drainage reserve) and Lot 10 DP 36264 (unformed road reserve) provide pedestrian access to the park from Te Oneroa Way and Glenvar Road respectively.
- Auckland Transport is responsible for managing the unformed road reserve and Council's stormwater management team is responsible for managing the primary stormwater function of Lot 302 DP 457552.
- Both parcels of land are out of scope of this plan. The general policies and provisions of

R 19 Glenvar Road Torbay

No	appellation	ReserveClass
1	Lot 303 DP 457 552	Recreation Reserve
2	Lot 301 DP 457 552	Local Purpose (Esplanade) Reserve

this plan, particularly those relating to Awaruku Wetland, will guide the local board's position and any future input into management or development of this area where it is sought.

MANAGEMENT FOCUS

 Recreation and ecological linkage, see 10.4 Note: The management focus only applies to the land classified recreation reserve under the Reserves Act 1977.

MANAGEMENT PRINCIPLES

Refer to Section 8

GENERAL POLICIES

Refer to Section 11





Beach Road Park

LEASES & LICENCES

Current and contemplated leases and licences within existing footprints for:

 Community-based activities and services including support services for the development health and wellbeing of children including Plunket (Lot 3 DP 38400).

VALUES

KNOWN CULTURAL VALUES

Refer to mana whenua.

OTHER INFORMATION

 Watea Road Reserve and Sealy Reserve are within walking distance to the park.

MANAGEMENT FOCUS

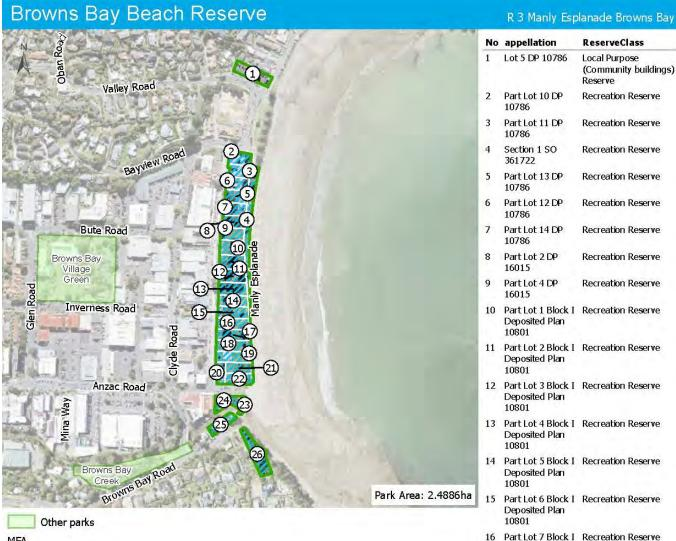
Community use, see 10.6

MANAGEMENT PRINCIPLES

Refer to Section 8

GENERAL POLICIES

Refer to Section 11



Deposited Plan 10801

Deposited Plan 10801

Deposited Plan 10801

I Deposited Plan 10801

Part Lot 2 DP

22 Lot 4 DP 41 245

Part Lot 3 DP

41245 21 Lot 3 DP 41245

> 18854 Part Lot 3 DP

18854 25 Lot 2 DP 52275

26 Lot 1 DP 96134

17

19

20

23

24

Part Lot 8 Block I Recreation Reserve

Part Lot 10 Block Recreation Reserve

Recreation Reserve

18 Part Lot 9 Block I Recreation Reserve



Browns Bay Beach Reserve

LEASES & LICENCES

Existing lease for:

 Marine related recreation, education and safety activities including the Browns Bay Marine Centre Trust (on parts of Lots 10 and 11 DP 10786).

VALUES

KNOWN CULTURAL VALUES

Area of cultural significance - refer to mana whenua.

KEY RECREATIONAL VALUES

- Beach access
- Boat launching
- Fitness and exercise activities
- Informal recreation general
- Play space
- Skate park
- Water based activities

SIGNIFICANT NATURAL VALUES

- WF4 Pohutukawa puriri broadleaved forest.
- Taiaotea Creek adjoins two of the parks separated land parcels and flows out to the sea at the southern end of the park.

HERITAGE VALUES

- Historic Structure Military Searchlight emplacement (CHI No.13666).
- Historic Structure Military Pillbox (CHI No.13665).

OTHER INFORMATION

- May be subject to coastal inundation during storm events.
- Te Araroa (New Zealand's Trail) route passes through the park.
- Browns Bay Creek, Browns Bay Village Green, Clifftop Walkway - Masterton to Beechwood and Rothesay Bay Beach Reserve are within walking distance of the park.
- Three areas of unformed road reserve are utilised as parkland, being land on the

seaward side of Manly Esplanade and the ends of Anzac Road and Browns Bay Road.

- While Auckland Council maintains this land, it is under the jurisdiction of Auckland Transport. The general policies and provisions of this plan will guide the local board's position and any future input into management or development of this area where it is sought.
- Three of the park's land parcels at the southern end of the park are separated from the main area of the park by Taiaotea Stream (also known as Browns Bay Creek).

KEY MANAGEMENT ISSUES

- 1. Busy multi-use park with high demand for access to the beach and space for various casual recreation activities.
- 2. Limited play offering for older children and teens at times causes conflict between families with young children and teens sharing the existing play space.
- 3. Narrow dune system along the beach frontage is susceptible erosion during storm events.
- 4. Lack of trailer parking and rigging area for boat ramp users adds to congestion and limits the use of the ramp.

MANAGEMENT FOCUS

 Coastal, see 10.1
 Note: The management focus only applies to the land classified recreation reserve under the Reserves Act 1977.

MANAGEMENT PRINCIPLES

Refer to Section 8

GENERAL POLICIES

Refer to Section 11

MANAGEMENT INTENTIONS

 Retain open areas to enable boat and watersport equipment rigging and consider improvements to the layout of beach access and paths that encourage safe separation between walkers, beach and park users and the boat rigging/maneuvering area.

- 2. Consider opportunities to provide all- abilities access and connection to the beach.
- 3. Consider opportunities to upgrade the skatepark and improve play opportunities for older children and teens.
- 4. Consider opportunities enhance park users' experience through interpretation of areas unique heritage and biodiversity.
- 5. To work with Auckland Transport over the management of unformed legal road that is currently utilised as parkland.

Browns Bay Creek



R 25 Browns Bay Road Browns Bay

No	appellation	ReserveClass
1	Part Lot 31 Block X DP 10801	Recreation Reserve
2	Lot 3 DP 180109	Recreation Reserve

MFA //// Recreation and ecological linkage

Browns Bay Creek Reserve

VALUES

KNOWN CULTURAL VALUES

Refer to mana whenua.

KEY RECREATIONAL VALUES

- Connection
- Informal recreation general

SIGNIFICANT NATURAL VALUES

 WF4 - Coastal broadleaved forest consisting of remnant indigenous canopy trees; mainly pohutukawa and kanuka but a single totara tree is also present.

OTHER INFORMATION

- May be subject to coastal inundation during storm events. Subject to coastal hazards.
- Taiaotea Stream runs along the park's northern boundary.
- Browns Bay Beach Reserve, Browns Bay Village Green and Clifftop Walkway -Masterton to Beechwood are within walking distance of the park.
- Part of Clyde Road sits within Part Lot 31 Block X DP 10801, at the eastern end of the park.
- The walkway through the reserve connects Clyde Road and Browns Bay Road.

KEY MANAGEMENT ISSUES

- Pest plants threatening the ecological integrity of the streamside planting and coastal forest area by smothering trees and shrubs and forming a dense ground cover stopping the regeneration of native plants.
- 2. Litter and rubbish accumulating in the coastal forest understory adjacent to the park's walkway.

MANAGEMENT FOCUS

Informal recreation, see 10.2

MANAGEMENT PRINCIPLES

Refer to Section 8

GENERAL POLICIES

Refer to Section 11

MANAGEMENT INTENTIONS

- Consider opportunities to implement proposals outlined in the Taiaotea Stream and Coastal Forest Community Restoration Plan. These may include the restoration of the riparian and coastal forest and development of recreational facilities.
- 2. To regularise the formed road passing through Part Lot 31 Block X DP 10801.

Browns Bay Village Green



Browns Bay Village Green

LEASES & LICENSES

Current and contemplated leases and licences within existing footprints for:

- Provision of community activities and services (Lots 10, 11, 14 and 15 Blk II DP 10801).
- Early childhood education and support services for the development, health and wellbeing of children including Plunket (Lot 9 and 10 Blk II DP 10801) and creche (Lot 14 and 15 Blk II DP 10801).

VALUES

KNOWN CULTURAL VALUES

Refer to mana whenua.

KEY RECREATIONAL VALUES

Community events

- Community leisure and recreation
- Informal recreation general

HERITAGE VALUES

Historic Site - Military - Browns Bay temporary military camp (CHI No. 20195).

OTHER INFORMATION

- Hibiscus and Bays Local Board office, Bays Community Centre, East Coast Bays Leisure Centre and East Coast Bays Library are located at the park, as are a community creche and senior citizens club.
- Browns Bay Creek, Browns Bay Beach Reserve and Freyberg Park are within walking distance of the reserve.
- The reserve connects Inverness Road, Glen Road and Bute Road.

KEY MANAGEMENT ISSUES

- 1. Multiple buildings located on the park limit outdoor open space available for events and casual public use.
- 2. Poor drainage limits ability for events to be held through the winter months.

MANAGEMENT PRINCIPLES

Refer to Section 8

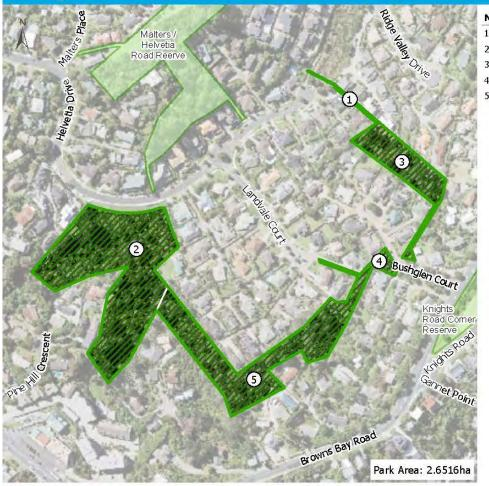
GENERAL POLICIES

Refer to Section 11

MANAGEMENT INTENTIONS

- 1. Retain as much usable open space as possible and limit the size of buildings within leased areas to their current footprint.
- 2. Consider a potential expansion of the footprint for early childhood education activities, namely creche, to provide for additional outdoor play and shade only; ensuring consideration is given to the potential impacts on and the ongoing maintenance and management requirements for any trees to be included within an expanded footprint.
- 3. Consider opportunities that enable better utilisation of open outdoor areas for events and casual public use.
- 4. Encourage community events that increase use of the park and add to the vibrancy of the park and Browns Bay town centre.

Bushglen Reserve



R 6 Bushglen Court Browns Bay

No	appellation	ReserveClass
1	Lot 80 DP 198802	Recreation Reserve
2	Lot 76 DP 198803	Recreation Reserve
3	Lot 79 DP 183514	Recreation Reserve
4	Lot 90 DP 183513	Recreation Reserve
5	Lot 77 DP 198804	Recreation Reserve

MFA ///// Protection of the natural environment

Other parks

Bushglen Reserve

VALUES

KNOWN CULTURAL VALUES

Refer to mana whenua.

KEY RECREATIONAL VALUE

Connection

SIGNIFICANT NATURAL VALUES

- VS2 Kanuka scrub forest.
- WF8 Kahikatea pukatea forest.
- Three stands of critically endangered Swamp Maire present in the reserve

OTHER INFORMATION

- The park is made up of two separated land parcels.
- Access to the park's walking tracks is gained from 36-40 Helvetia Drive.
- Access through the park links Landvale Court with Bushglen Court.
- Calypso Place Accessway, Hauraki Heights Reserve / Pinehill Lookout, Knights Reserve, Knights Road Corner Reserve and Malters/Helvetia Road Reserve are nearby

MANAGEMENT FOCUS

Protection of the natural environment, see 10.3

MANAGEMENT PRINCIPLES

Refer to Section 8

GENERAL POLICIES

Carnbrae Reserve

MFA

Cairnbrae Reserve

VALUES

KNOWN CULTURAL VALUES

Refer to mana whenua.

KEY RECREATIONAL VALUES

- Connection
- Informal recreation general
- Play space

OTHER INFORMATION

- Kate Sheppard Reserve is nearby.
- Access through the park links Cairnbrae Court and Toplis Drive.

KEY MANAGEMENT ISSUE

 Poor drainage in parts of the park particularly at the bottom of the slope near the play space.

MANAGEMENT FOCUS

Informal recreation, see 10.2

MANAGEMENT PRINCIPLES

Refer to Section 8

GENERAL POLICIES

- No appellation ReserveClass
- 1 Lot 69 DP 120136 Recreation Reserve
- 2 Lot 86 DP 124489 Recreation Reserve

MANAGEMENT INTENTION

Consider improving access down the slope and through the park between Cairnbrae Crescent and Toplis Drive particularly through areas where drainage is poor



MFA

Caldera Reserve

VALUES

KNOWN CULTURAL VALUES

Refer to mana whenua.

KEY RECREATIONAL VALUE

Informal recreation - general

OTHER INFORMATION

 Ashley Reserve, Coventry Reserve, Ridgeline Park and Swell Park are within 450m distance of the park. Long Bay Regional Park is also close by. Access through the park links Cavalli Road, Te Oneroa Way and Caldera Drive.

MANAGEMENT FOCUS

Informal recreation, see 10.2

MANAGEMENT PRINCIPLES

Refer to Section 8

GENERAL POLICIES

Calypso Place Accessway



R 38 Calypso Place Murrays Bay

- No appellation ReserveClass
- 1 Lot 61 DP 112776 Recreation Reserve

Other parks
MFA
Recreation and ecological
linkage

Calypso Place Accessway

VALUES

KNOWN CULTURAL VALUES

Refer to mana whenua.

KEY RECREATIONAL VALUES

- Connection
- Informal recreation general

OTHER INFORMATION

- Access through the park links Calypso Place, Seaford Place and Seaford Place Reserve.
- Knights Reserve, Knights Road Corner Reserve, Penguin Drive Reserve, Leach Reserve and Speedy Bush Reserve, Saddleback Reserve, Seaford Place Reserve are nearby.

MANAGEMENT FOCUS

Recreation and ecological linkage, see 10.4

MANAGEMENT PRINCIPLES

Refer to Section 8

GENERAL POLICIES

Campbell Glade Reserve



888 Beach Rd Waiake

- No appellation ReserveClass
- 1 Lot 206 DP 17342 Recreation Reserve

MFA //// Recreation and ecological linkage

Campbell Glade Reserve

VALUES

KNOWN CULTURAL VALUES

Refer to mana whenua.

KEY RECREATIONAL VALUE

Connection

OTHER INFORMATION

- Aicken Reserve, Deep Creek Reserve, Hebron Reserve and Waiake Beach Reserve are nearby.
- Access through the park links Hebron Road and Beach Road.

MANAGEMENT PRINCIPLES

Refer to Section 8

GENERAL POLICIES



R 8 Huntly Road Campbells Bay

No	appellation	ReserveClass
1	Lot 3 DP 63927	Local Purpose (Esplanade) Reserve
2	Lot 2 DP 21506	Recreation Reserve
3	Lot 1 DP 21506	Recreation Reserve
4	Lot 1 DP 21315	Recreation Reserve
5	Lot 2 DP 158482	Local Purpose (Visual amenity) Reserve

Other parks Other Land Status Legal Road MFA ///// Informal recreation

Campbells Bay (Huntly Road) Reserve

VALUES

KNOWN CULTURAL VALUES

 Area of cultural significance - refer to mana whenua.

KEY RECREATIONAL VALUES

- Beach access
- Informal recreation general
- Play space

Water based activities

SIGNIFICANT NATURAL VALUES

 Campbells Bay Stream, bird and fish habitat and native planting riparian zone.

OTHER INFORMATION

 Campbells Bay Stream adjoins the northern and western boundary of the main part of the park.

- Volunteers help to maintain riparian areas in the park.
- Campbells Bay Esplanade Reserves, Centennial Park and Possum Ladder are nearby.
- The legal status of the grassed area adjoining Lot 2 DP 21506 that accommodates the toilets is unformed road and is out of scope of this plan.
- While Auckland Council maintains this land, it is under the jurisdiction of Auckland Transport. The general policies and provisions of this plan will guide the local board's position and any future input into management or development of this area where it is sought.
- Land described as part of the old creek bed adjoins the esplanade reserve. Coastal

hazards have eroded most of these land parcels so much of the former land in these parcels may now be located in the Common Marine and Coastal Area (CMCA).

MANAGEMENT FOCUS

Coastal, see 10.1

Note: The management focus only applies to the land classified recreation reserve under the Reserves Act 1977.

MANAGEMENT PRINCIPLES

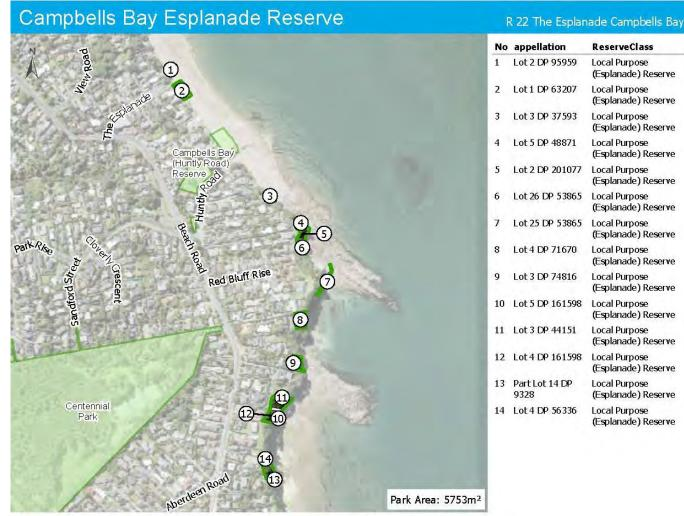
Refer to Section 8

GENERAL POLICIES

Refer to Section 11

MANAGEMENT INTENTION

 Ensure the need to retain open space is recognised when considering expanding play opportunities.



Other parks

Campbells Bay Esplanade Reserves

VALUES

KNOWN CULTURAL VALUES

Refer to mana whenua.

SIGNIFICANT NATURAL VALUES

• WF4 Pohutukawa puriri broadleaved forest.

OTHER INFORMATION

- May be subject to coastal inundation during storm events.
- The park includes multiple disconnected coastal land parcels.
- Campbells Bay (Huntly Road) Reserve, Centennial Park and Possum Ladder are nearby.

 Coastal processes have eroded a significant portion of the three northern most land parcels Lot 1 DP 63207, Lot 2 DP 95959 and Lot 3 DP 37593. As a result, most of this former land may now be located in the common marine and coastal area (CMCA).

MANAGEMENT PRINCIPLES

Refer to Section 8

GENERAL POLICIES

Centennial Park



R 184 Beach Road Campbells Bay

	No	appellation	ReserveClass
	1	Lot 1 DP 194865	Local Purpose (Community buildings) Reserve
	2	Lot 1 DP 194866	Recreation Reserve
	3	Lot 19 DP 27647	Local Purpose (Accessway) Reserve
	4	Lot 20 DP 52121	Recreation Reserve
	5	Lot 20 DP 56219	Recreation Reserve
ij	6	Lot 1 DP 194867	Recreation Reserve



Centennial Park

LEASES & LICENCES

Current and contemplated leases and licences within existing footprints for:

- Organised sport and facilities including golf and tennis (Lot 1 DP 194867)
- Early childhood education services (Lot 1 DP 194865.

VALUES

KNOWN CULTURAL VALUEs

Refer to mana whenua.

KEY RECREATIONAL VALUES

- Connection
- Cycling
- Education
- Informal recreation general

- Nature based activities
- Organised sport
- Shared paths
- Walking trails

SIGNIFICANT NATURAL VALUES

- VS3 Manuka kanuka scrub
- VS5 Broadleaved scrub forest
- WF13 Tawa kohekohe rewarewa hinau podocarp forest
- Campbells Bay Stream

HERITAGE VALUES

- Historic Site Gumdiggers Five (CHI No.9545).
- Historic Structure Military Pillbox (CHI No.14391).
- Historic Structure Military Pillbox (CHI No.13651).
- Historic Tree Avenue of Remembrance Pohutukawa (CHI No.17625).

OTHER INFORMATION

- Centennial Park was named for the New Zealand Centennial celebrations in 1940.
- Morton Way, which runs through the park, is named after Professor John Morton, who made significant contributions to native bush regeneration around Auckland.
- The history of restoration and management of the park's regenerating native bush dates back to the early 1900's.
- For the parks historical background and a comprehensive species list of native and exotic plants, and birds (introduced, endemic and native) refer to the previous Centennial Park Reserve Management Plan 2010.
- The restoration of the park's stream network

 a habitat for native fish, eels and insects is being undertaken by volunteers with council support.
- Council owned Lot 17 DP 156171, which adjoins the park's eastern boundary, is a stormwater detention area. It's stormwater management function is the responsibility of council's

stormwater management team and the parcel is out of scope of this plan.

- The steep nature of the park means there are a combination of permanent streams and seasonal overland flow paths running through the park.
- The Centennial Park Bush Society undertake voluntary work including pest management, restoration programmes, track development and maintenance in this park.
- The extensive track network through bush areas developed predominantly by volunteers includes a nature trail highlighting approximately 50 plants or plant groupings. The walkways connect to Beach Road, East Coast Road, Rae Road, Park Rise, Centennial Place, Ashbury Crescent and Sandford Street.
- The Hibiscus and Bays Greenways Local Paths Plan 2016 has identified a number of potential greenway routes and connections through and around the park. The Centennial Greenway Path is one of seven high priority greenway connections for Hibiscus and Bays.
- Campbells Bay (Huntly Road) Reserve and Campbells Bay Esplanade Reserves are nearby.

KEY MANAGEMENT ISSUES

- The narrowness of the internal park road combined with vegetation along the road edge limits visibility and makes it difficult for vehicles to pass. It also presents a potential safety issue for pedestrians and other vehicles using the road.
- 2. There are differing community opinions regarding vegetation management throughout the park. Some are seeking to restore the indigenous values of the bush areas while others appreciate the height, screening and amenity the existing exotic trees provide. The golf club lease area includes large areas of bush and a track developed and maintained by volunteers.
- 3. Stormwater from the road and golf course causes erosion issues within the steep bush

areas. This has been exacerbated by development pressure around the park.

4. The potential impact on stream life from chemical use for maintenance activities on the golf course.

MANAGEMENT FOCUS (refer to map)

- Organised sport and recreation, see 10.5
- Protection of the natural environment, see 10.3

Note: The management focus areas only apply to the land classified recreation reserve under the Reserves Act 1977.

MANAGEMENT PRINCIPLES

Refer to Section 8

GENERAL POLICIES

Refer to Section 11

MANAGEMENT INTENTIONS

General - applies to all areas

- Consider opportunities to improve connections through the park and deliver on the Hibiscus and Bays Greenways / Local Paths Plan 2016.
- 2. Actively protect and enhance natural values within the park particularly native vegetation, wildlife and associated ecosystems.
- Support opportunities to protect the park from pathogen incursion, such as kauri dieback, including opportunities to improve, realign or relocate paths through the park particularly those near kauri.
- 4. Consider ways to manage vehicle traffic between Beach Road and Rae Road to ensure

safe access for park users, pedestrians and cyclists and prevent damage to park assets.

- 5. Consider opportunities that improve park access and security including initiatives to reduce antisocial behaviour and improve security of facilities in the park.
- 6. Future restoration of the Arboretum will consider the viability of opportunities to incorporate low-impact pedestrian, wheelchair, buggy and cycleway access.

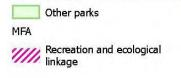
Management Focus Area: Protection of the natural environment

- 1. Retain the open space character of existing grassed areas for informal recreation.
- 2. Support ongoing removal of pine trees in this focus area and where safe and practical to do so consider leaving standing trunks to degrade naturally to provide ecological habitat.
- 3. Consider opportunities to improve park users experience and ability to connect with nature including interpretation of the natural values and history of the park's ecological restoration.

Management Focus Area: Organised sport and recreation

- Consider in any future grants of a new lease to the golf club whether their leased area should exclude large bush blocks not required for golfing purposes.
- 2. Support the protection and enhancement of the bush blocks sitting within the golf course.

Churchill Reserve R 101A Churchill Road Murrays Bay hurchill to No appellation ReserveClass Rothesay Bay Esplanade Reserve Lot 196 DP 36100 Local Purpose 1 (Esplanade) Reserve Lot 194 DP 36100 Recreation Reserve 2 Rot Montgomery Nenue Gulf View R lifftop Walkway Murrays ** Churchil Park Area: 2.5932ha



Churchill Reserve

VALUES

KNOWN CULTURAL VALUES

 Area of cultural significance – refer to mana whenua.

KEY RECREATIONAL VALUES

- Connection
- Informal recreation general

SIGNIFICANT NATURAL VALUES

WF4 Pohutukawa puriri broadleaved forest.

OTHER INFORMATION

- May be subject to coastal inundation during storm events.
- The Hibiscus and Bays Greenways / Local Paths Plan 2016 has identified a potential greenway connection through the park from Murrays Bay to Churchill Road. The Murrays to Churchill Path is one of seven high priority greenway connections for Hibiscus and Bays.
- Churchill Reserve is part of a 23-km long urban section of Te Araroa (New Zealand's Trail) that extends from Long Bay in the north to Devonport in the south.

 The park adjoins Churchill to Rothesay Esplanade Reserve to the north and the Clifftop Walkway - Murrays to Churchill to the south.

KEY MANAGEMENT ISSUES

 Exposed coastal cliffs are a feature of the clifftop reserves and are prone to instability and slips. Although the formed walkway is generally set back against the park's landward boundary, slips and erosion in narrow areas may threaten the ability to retain practical public access in the future.

MANAGEMENT FOCUS

 Recreation and ecological linkage, see 10.
 Note: The management focus only applies to the land classified recreation reserve under the Reserves Act 1977.

MANAGEMENT PRINCIPLES

Refer to Section 8

GENERAL POLICIES

Refer to Section 11

MANAGEMENT INTENTION

 Consider opportunities to improve connections through the park and deliver on the Hibiscus and Bays Greenways / Local Paths Plan 2016.

Churchill to Rothesay Bay Esplanade Reserve



37A Rothesay Bay Road Rothesay Bay

No	appellation	ReserveClass
1	Lot 3 DP 55420	Local Purpose (Esplanade) Reserve
2	Lot 3 DP 51298	Local Purpose (Esplanade) Reserve
3	Lot 3 DP 56820	Local Purpose (Esplanade) Reserve
4	Lot 3 DP 49288	Local Purpose (Esplanade) Reserve
5	Lot 3 DP 41015	Local Purpose (Esplanade) Reserve
6	Lot 3 DP 46375	Local Purpose (Esplanade) Reserve

Other parks

Churchill to Rothesay Esplanade Reserve

VALUES

KNOWN CULTURAL VALUES

Refer to mana whenua.

OTHER INFORMATION

 May be subject to coastal inundation during storm events.Churchill Reserve, Clifftop Walkway - Masterton To Beechwood and Rothesay Bay Beach Reserve are nearby.

KEY MANAGEMENT ISSUE

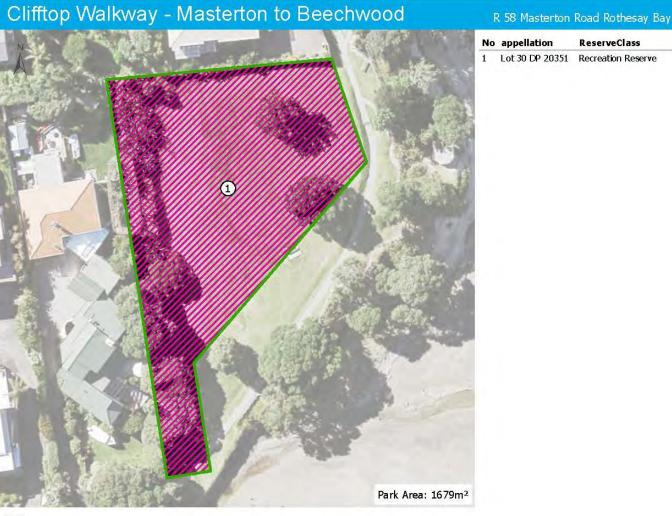
1. Exposed coastal cliffs are a feature of this park and are prone to instability and slips.

Due to coastal cliff erosion almost half of the park's former land may now be located in the Common Marine and Coastal Area (CMCA) including the entire width of the park in some areas.

MANAGEMENT PRINCIPLES

Refer to Section 8

GENERAL POLICIES



MFA //// Recreation and ecological linkage

Clifftop Walkway - Masterton to Beechwood

VALUES

KNOWN CULTURAL VALUES

 Area of cultural significance – refer to mana whenua.

KEY RECREATIONAL VALUES

- Connection
- Informal recreation general

SIGNIFICANT NATURAL VALUES

WF4 Pohutukawa puriri broadleaved forest.

OTHER INFORMATION

 May be subject to coastal inundation during storm events. Subject to coastal hazards.

- Browns Bay Beach Reserve, Browns Bay Creek, Churchill Reserve, Churchill to Rothesay Bay Esplanade Reserve and Rothesay Bay Beach Reserve are nearby.
- The land parcel to the East is a Crown owned Marginal Strip.
- The walkway, which is largely situated in the Marginal Strip, is part of a 23-km long urban section of Te Araroa (New Zealand's Trail) that extends from Long Bay in the north to Devonport in the south. It connects Beechwood Road, Hyde Road and Masterton Road.

 Historic Structure - Military Pillbox (CHI No.3191) is located in the adjacent marginal strip.

MANAGEMENT FOCUS

Recreation and ecological linkage, see 10.4

MANAGEMENT PRINCIPLES

Refer to Section 8

GENERAL POLICIES

Refer to Section 11

MANAGEMENT INTENTION

 Consider opportunities to improve connections through the park and deliver on the Hibiscus and Bays Greenways / Local Paths Plan 2016.



Other parks

Clifftop Walkway - Murrays to Churchill

VALUES

KNOWN CULTURAL VALUES

 Area of cultural significance – refer to mana whenua.

KEY RECREATIONAL VALUES

- Connection
- Informal recreation general

SIGNIFICANT NATURAL VALUES

WF4 Pohutukawa puriri broadleaved forest.

OTHER INFORMATION

- May be subject to coastal inundation during storm events.
- The Hibiscus and Bays Greenways / Local Paths Plan 2016 has identified a potential greenway connection through the park from Murrays Bay in the south to Churchill Road, through Churchill Reserve in the north. The Murrays to Churchill Path is one of seven high priority greenway connections for Hibiscus and Bays. The Murrays to Churchill clifftop walkway is part of a 23-km long urban section of Te Araroa (New Zealand's Trail) that extends from Long Bay in the north to Devonport in the south.
- The park adjoins Portal Place Reserve.
- Walkways in the reserve connect Portal Place (via Portal Place Reserve) to Churchill Road

(via Churchill Reserve) and Gulf View Road (via Murrays Bay Beach Reserve).

KEY MANAGEMENT ISSUES

- Exposed coastal cliffs are a feature of the clifftop walkway reserves and are prone to instability and slips. Although the formed walkway is generally set back against the park's landward boundary, slips and erosion in narrow areas pose a possible safety risk and threaten future public access.
- 2. Garden green waste dumping over cliff edge.

MANAGEMENT PRINCIPLES

Refer to Section 8

GENERAL POLICIES

Refer to Section 11

MANAGEMENT INTENTION

 Consider opportunities to improve connections through the park and deliver on the Hibiscus and Bays Greenways / Local Paths Plan 2016.



MFA Recreation and ecological linkage

Coventry Reserve

VALUES

KNOWN CULTURAL VALUES

Refer to mana whenua.

SIGNIFICANT NATURAL VALUES

Native vegetation.

OTHER INFORMATION

 Ashley Reserve, Awaruku Reserve, Awaruku Wetland, Caldera Reserve, Coventry Reserve, Glenvar Glade Reserve, Ridgeline Park and Swell Park are nearby.

MANAGEMENT FOCUS

Protection of the natural environment, see 10.3

MANAGEMENT INTENTION

1. Protect the natural values and character of the park.

MANAGEMENT PRINCIPLES

Refer to Section 8

GENERAL POLICIES

Cranston Street Reserve

R 32 Cranston Street Torbay

ReserveClass



1	Lot 31 DP 98195	Recreation Reserve
2	Lot 34 DP 98622	Local Purpose (Accessway) Reserve
3	Lot 34 DP 80470	Recreation Reserve
4	Lot 9 DP 72088	Local Purpose (Accessway) Reserve
5	Lot 10 DP 72088	Local Purpose (Accessway) Reserve

No appellation

MFA //// Informal recreation //// Recreation and ecological linkage

Cranston Street Reserve

VALUES

KNOWN CULTURAL VALUES

Refer to mana whenua.

KEY RECREATIONAL VALUES

- Connection
- Informal recreation general
- Play space

OTHER INFORMATION

 Access through the park links Cranston Street, Cermanco Place, Acacia Road, Garden Lane and Alexander Avenue. Deep Creek Reserve and Gerontius Reserve are nearby.

MANAGEMENT FOCUS (refer to map)

- Informal recreation, see 10.2
- Recreation and ecological linkage, see 10.4 Note: The management focus areas only apply to the land classified recreation reserve under the Reserves Act 1977.

MANAGEMENT PRINCIPLES

Refer to Section 8

GENERAL POLICIES



Deborah Reserve

VALUES

KNOWN CULTURAL VALUES

Recorded archaeological sites of Māori origin
 - refer to mana whenua.

KEY RECREATIONAL VALUES

- Boat launching
- Connection
- Informal recreation general

SIGNIFICANT NATURAL VALUES

- SA1 Mangrove forest scrub.
- WF4 Coastal broadleaved forest.

OTHER INFORMATION

 May be subject to coastal inundation during storm events.

- Walkways in the reserve connect Deborah Place and Valerie Crescent to the end of Okura River Road.
- Okura Esplanade Reserve is directly adjacent to the east. Okura Reserve is also nearby.
- The end of Okura River Road leading to the boat ramp is maintained as part of the park but is legal road.
- While Auckland Council maintains this land, it is under the jurisdiction of Auckland Transport. The general policies and provisions of this plan will guide the local board's position and any future input into management or development of this area where it is sought.

MANAGEMENT PRINCIPLES

GENERAL POLICIES

Refer to Section 11

MANAGEMENT INTENTION

1. Actively protect and enhance natural values within the park particularly native vegetation including Mangrove forest scrub and Coastal broadleaved forest, wildlife and associated ecosystems.

Deep Creek Reserve 32 Deep Creek Road Waiake Alexander Avenue No appellation ReserveClass Lot 9 DP 31672 1 **Recreation Reserve** Part Allot 189 DP Recreation Reserve 2 1383 Lot 2 DP 82389 Recreation Reserve 3 2 3 Mawson Avenue Hebron Reserve Yolt AL Park Area: 4.5428ha



Deep Creek Reserve

VALUES

KNOWN CULTURAL VALUES

Refer to mana whenua.

KEY RECREATIONAL VALUES

- Connection
- Cycling
- Informal recreation general
- Organised sport

SIGNIFICANT NATURAL VALUES

Native vegetation.

OTHER INFORMATION

- Part of the land was gazetted as East Coast Bays Domain in the 1960s and renamed Deep Creek Reserve in 1982 by the Minister of Lands.
- Contaminated land Closed Landfill. Regular inspections undertaken on a 3-yearly basis to ensure safe use by public and notification of

potential hazards. Potential constraints on ground intrusive projects and activities.

- Campbell Glade Reserve, Cranston Street Reserve, Gerontius Reserve and Hebron Reserve are all nearby.
- A walkway through the park connects Deep Creek Road and Mawson Avenue.

KEY MANAGEMENT ISSUES

- 1. The Mawson Street entrance to the park is poorly laid out making public access to the park unclear and giving the impression of private property.
- 2. Poor drainage and a lack of formed access through the middle of the park limits use as a connection between Mawson Street and Deep Creek Road particularly over the winter

months and during extended periods of wet weather.

MANAGEMENT FOCUS

- Informal recreation, see 10.2
- Organised sport and recreation, see 10.5

MANAGEMENT PRINCIPLES

Refer to Section 8

GENERAL POLICIES

Refer to Section 11

MANAGEMENT INTENTIONS

- Consider improving the entry layout and public awareness of access to the park from Mawson Street.
- 2. Actively protect and enhance natural values within the park particularly native vegetation, wildlife and associated ecosystems.

Emlyn Place Reserve



24 Emlyn Place Awaruku

No	appellation	ReserveClass
1	Lot 23 DP 131023	Recreation Reserve
2	Lot 109 DP 138696	Recreation Reserve
3	Lot 24 DP 167742	Recreation Reserve
4	Lot 109 DP 138691	Recreation Reserve

Lot 109 DP Recreation Reserve 138692

5

Other parks
MFA
Protection of the natural
environment

Emlyn Place Reserve

VALUES

KNOWN CULTURAL VALUES

Refer to mana whenua.

KEY RECREATIONAL VALUES

- Informal recreation general
- Walking trails

SIGNIFICANT NATURAL VALUES

Medium to large kauri (eastern bush area).

OTHER INFORMATION

 Fitzwilliam Drive Reserve, Glenvar Close Reserve, Stredwick Reserve and Torbay Heights are nearby.

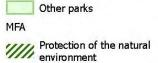
KEY MANAGEMENT ISSUE

 Risk of pathogen incursion, such as kauri dieback, infecting kauri and other native vegetation due to the walking tracks through the park's bush areas. In particular the proximity of the loop track in the eastern bush area next to a number of medium to large kauri.

Fitzwilliam Drive Reserve

R 76 Fitzwilliam Drive Torbay





Fitzwilliam Drive Reserve

VALUES

KNOWN CULTURAL VALUES

Refer to mana whenua.

KEY RECREATIONAL VALUE

Connection

SIGNIFICANT NATURAL VALUES

- VS2 Kanuka scrub forest.
- Kauri.

OTHER INFORMATION

- Access through the park links Fitzwilliam Drive, Dee Place, Glenvar Road and Emlyn Place.
- Emlyn Place Reserve, Glenvar Close Reserve, Kate Sheppard Reserve, Okura River Road Reserve, Stredwick Reserve and Torbay Heights are nearby.

MANAGEMENT FOCUS

 Protection of the natural environment, see 10.3

MANAGEMENT PRINCIPLES

Refer to Section 8

GENERAL POLICIES

Refer to Section 11

MANAGEMENT INTENTION

- Actively protect and enhance natural values within the park particularly native vegetation including kanuka scrub forest, wildlife and associated ecosystems.
- 2. Support opportunities to protect the park from pathogen incursion, such as kauri dieback, including opportunities to improve, realign or relocate paths through the park particularly those near kauri.
- 3. Protect the natural character of the park and improve park users' experience and ability to connect with nature.

Freyberg Park

///// Informal recreation

11

Organised sport and recreation



4 Woodlands Crescent Browns Bay

No	appellation	ReserveClass
1	Lot 1 DP 26952	Recreation Reserve
2	Lot 27 Block V DP 10801	Recreation Reserve
3	Lot 26 Block V DP 10801	Recreation Reserve
4	Part Lot 2 DP 39141	Local Purpose (Community buildings) Reserve
5	Part Lot 3 DP 39141	Local Purpose (Community buildings) Reserve
6	Lot 2 DP 26952	Recreation Reserve
7	Lot 3 DP 26952	Recreation Reserve
8	Part Lot 25 Block V DP 10801	Recreation Reserve
9	Lot 19 DP 40933	Recreation Reserve
10	Part Lot 19 Block V DP 10801	Recreation Reserve
11	Lot 15 DP 40933	Recreation Reserve
12	Part Lot 7 DP 39141	Recreation Reserve
13	Part Lot 8 DP 39141	Recreation Reserve
14	Part Lot 6 DP 39141	Recreation Reserve
15	Part Lot 5 DP 39141	Recreation Reserve
16	Part Lot 9 DP 39141	Recreation Reserve
17	Part Lot 10 DP 39141	Recreation Reserve
18	Part Lot 9 DP 39141	Local Purpose (Community use) Reserve
19	Part Lot 10 DP 39141	Local Purpose (Community use) Reserve
20	Part Lot 15 Block V DP 10801	Local Purpose (Community facilities) Reserve
21	Part Lot 8 DP 39141	Local Purpose (Community use) Reserve
22	Part Lot 5 DP 39141	Recreation Reserve
23	Part Lot 7 DP 39141	Local Purpose (Community use) Reserve
24	Part Lot 6 DP 39141	Local Purpose (Community use) Reserve
25	Lot 16 Block V DP 10801	Recreation Reserve
26	Lot 3 DP 79736	Recreation Reserve
27	Part Lot 4 DP 39141	Recreation Reserve

Freyberg Park

LEASES & LICENCES

Current and contemplated leases and licences within existing footprints for:

- Organised sport and facilities including for rugby league, lawn bowls, tennis and squash (Lot 15 DP 40933, Pt Lot 1 DP 48478, Pt Lot 4 DP 39141 and Pt Lots 19 and 25 Blk V DP 10801).
- Early childhood education services (Pt Lots 2 and 3 DP 39141 local purpose (community buildings) reserve).
- Provision of community activities and services including the NZ Red Cross (Lot 3 DP 39141, Pt Lot 4 DP 39141, Pt Lot 7 DP 39141 and Pt Lot 8 DP 39141).

VALUES

KNOWN CULTURAL VALUES

Refer to mana whenua.

KEY RECREATIONAL VALUES

- Community leisure and recreation
- Connection
- Informal recreation general
- Organised sport
- Play space

SIGNIFICANT NATURAL VALUES

Taiaotea Stream runs through the park.

HERITAGE VALUES

 For a chronological account of the park history refer to the previous Freyberg Park and Sherwood Reserve Management Plan 1994.

OTHER INFORMATION

The park has a significant stormwater management role in the Taiaotea stormwater catchment area which is the responsibility of council's stormwater management team. A three- meter flood detention bund located between the playing fields provides flood protection to the Browns Bay commercial area.

- Council owns Part Lot 4 DP 40933, adjoining the park's southern boundary. This has a stormwater management function (public dam) and is out of scope of this plan.
- Freyberg Park adjoins Sherwood Reserve on its western boundary.
- Browns Bay Creek, Browns Bay Village Green and Taiaotea and Bayside Drive Reserves are nearby.
- The Browns Bay Bowling Club's greens are located on land owned by the club adjoining the park.
- Glencoe Road dissects the south eastern portion of the park.
- The St. Anne's Hall is located on the park.
- The Hibiscus and Bays Greenways / Local Paths Plan 2016 has identified a potential greenway connection through the park from Sherwood Reserve to Anzac Road. The Taiaotea Creek Path is one of seven high priority greenway connections for Hibiscus and Bays.
- Walkways through the reserve connect Beach Road, Woodlands Crescent, Glencoe Road.

KEY MANAGEMENT ISSUES

- The low-lying location of the park and its stormwater control function make the park susceptible to flooding and contribute to poor drainage.
- 2. Stream bank erosion particularly between Glencoe Road and Wilk Lane during concurrent high tide and large rain events.

MANAGEMENT FOCUS

- Organised sport and recreation, see 10.5
- Informal recreation, see 10.2
 Note: The management focus areas only apply to the land classified recreation reserve under the Reserves Act 1977.

MANAGEMENT PRINCIPLES

Refer to Section 8

GENERAL POLICIES

Refer to Section 11

MANAGEMENT INTENTIONS

- 1. Provide for the East Coast Bays Rugby League Club to re-establish a facility on the park based on a needs and site assessment. This will consider opportunities to co-locate with existing facilities on the park. Additional car parking at the park should be considered where there is a proven demand and particularly if existing parking is lost to future facility development.
- 2. Actively protect and enhance natural values within the park particularly along the riparian edge of Taiaotea Stream to improve instream ecological health and enhance visual amenity.
- 3. The flood control function of the park is recognised and managed in a way that limits,

as best as possible, the down time of the sports fields.

- Consider opportunities to improve connections through the park and deliver on the Hibiscus and Bays Greenways / Local Paths Plan 2016.
- 5. Consider alternative recreation, exercise and fitness training opportunities for sports teams and the public.
- 6. Approval of any new building on the park is to be consistent with:
 - a. the findings of a needs assessment for the building and / or associated activity and;
 - b. policies 11.1.2 (Buildings) and 11.1.7 (Park Development).

Gerontius Reserve

R 3 Gerontius Glade Torbay



1 Lot 133 DP 78709 Recreation Reserve



MFA Protection of the natural environment

Gerontius Reserve

VALUES

KNOWN CULTURAL VALUES

Refer to mana whenua.

KEY RECREATIONAL VALUES

Informal recreation - general

SIGNIFICANT NATURAL VALUES

WF8 Kahikatea pukatea forest.

OTHER INFORMATION

 Cranston Street Reserve, Deep Creek Reserve and Stredwick Reserve are nearby.

MANAGEMENT FOCUS

Protection of the natural environment, see 10.3

MANAGEMENT PRINCIPLES

Refer to Section 8

GENERAL POLICIES

Glenvar Close Reserve



R362 Glenvar Road Torbay

No	appellation	ReserveClass
1	Part Allot 324	Local Purpose
	PSH OF Okura	(Environmental protection) Reserve
2	Part Allot 326	Local Purpose
	PSH OF Okura	(Environmental

Glenvar Close Reserve

VALUES

KNOWN CULTURAL VALUES

Refer to mana whenua.

SIGNIFICANT NATURAL VALUES

Native vegetation.

OTHER INFORMATION

 Emlyn Place Reserve, Fitzwilliam Drive Reserve, Kate Sheppard Reserve and Torbay Heights are nearby.

MANAGEMENT FOCUS

 Protection of the natural environment, see 10.3

Note: The management focus only applies to the land subject to the Local Government Act 2002.

MANAGEMENT PRINCIPLES

Refer to Section 8

GENERAL POLICIES

Refer to Section 11

MANAGEMENT INTENTION

1. Actively protect and enhance natural values within the park particularly native vegetation, wildlife and associated ecosystems.

Glenvar Glade Reserve



R135 Glenvar Road Torbay

No	appellation	ReserveClass
1	Lot 1 DP 179430	Recreation Reserve
2	Lot 10 DP 103552	Scenic Reserve 19(1) (b)
3	Lot 9 DP 103552	Scenic Reserve 19(1) (b)

MFA

Protection of the natural environment

Glenvar Glade Reserve

VALUES

KNOWN CULTURAL VALUES

Refer to mana whenua.

SIGNIFICANT NATURAL VALUES

WF8 Kahikatea pukatea forest.

OTHER INFORMATION

 Ashley Reserve, Awaruku Reserve and Coventry Reserve are nearby.

MANAGEMENT FOCUS

 Protection of the natural environment, see 10.3

Note: The management focus only applies to the land classified recreation reserve under the Reserves Act 1977.

MANAGEMENT PRINCIPLES

Refer to Section 8

GENERAL POLICIES

Hauraki Heights Reserve / Pinehill Lookout



R 513 East Coast Road Murrays Bay

No	appellation	ReserveClass
1	Lot 36 DP 37433	Recreation Reserve
2	Lot 37 DP 37433	Recreation Reserve
3	Lot 95 DP 168769	Local Purpose (Accessway) Reserve

Other parks
Other Land Status
Utility
MFA
Recreation and ecological
linkage

Hauraki Heights Reserve / Pinehill Lookout

VALUES

KNOWN CULTURAL VALUES

Refer to mana whenua.

KEY RECREATIONAL VALUES

- Connection
- Informal recreation general

OTHER INFORMATION

 Access through the park links East Coast Road and Penguin Drive. This access passes through Part Allotment 251A Parish of Takapuna, a water reservoir site that is the managed by Watercare, that is outside the scope of this plan.

 Bushglen Reserve, Knights Road Corner Reserve, Malters/Helvetia Road Reserve and Penguin Drive Reserve, Leach Reserve and Speedy Bush Reserve are nearby.

MANAGEMENT FOCUS

 Recreation and ecological linkage, see 10.4 Note: The management focus only applies to the land classified recreation reserve under the Reserves Act 1977.

MANAGEMENT PRINCIPLES

Refer to Section 8

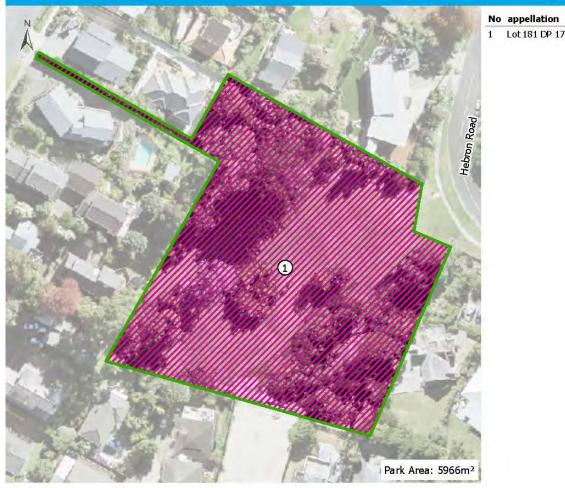
GENERAL POLICIES

Hebron Reserve

R 32 Hebron Road Waiake

Lot 181 DP 17342 Recreation Reserve

ReserveClass



MFA Recreation and ecological linkage

Hebron Reserve

VALUES

KNOWN CULTURAL VALUES

Refer to mana whenua.

KEY RECREATIONAL VALUES

- Connection
- Informal recreation general

OTHER INFORMATION

 Access through the park links Hebron Road and Deep Creek Road. Campbell Glade Reserve and Deep Creek Reserve are nearby.

MANAGEMENT FOCUS

Recreation and ecological linkage, see 10.4

MANAGEMENT PRINCIPLES

Refer to Section 8

GENERAL POLICIES

Hunters Reserve

R 168 Stredwick Drive Torbay

Lot 83 DP 39396 Recreation Reserve

Lot 10 DP 37741 Recreation Reserve

Lot 84 DP 39396 Recreation Reserve

ReserveClass



MFA //// Recreation and ecological linkage

Hunters Reserve

VALUES

KNOWN CULTURAL VALUES

Refer to mana whenua.

KEY RECREATIONAL VALUES

- Connection
- Informal recreation general

OTHER INFORMATION

 Access through the park links Salem Place, Stredwick Drive and Marina Road. Aicken Reserve, Sealy Reserve, Waiake Esplanade Reserve and Watea Road Reserve are nearby.

MANAGEMENT FOCUS

 Recreation and ecological linkage, see 10.4 Note: The management focus only applies to the land classified recreation reserve under the Reserves Act 1977.

MANAGEMENT PRINCIPLES

Refer to Section 8

GENERAL POLICIES

Jutland Street



9 Jutland Street Mairangi Bay

Noappellation1Lot 41 DP 34777

ReserveClass Local Purpose (Kindergarten) Reserve

Jutland Street Reserve

LEASES & LICENCES

Current and contemplated leases and licences within existing footprints for:

Early childhood education services (Lot 41 DP 34777).

VALUES

KNOWN CULTURAL VALUES

Refer to mana whenua.

OTHER INFORMATION

- Access through the reserve links Hythe Terrace and Jutland Street.
- Mairangi Bay Park, Mairangi Bay Village Green and Penzance Road Reserve are nearby.

MANAGEMENT PRINCIPLES

Refer to Section 8

GENERAL POLICIES



MFA ///// Recreation and ecological linkage

Kate Sheppard Reserve

VALUES

KNOWN CULTURAL VALUES

Refer to mana whenua.

OTHER INFORMATION

- Named for the New Zealand suffragette.
- Cairnbrae Reserve, Fitzwilliam Drive Reserve, Glenvar Close Reserve and Torbay Heights are nearby.

MANAGEMENT FOCUS

Recreation and ecological linkage, see 10.4

MANAGEMENT PRINCIPLES

Refer to Section 8

GENERAL POLICIES

Knights Reserve

R 71 Knights Road Rothesay Bay

No appellation

ReserveClass Lot 99 DP 35261 Recreation Reserve

Browns Bay Road 1 Knights Road Park Area: 4871m²

MFA ///// Informal recreation

Knights Reserve

VALUES

KNOWN CULTURAL VALUES

Refer to mana whenua.

KEY RECREATIONAL VALUES

- Connection .
- Informal recreation general

OTHER INFORMATION

- Access through the park links Browns Bay Road and Knights Road.
- Bushglen Reserve, Calypso Place Accessway, Knights Road Corner Reserve,

Malters/Helvetia Road Reserve, Penguin Drive Reserve, Leach Reserve and Speedy Bush Reserve, Seaford Place Reserve and Taiaotea and Bayside Drive Reserves are nearby.

MANAGEMENT FOCUS

Informal recreation, see 10.2

MANAGEMENT PRINCIPLES

Refer to Section 8 ÷.

GENERAL POLICIES

Refer to Section 11 н.

Knights Road Corner Reserve



R 86 Knights Road Rothesay Bay

- No appellation ReserveClass
 - Paremoremo

Allot 469 PSH OF Recreation Reserve

VALUES

Г MFA

KNOWN CULTURAL VALUES

Refer to mana whenua

Other parks Other Land Status Legal Road

///// Informal recreation

KEY RECREATIONAL VALUE

Informal recreation - general

OTHER INFORMATION

Bushglen Reserve, Calypso Place Accessway, Knights Reserve, Malters/Helvetia Road Reserve, Penguin Drive Reserve, Leach

Knights Road Corner Reserve

Reserve and Speedy Bush Reserve, Seaford Place Reserve and Taiaotea and Bayside Drive Reserves are nearby.

MANAGEMENT FOCUS

Informal recreation, see 10.2

MANAGEMENT PRINCIPLES

Refer to Section 8

GENERAL POLICIES

Long Bay / Beach Road Reserve R 1046 Beach Acad Totaky No appellation ReserveClass 1 Section 150 solject to Local S21153 Comment Act 2002 Local Physical 2 Lot3 DP 7820 Local Physical S2100 Comment Act 2002 Local Physical S2100 S2100 Scientin 150 S2100 Scientin 150 Scientin 2002 Local Physical Local Physical S2100 Scientin 2002 Local Physical S2100 Scientin 2002 Scientin 2002 S2100 Scientin 2002 Local Physical S2100 Scientin 2002 Local Physical

 Subject to Local Government Act

 MFA

 Recreation and ecological linkage

Long Bay / Beach Road Reserve

LEASES & LICENCES

Existing lease for:

 The Sir Peter Blake Marine Education and Recreation Centre (MERC) (Sec 1 SO 522319).

VALUES

KNOWN CULTURAL VALUES

 Area of cultural significance - refer to mana whenua.

KEY RECREATIONAL VALUES

- Beach access
- Education

Water based activities

OTHER INFORMATION

- Coastal processes have eroded the park, particularly in the south. As a result, part of the park's former land may now be located in the common marine and coastal area (CMCA).
- The Sir Peter Blake Marine Education and Recreation Centre (MERC) occupies the majority of the Northern end of the park adjoining Beach Road.
- Access through the park links Beach Road and Gilberd Place.

 Long Bay Regional Park is located adjacent to the park on the northern side of Beach Road and the Awaruku Creek, as is Awaruku Wetland.

MANAGEMENT PRINCIPLES

Refer to Section 8

GENERAL POLICIES

Refer to Section 11

MANAGEMENT INTENTION

 Support overnight accommodation for operational staff and participants involved in programs at the Sir Peter Blake Marine Education and Recreation Centre.



MFA MFA Recreation and ecological linkage

Longmead Reserve

VALUES

KNOWN CULTURAL VALUES

Refer to mana whenua.

KEY RECREATIONAL VALUES

- Beach access
- Informal recreation general

OTHER INFORMATION

 Access through the park links Mulgan Way, Langana Avenue and Gretna Green. Northcross Reserve, Oaktree Palliser Corner Reserve, Oaktree Reserve and Squirrel Lane Reserve are nearby.

MANAGEMENT FOCUS

Recreation and ecological linkage, see 10.4

MANAGEMENT PRINCIPLES

Refer to Section 8

GENERAL POLICIES

Mairangi Bay Park



63 Maxwellton Drive Mairangi Bay

No	appellation	ReserveClass
1	Lot 246 DP 13311	Recreation Reserve
2	Part Lot 94 DP 18893	Recreation Reserve
3	Part Lot 94 DP 18893	Recreation Reserve
4	Lot 165 DP 13311	Recreation Reserve
5	Part Lot 104 DP 13311	Recreation Reserve
6	Lot 3 DP 71693	Recreation Reserve
7	Part Lot 1 DP 48177	Recreation Reserve
8	Part Lot 94 DP 18893	Local Purpose (Community buildings) Reserve
9	Lot 2 DP 57719	Recreation Reserve
10	Part Lot 94 DP 18893	Local Purpose (Community buildings) Reserve
11	Part Allot SE194 PSH OF Takapuna	Local Purpose (Community buildings) Reserve
12	Allot 459 PSH OF Takapuna	Local Purpose (Accessway) Reserve
13	Part Allot SE194 PSH OF Takapuna	Local Purpose (Community buildings) Reserve
14	Lot 301 DP 65288	Recreation Reserve
15	Part Allot NW193 PSH OF Takapuna	Recreation Reserve
16	Part Allot NW193 PSH OF Takapuna	Local Purpose (Community buildings) Reserve

MFA Organised sport and recreation

Mairangi Bay Park

LEASES & LICENCES

Current and contemplated leases and licences within existing footprints for:

- Activities, services and associated facilities relating to performing and visual arts (Pt Lot 94 DP 18893 and Pt Allot SE194 Parish of Takapuna).
- Organised sport and facilities including tennis, lawn bowls and vollyball (Lot 165 DP 13311, Pt Lot 1 DP 48177, Pt Allot NW193 Parish of Takapuna, Pt Allot SE194 Parish of Takapuna).
- Organised recreation and education activities and facilities including scouts (Pt Lot 94 DP 18893).

VALUES

KNOWN CULTURAL VALUES

Refer to mana whenua.

KEY RECREATIONAL VALUES

- Informal recreation general
- Organised sport
- Play space

OTHER INFORMATION

- Significant wastewater infrastructure is located under the park's sports playing surface.
- Access through the park links Hastings Road, Killduff Place and Ramsgate Terrace.
- Mairangi Bay Beach Reserve, Mairangi Bay Village Green, Possum Ladder Sidmouth Street Park are nearby.

MANAGEMENT FOCUS


 Organised sport and recreation, see 10.5 Note: The management focus only applies to the land classified recreation reserve under the Reserves Act 1977.

MANAGEMENT PRINCIPLES

Refer to Section 8

GENERAL POLICIES

Mairangi Bay Village Green



R 4 Sidmouth Street Mairangi Bay

NoappellationReserveClass1Lot 158 DP 13311Recreation Reserve2Lot 157 DP 13311Recreation Reserve

MFA

Mairangi Bay Village Green

VALUES

KNOWN CULTURAL VALUES

Refer to mana whenua.

KEY RECREATIONAL VALUES

- Connection
- Informal recreation general
- Play space

OTHER INFORMATION

 Jutland Street Reserve, Mairangi Bay Beach Reserve, Mairangi Bay Park and Sidmouth Street Park are nearby.

MANAGEMENT FOCUS

Informal recreation, see 10.2

MANAGEMENT PRINCIPLES

Refer to Section 8

GENERAL POLICIES

Malters / Helvetia Road Reserve

No appellation ReserveClass 1 Altotics PHyDIC Recreation Reserve 1akapuna 2 Lot 78 DP 198801 Recreation Reserve 1b appellation Recreation Reserve Recreation Reserve 1 Distance Recreation Reserve Recreation Reserve 2 Lot 78 DP 198801 Recreation Reserve 3 Lot 100 DP Recreation Reserve 3 US 100 DP Recreation Reserve 3 US 100 DP Recreation Reserve

Other parks
Management Focus Areas
Protection of the natural
environment

Malters / Helvetia Road Reserve

VALUES

KNOWN CULTURAL VALUES

Refer to mana whenua.

KEY RECREATIONAL VALUE

Informal recreation

SIGNIFICANT NATURAL VALUES

Native vegetation.

OTHER INFORMATION

 Bushglen Reserve, Hauraki Heights Reserve / Pinehill Lookout, Knights Reserve, Knights Road Corner Reserve, Oaktree Palliser Corner Reserve, Squirrel Lane Reserve and Taiaotea and Bayside Drive Reserves are nearby.

MANAGEMENT FOCUS

Recreation and ecological linkage, see 10.4

MANAGEMENT PRINCIPLES

Refer to Section 8

GENERAL POLICIES

Refer to Section 11

MANAGEMENT INTENTION

 Protect the natural values and character of the reserve and improve park users experience and ability to connect with nature.

Marama Street Reserve

15 Marama Street Torbay ReserveClass

Local Purpose

Local Purpose (Esplanade) Reserve

Local Purpose (Accessway) Reserve

(Esplanade) Reserve

Lot 1 DP 63284

Lot 4 DP 52000

N The Determinent T. Party	So Storage	No	appellation
A BY AND A CAMPANY	(IIII Poad	1	Part Lot 30 DEEDS 1022
STAR BOARD IN Street	*	2	Lot 1 DP 63284
	100	3	Lot 4 DP 52000
Ringwood Street			
Ringwood	X A		
Ringwood Reserve			
	12		
SE MARE REPEALED AND			
	- B.		
Marama Street	10		
Winstones Cove 2	A. 1		
And the second s	and a		
	1000		
and the second sec			
and the second second second			
	Park Area: 9410m ²		

Other parks

Marama Street Reserve

VALUES

KNOWN CULTURAL VALUES

Area of cultural significance - refer to mana whenua.

KEY RECREATIONAL VALUE

Informal recreation - general

OTHER INFORMATION

Steep coastal cliffs that are subject to coastal hazards run the length of the park from the

adjoining unformed legal road at the end of Cliff Road in the north to Winstones Cove at the southern end of the park.

Ringwood Reserve is to the north.

MANAGEMENT PRINCIPLES

Refer to Section 8 н.

GENERAL POLICIES

Murrays Bay Beach Reserve



513 Beach Road Murrays Bay

No	appellation	ReserveClass
1	Lot 55 DP 13312	Local Purpose (Community facilities) Reserve
2	Lot 56 DP 13312	Local Purpose (Community facilities) Reserve
3	Section 2 SO 488450	subject to Local Government Act 2002
4	Part Lot 172 DP 13312	subject to Local Government Act 2002
5	Lot 4 DP 105445	Recreation Reserve
6	Lot 5 DP 105445	Recreation Reserve
7	Allot 393 PSH OF Takapuna	Recreation Reserve
8	Part Allot 183 PSH OF Takapuna	subject to Local Government Act 2002
9	Section 1 SO 488450	subject to Local Government Act 2002

Other parks Subject to Local Government Act MFA Coastal

Murrays Bay Beach Reserve

LEASES & LICENCES

Current and contemplated leases and licences within existing footprints on the local purpose (community facilities) reserve land for:

 Providing for activities and services including residents association meetings (Lots 55 and 56 DP 13312).

VALUES

KNOWN CULTURAL VALUES

 Area of cultural significance - refer to mana whenua.

KEY RECREATIONAL VALUES

- Beach access
- Boat launching
- Connection
- Informal recreation general
- Play space
- Water based activities

SIGNIFICANT NATURAL VALUES

WF4 Pohutukawa puriri broadleaved forest.

HERITAGE VALUES

 Historic Structure - Military Pillbox (CHI No.13659).

OTHER INFORMATION

- May be subject to coastal inundation during storm events.
- Significant parts of the land utilised as park on the northern boundary and the seaward side of Beach Road, including parts of the play area, are located on unformed legal road.
- While Auckland Council maintains this land, it is under the jurisdiction of Auckland Transport. The general policies and provisions of this plan will guide the local board's position and any future input into management or development of this area where it is sought.

- Murrays Bay Sailing Club regularly utilise the launching ramp and the southern part of the park however their club rooms are located on their own land adjacent to Part Lot 172 DP 13312.
- The park connects to Clifftop Walkway-Murrays to Churchill in the north and Mairangi Bay Beach Reserves in the south.

MANAGEMENT FOCUS (refer to map)

- Coastal, see 10.1
- Community use, see 10.6
 Note: The management focus areas only apply to the land classified recreation reserve under the Reserves
 Act 1977 and the land subject to the Local Government Act 2002.

MANAGEMENT PRINCIPLES

Refer to Section 8

GENERAL POLICIES

Northcross Reserve



91 John Downs Drive Browns Bay

No	appellation	ReserveClass
1	Allot 630 PSH OF Takapuna	Scenic Reserve 19(1) (b)
2	Lot 181 DP 72916	Recreation Reserve

IIII Recreation and ecological linkage

Northcross Reserve

VALUES

MFA

KNOWN CULTURAL VALUES

Refer to mana whenua

KEY RECREATIONAL VALUE

Connection

SIGNIFICANT NATURAL VALUES

- WF13 tawa, kohekohe, rewarewa, hinau podocarp forest.
- Kauri.

OTHER INFORMATION

- Access through the park link John Downs Drive, Northcross Intermediate School and East Coast Road.
- Nearby parks include Longmead Reserve and Woodridge Reserve.

MANAGEMENT FOCUS

 Recreation and ecological linkage, see 10.4 Note: The management focus only applies to the land classified recreation reserve under the Reserves Act 1977.

MANAGEMENT PRINCIPLES

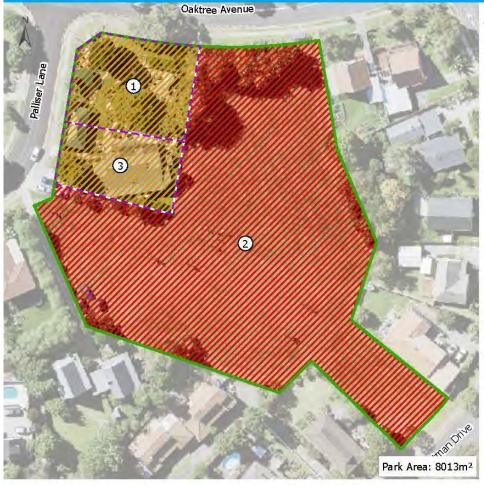
GENERAL POLICIES

Refer to Section 11

MANAGEMENT INTENTIONS

- Actively protect and enhance natural values within the park particularly native vegetation including tawa, kohekohe, rewarewa, hinau podocarp forest, wildlife and associated ecosystems.
- 2. Protect the natural character of the park and improve park users' experience and ability to connect with nature.
- Consider opportunities to improve connections through the park and deliver on the Hibiscus and Bays Greenways / Local Paths Plan 2016.

Oaktree Palliser Corner Reserve



R 106 Oaktree Avenue Browns Bay

No	appellation	ReserveClass
1	Lot 163 DP 83808	subject to Local

- Government Act 2002 2 Lot 161 DP 83812 Recreation Reserve
- 3 Lot 162 DP 83808 subject to Local Government Act 2002

Oaktree Palliser Corner Reserve

LEASES & LICENSES

Current and contemplated lease or licence within the existing footprint for:

 Early childhood education services (Lot 162 and 163 DP 83808).

VALUES

KNOWN CULTURAL VALUES

Refer to mana whenua.

KEY RECREATIONAL VALUES

- Connection
- Informal recreation general

OTHER INFORMATION

 Longmead Reserve, Malters/Helvetia Road Reserve, Oaktree Reserve and Squirrel Lane Reserve are nearby.

KEY MANAGEMENT ISSUES

 Lack of road frontage and the vegetation along Oak Tree Avenue limits visibility and passive surveillance of Lot 161 DP 83812 the open non-leased area of the park.

MANAGEMENT FOCUS (refer to map)

Informal recreation, see 10.2 (recreation reserve)

Community use see 10.6 (land subject to the LGA).

Note: The management focus areas only apply to the land classified recreation reserve under the Reserves Act 1977 and the land subject to the Local Government Act 2002.

MANAGEMENT PRINCIPLES

Refer to Section 8

GENERAL POLICIES

Refer to Section 11

MANAGEMENT INTENTION

- Consider play opportunities, including a formal path network between streets surrounding the park, that help expand the limited neighborhood play offer in the Browns Bay area.
- 2. Manage vegetation (without affecting the health of the trees) in a way that maintains park visibility from Oak Tree Avenue throughout the year.
- 3. Consider proposals to develop a community orchard / garden in the park.

Oaktree Reserve



R 52 Oaktree Avenue Browns Bay

- No appellation ReserveClass
- 1 Lot 933 DP 77534 Recreation Reserve

MFA

Oaktree Reserve

VALUES

KNOWN CULTURAL VALUES

Refer to mana whenua

KEY RECREATIONAL VALUES

Informal recreation – general

OTHER INFORMATION

 Longmead Reserve, Malters/Helvetia Road Reserve, Oaktree Palliser Corner Reserve, Squirrel Lane Reserve and Sherwood Reserve are nearby.

MANAGEMENT FOCUS

Informal recreation, see 10.2

MANAGEMENT PRINCIPLES

Refer to Section 8

GENERAL POLICIES

Okura Esplanade Reserve



R 16 Deborah Place Okura

100	No	appellation	ReserveClass
W. Harden	1	Lot 3 DP 198628	Local Purpose (Esplanade) Reserve
Contraction of the local distribution of the	2	Esp 3 DP 387105	Local Purpose (Esplanade) Reserve

Okura Esplanade Reserve

VALUES

KNOWN CULTURAL VALUES

Recorded archaeological sites of Māori origin
 refer to mana whenua.

SIGNIFICANT NATURAL VALUES

- SA1 Mangrove forest scrub.
- VS2 Kanuka scrub forest.
- WF4 Coastal broadleaved forest.

OTHER INFORMATION

- May be subject to coastal inundation during storm events. These are two disconnected esplanade reserves.
- To the east of Lot 3 DP 198628 is a Crown owned marginal strip.

• Awanohi Reserve Redvale, Deborah Reserve and Okura River Esplanade are nearby.

MANAGEMENT PRINCIPLES

Refer to Section 8

GENERAL POLICIES

Refer to Section 11

MANAGEMENT INTENTION

 Where opportunities arise, work with the Department of Conservation (who are responsible for management of the adjoining Crown owned marginal strip) to protect the parks natural values and enhance mutual ecological benefits for example from activities such as weed and animal pest control and riparian planting

Octora Reserve Sa Description I of population Reserved case I of population I of population

Okura Reserve

VALUES

KNOWN CULTURAL VALUES

Refer to mana whenua.

KEY RECREATIONAL VALUES

- Community events
- Community leisure and recreation
- Informal recreation general
- Play space

OTHER INFORMATION

- Okura Community Centre is located on the park.
- Deborah Reserve is nearby.

MANAGEMENT PRINCIPLES

Refer to Section 8

GENERAL POLICIES

Okura River Road Reserve



R272 Okura River Road Okura

No	appellation	ReserveClass
1	Lot 107 DP 472998	Local Purpose (Esplanade) Reserve
2	Lot 106 DP 472998	Local Purpose (Esplanade) Reserve

Okura River Road Reserve

VALUES

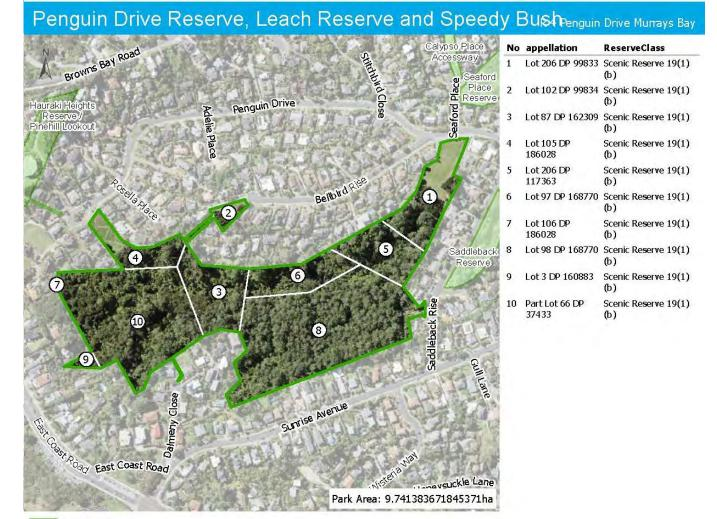
KNOWN CULTURAL VALUES

Refer to mana whenua.

MANAGEMENT PRINCIPLES

Refer to Section 8

GENERAL POLICIES



Other parks

Penguin Drive Reserve, Leach Reserve and Speedy Bush Reserve

VALUES

KNOWN CULTURAL VALUES

Refer to mana whenua.

KEY RECREATIONAL VALUES

- Connection
- Informal recreation general

SIGNIFICANT NATURAL VALUES

- Taiorahi Creek runs through the site
- Banded kokopu and koura have been recorded in the stream
- WF13 Tawa, kohekohe, rewarewa, hīnau podocarp forest

OTHER INFORMATION

- Part of the park is named after the pioneering Speedy family.
- Access through the parks links Penguin Drive with Bellbird Rise and Saddleback Rise.
- Bushglen Reserve, Calypso Place Accessway, Hauraki Heights Reserve / Pinehill Lookout, Knights Reserve, Knights Road Corner Reserve, Saddleback Reserve and Seaford Place Reserve are all nearby.

MANAGEMENT PRINCIPLES

Refer to Section 8

GENERAL POLICIES

Penzance Road Reserve



R 45 Penzance Road Mairangi Bay

- No appellation ReserveClass
- 1 Lot 95 DP 21249 Recreation Reserve

MFA ///// Recreation and ecological linkage

Penzance Road Reserve

VALUES

KNOWN CULTURAL VALUES

Refer to mana whenua.

OTHER INFORMATION

 Jutland Street Reserve and Mairangi Bay Park are nearby.

MANAGEMENT FOCUS

Recreation and ecological linkage, see 10.4

MANAGEMENT PRINCIPLES

Refer to Section 8

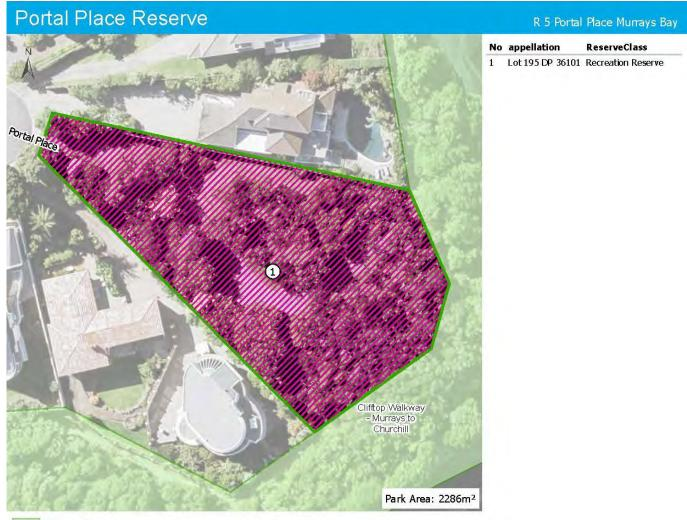
GENERAL POLICIES

Refer to Section 11

MANAGEMENT INTENTIONS

- Actively protect and enhance natural values within the park particularly native vegetation, wildlife and associated ecosystems.
- 2. Support opportunities to protect the park from pathogen incursion, such as kauri dieback, including opportunities to improve, realign or relocate paths through the park particularly those near kauri.
- 3. Consider developing a neighbourhood scale play space within the park to help address the gap in neighbourhood play provision in the surrounding area.

4. Consider opportunities to improve connections through the park and deliver on the Hibiscus and Bays Greenways / Local Paths Plan 2016.



Other parks MFA MFA Recreation and ecological linkage

Portal Place Reserve

VALUES

KNOWN CULTURAL VALUES

Refer to mana whenua.

KEY RECREATIONAL VALUE

Connection

OTHER INFORMATION

 Access through the park links Portal Place to the adjoining Clifftop Walkway - Murrays to Churchill.

MANAGEMENT FOCUS

- Recreation and ecological linkage, see 10.4
 MANAGEMENT PRINCIPLES
- Refer to Section 8

GENERAL POLICIES

Possum Ladder



R 39 View Road Mairangi Bay

No	appellation	ReserveClass
1	Lot 3 DP 40394	Local Purpose (Esplanade) Reserve
2	Part DP 24887	Local Purpose (Accessway) Reserve
3	Lot 8 DP 24887	Local Purpose (Esplanade) Reserve

Possum Ladder

VALUES

KNOWN CULTURAL VALUES

Refer to mana whenua.

KEY RECREATIONAL VALUES

- Connection
- Informal recreation general

SIGNIFICANT NATURAL VALUES

WF4 Pohutukawa puriri broadleaved forest.

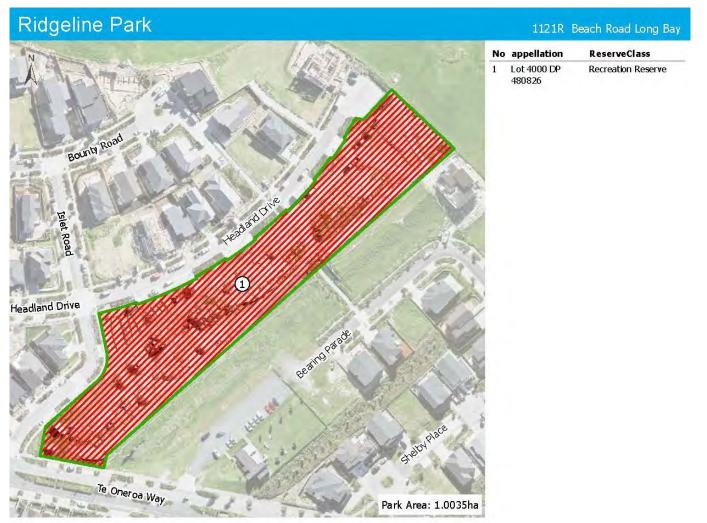
OTHER INFORMATION

- May be subject to coastal inundation during storm events.
- Access from View Road to Campbells Bay Beach is available through the park.

MANAGEMENT PRINCIPLES

Refer to Section 8

GENERAL POLICIES



MFA

Ridgeline Park

VALUES

KNOWN CULTURAL VALUES

Refer to mana whenua.

KEY RECREATIONAL VALUES

- Connection
- Informal recreation general
- Play space

OTHER INFORMATION

 The park adjoins Long Bay Heritage Park and provides access from Te Oneroa Way through Long Bay Heritage Park to Long Bay Regional Park and beach.

MANAGEMENT FOCUS

Informal recreation, see 10.2

MANAGEMENT PRINCIPLES

Refer to Section 8

GENERAL POLICIES

Ringwood Reserve



R 17 Ringwood Street Torbay

- No appellation
 - ReserveClass
- **Recreation Reserve**

Lot 31 DEEDS 1022

MFA //// Informal recreation

Ringwood Reserve

VALUES

KNOWN CULTURAL VALUES

Refer to mana whenua

KEY RECREATIONAL VALUE

- Informal recreation general
- Marama Street Reserve and Winstones Cove are nearby parks.

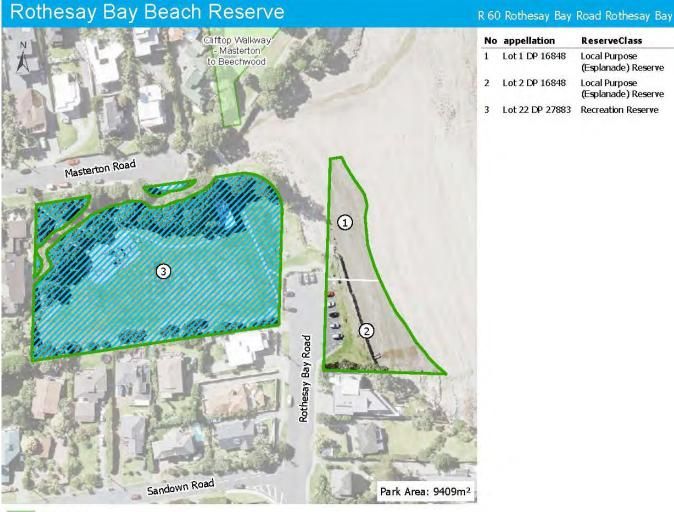
MANAGEMENT FOCUS

Informal recreation, see 10.2

MANAGEMENT PRINCIPLES

Refer to Section 8 ÷.

GENERAL POLICIES





Rothesay Bay Beach Reserve

VALUES

KNOWN CULTURAL VALUES

 Area of cultural significance - refer to mana whenua.

KEY RECREATIONAL VALUES

- Beach access
- Connection
- Informal recreation general
- Play space
- Water based activities

SIGNIFICANT NATURAL VALUES

 Rothesay Bay Stream riparian areas are within the reserve (recorded Inanga spawning zone)

OTHER INFORMATION

- Coastal hazards have eroded the large parts of the park located on the eastern side of Rothesay Road. As a result, the majority of Lot 1 DP 16848 and a significant portion of Lot 2 DP 16848 may now be located in the common marine and coastal area (CMCA).
- The park adjoins unformed legal road at the end of Rothesay Bay Road. While Auckland Council maintains this land, it is under the jurisdiction of Auckland Transport. The

general policies and provisions of this plan will guide the local board's position and any future input into management or development of this area where it is sought.

- Access through the reserve links Masterton Road and Rothesay Bay Road.
- Nearby parks include Browns Bay Beach Reserve, Browns Bay Creek, Churchill Reserve, Churchill to Rothesay Bay Esplanade Reserve and Clifftop W/Way - Masterton To Beechwood.

KEY MANAGEMENT ISSUES

- Deteriorating aging foreshore structures and assets designed to protect park from coastal hazards require increased maintenance to function effectively.
- 2. Stream bank erosion is increasing as intensification of the surrounding residential

area grows and more stormwater is discharged into the catchment.

3. The public toilet's wastewater system suffers from salt water and sand infiltration damage due its low-lying coastal location. The facility is also prone to vandalism due to limited passive surveillance.

MANAGEMENT FOCUS

 Coastal, see 10.1
 Note: The management focus only applies to the land classified recreation reserve under the Reserves Act 1977.

MANAGEMENT PRINCIPLES

Refer to Section 8

GENERAL POLICIES

Saddleback Reserve



Other parks MFA MFA Recreation and ecological linkage

Saddleback Reserve

VALUES

KNOWN CULTURAL VALUES

Refer to mana whenua.

SIGNIFICANT NATURAL VALUES

Taiorahi Creek runs through the reserve

OTHER INFORMATION

 Calypso Place Accessway, Penguin Drive Reserve, Leach Reserve and Speedy Bush Reserve and Seaford Place Reserve are nearby.

MANAGEMENT FOCUS

Recreation and ecological linkage, see 10.4

MANAGEMENT PRINCIPLES

Refer to Section 8

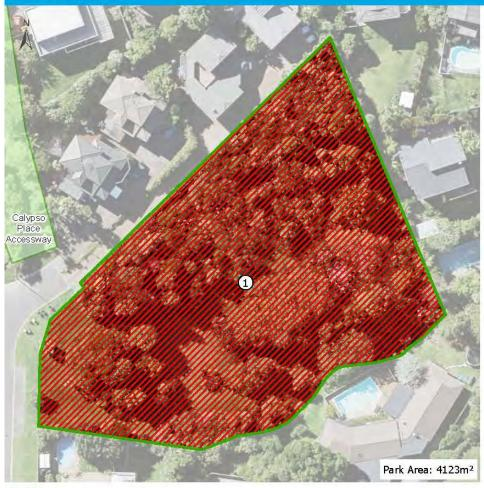
GENERAL POLICIES

Refer to Section 11

R 23 Saddleback Rise Murrays Bay

- No appellation ReserveClass
 - Lot 12 DP 69823 Recreation Reserve

Seaford Place Reserve



R 7 Seaford Place Murrays Bay

 No
 appellation
 ReserveClass

 1
 Lot 62 DP 112776
 Recreation Reserve

Other parks
MFA
MFA
Informal recreation

Seaford Place Reserve

VALUES

KNOWN CULTURAL VALUES

Refer to mana whenua.

KEY RECREATIONAL VALUE

Informal recreation - general

OTHER INFORMATION

 Calypso Place Accessway, Knights Reserve, Knights Road Corner Reserve, Penguin Drive Reserve, Leach Reserve and Speedy Bush Reserve and Saddleback Reserve are all nearby.

MANAGEMENT FOCUS

Informal recreation, see 10.2

MANAGEMENT PRINCIPLES

Refer to Section 8

GENERAL POLICIES

Sealy Reserved to the server of the server o

MFA ///// Recreation and ecological linkage

Sealy Reserve

VALUES

KNOWN CULTURAL VALUES

Refer to mana whenua

KEY RECREATIONAL VALUES

- Connection
- Informal recreation general

OTHER INFORMATION

 Access through the park links Killarney Avenue and Sealy Road. Aicken Reserve, Beach Road Park, Hunters Reserve, Waiake Beach Reserve, Waiake Esplanade Reserve and Watea Road Reserve are all nearby.

MANAGEMENT FOCUS

Recreation and ecological linkage, see 10.4

MANAGEMENT PRINCIPLES

Refer to Section 8

GENERAL POLICIES

Seaton Road Reserve



MFA Organised sport and recreation

Seaton Road Reserve

LEASES & LICENSES

Current and contemplated leases and licences within existing footprints for:

 Organised recreation and education activities and facilities including bridge club (Lot 80 DP 34162).

VALUES

KNOWN CULTURAL VALUES

Refer to mana whenua

KEY RECREATIONAL VALUES

- Community leisure and recreation
- Connection

Informal recreation - general

OTHER INFORMATION

- The reserve is situated between Seaton Road and Lyons Avenue.
- Murrays Bay Beach Reserve is nearby.

MANAGEMENT FOCUS (refer to map)

- Organised sport and recreation, see 10.5
- Informal recreation, see 10.2

MANAGEMENT PRINCIPLES

Refer to Section 8

GENERAL POLICIES

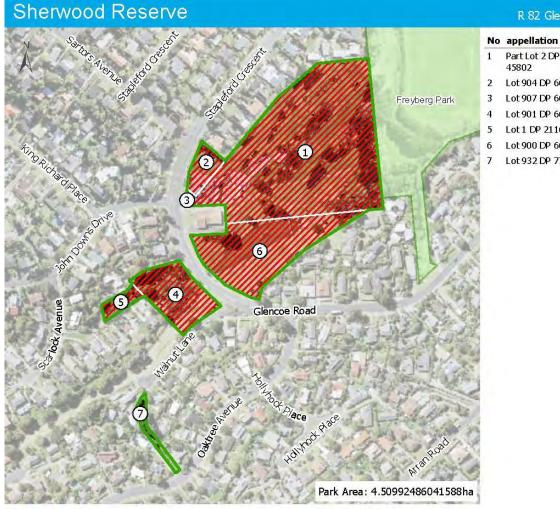
Refer to Section 11

R 26 Seaton Road Murrays Bay

NoappellationReserveClass1Lot 80 DP 34162Recreation Reserve

MANAGEMENT INTENTION

1. Consider developing a neighbourhood scale play space within the park to help address the gap in neighbourhood play provision in the surrounding area.



Other parks MFA ///// Informal recreation

Sherwood Reserve

VALUES

KNOWN CULTURAL VALUES

Refer to mana whenua.

KEY RECREATIONAL VALUES

- Connection .
- Cycling
- Informal recreation general
- Play space

SIGNIFICANT NATURAL VALUES

Taiaotea Stream runs through the park.

OTHER INFORMATION

The Hibiscus and Bays Greenways / Local Paths Plan 2016 has identified a potential greenway connection through the park linking Mistletoe Place, Glencoe Road and Freyberg Park. The Taiaotea Creek Path is one of seven high priority greenway connections for Hibiscus and Bays.

R 82 Glencoe Road Browns Bay

Lot 904 DP 66860 Recreation Reserve

Lot 907 DP 66860 Recreation Reserve

Lot 901 DP 66860 Recreation Reserve

Lot 1 DP 211608 Recreation Reserve Lot 900 DP 66860 Recreation Reserve

Lot 932 DP 77527 Local Purpose

Part Lot 2 DP

45802

ReserveClass

Recreation Reserve

(Accessway) Reserve

The park has wetland and stormwater ponds that play a significant role in stormwater management for the Taiaotea catchment area and are the responsibility of council's stormwater management team

- The park is made of three disconnected areas separated by Glencoe Road and Walnut Lane.
- Pedestrian connections through the park link the adjoining Freyberg Park, Glencoe Road, Walnut Lane and Oaktree Avenue.
- Nearby parks include Oaktree Reserve, Squirrel Lane Reserve, Taiaotea and Bayside Drive Reserves and Woodridge Reserve.

MANAGEMENT FOCUS

 Informal recreation, see 10.2
 Note: The management focus only applies to the land classified recreation reserve under the Reserves Act 1977.

MANAGEMENT PRINCIPLES

Refer to Section 8

GENERAL POLICIES

Refer to Section 11

MANAGEMENT INTENTION

- Consider opportunities to improve connections through the park and deliver on the Hibiscus and Bays Greenways / Local Paths Plan 2016.
- 2. Support opportunities to improve the Taiaotea Stream.

Sidmouth Street Park



1A Sidmouth Street Mairangi Bay

ĺ	No	appellation	ReserveClass
0	1	Lot 2 DP 64418	subject to Local Government Act 2002
	2	Part Lot 3 DP 57860	subject to Local Government Act 2002

Government Act

Sidmouth Street Park

LEASES & LICENSES

Current and contemplated leases and licences within existing footprints for:

 Community-based activities and services including support services for the development health and wellbeing of children (Lot 2 DP 64418).

VALUES

KNOWN CULTURAL VALUES

Refer to mana whenua.

KEY RECREATIONAL VALUES

- Community leisure and recreation
- Education

OTHER INFORMATION

 Mairangi Bay Beach Reserve, Mairangi Bay Park and Mairangi Bay Village Green are nearby.

MANAGEMENT FOCUS

Community use, see 10.6

MANAGEMENT PRINCIPLES

GENERAL POLICIES



MFA ///// Informal recreation

Squirrel Lane Reserve

VALUES

KNOWN CULTURAL VALUES

Refer to mana whenua.

KEY RECREATIONAL VALUES

- Informal recreation general
- Longmead Reserve, Malters/Helvetia Road Reserve, Oaktree Palliser Corner Reserve, Oaktree Reserve, Sherwood Reserve and

Taiaotea and Bayside Drive Reserves are nearby.

MANAGEMENT FOCUS

Informal recreation, see 10.2

MANAGEMENT PRINCIPLES

Refer to Section 8

GENERAL POLICIES

Stredwick Reserve 70 Stredwick Drive Awaruku No appellation ReserveClass Part Lot 1 DP Local Purpose Stredwick Drive 1 (Community buildings) 46825 Portobello Place Reserve 2 Part Lot 1 DP **Recreation Reserve** 46825 Lot 173 DP **Recreation Reserve** 3 156161 Lot 240 DP **Recreation Reserve** 156767 Lot 102 DP **Recreation Reserve** 162778 3 (2) Carnmore Place Place Park Area: 4.8584ha

MFA //// Protection of the natural environment

Stredwick Reserve

LEASES & LICENCES

Current and contemplated leases and licences within existing footprints for:

 Early childhood education services (Part Lot 1 DP46825).

VALUES

KNOWN CULTURAL VALUES

Refer to mana whenua.

KEY RECREATIONAL VALUES

- Connection
- Informal recreation general
- Play space

SIGNIFICANT NATURAL VALUES

WL19 Raupo reedland.

OTHER INFORMATION

- Access through the park links Mizen Crescent, Caversham Drive, Stredwick Drive and Danbury Place.
- The park plays a significant stormwater management role in the Deep Creek stormwater catchment area. The main part of the park (Part Lot 1 DP 46825) contains two stormwater detention ponds. These are the responsibility of council's stormwater management team

 Nearby parks include Awaruku Reserve, Emlyn Place Reserve, Fitzwilliam Drive Reserve, Gerontius Reserve, Stredwick Reserve and Torbay Heights.

MANAGEMENT FOCUS

Protection of the natural environment, see 10.3

Note: The management focus only applies to the land classified recreation reserve under the Reserves Act 1977.

MANAGEMENT PRINCIPLES

Refer to Section 8

GENERAL POLICIES

Refer to Section 11

MANAGEMENT INTENTIONS

- Actively protect and enhance natural values within the park particularly native vegetation including Raupo reedland, wildlife and associated ecosystems.
- 2. Support opportunities to protect the park from pathogen incursion, such as kauri dieback, including opportunities to improve, realign or relocate paths through the park particularly those near kauri.
- 3. Protect the natural character of the park and improve park users' experience and ability to connect with nature.



MFA

Swell Park

VALUES

KNOWN CULTURAL VALUES

Refer to mana whenua.

KEY RECREATIONAL VALUES

- Connection
- Informal recreation general
- Play space

 Awaruku Wetland, Caldera Reserve, Coventry Reserve and Ridgeline Park are nearby.

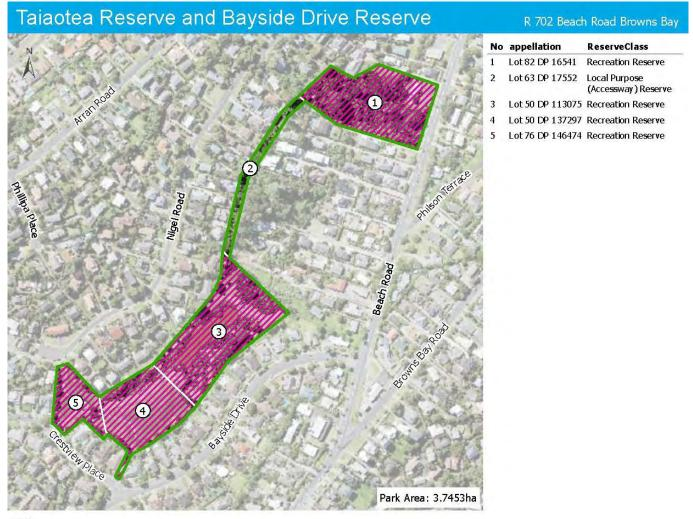
MANAGEMENT FOCUS

Informal recreation, see 10.2

MANAGEMENT PRINCIPLES

Refer to Section 8

GENERAL POLICIES



MFA MFA Recreation and ecological linkage

Taiaotea Reserve and Bayside Drive Reserve

LEASES & LICENCES

Current and contemplated leases and licences within existing footprints on the recreation reserve land for:

 Organised recreation and education activities and facilities including Air Scouts (Lot 82 DP 16541).

VALUES

KNOWN CULTURAL VALUES

Refer to mana whenua.

KEY RECREATIONAL VALUES

Connection

Informal recreation - general

OTHER INFORMATION

- Access through the park links Crestview Place, Nigel Road and Bayside Drive.
- Bayside Drive Reserve includes a wetland that assists with stormwater management and flood control of the Taiaotea catchment area.
- Nearby parks are Browns Bay Creek, Bushglen Reserve, Freyberg Park, Knights Reserve, Knights Road Corner Reserve, Malters/Helvetia Road Reserve, Sherwood Reserve and Squirrel Lane Reserve.

MANAGEMENT FOCUS

 Informal recreation, see 10.2 Note: The management focus only applies to the land classified recreation reserve under the Reserves Act 1977.

MANAGEMENT PRINCIPLES

Refer to Section 8

GENERAL POLICIES

Refer to Section 11

MANAGEMENT INTENTION

 Consider the Taiaotea Stream and Coastal Forest Community Restoration Project -Restoration Plan when undertaking restoration and / or enhancement of the lower section of the Taiaotea Stream bank.

Torbay Heights

Glenvar Road Awaruku ReserveClass

Scenic Reserve 19(1)

(b)

(b)

(b)

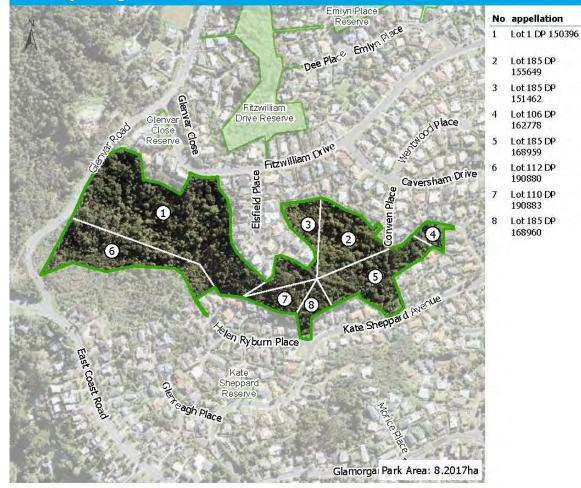
(b)

(b)

(b)

(b)

(b)



Other parks

Torbay Heights

VALUES

KNOWN CULTURAL VALUES

Refer to mana whenua.

KEY RECREATIONAL VALUES

- Connection
- Informal recreation general

SIGNIFICANT NATURAL VALUES

Native vegetation.

OTHER INFORMATION

 Access through the park links Glenvar Road, Helen Ryburn Place, Fitzwilliam Drive and Coen Place. Nearby parks are Cairnbrae Reserve, Emlyn Place Reserve, Fitzwilliam Drive Reserve, Glenvar Close Reserve, Kate Sheppard Reserve and Stredwick Reserve.

MANAGEMENT PRINCIPLES

Refer to Section 8

GENERAL POLICIES

Refer to Section 11

MANAGEMENT INTENTIONS

 Actively protect and enhance natural values within the park particularly native vegetation, wildlife and associated ecosystems.

- 2. Protect the natural character of the park and consider opportunities to improve park users experience and ability to connect with nature.
- Consider opportunities to improve connections through the park and deliver on the Hibiscus and Bays Greenways / Local Paths Plan 2016.

Vaughans Road Reserve



R 72 Vaughans Road Long Bay

No	appellation	ReserveClass
1	Lot 11 DP 479431	Local Purpose (Esplanade) Reserve
2	Lot 12 DP 479431	Local Purpose (Esplanade) Reserve
3	Lot 4 DP 158519	Local Purpose (Esplanade) Reserve

Vaughans Road Reserve

VALUES

KNOWN CULTURAL VALUES

 Recorded archaeological sites of Māori origin –refer to mana whenua.

MANAGEMENT PRINCIPLES

Refer to Section 8

GENERAL POLICIES

Waiake Beach Reserve		R 921 F	Beach Road Waiake
N A	Na	appellation	ReserveClass
Aicken Reserve 3 3 3 3 3 3 3 3 3 3 3 3 3 3 3 3 3 3 3	1	Lot 8 DP 36757	Local Purpose (Esplanade) Reserve
Aicken Reserve	2	Part Lot 2 DP 18873	Recreation Reserve
Å 43	3	Lot 4 DP 24818	Recreation Reserve
	4	Lot 1 DP 24818	Recreation Reserve
Ellangowan Road 9	5	Lot 4 DP 24216	Scenic Reserve 19(1) (b)
	6	Lot 2 DP 24818	Recreation Reserve
8	7	Lot 3 DP 24818	Recreation Reserve
	8	Lot 253 DP 17345	Recreation Reserve
and the second se	9	Part Lot 46 DP 19394	Recreation Reserve
Hebron Rad	10	Lot 3 DP 151139	Local Purpose (Esplanade) Reserve
20 ² 0	11	Lot 3 DP 171182	Local Purpose (Esplanade) Reserve
Campbell Glade Reserve	12	Lot 6 DP 156897	Local Purpose (Esplanade) Reserve
Kirl Lew Alge S	13	Lot 2 DP 165053	Local Purpose (Esplanade) Reserve
A A A A A A A A A A A A A A A A A A A	14	Lot 3 DP 395054	Local Purpose (Esplanade) Reserve
and a second	15	Lot 3 DP 190368	Local Purpose (Esplanade) Reserve
Didag R080			
B LY			
Orchard Road			
Orchaid Clifton Road	Park Area: 1.5059ha		



Waiake Beach Reserve

VALUES

KNOWN CULTURAL VALUES

 Area of cultural significance including recorded archaeological sites of Māori origin refer to mana whenua.

KEY RECREATIONAL VALUES

- Beach access
- Boat launching
- Community events
- Informal recreation general
- Organised sport
- Play space

Water based activities

SIGNIFICANT NATURAL VALUES

- WF4 Pohutukawa puriri broadleaved forest.
- Deep Creek runs along northern boundary.

OTHER INFORMATION

- Waiake Beach Reserve is made up of a number of disconnected esplanade reserves along Torbay including Tor Island at the northern end of the bay.
- Aicken Reserve sits to the west of the park across Beach Road.

- Other nearby parks are Browns Bay Beach Reserve, Campbell Glade Reserve, Sealy Reserve and Winstones Cove.
- Coastal hazards have eroded portions of these parcels. As a result, all of what was Lot 4 DP 24818 may now be located in the common marine and coastal area (CMCA).
- Te Araroa (New Zealand's Trail) route passes through the park.

KEY MANAGEMENT ISSUES

- Balancing high demand for use of the beachfront area adjacent to Beach Road for casual recreation and beach access, as well as regular sailing activities and large regattas based at the Torbay Sailing Club on Aicken Reserve.
- 2. Vehicle parking on grassed areas along the beach front displaces other casual use of the park.
- 3. The threat of coastal hazards damaging and/or causing loss of parkland and vegetation (including large mature pohutukawa) and contributing to the requirement of ongoing maintenance of coastal protection structures.

MANAGEMENT FOCUS

 Coastal, see 10.1
 Note: The management focus only applies to the land classified recreation reserve under the Reserves Act 1977.

MANAGEMENT PRINCIPLES

Refer to Section 8

GENERAL POLICIES

Refer to Section 11

MANAGEMENT INTENTIONS

- To maintain practical public access to the beach and beach front area for casual park use during periods of high use and events that utilise the park.
- 2. Consider opportunities for individual, family and group fitness and expanding play opportunities to a community play space scale that caters for older children and helps address gaps in play provision along the eastern edge of Torbay.
- 3. Consider renaming the sections of this park to recognise their functions noting the Tor and Waiake Esplanade Reserves are disconnected from the main part of the park known as Waiake Beach Reserve.

Watea Road Reserve R 33 Watea Road Torbay No appellation ReserveClass Lot 1 DP 88189 Local Purpose 1 (Community facilities) Reserve 2 Lot 1 DP 64845 **Recreation Reserve** (2)Watea Road (1)Park Area: 3386m²

MFA //// Organised sport and recreation

Watea Road Reserve

LEASES & LICENCES

Current and contemplated leases and licences within existing footprints for:

- Organised sport and facilities including tennis (Lot 1 DP 64845 and Lot 1 DP 88189.
- The provision of community services and activities including the provision of citizens advice (Lot 1 DP 88189)

VALUES

KNOWN CULTURAL VALUES

Refer to mana whenua.

KEY RECREATIONAL VALUES

- Community leisure and recreation
- Education
- Organised sport

OTHER INFORMATION

 Awaruku Wetland, Beach Road Park, Hunters Reserve and Sealy Reserve are nearby.

MANAGEMENT FOCUS

 Organised sport and recreation, see 10.5 Note: The management focus only applies to the land classified recreation reserve under the Reserves Act 1977.

MANAGEMENT PRINCIPLES

Refer to Section 8

GENERAL POLICIES

Winstones Cove



R 14 Gray Crescent Torbay	Y
---------------------------	---

No	appellation	ReserveClass
1	Lot 7 DP 42680	Local Purpose (Esplanade) Reserve
2	Lot 1 DP 35466	Local Purpose (Access) Reserve
3	Lot 4 DP 35466	Local Purpose (Esplanade) Reserve
4	Lot 16 DP 31832	Local Purpose (Esplanade) Reserve
5	Lot 15 DP 31650	Local Purpose (Esplanade) Reserve
6	Lot 8 DP 17480	Local Purpose (Esplanade) Reserve
7	Part Lot 3 Allot 189 PSH OF Takapuna	Local Purpose (Esplanade) Reserve

Other parks

Winstones Cove

VALUES

KNOWN CULTURAL VALUES

 Area of cultural significance - refer to mana whenua.

KEY RECREATIONAL VALUES

- Beach access
- Connections

SIGNIFICANT NATURAL VALUES

WF4 Pohutukawa puriri broadleaved forest.

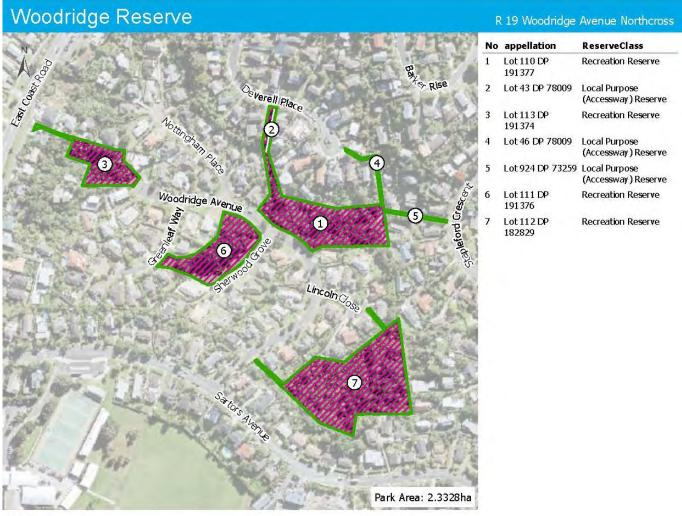
OTHER INFORMATION

- May be subject to coastal inundation during storm events.
- Access through the park links Winstones Cove, Gray Crescent and Marama Street.
- Aicken Reserve, Beach Road Park, Marama Street Reserve, Ringwood Reserve and Waiake Beach Reserve are all nearby.

MANAGEMENT PRINCIPLES

Refer to Section 8

GENERAL POLICIES



MFA WIII Recreation and ecological linkage

Woodridge Reserve

VALUES

KNOWN CULTURAL VALUES

Refer to mana whenua.

KEY RECREATIONAL VALUES

- Connection
- Informal recreation general
- Play space

SIGNIFICANT NATURAL VALUES

Native vegetation including kauri.

OTHER INFORMATION

 The park includes four disconnected land parcels with access through the different land parcels linking Woodridge Avenue, Stapleford Crescent, Deverell Place, Sherwood Grove, Greenleaf Way and East Coast Road.

 Northcross Reserve, Sherwood Reserve and Woodridge Reserve are nearby.

MANAGEMENT FOCUS

 Recreation and ecological linkage, see 10.4
 Note: The management focus only applies to the land classified recreation reserve under the Reserves Act 1977.

MANAGEMENT PRINCIPLES

GENERAL POLICIES

Refer to Section 11

MANAGEMENT INTENTIONS

- 1. Actively protect and enhance natural values within the park particularly native vegetation, wildlife and associated ecosystems.
- 2. Support opportunities to protect the park from pathogen incursion, such as kauri dieback, including opportunities to improve, realign or relocate paths through the park particularly those near kauri.
- 3. Protect the natural character of the park and improve park users experience and ability to connect with nature.

