Le Roys Bush project update

- signage
- tracks

Eskdale Reserve signage update

Workshop 1 June 2021

Julie Crabb – Principal Open Space

Guest: Keith Salmon, Friends of Le Roys/Little Shoal Bay Bush




Le Roys Bush Reserve Plan



Te Kaunihera o Tāmaki Makaurau

Signage types









4. Pole Sign - Wilding Ave Entrance (S19)_ 643mm x 900mm_x1

Pole sign for entrance at S14/17, S16, S19

Alternative option to Pole sign: Bollards

1. Small Plinth - Onewa Rd Entrance (S2)_ 1070mm x 1700mm_x1

Small plinth for main entrances at S2, S9, S17/18



Signage content

Naming

- Direction required on naming all entrances "Le Roys Bush Reserve"
 - Volunteer group has requested this as it should help to elevate confusion with the general public as they usually determine "Little Shoal Bay" to be across the road, near the water
 - Māori name for Le Roy's Bush adopting 'Wai Manawa'

Symbols on signs

• Entrance signs are to welcome people and highlight access to parks. The symbols should focus on the positives, however they can also include important rules, e.g. "no bike" (if that was the agreed rule)





Rules for Le Roys

- Information on ecological, bikes, dogs and kauri die back etc should be on separate signs
- Dogs bylaw is for 'on lead' area
- Bikes direction required if Le Roys should be "no bikes/e-bikes/scooters" or "bikes"
 - · Note: Valley Road to Glade Place is well used by school groups, so bike access for these tracks should be considered
- Kauri Dieback messages can be included on the hygiene stations to declutter entrances
- Information signs should be displayed separately to the entrance signs and can be positioned where people will pause to read







Signage content continued....

Accessibility

- Accessible access can be promoted via the council website and charity organisations etc
 - A new timber platform below the steps, to provide a safe turn around area for wheelchairs, and a sense of destination, is planned for Stage 3
 - The entrance from the Little Shoal Bay carpark to the bridge (next to the bowling club) will be improved by creating a concrete path connection and replacing the chain with a bollard in the next month



• Once all this work is completed, we can look at adding additional information signs and/or symbols to the entrances (we can't do this before we complete the works though)

Volunteer recognition

- Branding has advised we can't add the ecological and Le Roys volunteer group info or logo to the entrance signs, but can cover this in separate interpretive or information signs
 - We need to consider how we present information if it's online then who will manage this info/site?

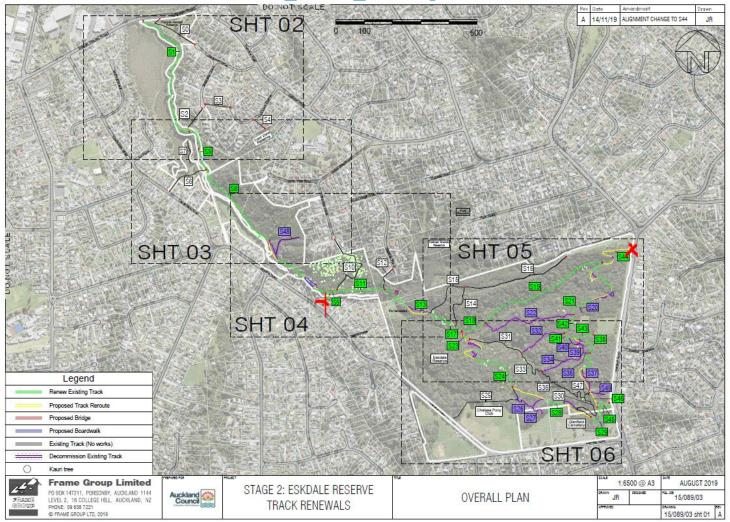


Le Roys Tracks update

- Stage 2 was completed, and tracks reopened for public use February 2021
 - There is 12 months defects period on the works
- Stage 3: Design and consents are planned for FY22, with physical works planned for FY23
 - Stage 3 includes the remaining feeders and sidetracks not already renewed i.e S4, S9, S11, S13



Eskdale Reserve signage update



Bylaw is for "dog off lead", however due to the risk to kauri we're proposing to include the symbols for "dog on lead"

Auckland

- Bollard Wayfinding signs will be installed at each intersection
- Bike hygiene stations will be installed at S9 and S44
- these entrances will have the small plinth with map. Remaining entrances will be Pole signs or bollands ™ Makaura

Monarch Park Nature Trails Project

2 June 2021

Catherine Bannister – Project Manager (for Community Facilities)



Purpose

 Present the developed concept design for Monarch Park (Hillcrest) nature trails redevelopment project.

Take feedback from Local Board members on the proposed design.



Project background

- October 2018: concept design prepared
- November 2018: consultation with the Monarch Park placemaking group (Friends of Monarch Park) and Kaipātiki Local Board
- Funding to progress the project is available for FY21 and FY22
- Project scope includes
 - (1) development of nature trails through the existing vegetation on the northern side of the reserve,
 - (2) enhancement of the existing 'Enchanted Forest', and
 - (3) installation of a naturalised area for Monarch butterflies.




Current status

- ✓ Developed concept design completed April 2021
- ✓ Consultation with community group complete.
- ✓ Consultation with Auckland Council arborist complete.
- ✓ Consultation with Auckland Council Healthy Waters is in progress.



MONARCH PARK

HILLCREST, AUCKLAND





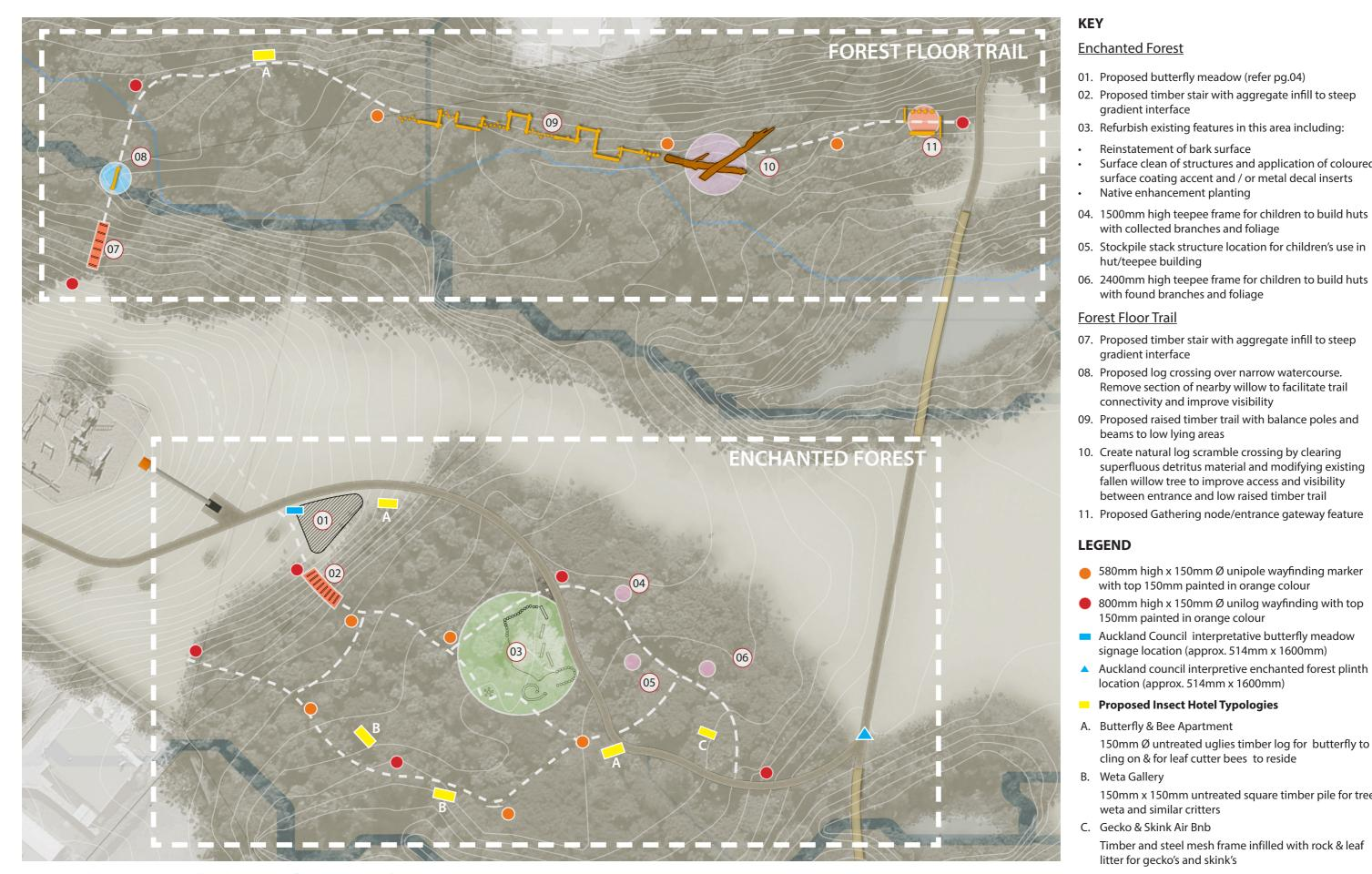


NATURE TRAIL DEVELOPED CONCEPT

May 2021







Note: route and path locations estimated based on GIS aerial information and site walkover photo record. All proposed intervention locations to be discussed and agreed on site with the appointed Arborist





TRAIL ROUTES + INTERVENTIONS PLAN

gradient interface

hut/teepee building

gradient interface

Reinstatement of bark surface

Native enhancement planting

with collected branches and foliage

with found branches and foliage

connectivity and improve visibility

beams to low lying areas

Surface clean of structures and application of coloured surface coating accent and / or metal decal inserts

Remove section of nearby willow to facilitate trail

superfluous detritus material and modifying existing fallen willow tree to improve access and visibility between entrance and low raised timber trail

with top 150mm painted in orange colour

signage location (approx. 514mm x 1600mm)

150mm Ø untreated uglies timber log for butterfly to

150mm x 150mm untreated square timber pile for tree

Timber and steel mesh frame infilled with rock & leaf

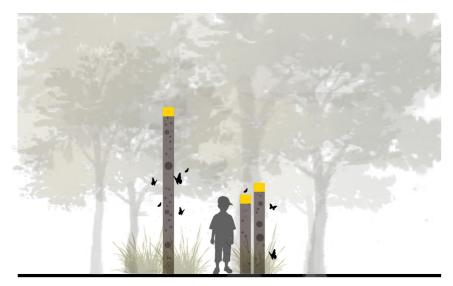
150mm painted in orange colour

location (approx. 514mm x 1600mm)

cling on & for leaf cutter bees to reside

weta and similar critters

litter for gecko's and skink's



BUTTERFLY & BEES APARTMENT



TEEPEE & STOCKPILE STACK STRUCTURE



WETA GALLERY



WAYFINDING MARKERS



GECKO & SKINK AIR BnB



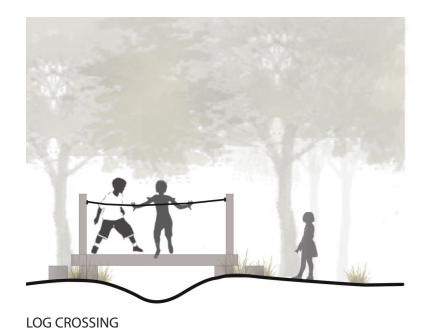
WAYFINDING INTERPRETIVE SIGNAGE



ELEMENT TRANSECT











GATHERING NODE/ENTRANCE FEATURE



ELEMENT TRANSECT



Rock Rip Rap Natural Rope Natural Timber Timber Logs Proposed Colour Scheme







KEY

- 1. 1.2m wide Compacted Aggregate Path with timber edging
- 2. 300mm wide Timber Edge
- 3. Timber Stairs with compacted aggregate infill

LEGEND

- Tall Nectar Shrub Mix
- Low Nectar Shrub Mix
- Butterfly Larval Food Mix
- Butterfly Meadow
- Auckland Council interpretative signage location approx. 514mm x 1600mm)
- Butterfly & Bee Apartment location
- 580mm high x 150mm Ø unipole wayfinding marker with top 150mm painted in orange colour







LARVAL FOOD MIX



Asclepias Milkweed



Oxypetalum coeruleum
Tweedia Heavenly Blue



Muehlenbeckia complexa
Pohuehue



Trifolium repens
White Clover



*Vicia Sativa*Common Vetch



*Uritca incisa*Scrub Nettle



*Uritca diocia*Common Nettle

NECTAR SHRUB MIX



Hebe stricta Koromiko



Leptospermum scoparium Manuka



Oleria cheesemanii Daisy bush



Echinacea purpurea
Purple Coneflower



Osteospermum Voltage Yellow' African daisy

NATIVE ENHANCEMENT MIX



*Pimelea prostrata*New Zealand Daphne



Verbena bonariensis Purpletop Vervain



Salvia farinacea Mealy Sage



Viburnum tinus 'Eve Price' Laurustinus



*Muehlenbeckia complexa*Pohuehue



Dianella nigra Turutu



Coprosma robusta Karamu



Pseudopanax lessonii Houpara



Carex dissita Purei



Astelia banksii Wharawhara



Blechnum novae-zelandiae Kiokio



Blechnum discolor Crown fern



Cyathea dealbata Silver fern



Cordyline australis Ti Kouka



Feedback









Next Steps

- Complete minor maintenance/ enhancement work to existing 'Enchanted Forest' area
- ❖ Formal approval of the developed concept design at a business meeting (target July 2021)
- Progress developed concept design to detailed design (target July 2021)
- Obtain all consents and approvals (August September 2021)
- Appoint a contractor to deliver construction of the new nature trails (October 2021)
- Deliver the physical works (target from November 2021)
- Further updates to the Local Board will be provided through regular monthly/ quarterly reporting

