# TE MAHERE MATUA MŌ TE PAPA RĒHIA O WAIKARAKA WAIKARAKA PARK MASTERPLAN







ONEHUNGA, AUCKLAND

**TE MAHERE MATUA – MASTERPLAN** 

ADOPTED FEBRUARY 2021 UPDATED JULY 2021 FOR PUBLICATION

### **TE MAHERE MATUA - MASTERPLAN**

Kupu Whakataki - Introduction
Mahere Whenua Tauwāhi - Location Map 02
Te Mahere Matua Mō Te Papa Rēhia O Waikaraka - Waikaraka Park Masterplan
HE HOAHOA MŌ TE MAHERE MATUA - MASTERPLAN DIAGRAMS
Ngā Kōpiringa Me Ngā Take E Mōhiotia Ana - Site Constraints and Known Issues
Te Hononga I Te Hunga Hīkoi Me Te Hunga Eke Paihikara - Pedestrian and Cycle Connectivity
Te Mātai Rauropi Me Te Mātai Arowai - Ecology and Hydrology07
Te Whakaratonga Papa Whutupōro - Football Field Provision
Te Papa Tākaro Kirikiti Me Ngā Wāhi Whakaharatau - Cricket Playing Field and Practice Facilities
He Autakinga Ara Āmio Waka - Speedway Facilities
He Tūranga Waka E Marohitia Ana - Proposed Car Parking
He Whare Take-Tini E Marohitia Ana Me Ngā Āpitihanga - Proposed Multi Use Buildings and
Additions
He Hākinakina Kūpapa Noa - Passive Recreation13
Tukunga Iho Onamata, Ā-Ahurea Hoki - Historic and Cultural Heritage 14
He Panonitanga Ki Ngā Pātū Me Ngā Taiapa - Modifications to Walls and Fences
ΤΕ ΗΔΝΟΔΙ Ο ΤΕ ΜΔΗΕΡΕ ΜΑΤΙΙΑ ΜΟ ΤΕ ΡΑΡΑ ΡΕΉΙΑ Ο ΨΑΙΚΑΡΑΚΑ ΚΙ ΝΟΔ ΗΙΙΑ Ε ΗΙΔΗΙΑΤΙΑ ΑΝΑ Ε ΤΕ ΡΟΡΙΙ

#### TE HANGALO TE MAHERE MATUA MO TE PAPA REHIA O WAIKARAKA KI NGA HUA E HIAHIATIA ANA E KAITIAKI MANA WHENUA - ALIGNMENT TO THE MANA WHENUA KAITIAKI FORUM POU OUTCOMES

Te Hāngai O Te Mahere Matua Mō Te Papa Rēhia O Waikaraka Ki Ngā Hua E Hial - Waikaraka Park Masterplan Alignment to the Mana Whenua Kaitiaki Forum Po



**RĂRANGI UPOKO** TABLE OF CONTENTS

# **RĀRANGI UPOKO TABLE OF CONTENTS**

hiatia Ana E Te Rōpū Kaitiaki Mana Whenua	
ou Outcomes	 17

# KUPU WHAKATAKI

# INTRODUCTION

Covering around 27 hectares of land in Onehunga, Waikaraka Park encompasses a wide variety of recreational uses that are highly valued by the community including a speedway facility sports fields and club facilities. The park also contains a cemetery and a number of historic built features, including its distinctive perimeter stone walls.

#### Relationship with the reserve management plan

A reserve management plan (RMP) and masterplan have been created to provide a more holistic approach to managing the social, recreational, natural, cultural and heritage values of the park. Refer to Section 6.0 of the RMP for a description of these values.

Developed concurrently, both plans reflect the wider strategic outcomes and objectives sought by the council, local board, mana whenua and the community. These outcomes are captured through the guiding principles in Section 7.0 of the RMP. This relationship between the masterplan and RMP ensures that the outcomes reflected in the masterplan align with the objectives and policies of the RMP.

#### Introducing the masterplan

The masterplan reflects the 30-year vision for the park and illustrates the priorities to guide the Maungakiekie-Tāmaki Local Board on future decisions to develop and invest in Waikaraka Park.

We've developed the masterplan with extensive involvement of mana whenua and current users of the park, and consulted with the wider community in June 2019 and June – August 2020. The importance of te ao Māori (Māori world view) in managing the park is highlighted in Section 4.0 of the RMP, and captured in this masterplan in the table to demonstrate its alignment with the Mana Whenua Kaitiaki Forum pou outcomes.

The local board will continue to work with mana whenua on future development and ongoing use of the park. The local board will also consult further on implementation of the masterplan with park users and the community as guided by the RMP. This process ensures that the aspirations of current and future communities for the park are captured.

### Reading the masterplan

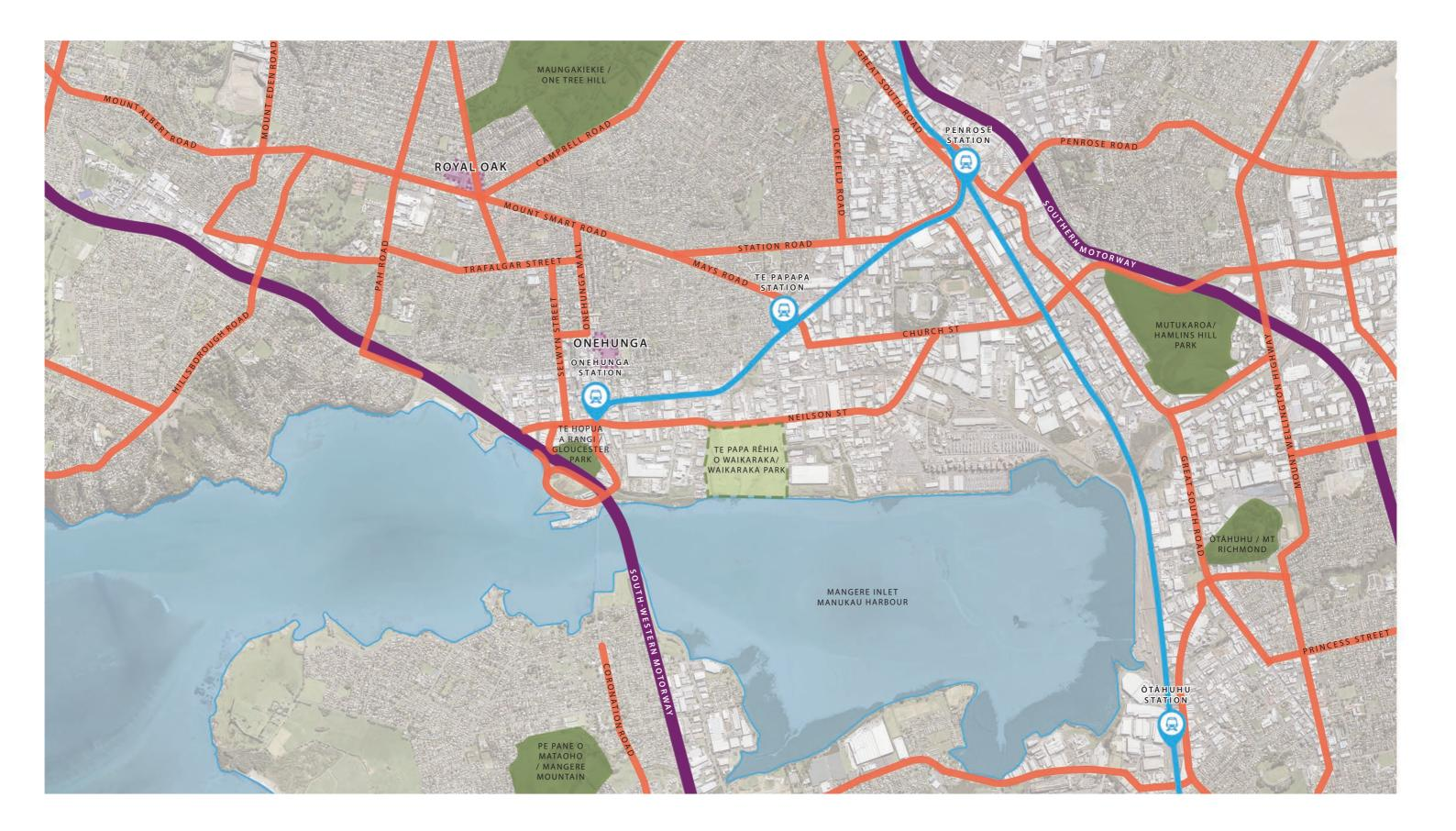
This masterplan document is designed to inform the community about the vision for the park and has been organised into three parts:

- The masterplan is shown on page 01, presenting a complete view of the design.
- The masterplan diagrams are contained within pages 03 to 13, with each plan reflecting a particular aspect and/or providing context for the design.
- The alignment with the Mana Whenua Kaitiaki Forum pou outcomes is shown on pages 15 to 18, which also includes plans of the original Onehunga coastline.



# WAIKARAKA PARK MASTERPLAN

Te Papa Rēhia o Waikaraka – Waikaraka Park, Onehunga





MAHERE WHENUA TAUWĀHI LOCATION MAP 1:25000 at A3







TE MAHERE MATUA MÕ TE PAPA RËHIA O WAIKARAKA WAIKARAKA PARK MASTERPLAN 1:1250 at A1 | 1:2500 at A3



## LEGEND

#### Organised sport facilities

FB
FBY
FBJ

#### Full size football field Youth football field

Junior football field

- Winter line marking (football)
- Future all-weather CD practice field provision

#### Informal recreation zones



Playspace location options

Neilson Street entry plaza incorporating accessible controlled parking and drop-off during speedway events



Informal, reflective areas

Picnic / seating areas

## KEY

01.	3m wide east - west
	path connection
02.	2m wide north - south
	path connection
03.	New speedway
	buildings
04.	New speedway
	spectator seating
05.	New multi-use
	buildings possibly
	incorporating
	speedway spectator
	seating, public toilet,
	change storage and
	indoor sport practice
	facilities
06.	New speedway pit
	area providing public
	car parking outside of
	speedway events
07.	Extend existing car
	park
08.	Expand existing toilet
	facilities to include
	changing facilities
09.	New off-street car park
10.	New Captain Springs
	Road footpath
	connection
	connection

CR
----

- Grass cricket wicket Summer line marking
- (cricket)
- Additional sports storage area
- Speedway track

#### Buildings and structures

	Existing buildings
	Potential new buildings
	Adaptive reuse of heritage buildings
	Potential new mixed- use buildings
$\boxtimes$	Transpower pylons
r LJ	Former grandstand footprint

11.	Upgrade existing cricket nets
12.	Expanded car park including accessible parking
13.	New park storage building
14.	2m wide walkway following
	approximate line of original Manukau Harbour coastline
15.	Areas for stormwater enhancement opportunities
16.	Daylighted puna / waterway
17.	Proposed controlled- access gate at cemetery entrance
18.	Proposed parking including accessible parking
19.	Proposed accessible cemetery parking

# TE MAHERE MATUA MŌ TE PAPA RĒHIA O WAIKARAKA WAIKARAKA PARK MASTERPLAN



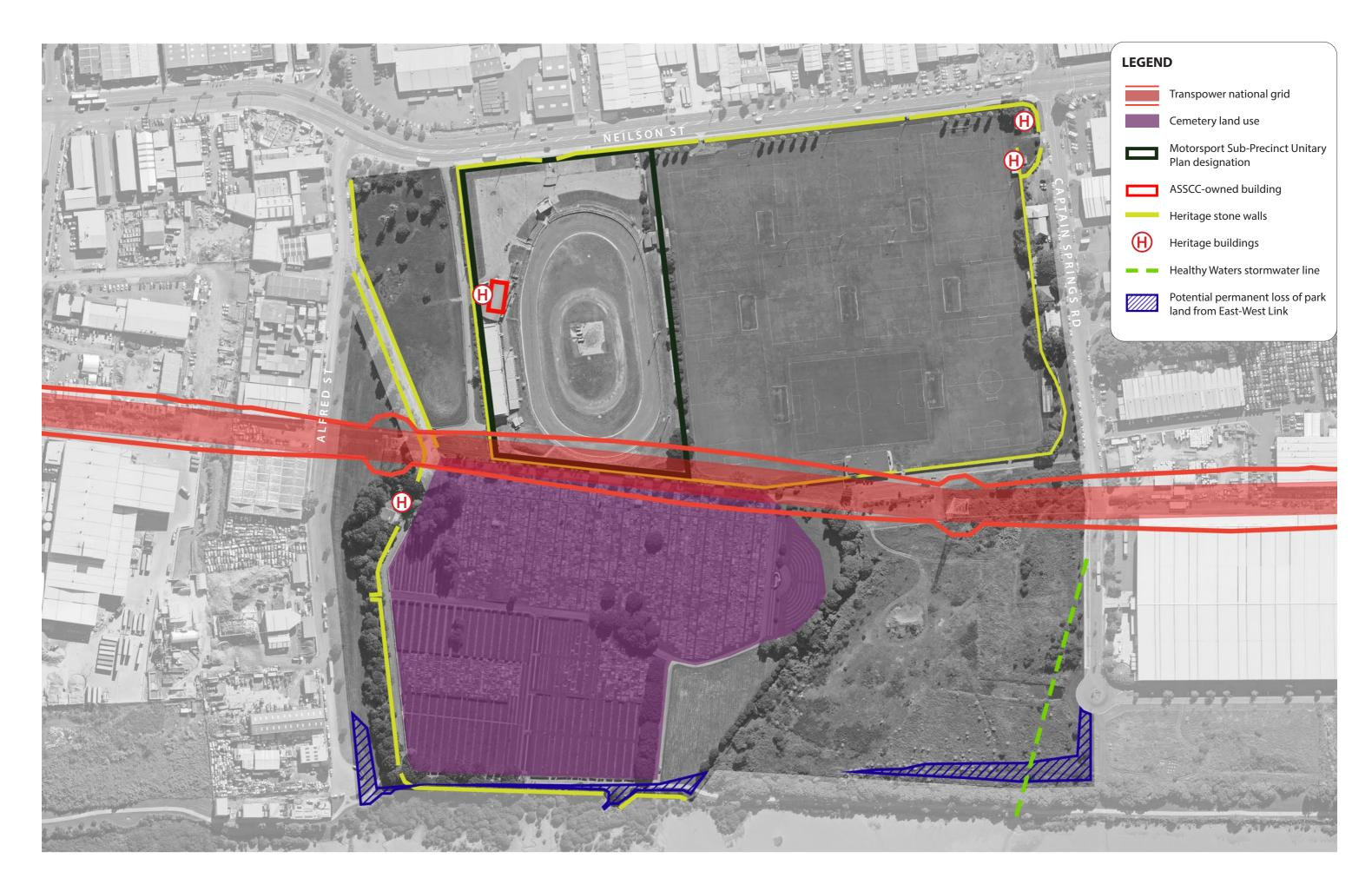




ONEHUNGA, AUCKLAND

## HE HOAHOA MŌ TE MAHERE MATUA – MASTERPLAN DIAGRAMS

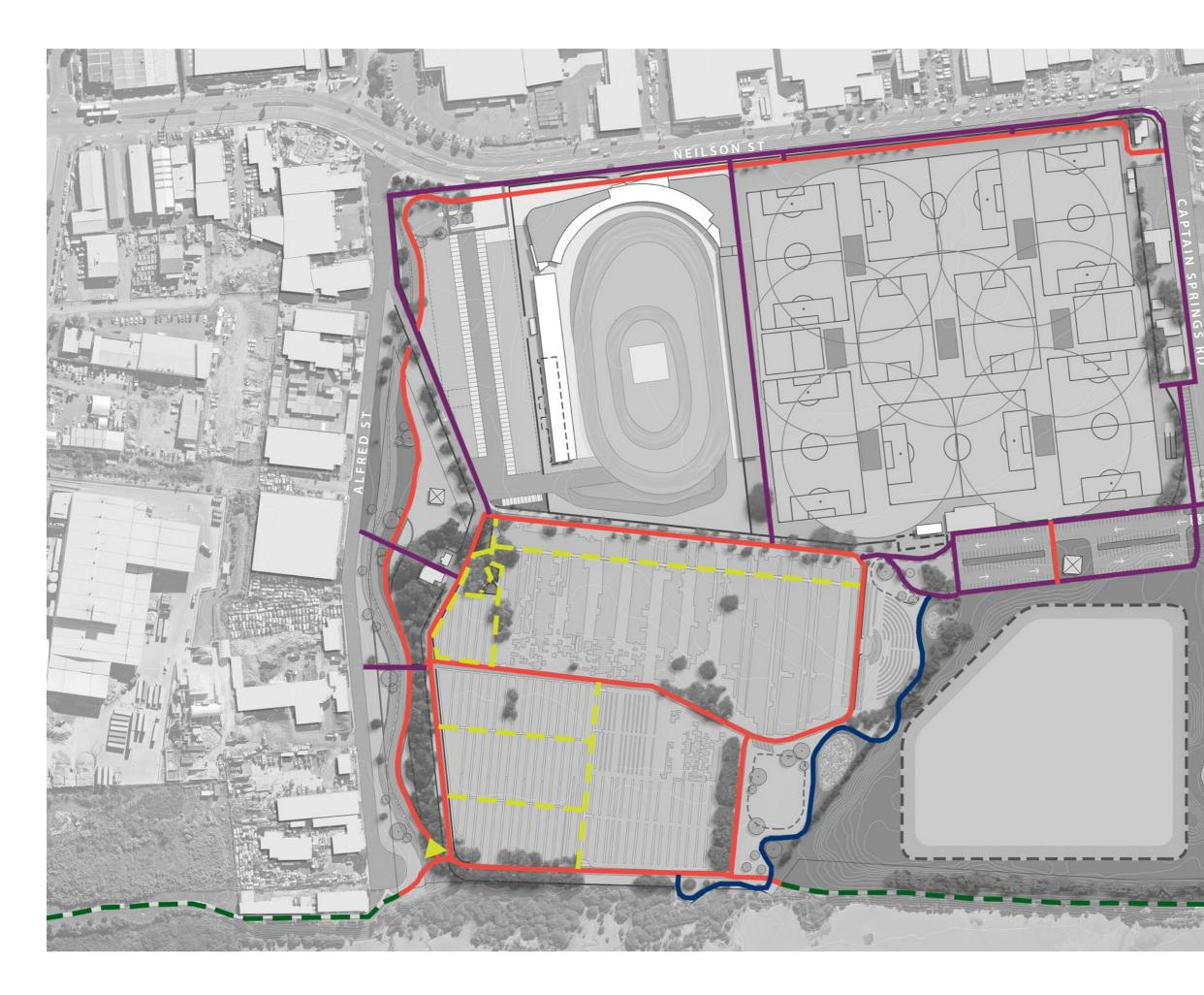
ADOPTED FEBRUARY 2021 UPDATED JULY 2021 FOR PUBLICATION





NGĀ KÖPIRINGA ME NGĀ TAKE E MÕHIOTIA ANA SITE CONSTRAINTS AND KNOWN ISSUES 1:2500 at A3







TE HONONGA I TE HUNGA HĪKOI ME TE HUNGA EKE PAIHIKARA PEDESTRIAN AND CYCLE CONNECTIVITY 1:2500 at A3



MASTERPLAN DIAGRAMS Te Papa Rēhia o Waikaraka – Waikaraka Park, Onehunga

and the second



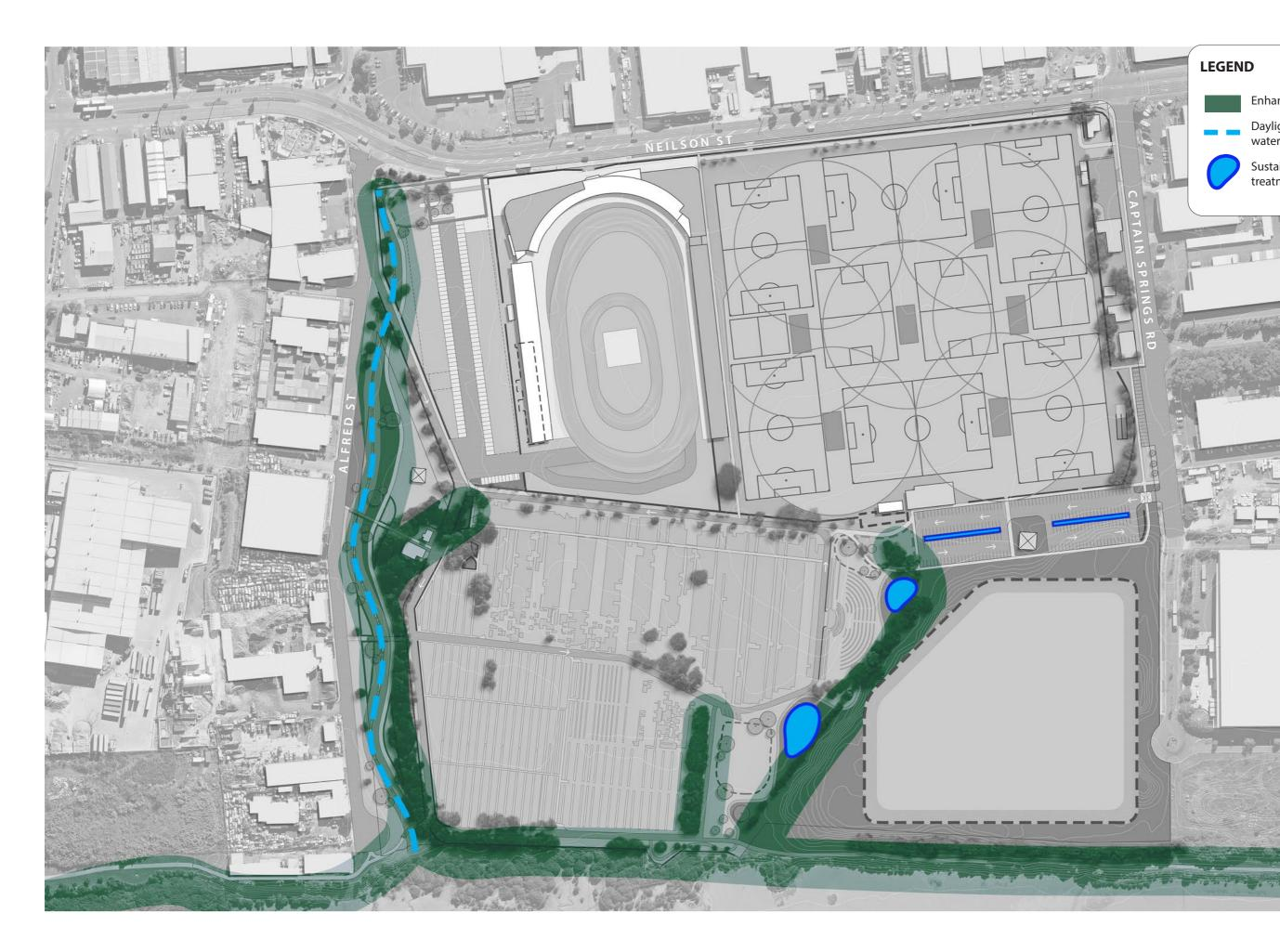
- Primary pedestrian / cycle path (min. 3.0m wide)
- Secondary pedestrian path (typ. 2.0m wide)
- Original coastline path (typ. 2.0m wide)
- Minor cemetery path (<1.5m wide)
  - Manukau Foreshore walkway / cycleway – alignment possibly subject to change as a result of the East West Link

Potential future pedestrian and cycling connection to the East West Link

10/2/2020

See . Starte

1 01 15





TE MĂTAI RAUROPI ME TE MĂTAI AROWAI ECOLOGY AND HYDROLOGY 1:2500 at A3

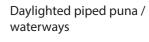


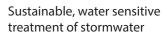
MASTERPLAN DIAGRAMS Te Papa Rēhia o Waikaraka – Waikaraka Park, Onehunga

# LEGEND



Enhanced ecological corridors





0.07

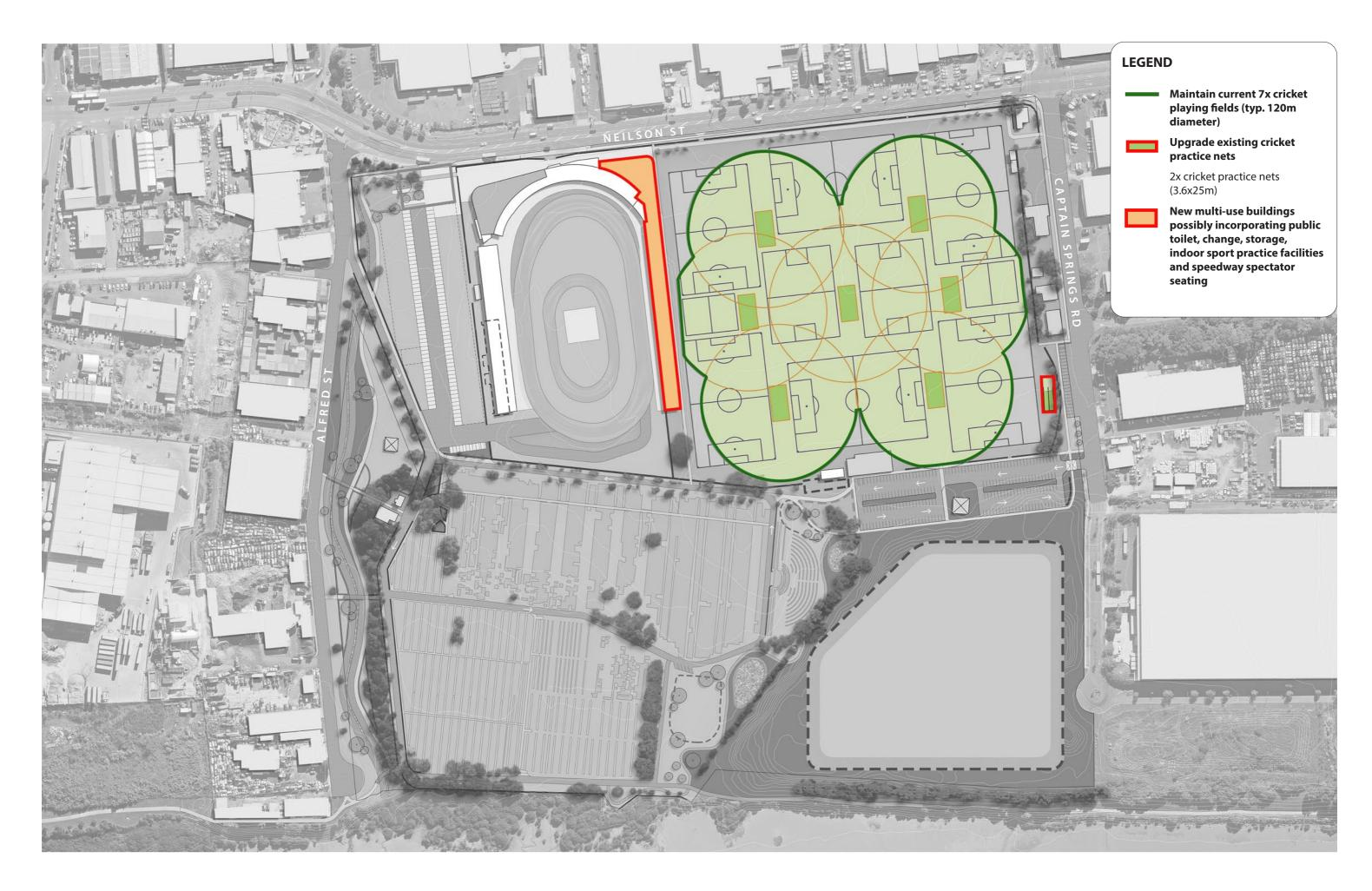
10.9. Can





**TE WHAKARATONGA PAPA WHUTUPŌRO FOOTBALL FIELD PROVISION** 1:2500 at A3





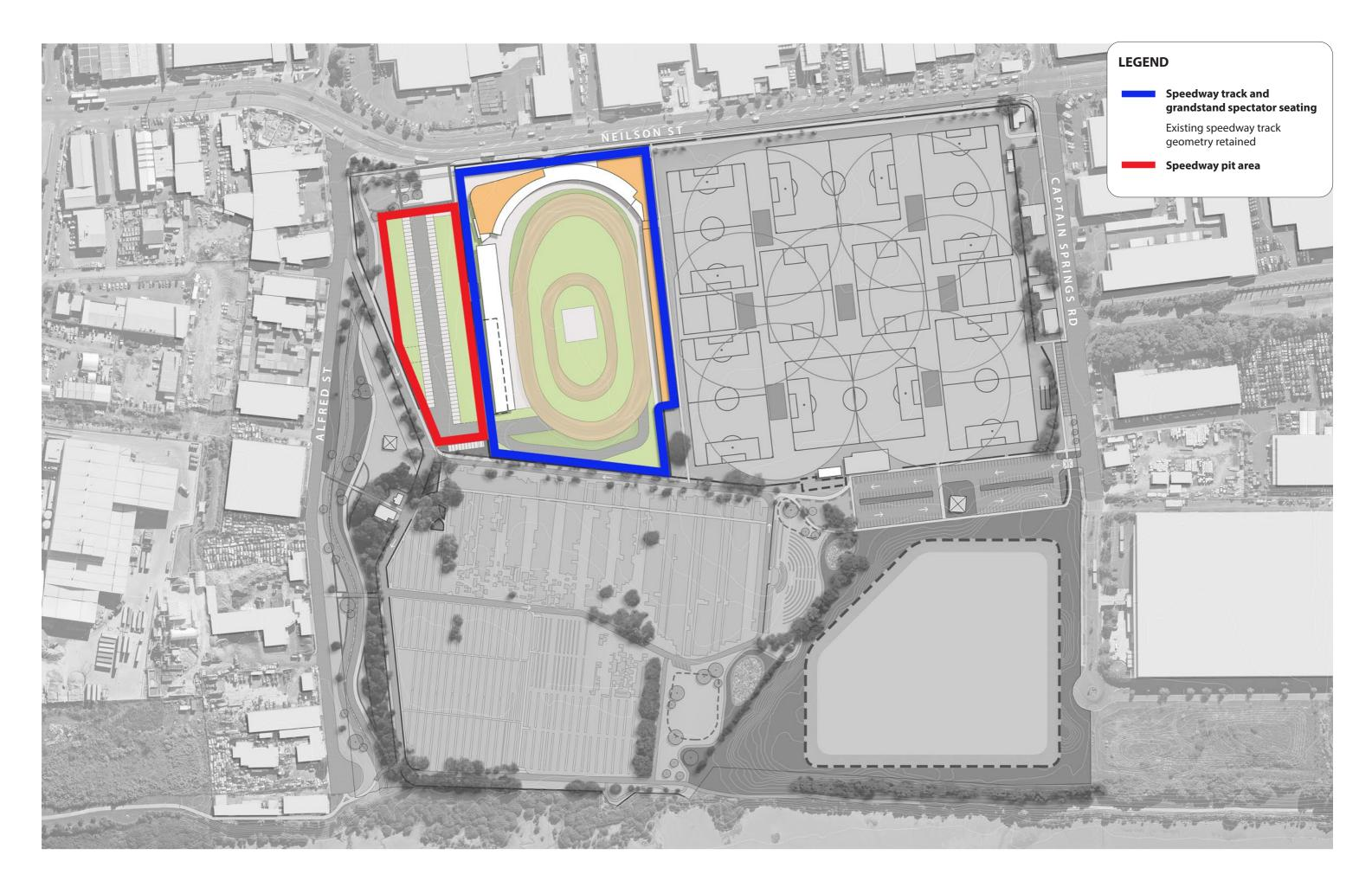


TE PAPA TĀKARO KIRIKITI ME NGĀ WĀHI WHAKAHARATAU CRICKET PLAYING FIELD AND PRACTICE FACILITIES  $\lor$ 1:2500 at A3



Waikaraka Park, Onehunga

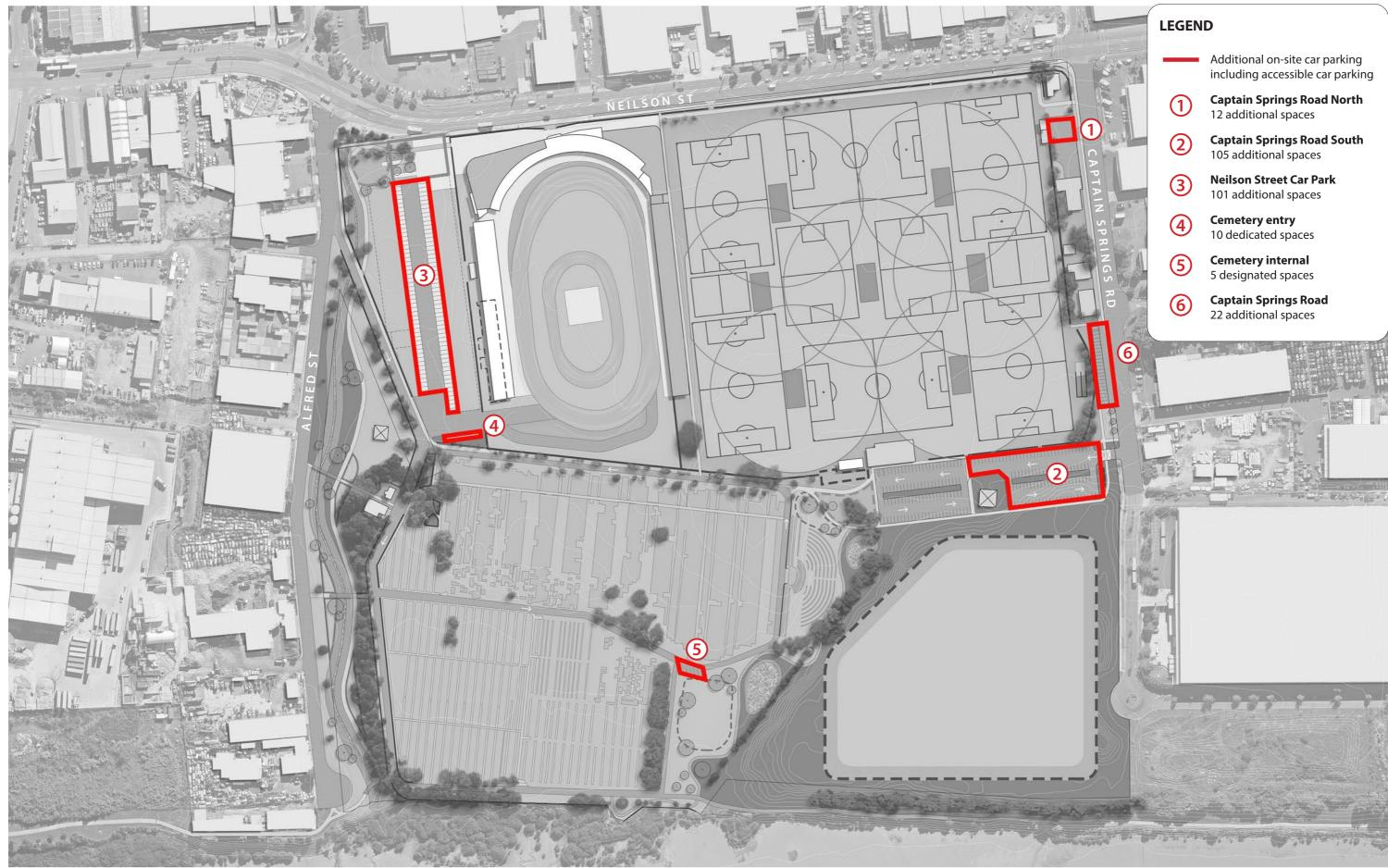
### MASTERPLAN DIAGRAMS Te Papa Rēhia o Waikaraka –





HE AUTAKINGA ARA ĀMIO WAKA SPEEDWAY FACILITIES 1:2500 at A3



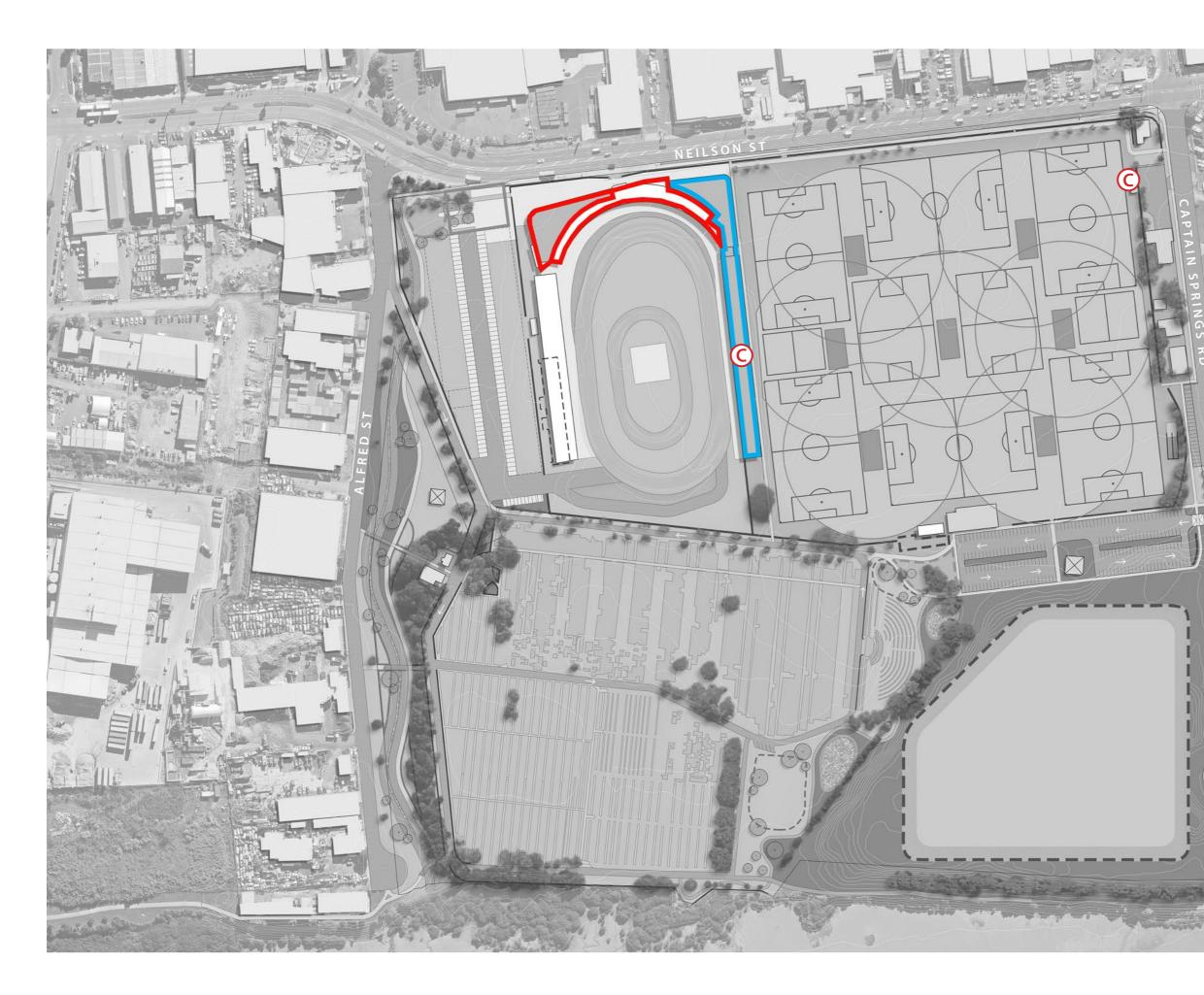




HE TŪRANGA WAKA E MAROHITIA ANA PROPOSED CAR PARKING 1:2500 at A3









HE WHARE TAKE-TINI E MAROHITIA ANA ME NGĂ ĂPITIHANGA PROPOSED MULTI USE BUILDINGS AND ADDITIONS 1:2500 at A3







Public toilet and changing facilities

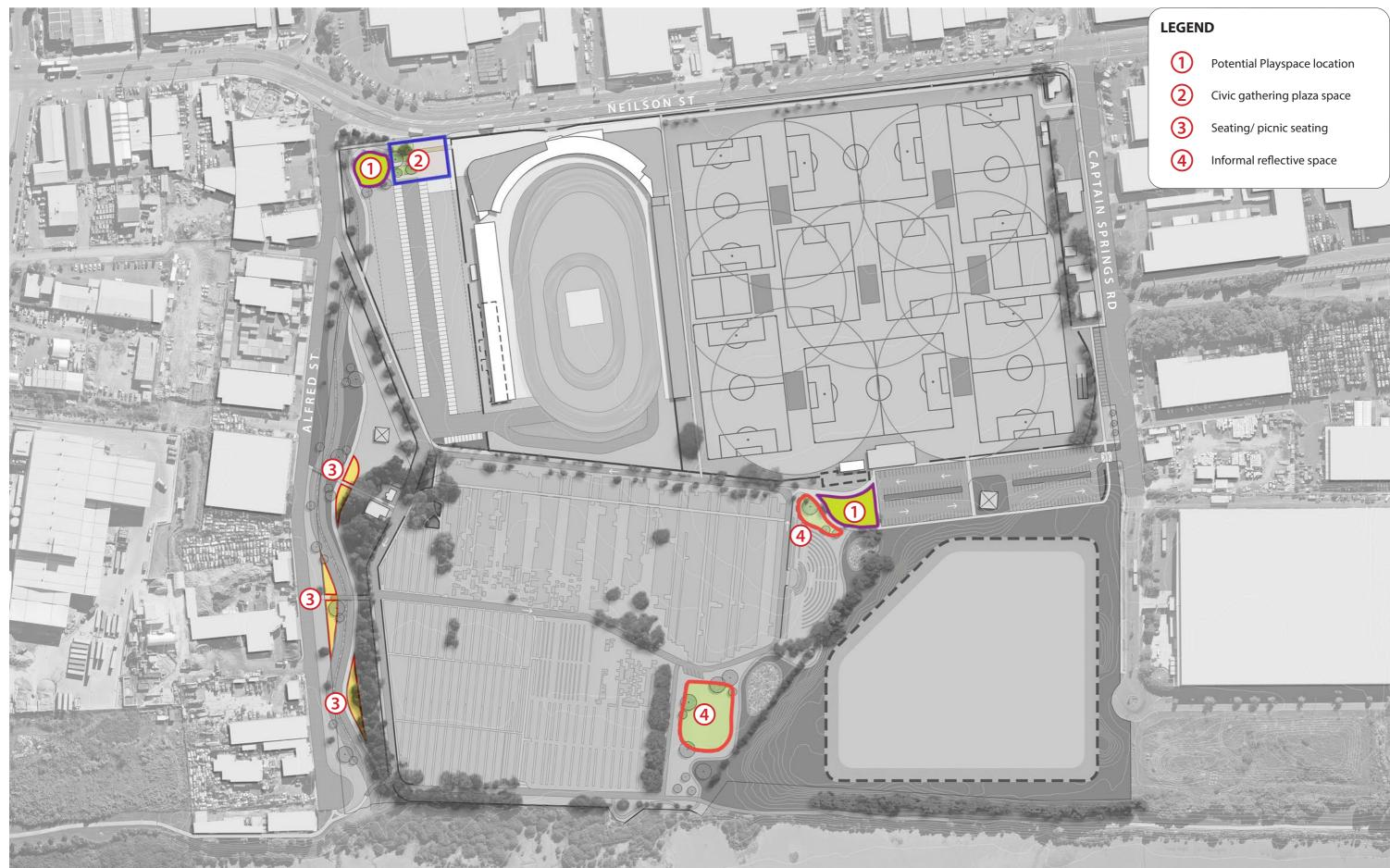
Speedway grandstand spectator seating, incorporating community meeting facilities

New multi-use buildings possibly incorporating speedway spectator seating, public toilet, change, storage and indoor sport practice facilities

10.14 Carl

117.0

0.45





ΗΕ ΗΑΚΙΝΑΚΙΝΑ ΚŪΡΑΡΑ ΝΟΑ PASSIVE RECREATION 1:2500 at A3





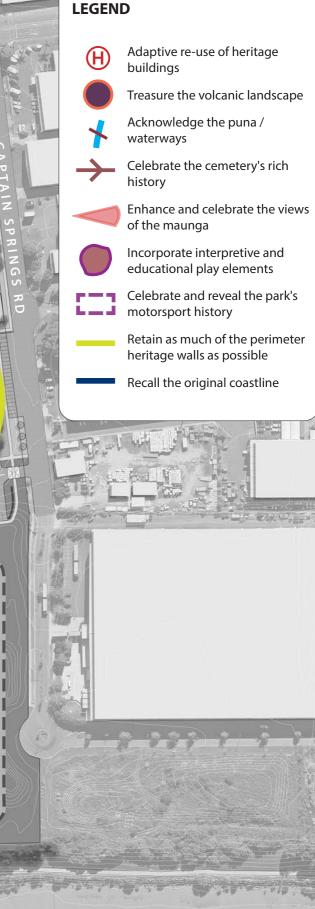


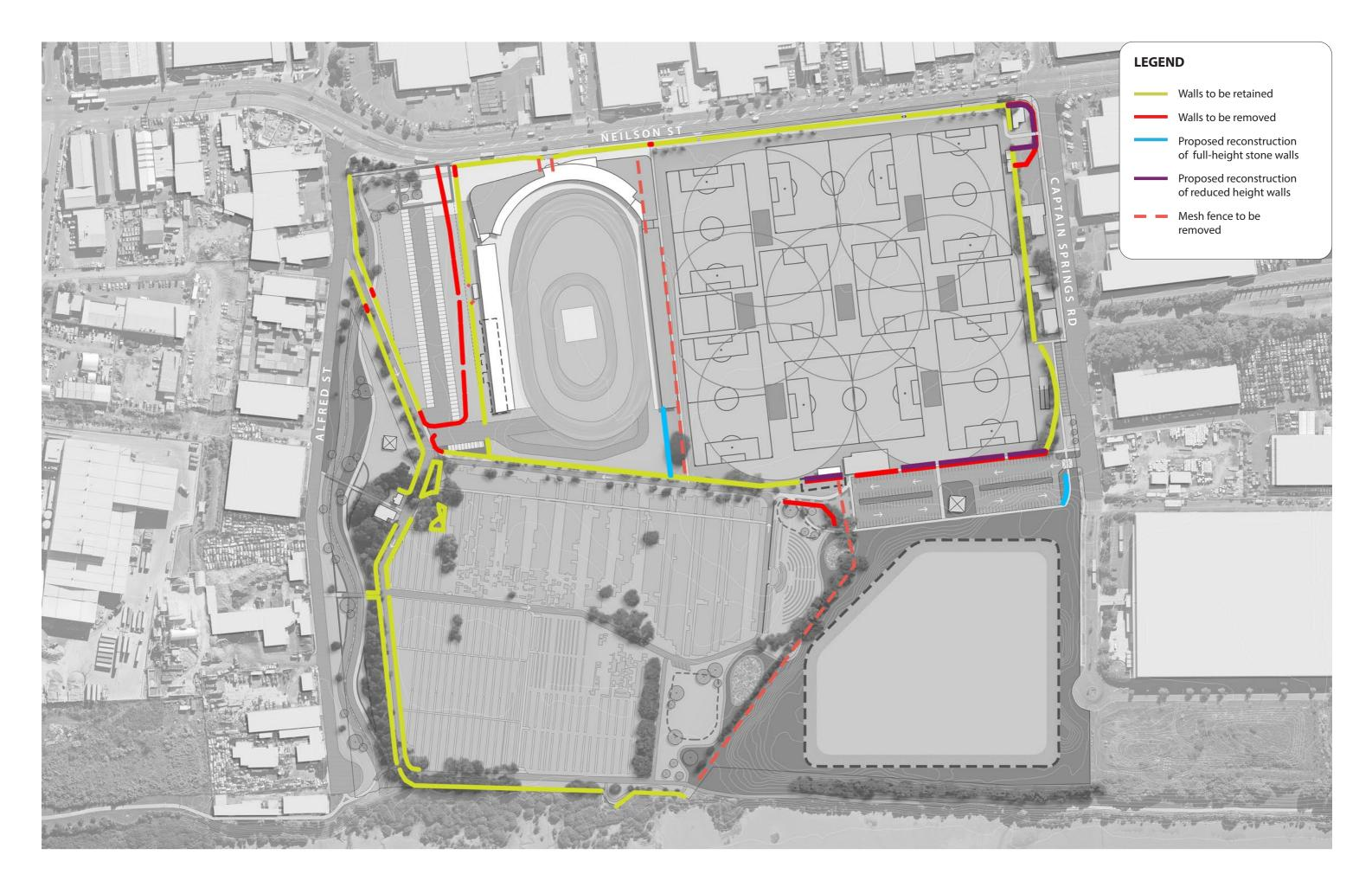
TUKUNGA IHO ONAMATA, Ā-AHUREA HOKI HISTORIC AND CULTURAL HERITAGE 1:2500 at A3



MASTERPLAN DIAGRAMS Te Papa Rēhia o Waikaraka – Waikaraka Park, Onehunga

# LEGEND







HE PANONITANGA KI NGĂ PĂTŪ ME NGĂ TAIAPA MODIFICATIONS TO WALLS AND FENCES 1:2500 at A3



# TE MAHERE MATUA MŌ TE PAPA RĒHIA O WAIKARAKA WAIKARAKA PARK MASTERPLAN



TE HĀNGAI O TE MAHERE MATUA MŌ TE PAPA RĒHIA O WAIKARAKA KI NGĀ HUA E HIAHIATIA ANA E TE RŌPŪ KAITIAKI MANA WHENUA WAIKARAKA PARK MASTERPLAN ALIGNMENT TO MANA WHENUA KAITIAKI FORUM POU OUTCOMES



ONEHUNGA, AUCKLAND

ADOPTED FEBRUARY 2021 UPDATED JULY 2021 FOR PUBLICATION

# TE HĀNGAI O TE MAHERE MATUA MŌ TE PAPA RĒHIA O WAIKARAKA KI NGĀ HUA E HIAHIATIA ANA E TE RÕPŪ KAITIAKI MANA WHENUA WAIKARAKA PARK MASTERPLAN ALIGNMENT TO THE MANA WHENUA KAITIAKI FORUM POU OUTCOMES

Mana whenua have a strong and enduring relationship and connection to the whenua, being Papatūanuku. Mana whenua uphold their customary role and responsibility as kaitiaki to sustain, protect and enhance the te taiao taonga of the land, soil, water and air. Mana whenua manaaki and inform the Waikaraka Park project by providing their cultural knowledge to create restorative environments. This includes ecological enhancement allowing people and nature to restore balance and wellbeing. The impact of this will be seen in the wellbeing of people and the natural environment including the Manukau Harbour and local neighbourhoods.

Waikaraka Action	Outcome	Mana Whenua Kaitiaki Forum Pou Alignment	Mana Whenua Kaitiaki Forum Pou Outcomes	Te Aranga Principle <sup>i</sup>
Mana whenua partnering with council staff	The status of mana whenua is recognised and respected as a council partner	Governance	1.2 Mana whenua develop skills and knowledge to influence and participate in decision-making	Mana
through plan creation process		Culture and Identity	2.1.5 Visibility of mana whenua culture is improved through engagement of mana whenua endorsed technical experts (artists, designers, planners, etc)	
Opportunities for naming of park assets and proposed stream to reflect mana whenua involvement	The status of mana whenua is recognised and respected as a council partner	Culture and Identity	<ul> <li>2.1 Mana whenua culture and identity is understood, respected, and visible</li> <li>2.1.4 Where determined necessary by the Forum, mana whenua names are agreed and given to all new council facilities, public spaces, assets, etc</li> </ul>	Mana
		Wellbeing	4.4 Mana whenua access appropriate wellbeing, healthcare and related support services and recreational activities	
Naming of the proposed daylighted waterway	Māori names are celebrated	Culture and Identity	<ul> <li>2.1 Mana whenua culture and identity is understood, respected, and visible</li> <li>2.3 Tāmaki Makaurau is a bilingual city</li> <li>2.1.4 Where determined necessary by the Forum, mana whenua names are agreed and given to all new council facilities, public spaces, assets, etc</li> </ul>	Whakapapa
		Wellbeing	4.4 Mana whenua access appropriate wellbeing, healthcare and related support services and recreational activities	
Signage to reflect correct names	People and places are connected through whakapapa	Wellbeing	4.4 Mana whenua access appropriate wellbeing, healthcare and related support services and recreational activities	Whakapapa
		Culture and Identity	2.1 Mana whenua culture and identity is understood, respected, and visible	
Acknowledge any ancestors in Waikaraka Cemetery	Remembrance, acknowledgement, respected, celebration and of our	Wellbeing	4.4 Mana whenua access appropriate wellbeing, healthcare and related support services and recreational activities	Whakapapa
ancestors	Culture and Identity	2.1 Mana whenua culture and identity is understood, respected, and visible		

Te Aranga Design principles are outlined in the Auckland Design Manual and serve as a starting point for positive engagement with mana whenua (refer also to Section 4.0 of the Waikaraka Park Reserve Management Plan). Te Aranga Design principles have a general alignment with the Pou Outcomes as shown in the above table.



TE HÂNGAI O TE MAHERE MATUA MÔ TE PAPA RÊHIA O WAIKARAKA KI NGĂ HUA E HIAHIATIA ANA E TE RÕPŪ KAITIAKI MANA WHENUA WAIKARAKA PARK MASTERPLAN ALIGNMENT TO MANA WHENUA **KAITIAKI FORUM POU OUTCOMES** 

Waikaraka Action	Outcome	Mana Whenua Kaitiaki Forum Pou Alignment	Mana Whenua Kaitiaki Forum Pou Outcomes	Te Aranga Principle <sup>i</sup>
Highlighting the importance of the original coastline, including the headland <sup>ii</sup> Harbour by improving the rece environment	Lange in the second of the Advantage	Wellbeing	4.4 Mana whenua access appropriate wellbeing, healthcare and related support services and recreational activities	Tohu
	Harbour by improving the receiving	Natural Environment	3.2.2 Increasing number of initiatives developed which protect and improve the environment, improve air and water quality and reduce pollution	
		Culture and Identity	2.1 Mana whenua culture and identity is understood, respected, and visible	

ii Figure 01 below indicates the approximate location of the former coastline as interpreted from historical survey maps (including Figure 02) and aerial information.



*Figure 01 Tohu i te takutai i te tau 1907 – Indicative 1907 coastline* 

Figure 02 Survey Office (SO) 17223 cadastral map (1912)



TE HĀNGAI O TE MAHERE MATUA MÕ TE PAPA RĒHIA O WAIKARAKA KI NGĂ HUA E HIAHIATIA ANA E TE RÕPŪ KAITIAKI MANA WHENUA WAIKARAKA PARK MASTERPLAN ALIGNMENT TO MANA WHENUA KAITIAKI FORUM POU OUTCOMES

Waikaraka Action	Outcome	Mana Whenua Kaitiaki Forum Pou Alignment	Mana Whenua Kaitiaki Forum Pou Outcomes	Te Aranga Principle <sup>i</sup>
Enhancing visual connections to the	Provides for the connection between past	Wellbeing	4.4 Mana whenua access appropriate wellbeing, healthcare and related support services and recreational activities	Tohu
maunga	and present of cultural landmarks	Culture and Identity	2.1 Mana whenua culture and identity is understood, respected, and visible	
Signage and wayfinding	Use of mana whenua approved (traditional/original) names of significant	Wellbeing	4.4 Mana whenua access appropriate wellbeing, healthcare and related support services and recreational activities	Tohu
	sites and cultural landmarks are identified and visible Naming opportunity	Culture and Identity	<ul><li>2.1 Mana whenua culture and identity is understood, respected, and visible</li><li>2.3 Tāmaki Makaurau is a bilingual city</li></ul>	
Any heritage trails to include iwi history,	Celebrating and acknowledging agreed	Wellbeing	4.4 Mana whenua access appropriate wellbeing, healthcare and related support services and recreational activities	Tohu
and whether any cemetery walks should include history of people buried there	cultural landmarks and cultural sites of significance	Natural Environment	<ul> <li>3.2 The mauri o te taiao, mauri o te wai and oranga o te hau is improved and enhanced</li> <li>3.2.2 Increasing number of initiatives developed which protect and improve the environment, improve air and water quality and reduce pollution</li> </ul>	
Protecting and enhancing native ecosystems	The natural environment is protected, restored and enhanced	Natural Environment	<ul> <li>3.2 The mauri o te taiao, mauri o te wai and oranga o te hau is improved and enhanced</li> <li>3.2.2 Increasing number of initiatives developed which protect and improve the environment, improve air and water quality and reduce pollution</li> </ul>	Taiao
Better stormwater management	Stormwater management achieves above minimum standards	Natural Environment	<ul> <li>3.2 The mauri o te taiao, mauri o te wai and oranga o te hau is improved and enhanced</li> <li>3.2.2 Increasing number of initiatives developed which protect and improve the environment, improve air and water quality and reduce pollution</li> </ul>	Taiao
Daylighting of waterway	The natural environment is protected, restored and enhanced	Natural Environment	<ul> <li>3.2 The mauri o te taiao, mauri o te wai and oranga o te hau is improved and enhanced</li> <li>3.2.2 Increasing number of initiatives developed which protect and improve the environment, improve air and water quality and reduce pollution</li> </ul>	Taiao
Daylighting of waterway to improve water quality and management	Daylighting of stream by encouraging people to raise awareness and take responsibility for water quality and management	Wellbeing	4.4 Mana whenua access appropriate wellbeing, healthcare and related support services and recreational activities	Taiao
Ongoing work to improve water quality, leachate and managing the effects from the closed landfill and closed cemetery	Mitigate effects and manage any future risks associated with the closed landfill. Environmental health is managed, protected, maintained and/or enhanced	Natural Environment	<ul> <li>3.2 The mauri o te taiao, mauri o te wai and oranga o te hau is improved and enhanced</li> <li>3.2.2 Increasing number of initiatives developed which protect and improve the environment, improve air and water quality and reduce pollution</li> </ul>	Mauri tu
Managing pest plants and animals to protect native species	Environmental health is protected, maintained and/or enhanced	Natural Environment	3.2 The mauri o te taiao, mauri o te wai and oranga o te hau is improved and enhanced	Mauri tu



Waikaraka Action	Outcome	Mana Whenua Kaitiaki Forum Pou Alignment	Mana Whenua Kaitiaki Forum Pou Outcomes	Te Aranga Principle <sup>i</sup>
Native planting is used for riparian margins	Native planting is used for riparian margins	Natural Environment	<ul> <li>3.2 The mauri o te taiao, mauri o te wai and oranga o te hau is improved and enhanced</li> <li>3.2.2 Increasing number of initiatives developed which protect and improve the environment, improve air and water quality and reduce pollution</li> </ul>	
Predominant use of native planting in future	Guidance from mana whenua to restore the cultural and environmental landscape	Culture and Identity	2.1 Mana whenua culture and identity is understood, respected, and visible	Mauri tu
Opportunities to capture Māori narratives in new development, including	Engagement with mana whenua to develop a visible cultural landscape	Wellbeing	4.4 Mana whenua access appropriate wellbeing, healthcare and related support services and recreational activities	Mahi toi
interpretative information and signage (wayfinding), enhanced park entrance, pathways, etc.		Culture and Identity	2.1 Mana whenua culture and identity is understood, respected, and visible	
Provide opportunities to express manaaki	Mana whenua have a living and enduring presence and are secured and valued	Wellbeing	4.4 Mana whenua access appropriate wellbeing, healthcare and related support services and recreational activities	Ahi ka
	within their rohe	Culture and Identity	2.1 Mana whenua culture and identity is understood, respected, and visible	
Hireable spaces available to use	Suitable spaces are available for mana whenua to participate and showcase in cultural practices and events	Culture and Identity	<ul> <li>2.1 Mana whenua culture and identity is understood, respected, and visible</li> <li>2.1.5 Visibility of mana whenua culture is improved through engagement of mana whenua endorsed technical experts (artists, designers, planners, etc)</li> </ul>	
Māori design opportunities	Mana whenua narratives are captured and expressed creatively and appropriately through engagement with mana whenua	Wellbeing	4.4 Mana whenua access appropriate wellbeing, healthcare and related support services and recreational activities	Ahi ka
Maon design opportunities		Culture and Identity	<ul> <li>2.1 Mana whenua culture and identity is understood, respected, and visible</li> <li>2.1.5 Visibility of mana whenua culture is improved through engagement of mana whenua endorsed technical experts (artists, designers, planners, etc)</li> </ul>	
Design and location of park buildings, infrastructure, pedestrian routes to be consistent with Crime Prevention Through Environmental Design Principles	Applying the environmental design principles and cultural design principles to achieve a safer environment	Culture and Identity	<ul> <li>2.1 Mana whenua culture and identity is understood, respected, and visible</li> <li>2.1.5 Visibility of mana whenua culture is improved through engagement of mana whenua endorsed technical experts (artists, designers, planners, etc)</li> </ul>	
Council recognise Mana whenua sites of significance and observe cultural practices	Culturally sensitive areas in the park are identified by mana whenua and the correct tikanga is observed	Wellbeing	4.4 Mana whenua access appropriate wellbeing, healthcare and related support services and recreational activities	Tohu
significance and observe conordi pracilces		Culture and Identity	2.1 Mana whenua culture and identity is understood, respected, and visible	
Council identify economic opportunities for	Mana whenua are provided opportunities to partner with Council	Economic	<ul> <li>5.1.3 Increasing number of mana whenua-owned businesses contracted by council whanau from 2021</li> <li>5.1.4 Increasing number of mana whenua-owned businesses from 2022</li> </ul>	
mana whenua		Wellbeing	<ul> <li>4.3.1 Strategy to increase mana whenua employment opportunities and improve career pathways developed by 2022</li> <li>4.3.2 Increasing number of mana whenua earning above the living wage from 2024</li> </ul>	



