### Waitākere Ranges Local Board Workshop Record

Workshop record of the Waitākere Ranges Local Board held at the Waitākere Ranges Local Board office, 39 Glenmall Place, Glen Eden, Auckland on Thursday, 8 June 2023, commencing at 9.30am.

**PRESENT** 

**Chairperson:** Greg Presland **Members:** Michelle Clayton

Mark Allen Sandra Coney Linda Potauaine Liz Manley

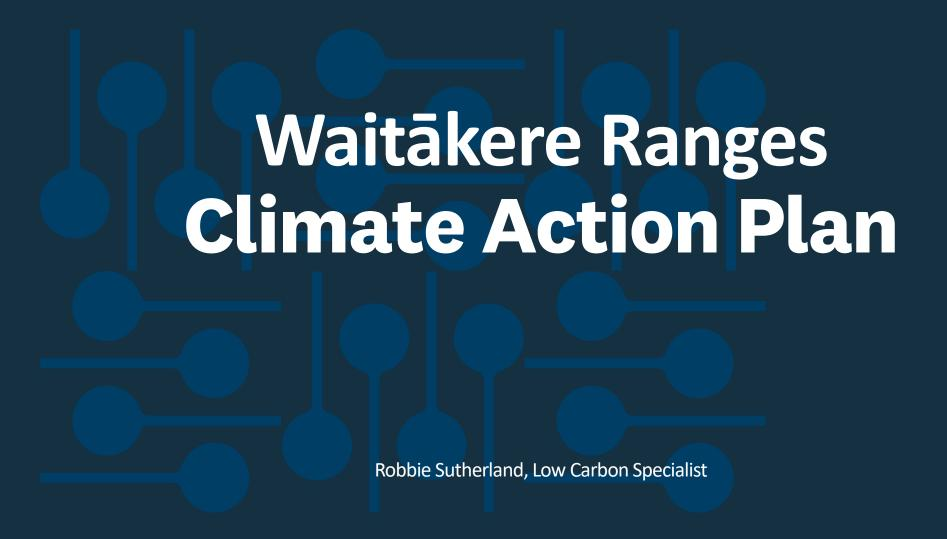
Apologies: Adam Milina

Also present: Darshita Shah, Brett Lane, Natasha Yapp and Nataly Anchicoque

Workshop Item	Summary of Discussions
Local Board Plan development Brett Lane, Senior Local Board Advisor Confidential Item	Staff facilitated the discussion to obtain guidance on the development of the Local Board Plan and assist the Board in that process.
9.30am-10.30am	
Waitākere Climate Plan Feedback	Staff guided the discussion seeking direction
Robert Sutherland, Low Carbon Specialist	and feedback from the Board to reach a finalized version of the draft plan that will be adopted for consultation.
Hana Perry, Relationship Advisor	adopted for confidence.
10.45am -12.26pm	
Local Parks Management Plan project	Board members were provided with an overview of the Local Parks Management Plan
Jessica Morris, Service and Asset Planning Specialist	project.
Kiri Le Heron, Service & Asset Planning Team Leader	
1.00pm - 1.45pm	

Workshop Item	Summary of Discussions
Auckland Transport monthly update	Auckland Transport staff updated the Board on
Owena Schuster, Elected Member Relationship Partner	the First and Final Leg Public Transport Project and the Local Board Capital Transport Fund.
Holly Smith, Transport Planner	
Edward Newbigin, Engagement Planner	
Jon Kearins, Principle Transport Planner	
Francis Doesburg, Development Planner	
Raman Singh, Transportation Engineer	
Matthew Ah Mu, Principal Project Manager - I&D	
1.45pm-3.55pm	

The workshop concluded at 3.55pm.





## **Workshop Purpose**

- Review changes made to draft Climate Action Plan following workshops in December 2022
- Clarify next steps to finalise a draft of the Climate Action Plan for public consultation
- Agree timing for the Have Your Say consultation
- Discuss face-to-face events to complement the online Have Your Say process



## Amendments to plan following Dec 2022 workshops\*

- More local context in Introduction section
- Auckland's emissions figures updated with latest data
- Resilience actions now included in Flagship Actions table
- Local resilience challenges updated, including reference to 2023 extreme weather events
- "What You Can Do" action tables given more prominence
- Lead(s) for each action identified in main action tables
- Emphasis throughout that climate actions depend on individual circumstances



<sup>\*</sup>updated text is highlighted in yellow in the latest version of the draft plan (attached)

### **Feedback items**

- Retain or delete Climate Change Risk Assessment maps (Figure 3 on Page 11)
- Retain or consolidate repeated paragraphs about climate actions being dependent on individual circumstances
- Any other feedback to finalise draft plan for consultation



## **Discussion**



- Adopting a draft version of the plan for consultation
- Timing of the Have Your Say consultation
- Board direction for Have Your Say questions\*
- Face-to-face events to complement online Have Your Say
- Reviewing public feedback and finalising plan for adoption

\*example attached of Have Your Say questions for Waiheke Island climate action plan



#### Have Your Say questions used for Waiheke Island plan

- Q1. Overall, what is your opinion of our target for the Waiheke local board area to become net carbon positive by 2040, with carbon drawdown greater than emissions?
- Q2. Tell us why:
- Q3. The plan outlines local goals under the eight priority areas of Auckland's Climate Plan: Te Tāruke ā Tāwhiri to achieve our vision. Overall, what do you think of the proposed goals?
- Q4. Tell us why:
- Q5. Many projects are already underway including the following flagship projects: Urban Ngāhere (Forest) Grow Plan (pg 24) Waiheke Marine Project (pg 25) Healthy Homes on Waiheke Programme (pg 30) Public transport 100% electric by 2030 (pg 37) Progressing pedestrian and cycle links and infrastructure outlined in the Waiheke 10-year Transport Plan (pg 37) Waiheke Destination Plan (pg 44) Waiheke Green House Gas Inventory Model (pg 51) Piritahi Marae Māra Kai model gardens (pg 56) Waiheke Kai Charter (pg 56) We are interested in which flagship projects you think should be prioritised next. How important are the following projects to you? (Refer to the page shown in the Climate Action Plan for more detail) (each project below can be rated on Likert scale)

Integrated Water Management Plan (pg 25)

Waiheke Climate Fund (pg 24, 44)

Waiheke Carbon Positive Business Programme (pg 44)

Annual Community Resilience Workshop and Climate Event (pg 52)

Solar battery charging systems for community emergency facilities (pg 52)

100% Food Waste Composted on Island (pg 57)


A National Wānanga (seminar) for Māori Youth Climate Leaders on Waiheke (pg 61)

Marine Ecosystem Restoration and Protection – Rāhui (temporary prohibition) and Mātauranga Māori Climate Monitoring (Māori knowledge- science) (pg 61)

Waiheke Electric Ferry Charging by 2029 (pg 37, 67)

Just Transition programme for local businesses (pg 66)

- Q6. Are there any other actions listed in the draft Waiheke Climate Action Plan that you think should be prioritised, and why?
- Q7. Do you have new ideas for Waiheke becoming carbon positive that are not included in the Waiheke Climate Action Plan?
- Q8. Do you have any other feedback on the vision, targets, goals, or actions in the plan?
- Q9. Overall, how satisfied or dissatisfied were you with your experience of submitting feedback?
- Q10. How can we improve the process of submitting feedback to Auckland Council?
- Q11. How did you hear about this consultation?



# Waitākere Ranges Climate Action Plan

April 2023, Version 2.0







## Chair's foreword: A climate action response

"We do not inherit the Earth from our ancestors; we borrow it from our children" - American Indian proverb

I was first elected to public office in 2001.

Back then we were aware that climate change presented an existential threat to humanity. The scientists had been telling us for decades that increasing levels of CO2 and greenhouse gasses in the atmosphere would destabilise the climate and cause extreme weather events, increasing sea levels and a fundamental change to the world that we grew up in.

Waitākere Eco City did its best. The western rail line was double tracked and electrified. Walkways and cycleways were built. Intensification around New Lynn, Glen Eden, Henderson and Swanson occurred meaning that the need to drive cars was reduced. Buildings were made more environmentally friendly and solar panels were placed prominently on civic buildings. The Waitākere Ranges Heritage Area Act was passed to make sure that a magnificent carbon sink that provides us with fresh water, artistic inspiration and intrinsic beauty was protected as far as possible.

But looking back it is now clear that we needed to do more. And that in the next decade all of us need to transform the way that we live to avoid the worst effects of climate change.

At a high level the changes that we need to make are straight forward. Tamaki Makaurau Auckland needs to reduce its production of greenhouse gasses by half during this decade. To help achieve this transport greenhouse gas production needs to be reduced by two thirds.

There needs to be much greater reliance on walking and cycling. Less car trips and more use of public transport. Greater use of technology and more remote working and less car trips to the office. Less international travel and less consumption of meat. Simpler living.

To get there will require significant action by Central Government and by Local Government but most importantly by local communities, villages, whanau, households and westies.

The intent of this plan is to invite us westies to think about what we can do locally to meet the International goal to stop global warming beyond 1.5 degrees celsius so that the Pacific is not flooded, our extreme weather events are not catastrophic, and our current way of life can continue. It outlines some of the things we can do to achieve this goal. Your comments and suggestions and passion are welcome and absolutely essential.

And as a reminder we do not inherit this world from our parents, we borrow it from our mokopuna.

Greg Presland, Chairperson, Waitakere Ranges Local Board

## **Contents**

Chair	ir's foreword: A climate action response	2
1.	Introduction	4
2.	Auckland's sources of carbon	6
3.	A Te Ao Māori lens	8
4.	What are climate actions?	8
5.	Developing the plan	9
6.	Adapting to climate change	10
<mark>7.</mark>	Implementing the plan	12
8.	Flagship projects	14
	8.1 Taiao māori - Natural environment	16
	8.2 Taiao hanga - Built environment	21
	8.3 Ikiiki - Transport	29
	8.4 Ōhanga - Economy	36
	8.5 Ngā hapori me te tahatai - Community and coast	41
	8.6 Ngā kai - Food	48
	8.7 Te Puāwaitanga ō Te Tātai	55
	8.8 Te ngao me te ahumahi - Energy and industry	60
9.	Monitoring framework	65
10.	Definitions	67
11.	Appendices	69
	Appendix 1: Climate action stocktake Waitākere Ranges	69
	Appendix 2: Contributors to this action plan	69

### 1. Introduction

The Waitākere Ranges Local Board area is unique, with the Waitākere Ranges a defining feature protected by the Waitākere Ranges Heritage Area Act 2008. The largest and only town centre is Glen Eden, which is surrounded by suburban areas. Laingholm, Oratia and Waitākere are in very different settings, and long-established rural communities are clustered around Huia, Parau, Piha, Karekare and Bethells Beach. Titirangi and Swanson are established small villages with strong local characteristics, with Swanson expanding rapidly. The Waitākere Ranges Climate Action Plan focuses on climate actions that contribute to achieving Auckland's climate goals within this unique context.

The Waitākere Ranges Climate Action Plan is based on the strategic principles of The Auckland Plan and Te Tāruke-ā-Tāwhiri: Auckland's Climate Plan. These lay the foundation for Auckland's transformation into a resilient, zero-carbon community which is actively adapting to the impacts of climate change. Te Tāruke-ā-Tāwhiri sets out two core goals:

- To reduce our greenhouse gas emissions by 50 per cent against a 2016 baseline by 2030 and achieve net zero emissions by 2050;
- To adapt to the impacts of climate change by ensuring we plan for the changes we face under our current emissions pathway.

This action plan sets out how Waitākere Ranges communities can make this a socially, economically and environmentally positive transition, by focusing on actions we can begin now. The plan also has medium-term targets that create a pathway towards zero carbon.

The action plan prioritises carbon reduction measures set out in Te Tāruke-ā-Tāwhiri, which identifies eight priority areas under the goal of halving emissions by 2030 and preparing for change.

The table below shows the relationship between plans, our carbon goals, and our priority areas, which are drawn from Te Tāruke-ā-Tāwhiri and underpin development of this Waitākere Ranges Climate Action Plan, for action and implementation.

Plans	Our goals	Our priority areas	Implementation
<ul> <li>Auckland Plan</li> <li>Te Tāruke-ā         Tāwhiri:         Auckland's         Climate Plan</li> <li>Long-term plan         2021-2031</li> <li>Waitākere Ranges         Local Board Plan</li> <li>Local Climate         Action Plan</li> </ul>	<ul> <li>Halving emissions by 2030</li> <li>Zero carbon by 2050</li> <li>Adapting to the impacts of climate change</li> <li>We work to respect, protect and restore the enviornment</li> <li>Our communities are resilient and strong</li> </ul>	<ul> <li>Natural environment</li> <li>Built environment</li> <li>Transport</li> <li>Economy</li> <li>Community and coast</li> <li>Food</li> <li>Te Puāwaitanga ō Te Tātai</li> <li>Energy and industry</li> </ul>	<ul> <li>Working together, community and business partnerships</li> <li>Governance, funding and engagement</li> <li>Local climate activator to support community activity</li> <li>Demonstrating and measuring progress</li> </ul>

Working together we can enhance the essential character of the Waitākere Ranges Local Board area, protecting and restoring areas from the land to the seas as we take action to address climate change.

Respecting the local ecology and our rich cultural heritage are paramount. We can become a more resilient and innovative community that is celebrated for its pest free, circular and regenerative economy. Many initiatives are already underway to make these goals a reality.

At a global level, through the Paris Agreement, nations have set a goal to ensure temperature rises are below 1.5°C to avoid the most severe consequences of climate change. Waitākere Ranges communities must do our fair share to contribute to reaching these targets and prevent further catastrophic climate impacts.

Tāmaki Makaurau is already beginning to experience localised effects like heavy rain events, storm surges and coastal inundation, extreme heat events and drought. These are likely to increase in frequency and severity.

This action plan includes actions to build our resilience and adaptations that must be taken to protect against the unavoidable and harmful effects of climate change. It also addresses how the Waitākere Ranges Local Board and community can both continue and enhance their valuable work to offset and capture carbon through the restoration of our taiao / environment.

#### Waitākere Ranges Local Board will continue to:

- robustly and visibly incorporate climate change considerations into work programmes and decision-making
- advocate strongly for greater Governing Body and central government leadership and effective action on climate change
- connect community members and leaders who are working on climate change, particularly where this can help scale up or amplify innovation
- increase the visibility of local climate change innovation and action
- lead by example in reducing the council's greenhouse gas emissions
- include meaningful climate impact statements on all local board reports
- ensure that carbon emission reduction opportunities are identified and achieved, and greater resilience built.

The local board will work with iwi and Māori, local and central government and community partners to ensure a collaborative response. This action plan can only be successfully implemented with the support and participation of the Waitākere Ranges community, with iwi, businesses, community groups and residents continuing to lead our transition towards a zero carbon future in the Waitākere Ranges Local Board area.

As international and local knowledge and learning increases, and as new opportunities are identified, this action plan will be reviewed every five years. It will be a living document that informs the local board and community's response to climate change.

### 2. Auckland's sources of carbon

#### Production emissions

Greenhouse gas emissions produced in Auckland can be broken down into various sectors as shown in Figure 1 below. An understanding of the key sources of carbon helps inform actions that can be taken to reduce these emissions<sup>1</sup>.

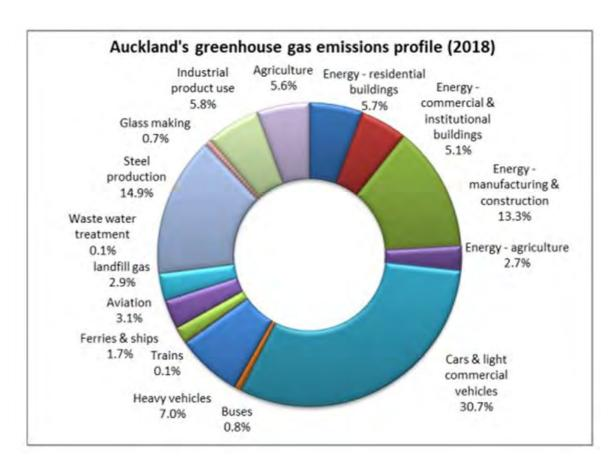


Figure 1 - Auckland's gross greenhouse gas emissions

Overall, the largest source of production emissions in Auckland comes from **transport**, which generates 43.4% of Auckland's emissions, with 88.7% of this from travel by road. This includes emissions from private and light commercial vehicles, trucks, buses, trains, ferries and other ships, and aviation.

The second largest source of emissions is **stationary energy**, which generates 26.8% of Auckland's emissions. This includes emissions from electricity and natural gas consumption in residential and commercial buildings and energy use in manufacturing and construction. Transport and stationary energy are likely to be the highest sources of emissions from the Waitākere Ranges Local Board area by some margin.

<sup>&</sup>lt;sup>1</sup> Auckland's Greenhouse Gas Inventory to 2018

Industrial processes and product use generate around 21.4% of Auckland's emissions, which in Auckland are mainly associated with steel production. Emissions from landfilled waste and wastewater treatment (3%) and agriculture (5.6%) are much lower and less of a priority for the board area.

#### Consumption emissions

Another way to measure emissions and prioritise our actions to reduce them is through considering consumption emissions – emissions from the products and activities that households buy and do. The chart below (Figure 2) shows the carbon footprint of an average New Zealand household (Stats NZ, 2019).

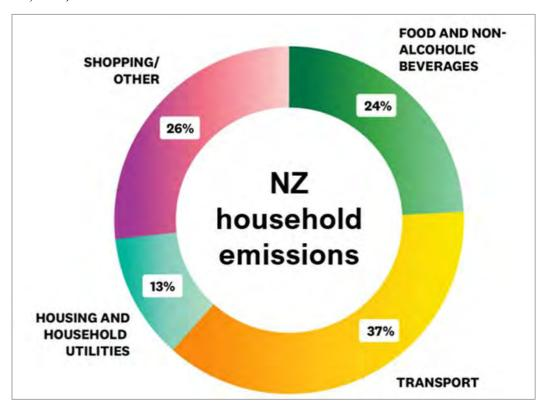


Figure 2 - New Zealand household emissions by category (Stats NZ consumption emissions 2021 with most recent data from 2019)

As Figure 2 shows, when considering what households and communities can do to reduce consumption emissions at a local level, transport is still the largest source of emissions and a top priority for action. Waitākere Ranges residents can also reduce consumption emissions in other areas. For example, projects that support residents to make sustainable low carbon food choices (24% of footprint), save energy in their homes or purchase second-hand clothes, furniture and appliances, can also have an impact.

Some variations in these emissions profiles will be evident across local board areas, but priority areas for action, such as transport, food and stationary energy use, will remain consistent.

### 3. A Te Ao Māori lens

We have used a Te Ao Māori lens to help frame our thinking about, and approaches to, climate change. It helps ensure that taiao / environment, whenua / land, and tangata / people remain the focal point for all climate-related decisions.

The Te Ora ō Tāmaki Makaurau Wellbeing Framework was developed by the Mana Whenua Kaitiaki Forum in response to *Te Tāruke-ā-Tāwhiri*. These include:

- manaakitanga
- kaitiakitanga / tiakitanga
- whānaungatanga
- rangatiratanga
- mātauranga
- ōritanga
- tōnuitanga.

These principles can be applied as we develop and implement this action plan, remembering the world is a dynamic and complex ecosystem of whakapapa interconnections and interdependencies. All things – people, birds, fish, trees, weather patterns – are members of a cosmic family. It is critical we recognise the rights and interests of nature, place and people using a whole living systems approach. Further deail is provided in Chapter 8.7 Te Puāwaitanga ō Te Tātai of this action plan. Key concepts are described below.

	The ability and capacity of ngā taiao / nature anchor to sustain	
Ngā Aho Taiao	and maintain whole living systems and regenerate its own mauri, while	
	contributing to the mauri of people and land.	
	The ability and capacity of the whenua / land anchor to sustain and	
Ngā Aho Whenua	maintain whole living systems and regenerate its mauri, while	
	contributing to the mauri of people and nature.	
	The ability and capacity of the tangata / people to sustain and maintain	
Ngā Aho Tangata	their mauri, while contributing to the mauri of the land and nature.	

### 4. What are climate actions?

Climate actions are projects, initiatives and activities which better connect us to the taiao / environment and whenua / land.

Climate actions aim to reduce our greenhouse gas emissions to achieve a better balance and reciprocity between the carbon we emit and the carbon that our environment is able to absorb or sequester.

They will:

- result in changes to our lifestyles, businesses, infrastructure, buildings, consumption patterns, behaviour and environment, which reduce or eliminate greenhouse gas emissions
- help restore the taiao / environment, whenua / land, seas / tangaroa, and awa and puna / waterways
- increase our ability to respond to the climate changes already locked in by helping us prepare, adapt and become more resilient

This action plan highlights existing climate action activity in Waitākere Ranges and where this activity could be expanded to enhance outcomes. It also identifies new climate actions that could be undertaken to support climate change mitigation and adaptation.

## 5. Developing the plan

The development of this climate action plan included a stocktake of local and Auckland-wide low carbon initiatives that are either making a positive contribution towards reducing the Waitākere Ranges Local Board area's carbon footprint, building community resilience, or supporting climate adaptation. Waitākere Ranges has strong business, iwi and community organisations that support these climate goals, with over a hundred existing initiatives identified that are already underway. A summary of these initiatives is provided in Appendix 1. This action plan aims to accelerate or expand these.

Representatives of the organisations involved in existing Waitākere Ranges-based initiatives were invited to participate in workshops to develop this plan. Eight engagement events were held between May and September 2022, canvassing the views of 52 people to help understand climate action priorities of the community. The eight events included five public focus groups held across Glen Eden, Titirangi, Swanson and Piha. The other three engagement events were a hui with the West Auckland Māori Thought Leadership Collective, an online discussion with the Combined Residents and Ratepayers groups, and a stand at the Living Lightly event in Titirangi where an "ideas wall" was used for the community to suggest priority actions.

One-on-one interviews were also held with key community stakeholders, Auckland Council staff, and council-controlled organisations. An acknowledgement of the contributions of community stakeholders is contained in Appendix 2.

This action plan also draws strongly on the consultation undertaken for other plans and on insights drawn from community initiatives including:

- Waitākere Ranges Local Board Plan 2020
- Te Tāruke-ā-Tāwhiri: Auckland's Climate Plan 2020
- Other existing plans and initiatives highlighted within each section of this action plan.

Several workshops were held with mana whenua through the Infrastructure and Environmental Services Mana Whenua Forum to seek their feedback on development of local climate action plans.

Feedback that mana whenua have provided to Auckland Council on previous consultations, such as the Ten-Year Budget 2021-2031, was also reviewed. Key documents developed with and by west Auckland Māori such as Waitākere ki tua and the Māori Thought Leadership Collective West Auckland COVID-19 Impact Report also guided development of the plan.

## 6. Adapting to climate change

Auckland Council has produced a Climate Change Risk Assessment (CCRA) technical report series to assess the impacts of climate change on people, environment and infrastructure<sup>2</sup>. The CCRA takes into consideration climate predictions, our current understanding of climate change impacts, and Auckland's current environment in order to better understand the key risks and vulnerabilities for Auckland. The CCRA assessed our vulnerability to climate change in Waitākere Ranges<sup>3</sup>, examining the degree to which our communities are susceptible to, and able to cope with, the impacts of climate change.

The CCRA methodology produces a high-level description of vulnerability for each local board area that may not sufficiently identify specific drivers of vulnerability for locations within each local board area. For example, the extreme weather events in January and February 2023 indicate a need for a more in-depth approach to vulnerability assessment to reflect the impact from landslips within the Waitākere Ranges Local Board area.

The Waitākere Ranges Local Board area is dominated by extensive tracts of forest, which generally reduces the Impact Index Scores (Figure 3) generated by the CCRA. Areas subject to climate impacts include Piha with areas vulnerable to coastal inundation and flooding, and Laingholm Bay, which is vulnerable to coastal inundation. Households in the Waitākere Ranges Local Board area have on average relatively high incomes, which generally increases the Adaptive Capacity scores (Figure 3). However, averages do not reflect individual differences in household adaptive capacity and the ability to adapt varies across the board area, ranging from low to very high. The more urbanised neighbourhoods in the east of the local board area, including Glen Eden, have lower average household incomes and are identified as having low adaptive capacity. The extreme weather events in early 2023 and loss of lifeline utilities for extended periods highlight the importance of all Waitākere Ranges communities working to build greater climate resilience.

<sup>&</sup>lt;sup>2</sup> Climate Change Risks in Auckland

<sup>&</sup>lt;sup>3</sup> <u>An Assessment of Vulnerability to Climate Change in Auckland</u>

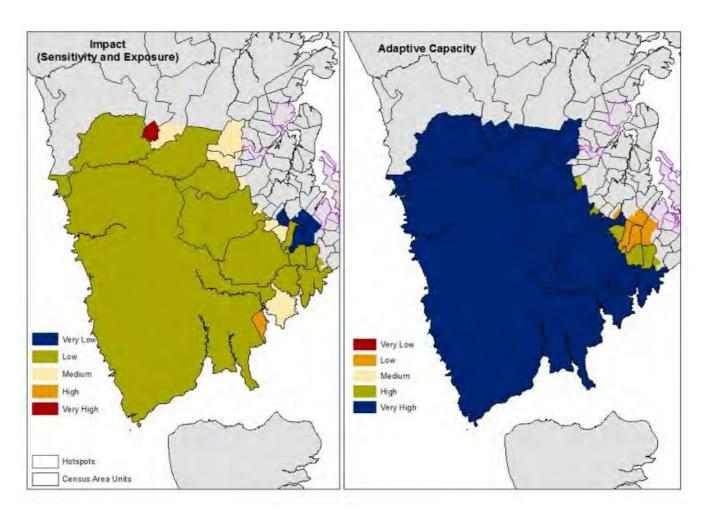


Figure 3 - Vulnerability Assessment in Waitākere Ranges

Some of the key risks we need to consider and respond to include:

- Sea level rise will put infrastructure and ecosystems at risk while flooding and landslips pose direct and indirect risks to people, infrastructure and services
- The changing climate will create an environment that allows water and vector-borne diseases to thrive, which will affect people and ecosystems
- Terrestrial and freshwater ecosystems are at risk and face a combination of stressors
- Changes to these ecosystems are likely to impact on human wellbeing and the economy.

The ability of people and households to adapt and respond to these risks is dependent on many factors, such as:

• Where people live, their socio-economic circumstances, their support networks, their occupations and their ability to have options can impact their vulnerability. Areas of the board with higher levels of socio-economic deprivation in the east of the local board area, as well as areas impacted by the weather events in early 2023, will need more support to be resilient to climate risks.

- Children and older people will be more vulnerable to some effects.
- Māori (12.7% of people living in the board) and Pacific peoples (11.7%)<sup>4</sup> may be more affected than others by some climate effects, due to their generally younger age structure as well as other factors.
- Targeted programmes to support the diverse ethnic groups living in Waitākere Ranges to understand and respond to climate impacts will also be needed, particularly for those who do not speak English (around 4% of the board's population).

## 7. Implementing the plan

This action plan builds on Waitākere Ranges's existing environmental and sustainability initiatives, and the commitment in the Waitākere Ranges Local Board Plan 2020 to take action on climate change. It focuses on the priority areas from  $Te\ T\bar{a}ruke-\bar{a}-T\bar{a}whiri$ , which include natural environment, built environment, transport, economy, community and coast, food, Te Puāwaitanga  $\bar{b}$  Te Tātai, and energy and industry. The plan identifies goals for each priority area, and actions that contribute to achieving those goals.

There are a range of different mechanisms the Local Board can take to enable implementation of this plan, including:

- Leading including delivering council projects within the board area and using powers available to drive change (including landowner approvals). This action area also includes Local Board members leading by example and includes ensuring that climate actions are considered and emphasised in all local board decision-making.
- Funding provision of funds through grants and other mechanisms to support delivery of community or Māori-projects.
- Partnering including building relationships with key organisations and individuals who can help deliver action.
- Advocacy including to the Governing Body and other organisations such as Waka Kotahi NZ Transport Agency and Auckland Transport.
- Recognition including promoting actions and recognising others.
- Supporting providing assistance for existing or emerging action such as letters of support and staff time.

The local board must ensure it is using all available levers to tackle the climate crisis.

A local climate activation work programme will amplify collective climate action and strengthen relationships between community groups and networks. This work programme will be designed with the local board community broker and strategic partnerships broker to complement other community-focused activity within the local board area. This community activation will support the local board to deliver on the actions that relate to leading or funding tangible low carbon activities

<sup>&</sup>lt;sup>4</sup> 2018 Census Results, Local Board special information sheets

in the Waitākere Ranges Local Board area. The partnering, advocacy, recognition and support actions in the plan will be undertaken by local board members.

Progress updates will be prepared, setting out progress on each of the eight priorities, and will provide comment in relation to the 'demonstrating progress' column for key actions, as well as any targets and metrics identified for each outcome area. Further detail is contained within Section 10 – Monitoring.

#### Key partners that will support delivery of this plan include:

- mana whenua and Māori communities
- Glen Eden Business Association
- private businesses including small and medium-sized enterprises (SMEs) and multinationals
- community organisations
- schools and tertiary providers
- central government, including Kāinga Ora
- Eke Panuku Development Auckland
- utility providers and renewable energy businesses.

## 8. Flagship projects

A flagship project tackles climate issues distinct to each Local Board area using the unique strengths and character of the board and community. Projects are particularly impactful in reducing carbon emissions and/or empowering community resilience within key priority areas.

1.Taiao māori Natural environment	Join the Urban Ngahere Programme to better understand levels of tree cover in the urban areas of the board area through LiDAR analysis of tree coverage
2. Taiao hanga Built environment	<ul> <li>Investigate installing solar on facilities with significant solar potential, including:         <ul> <li>Titirangi War Memorial Library and Hall</li> <li>Glen Eden Library</li> <li>Glen Eden Recreation Centre</li> <li>Lopdell House and Te Uru Waitākere Contemporary Gallery</li> <li>Ceramco Park Recreation Centre</li> </ul> </li> </ul>
3. Ikiiki Transport	Work with Auckland Transport to secure better bus services to the western line train stations including investigating feasibility of mini-bus services to and from coastal communities and trialling an electric ondemand rideshare service in Glen Eden.  Champion opportunities for improved active travel within the Waitākere Greenways Plan, such as the cycleway from Henderson to New Lynn.  Identify the need for secure cycle and scooter parking at public transport access points.  Advocate for more electric vehicle charging carparks in the Waitākere Ranges Local Board area and adjacent board areas particularly in Glen Eden and Henderson. Work with Henderson- Massey Local Board to investigate using The Falls carpark site in Henderson adjacent to other sustainable transport initiatives.
	Hold a local challenge to reduce single person car trips by promoting alternatives

4. Ōhanga Economy		<ul> <li>Host a programme for local businesses in partnership with the Sustainable Business</li> <li>Network, Glen Eden Business Association and local businesses to support local businesses in:</li> <li>understanding climate change</li> <li>preparing to measure, reduce, certify and offset emissions</li> <li>planning for climate risk and a just transition</li> <li>preparing for emergencies and developing resilient infrastructure and processes.</li> </ul>
5. Ngā hapori me te tahatai Community and coast		Fund establishment of a community climate activator to support community activities to implement the action plan  Support development of Shoreline Adaption Plans for the northern Manukau Harbour and western coast of the board from Whatipu to Te Henga / Bethells Beach  Support communities to develop their own disaster resilience plans and deliver disaster preparedness workshops with interested communities and neighbourhoods  Share the Lifestyle Block resilience handbook to increase the resilience of lifestyle block owners
6. Ngā kai Food		Support implementation of Mana Motuhake o te Kai, the West Auckland Kai Sovereignty Plan, which aims to support the localisation and creation of a kai ecosystem, leveraging ancestral practices to inform community-led solutions and enabling whānau and community wellbeing
7. Te puāwaitanga ō Te Tātai	<u>9</u>	Identify opportunities to support the five pou identified by the Māori Thought Leadership Collective  Identify opportunities to partner with mana whenua on new climate action and environmental projects

<sup>\*</sup>Further details of flagship projects are within each section of the action plan and are shown as Year 1 projects.

#### 8.1 Tajao māori - Natural environment

Toitū te marae a Tane-Mahuta, toitū te marae a Tangaroa, Toitū te tangata If the land is well and the sea is well, the people will thrive

Taiao māori - Natural environment is a priority of Te Tāruke-ā-Tāwhiri: Auckland's Climate Plan because 'the quality of our beaches, harbours, bush, streams and maunga are dependent on how we treat them'. Whilst the natural environment is an interconnected ecosystem, made up of each of these parts – it is the bush which is the focus of this section of our climate action plan because of the impact trees can make in sequestering carbon. The oceans also sequester carbon, and we know that responsible land management supports catchment and ocean health.

The Waitākere Ranges is classified as a heritage area by the Waitākere Ranges Heritage Area Act 2008 and is of national, regional and local significance. The heritage area contains approximately 21,200 hectares of indigenous forest, of which approximately 9,500 hectares (45 per cent) is kauri-podocarp forest. This is one of the largest blocks of continuous indigenous vegetation remaining in Auckland. Two of the most significant wetlands in Auckland are also located within the heritage area; at Te Henga / Bethells Beach and at Whatipu. The indigenous terrestrial and aquatic ecosystems in the heritage area are heritage features.

The forest of the heritage area (Te Wao Nui ā Tiriwa - the great forest of Tiriwa) is a taonga (treasure) that has significant cultural and spiritual values for mana whenua. For Te Kawerau ā Maki iwi, the death of the forest is an existential threat. Kauri are the tupuna (ancestors) and the rangatira (chiefs) of the forest. Their health is linked to the health of numerous other plants and animals within the ecosystem, and to the health of the iwi. Kauri dieback disease is a major threat to the kauri forest ecosystem of the heritage area. In response to the spread of kauri dieback, in 2017 Te Kawerau ā Maki placed a rāhui (customary prohibition) over the Waitākere forest restricting use of, and access to the forest to safeguard it both physically and spiritually. This was supported by a Controlled Area Notice under the Biosecurity Act 1993.

Outside the Waitākere Ranges in some of the more urban areas of the board, street tree coverage is low. The variations in tree cover present opportunities, both for planting in areas of low cover, and protection in areas of strong tree cover. The local board could invest in the Urban Ngahere programme to better understand tree coverage areas across the board area as a whole. Pest control and measures to manage kauri dieback are also critical in managing the natural enviornment to maximise carbon uptake.

There is also concern that while community groups are working hard to plant trees, we are losing more unprotected trees on private property as housing development accelerates. The role of responsible pet ownership in protecting the Waitākere Ranges ecosystem is also important. Education and awareness of the need to protect existing trees and carry out responsible pet ownership is required. The local board can also advocate for regional or national mechanisms to provide better protection for existing trees.

There is a network of effective community conservation groups in Waitākere Ranges. Pest Free Waitākere Ranges Alliance provides a coordinating role for over 70 groups across the local board area, who undertake a variety of biosecurity activity and biodiversity restoration initiatives. The North-West Wildlink is creating safe, connected and healthy habitats for native wildlife across

Auckland. These act as stepping stones where wildlife can travel and breed safely between conservation hotspots such as the Hauraki Gulf Islands and the Waitākere Ranges. Extensive work to create this green corridor has been underway since 2006. EcoMatters Environment Trust deliver a range of programmes and services such as supporting community nurseries, the War on Weeds, and permanent weed bins, where residents can dispose of invasive weeds free of charge and help prevent pest plants from spreading into the native bush we love. The Our Backyard and Buffer Zones projects involve supporting removal of pest plants on private property to prevent garden escapees into the Waitākere Ranges. The local board provides approximately \$460,000 of funding a year to support community conservation activity in the board area.

#### Together with sustainable land management, the activities identified below will:

- help keep us cooler in summer
- reduce the effect of heavier rainfall and flooding from climate change
- support our native ecosystems.

#### Goals

- protect existing ngahere
- increase tree cover in areas of low coverage
- enhance existing open space
- enhance community understanding of the role of trees in sequestering carbon.

#### Current activities, actions, programmes and plans:

- Waitākere Ranges Heritage Area Monitoring Report
- <u>Waitākere Ranges Strategic Weed Management Plan</u>
- Big Blue Waitākere: Coastal and Marine Information Report
- Pest Free Waitākere Ranges Alliance
- EcoMatters Environment Trust

#### Opportunities and benefits

#### These actions will have much broader positive impacts:

- Carbon sequestration
- More shelter and sunshade provided
- Less overheating
- Biodiversity increased
- Air quality improved
- Local sources of food

- Prevents erosion and improves water quality
- Improved health and wellbeing
- Increased property values
- Reduced flood risk
- Sustains and enhances mauri
- Increased resilience

Climate actions all add up. Actions we take as individuals, families, communities and businesses all contibute towards our collective climate goals. The actions each of us takes depends on our individual circumstances, including where we live, our financial situation, employment context, skills, physical ability, and time availability. Your actions may be focused on other action areas within this plan, as not all of us can contribute to all action areas. The following table outlines actions you can take to contribute to the Taiao māori – Natural environment priority:

#### What you can do

- ☐ Plant trees and plants to support birds, bees, and native wildlife in your garden
- ☐ Retain existing trees on your property
- ☐ Control pest plants and animals on your property
- ☐ Join a local restoration group or look out for restoration events in your community
- ☐ Seek funding for your restoration project through:
  - ☐ Local Board Community Grants
  - ☐ Regional Environment and Natural Heritage Fund



Figure 4 - Kauri Dieback protection measures

#### Taiao māori - Natural environment actions

Goal	Action	Who	Timing	Demonstrating progress
Protect existing ngahere	Continue to fund and support community conservation groups through the Pest Free Waitākere Ranges Alliance to protect and restore the local ngahere	Waitākere Ranges Local Board Environmental Services	Ongoing	Funded conservation activity
	Continue to support measures to minimise the spread of kauri dieback disease, including bush track upgrades, hygiene procedures and training for volunteers and contractors, messages around respecting temporary and permanent track closures, and support for installing and using hygiene stations	Environmental Services Parks and Community Facilities Waitākere Ranges Local Board	Ongoing	Funded kauri dieback measures
	Advocate for the adoption of regional or national mechanisms which introduce greater protection for trees on private land	Waitākere Ranges Local Board	Year 2	Evidence of advocacy (submissions, emails, letters)
	Publicise Auckland Council's responsible pet ownership collateral to ensure people understand the impact of pets on the natural environment and how to reduce impacts through responsible behaviours	Waitākere Ranges Local Board Environmental Services Parks and Community Facilities Connected Communities	Year 2	Shared responsible pet ownership collateral
Increase tree cover in areas of low coverage	Join the Urban Ngahere Programme to better understand levels of tree cover in the urban areas of the board area	Waitākere Ranges Local Board	Year1	Investment in Urban Ngahere Programme and LiDAR analysis of tree coverage in urban areas of the board
	Develop and deliver a programme of funded tree plantings to increase tree coverage in areas of low cover	Waitākere Ranges Local Board Parks and Community Facilities	Years 2-4	Completed tree planting programme with funding allocated

	Offer grants, incentives and support to encourage tree planting on residential properties, particularly in the Waitākere Ranges Foothills surrounding the Regional Park, and provide information on what to plant where	Waitākere Ranges Local Board Environmental Services	Ongoing	Evidence of grants, incentives, support provided
	Advocate for national and regional funding (e.g. Natural Environment Targeted Rate) to enable more tree planting	Waitākere Ranges Local Board	Ongoing	Evidence of advocacy
	Offer grants, incentives and support to encourage low carbon initiatives in schools, such as tree planting in school grounds	Waitākere Ranges Local Board Environmental Services	Ongoing	Evidence of support
Enhance community understanding of the role of trees in climate change mitigation	Use planting days and weeding bees as an educational opportunity for local residents and schools to learn about the climate issues we face and available solutions	Waitākere Ranges Local Board Environmental Services Parks and Community Facilities Community Groups	Ongoing	No. of planting and weeding days with a climate education component

#### Delivering on the actions and monitoring progress

The key internal Auckland Council departments involved in delivering these actions with the Local Board are Environmental Services, and Parks and Community Facilities.

Regular progress updates, setting out progress on this priority and key actions will be prepared. The metrics set out below will also be used to measure progress against the Natural Environment outcome area of this plan. Refer to Section 10 – Monitoring Framework for more information.

- Retention of % canopy cover in public open space
- Increase in % of canopy cover in areas of low coverage
- Number of trees planted
- Number of community weeding bees.

### 8.2 Taiao hanga - Built environment

Ehara tāku toa i te toa takitahi, engari he toa takitini My strength is not as an individual, but as a collective

The built environment: Te Tāruke-ā-Tāwhiri defines the built environment as including 'the buildings where we live, work and learn, the infrastructure systems that enable the region to function, and the urban spaces that shape our city.' The overarching goal for Taiao hanga - Built Environment in Te Tāruke-ā-Tāwhiri is to achieve a low carbon, resilient built environment that promotes healthy, low impact lifestyles. Our buildings are responsible for significant climate-changing pollution. Emissions from the construction sector have leaped 66% in a decade. Constructing and renovating New Zealand buildings now produces climate-changing pollution equivalent to the emissions from one million cars on the road every year<sup>5</sup>.

In addition to buildings, the built environment also includes the urban spaces that shape our city and the spaces between buildings. Significant carbon reduction can occur through quality urban planning which considers access to sustainable transport and amenities which reduce the need to travel. The 15 minute city model ensures access to services and amenities within a 15 minute walk.

Local opportunities: Large-scale development has been enabled through the Auckland Unitary Plan and National Policy Statement on Urban Development, meaning there is either the potential to add significant carbon to the atmosphere, or to reduce carbon through careful planning, design and action. The board will continue to work with developers and organisations such as Kāinga Ora, Eke Panuku, Auckland Council, Watercare, Auckland Transport, Waka Kotahi NZ Transport Agency, KiwiRail and Transpower to support carbon reduction actions.

Te Kawerau Iwi Tiaki Trust have recently received funding for a feasibility study report, concept design and planning to develop a marae and papakāinga in Te Henga. This provides an opportunity for iwi to showcase kaitiakitanga through a regenerative innovative design.

EcoMatters Environment Trust deliver the Healthy Homes on a Budget workshops which provide the Waitākere Ranges community with information and advice on waste minimisation, water saving, energy efficiency and sustainable living. This, and other programmes focusing on healthy homes, particularly rental homes, helps to reduce environmental impacts and minimise health risks, enabling people to keep their homes healthy, comfortable and dry.

Greenhouse gas emissions from local council facilities: Auckland Council has targets in the Long-Term Plan to halve operational greenhouse gas emissions by 2030. Local facilities including community facilities and local parks contribute almost half of Auckland Council's operational emissions. This is mostly from the combustion of natural gas for heating aquatic centres and emissions related to electricity consumption.

Regionally funded programmes to reduce greenhouse gas emissions include the Aquatic Centre Boiler Phaseout, Building Management system upgrades (includes Lopdell House), Gigawatt (investment in solar photovoltaics) and the Sustainable Asset Policy which requires green star

<sup>&</sup>lt;sup>5</sup> <u>https://www.nzgbc.org.nz/zerocarbon</u>

ratings for major facility upgrades and decarbonisation of major existing facilities (includes Waikumete Cemetary).

As local boards have decision making authority for community facilities, libraries and parks, local boards have direct control over actions to reduce greenhouse gas emissions from these facilities. Initiatives like phasing out fossil fuels, improving energy efficiency and investing in renewable energy, typically reduce the operating costs of local facilities. Under the governance framework review, operational savings will be available to the local board to re-invest in services.

Measuring carbon reduction: The Ministry of Business, Innovation and Employment Building for Climate Change programme will set targets around energy use and carbon emissions. To meet the goals, changes will be made to current building laws; both the Building Act and the Building Code. The greatest carbon reductions will be seen when Life Cycle Assessment and carbon reduction is a requirement of the Building Code. Therefore, the Local Board will advocate for changes to the Building Code as soon as possible.

Ahead of Life Cycle Assessment and carbon reduction being a requirement of the building code, green building frameworks can be used to helps us design and build better. The most commonly used green building frameworks are the IS Rating Schemes by the Infrastructure Sustainability Council and those managed by the New Zealand Green Building Council; the most commonly used being Greenstar (for commercial / community buildings) and Homestar (for homes) and more recently Greenstar Communities (for urban scale developments).

#### Goals

- Reduce carbon emissions from community facilities by 50% by 2030
- All new buildings operate at net zero carbon by 2030 and all existing buildings operate at net zero carbon by 2050<sup>6</sup>
- Reduce waste generation through community facility operation and renewals
- Achieve greater water efficiency
- Support more transit orientated development

#### Current activities, actions, programmes and plans

National frameworks:

- MBIE Building for Climate Change Programme
- A Zero Carbon Road Map for Aotearoa's Buildings
- NZGBC Zero Carbon Certification
- Infrastructure Sustainability Council's Rating Schemes
- Place Based Approaches to Net Zero

<sup>&</sup>lt;sup>6</sup> World Green Building Council global project goal

#### Residential:

- Warmer Kiwi Homes Grants
- Healthy Homes Standards
- <u>Kainga Ora Retrofit Programme</u>
- Free Water Checks
- <u>Create a Healthy, Energy Efficent Home</u>

#### Opportunities and benefits

These actions will have much broader positive effects including:

- lower power, water and waste bills
- warmer, drier, healthier homes
- healthier more productive work environments
- cleaner air
- buildings durable and adaptable enough to meet the needs of future generations of occupiers
- reuse of construction materials and a circular economy for construction materials
- employment opportunities for a skilled sustainable construction sector.

Climate actions all add up. Actions we take as individuals, families, communities and businesses all contibute towards our collective climate goals. The actions each of us takes depends on our individual circumstances, including where we live, our financial situation, employment context, skills, physical ability, and time availability. Your actions may be focused on other action areas within this plan, as not all of us can contribute to all action areas. The following table outlines actions you can take to contribute to the Taiao hanga – Built environment priority

What	you can do at home
	Complete a Life Cycle Assessment to understand the carbon footprint of your development and take steps to reduce embodied and operational carbon when building new or renovating.
	Warmer Kiwi Homes Grants. Homeowners can access funding for up to 90 per cent of the cost of insulation and energy efficient home heating. See <a href="mailto:eeea.govt.nz/our-work/programmes-and-funding/efficient-homes/">eeea.govt.nz/our-work/programmes-and-funding/efficient-homes/</a>
	Borrow a HEAT Kit (Home Energy Audit Toolkit) from an Auckland Library to check your home insulation and find out how to save on your power bill
	Do an online HomeFit assessment to check how easily a home can be kept warm, dry and safe. See <a href="https://www.nzgbc.org.nz/homefit">https://www.nzgbc.org.nz/homefit</a>
	Talk to Auckland Council's Home Energy Advisor to get advice on the right materials and strategies to create a warmer, drier and more sustainable home. Call 09 3010101
	Building or buying new? Look for Homestar certification. See <a href="https://www.nzgbc.org.nz/">https://www.nzgbc.org.nz/</a>
What	you can do at work
	Office space. Assess the energy efficiency of your business with NabersNZ. See <a href="https://www.nzgbc.org.nz/">https://www.nzgbc.org.nz/</a>
	Need energy efficiency expertise? For programmes and funding, see <a href="https://www.eeca.govt.nz/our-work/programmes-and-funding/productive-and-low-emissions-business/">https://www.eeca.govt.nz/our-work/programmes-and-funding/productive-and-low-emissions-business/</a>
	New space? Look for NabersNZ or Greenstar certifications. See <a href="https://www.nzgbc.org.nz/">https://www.nzgbc.org.nz/</a>

### Taiao hanga - Built environment: Actions

Goal	Action	Who	Timing	Demonstrating progress
Reduce carbon emissions from community	Assess utilisation of community facilities. For any underutilised facilities, assess required upgrades to make buildings fit for purpose, or consider divestment	Parks and Community Facilities	Year 2	Completed assessment report
facilities by 50% by 2030	Ensure the planned and regionally funded programme to upgrade building management systems that control heating, ventilation, cooling and other mechanical systems within Lopdell House goes ahead	Parks and Community Facilities	Year 5	Project completion by 2027
	<ul> <li>Investigate installing solar on facilities with significant solar potential, including:         <ul> <li>Titirangi War Memorial Library and Hall</li> <li>Glen Eden Library</li> <li>Glen Eden Recreation Centre</li> <li>Lopdell House and Te Uru Waitākere Contemporary Gallery</li> </ul> </li> <li>Ceramco Park Recreation Centre</li> </ul>	Parks and Community Facilities	Year 1	Feasibility Assessment completed by end 2023
	Require that the local board's work programme prioritises projects that decarbonise council-owned facilities. In particular, advocate for the use of alternative fuels for cremations at Waikumete Cemetery	Waitākere Ranges Local Board Parks and Community Facilities	Ongoing	Local Board work programme
	Request that officers assess replacing gas water heating at the Craw Homestead and Keddle House with solar electric heating	Waitākere Ranges Local Board Parks and Community Facilities	Year 2	Completed assessment
	Request officers assess the feasibility of upgrading lighting, heating, water heating and insulation in Waitākere Ranges facilities. Where cost effective, these upgrades are to be prioritised within the Customer and Community Facilities work programme.	Waitākere Ranges Local Board Parks and Community Facilities	Year 2	Completed assessment
	Target greenstar greenhouse gas	<mark>Waitākere</mark>	Ongoing	Number and

	emissions and life cycle impacts credit for any new community facilities under local board decision making authority	Ranges Local Board Parks and Community Facilities		address of projects targeting Greenstar credits.
All new buildings operate at net zero carbon by 2030 and all existing buildings operate at net zero carbon by 2050	Advocate to Ministry of Business, Innovation and Employment for changes to the building code to require life cycle assessment as soon as possible	Waitākere Ranges Local Board	Year 2	Evidence of advocacy (submission, letter, email)
	Advocate for the reduction of embodied and operational carbon in major infrastructure projects, renovations and new developments that the board is consulted on and for low carbon builds to be included in the Waitākere Ranges Foothills Design Guide	Waitākere Ranges Local Board	Ongoing	Number and address of projects where carbon reduction was advocated for.
	Support programmes focused on healthy homes, particularly rental homes, to reduce energy costs and emissions, and improve health outcomes	Waitākere Ranges Local Board Environmental Services	Year 2	Evidence of support
Divert a minimum of 75% of construction and demolition waste generated through Community	Ensure waste minimisation targets are included in contracts for community facility renewals:  • For renewals involving capital works and generating construction and demolition waste – 75% diversion rate.  • For operational waste minimisation – 40% waste reduction by 2040.	Parks and Community Facilities	Year 2	Number and % of renewal projects containing stated targets.
Facilities work programme from landfill	Require all local facilities to have recycling and food waste collection services	Waitākere Ranges Local Board Parks and Community Facilities	Year 2	Evidence of contracted recycling and food waste collection services at all facilities where Local Board has decision making authority
Achieve greater water efficiency	Continue to support household water efficiency and increased water storage through the provision of	Waitākere Ranges Local Board	Ongoing	Funded community activity

	educational programmes	Watercare		
	Assess the feasibility of water efficiency upgrades in parks and community facilities. This includes upgrading irrigation controls, irrigation systems, installing flow restrictors and low-flow faucets and shower-heads. Prioritise these upgrades within the Customer and Community Facilities work programme.	Parks and Community Facilities	Ongoing	Completed assessment
	Assess the feasibility of installing rainwater harvesting on council owned buildings within Waitākere Ranges and prioritise these upgrades within the Customer and Community Facilities work programme.	Parks and Community Facilities	Year 2	Completed feasibility
	Assess the feasibility of installing bores at the following sportsfields where water use is high:  - Parrs Park (24 million litres in FY22)  - Harold Moody Reserve Duck Park (6 million litres in FY22).  Where feasible, prioritise investment within the Customer and Community Facilities work programme.	Parks and Community Facilities	Year 2	Completed feasilibity
Support more transit orientated development	Advocate for policies which support transit-orientated development and a more compact urban form.	Waitākere Ranges Local Board	Ongoing	Evidence of advocacy (submissions, emails, letters)
	Support quality proposals for new medium and high-density development in the board area and engage with local residents to explain the rationale for these developments	Waitākere Ranges Local Board	Ongoing	Evidence of support (submissions, emails, letters)
	Engage with residents on unitary and other plan changes intended to support modal shift and work with communities to support them to understand and adjust to these changes	Waitākere Ranges Local Board Auckland Council	Ongoing	Evidence of engagement

### Delivering on the actions and monitoring progress

The key internal Auckland Council departments involved in delivering these actions with the Local Board are Parks and Community Facilities, Chief Sustainability Office, Regulatory Services and Waste Solutions.

Regular updates setting out progress on this priority and key actions will be prepared. The metrics set out below will also be used to measure progress against the Built Environment outcome area of this plan. Refer to Section 10 - Monitoring.

- % reduction in community facilities carbon emissions
- Number of zero carbon developments completed
- Number of community facility renewals projects meeting construction waste diversion targets.



Figure 5 - Opening of the Rangatū playground in the new Penihana subdivision in Swanson

## 8.3 Ikiiki - Transport

The ultimate goal of the Ikiiki (Transport) priority within Te Tāruke-ā- Tāwhiri: Auckland's Climate Plan is 'a low carbon, safe transport system that delivers social, economic and health benefits for all'.

Transport accounts for nearly half (44 per cent) of Auckland's greenhouse gas emissions. People living in Waitākere Ranges usually get to work by private vehicle (62 per cent) or company vehicle (12.6 per cent)<sup>7</sup>.

There are strong links between the built environment and transport in planning for low carbon communities. Waitākere Ranges contains a network of peri-urban centres in the east of the board area including Laingholm, Titirangi, Glen Eden, Oratia and Swanson, through to the more isolated coastal settlements of Te Henga (Bethells), Anawhata, Piha, Karekare, Whatipu, Huia and Little Huia, Cornwallis and Parau. The transport challenges for the coastal settlements differ greatly from the more urban centres, and require different approaches to encourage low carbon modes of transport. Some of the challenges to low carbon transport in the board area include:

- Only part of the area being served by public transport, with the Western Line providing the only Rapid Transit Network. Stations are located at Glen Eden, Sunnyvale, Henderson, Sturges Road, Ranui and Swanson (some stations are in the neighbouring Henderson-Massey Local Board)
- Limited Park and Ride Capacity at Glen Eden, Sunnyvale and Swanson
- The isolated location of west coast communities relative to train stations
- Cycling infrastructure is limited. The local centres of Glen Eden, Titirangi and Swanson are not connected to the wider cycling network
- Public safety concerns for takeup of active transport options
- Visitor management to remote West Coast beaches; no public transport and constrained parking.

Major infrastructure investment is identified in the Regional Land Transport Plan 2021-2031 (RLTP) to improve Auckland's transport network to accommodate growth, increase travel choice, provide better access and connectivity, improve the resilience and sustainability of the transport system and significantly reduce the greenhouse gas emissions it generates. Whilst the projects identified within the RLTP will improve transport throughout wider Auckland, there are no projects specifically identified that focus on transport within the Waitākere Ranges local board area.

The RLTP also includes a \$200 million local board initiatives fund to be split between Auckland's 21 local boards. These provide for an ongoing programme of smaller-scale local transport improvements. Each local board decides on its own investment initiatives.

Equitable access to sustainable travel options is a key issue. Auckland's current car dependent transport systems mean that many Aucklanders who cannot drive or afford to own a private vehicle have limited mobility. More active transport modes like walking and cycling also aren't workable for

<sup>&</sup>lt;sup>7</sup> https://www.stats.govt.nz/tools/2018-census-place-summaries/waitakere-ranges-local-board-area#transport

everyone. Providing convenient, frequent and affordable public transport services will help address these issues. Supporting the transition to affordable low emission vehicles is another important part of the transition to a zero-carbon transport system. Provision for electric vehicle charging in new developments will also be important.

#### Goals

- Improve local infrastructure for active and low carbon travel
- Support community action on sustainable travel
- Advocate for and champion low carbon transport connections within Waitākere Ranges and to wider Auckland
- Improve ability to work from home through enhanced internet access and speed

### Current activities, actions, programmes and plans

- Auckland Regional Land Transport Plan 2021-2031
- Waitākere Ranges Greenways Plan
- <u>Auckland's Low Emission Bus Pathway</u>
- Travelwise Programme for Schools
- Walking school bus
- Bike safe training
- Travelwise Choices Programme for Organisations
- Transport Emissions Reduction Pathway

### Opportunities and benefits

The actions below will have much broader positive effects including:

- Improving air quality
- Improving public health
- Creating more car-free public spaces to enjoy
- Making cycling and active commuting safer and making us healthier
- Making it cheaper and quicker to get around

Climate actions all add up. Actions we take as individuals, families, communities and businesses all contibute towards our collective climate goals. The actions each of us takes depends on our individual circumstances, including where we live, our financial situation, employment context, skills, physical ability, and time availability. Your actions may be focused on other action areas within this plan, as not all of us can contribute to all action areas. The following table outlines actions you can consider taking to contribute to the Ikiiki – Transport priority:

Wha	it you can do at work
	Sign your workplace up to the Auckland Transport Travelwise Choices programme
	Join Love to Ride, the Aotearoa Bike Challenge
	Join the Walk to Work Challenge
	Choose an electric vehicle
	Access personalised journey planning, cycle and public transport promotions, events and resources at <a href="www.at.govt.nz/choices">www.at.govt.nz/choices</a>
Wha	t you can do at home and in the community
	Walk or cycle more - try out local cycle and walkways
	Join a local bike group like Bike Glen Eden
	Plan your bus or train trip at at.govt.nz
	Find someone to share a ride with at smarttravel.org.nz
	Set up a flexi workspace so you can work from home
	Have a staycation or offset carbon emissions if you fly
	Seek funding from the AT Community Bike Fund: <a href="https://at.govt.nz/cycling-walking/at-community-bike-fund/">https://at.govt.nz/cycling-walking/at-community-bike-fund/</a>



Figure 6 – Glen Eden Train Station

# Ikiiki - Transport actions

Goal	Action	Who	Timing	Demonstrating progress
Improve local infrastructure for active and low carbon travel	Champion opportunities for improved active travel within the Waitākere Greenways Plan, such as the cycleway from Henderson to New Lynn	Waitākere Ranges Local Board	Year 1	Prioritised and funded projects from Greenways Plan
	Identify the need for secure cycle and scooter parking at key transport hubs	Auckland Transport Waitākere Ranges Local Board	Year 1	Completed assessment
	Support developments incorporating bike and scooter parking, and e-vehicle charging and rapid transit bus stops, particularly in high density residential and town centre regeneration projects	Waitākere Ranges Local Board Auckland Council	Ongoing	List of developments supported
	Advocate for more electric vehicle charging carparks in the Waitākere Ranges Local Board area and adjacent areas particularly in Glen Eden and Henderson. Work with Henderson Massey Local Board to investigate use of the Falls Carpark site in Henderson.	Waitākere Ranges Local Board Auckland Transport Eke Panuku Parks and Community Facilities	Year 1	Evidence of advocacy with Auckland Transport, Eke Panuku and other site owners
Support community action on sustainable transport	Hold a local challenge to reduce single person car trips by promoting alternatives	Waitākere Ranges Local Board Climate Action Activator Auckland Transport	Ongoing	Holding and showcasing challenge
	Support targeted programmes which encourage mode shift for journeys, such as bike to sport programmes, Travelwise or personal journey planning	Waitākere Ranges Local Board Auckland Transport	Ongoing	Funded projects, increase in number of schools and businesses participating in such programmes
	Showcase electric vehicles at existing car focused events	Climate Action Activator	Year 2	Completed showcase event

	such as Wheels out West and the Hot Rod Clubs that meet at Swanson RSA on Saturdays	Connected Communities Community Groups		and social media sharing of event
	Promote car free days and carpooling to school and sports training and events (e.g. Parrs Park and Harold Moody Park are near train stations).	Climate Action Activator Auckland Transport Waitākere Ranges Local Board	Ongoing	Promotion through social media, support for working from home or working locally in shared office spaces
	Update the Waitākere Ranges Local Grant outcomes and funding priorities to require applicants to encourage low carbon transport options for events	Waitākere Ranges Local Board	Year 2	Updated grants policy
	Support local active transport initiatives such as low traffic neighbourhoods, tactical urbanism and street closures (such a Streets for People)	Waitākere Ranges Local Board Auckland Transport Climate Action Activator	Ongoing	Evidence of support
	Promote and support the use of community decarbonisation funds to test innovative community led low carbon transport projects	Climate Action Activator Waitākere Ranges Local Board	Ongoing	Evidence of promotion and support
Advocate for and champion low carbon public transport connections within Waitākere Ranges and to	Advocate to Auckland Transport for a fair share of transport and public transport investment in the next Regional Land Transport Plan and upcoming Regional Public Transport Plan	Waitākere Ranges Local Board	Ongoing	Evidence of advocacy action, such as letters, meetings
wider Auckland	Advocate for faster electrification of buses	Waitākere Ranges Local Board	Ongoing	
	Work with Auckland Transport to secure better bus services to the western line train stations including investigating feasiblity of mini-bus services to and from coastal communities and	Waitākere Ranges Local Board Auckland Transport	Year1	

	trialling an electric on- demand rideshare service in Glen Eden			
	Support and champion policy enabling low carbon travel	Waitākere Ranges Local Board	Ongoing	
Improve ability to work from home through enhanced internet access and speed	Work with providers to explore potential to:  - Improve wireless internet in Karekare - Improve wireless network capacity at Piha - Fund fibre rollout at Cornwallis.	Waitākere Ranges Local Board Community Groups Telcos and Chorus	Year 2	Infrastructure installed. Funding leveraged.

### Delivering on the actions and monitoring progress

The key internal Auckland Council departments involved in delivering these actions with the Local Board are Transport Strategy, Sustainability Initiatives and Chief Sustainability Office. Auckland Transport will deliver most of the actions outlined above.

Regular updates setting out progress on this priority and key actions will be prepared. The metrics set out below will also be used to measure progress against the Transport outcome area of this plan. Refer to Section 10 – Monitoring Framework for more information.

- % of people getting to work by transport mode
- Number of schools and businesses participating in mode shift programmes such as Travelwise.

# 8.4 Ōhanga - Economy

He aha te kai a te Rangatira? He kōrero, he kōrero What is the food of the leader? It is knowledge, it is communication

Regnenerative local economy: Our economy can currently be described as predominantly linear; where we take materials from the earth, make them into products, and discard them as waste. This drives climate change, biodiversity loss, waste production and pollution. A circular economy offers an alternative, whereby resources are never abandoned to become waste or pollution. The growing network of Community Recycling Centres in Tāmaki Makaurau contribute towards a more circular economy, providing spaces where residents can drop off unwanted items and materials for reuse and recycling. The Waitākere Community Recycling Centre, or the Tipping Point, is located within the Waitākere Refuse and Recycling Transfer Station in Henderson and is operated by the McLaren Park Henderson South Community Trust. The site will be upgraded over the next two years into a Resource Recovery park to increase the range and quantity of materials diverted from landfill, including more space for the Tipping Point. MPHS Trust also provides community education and awareness about waste management in places where dumping and waste disposal is an issue. Residents can also book inorganics collections through the Auckland Council website.

There are also organisations within the board area working to create a circular economy. The ReCreators provide upcycling workshops and after-school programmes in collaboration with library, community centres and schools through the Glen Eden Activation Programme. Prospect School in Glen Eden deliver the West Tech Project where tamariki learn to repair Chromebooks and laptops for use within whanau that don't have access to digital devices. As well as important upcycling skills, rangatahi learn about social enterprise.

The Western Initiative was established in 2019 and is part of the Community and Social Innovation department of Auckland Council. The purpose of the Western Initiative is to demonstrate innovative economic development initiatives that are just, inclusive, circular and regenerative across the west Auckland sub-region, including the Waitākere Ranges, Whau and Henderson-Massey Local Boards. The remit is to focus on population groups most at risk of entrenched, poor economic outcomes. Its activities are delivered through partnerships with colleagues across the Auckland Council family, central government, NGOs, community groups, education providers and businesses.

Measuring carbon reduction: There are over 5,000 businesses based in Waitākere Ranges<sup>8</sup>, with the largest number of local businesses in construction, hiring and real estate services and professional, science and technical services. These businesses provide over 9,000 jobs with the highest areas of employment within the construction, health care and social assistance and education and training sectors9.

There is a significant opportunity to measure and reduce the carbon emissions created by these local businesses. There are a range of tools available to help businesses measure their carbon emissions and create an action plan for reduction. The appropriateness of each tool will depend on the sector and size of each business. Carbon certification and offset providers that are generally

<sup>8</sup> https://ecoprofile.infometrics.co.nz/Waitakere%20Ranges/Businesses

<sup>9</sup> https://ecoprofile.infometrics.co.nz/Waitakere%20Ranges/Employment

used by larger businesses include Toitu, Ekos, CarbonClick and COGO. FutureFit in business, by Auckland Council, is a comprehensive staff engagement programme that equips businesses with a suite of resources to deliver on corporate sustainability objectives, and support staff to take climate action. The Sustainable Business Network also has a Climate Action Toolbox and emissions calculator for businesses that is available online free of charge.

Disruptions such as climate change and the global pandemic have highlighted vulnerabilities in our regional and global economy. These disruptions have demonstrated the need for a more resilient economy that is local, circular and regenerative. Planning to respond to the risks created by climate change is an essential part of continuity planning and risk management. Auckland Council, Tātaki Auckland Unlimited and EECA have many existing resources and programmes which can support our businesses.

### Goals

- By 2025 local businesses have:
  - o measured their carbon emissions and reduced them by 25 per cent
  - o set targets to halve their footprints by 2030 and reach carbon zero by 2050 and
  - o identified and planned for climate risks.
- Creation of a circular economy by minimising waste and maximising recovery of materials
- Businesses in Waitākere Ranges have risk management and continuity plans in place.

### Current activities, actions, programmes and plans

- FutureFit in Business
- Sustainable Business Network Climate Action Toolbox
- EECA Energy Efficiency Technical and Funding Support
- <u>Climate Leaders Coalition</u>
- McLaren Park Henderson South Community Trust
- <u>Waitākere Community Recycling Centre</u>
- The Western Initaitive
- The ReCreators
- Fair Food
- Work Ready Business Continuity Planning
- Hazard Viewer
- Mandatory Climate Related Financial Disclosure

### Opportunities and benefits

The actions below will have much broader positive effects including:

- Increased profitability
- Improved efficiency
- Greater levels of innovation
- Greater access to capital
- Lower operating costs
- Better air quality

- Higher sales
- More productive workforce
- Better work-life balance
- Less risk for businesses
- Business better prepared for emergencies and climate impacts

Climate actions all add up. Actions we take as individuals, families, communities and businesses all contibute towards our collective climate goals. The actions each of us takes depends on our individual circumstances, including where we live, our financial situation, employment context, skills, physical ability, and time availability. Your actions may be focused on other action areas within this plan, as not all of us can contribute to all action areas. The following table outlines actions you can consider taking to contribute to the Ōhanga – Economy priority:

What you can do	at work
	nge will affect every aspect of our society and economy. You can make a y asking about, and planning for, climate change in your workplace.
	or change. Here are some questions to ask your employer or any businesses rchase products from:
□ Have you	measured your carbon emissions as a business?
□ Do you ha	ave a target to reduce your carbon emissions?
	you doing to support government policies that limit carbon pollution e economy and cut emissions in your sector?
·	r business or trade association have a climate programme or policy in line agenda and values?
□ How else green tec	is your company engaged in fighting climate change? (e.g. innovation in h)
☐ How does	s your company empower employees to fight climate change?
□ Have we continuit	dentified climate change risks for the business and created a business y plan?

# Ōhanga -Economy actions

Goal	Action	Who	Timing	Demonstrating progress
Business decarbonisation and business resilience	Host a programme for local businesses in partnership with the Sustainable Business Network, Glen Eden Business Association and local businesses to support local businesses in:  understanding climate change preparing to measure, reduce, certify and offset emissions planning for climate risk and a just transition Share information about businesses participating to encourage buying local and supporting buisnesses that are working to decarbonise	Climate Action Activator Waitākere Ranges Local Board Sustainability Initiatives	Year 1	No. of businesses involved in programme and measuring/reducing carbon and developing risk management and continuity plans
	Work with Auckland Emergency Management and local businesses to develop risk management and continuity plans in response to climate change and extreme weather events	Auckland Emergency Management Climate Action Activator Waitākere Ranges Local Board	Year 2 and beyond	
Regenerative, Circular economy	Support initiatives working to create a regenerative, circular economy, such as The Western Initaitve, West Tech Project, The ReCreators, Fair Food	Climate Action Activator Waitākere Ranges Local Board Customer and Community Services Waste Solutions Sustainability Initiatives	Ongoing	Evidence of support provided to such groups
	Support the upgrade of the Waitākere Resource Recovery Park and Community Recycling Centre and the activities of McLaren Park Henderson South Community Trust as it expands its operations and reach into the community.	Waste Solutions Waitākere Ranges Local Board	Year 2	Upgrade completed

### Delivering on the actions and monitoring progress

The key internal Auckland Council departments involved in delivering these actions with the Local Board are Waste Solutions, Auckland Emergency Management and Environmental Services. Tātaki Auckland Unlimited provide regional economic programmes that the board can access to support their local communities.

Regular progress updates, setting out progress on this priority and key actions will be prepared. The metrics set out below will be used to measure progress against the Economy outcome area of this plan. Refer to Section 10 – Monitoring Framework for more information.

- Number of businesses in the board area that have measured their carbon footprints and set reduction targets
- Number of businesses in the board area that have developed business continuity plans.

## 8.5 Ngā hapori me te tahatai - Community and coast

He waka eke noa We are all in this together



Figure 7 - Whatipu

The Waitākere Ranges Local Board area encompasses approximately 58km of coastline, extending from Raetahinga Point (north of Te Henga Bethells) to the west coast to the east of South Titirangi, French Bay and Wood Bay within the Manukau Harbour. The area is intrinsically linked to the coastal and marine environment, with its diverse habitats, plants, birds, marine mammals and fish. Auckland's west coast faces the exposed Tasman Sea and is dominated by black sand beaches and jagged rocky shores. The sheltered northern coast of the Manukau Harbour features a combination of muddy sand flats, boulder beaches, large shore platforms, pockets of rocky coast and extensive mangrove areas. Some of the greatest threats to the diversity and resilience of marine and coastal habitats are ocean acidification and sea level rise associated with climate change.

Auckland Council has identified coastal and major waterway sites within the Waitākere Ranges Local Board area that are vulnerable to coastal inundation (flooding). Sea level rise resulting from climate change increases the risk of coastal inundation. Residents can see a coastal inundation map, showing which places are at risk, on the Auckland Hazard Viewer<sup>10</sup>. Sea level rise of up to 1 to 2

<sup>&</sup>lt;sup>10</sup> https://www.arcgis.com/apps/MapSeries/index.html?appid=81aa3de13b114be9b529018ee3c649c8

metres<sup>11</sup> is predicted over the next 100 years based on the projections by the Intergovernmental Panel on Climate Change. The council is developing shoreline adaptation plans to address these impacts within the coastal marine area. The area is also prone to localised flooding and landslip events from heavy rainfall, which can put pressure on roads and lifeline utilities, damage homes, and isolate residents.

A number of communities are undertaking community resilience, response planning exercises to prepare for emergency situations cased by natural disasters which will be exacerbated as a result of climate change (Te Henga, Piha, Karekare, Henderson Valley, Laingholm). Resilience planning can cover the 4 'R's of emergency planning, which includes being prepared before an emergency, knowing what to do during an emergency, and planning for successful recovery. Reduction activites, that reduce the risk of events can also be covered.

Preparing for the impacts of climate change and reducing emissions requires major system changes. Community connectedness or high social capital is shown to be the key factor which enables communities to support each other and respond to natural disasters, such as major storms and floods. For this action area, programmes and policies that focus on building social capital – the relationships, connections, and community participation that occurs on the ground between individuals and groups, will also improve resilience to climate impacts. Targeted programmes to help residents understand climate risks and prepare for them will also be valuable.

Individual, rangatahi/youth and community action is vital in influencing our everyday choices and driving the changes we need. EcoMatters Environment Centre is a community climate action hub for West Auckland, there are fourteen schools and kindergartens participating in the Enviroschools programme, and libraries are fostering sustainable behaviours through hosting seedbanks and organising sustainable living events. Our formal education sector and community groups play an important role in enabling climate awareness and action.

Throughout West Auckland many community groups, organisations, individuals, businesses and government bodies are working to build thriving communities and a healthy environment. Community Waitākere is a community development organisation strengthening the links between these groups by promoting and modelling collaboration, enhancing networking and communication, developing community projects and helping foster collective visions of positive change. The Local Board funds Community Waitākere's Resource Centre to deliver capacity and capability building activities for community groups including training opportunities and networking events with West Auckland Together, Māori and Pasifika leadership groups, Hoani Waiti marae and other West Auckland Māori organisations.

As described below, and in the Natural Environment section of this plan, there is a range of existing community-led climate change activity underway in the board area. Also refer to the energy and industry section of this plan for actions regarding sustainable and resilient energy production and use.

<sup>&</sup>lt;sup>11</sup> One-metre sea-level rise is representative of the upper bound scenario to 2115. Two-metre sea-level rise is representative of potential, longer term sea-level rise (2120 to approximately 2200).

#### Goals

- Increase our communities' understanding of and capacity to respond to climate change
- Strengthen the resilience of our communities, people and places
- Reduce the risk of flooding and hazards to properties and infrastructure.

### Current activities, actions, programmes and plans

- Glen Eden Transition Town
- Community Waitākere
- Ecofest West
- Community Resilience Plan Auckland Emergency Management
- Auckland Hazard Viewer
- <u>Live Lightly</u>
- FutureFit
- Sustainable Schools
- Enviroschools and Te Aho Tū Roa
- King Tides Auckland

### Opportunities and benefits

The actions below will have much broader positive effects including:

- Understanding current and future impacts of extreme weather events and climate change
- Creating resilience in communities and business
- Reducing negative social and financial effects of climate change
- Protection of culture, taonga and sacred sites that may be affected.

Climate actions all add up. Actions we take as individuals, families, communities and businesses all contibute towards our collective climate goals. The actions each of us takes depends on our individual circumstances, including where we live, our financial situation, employment context, skills, physical ability, and time availability. Your actions may be focused on other action areas within this plan, as not all of us can contribute to all action areas. The following table outlines actions you can consider taking to contribute to the Ngā hapori me te tahatai - Community and coast priority:

What	t you can do at work
	Hold a FutureFit.nz corporate challenge
	Check the local hazards viewer
	Create a climate risk management plan and a business continuity plan
	Invest in more resilient infrastructure
What	t you can do at home
	Attend EcoFest West events to learn more about sustainable living
	Visit livelightly.nz
	Measure your carbon footprint at futurefit.nz
	Check the local hazards viewer

# Ngā hapori me te tahatai - Community and coast actions

Goal	Action	Who	Timing	Demonstrating progress
Increase our communities' understanding of and capacity to respond to climate change	Resource and support a climate activator to support and amplify community initiatives to implement the Waitākere Ranges Local Climate Action Plan, create opportunities for the community to learn about climate change and reduce their carbon footprints.  Example opportunities include:  • Using Future Fit to help people understand their climate impact and ways to reduce it  • Highlighting climate actions at events such as EcoFest West  • Working with EnviroSchools and King Tides Auckland to grow the capacity of school staff, students and teachers to reduce emissions and increase resilience  • Supporting the development of community climate action hubs, such as through schools, libraries and Community Houses  • Supporting residents to use their voice to advocate for systematic change. E.g. submission to local and central government.	Waitākere Ranges Local Board Climate Action Activator Sustainability Initiatives Connected Communities Community Groups	Year 1	Climate activator appointed, work programme confirmed
	Funding community-led activation events for local residents and schools to learn about climate issues we have and how to take action	Waitākere Ranges Local Board Climate Action Activator Sustainability Initiatives	Ongoing	Funded events
	Support a Sustainable Villages initiative to catalyse local climate action	Waitākere Ranges Local Board Climate Action Activator	Year 2	Established initiative taken up by Waitākere Ranges communities

	Promote the Waitākere Ranges Local Climate Action Plan through existing networks and platforms such as community groups and the Local Board Facebook page	Waitākere Ranges Local Board Climate Action Activator Sustainability Initiatives Connected Communities Community Groups	Ongoing	Evidence of promotion
Strengthen the resilience of our communities, people and places	Deliver disaster preparedness workshops with interested communities and neighbourhoods in the board area that support them to become more resilient to climate-induced hazards. Support communities to develop their own disaster resilience plans, and finalise the adoption of the Piha Plan.	Auckland Emergency Management Waitākere Ranges Local Board	Year 2	Completed workshops and resilience plans
	Support networks and initiatives that strengthen strong, positive and cooperative community connections which help in a response to climate impacts (such as Community Waitākere)	Waitākere Ranges Local Board Auckland Emergency Management Connected Communities Sustainability Initiatives	Ongoing	Evidence of support provided to such networks
	Share the Lifestyle Block resilience handbook to increase the resilience of lifestyle block owners in the board area	Waitākere Ranges Local Board Auckland Emergency Management Climate Action Activator	Year 1	Evidence of sharing and publicising handbook
Reduce the risk of flooding and hazards to properties and infrastructure	Support regional actions to inform property owners and occupiers about potential climate change hazards, particularly those within identified areas of low adaptive capacity and those impacted by the changing coastline	Waitākere Ranges Local Board Auckland Emergency Management Climate Action Activator	Year 2	Evidence of communications regarding climate change hazards

Support development of Shoreling Adaption Plans for the northern Manukau Harbour and western coast of the board from Whatipu to Te Henga / Bethells Beach that assess coastal hazards and the impacts of climate change on the coast, discussing adaptation options for the future with mana whenua, communities and asset owners	Waitākere Ranges Local Board Resilient Land and Coasts Auckland Emergency Management Climate Action Activator	2-3 Completed plan
---	---	--------------------

### Delivering on the actions and monitoring progress

The key internal Auckland Council departments involved in delivering these actions with the Local Board are Sustainability Initiatives, Auckland Emergency Management and Resilient Land and Coasts.

Regular updates, setting out progress on this priority and key actions will be prepared. The number of schools engaged in Sustainability Education programmes will also be monitored over time. Refer Section 10 – Monitoring Framework for more information.

## 8.6 Ngā kai - Food

Nau te rourou, naku te rourou, ka ora te manuhiri With your food basket and my food basket, together we will feed the people

Our kai / food is central to life, the health of our taiao / environment, our bodies, our cultural traditions and our resilience. In Tāmaki Makaurau, food and non-alcoholic beverages make up 26% of Aucklanders' carbon emissions, second only to transport. To reduce these emissions, we need to make more sustainable choices around the foods that we consume. By creating a more sustainable and regenerative food system, we can reduce the emissions we create through food production, distribution, processing and disposal.

Local networks : The Waitākere Ranges local board area has a well established, dedicated network of individuals and organisation working to create a local, sustainable food future for the area.

Kai West is a collective made up of people working on community-based initiatives that focus on the local food system. The collective is made up of West Auckland Enterprise Skills and Training (WEST), MPHS, Community Waitākere, Massey Matters, Healthy Families Waitākere, Eke Panuku Development Auckland, Auckland Council Waste Solutions, Garden to Table and EcoMatters. The shared vision is a strong local food system supported by community partnerships that increase access to local, affordable, fresh food and supports the health of the community.

In July 2021, the Future of Food for West Auckland event was held to bring together a diverse range of people to share their experiences and perspectives to co-create a pathway for West Auckland's food future, in a way that builds connection, commitment and community spirit, so that all life within our living environment will be nourished. The discussion at the event was collated and summarised under key themes and suggested actions from that event have been used to inform this action plan. Kai West Collective is now working with those who attended the event to turn the suggestions into reality.

In 2021, in response to the Covid 19 panedmic, Healthy Families Waitākere partnered with Hoani Waititi Marae and Community Waitākere and were successful in securing a Food Secure Communities Grant from the Ministry of Social Development (MSD). The overarching goal is to support the localisation and creation of a food ecosystem which leverages ancestral practices to inform community led solutions and enables whanau and community wellbeing.

Sustainable food choices: A key action for the local board will be showcasing sustainable food choices at events and through communications, as well as supporting community initiatives which encourage and enable people to make these choices, such as cooking classes focused on plantbased meals. One of the most effective ways of reducing our carbon emissions from food is shifting to a plant rich diet.

Eating local and growing your own food: Eating food that is grown and consumed in season and locally helps to avoids the use of energy-intensive hothouse growing and freight. Supporting community gardens and enabling people to grow their own food can contribute to this goal.

Glen Eden Pātaka Free Pantry Group is part of Auckland's Pātaka Kai Open Street Pantries – a grassroots, crowdsourced solution to immediate and local need, and a Glen Eden Residents Association Initiative. The Pataka kai receive donations of food and other supplies from individual residents and local businesses, as well as landfill rescues. Community gardens are also located throughout Waitākere Ranges, including at Lucinda Place, Savoy Road, Bishop Stream and Owens Road and school gardens are located at many schools and kura throughout the board area. These provide a teaching opportunity, as well as access to fresh local produce for whānau.

These actions also have many other sustainability benefits, in terms of community connectedness, wellbeing, and resilience. The local board can provide space for these projects and support them to build their capacity through grants.

Reducing food waste: Encouraging 'food rescue' and reducing food wastage, at household, community and business level, helps to reduce emissions. Key actions the local board could support include working with producers and distributors to redirect unsaleable food via a network of charities, community groups, and Pātaka Kai. At a household level, key actions are only buying what you need (for example, through meal planning and using shopping lists) and eating what you buy, to avoid wasting food.

Composting and promoting our food-scraps collection: When disposing of unused food and garden waste, composting will generate less carbon emissions than sending these items to landfill. Programmes should be supported which encourage households to compost food scraps at home, or to use community compost hubs if space is not available at home. In addition to encouraging local composting, Auckland Council is also introducing a food scraps collection. The local board can support this service by spreading the word about it and helping residents in collection areas understand how to use it.

The food scraps service is not an individual benefit, rather it is a collective benefit as it benefits the whole region in helping us to reach our emissions reductions targets. Every ratepayer will help pay for the service in their rates even if it's not available in their street or if they decide not to use it where it is available in their neighbourhood. The service will be available in suburban areas, but not available to more rural or isolated communities (some parts of the Waitākere Ranges Local Board area will not have a food scraps collection). Expected emissions savings have been conservatively modelled and the modelling independently audited by Toitū. The food scraps service is expected to reduce Auckland's CO2 emissions between 18,000 to 24,000 tonnes per year, which is equivalent to taking 11,000 to 14,000 cars off the road. Two thirds of the emissions reductions will be achieved through not sending the food scraps to landfill, and one third of the emissions reductions will be achieved through the anaerobic digestion process itself enabling beneficial reuse of the food scraps resource.

### Goals

- Support and enable sustainable food choices
- Increase the ability of residents to enjoy seasonal and locally produced food with a low carbon footprint
- 100 per cent Waitākere Ranges food waste composted by 2030 including:

- o composting facilities or services at all community facilities, local food markets and schools by 2023.
- o food waste collections for all applicable homes by 2023
- business food waste collections and composting.

### Current activities, programmes and gardens

- Kai West
- Mana Motuhake o te Kai Kai sovereignty in West Auckland
- Garden to Table
- Glen Eden Pātaka Kai Free Pantry
- Perfectly Imperfect Food Rescue
- Fair Food
- Aotearoa Food Rescue
- Love Food Hate Waste
- Food Scraps Collection

### Opportunities and benefits

The actions below will have much broader positive effects including:

- Developing a vibrant and diverse sustainable food economy
- Nurturing skills and awareness that build greater self-sufficiency
- Reviving Māori food practices
- Self-determining and mana enhancing community participation in local food systems
- Building community knowledge, sharing, skills and resources

- Reducing hunger and food poverty
- Reducing the costs of living
- Improving access to healthy affordable food
- Improving health
- Improved soil health
- Reduced food waste

Climate actions all add up. Actions we take as individuals, families, communities and businesses all contibute towards our collective climate goals. The actions each of us takes depends on our individual circumstances, including where we live, our financial situation, employment context, skills, physical ability, and time availability. Your actions may be focused on other action areas within this plan, as not all of us can contribute to all action areas. The following table outlines actions you can consider taking to contribute to the Ngā kai - Food priority:

What you	What you can do at work			
	Choose organic, local, seasonal food for kitchen and catering			
	Share food and host a low carbon cooking demonstration			
	Set up a compost collection for coffee grounds and food waste			
What you	u can do at home			
	Plan meals and choose local seasonal food			
	Join a community garden and learn how to grow your own veges			
	Try a plant-based diet or introduce more meat free meals			
	Use up leftovers and reduce food waste			
	Learn to compost at a free workshop			
	Use food scaps service if available in your area			

Ngā kai - Food actions

Goal	Action	Who	Timing	Demonstrating progress
Support and enable our residents to make sustainable food	Lead by example, by choosing sustainable catering options at local board events and meetings	Waitākere Ranges Local Board	Ongoing	Evidence of leading by example
choices	Support Kai West in creating new food narratives for West Auckland focusing on an abundance of local healthy seasonal food that is available in our urban and natural environment through local food initiatives	Waitākere Ranges Local Board Climate Action Activator Sustainability Initiatives Connected Communities Community Groups	Ongoing	Evidence of support for the actions set out in Kai West's 'Future of Food for West Auckland Key Themes and Suggested Actions'
	Support Hoani Watiti Marae, Community Waitākere and Healthy Families Waitākere to implement Mana Motuhake o te Kai, the West Auckland Kai Sovereignty Plan which aims to support the localisation and creation of a kai ecosystem, leveraging ancestral practices to inform community-led solutions and enabling whānau and community wellbeing	Waitākere Ranges Local Board Climate Action Activator Sustainability Initiatives Connected Communities Community Groups	Year 1	Evidence of actions to support implementation
	Support a Zero Carbon Food Challenge as part of EcoFest West	Waitākere Ranges Local Board Climate Action Activator Sustainability Initiatives EcoMatters	Annual	Evidence of Zero Carbon food Challenge
	Support a 'meat-free' day campaign	Waitākere Ranges Local Board Climate Action Activator Sustainability Initiatives Connected Communities	Ongoing	Completed campaign

Increase the ability of residents to enjoy seasonal and locally produced food with a low carbon footprint	Support community-led low carbon food initiatives such as community gardens, markets, cooking lessons, plant-based meal choices, Pātaka kai and garden projects	Waitākere Ranges Local Board Climate Action Activator Sustainability Initiatives Connected Communities	Ongoing	Evidence of support – e.g. funding, land owner approval
	Support the use of marae kitchens for whānau solutions	Waitākere Ranges Local Board Sustainability Initiatives Connected Communities	Ongoing	Evidence of support (e.g. grants)
	Support Kai West to implement a localised food village / hub concept	Waitākere Ranges Local Board Climate Action Activator Sustainability Initiatives Connected Communities	Year 2	Evidence of support for the actions set out in Kai West's 'Future of Food for West Auckland Key Themes and Suggested Actions'
	Work with Place Creative and Healthy Families Waitākere to advocate for changes to the Unitary Plan to enable urban farming in the next plan review	Waitākere Ranges Local Board Chief Sustainability Office Sustainability Initiatives	Year 3	Evidence of advocacy
	Provide subsidies for rainwater tank installation to allow sufficient water storage for food production in times of drought	Waitākere Ranges Local Board Sustainability Initiatives Connected Communities	Ongoing	Evidence of subsidies provided
100 per cent Waitākere Ranges food waste composted by 2030	Support the sharing of surplus or waste food through the network of charities and community groups	Waitākere Ranges Local Board Sustainability Initiatives Connected Communities	Ongoing	Evidence of support – e.g. funding
	Support residents to use the new regional kerbside food scraps collection when this is rolled out to all eligible Waitākere Ranges households	Waste Solutions Waitākere Ranges Local Board	Years 2-4	Kerbside collection operational

Advocate for the introduction of composting services at all community facilities	Waitākere Ranges Local Board Parks and Community Facilities Sustainability Initiatives Connected Communities	Year 2	Community Facility composting operational
Promote the Love Food Hate Waste Fund, and supplement with additional local board grants for local food waste prevention projects	Waste Solutions Waitākere Ranges Local Board	Ongoing	Evidence of promotion – e.g. social media, and support. e.g. grants

### Delivering on the actions and monitoring progress

The key internal Auckland Council departments involved in delivering these actions with the Local Board are Sustainability Initiatives, Parks and Community Facilities, and Waste Solutions.

Regular progress updates, setting out progress on this priority and key actions will be prepared. The metrics set out below will be used to measure progress against the Food outcome area of this plan. Refer to Section 10 – Monitoring Framework for more information.

- Number of community gardens and urban agriculture areas
- No. and % of community facilities composting food waste.



Figure 8 - Oratia Farmers' Market

## 8.7 Te Puāwaitanga ō Te Tātai

Te puawaitanga o te tangata If Māori are flourishing, we are all flourishing

Māori, the indigenous people of Aotearoa New Zealand, have lived in Tāmaki Makaurau for over 1000 years. Te Tiriti o Waitangi recognises the rangatiratanga of Auckland's mana whenua and the inseparable bond between Tāmaki Makaurau the people and Tāmaki Makaurau the place. Tāmaki Makaurau embraces its uniqueness sourced in the cosmological traditions and guardianship of mana whenua. The establishment of Auckland is founded on Te Tiriti o Waitangi and is shaped by its Māori history and presence.

Our tūpuna have provided rich legacies of knowledge and practices that nurture whakapapa and reaffirm Māori ways of collective action. These can guide our responses today. Learning from these intergenerational relationships and practices allows us to plan for what our unique places and communities will face over the next few generations and beyond.

Mana whenua play a significant role in sustaining the region and the region's identity. Their responsibilities and obligations as kaitiaki of te taiao, our precious natural environment, must be upheld. Mataawaka make a significant contribution to the wellbeing of the region and add to the economic, cultural and social richness. The strengths and contributions Māori bring to Auckland will advance cultural, social, economic and environmental wellbeing for all Aucklanders.

Te Tāruke-ā-Tāwhiri is a narrative of climate change that speaks to the struggles of the ātua (primordial ancestors) as a result of human behaviour that is out of balance with the world around us. Climate change is a threat to the whakapapa connections of nature, people and place.

Māori exercise tino rangatiratanga and kaitiakitanga through Te Tiriti based relationships with Auckland Council to enhance the mauri of te taiao. Projects which enable Mana Whenua to enact kaitiakitanga responsibilities to enhance the mauri of te taiao o Tāmaki Makaurau - waterways and treasured environments - are an important goal to work towards.

The Waitākere Ranges Local Board area is home to over 6,600 Māori, making up 12.7 per cent of the population (compared to 11.5 per cent in Auckland)<sup>12</sup>. Te Kawerau ā Maki whakapapa to the west Auckland area.

Existing networks: In response to the Covid 19 pandemic the Māori Thought Leadership Collective evolved to focus on Māori-led aspirational approaches to supporting community in their recovery and having a collective impact. Observations of the collective throughout the Covid response identified initiatives to implement long term changes that would benefit Māori communities in terms of wairua, hauora, mātauranga and tikanga well-being. Healthy Familiies Wāitakere worked with the Māori Thought Leadership Collective through a co-design process to identiy kaupapa that would support Māori whānau to build their resilience to an impending second wave of Covid 19. This exercise identified five focus areas (pou) which included:

Kai Sovereignty

 $<sup>^{12}\</sup> https://stats.govt.nz/tools/2018-census-place-summaries/waitakere-ranges-local-board-area\#ethnicity-culture-and-identity$ 

- Community led economic development
- Māori sustainable leadership
- Opportunities with 13 West Auckland marae
- Rangatahi.

West Auckland Together are a collective of west Auckland organisations with a focus on working for Māori and Pasifica communities. It is founded on a history of strong collaboration and whakapapa of innovation and aims to contribute to "a thriving West Auckland". West Auckland Together is purposely set to "hold the space" for organisations to participate and be involved in collective mahi as appropriate. By building on the cultural capability of partners and growing the capacity of Māori and Pacific leadership, West Auckland Together's goal is to support community-led approaches that enhance wellbeing in a way that is culturally responsive and appropriate.

Waitākere ki tua is a guide that was developed from korero shared by the west Auckland Māori community through the West Auckland Mataawaka Report 2014 and the Toitū Waitākere Report 2017. Its intent is to provide the west Auckland local boards with guidance, and support to inform decisionmaking on matters that are important to west Auckland Māori.

The local board's role for this priority is to build on existing relationships with local iwi, marae and west Auckland Māori organisations. Building on existing connections, co-designed projects can be developed which deliver kaitiakitanga loutcomes. The key characteristics of these projects would be:

- co-designed with mana whenua
- design uses Mātauranga Māori
- provides training and employment opportunities for rangatahi Māori
- promotes kaitiakitanga and incorporates te reo Māori.
- Informed by the Māori Thought Leadership Collective West Auckland Covid 19 Impact Report.

#### Goals

- Māori culture informs our climate actions and is accessible and visible in these
- Rangatahi are leaders in climate solutions
- Māori, taiao (the natural environment), whenua (land), and tangaroa (sea) are flourishing and able to support people for generations to come (intergenerational equity).

### Current activities, actions, programmes and plans

- Māori Thought Leadership Collective
- West Auckland Together
- Toitū Waitākere Report 2017
- Waitākere ki tua 2019
- Mana Whenua Kaitiaki Forum

- <u>Te Ora ō Tāmaki Makarau</u>
- Youth Taiao Monitoring Programme

### Opportunities and benefits

The actions below will have much broader positive impacts:

- Wellbeing enhanced
- Kaitiakitanga obligations are met
- Mauri of taiao, whenua and tangata is enhanced
- Better health, housing, employment, career and business opportunities



Figure 9 – Hoani Waititi Marae

# Te Puāwaitanga ō Te Tātai actions

Goal	Action	Who	Timing	Demonstrating progress
Māori culture informs our climate actions	Identify opportunities to support the five pou identified by the Māori Thought Leadership Collective	Māori Thought Leadership Collective Waitākere Ranges Local Board Sustainability Initiatives Connected Communities	Year 1	Opportunities identified and supported
	Identify opportunities to partner with mana whenua on climate action and environmental projects	Te Kawerau ā Maki Waitākere Ranges Local Board Environmental Services Customer and Community Services	Year 1	Opportunities identified and supported
	Continue to support mana whenua to tell stories of Māori cultural heritage and knowledge in public spaces, reflecting tikanga and Mātauranga	Te Kawerau ā Maki Waitākere Ranges Local Board Customer and Community Services Environmental Services	Ongoing	Māori culture is visible
Rangatahi are leaders in climate solutions	Identify and invest in rangatahi Māori climate-related representation and development opportunities, including supporting rangatahi Māori-led projects in the board area	Environmental Services Customer and Community Services Waitākere Ranges Local Board	Years 2-4	Rangatahi-led projects
Taiao is flourishing	Continue support for projects outlined in the Natural Environment section of the Local Climate Action Plan which increase the health of te taiao and restore significant ecological areas	Waitākere Ranges Local Board Environmental Services Customer and Community Services	Ongoing	Supported projects
	Support local activities that connect people with the land and its history	Waitākere Ranges Local Board Environmental Services Customer and Community Services	Year 2	Evidence of support

What you can do	
□ Learn te reo, tikanga and Māori culture	
□ Learn about Tāwhirimātea	
$\square$ Learn about the maramataka calendar and its role in our wellbeing	
□ Check out the EcoMatters website for Te Ao Māori events e.g. Rongoā, weaving	

## 8.8 Te ngao me te ahumahi - Energy and industry

Hurihia tō aroaro ki te rā tukuna tō ātārangi kia taka ki muri i a koe Turn your face to the sun and the shadows fall behind

Energy provides the electricity in our homes, fuel for our transport system and the heat that manufactures the products we need<sup>13</sup>.

- 84 per cent of New Zealand's energy is currently produced from renewable energy sources.
- current national energy targets aim for 90 per cent renewables by 2025 and 100 per cent renewable energy by 2035
- 66 per cent of Auckland's energy emissions are from primary fuel combustion within the region from fuels including natural gas, coal and liquid petroleum gas (LPG).

This section of the plan focuses on identifying opportunities to increase the proportion of renewable energy used and reduce energy consumption. The focus is on switching energy sources, such as from coal to biomass or natural gas to electricity, while we continue to improve energy efficiency and ensure a just transition for affected businesses and organisations.

Process heat is the steam, hot water or hot gases used in industrial processing, manufacturing and space heating. Process heat has been identified by the Energy Efficiency Conservation Authority (EECA) as New Zealand's second biggest opportunity after transport to reduce energy-related carbon emissions. Half of New Zealand's process heat demand comes from burning coal or natural gas. Businesses can reduce their energy costs and carbon footprint by running boilers and process heat systems efficiently or switching to innovative new heating technology. The council has already begun phasing out gas boilers and improving energy efficiency in its community facilities. Further information is contained within the built environment section of this plan.

Many of the steps that can be taken to change our levels of energy consumption or proportion of renewable energy require action at the national or regional level. Within Waitākere Ranges, there are opportunities to work with businesses and EECA to identify and accelerate opportunities for businesses that use coal or natural gas in their industrial processes to reduce emissions. There are also opportunities to explore decentralised renewable energy to enhance energy resilience for the more isolated coastal settlements of Te Henga (Bethells), Anawhata, Piha, Karekare, Whatipu, Huia, Little Huia and Cornwallis. Certainty of power supply which enables reliability of communications and broadband can also reduce transport emissions by supporting more working from home.

As well as improving the energy efficiency of their own buildings, the local board can also support the community to reduce energy consumption in their homes, for example by promoting the FutureFit carbon footprint calculator, Auckland Council's home performance advice service, Home Energy Audit Toolkits (HEAT kits) available through libraries and the Live Lightly resources.

Goals

<sup>&</sup>lt;sup>13</sup> Auckland Council. (2020). *Te Tāruke-ā-Tāwhiri: Auckland's Climate Plan* 

- Renewable energy generation
- Developing decentralised renewable energy
- Reducing natural gas, coal and liquid petroleum gas (LPG) use and emissions
- Reducing non-renewable process heat and industrial process heat emissions and reducing refrigerant related emissions
- Promote energy efficiency initiatives

### Current activities, actions, programmes and plans

- Co-funding for Process Heat Projects
- Low Emission Vehicles Contestable Fund
- New Zealand's Energy Strategy 2011-2021
- Industrial Pollution Prevention Programme
- Refer to <u>Built Environment</u> for other building related initiatives

### Opportunities and benefits

The actions below will have much broader positive effects including:

- Growing a reputation as a leading sustainable community
- Attracting investment into sustainable infrastructure
- Improving indoor air quality as unflued gas heating is removed
- Reducing energy costs for local businesses and residents
- Increasing energy security through local low carbon energy generation

Climate actions all add up. Actions we take as individuals, families, communities and businesses all contibute towards our collective climate goals. The actions each of us takes depends on our individual circumstances, including where we live, our financial situation, employment context, skills, physical ability, and time availability. Your actions may be focused on other action areas within this plan, as not all of us can contribute to all action areas. The following table outlines actions you can consider taking to contribute to the Te ngao me te ahumahi - Energy and industry priority:

What you can do at work				
	Find out more about the support available from EECA for reducing emissions from process heat, industrial processes, refrigerants and vehicles			
	Purchase electricity that is certified as zero carbon			
	Get quotes to check the return on investment of solar or wind generation for your business			
What you	ı can do at home			
	Book in for a <u>Home Energy Advice</u> consultation			
	Purchase electricity that is certified as zero carbon			
	Choose heat pump solutions for water and space heating			
	Get a quote to check the feasibility of solar for your home			
	Ensure your next vehicle is electric or has a five-star fuel efficiency rating			

# Te ngao me te ahumahi - Energy and industry actions

Goal	Action	Who	Timing	Demonstrating progress
Promote renewable energy generation	Advocate to central government for the acceleration of renewable energy as a percentage of grid supply	Waitākere Ranges Local Board Auckland Council	Ongoing	Evidence of advocacy – submissions, emails, letters
Decentralised renewable energy	Support community-led initiatives to implement sustainable energy solutions, particularly for coastal communities to enhance energy resilience	Waitākere Ranges Local Board Sustainability Initiatives Auckland Emergency Management	Ongoing	Evidence of support (submissions, letters, funding)
Reduction in natural gas emissions	Support programmes targeting the uptake of heat pump water and space heating and showerhead efficiency (e.g. through grants)	Waitākere Ranges Local Board Sustainability Initiatives	Ongoing	Evidence of support
Reduction in process heat, industrial process and refrigerant emissions	<ul> <li>Work with businesses in</li> <li>Waitākere Ranges and EECA</li> <li>Identify and accelerate         <ul> <li>the uptake of support</li> <li>for industrial processors</li> <li>or users of process heat</li> <li>derived from coal or</li> <li>natural gas to reduce</li> <li>emissions</li> </ul> </li> <li>Reduce emissions from refrigerants</li> <li>Support the installation of distributed renewable energy generation including solar PV generation.</li> </ul>	Sustainability Initiatives Climate Action Activator	Year 2	Establishment of working group Identification of participating businesses Identification of opportunities to reduce emissions
Support households to reduce energy consumption	Support educational programmes to help residents to understand their home energy usage and give them tools and advice to reduce it	Waitākere Ranges Local Board Sustainability Initiatives Connected Communities Climate Action Activator	Year 1	Services such as Home Energy Advice promoted to residents

#### Delivering on the actions and monitoring progress

The key internal Auckland Council departments involved in delivering these actions with the Local Board will be Sustainability Initiatives and Auckland Emergency Management.

Regular updates, setting out progress on this priority and key actions will be prepared. The percentage of renewable energy generation nationally will also be monitored.

## 9. Monitoring framework

We will monitor progress against this action plan regularly using the 'demonstrating progress' column of each action table within the plan, and the climate monitoring framework below.

Theme	Target / metric	Monitoring method	Baseline	Frequency
Natural environment	Retention of % canopy cover in public open space	LiDAR survey - parks	unknown	Once every 3 years
	Increase in canopy cover in areas of low coverage	LiDAR survey - parks	unknown	Once every 3 years
	Number of urban trees planted annually	Urban Ngahere (Parks, Sports, Recreation)	NA	Annual
	Number of community weeding bees annually	Parks, Sports and Recreation, Community organisations such as EcoMatters	NA	Annual
Built environment	% reduction in community facilities carbon emissions	Carbon monitoring – community facilities	Unknown	Annual
	No. zero carbon developments completed	New Zealand Green Building Council	To be determined by activator	Annual
	Number of community facility renewals projects meeting construction waste diversion targets.	Community facilities	NA	Annual
Transport	% of people getting to work by transport mode	Census	Private vehicle 62% Company vehicle 12.6% (2018)	Once every 5 years

	Number of schools and businesses participating in mode shift programmes	Auckland Transport	Establish baseline	Annual
Economy	No. businesses in the board area that have measured their carbon footprints and set reductions targets	Toitu/Ekos/Local Board data	unknown	Annual
	No. businesses in the board area that have developed business continuity plans	Local Board data	Unknown	Annual
Communities and Coast	Number of schools engaged in Sustainability Education programmes	Sustainable Schools		Annual
Food	Number of community gardens or other urban agriculture areas	Survey of community groups	To be established by activator	Annual
	Number and percentage of community facilities composting food waste	Local board information and Community Facilities	NA	Annual
Te Puāwaitanga ō Te Tātai	No numeric metrics for this outcome area. Action table identifies how progress against actions can be demonstrated over time.			
Energy and Industry	100% renewable generation by 2035	Central Government	84%	Annual

## **10. Definitions**

Definitions of some common climate terms		
Active transport	Relates to physical activity undertaken as a means of transport and not purely as a form of recreation, e.g. commuting to work by bike or walking to school.	
Adaptation	Actions taken to help communities and ecosystems cope with changing climate conditions.	
Adapative Capacity	The ability of systems, instituations, humans and other organisms to adjust to potential damage, to take advantage of opportunities, or to respond to consequences.	
Carbon sequestration	A natural or artificial process by which carbon dioxide is removed from the atmosphere by the activities of people, organisations and communities e.g. tree planting, regenerative farming.	
Embodied and operational carbon	The total carbon footprint of the built environment is made up of two categories of carbon; embodied and operational.  Embodied carbon is essentially the sum of the carbon in all the materials and products used in the creation or renovation of a built asset.  Operational carbon is the carbon emissions attributable to the operation of buildings, meaning the carbon emitted through the use of energy for things like lighting, heating, cooling, ventilation and water systems. In the case of buildings, those which are designed to be naturally thermally comfortable, dry and with sustainable water systems are likely to require less carbon to operate.	
Low-Traffic Neighbourhood	A low-traffic neighbourhood is a group of	

	residential streets where through-traffic is discouraged. Instead, buses, trucks, and other vehicles driven by non-residents travelling through the neighbourhood stick to identified main roads which border the low-traffic area. People who live inside the low-traffic neighbourhood can drive directly to and from their homes, arrange deliveries, and be accessed by emergency services, but non-residential traffic is discouraged.
Mitigation  Net zero	A reduction in greenhouse gas emissions which reduces the severity of climate change.  Where the amount of greenhouse gases emitted into the atmosphere equals the
Resilience	amount sequestered or offset (e.g. by forestry).
Residence	The ability of a system, community or society exposed to the effects of climate change to resist, absorb, accommodate, adapt to, transform and recover. Including preserving and restoring essential basic structures, services and functions.
Universal design	The process of creating buildings and products accessible to people with a wide range of abilities, disabilities, and other characteristics. For example, hallways and doors in homes wide enough for wheelchair access.
Vulnerable communities	Communities at higher risk for poor health because they face barriers to social, economic, political and environmental resources, as well as limitations due to illness or disability. Children, pregnant women, elderly, malnourished people, and those who are ill or immunocompromised are particularly vulnerable when a disaster strikes, and take a relatively high share of the disease burden associated with emergencies. Poverty and its common consequences such as malnutrition, homelessness, poor housing and destitution is a major contributor to vulnerability.

## 11. Appendices

### Appendix 1: Climate action stocktake Waitākere Ranges

Appendices to this report can be found online on the Waitākere Ranges Local Board Website at <a href="https://www.aucklandcouncil.govt.nz/waitakereranges">www.aucklandcouncil.govt.nz/waitakereranges</a> under 'Waitākere Ranges plans, agreement and reports'.

### Appendix 2: Contributors to this action plan

We would like to thank community members for their contribution to the development of this plan. Community organisations that contributed include:

Community Waitākere

**EcoMatters Environment Trust** 

Glen Eden Community Pataka

Healthy Families Waitākere

Kai West

Sport Waitākere

West Auckland Māori Thought Leadership Collective

Find out more: phone 09 3010101 or visit aucklandcouncil.govt.nz

## Waitākere Ranges Local Parks Management Plan

Jessica Morris- Service and Asset Planning Specialist

Kiri Le Heron - Service and Asset Planning Team Leader



## **Purpose of the workshop**

- 1. Introduce the Waitākere Ranges Local Parks Management Plan Project
  - a) Overview of scope and context of the project
  - b) Project initiation and timeline
  - c) Introduction to land status review
- 2. Discuss next steps



## What is a management plan?

#### Version as at 28 October 2021



### **Reserves Act 1977**

Public Act 1977 No 66
Date of assent 23 December 1977
Commencement see section 1(2)

- Required under the Reserves Act 1977
- To guide use, management and protection of the land
- A handshake with the community
- Understand mana whenua's and communities' values and expectations
- Focus is on identifying opportunities, and managing what can and can't happen on parks
- Once completed, the LPMP will replace all existing reserve management plans in a local board area
- To be kept under continuous review.



## **Current state**

Waitākere Ranges has approximately 206 local parks.

- Initial analysis of existing reserve management plans:
  - 11 adopted management plans covering about 130 parks
  - 3 draft management plans covering 4 parks
  - 13 42 years old, mostly produced between 1999-2010
  - Key management plans:
    - Piha Reserves 1999 / Piha Coastal 2000 (19 parks)
    - Manukau Harbour Foreshore Reserves 2001 (29 parks)
    - Swanson Reserves 2004 (12 parks)
    - Waitākere Ward Local Reserves 2010 (64 parks)



## **Local context**

- Draft Waitākere Ranges Local Board Plan 2023:
  - Acknowledge relationship of Te Kawerau ā Maki and Ngāti Whātua to the Waitākere Ranges Heritage Area
  - Support Hoani Waititi Marae in Parrs Park to deliver Māori outcomes
  - Develop a climate action plan and community resilience plans
  - Shoreline Adaptation Plan to be prepared for Manukau Harbour North
  - Deliver on the Waitākere Ranges Greenways Plan priorities
  - Implementation of the Waitākere Ranges Strategic Weed Plan at least 27 environmental groups active in the area
  - Planning for population growth in Glen Eden



## Local parks management plan – land in scope

The table below outlines parkland in and out of scope of the local parks management plan.

Land in scope	Land out of scope
<ul> <li>Land held under the Reserves Act 1977.</li> <li>Land held under the Local Government Act 2002 (LGA).</li> </ul>	<ul> <li>Roads (managed by Auckland Transport)</li> <li>Parkland owned and managed by other entities</li> <li>Regional parks (Waitākere Ranges Regional Park)</li> <li>Co-governed reserves</li> <li>Conservation land (owned by Department of Conservation/Crown)</li> <li>Open cemeteries</li> </ul>



## Scope of content - What will the plan do and key benefits







- Omnibus plan approach:
  - One plan for all parks in the Waitākere Ranges Local Board area
  - Cost effective and efficient to produce
  - Ensures consistency in management across the network
- Provides a clear framework for determining what needs to be considered when managing, developing and enhancing parks, including a suite of 22 policies covering topics such as:
  - Climate change and natural hazards
  - Geological and landscape features
  - Historic and cultural heritage
  - Mana whenua and Māori outcomes
  - Partnering and volunteering

- Recreational use and enjoyment
- Trees, plants and animals
- Water
- Community leases and licences
- Events and activation
- Provides key information and future direction on individual parks:
  - Classification or primary purpose for management
  - Protection and enhancement of key park values
  - Specific issues and intentions to address these



## Contents outside of the scope





- Detailed operational or maintenance information
- Additional work relating to providing new names for reserves outside of the management plan process (e.g. Te Kete Rukuruku Programme)
- Acquisition and disposal of parkland
- Specific investment proposals not yet approved by Waitākere Ranges Local Board
- Matters outside the scope of Reserves Act (e.g. Bylaws)
- Implementation priorities and actions
- Property law issues related to easements, encumbrances, encroachments
- New research into historical, environmental and contextual information.



## Proposed plan structure

#### VOLUME 1

Part A – Introduction and context Statutory context and how to use this plan

Park B –Waitākere Ranges Local Board context General context, issues, opportunities, and park outcomes

Part C – Park management framework Park values and management principles, Te Ao Māori, classification, and management focus areas

Part D – Park management policies General park management policies including authorisations

#### **VOLUME 2**

Individual park information

Information about individual parks in Waitākere Ranges, including general parks information, land status, classification, management focus areas and individual management intentions.

#### Appendices

Supporting and supplementary information for Volume 1 and 2

## Volume 1

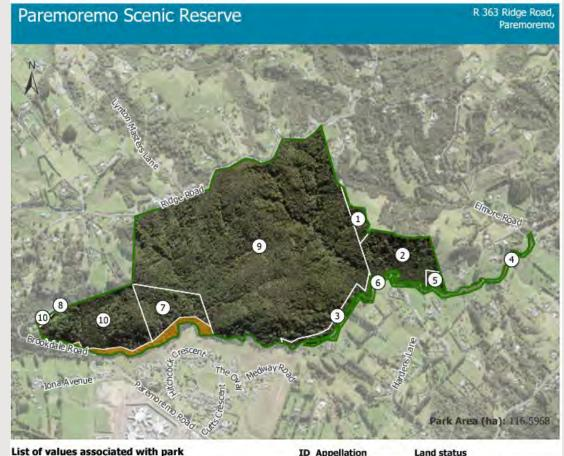
Includes general policies that apply to the management of all local parks in Waitākere Ranges.

## Volume 2

Specific information on each individual park, including management intentions.



## **Individual** park pages



#### List of values associated with park

Cultural values

Wāhi tūpuna (ancestral sites) including historical pā and places where



other artefacts have been found indicating Māori settlement

Heritage values

Historic sites including archaeological sites, structures, gardens and

Natural values

Significant ecological and biodiversity areas



ecosystems present

Other notable vegetation

Terrestrial and wetland

Park with stream running through or that is adjacent to the coast Geological and landscape features

Recreation values

Informal recreation

Hazards and constraints

Closed landfill and/or identified contaminated Other hazards or

constraints Mapping features

Other parks

Advocacy parcels Road

#### **ID** Appellation Lot 22 DP 353584 Scenic reserve 19(1)(a) 2 Lot 10 DP 356134 Scenic reserve 19(1)(a) Scenic reserve 19(1)(a) Stopped Road Survey Office Plan 46564 Lot 9 DP 173166 Scenic reserve 19(1)(a) Lot 4 DP 338754 Scenic reserve 19(1)(a) Lot 8 DP 154560 Scenic reserve 19(1)(a) Allot 477 PSH OF Scenic reserve 19(1)(a) Paremoremo Allot 615 PSH OF Scenic reserve 19(1)(a) Paremoremo 9 Lot 21 DP 353584 Scenic reserve 19(1)(a) 10 Part Allot 233 PSH OF Scenic reserve 19(1)(a)

Paremoremo

#### **CULTURAL VALUES**

· Refer to mana whenua

#### RECREATION VALUES

- · Nature based activities
- Walking trails
- Informal recreation general

#### NATURAL VALUES

- · Identified as a site of significant biodiversity value in the North-West Wildlink Prioritisation Report 2017.
- · Identified as a site with forest habitat and habitat connections in the Upper Harbour Pest Free and Ecological Connectivity Strategy 2021.
- Geological / outstanding natural area or feature - Paremoremo Escarpment - Area 1 recorded.
- Significant ecological area (SEA\_T\_8135) within or adjacent to the parkland.
- · The parkland includes notable tree(s), including Kahikatea. Notable trees are scheduled for additional protection. Notable Tree Overlay rules apply for works in the parkland.
- · Paremoremo Creek runs through areas of this parkland
- · The following ecosystems are present within the parkland:
- Forest Warm: Kauri, podocarp, broadleaved, beech forest, (WF12)
- Forest Mild: Kahikatea forest, (MF4)
- Wetland: Fire induced gumland heath, (WL1.2)
- Regenerating: Kānuka scrub/forest, (VS2)

#### HERITAGE VALUES

No information for this section

#### OTHER INFORMATION

- · Council appointed to control and manage five parcels of Crown land (Allot 477 Parish of Paremoremo, Lot 10 DP 356134, Lot 21 DP 356134, Lot 22 DP 356134, Stopped Road Survey Office Plan 46564).
- These parcels are included in the Hauraki Gulf Marine Park and are subject to the Hauraki Gulf Marine Park Act 2000. It is a requirement of the Act to recognise and give effect to the purpose of the Hauraki Gulf Marine Park.
- Crown land Paremoremo Creek Marginal Strip is not within scope of the policies and intentions in this plan, although the local board may wish to advocate for outcomes on this land.
- Brookdale Road extends east along the southern extent of the reserve. While Auckland Council maintains this land, it is under the control of Auckland Transport. The general policies and provisions of this plan will guide the local board's position and utilised as parkland. any future input into management or development of this area where it is sought. LEASES AND LICENCES Some tracks are closed for kauri

protection, including the West and East

Not applicable

- tracks from Ridge Road. For information on the history of the park refer to the previous Paremoremo Scenic Reserve Management Plan 2001.
- Potentially contaminated land some or all of the site may be affected by contamination. Ground intrusive activities may be constrained to ensure the health and safety of the public and limit environmental risks. Activities or developments may require asset owner approval. Contaminated land management plans may exist and should be referred to.
- Closed landfill site some or all of the site is part of a closed landfill. Ground intrusive activities may be constrained to ensure the health and safety of the public and limit environmental risks. Activities or developments may require asset owner approval. Closed Landfill Site Management Plans may exist and should be referred to.
- . During storm events areas of the parkland may be subject to inundation from stormwater runoff.

#### MANAGEMENT ISSUES

· High risk of pathogen incursion such as kauri dieback infecting kauri and other native vegetation.

#### MANAGEMENT INTENTIONS

- 1. Maintain and seek to enhance natural values within the park, particularly native vegetation, wildlife and associated ecosystems.
- 2. Maintain the natural character of the park and improve park users' experience and ability to connect with nature.
- Manage the riparian edge of Paremoremo Creek to protect instream ecological health and enhance visual amenity.
- 4. Support conservation management of the park as a significant site in the North-West Wildlink (wildlife corridor) through measures such as predator control and revegetation.
- Support opportunities to protect the park from pathogen incursion such as kauri dieback, including track closure, track upgrades, discouraging any paths near kauri, fencing and hygiene measures. 6. Encourage pest and weed control and ensure this is undertaken in accordance with kauri dieback and/or myrtle rust prevention measures. Seek biosecurity
- advice where necessary. Where opportunities arise, work with the Department of Conservation to protect the park's values and enhance mutual benefits, for example pest plant and animal management and ecological restoration. 8. Work with Auckland Transport over the
- management of unformed legal road that is

## Project process, milestones and timelines



## **Developing the plan**

4 to 5 months

Starting the plan

- Project planning
- Discovery
- Initial research and analysis
- Land status review

12 to 18 months



- Approval to start the first round of public consultation
- Seek community views
- Draft draft issues, intentions
- Mana whenua engagement
- Decision on proposed classifications
- Confirmation of notified classification
- Develop draft plan
- Decision to notify draft plan

6 to 10 months

3 to 5 months

Testing the plan



- Second round of public consultation
- Hearings

- Local board decision to adopt final plan
- Final plan released publicly

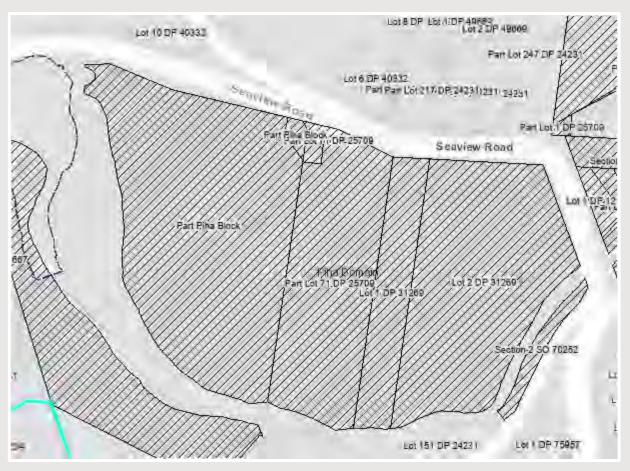


Note: key decisions for local board in blue: engagement with Local board outside of business meetings in **workshops**. Local board elections may influence timings.

## Brief introduction to land status review



## What is land status review?



- An administrative task the first step in the management plan project.
- The land status of each parcel is individually researched (work currently being undertaken by the Land Advisory team).
- A park may be comprised of one or more parcels of land. Park land is either:
  - ➤ held under the Reserves Act (RA) or
  - > managed under the Local Government Act (LGA).



## **Land status actions**

Classification under RA	Parks held under LGA
<ul> <li>A value driven framework for managing reserves</li> <li>Give each land parcel held under the RA a purpose – a classification</li> <li>Consider the primary values or use of the land against the classification definitions in s17-23 RA</li> <li>Common classifications include: <ul> <li>Recreation, historic, scenic, local purpose</li> </ul> </li> <li>Classification can be changed for some types of reserves</li> <li>Public notification is required in some cases</li> </ul>	<ul> <li>Two options:</li> <li>Retain under LGA</li> <li>Declare under RA, and classify</li> <li>Factors worth considering</li> <li>LGA allows for a wider range of uses</li> <li>RA introduces greater complexity into decision-making (greater requirements)</li> </ul>

LPMP will provide management direction for all reserves regardless of RA/LGA



## **Possible Actions**

### **LGA**

Allows flexible use of park land: leases, commercial activity, community housing...



**Retain** under LGA

**Declare** a reserve and classify under the Reserves Act

## RESERVES ACT

Land is classified to fit the current main purpose and values and the expected main purpose in the future. All Reserves Act land is supposed to be classified, and then managed through a reserve management plan.



#### Do nothing

If the classification is in place and everybody agrees that it's correct, keep the existing set-up

#### Classify

If the land hasn't been classified before choose the best option to fit the main purpose from the different types of land classification

#### Reclassify

If the main purpose of the land doesn't fit the current classification, choose a different option

#### Revoke

If the land should be held under the LGA instead (but see whether a new classification might also solve the problem...)



## Reserve Act land: common reserve classes

## **Recreation Reserve**

#### What is a recreation reserve?

Recreation reserves are everywhere. They can be very developed – like sports fields – or they can contain a mix of bush, grass, play equipment, etc. They can come in all sorts of shapes and sizes, and may or may not have facilities or equipment installed. They're not just there for activities, though: recreation reserves are also valued for their natural beauty.

#### Who uses them?

People who want to play sport, take their kids to a playground, go for a walk, have a picnic, or generally just enjoy some outdoor space.

#### Something to remember...

This classification helps to ensure that there's plenty of space for future community needs, so a lot of parks and reserves are recreation reserves.

## **Local Purpose Reserve**

#### What is a local purpose reserve?

Local purpose reserves meet a local need that isn't covered by any other type of reserve. Their classification will include more information, like:

- Local Purpose (Community Use) Reserve: land for community buildings, such as a community hall;
- · Local Purpose (Accessway) Reserve; and
- Local Purpose (Esplanade\*) Reserve: land next to water.

#### Who uses them?

People who are utilising community assets, people entering parks from a narrow entrance or walking along a coastal path.

#### Something to remember...

Local Purpose options can work instead of revoking a reserve and placing it under the LGA.



<sup>\*</sup>Defined under the Resource Management Act

## Other reserve classes

## **Scenic Reserve**

#### What is a scenic reserve?

Scenic reserves main purpose is the protection of the ecological values - native birds, animals, and plants. They are places that people value for their natural beauty and landscape qualities. They can also be bush areas that will benefit from further planting of native species.

#### Who uses them?

People who want to have a bit of a wilderness experience, a walk in the bush, or simply get back to nature.

#### Something to remember...

Scenic reserves can include things that help people to visit and enjoy them, like car parking spaces and walking tracks, but the main priority is protecting the environment and any native species that are there.

## **Historic Reserve**

#### What is a historic reserve?

Historic reserves' main purpose is the protection of historic, archaeological and cultural values. They are places that people value for their Māori connection or to major historic events. These reserves can serve as places to interpret New Zealand history.

#### Who uses them?

People who have an immediate interest in the historic or cultural features of the reserve.

#### Something to remember...

Historic reserves can include things that help people to visit and enjoy them, but the main priority is protecting the features associated with the historic, archaeological or cultural values.



## Next Steps - working with the local board, mana whenua and community



## Working with the local board

- In FY2023/2024 Q1 we will start local board workshops to:
  - Prepare for the first round of consultation
  - > Start land classification discussion once land status review completed
  - > Identify parks of particular interest and key issues
- Aim to report to business meeting in FY2023/2024 Q2 to gain approval on the plan scope, initiate first round of consultation

## Working with mana whenua

- Hui with mana whenua for:
  - Land status review and classification
  - Development of the plan (i.e., Key park values, issues)

## Working with the community

In FY2023/2024 Q1 we will prepare an engagement plan which:

- Outlines the timeframe and methods for consultation
- > Takes into account feedback on the engagement process for the RPMP
- Includes advice from SMEs such as the local board engagement advisor





Waitākere Ranges Local Board

# RTN Stations & the First & Final Leg



## **Contents**

- The RTN Study
  - Study outputs
  - Example: Glen Eden
- Next Steps:
  - The First & Final Leg SSBC
  - Releasing the RTN study & engagement



### Introduction

#### The RTN Study (2022)

The purpose of the RTN study is to help improve access to Rapid Transit Network (RTN) stations across the region (current and future).

The study includes both transport and land use interventions to strengthen the RTNs and enable greater patronage growth, mode shift and offer better travel choices.

The study established a framework of best practice to better understand and improve the performance of rapid transit stations. It is data-driven, with current and future performance measured for all RTN stations.

The study encompasses a variety of the aspects of what makes great transit stations – transport access, land use, and customer experience.

The study was done in two phases:

- Phase 1 focuses on establishing a baseline level for transport and land use at the existing 58 stations/wharves, with
- Phase 2 focusing on determining desired outcomes for stations, measuring the results of committed investment, and the key areas for improvement. Included future stations for a full scope of 81 stations.



45 🖺 12 🚔 24 📟

1 ESTABLISH PRINCIPLES AND OUTCOMES

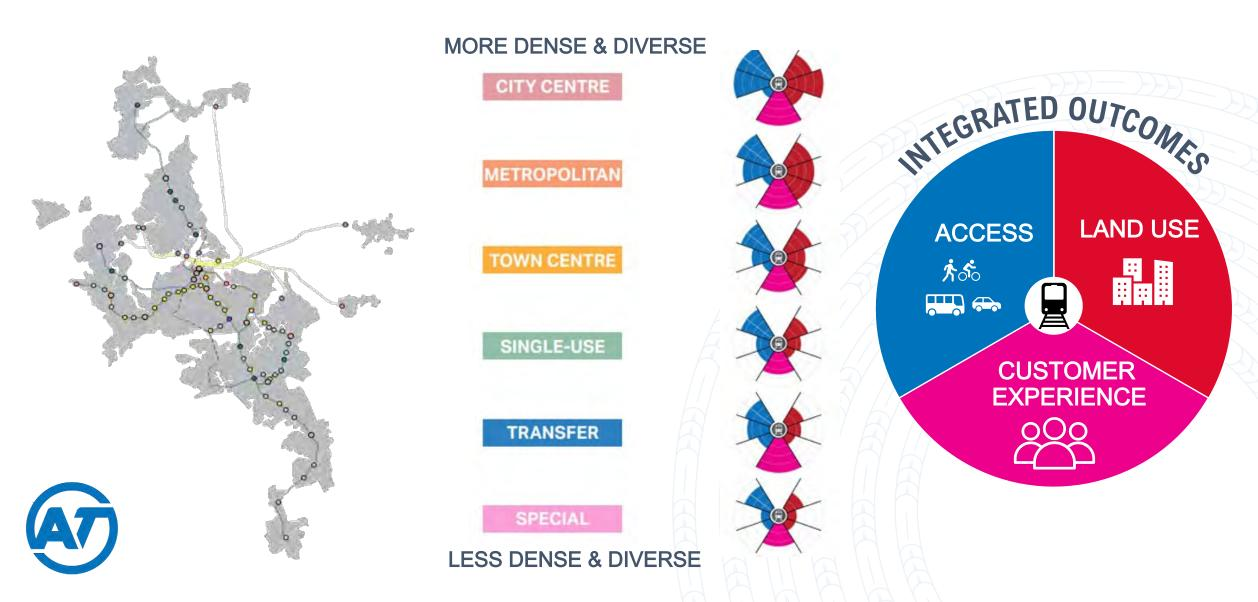
2 ESTABLISH METRICS TO MEASURE OUTCOMES

3 MEASURE THE EXISTING CONDITIONS

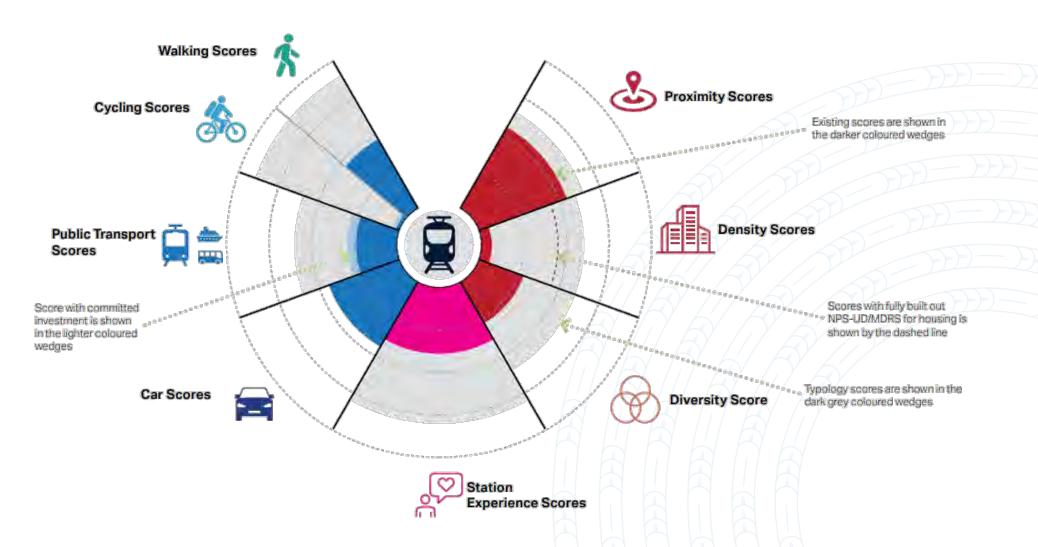
PROVIDE INSIGHTS USING THE "BUTTERFLY TOOL"

5 COMMIT TO IMPROVING THE BASELINE

## What does ideal access look like for different stations?



## **The Butterfly Model**





### Walking **Footpath Widths** Catchments and Severance Crossings **Speed Limits** Wayfinding Cycling Cycleways Cycle & Micromobility Parking **Speed Limits** Wayfinding **Public Transport RTN Network Centrality** RTN and other PT Service Levels **Network Span** Transfer Experience **Intercity Services** Car Park & Ride, PUDO Other Parking Motorway and **Arterial Access**

**Proximity** 

**Density** 

**Diversity** 

Amenity

**AT Services** 

Safety

the first 400m

Intensity of land use in

compared with 800m

Density of population,

education within 800m

Ratio of inhabitant and

employees/education

Customer Experience
Wayfinding & Information

Cycling & Micromobility

Points of Interest

employment and

## **The Butterfly Model**

#### **High Level Scores**

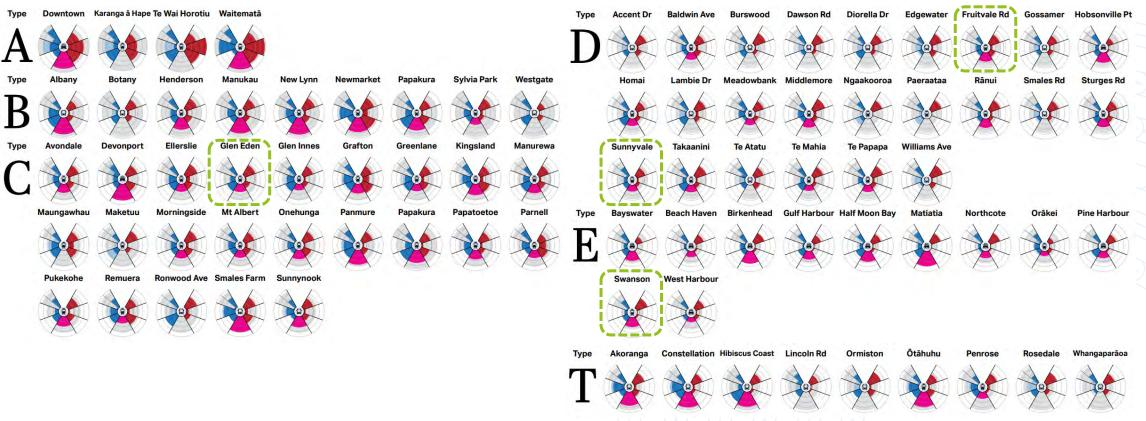
Walking	Poor walking scores at most stations – only 14 of 58 existing stations score above 60.
Cycling	Most stations score very poorly for cycling, with severe deficiencies.
Public Transport	Most stations within/near typology scores – some deficiencies – though challenging to address at some stations.
Car	Most car scores are in line with typology scores. Key opportunities for VKT reductions at periphery stations.
Density	Most stations score poorly – highlighting significant opportunities for intensification to better utilise land around stations. None reach NPS-ud enabled density.
Proximity	Scores are approximately even across most station catchments – limited transit oriented development at most stations.
Diversity	Creates complete communities – most stations at a medium level – opportunity to improve further.
Customer Experience	Most stations below typology scores – key opportunity to improve.

## **RTN STUDY**

## RTN Study Findings



## **Outputs for all stations**

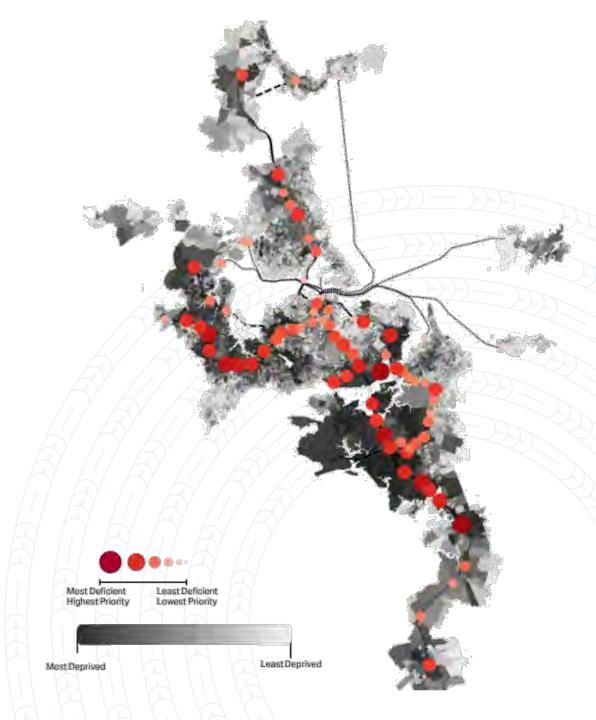




#### Summary of key deficiencies

#### **Key Findings Breakdown**

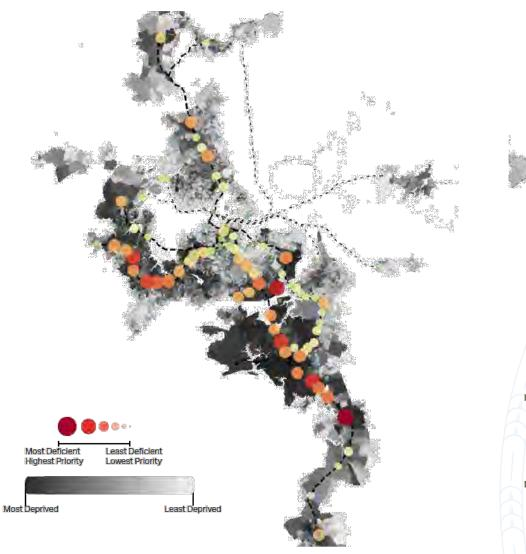
	Metric	Committed Investment	Typology	Deficiency
Walking	(1)	51	88	<b>37</b>
Cycling	<b>%</b>	15	88	73
Public Transport	PE	34	57	23
Car		34	25 •	-9
Proximity	&	50	62	12
Density		12	54	43
Diversity	8	27 •	48	22
Station Experience	To local	50	78	27 •

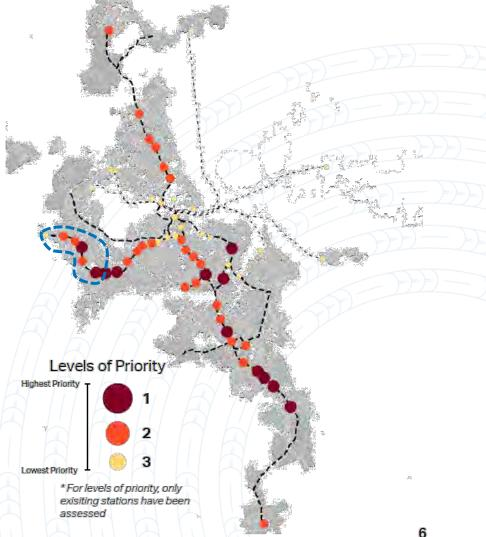




#### **Investment Prioritisation**

The key findings from this study identify which stations are more deficient than the others. The cumulative deficiency shown on the left combines the insights for walking, cycling, public transport, recent up zoning and public transport imbalance. The map on the right translates to cumulative deficiency into three levels of priority (1 being highest priority and 3 being lowest) which can be used to show areas where investment is most needed.



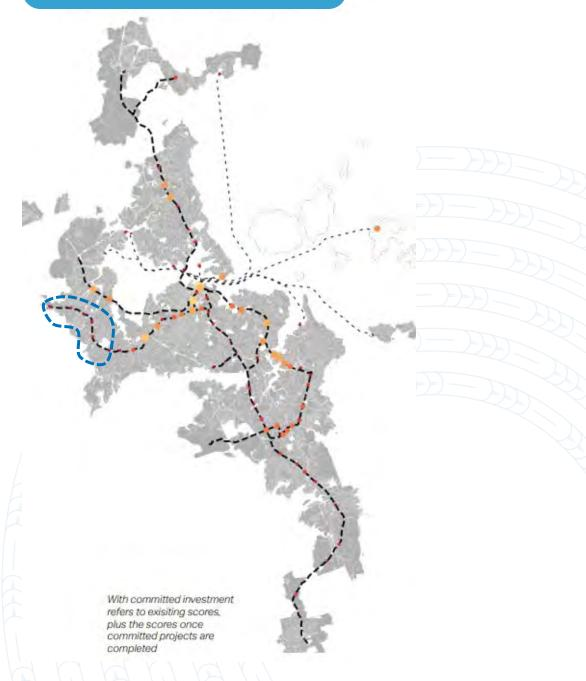




# WALK With committed investment refers to exisiting scores, plus the scores once committed projects are completed

A7





### PUBLIC TRANSPOR STATION EXPERIEN CAR Existing Station Experience Score Scores with committed Investment Scores with committed Investment With committed investment refers to existing scores, plus the scores once committed projects are completed With committed investment With committed investment refers to exisiting scores, plus the scores once committed projects are completed refers to existing scores, plus the scores once committed projects are completed

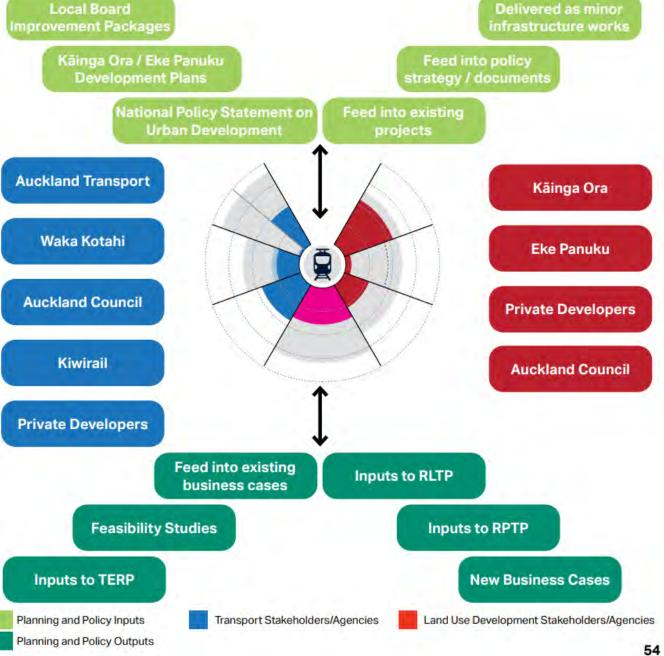
#### **Strategic Fit**

#### **The Bigger Picture**

One of the key outcomes of this study is to provide information that informs:

- Policy
- Business cases
- Funding directions for various organisations

Currently there are various organisations that have different roles and functions in the context of this study. Using the butterfly outputs these various agencies can begin to see the bigger picture. This allows them to understand where to target an integrated land use and transport strategy.





Note: Auckland Transport has no funding to deliver any of the recommendations coming out of this study

#### **RTN STUDY**

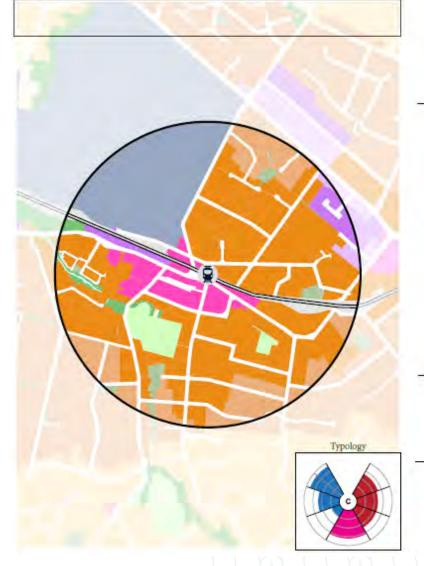
# Glen Eden Station (Example)



#### **Glen Eden Station**

#### **Key Deficiencies:**

Walk	Score lower than ideal for metropolitan station – critical metrics: speed, wayfinding & footpath width.
Cycle	Extremely poor score of 2/100, much lower that ideal. Insufficient connectivity, parking, speeds and wayfinding.
PT	Poor RTN & non-RTN service level.
Car	Score exceeds typology. No critical issues identified.
Land Use Proximity Density Diversity	Proximity and density lower than ideal for metropolitan station. Diversity score lower than ideal.
CX	Lower CX than ideal on all metrics. Opportunities to improve cycling & micro-mobility & amenity.



#### Glen Eden

**Existing Scores** 

















Committed Investment



















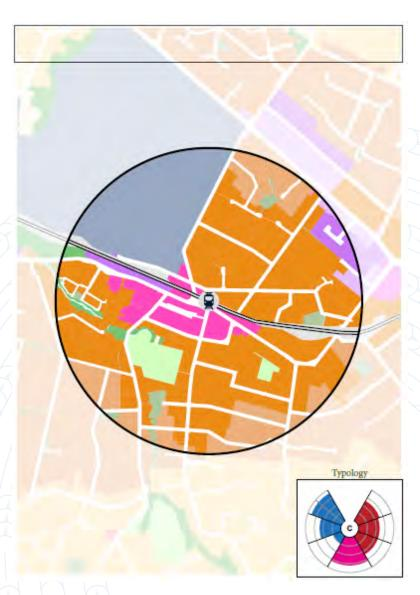




#### **Glen Eden Station**

#### **Opportunities:**

	Short/ Medium Term	Long Term Vision
Walk	Improve crossing safety and wayfinding Upgrade/ install new crossings Implement critical pedestrian connections Review speed limits	Improve footpath widths Create new pedestrian connections
Cycle	Increase bike parking Improve wayfinding Implement highest priority cycle infrastructure Review speed limits	Develop the wider cycling network and full cycling infrastructure at stations
PT	Improve wayfinding and information visibility Improve frequencies where possible Improve transfer experience	Improve all-week RTN and supporting network frequencies
Car	Implement parking management as per parking strategy and better use road space for PT and active modes	Potential redevelopment of surface parling land into high-density development Reallocation of road space
Land Use Proximity Density Diversity	Implement NPS-UD & MDRS zoning Better utilise land around station Develop masterplans for station catchments	Implement long-term masterplans Redevelopment of publicly owned land that aligns with long-term masterplan
СХ	Make key improvements to safety, wayfinding & information, amenity, cycling & micro-mobility & AT services	Make remaining improvements to bring station experience to typology level.



#### **Next Steps**

# First & Final Leg SSBC



#### FFL SSBC

Single Stage Business Case (SSBC) to identify and famme for First and Final Leg solutions across the Rapid Transport Network, building on the Rapid Transit st

#### SCOPE:

- Cycle/micro-mobility facilities at stations
- Consideration of active mode networks
- Improved PT LoS to/from stations
- Amended facilities for private car, including P&R
- Rideshare/ bikeshare/ carshare opportunities
- Improved wayfinding to/from and at RTN stations
- Digital solutions
- Consideration of on-demand solutions
- **TDM** solutions
- Universal design and accessibility
- Coordination with other AT programmes
- Identification of quick wins and opportunities to leverage existing work

#### **Staged Interventions**

Short-Term

Medium-Term

Long-Term

Improye Active Mode Access + Safety
Stocy .
Increase Walkable Catchment

Fully built-out active mode network



Improve Transfer Experience

Improve end to end transfer experience

Improve RTN and Feeder Bus Frequency

Frequent bus routes in all possible directions from station

Dedicated interchange facility where strategic intent requires



Implement Parking Management

Reallocation of road space to PT and active modes

Redevelopment of surface level car parking into high density development







**Enable Greater Density** 

Better utilise land around stations

Develop long-term masterplans for station catchment

Implement long term plan and redevelopment of publicly owned land



Improve Wayfinding

Fully optimise the station experience

Fully build out station based on strategic requirement

 $45 = 12 \implies 24 \implies$ 







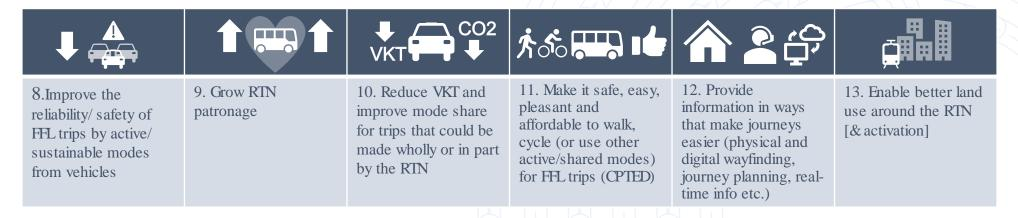


#### **Outcomes**

#### What are we trying to achieve?

The FFL outcomes are shown below; the programme is seeking toget the most out of the existing RTN network . Similar programmes overseas have found improving FFL journeys to be more cost effective at growing transit ridership than investing in new PT routes and infrastructure (Mohuaddin, 2022).

		i	がが t 二		34
1. Empower the customer and put them at the heart of decision making: give communities agency, encourage feedback	3. Optimise demand for Park and Ride	4. Make it easy for people to find out about their travel choices, understand service changes and disruption in a timely way	5. Make interchange easy and reliable between active/ shared modes & RTN	6. Design for unfamiliar or firstime travellers	7. Universal Design design for everyone including the underserved and most vulnerable





A key priority of this business case is to secure **FUNDING**There is currently no line item within the RLTP for FFL.

#### **Next Steps**

# Engagement



#### **Next Steps**

#### **Engagement**

- RTN study to be released online mid-2023.
  - Public feedback to be used as inputs for the FFL SSBC.
- Engagement as part of the FFL SSBC
  - Engagement with all Local Boards
  - Accessibility groups
  - Māori engagement
- Public consultation is not currently planned as part of the FFL SSBC due to the fact that no funding has been allocated. It will be a recommendation of the business case that public engagement is fundamental to the implementation of any recommendations of the business case.





# Thank you Nga Mihi



# Waitākere Ranges Local Board Transport Capital Fund 2023-2026

8th June 2023 – Workshop 2



#### Introduction

- This workshop is a follow up to the discussion about the candidate project list presented previously.
- An indicative budget of \$1.46m has been set for Waitākere Ranges Local Board 3-year term.
- Over the coming months AT will work with Local Boards to pass resolutions approving budget allocations.
- We strive to work with the local board to review new projects and reduce expenditures where appropriate.



# **Budget Impact on Feasibility Studies**

- Based on discussions with the local board and additional information provided, a longlist of projects has been established.
- At the time of the Workshop 1, we advised that full feasibility studies would be conducted on projects on the longlist. Since then, Auckland Transport (along with Auckland Council and other CCOs) has been directed to be more "fiscally responsible".
- This led to additional review of capital project expenditure and associated costs for new projects.
- AT is no longer in a financial position to commit to full feasibility studies on candidate projects.
- Rough order of costs are now provided to support the local board's decision-making.
- Rough order of costs are based on similar projects completed in the past.
- Projects that are shortlisted will undergo full investigation to enable quality outcomes.



### Indicative timeframes

ACTIVITY	PLAN START	PLAN DURATION	ACTUAL START	ACTUAL DURATION	PERCENT COMPLETE	Lead Person	PERI	ODS														
							Nov-	22 Jan														
Induction of new LB	1	2	1	2	100%	Lorna	1	2 3	3	4	5	6	7	8	9	10	11	12	13	14	15	16
Send memo on background of TCF, list of candidate projects, draft criteria to select projects	2	2	2	1	100%	Sila																
Schedule LB workshops to present list of candidate projects and confirm prioritisation criteria	3	1	3	1	100%	Prasta																
Conduct scheduled workshops with LB on list of candidate projects	4	2	4	2	100%	Raman																
Review feedback from LB on candidate list	5	3	5	2	90%	Raman																
LB confirm list of projects to investigate	8	2	6	1	50%	Sila																
AT complete investigations	9	8				Raman																
LB prepare LB Plans	4	9	5	3		Local Boards																
Public consultation on LB Plans	7	5				Local Boards	:															
Re-confirm projects to proceed to construction	10	6				Sila						,,,,,,,,										
Review LBs that did not confirm projects	5	4				Sila																
Project delivery	16	26				Matt																

### Purpose of workshop

- To discuss the project ideas that were put forward on the longlist for consideration under LBTCF.
- To present the rough order of cost for each project to help the local board with the decision-making.
- To agree on a list of projects to be funded through this 3-year local board term and resolved in the next business meeting.



# **Project Ideas**

Local Board	Project Name	Address	Project origin if known	Project Description/ Comments/ History	Cost estimate including design cost
I	Captain Scott Rd	Between the intersections of Oates Road and Savoy Road	Local board/ Councillor request	This section of Captain Scott Rd was used to trial an on-road cycleway and speed calming which has since been removed. The general feedback from the community was they did not like the on-road cycleway (and associated parking loss) but there was positive feedback from the board with regards to the traffic calming.  Vertical speed calming measures, gateway treatments, crossing points, driver feedback signs.	\$300,000
vvaitakere Ranges		32 Glengarry Rd, Glen Eden	Public request	At number 32 the footpath has significant crossfall, which has led to multiple wheelchair users to fall (hospitalised) at this location. The project scope is to identify ways to regrade/ realignment of this footpath without impacting on the driveway of property 32.  Cost estimate from maintenance team.	\$300,000
		Near #207 Godley Rd, Titirangi	Local board/ Councillor request	Speeding issues have been identified by customers on Godley Road. Investigate installing a new driver feedback sign at this location. Driver feedback sign (mobile or fixed) – please identify location options where this would be beneficial 2021 July counts data - 85% percentile speeds in both directions in 2021 is 58.1km/h - Westbound 85% - 59.1 km/h - Eastbound 85% - 57.3 km/h New traffic counts can be done if this project is prioritised. Cost estimate based on two driver feedback signs on Godley Rd, locations to be determined.	\$50,000

## **Project Ideas**

Local Board	Project Name	Address	Project origin if known	Project Description/ Comments/ History	Cost estimate including design cost
Waitākere Ranges	G7 Glen Eden Train Station to Upper Waikumete Stream Walk and Cycleway (old LBTCF project)	Glen Eden Train Station	Local board/ Councillor request	Previous term LBTCF project for investigation only. Need to check if additional funding is required to fund this as a new project.  Feasibility report funded in the previous term. Once this is reported back the WRLB can consider funding delivery through the LBCTF. This is for a section of the identified route (G7) in the Greenways plan to extend the existing shared path from Savoy Road through to the park.  Option 1 – On-Road Cycle Path \$274,000 (Recommended in the investigation) - high risk that on road cycling facility might not be supported by the community.  Option 2 – Construction of Off-Road Path (eastern side of stream) + Property Purchase - \$5,338,000  Alternate Option 2 – Construction of Off Road Path (western side of stream) + Property Purchase - \$3,114,000	\$274,000
Waitākere Ranges	G1 Parrs Park to Sunnyvale shared path (old LBTCF project)	Parrs Park to Sunnyvale shared path	Local board/ Councillor request	Previous term LBTCF project for investigation only. Feasibility report funded in previous term. Once this is reported back the WRLB can consider funding delivery through the LBCTF. This is to complete the identified route (G1) in the greenways plan through Parrs Park to the train station. Option 1 – Dedicated Cycle Path \$1,531,000 (Recommended)  Option 2 – Widen existing footpath to a shared path \$1,063,000	\$1,531,000
Waitākere Ranges <b>7</b>	Footpath upgrade: Glenmall Place	Glenmall Place, Glen Eden town centre		Assess the condition of footpaths and paved areas on both sides of Glenmall Place in the town centre and report back on options and costs to improve, renew or upgrade.  Currently, Glenmall Place is not on AT's programme for footpath renewal works.  Any maintenance at a specific location will need to be logged with AT through Owena.  The current cost estimate is for replacing the pavers with asphalt or concrete depending on what is acceptable by AT assets and the AC town centre team.  What is the expectation from the board? If the footpath on the whole road needs to be upgraded to concrete, there will be a significant cost and will need to be priced up by the contractor.	\$350,000 <b>A7</b>

#### Discussion

- An indicative budget of \$1,463,189 has been set for Waitākere Ranges Local Board 3-year term.
- The total cost of all the projects on the longlist is roughly \$2.8 million which means that there is insufficient funding to proceed with all projects on the longlist.
- The next slide goes over some recommendations and discussion/decisions on project/s that will
  not be funded this term.
- Decision report to be submitted in the next business meeting for budget allocations.



#### Decision

- <u>Decision requested:</u> Local board to decide on project/s that will be funded this term.
- Suggested Options:
- Suggested Projects 2, 3, 6, 1+4 (remaining
   Budget \$763k)
- Project 5 cost is beyond the boards budget.
- Project 4 Option 2 and 3 are beyond boards budget, but the Option 1 (Recommended in the investigation) of On-Road Cycle Path \$274,000 can be combined with

	1	Captain Scott Rd speed-calming	Between the intersections of Oates Road and Savoy Road	\$300,000
	2	Glengarry Road Footpath Improvement	32 Glengarry Rd, Glen Eden	\$300,000
	3	Godley Rd Driver feedback Sign	Near #207 Godley Rd, Titirangi	\$50,000
	4	G7 Glen Eden Train Station to Upper Waikumete Stream Walk and Cycleway (old LBTCF project)	Glen Eden Train Station	\$274,000
f	5	G1 Parrs Park to Sunnyvale shared path (old LBTCF project)	Parrs Park to Sunnyvale shared path	\$1,531,000
	6	Footpath upgrade: Glenmall Place	Glenmall Place, Glen Eden town centre	\$350,000

Project 1. Cycling facilities can be further investigated as part of the detailed feasibility investigation for these projects.





let's go there AT

#### **Prioritisation Criteria**

- As a reminder, projects that are funded using the LBTCF will meet the following criteria:
  - The project must be technically deliverable and within the road corridor.
  - Meets transport safety criteria.
  - Does not compromise the transport network.
  - Is not part of an asset renewal programme.
  - o projects outside the road corridor can be funded provided the projects support the connectivity of cycleways and footpaths within the transport network.

