

This map/plan is illustrative only and all information should be independently verified on site before taking any action. Copyright Auckland Council. Boundary information from LINZ (Crown Copyright Reserved). Whilst due care has been taken, Auckland Council gives no warranty as to the accuracy and completeness of any information on this map/plan and accepts no liability for any error, omission or use of the information. Height datum: Auckland 1946.

Upper Harbour election sign sites

Existing Site

Scale @ A4 1:50000



Created: Tuesday, 19 April 2016,6:03:16 p.m.

(W-UH2) Brigham Creek Road / Kauri Road junction



This aerial photograph identifies a location which is specified as a Council-controlled place available for the display of election signs. Irrespective of any changes since the photo was taken, the yellow zone is a general indication where the signs can be placed subject to the controls of the Auckland Council and Auckland Transport <u>Te Ture ā-Rohe mo nga Tohu 2022 / Signs Bylaw 2022</u>.

Conditions:

 A 10m clear zone must be kept from the edge of the road seal on Brigham Creek Road.

(W-UH3) Brigham Creek Road / Trig Road junction



This aerial photograph identifies a location which is specified as a Council-controlled place available for the display of election signs. Irrespective of any changes since the photo was taken, the yellow zone is a general indication where the signs can be placed subject to the controls of the Auckland Council and Auckland Transport <u>Te Ture ā-Rohe mo nga Tohu</u> 2022 / Signs Bylaw 2022.

Conditions:

 A 5m clear zone must be kept from the edge of the road seal on Brigham Creek Road.

(W-UH5) Kingsway Road



(W-UH6) Luckens Road



(W-UH7) Marina View Drive (1 of 3)



(W-UH8) Marina View Drive (2 of 3)



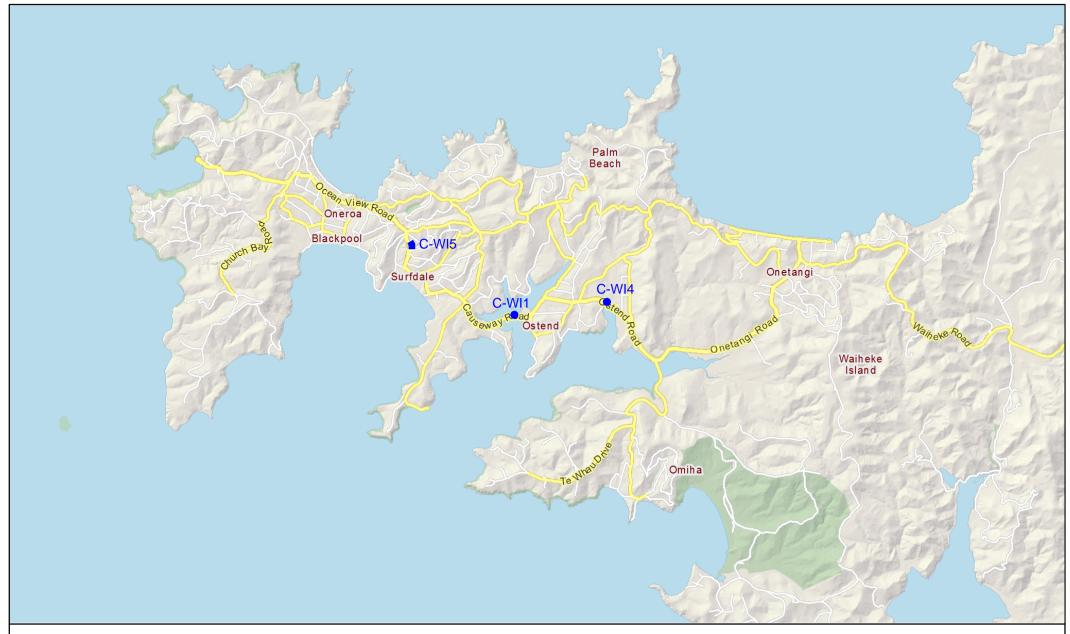
This aerial photograph identifies a location which is specified as a Council-controlled place available for the display of election signs. Irrespective of any changes since the photo was taken, the yellow zone is a general indication where the signs can be placed subject to the controls of the Auckland Council and Auckland Transport <u>Te Ture ā-Rohe mo nga Tohu 2022 / Signs Bylaw 2022</u>.

Conditions:

• This site has been identified as a V-shaped sign site.

(W-UH9) Marina View Drive (3 of 3)





This map/plan is illustrative only and all information should be independently verified on site before taking any action. Copyright Auckland Council. Boundary information from LINZ (Crown Copyright Reserved). Whilst due care has been taken, Auckland Council gives no warranty as to the accuracy and completeness of any information on this map/plan and accepts no liability for any error, omission or use of the information. Height datum: Auckland 1946.

Waiheke election sign sites


Existing Site

Scale @ A4 1:50000



Created: Tuesday, 19 April 2016,6:18:35 p.m.

(C-WI1) Causeway Road



(C-WI4) Ostend Road



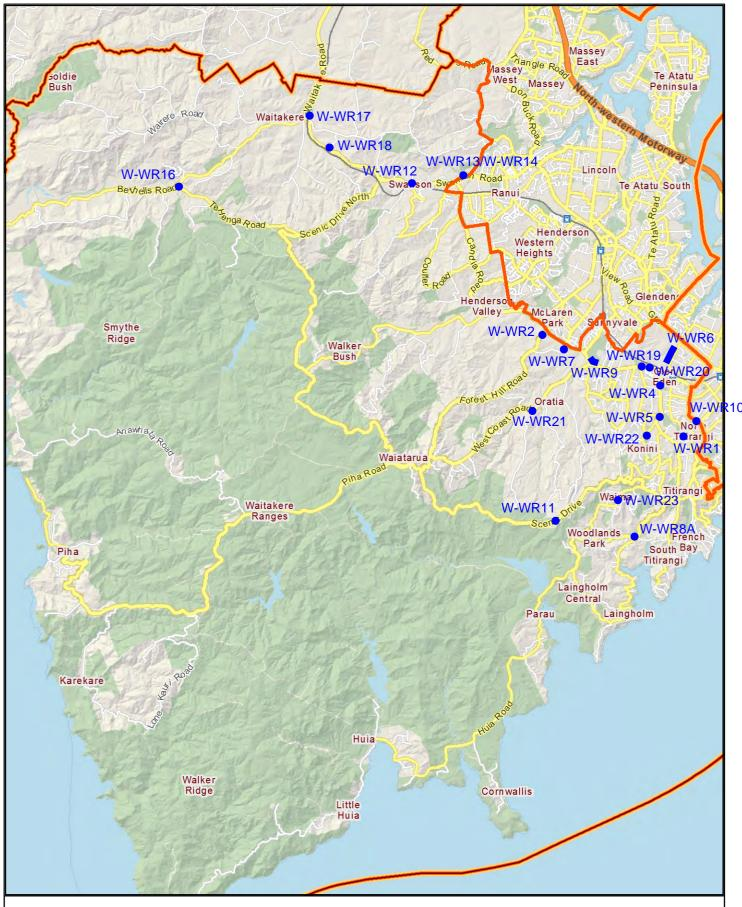
This aerial photograph identifies a location which is specified as a Council-controlled place available for the display of election signs. Irrespective of any changes since the photo was taken, the yellow zone is a general indication where the signs can be placed subject to the controls of the Auckland Council and Auckland Transport <u>Te Ture ā-Rohe mo nga Tohu</u> 2022 / Signs Bylaw 2022.

Conditions:

• This site has been identified as a V-Shaped sign site.

(C-WI5) Surfdale Road





This map/plan is illustrative only and all information should be independently verified on site before taking any action. Copyright Auckland Council. Boundary information from LINZ (Crown Copyright Reserved). Whilst due care has been taken, Auckland Council gives no warranty as to the accuracy and completeness of any information on this map/plan and accepts no liability for any error, omission or use of the information. Height datum: Auckland 1946.

Waitakere Ranges election sites

Existing Site

Scale @ A4 1:100000



Created: Wednesday, 20 April 2016,9:58:37 a.m.

(W-WR1) Atkinson Road



This aerial photograph identifies a location which is specified as a Council-controlled place available for the display of election signs. Irrespective of any changes since the photo was taken, the yellow zone is a general indication where the signs can be placed subject to the controls of the Auckland Council and Auckland Transport <u>Te Ture ā-Rohe mo nga Tohu 2022 / Signs Bylaw 2022</u>.

Conditions:

• Signs must keep clear of the frontage of the dwelling at 55 Atkinson Road.

(W-WR2) Forest Hill Road



This aerial photograph identifies a location which is specified as a Council-controlled place available for the display of election signs. Irrespective of any changes since the photo was taken, the yellow zone is a general indication where the signs can be placed subject to the controls of the Auckland Council and Auckland Transport <u>Te Ture ā-Rohe mo nga Tohu 2022 / Signs Bylaw 2022</u>.

Conditions:

• Signs must be placed at least 2m from the kerb block.

(W-WR4) Glendale Road (1 of 2)



(W-WR5) Glendale Road (2 of 2)



(W-WR6) Glenview Road (map 1 of 3)



This aerial photograph identifies a location which is specified as a Council-controlled place available for the display of election signs. Irrespective of any changes since the photo was taken, the yellow zone is a general indication where the signs can be placed subject to the controls of the Auckland Council and Auckland Transport <u>Te Ture ā-Rohe mo nga Tohu 2022 / Signs Bylaw 2022</u>.

- The signs can be placed from approximately 60m north of the chevron boards opposite the school boundary until about 20m back from the traffic signals at the intersection with Great North Road.
- Signs must not be placed in front of any gateways, including gateways that are grassed.
- Signs must be placed at least 2m from the kerb block.
- Signs cannot be placed farther south than opposite the northern end of the Glen Eden Primary school property.

(W-WR6) Glenview Road (map 2 of 3)



This aerial photograph identifies a location which is specified as a Council-controlled place available for the display of election signs. Irrespective of any changes since the photo was taken, the yellow zone is a general indication where the signs can be placed subject to the controls of the Auckland Council and Auckland Transport <u>Te Ture ā-Rohe mo nga Tohu 2022 / Signs Bylaw 2022</u>.

- The signs can be placed from approximately 60m north of the chevron boards opposite the school boundary until about 20m back from the traffic signals at the intersection with Great North Road.
- Signs must not be placed in front of any gateways, including gateways that are grassed.
- Signs must be placed at least 2m from the kerb block.
- Signs cannot be placed farther south than opposite the northern end of the Glen Eden Primary school property.

(W-WR6) Glenview Road (map 3 of 3)



This aerial photograph identifies a location which is specified as a Council-controlled place available for the display of election signs. Irrespective of any changes since the photo was taken, the yellow zone is a general indication where the signs can be placed subject to the controls of the Auckland Council and Auckland Transport <u>Te Ture ā-Rohe mo nga Tohu 2022 / Signs Bylaw 2022</u>.

- The signs can be placed from approximately 60m north of the chevron boards opposite the school boundary until about 20m back from the traffic signals at the intersection with Great North Road.
- Signs must not be placed in front of any gateways, including gateways that are grassed.
- Signs must be placed at least 2m from the kerb block.
- Signs cannot be placed farther south than opposite the northern end of the Glen Eden Primary school property.

(W-WR7) Holdens Road



(W-WR8A) Huia Road



This aerial photograph identifies a location which is specified as a Council-controlled place available for the display of election signs. Irrespective of any changes since the photo was taken, the yellow zone is a general indication where the signs can be placed subject to the controls of the Auckland Council and Auckland Transport <u>Te Ture ā-Rohe mo nga Tohu 2022 / Signs Bylaw 2022</u>.

Conditions:

Signs must be placed at least 2m from the kerb block.

Note:

• There is no on-street parking in the immediate vicinity of this site.

(W-WR9) Parrs Cross Road / West Coast Road junction



This aerial photograph identifies a location which is specified as a Council-controlled place available for the display of election signs. Irrespective of any changes since the photo was taken, the yellow zone is a general indication where the signs can be placed subject to the controls of the Auckland Council and Auckland Transport <u>Te Ture ā-Rohe mo nga Tohu 2022 / Signs Bylaw 2022</u>.

Note:

• There is no on-street parking in the immediate vicinity of this site

(W-WR10) Pleasant Road



This aerial photograph identifies a location which is specified as a Council-controlled place available for the display of election signs. Irrespective of any changes since the photo was taken, the yellow zone is a general indication where the signs can be placed subject to the controls of the Auckland Council and Auckland Transport <u>Te Ture ā-Rohe mo nga Tohu 2022 / Signs Bylaw 2022</u>.

Conditions:

• Signs must be kept clear of the traffic sign located at the point marked by a red circle.

(W-WR11) Scenic Drive



This aerial photograph identifies a location which is specified as a Council-controlled place available for the display of election signs. Irrespective of any changes since the photo was taken, the yellow zone is a general indication where the signs can be placed subject to the controls of the Auckland Council and Auckland Transport <u>Te Ture ā-Rohe mo nga Tohu</u> 2022 / Signs Bylaw 2022.

Conditions:

 Signs must be placed at least 3m from the footpath on the western edge of the site to avoid obstructing visibility.

Note:

• There is no on-street parking in the immediate vicinity of this site.

(W-WR12) Swanson Road (1 of 3)



This aerial photograph identifies a location which is specified as a Council-controlled place available for the display of election signs. Irrespective of any changes since the photo was taken, the yellow zone is a general indication where the signs can be placed subject to the controls of the Auckland Council and Auckland Transport <u>Te Ture ā-Rohe mo nga Tohu 2022 / Signs Bylaw 2022</u>.

Conditions:

Signs must be placed at least 2m from the kerb block.

(W-WR13) Swanson Road (2 of 3)



This aerial photograph identifies a location which is specified as a Council-controlled place available for the display of election signs. Irrespective of any changes since the photo was taken, the yellow zone is a general indication where the signs can be placed subject to the controls of the Auckland Council and Auckland Transport <u>Te Ture ā-Rohe mo nga Tohu 2022 / Signs Bylaw 2022</u>.

Conditions:

Signs must be placed at least 2m from the kerb block.

(W-WR14) Swanson Road (3 of 3)



This aerial photograph identifies a location which is specified as a Council-controlled place available for the display of election signs. Irrespective of any changes since the photo was taken, the yellow zone is a general indication where the signs can be placed subject to the controls of the Auckland Council and Auckland Transport <u>Te Ture ā-Rohe mo nga Tohu 2022 / Signs Bylaw 2022</u>.

Conditions:

Signs must be placed at least 2m from the kerb block.

(W-WR16) Te Henga Road



This aerial photograph identifies a location which is specified as a Council-controlled place available for the display of election signs. Irrespective of any changes since the photo was taken, the yellow zone is a general indication where the signs can be placed subject to the controls of the Auckland Council and Auckland Transport <u>Te Ture ā-Rohe mo nga Tohu 2022 / Signs Bylaw 2022</u>.

Note:

- There is no on-street parking in the immediate vicinity of this site.
- Limited space on this site due to drip lines of trees.

(W-WR17) Township Road



This aerial photograph identifies a location which is specified as a Council-controlled place available for the display of election signs. Irrespective of any changes since the photo was taken, the yellow zone is a general indication where the signs can be placed subject to the controls of the Auckland Council and Auckland Transport <u>Te Ture ā-Rohe mo nga Tohu 2022 / Signs Bylaw 2022</u>.


Conditions:

• This site has been identified as a V-shaped sign site.

Note:

• There is no on-street parking in the immediate vicinity of this site.

(W-WR18) Waitakere Road / Northfield Road junction



This aerial photograph identifies a location which is specified as a Council-controlled place available for the display of election signs. Irrespective of any changes since the photo was taken, the yellow zone is a general indication where the signs can be placed subject to the controls of the Auckland Council and Auckland Transport <u>Te Ture ā-Rohe mo nga Tohu</u> 2022 / Signs Bylaw 2022.

- Signs must be west facing only due to the short visibility distance to the designated area from the eastern approach, the 80km/h speed limit and poor safety record along Waitakere Road.
- Signs must be a minimum of 500mm clear of the turning area.

(W-WR19) West Coast Road (1 of 3)



(W-WR20) West Coast Road (2 of 3)



This aerial photograph identifies a location which is specified as a Council-controlled place available for the display of election signs. Irrespective of any changes since the photo was taken, the yellow zone is a general indication where the signs can be placed subject to the controls of the Auckland Council and Auckland Transport <u>Te Ture ā-Rohe mo nga Tohu</u> 2022 / Signs Bylaw 2022.

Conditions:

Signs must be placed at least 2m from the kerb block.

Note:

There is no on-street parking in the immediate vicinity of this site.

(W-WR21) West Coast Road (3 of 3)

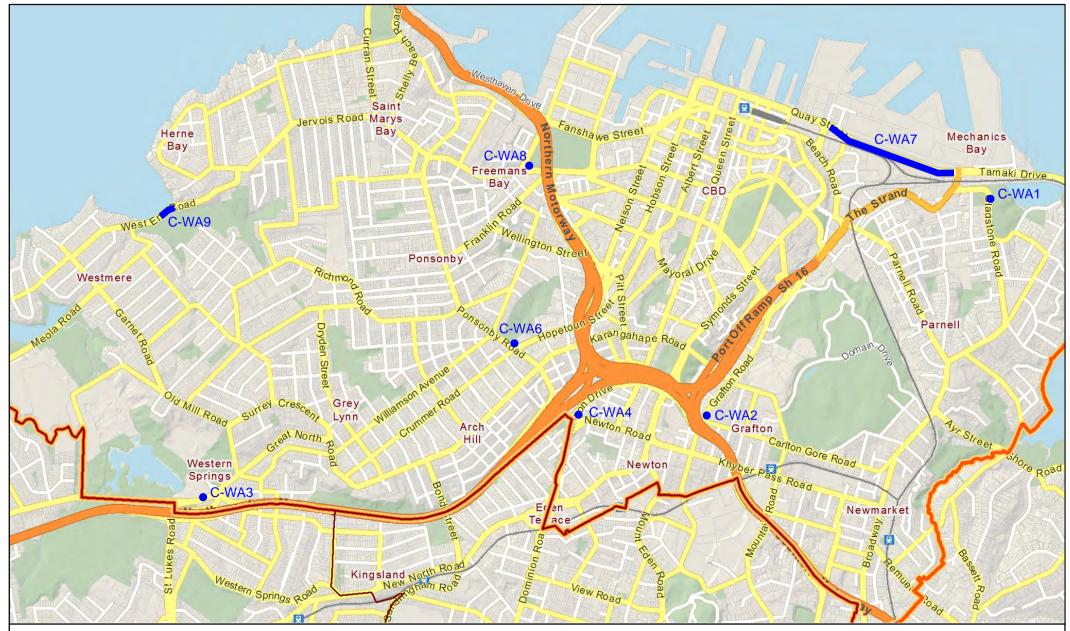


(W-WR22) Withers Road



(W-WR23) Woodlands Park Road





This map/plan is illustrative only and all information should be independently verified on site before taking any action. Copyright Auckland Council. Boundary information from LINZ (Crown Copyright Reserved). Whilst due care has been taken, Auckland Council gives no warranty as to the accuracy and completeness of any information on this map/plan and acception is liability for any error, omission or use of the information. Height datum: Auckland 1946.

Waitemata election sign sites

Existing Site

Scale @ A4 1:25000



Created: Wednesday, 20 April 2016,12:40:13 p.m.


(C-WA1) Gladstone Road



(C-WA2) Grafton Road



(C-WA3) Great North Road



(C-WA4) Ian McKinnon Drive / Newton Road junction



This aerial photograph identifies a location which is specified as a Council-controlled place available for the display of election signs. Irrespective of any changes since the photo was taken, the yellow zone is a general indication where the signs can be placed subject to the controls of the Auckland Council and Auckland Transport <u>Te Ture ā-Rohe mo nga Tohu 2022</u> / <u>Signs Bylaw 2022</u>.

Note:

• There is no on-street parking in the immediate vicinity of this site.

(C-WA6) Ponsonby Road / Hopetoun Street junction

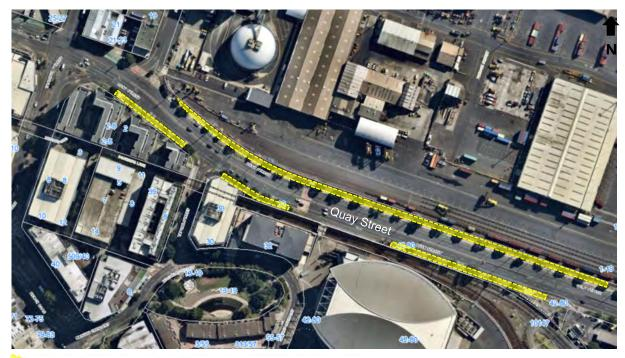


This aerial photograph identifies a location which is specified as a Council-controlled place available for the display of election signs. Irrespective of any changes since the photo was taken, the yellow zone is a general indication where the signs can be placed subject to the controls of the Auckland Council and Auckland Transport <u>Te Ture ā-Rohe mo nga Tohu 2022</u> / <u>Signs Bylaw 2022</u>.

Conditions:

This site has been identified as a V-Shaped sign site.

(C-WA7) Quay Street





(C-WA8) Victoria Park



This aerial photograph identifies a location which is specified as a Council-controlled place available for the display of election signs. Irrespective of any changes since the photo was taken, the yellow zone is a general indication where the signs can be placed subject to the controls of the Auckland Council and Auckland Transport <u>Te Ture ā-Rohe mo nga Tohu 2022</u> / <u>Signs Bylaw 2022</u>.

Conditions:

 This site has been identified as a closed landfill or potential closed landfill. Refer to the protocol for sign installation and removal in potentially contaminated sites, available on the website.

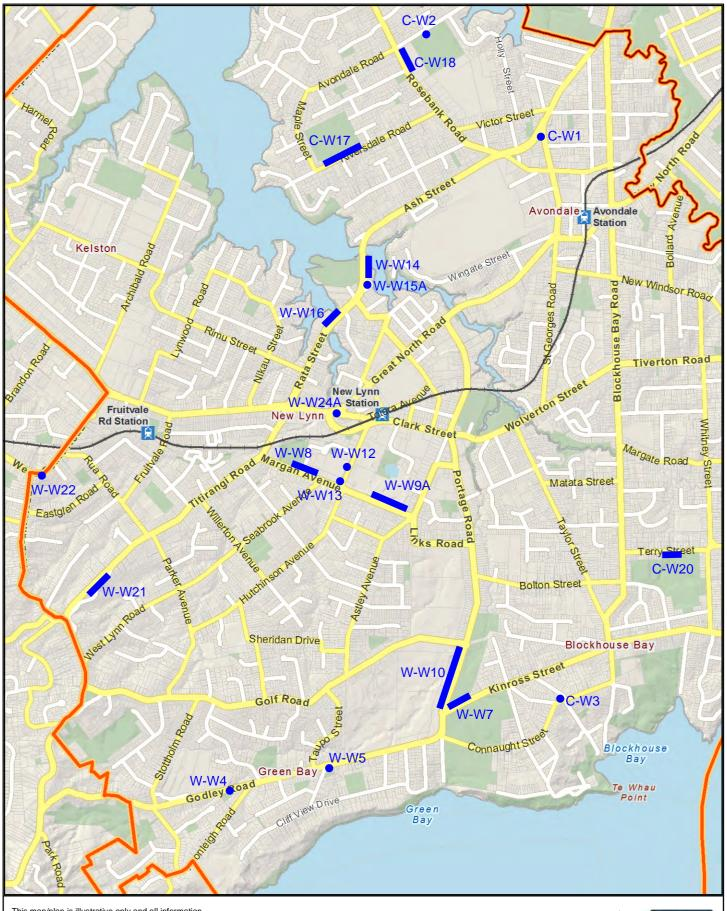
(C-WA9) West End Road



This aerial photograph identifies a location which is specified as a Council-controlled place available for the display of election signs. Irrespective of any changes since the photo was taken, the yellow zone is a general indication where the signs can be placed subject to the controls of the Auckland Council and Auckland Transport <u>Te Ture ā-Rohe mo nga Tohu 2022</u> / <u>Signs Bylaw 2022</u>.

Conditions:

- This site has been identified as a closed landfill or potential closed landfill. Refer to the protocol for sign installation and removal in potentially contaminated sites, available on the website.
- This site has been identified as a V-Shaped sign site.



This map/plan is illustrative only and all information should be independently verified on site before taking any action. Copyright Auckland Council. Boundary information from LINZ (Crown Copyright Reserved). Whilst due care has been taken, Auckland Council gives no warranty as to the accuracy and completeness of any information on this map/plan and accepts no liability for any error, omission or use of the information. Height datum: Auckland 1946.

Whau election sign sites




Existing Site

Scale @ A4 1:25000

Created: Monday, 25 January 2016,3:08:29 p.m.

(C-W1) Ash Street / Great North Road junction



(C-W2) Eastdale Road



(C-W3) Gilfillan Street



(W-W4) Godley Road



This aerial photograph identifies a location which is specified as a Council-controlled place available for the display of election signs. Irrespective of any changes since the photo was taken, the yellow zone is a general indication where the signs can be placed subject to the controls of the Auckland Council and Auckland Transport <u>Te Ture ā-Rohe mo nga Tohu 2022 / Signs Bylaw 2022</u>.

Conditions:

• Signs need to be placed behind the chain fence within the reserve.

(W-W5) Godley Road / Vardon Road junction



This aerial photograph identifies a location which is specified as a Council-controlled place available for the display of election signs. Irrespective of any changes since the photo was taken, the yellow zone is a general indication where the signs can be placed subject to the controls of the Auckland Council and Auckland Transport <u>Te Ture ā-Rohe mo nga Tohu 2022 / Signs Bylaw 2022</u>.

Note:

Limited space on this site due to drip lines of trees.

(W-W7) Kinross Street



(W-W8) Margan Avenue (1 of 2)



(W-W9A) Margan Avenue (2 of 2)



This aerial photograph identifies a location which is specified as a Council-controlled place available for the display of election signs. Irrespective of any changes since the photo was taken, the yellow zone is a general indication where the signs can be placed subject to the controls of the Auckland Council and Auckland Transport <u>Te Ture ā-Rohe mo nga Tohu 2022 / Signs Bylaw 2022</u>.

Condition:

• Signs must be placed at least 2m from the kerb block.

(W-W10) Portage Road



This aerial photograph identifies a location which is specified as a Council-controlled place available for the display of election signs. Irrespective of any changes since the photo was taken, the yellow zone is a general indication where the signs can be placed subject to the controls of the Auckland Council and Auckland Transport <u>Te Ture ā-Rohe mo nga Tohu</u> 2022 / Signs Bylaw 2022.

Conditions:

- This site has been identified as a V-shaped sign site.
- Signs must be placed at least 2m from the kerb block.

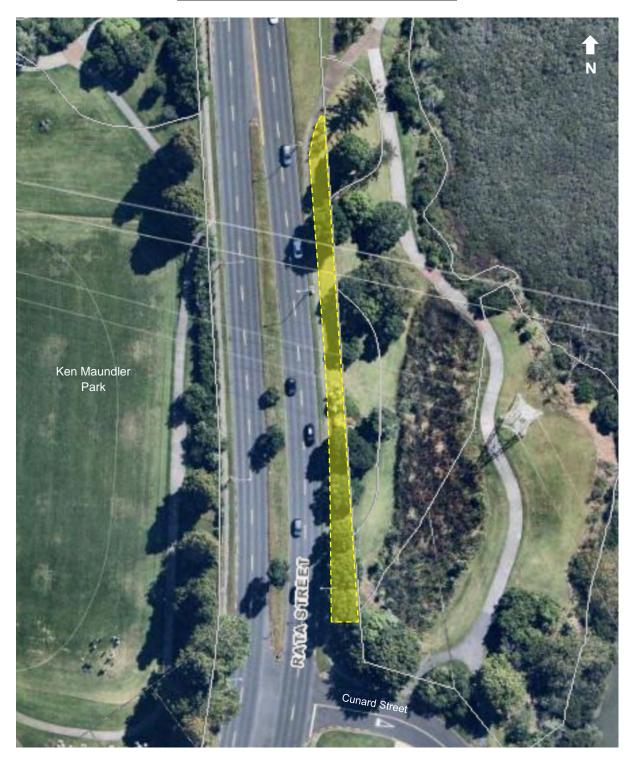
(W-W12) Rankin Avenue (1 of 2)




(W-W13) Rankin Avenue (2 of 2)



(W-W14) Rata Street (1 of 3)



(W-W15A) Rata Street (2 of 3)



(W-W16) Rata Street (3 of 3)



This aerial photograph identifies a location which is specified as a Council-controlled place available for the display of election signs. Irrespective of any changes since the photo was taken, the yellow zone is a general indication where the signs can be placed subject to the controls of the Auckland Council and Auckland Transport <u>Te Ture ā-Rohe mo nga Tohu 2022 / Signs Bylaw 2022</u>.

Conditions:

 This site has been identified as a closed landfill or potential closed landfill. Refer to the protocol for sign installation and removal in potentially contaminated sites, available on the website.

(C-W17) Riversdale Road



(C-W18) Rosebank Road



This aerial photograph identifies a location which is specified as a Council-controlled place available for the display of election signs. Irrespective of any changes since the photo was taken, the yellow zone is a general indication where the signs can be placed subject to the controls of the Auckland Council and Auckland Transport <u>Te Ture ā-Rohe mo nga Tohu</u> 2022 / Signs Bylaw 2022.

Condition:

• Signs must be placed at least 2m from the kerb block.

(C-W20) Terry Street



This aerial photograph identifies a location which is specified as a Council-controlled place available for the display of election signs. Irrespective of any changes since the photo was taken, the yellow zone is a general indication where the signs can be placed subject to the controls of the Auckland Council and Auckland Transport <u>Te Ture ā-Rohe mo nga Tohu</u> 2022 / Signs Bylaw 2022.

Condition:

 This site has been identified as a closed landfill or potential closed landfill. Refer to the protocol for sign installation and removal in potentially contaminated sites, available on the website.

(W-W21) Titirangi Road



(W-W22) West Coast Road



(W-W24A) Todd Triangle

