UNITARY PLAN UPDATE REQUEST MEMORANDUM

TO Warren Maclennan, Manager, Plans and Places, Regional,

North, West and Islands

FROM Alison Pye, Principal Planner, Plans and Places, Regional,

North, West and Islands

DATE 12 July 2022

SUBJECT Partial uplift of Designation in accordance with s182

of the Resource Management Act of the Auckland Unitary Plan (AUP) Operative in part (15 November

2016)

	m requests an update to Aւ date – designation alterati		ative in part
Chapter	Chapter K - Designation		
Section	First Gas Ltd		
Designation or			
Designation # 9101	Taupaki to Topuni Gas	Pipeline	
Locations:	102 Amreins Road, Tau	ıpaki to 109 Vipond Road,	Topuni
	relates to land that is no	ow deemed surplus to desi n 9101 that is no longer re	aupaki to Topuni Gas Pipeline' ignation. equired relates to the following
	The part of Designation 9101 that is no lor	nger required relates to the following site addresse	es and legal descriptions:
	Address	Legal Description	Removal of Designation
	527 Woodcocks Rd	Lot 1 DP 545578	Full removal
	521 Woodcocks Road	Lot 2 DP 545578	Full removal
	74 Wyllie Rd	Lot 4 DP 329024	Full removal
	40 Wyllie Rd	Lot 2 DP 199822	Full removal
	317 Woodcocks Rd	Lot 4 DP 473587	Full removal
	Auckland Council, (As indicated in image below)	Lot 3 DP 437211	Full removal
	127 Woodcocks Road	Part Allot 62 PSH OF Mahurangi	Full removal
	20 Mason Heights	Lot 2 DP 336865	Full removal
	42 Mason Heights	Lot 1 DP 336865	Full removal
	41A Mason Heights	Lot 52 DP 563550	Full removal
	41 Mason Heights	Lot 51 DP 563550	Full removal
	39 Mason Heights	Lot 50 DP 563550	Full removal
	4 Lachlan Thompson Drive	Lot 500 DP 563550	Full removal
	4 Lachlan Thompson Drive	Lot 54 DP 563550	Full removal
	73 Woodcocks Road	Lot 1 DP 166891	Full removal
	71 Woodcocks Road	Lot 1 DP 568070	Full removal
Lapse Date	N/A	<u> </u>	
Purpose	Gas transmission pipeli	ne	
Changes to text (shown in underline and strikethrough)	N/A		



Changes to diagrams	N/A
Changes to spatial data	Refer to Team Leader approved Section 182 report (Attachment 1) Amend GIS layer in AUP – Designation 9101 - Taupaki to Topuni Gas Pipeline to remove the designation from the locations listed above.
Attachments	Attachment 1: Section 182 Report Attachment 2: First Gas Limited s182 Notice of Removal Attachment 3: Further information provided 5 July 2022 - legal descriptions Attachment 4: Corrections to addresses referenced to legal descriptions Attachment 5: Updated GIS Viewer

Prepared by: Alison Pye, Senior Policy Planner, Plans and Places, Regional, North, West and Islands	Text Entered by: Planning Technician
Signature: Him &	Signature: N/A
Maps prepared by: Natalia Liana Geospatial Specialist	Reviewed by: Peter Vari, Team Leader, Plans and Places, Regional, North, West and Islands
Signature:	Signature: PVari
Signed off by: Warren Maclennan Manager Plans and Places, Regional, North, West and Islands	
Signature: Wenat Maclina.	

Attachment 1: Section 182 Report

Partial removal of a designation under section 182 of the Resource Management Act 1991



To: Peter Vari, Team Leader, Plans and Places, Regional, North, West and Islands

From: Alison Pye, Senior Policy Planner, Plans and Places, Regional, North, West and Islands

Date: 8 July 2022

Subject: Partial removal of Designation 9101 Taupaki to Topuni Pipeline in the Auckland Unitary

Plan.

Summary

Auckland Council has received a request from First Gas Limited under section 182 of the Resource Management Act 1991 (RMA), dated 22 June 2022, to remove in part Designation Designation 9101 Taupaki to Topuni Pipeline.

A section 182(1) request is required to uplift the existing designation in in part from land which has been deemed surplus by the First Gas Limited.

Auckland Council, as the territorial authority, is required to amend its district plan, without using the process in Schedule 1, as soon as reasonably practicable after receiving a Section 182 request unless it considers that the effect of the removal of part of the designation on the remaining designation is more than minor.

It is recommended that the partial removal be accepted.

Recommendation

 That the section 182 request from First Gas Ltd for the partial removal of Designation Designation 9101 Taupaki to Topuni Pipeline in the Auckland Unitary Plan be accepted for the following reasons:

First Gas Limited has advised that this part of the designation is no longer required as it no longer anticipates the development of its network in this locality.

2. That Designation 9101 Taupaki to Topuni Pipeline be partially removed, as soon as reasonably practicable, in the Designation overlay in the Auckland Unitary Plan.

1. Description

1.1. References

Designation number:	Designation 9101 (Taupaki to Topuni Pipeline)
Lodgement date:	22 June 2022
Requiring authority:	First Gas Limited

Reporting officer:	Alison Pye, Senior Policy Planner, Plans and Places, Regional, North, West and Islands
Site address:	102 Amreins Road, Taupaki to 109 Vipond Road, Topuni
UP Zoning:	Rural – Rural Production zone Future Urban Zone Business – Light Industry zone Open space – Conservation zone Water zone

2.0 Background

2.1 Details of designation

Designation 9101 is identified in the AUP designation Schedule in Chapter K designations for First Gas Limited:

Designation Schedule - (First Gas Limited)

Number	Purpose	Location
9100	Gas transmission pipeline	102 Amreins Road, Taupaki to Inland Road (near Kaipara Coast Highway), Kaukapakapa
9101	Gas transmission pipeline	102 Amreins Road, Taupaki to 109 Vipond Road, Topuni
9102	Gas transmission pipeline	100 Highbrook Drive, Waiouru Peninsula to 102 Amreins Road, Taupaki
9104	Gas transmission pipeline	Mill Road (Waikato District Council boundary), Pukekohe to 65 Highbrook Drive, East Tamaki

9101 Taupaki to Topuni Gas Pipeline

Designation Number	9101
Requiring Authority	First Gas Limited
Location	102 Amreins Road, Taupaki to 109 Vipond Road, Topuni
Rollover Designation	Yes
Legacy Reference	Designation 619, Auckland City Council District Plan (Rodney Section) 2011
Lapse Date	Given effect to (i.e. no lapse date)

Designation 9101 is currently shown in the AUP GIS maps as follows:



1.2 Land affected by removal

The extent of the designation which is to be partially removed is shown in Figure 1 below. The part of the designation no longer required is the area located between the two arrows.



Figure 1: Part Designation 9101 no longer required by First Gas Limited

The legal description of the sites¹ from which the designation is to be removed is set out in Table 1 below:

Table 1: partial uplift of Designaiton 9101 - site addresses and legal descriptions

The part of Designation 9101 that is no longer required relates to the following site addresses and legal descriptions: Address Legal Description Removal of Designation 527 Woodcocks Rd Lot 1 DP 545578 Full removal 521 Woodcocks Road Lot 2 DP 545578 Full removal 74 Wyllie Rd Lot 4 DP 329024 Full removal 40 Wyllie Rd Lot 2 DP 199822 Full removal 317 Woodcocks Rd Lot 4 DP 473567 Full removal Auckland Council, (As indicated in image Lot 3 DP 437211 Full removal 127 Woodcocks Road Part Allot 62 PSH OF Mahurangi Full removal 20 Mason Heights Lot 2 DP 336865 Full removal 42 Mason Heights Lot 1 DP 336865 Full removal 41A Mason Heights Lot 52 DP 563550 Full removal 41 Mason Heights Lot 51 DP 563550 Full removal Lot 50 DP 563550 39 Mason Heights Full removal Lot 500 DP 563550 4 Lachlan Thompson Drive Full removal 4 Lachlan Thompson Drive Lot 54 DP 563550 73 Woodcocks Road Lot 1 DP 166891 Full removal 71 Woodcocks Road Lot 1 DP 566070 Full removal

¹ Confirmed in emails from Brad Moore to Auckland Council (Alison Pye) dated 5 July 2022 and 7 July. (refer Attachments B and C to this report).

1.3 Delegated authority to consider alterations to designations

The Team Leader – Planning, Regional, North, West and Islands (Plans and Places Tier 5) has delegated authority, in accordance with Schedule 2A of the Auckland Council Delegations: Chief Executive Officer (updated May 2022), to exercise the Council's functions, powers, duties and discretions under the Resource Management Act 1991 in relation to Section 182 to approve a removal of a designation.

The section 182 request to remove the designation can therefore be considered by the Team Leader – Mr Peter Vari, (Plans and Places Tier 5) and accepted or declined.

1.4 Relevant Statutory Provisions

Section 182 of the RMA allows a requiring authority to remove a designation or part of a designation if it no longer wants it. This section also applies to a notice by a territorial authority, to withdraw its own designation or part of a designation within its own district.

Section 182(2) states that as soon as reasonably practicable the territorial authority shall, without using the process in Schedule 1, amend its district plan accordingly. If the territorial authority considers that the effect of the removal of part of a designation on the remaining designation is more than minor, it may, within 20 working days of receipt of a section 182 notice, decline to remove that part of the designation.

It is considered that First Gas Limited has provided sufficient justification for the partial removal of Designation Designation 9101 Taupaki to Topuni Pipeline for the following reasons:

- First Gas Limited has advised that the decision to remove (in part) Designation 9101 has been taken because development of the network in this locality is no longer anticipated.
- The partial removal of Designation 9101 on the operation of the remainder of the designation will be negligible or have no impact.

2.0 Recommendation

That pursuant to Section 182 of the Resource Management Act 1991 that the partial removal of Designation Designation 9101 Taupaki to Topuni Pipeline be **accepted** and the Auckland Unitary Plan Operative in part designation overlay be amended accordingly.

PreparedAlison Pye,AcceptedPeter Vari,by:Senior Policy Planner, Plans andby:Team Leader

Places, Regional, North, West Plans and Places, Regional, North,

and Islands West and Islands

Signature: Signature:

Date: 08/07/2022 11/7/2022

SCHEDULE OF ATTACHMENTS:

Attachment A First Gas Limited s182 Notice of Removal

Attachment B Further information provided 5 July 2022 - legal descriptions
Attachment C Corrections to addresses referenced to legal descriptions

Attachment 2: First Gas Limited s182 Notice of Removal

22 June 2022

Auckland Council Private Bag 92300 Victoria Street West Auckland 1142 First Gas Limited 42 Connett Road West, Bell Block Private Bag 2020, New Plymouth, 4342 New Zealand

P +64 6 755 0861 **F** +64 6 759 6509

Attention: Auckland Unitary Plan Team

Dear Sir/Madam

NOTICE OF REMOVAL OF PART OF DESIGNATION 9101, AUCKLAND UNITARY PLAN

In accordance with s182 of the Resource Management Act, First Gas Limited seeks to withdraw part of the designation 9101 as identified in the Auckland Unitary Plan, to align the designation boundaries with the gas pipeline. The designation is identified as 'Taupaki to Topuni Gas Pipeline', and is located at 102 Amreins Road, Taupaki to 109 Vipon Road, Topuni. Form 23 is attached for completeness.

The reason for this part removal is that First Gas Limited no longer anticipate the development of its network in this locality. The part of the designation no longer required is the area located between the Warkworth Delivery Point (located at Lot 1 DP 379568) and Warkworth Town (located at Lot 1 DP 566070), illustrated below in Figure 1, by the area between the two arrows:



Figure 1: Part Designation 9101 no longer required by First Gas Limited

First Gas Limited hereby requests the territorial authority to amend the district plan accordingly as required by section 182 of the Resource Management Act 1991.

First Gas Limited has identified that there are no other parties affected by the part removal of this designation.

If you require any additional information, or wish to discuss any of the above, please do not hesitate to contact me.

Yours faithfully,

on behalf of the requiring authority Brad Moore

Stakeholder Engagement Officer

Form 23

Notice of removal of part of designation

Sections 182 and 196, Resource Management Act 1991

To Auckland Council

And to

- ASF Trustee Company Limited, Lot 1 DP 545578, C/- Arne Frizzell, 28 Anne Burton Drive, Warkworth, Warkworth, 0910, New Zealand
- Lynette Maree Dunn, Trevor Patrick Smith, 521 Woodcocks Road, Lot 2 DP 545578
- Christopher Newton Spargo, Elva Jean Travers, Keith Sinel Travers, Lot 4 DP 329024 c/- Strong Chartered Accountants Ltd, Unit 2, 1c Molesworth Drive, Mangawhai, Mangawhai, 0505, New Zealand
- Her Majesty The Queen, Lot 2 DP 199822 c/- QEII National Trust, Level 4, FX Networks House 138 The Terrace. PO Box 3341. Wellington 6140. New Zealand
- John Teignmouth Wynyard, Lot 4 DP 473567 c/- 317 Woodcocks Road, Rd 1, Warkworth, 0981, New Zealand
- Auckland Council, Lot 3 DP 437211
- Albert Guy Matches, JT Trustee Co Limited, 127 Woodcocks Road, Part Allot 62 PSH OF Mahurangi
- Barry Blennerhassett, Lorraine Margaret Blennerhassett, 20 Mason Heights, Lot 2 DP 336865 c/- COVISORY C & A LIMITED PARTNERSHIP, 12a Jack Conway Avenue, Manukau, Auckland, 2246, New Zealand
- Darrel Beazley, Kim Felicity Beazley, 42 Mason Heights, Lot 1 DP 336865
- Brian Edward Neil Judge, Deborah Jane Judge, Judge Trustee Limited, 41A Mason Heights, Lot 52 DP 563550
- Joehan Daniel Ewen, Nicole Monica Ewen, 41Mason Heights, Lot 51 DP 563550
- NGRE Trustee Limited, 39 Mason Heights, Lot 50 DP 563550
- Woodcocks Property Limited, Lot 500 DP 563550 c/- CLAYMORE PARTNERS LIMITED, Level 2, Claymore House, 63 Fort Street, Auckland 1010, 0000 NEW ZEALAND
- Kirstyn Leigh McNeil, 4 Lachlan Thompson Drive, Lot 54 DP 563550 c/- 1553
 State Highway 30, Rd 2, Whakatane, NZ, 3192
- Core Builders Composites Limited, 73 Woodcocks Road, Lot 1 DP 166891
- Bryce Walton Nicholls, Carol Louise Cindy Sutherland, Ross Keith Sutherland, 63 Woodcocks Road, Lot 1 DP 566070 c/- Bavage Chapman Limited, 51a Morrison Drive, Warkworth 0910

First Gas Limited gives notice that it no longer requires part of the following designation:

Designation 9101 as identified in the Auckland Unitary Plan, to align the designation boundaries with the gas pipeline. The designation is to be removed from Warkworth Town (located at Lot 1 DP 566070) until the Warkworth Delivery Point (located at Lot 1 DP 379568).

First Gas Limited requests the unitary authority to amend the unitary plan accordingly as required by section 182 of the Resource Management Act 1991.

•	٠	•	•	٠	•	•	٠	•	•	٠	•	•	٠	•	•	٠	•	•	٠	•	•	٠	٠	•	•	٠	

Signature on behalf of requiring authority

22 June 2022

.....

Date

Address for service of requiring authority:

First Gas Limited, 17A Maui Street, Pukete, Hamilton, Waikato, 3200, New Zealand

P 06 215 4445 Email: brad.moore@firstgas.co.nz

Contact person: Brad Moore, Stakeholder Engagement Officer

Attachment 3: Further information provided 5 July 2022 - legal descriptions

From: Brad Moore
To: Alison Pye

Subject: FW: Partial uplift Designation 9101 Taupaki to Topuni Pipeline

Date: Tuesday, 5 July 2022 12:02:49 pm

Attachments: image006.png

image007.png image008.png image009.png

Hi Alison,

Further to our conversation yesterday on the item above. Information table as requested below

I can also confirm that there is no infrastructure on the identified sites, as in, the designation has not been given effect to on these sites. The effect from the uplift of the designation from the identified sites will have negligible or no impact on the operation of the remainder of the network.

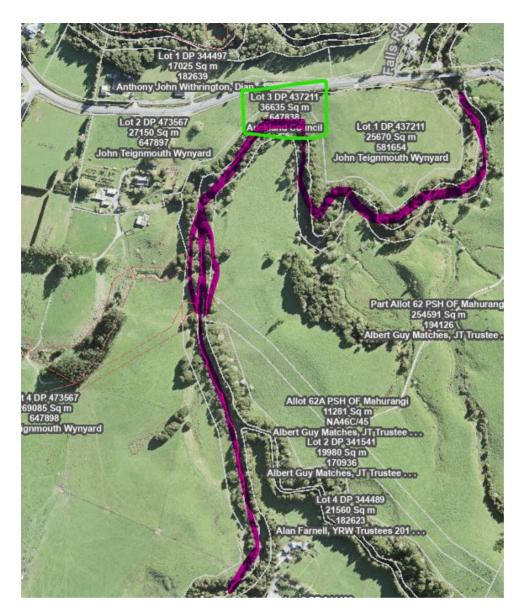
I assume this legal description is sufficient but please let me know if anything further is required

Kind Regards

Brad 027 299 0912

The part of Designation 9101 that is no longer required relates to the following site addresses and legal descriptions:

Address	Legal Description	Removal of Designation
527 Woodcocks Rd	Lot 1 DP 545578	Full removal
521 Woodcocks Road	Lot 2 DP 545578	Full removal
74 Wyllie Rd	Lot 4 DP 329024	Full removal
40 Wyllie Rd	Lot 2 DP 199822	Full removal
317 Woodcocks Rd	Lot 4 DP 473567	Full removal
Auckland Council, (As indicated in image below)	Lot 3 DP 437211	Full removal
127 Woodcocks Road	Part Allot 62 PSH OF Mahurangi	Full removal
20 Mason Heights	Lot 2 DP 336865	Full removal
42 Mason Heights	Lot 1 DP 336865	Full removal
41A Mason Heights	Lot 52 DP 563550	Full removal
41 Mason Heights	Lot 51 DP 563550	Full removal
39 Mason Heights	Lot 50 DP 563550	Full removal
35 Mason Heights	Lot 500 DP 563550	Full removal
4 Lachlan Thompson Drive	Lot 54 DP 563550	Full removal
73 Woodcocks Road	Lot 1 DP 166891	Full removal
63 Woodcocks Road	Lot 1 DP 566070	Full removal



Brad Moore

Stakeholder Engagement Officer

17a Maui Street, Pukete, Hamilton, Waikato, 3200 <u>06 215 4445</u> <u>1+64 27 299 0912</u> firstgas.co.nz

Firstgas

The information contained in this e-mail is confidential and may be legally privileged. If you have received it in error, you may not read, use, copy or disclose this email. If you are not the intended recipient, please let us know by reply e-mail immediately and then delete this email from your system. We shall not be responsible for any changes to, or interception of, this email or any attachment after it leaves our information systems. We accept no responsibility for viruses or defects in this email or any attachments

From: Alison Pye <Alison.Pye@aucklandcouncil.govt.nz>

Sent: Monday, 4 July 2022 12:59 pm

To: Brad Moore <Brad.Moore@firstgas.co.nz>

Subject: Partial uplift Designation 9101 Taupaki to Topuni Pipeline

Warning: External email

Hi Brad

RE: Request from First Gas Limited for partial uplift of designation 9101 Taupaki to Topuni

Pipeline

As discussed by phone, I am processing the request from First Gas Limited for partial uplift of designation 9101 Taupaki to Topuni Pipeline.

I am in receipt of the application including a map of the area from which the designation is to be uplifted.

To ensure the uplift is applied correctly, could you provide a table (example template below) with the site addresses, legal description and extent of designation uplift being sought:

The part of Designation 91 addresses and legal descrip	01 that is no longer required otions:	relates to the following site
Address	Legal Description	Removal of Designation
		Full removal
		Full removal

Please can you also confirm that there is no infrastructure on the identified sites (i.e., the designation has not been given effect to on these sites) and that the effect of the uplift of the designation from the identified sites will have negligible or no impact on the operation of the remainder of the network.

Many thanks

Alison

Alison Pye | Senior Policy Planner

Plans & Places | Chief Planning Office
Te Kaunihera o Tāmaki Makaurau | Auckland Council



CAUTION: This email message and any attachments contain information that may be confidential and may be LEGALLY PRIVILEGED. If you are not the intended recipient, any use, disclosure or copying of this message or attachments is strictly prohibited. If you have received this email message in error please notify us immediately and erase all copies of the message and attachments. We do not accept responsibility for any viruses or similar carried with

our email, or any effects our email may have on the recipient computer system or network. Any views expressed in this email may be those of the individual sender and may not necessarily reflect the views of Council.

Attachment 4: Corrections to addresses referenced to legal descriptions

From: Alison Pye
To: Alison Pye

Subject: FW: Minor correction to list of addresses/legal descriptions provided - RE: Partial uplift Designation 9101

Taupaki to Topuni Pipeline

Date: Thursday, 7 July 2022 3:40:38 pm

Attachments: <u>image005.png</u>

image006.png image001.png image002.png image003.png

From: Brad Moore <Brad.Moore@firstgas.co.nz>

Sent: Thursday, 7 July 2022 2:52 pm

To: Alison Pye <Alison.Pye@aucklandcouncil.govt.nz>

Subject: RE: Minor correction to list of addresses/legal descriptions provided - RE: Partial uplift

Designation 9101 Taupaki to Topuni Pipeline

Just as well somebody has their eye on the ball !!

All good from me, thanks Alison

Cheers

Brad Moore

Stakeholder Engagement Officer

Firstgas

17a Maui Street, Pukete, Hamilton, Waikato, 3200 <u>06 215 4445</u> <u>1+64 27 299 0912</u> firstgas.co.nz

Firstgas

The information contained in this e-mail is confidential and may be legally privileged. If you have received it in error, you may not read, use, copy or disclose this email. If you are not the intended recipient, please let us know by reply e-mail immediately and then delete this email from your system. We shall not be responsible for any changes to, or interception of, this email or any attachment after it leaves our information systems. We accept no responsibility for viruses or defects in this email or any attachments

From: Alison Pye <<u>Alison.Pye@aucklandcouncil.govt.nz</u>>

Sent: Thursday, 7 July 2022 2:37 pm

To: Brad Moore < <u>Brad.Moore@firstgas.co.nz</u>>

Subject: FW: Minor correction to list of addresses/legal descriptions provided - RE: Partial uplift

Designation 9101 Taupaki to Topuni Pipeline

Warning: External email

Hi Brad

Apologies, but the GIS team has identified another address change (arising from subdivision of the site) – see red font below.

That should be the final version.

Kind regards

Alison Pye | Senior Policy Planner

Plans & Places | Chief Planning Office

Te Kaunihera o Tāmaki Makaurau | Auckland Council

From: Alison Pye <<u>Alison.Pye@aucklandcouncil.govt.nz</u>>

Sent: Thursday, 7 July 2022 1:13 pm

To: Brad Moore < <u>Brad.Moore@firstgas.co.nz</u>>

Subject: Minor correction to list of addresses/legal descriptions provided - RE: Partial uplift

Designation 9101 Taupaki to Topuni Pipeline

Warning: External email

Hi Brad

I have undertaken a cross check of legal descriptions/addresses provided in your earlier email and found just one small anomaly:

The final row in the table legal descriptions/addresses identifies Lot 1 DP 566070 as <u>63</u> Woodcocks Road.

The address in council's GIS layer for Lot 1 DP 566070 is however <u>71</u> Woodcocks Road (refer GIS map below).



Subject to your confirmation I will amend the address details for Lot 1 DP 566070 lot as shown in red font below – if you could please confirm that you are happy for me to do this -

Address	Legal Description	Removal of Designation
27 Woodcocks Rd	Lot 1 DP 545578	Full removal
521 Woodcocks Road	Lot 2 DP 545578	Full removal
74 Wyllie Rd	Lot 4 DP 329024	Full removal
40 Wyllie Rd	Lot 2 DP 199822	Full removal
317 Woodcocks Rd	Lot 4 DP 473567	Full removal
Auckland Council, (As indicated in image below)	Lot 3 DP 437211	Full removal
127 Woodcocks Road	Part Allot 62 PSH OF Mahurangi	Full removal

20 Mason Heights	Lot 2 DP 336865	Full removal
42 Mason Heights	Lot 1 DP 336865	Full removal
41A Mason Heights	Lot 52 DP 563550	Full removal
41 Mason Heights	Lot 51 DP 563550	Full removal
39 Mason Heights	Lot 50 DP 563550	Full removal
35 Mason Heights 6 Lachlan Thompson Drive	Lot 500 DP 563550	Full removal
4 Lachlan Thompson Drive	Lot 54 DP 563550	Full removal
73 Woodcocks Road	Lot 1 DP 166891	Full removal
63 Woodcocks Road 71 Woodcocks Road	Lot 1 DP 566070	Full removal

Many thanks

Alison

Alison Pye | Senior Policy Planner

Plans & Places | Chief Planning Office

Te Kaunihera o Tāmaki Makaurau | Auckland Council

From: Brad Moore < Brad.Moore@firstgas.co.nz >

Sent: Tuesday, 5 July 2022 12:03 pm

To: Alison Pye <<u>Alison.Pye@aucklandcouncil.govt.nz</u>>

Subject: FW: Partial uplift Designation 9101 Taupaki to Topuni Pipeline

Hi Alison,

Further to our conversation yesterday on the item above. Information table as requested below

I can also confirm that there is no infrastructure on the identified sites, as in, the designation has not been given effect to on these sites. The effect from the uplift of the designation from the identified sites will have negligible or no impact on the operation of the remainder of the network.

I assume this legal description is sufficient but please let me know if anything further is required

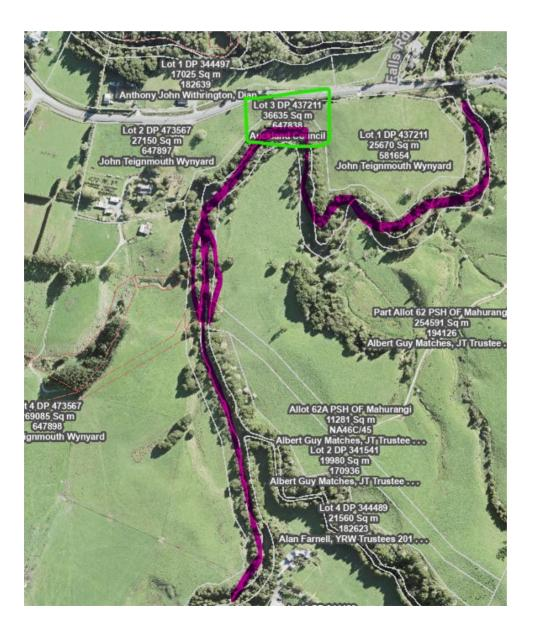
Kind Regards

Brad 027 299 0912

The part of Designation 9101 that is no longer required relates to the following site addresses and legal descriptions:

Legal Description	Removal of Designation
Lot 1 DP 545578	Full removal
Lot 2 DP 545578	Full removal
Lot 4 DP 329024	Full removal
	Lot 1 DP 545578 Lot 2 DP 545578

40 Wyllie Rd	Lot 2 DP 199822	Full removal
317 Woodcocks Rd	Lot 4 DP 473567	Full removal
Auckland Council, (As indicated in image below)	Lot 3 DP 437211	Full removal
127 Woodcocks Road	Part Allot 62 PSH OF Mahurangi	Full removal
20 Mason Heights	Lot 2 DP 336865	Full removal
42 Mason Heights	Lot 1 DP 336865	Full removal
41A Mason Heights	Lot 52 DP 563550	Full removal
41 Mason Heights	Lot 51 DP 563550	Full removal
39 Mason Heights	Lot 50 DP 563550	Full removal
35 Mason Heights	Lot 500 DP 563550	Full removal
4 Lachlan Thompson Drive	Lot 54 DP 563550	Full removal
73 Woodcocks Road	Lot 1 DP 166891	Full removal
63 Woodcocks Road	Lot 1 DP 566070	Full removal



Brad Moore

Stakeholder Engagement Officer Firstgas

17a Maui Street, Pukete, Hamilton, Waikato, 3200

Firstgas

The information contained in this e-mail is confidential and may be legally privileged. If you have received it in error, you may not read, use, copy or disclose this email. If you are not the intended recipient, please let us know by reply e-mail immediately and then delete this email from your system. We shall not be responsible for any changes to, or interception of, this email or any attachment after it leaves our information systems. We accept no responsibility for viruses or defects in this email or any attachments

From: Alison Pye <<u>Alison.Pye@aucklandcouncil.govt.nz</u>>

Sent: Monday, 4 July 2022 12:59 pm

To: Brad Moore < <u>Brad.Moore@firstgas.co.nz</u>>

Subject: Partial uplift Designation 9101 Taupaki to Topuni Pipeline

Warning: External email

Hi Brad

RE: Request from First Gas Limited for partial uplift of designation 9101 Taupaki to Topuni Pipeline

As discussed by phone, I am processing the request from First Gas Limited for partial uplift of designation 9101 Taupaki to Topuni Pipeline.

I am in receipt of the application including a map of the area from which the designation is to be uplifted.

To ensure the uplift is applied correctly, could you provide a table (example template below) with the site addresses, legal description and extent of designation uplift being sought:

The part of Designation 9101 that is no longer required relates to the following site addresses and legal descriptions:				
Address	Legal Description	Removal of Designation		
		Full removal		
		Full removal		

Please can you also confirm that there is no infrastructure on the identified sites (i.e., the designation has not been given effect to on these sites) and that the effect of the uplift of the designation from the identified sites will have negligible or no impact on the operation of the remainder of the network.

Many thanks

Alison

Alison Pye | Senior Policy Planner

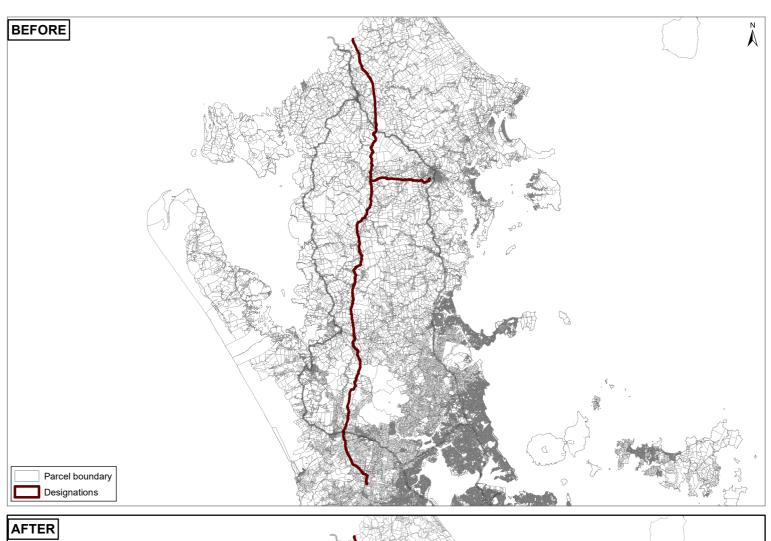
Plans & Places | Chief Planning Office

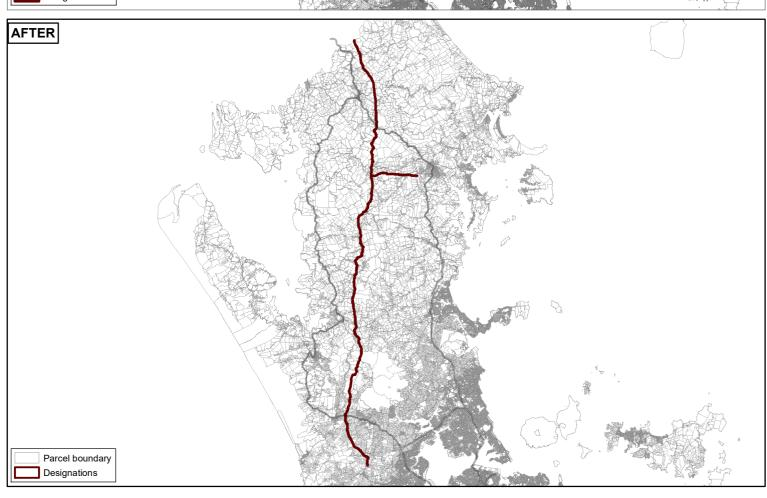
Te Kaunihera o Tāmaki Makaurau | Auckland Council



CAUTION: This email message and any attachments contain information that may be confidential and may be LEGALLY PRIVILEGED. If you are not the intended recipient, any use, disclosure or copying of this message or attachments is strictly prohibited. If you have received this email message in error please notify us immediately and erase all copies of the message and attachments. We do not accept responsibility for any viruses or similar carried with our email, or any effects our email may have on the recipient computer system or network. Any views expressed in this email may be those of the individual sender and may not necessarily reflect the views of Council.









Whilst due care has been taken, Auckland Council gives no warranty as to the accuracy and completeness of any information on this map/plan and accepts no liability for any error, omission or use of the information.

Designation D9101 Taupaki to Topuni Gas Pipeline

