UNITARY PLAN UPDATE REQUEST MEMORANDUM

TO Warren Maclennan, Manager Regional, North, West, and Islands Planning, Plans and Places



- **FROM** Austin Fox, Senior Policy Planner, Regional, North, West, and Islands Planning, Plans and Places
- **DATE** 05/03//2024

SUBJECT Designation in accordance with s182 of the Resource Management Act of the Auckland Unitary Plan (AUP) Operative in part (15 November 2016)

This memorandum requests an update to Auckland Unitary Plan Operative in part

Reason for update – Partial removal of designation 1478 Matakana Link Road		
Chapter	Chapter K Designations AUP(OP) GIS viewer	
Section	Schedules and Designations – Auckland Transport	
Designation only		
Designation #	1478 – Auckland Transport	
Location:	State Highway 1 to Matakana Road, Warkworth	
Lapse Date	Given effect to (no lapse date)	
Purpose	Designate land to construct, operate and maintain a new 1.35km road between State Highway 1 and Matakana Road, Warkworth.	
Changes to text	No changes to text	
Changes to diagrams	No changes to diagrams	
Changes to spatial data	Partially uplift designation 1478 - State Highway 1 to Matakana Link Road, Warkworth	
Attachments	Attachment 1 - Section 182 Report & Notice of Removal Attachment 2 - Updated GIS viewer	

Prepared by:	Text Entered by:
Austin Fox	N/A
Senior Planner	Planning Technician
Signature:	Signature:
Maps prepared by:	Reviewed by:
Dean Thompson	Peter Vari
Lead Geospatial Specialist	Team Leader
Signature:	Signature: PVari
Signed off by:	
Warren MacLennan	
Manager Regional, North, West, and Islands	

Planning, Plans and Places

Signature:

Warrant Macliman .

Attachment 1:

Section 182 Report & Notice of Removal



NOTICE OF PARTIAL REMOVAL OF DESIGNATION UNDER SECTION 182 OF THE RESOURCE MANAGEMENT ACT 1991

To Auckland Council Private Bag 92300 Auckland 1142 Attn: Warren Maclennan, Manager Planning – Regional, North, West and Island – Plans & Places

Via email: warren.maclennan@aucklandcouncil.govt.nz

And to

Owner/Occupier	Postal Address	Property Address	Legal Description
Templeton Warkworth Ridge Limited	72 Access Road, Kumeu 0810	26 State Highway 1	SECT 6 SO 588806, SECT 8 SO 588806, SECT 22 SO 588806, LOT 2 DP 531730, SECT 2 SO 548496, SECT 9 SO 588806, SECT 11 SO 588806
AJ Membery & DA Steel	245 Matakana Road, RD 5, Warkworth 0985	245 Matakana Road, Warkworth	SECT 13 SO 588806, SECT 16 SO 588806
Clayden Investment Limited	PO Box 386, Warkworth 0941	2 Clayden Road, Warkworth	PT ALLT 175 PARO Mahurangi SECT 2 SO 532548
Warkworth RV Limited	Floor 15, 29 Customs Street West, Auckland Central, Auckland, 1010	Matakana Road, Warkworth	SECT 19 SO 588806, Lot 2 DP 375478, Lot 3 DP 76450, Lot 4 DP 76450
Goatley Holdings Limited	255 Baddeleys Beach Road, Rd 6, Warkworth, 0986	State Highway 1, Warkworth	LOT 3 DP 61693, SECT 2 SO 528805, SECT 4 SO 588806, SECT 21 SO 588806
		42A State Highway 1, Warkworth	SECT 1 SO 588806, SECT 20 SO 588806

Auckland Transport gives notice that it no longer requires the following part of a designation:

Designation Number:	1478
District Plan	Auckland Unitary Plan (Operative in Part) 2016



Requiring Authority:	Auckland Transport
Location:	State Highway 1 to Matakana Road, Warkworth
Existing Designation (red):	
Purpose	Designate land to construct, operate and maintain a new 1.35km road between State Highway 1 and Matakana Road, Warkworth.
Designation	Designation on private and public land adjoining Te Honohono ki Tai (Matakana Link
part not	Road) is no longer required.
required	The designation will be retained over Te Honohono ki Tai (legal road) and two fee
	simple parcels owned by Auckland Transport / Auckland Council that contain stormwater wetlands (legally described as SECT 12 SO 588806 and SECT 14 SO
	588806). Refer to Attachment A for the parts of the designation to be removed.

Auckland Transport requests Auckland Council amend the Auckland Unitary Plan (Operative in Part) 2016 accordingly as required by Section 182 of the Resource Management Act 1991.

Yours faithfully,

Nesh **Pillay**

Acting Group Manager – Strategic Programmes and Property

Electronic address for service of requiring authority: <u>kelly.durham@at.govt.nz</u> Telephone: 021 347 383 Postal address: 20 Viaduct Harbour Avenue, Auckland 1010 Contact person: Kelly Durham, Principal Planner

Partial removal of a designation under section 182 of the Resource Management Act 1991



To: Peter Vari, Team Leader Planning – Regional North West and Islands Planning

From: Austin Fox, Senior Policy Planner – Regional, North, West, and Islands Planning

Date: 15/02/2024

Subject: Partial removal of Designation 1478 Matakana Link Road – State Highway 1 to Matakana Road, Warkworth – in the Auckland Unitary Plan (Operative in part).

Summary

Auckland Council has received a request from Auckland Transport under section 182 of the Resource Management Act 1991 (RMA) to remove in part Designation 1478 Matakana Link Road.

A section 182(1) request is required to uplift the existing designation in part from land which has been deemed surplus by Auckland Transport.

Auckland Council, as the territorial authority, is required to amend its district plan, without using the process in Schedule 1, as soon as reasonably practicable after receiving a Section 182 request unless it considers that the effect of the removal of part of the designation on the remaining designation is more than minor.

It is recommended that the partial removal be accepted.

Recommendation

- 1. That the section 182 request from Auckland Transport for the partial removal of Designation 1478 Matakana Link Road in the Auckland Unitary Plan be **accepted** for the following reasons:
- Auckland Transport has given notice that parts of the parcel of land designated as 1478 located between State Highway 1 and Matakana Road is no longer required for the designation purpose.
- Auckland Transport has given notice that the remainder of the parcel of land designated as 1478 located at State Highway 1 to Matakana Road, Warkworth is still required for the designation purpose and should be retained.
- 2. That Designation 1478 Matakana Link Road be partially removed, as soon as reasonably practicable, in the Designation overlay in the Auckland Unitary Plan. No changes to the designation's text are required.

1. Description

1.1. References

Designation number:	1478 Matakana Link Road
Lodgement date:	06/10/23
Requiring authority:	Auckland Transport
Reporting officer:	Austin Fox, Senior Policy Planner - Regional, North, West, and Islands Planning
Site address:	State Highway 1 to Matakana Road, Warkworth
UP Zoning:	Residential – Mixed Housing Urban Business – Light Industry Business – Neighbourhood Centre

2.0 Background

2.1 Details of designation

The stated purpose of the designation is "Designate land to construct, operate and maintain a new 1.35km road between State Highway 1 and Matakana Road, Warkworth".

2.2 Land affected by removal

Designation 1478 is currently shown in the AUP maps as follows:



Auckland Transport has provided seven site plans showing the extent of the designation which is to be partially removed (refer to **Attachment A** for details).

2.3 Delegated authority to consider alterations to designations

The Team Leader – Planning Regional, North, West, and Islands Planning (Plans and Places Tier 5) has delegated authority, in accordance with Schedule 2A of the Auckland Council Delegations: Chief Executive Officer (updated December 2023), to exercise the Council's functions, powers, duties and discretions under the Resource Management Act 1991 in relation to Section 182 to approve a removal of a designation.

The section 182 request to remove the designation can therefore be considered by the Team Leader – Planning – Regional, North, West, and Islands Planning (Plans and Places Tier 5) and accepted or declined.

2.4 Relevant Statutory Provisions

Section 182 of the RMA allows a requiring authority to remove a designation or part of a designation if it no longer wants it. This section also applies to a notice by a territorial authority, to withdraw its own designation or part of a designation within its own district.

Section 182(2) states that as soon as reasonably practicable the territorial authority shall, without using the process in Schedule 1, amend its district plan accordingly. If the territorial authority considers that the effect of the removal of part of a designation on the remaining designation is more than minor, it may, within 20 working days of receipt of a section 182 notice, decline to remove that part of the designation.

It is considered that Auckland Transport has provided sufficient justification for the partial removal of Designation 1478 Matakana Link Road, that being:

- The designation on private and public land adjoining Matakana Link Road is no longer required, and
- The designation will be retained over the legal road that formed the purpose of the designation and two fee simple parcels owned by Auckland Transport / Auckland Council that contain stormwater wetlands (legally described as SECT 12 SO 588806) and SECT 14 SO 588806).

3.0 Recommendation

That pursuant to Section 182 of the Resource Management Act 1991 that the partial removal of Designation 1478 Matakana Link Road be **accepted** and the Auckland Unitary Plan Operative in part designation overlay be amended accordingly.

Prepared by:	Austin Fox	Accepted by:	Peter Vari
	Senior Policy Planner Regional, North, West,		Team Leader Planning Regional, North, West,
Signature:	and Islands Planning	Signature:	and Islands Planning PVari

Date: 15/02/2024

SCHEDULE OF ATTACHMENTS:

Attachment A: Parts of designation to be removed


Attachment A – Parts of designation to be removed

Legend	
	Property Boundary
	Existing Designation Boundary
	Designation to be removed

Owner	Address	Legal Description	
Templeton Warkworth Ridge	26 State Highway 1, Warkworth	SECT 6 SO 588806, SECT 8 SO 588806, LOT 2 DP 531730, SECT 2 SO 548496, SECT 9 SO 588806, SECT 11 SO 588806	execution on the Tail Road (Engle execution on the




Owner	Address	Legal Description	
AJ Membery & DA Steel	245 Matakana Road, Warkworth	SECT 13 SO 588806, SECT 16 SO 588806	10 10 10 10 10 10 10 10 10 10



Address	Legal Description	
2 Clayden Road	Pt Allt 175 Paro Mahurangi Sect 2 SO 532548	20 Contraction of the second s
		2 Clayden Pt Allt 175 Road Paro




Owner	Address	Legal Description	
Warkworth RV Limited	Matakana Road, Warkworth	SECT 19 SO 588806, Lot 2 DP 375478, Lot 3 DP 76450, Lot 4 DP 76450	




Owner	Address	Legal Description	
Goatley Holdings Limited	State Highway 1, Warkworth	LOT 3 DP 61693, SECT 2 SO 528805, SECT 4 SO 588806, SECT 21 SO 588806	ALT IN A STATE OF



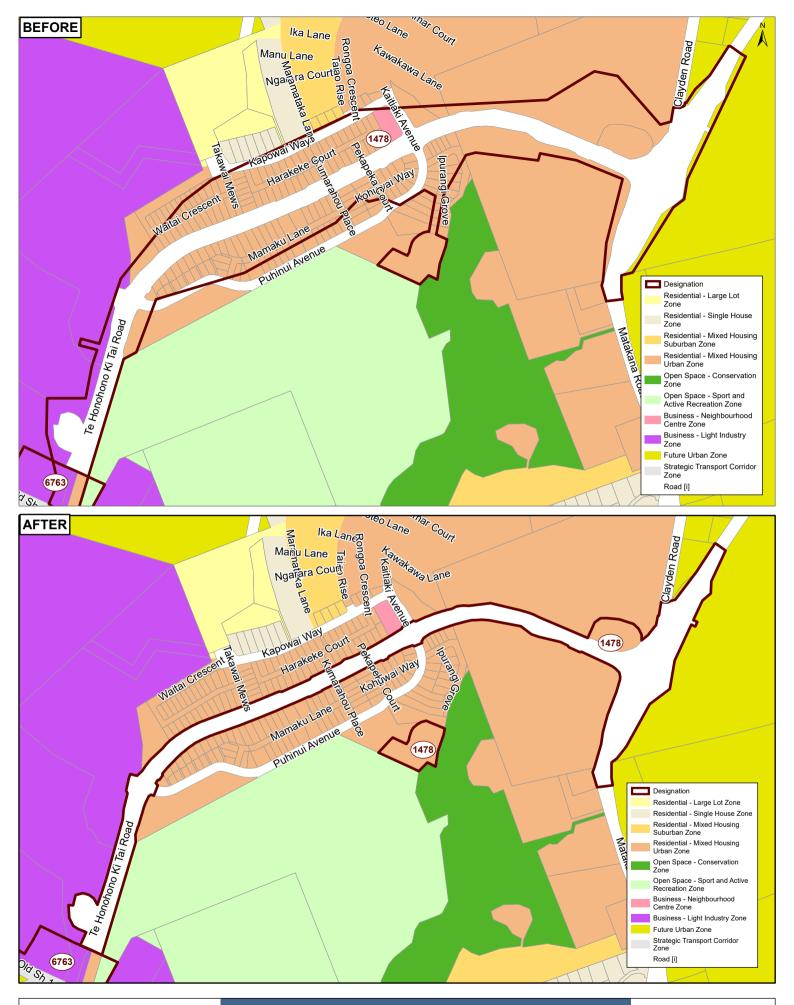
Owner	Address	Legal Description	
			FILL STATES
			27 18 18 16 0/10/5/h 7 16



Owner	Address	Legal Description	
	42A State Highway 1	SECT 1 SO 588806, SECT 20 SO 588806	



Attachment 2: Updated GIS viewer



0 50 100 200 Metres

Whilst due care has been taken, Auckland Council gives no warranty as to the accuracy and completeness of any information on this map/plan and accepts no liability for any error, omission or use of the information. Date: 28/02/20

S182 – Partial Uplift of Designation - ID 1478

