



Identifier	393450
Land Registration District	North Auckland
Date Issued	10 September 2008

Prior References

255955	
Estate	Fee Simple
Area	276.1722 hectares more or less
Legal Description	Lot 2 Deposited Plan 398682

### **Registered Owners**

Waste Management NZ Limited

#### Interests

Subject to Section 8 Coal Mines Amendment Act 1950 (affects the part formerly in CT NA31C/81)

556524.1 Gazette Notice declaring the adjoining State Highway to be a limited access road - 12.4.1978 at 10.46 am Subject to a pipeline right over part marked G on Plan 398682 created by Transfer B341264.1 - 19.10.1984 at 11.10 am

Subject to a pipeline right (in gross) over part marked G on Plan 398682 in favour of The Natural Gas Corporation of New Zealand Limited created by Transfer B341264.1 - 19.10.1984 at 11.10 am

Subject to a right of way over parts marked A and B on DP 398682 and right to convey telecommunications and computer media and right to convey electricity over part marked A on DP 398682 created by Easement Instrument 6785618.5 - 13.3.2006 at 9:00 am

The right of way easement A on DP 398682 created by Easement Instrument 6785618.5 is subject to Section 243 (a) Resource Management Act 1991

Land Covenant in Deed 7259980.1 - 5.3.2007 at 9:00 am

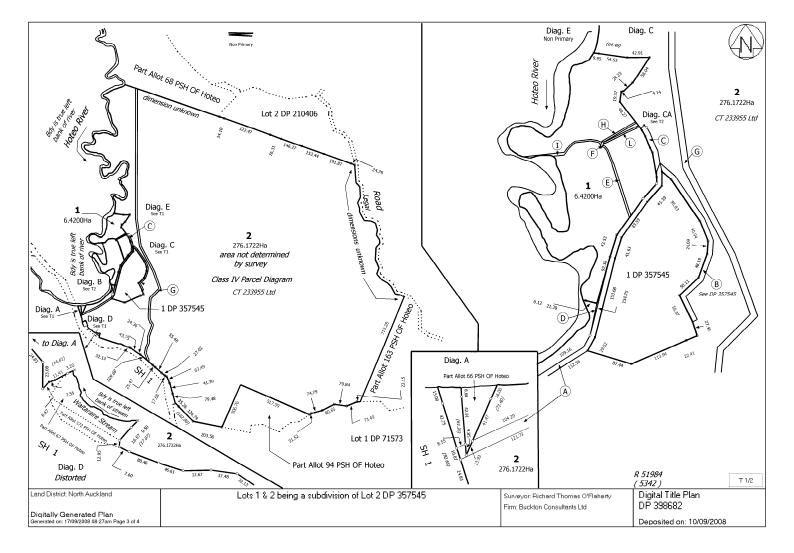
7931880.2 COVENANT UNDER SECTION 240 RESOURCE MANAGEMENT ACT 1991 (ALSO AFFECTS 278282, NA138D/56 and NA42B/699) - 10.9.2008 at 9:00 am

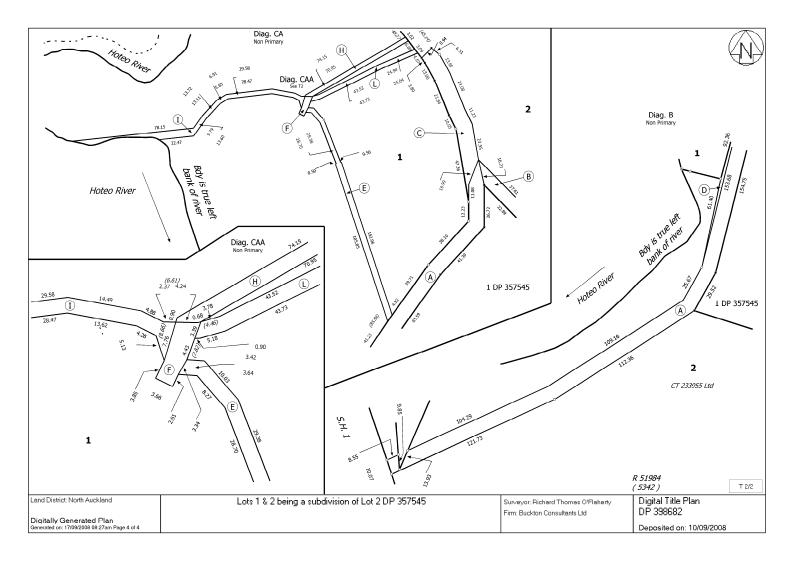
Subject to a right of way and a right to convey electricity, telecommunications and computer media over parts marked A, C and D on DP 398682 created by Easement Instrument 7931880.3 - 10.9.2008 at 9:00 am

Appurtenant hereto is a right to convey water created by Easement Instrument 7931880.3 - 10.9.2008 at 9:00 am

The right of way created by Easement Instrument 7931880.3 is subject to Section 243 (a) Resource Management Act 1991

Land Covenant in Easement Instrument 8271005.1 - 9.10.2009 at 10:13 am







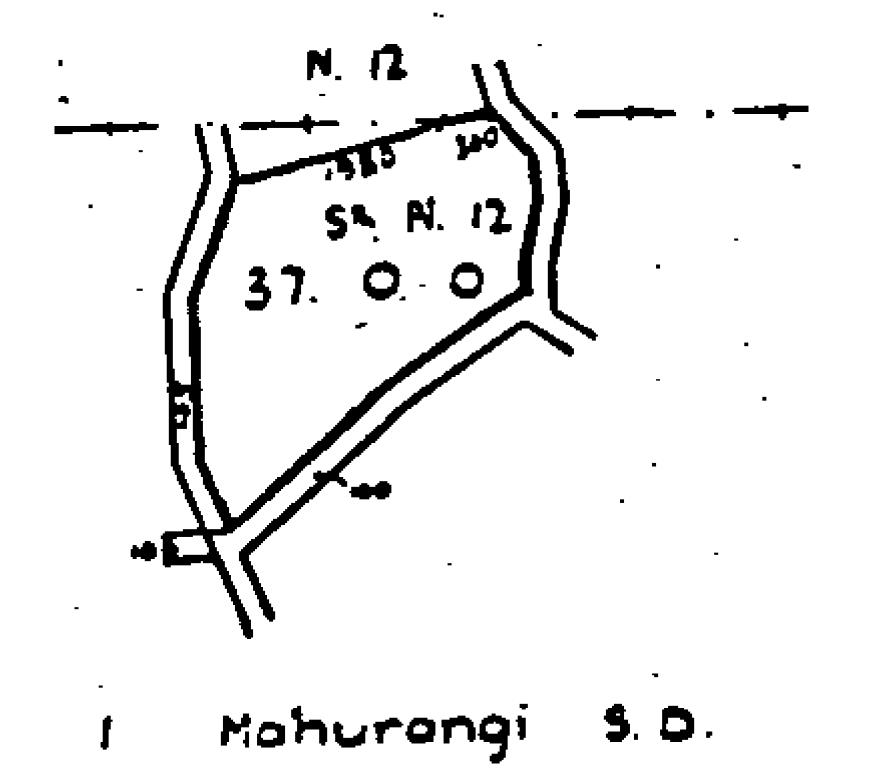


Identifier	NA1149/47
Land Registration District	North Auckland
Date Issued	28 July 1955

#### **Prior References** NA1054/237

NA1034/237	
Estate	Fee Simple
Area	14.9734 hectares more or less
Legal Description	Southern Part Allotment 12 Parish of Hoteo
Registered Owners Matariki Forests	

## Interests







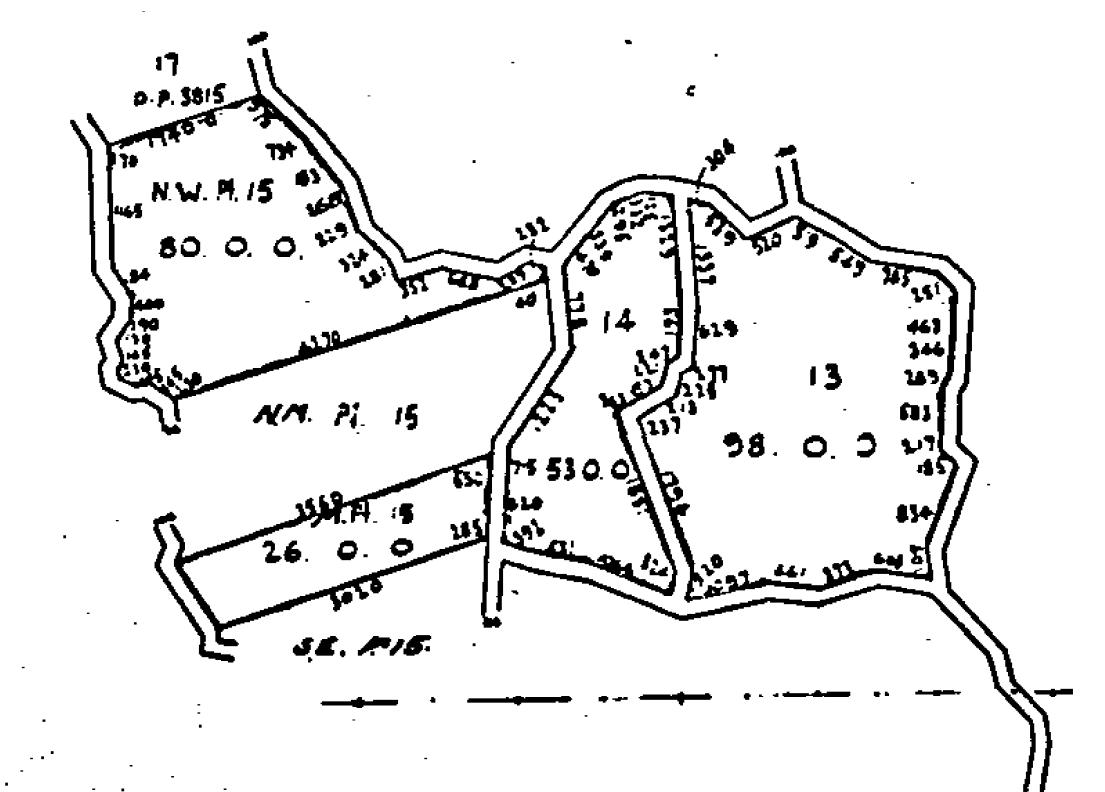
Identifier	NA1149/48
Land Registration District	North Auckland
Date Issued	28 July 1955

# Prior References

Estate	Fee Simple
Area	104.0042 hectares more or less
Legal Description	
	Part Allotment 15 Parish of Hoteo and
	North Western Part Allotment 15 Parish of
	Hoteo
<b>Registered</b> Owner	S

Matariki Forests

## Interests







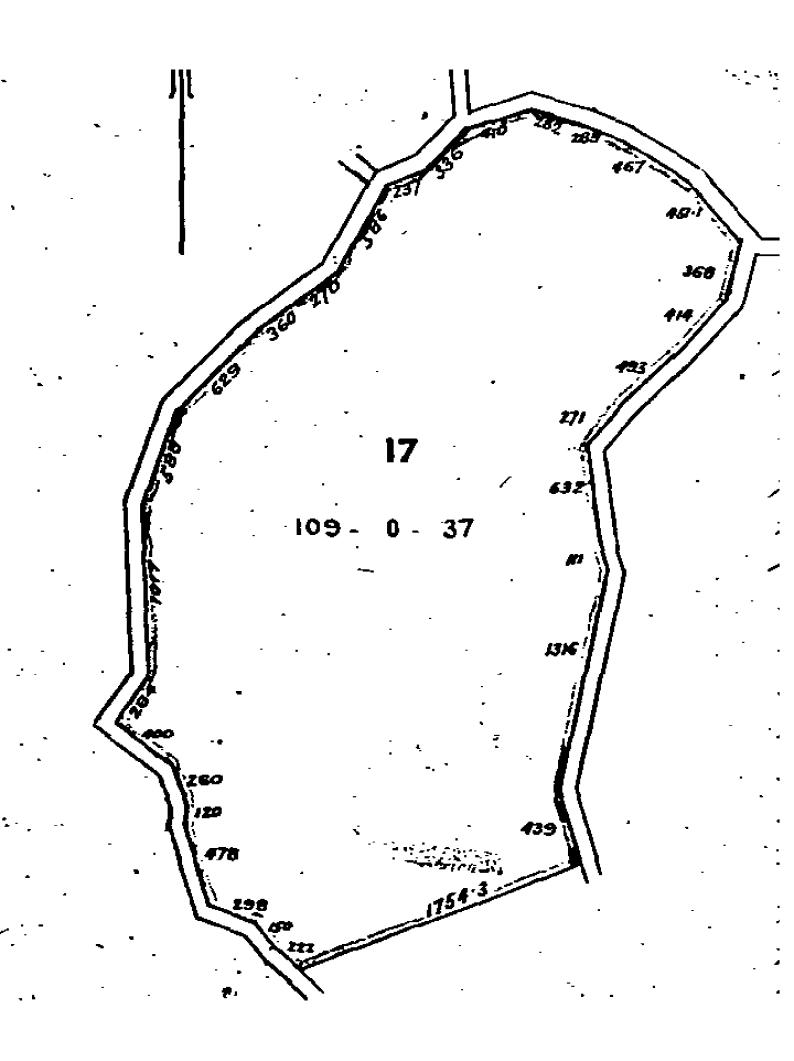
Identifier	NA136/300	
Land Registration District	North Auckland	
Date Issued	31 October 1906	

EstateFee SimpleArea44.2043 hectares more or lessLegal DescriptionAllotment 17 Parish of Hoteo

## **Registered Owners**

Matariki Forests

#### Interests





Search Copy



IdentifierNA138D/56Land Registration DistrictNorth AucklandDate Issued06 November 2001

**Prior References** NA133B/699

Estate	Fee Simple
Area	22.0314 hectares more or less
Legal Description	Lot 2 Deposited Plan 210406

### **Registered Owners**

Waste Management NZ Limited

### Interests

D567559.1 Consent Notice pursuant to Section 221(1) Resource Management Act 1991 - produced 19.12.2000 at 9.22 am and entered 8.1.2000 at 9.00 am

Appurtenant hereto is a right of way and right to convey telecommunications, and electricity right specified in Easement Certificate D567559.5 - produced 19.12.2000 at 9.22 am and entered 8.1.2000 at 9.00 am

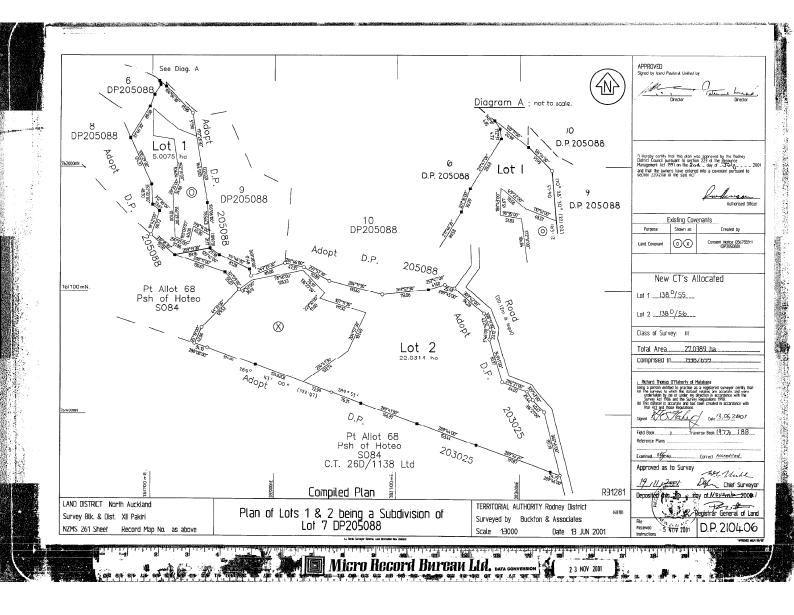
The easements specified in Easement Certificate D567559.5 are subject to Section 243 (a) Resource Management Act 1991

Appurtenant hereto is a right of way and rights to transmit electricity and convey water, and telecommunications right specified in Easement Certificate D533901.6 - produced 21.8.2000 at 10.05 am and entered 30.8.2000 at 9.00 am

Some of the easements specified in Easement Certificate D533901.6 are subject to Section 243 (a) Resource Management Act 1991(See DP 203025)

Land Covenant in Deed 5948079.1 - 26.3.2004 at 9:00 am

7931880.2 COVENANT UNDER SECTION 240 RESOURCE MANAGEMENT ACT 1991 (ALSO AFFECTS 278282, 393450 and NA42B/699) - 10.9.2008 at 9:00 am





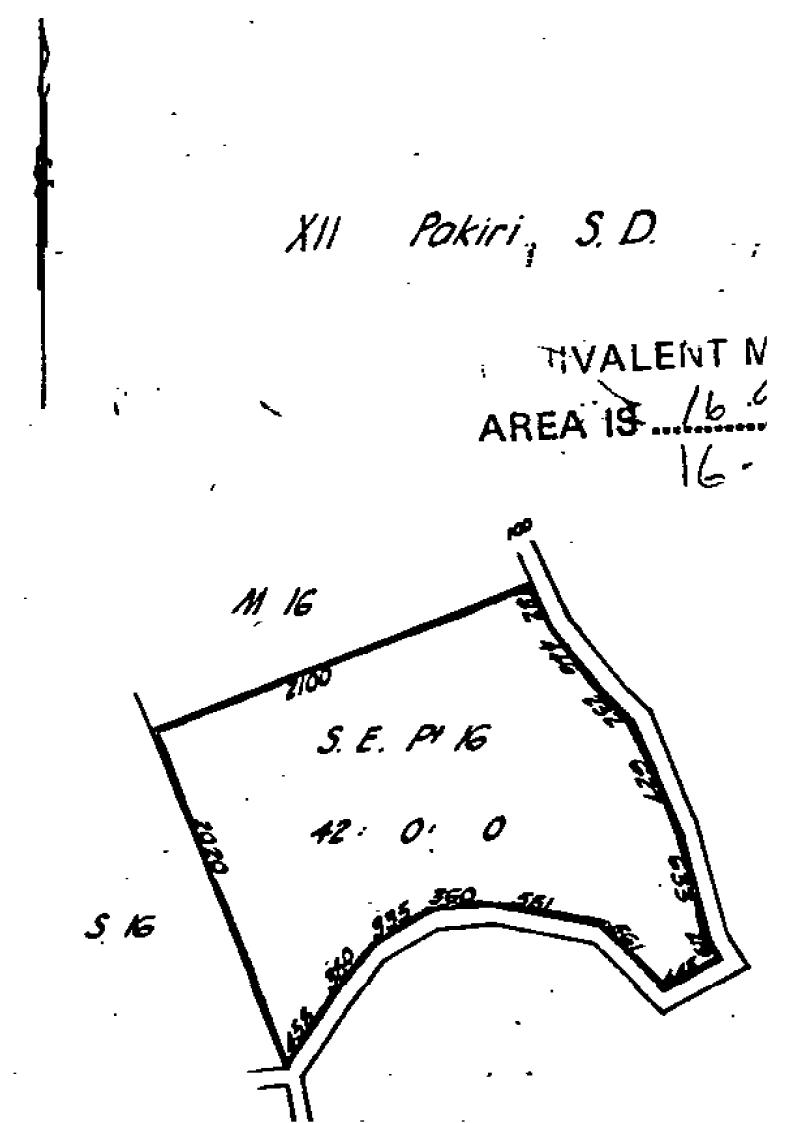


Identifier	NA1937/63
Land Registration District	North Auckland
Date Issued	11 May 1961

# **Prior References** NA543/177

1010 10/177		
Estate	Fee Simple	
Area	16.9968 hectares more or less	
Legal Description	Part Allotment 16 Parish of Hoteo	
Registered Owners		
Matariki Forests		

### Interests







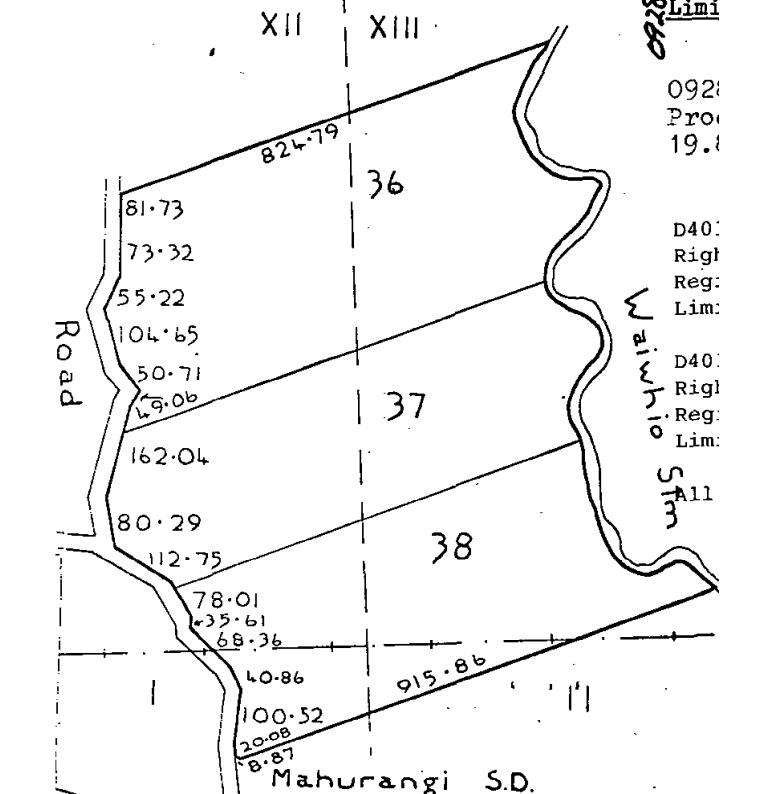
Identifier	NA26C/477
Land Registration District	North Auckland
Date Issued	20 August 1973

# **Prior References** NA1937/62

1011/02	
Estate	Fee Simple
Area	83.6687 hectares more or less
Legal Description	Allotment 36-38 Parish of Hoteo
Registered Owne	rs

Matariki Forests

## Interests





Search Copy



Identifier	NA279/207
Land Registration District	North Auckland
Date Issued	28 June 1918

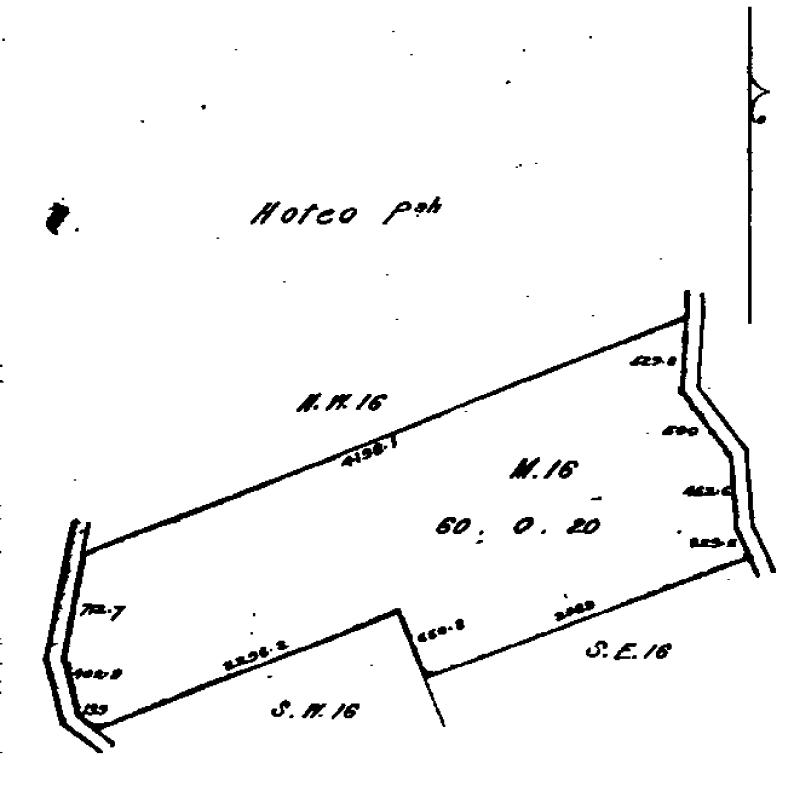
#### **Prior References** WA 2015

Estate	Fee Simple
Area	24.3317 hectares more or less
Legal Description	Allotment 16 Parish of Hoteo
<b>Registered Owner</b>	s

### **Registered Owners**

Matariki Forests

## Interests





Search Copy



Identifier	NA28A/580
Land Registration District	North Auckland
Date Issued	23 August 1974

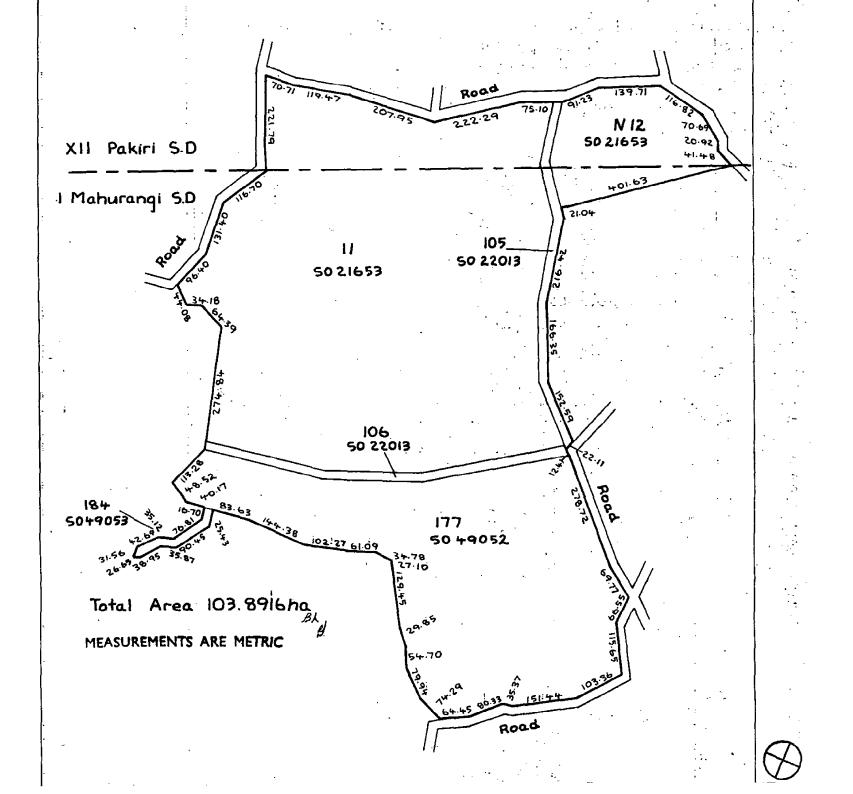
Prior References GN 156210.1

GN 156210.1	
Estate	Fee Simple
Area	103.8916 hectares more or less
Legal Description	Allotment 11, Allotment N12, Allotment
	105-106, Allotment 177 and Allotment 184
	Hoteo Parish
<b>Registered</b> Owners	S
Matariki Forests	

Interests

Subject to Section 8 Mining Act 1971

Subject to Section 168A Coal Mines Act 1925





Search Copy



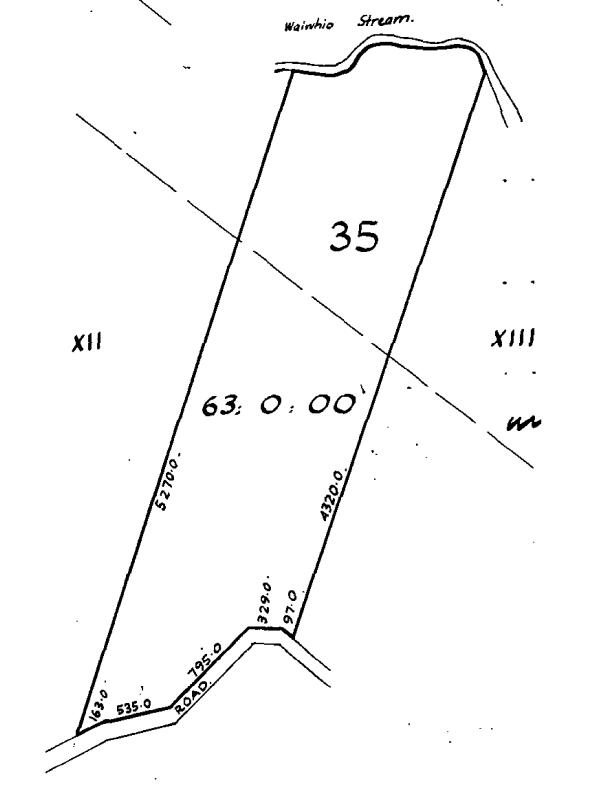
Identifier	NA2D/102
Land Registration District	North Auckland
Date Issued	03 December 1964

# **Prior References**

NA//95	
Estate	Fee Simple
Area	25.4952 hectares more or less
Legal Description	Allotment 35 Parish of Hoteo
<b>Registered</b> Owner	<b>·</b> S

Matariki Forests

## Interests





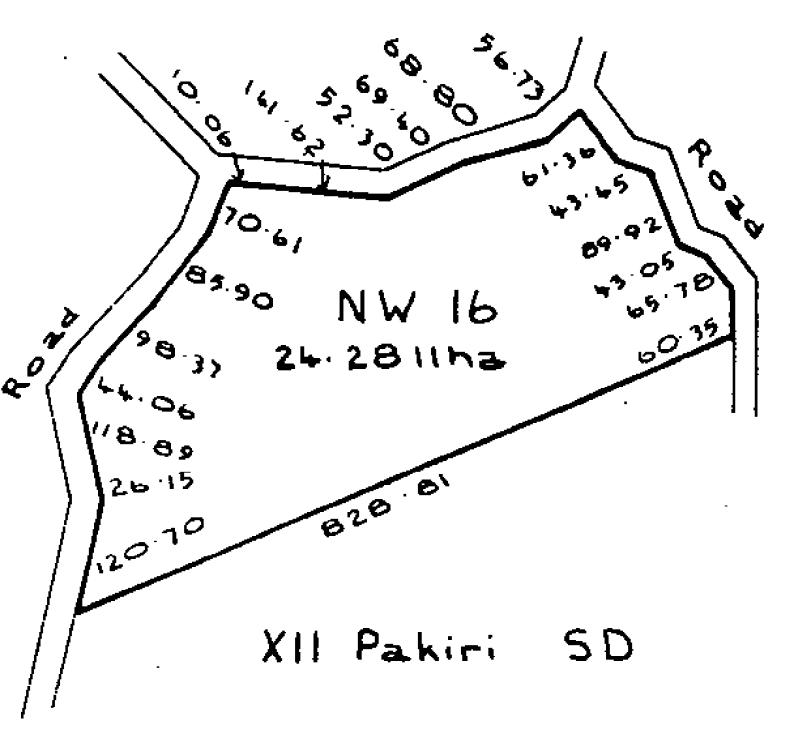


Identifier	NA31B/790
Land Registration District	North Auckland
Date Issued	12 September 1974

#### **Prior References** NA1937/62

NA1957/02	
Estate	Fee Simple
Area	24.2811 hectares more or less
Legal Description	North Western Portion Allotment 16 Parish of Hoteo
Registered Owner Matariki Forests	s

### Interests





Search Copy



Identifier	NA42B/697
Land Registration District	North Auckland
Date Issued	13 July 1978

# **Prior References**

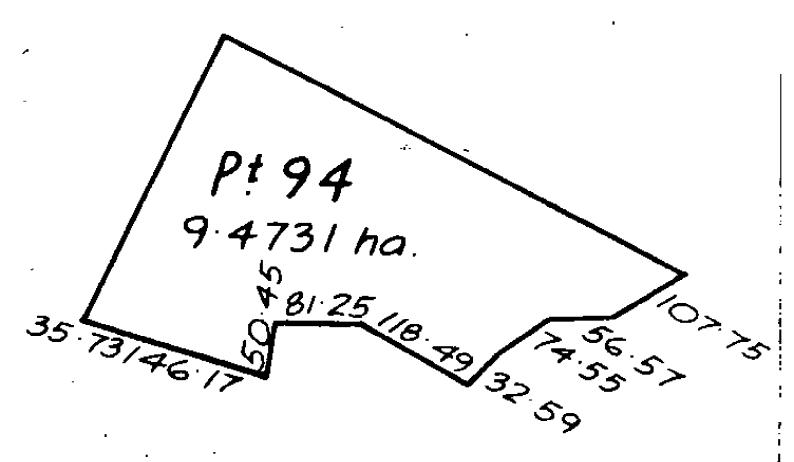
1400/50		
	Estate	Fee Simple
	Area	9.4731 hectares more or less
	Legal Description	Part Section 94 Parish of Hoteo

### **Registered Owners**

Waste Management NZ Limited

## Interests

Land Covenant in Easement Instrument 8271005.1 - 9.10.2009 at 10:13 am





Search Copy



Identifier	NA42B/699
Land Registration District	North Auckland
Date Issued	13 July 1978

### **Prior References** NA1090/1

Estate	Fee Simple
Area	28.6046 hectares more or less
Legal Description	Part Allotment 163 Parish of Hoteo

### **Registered Owners**

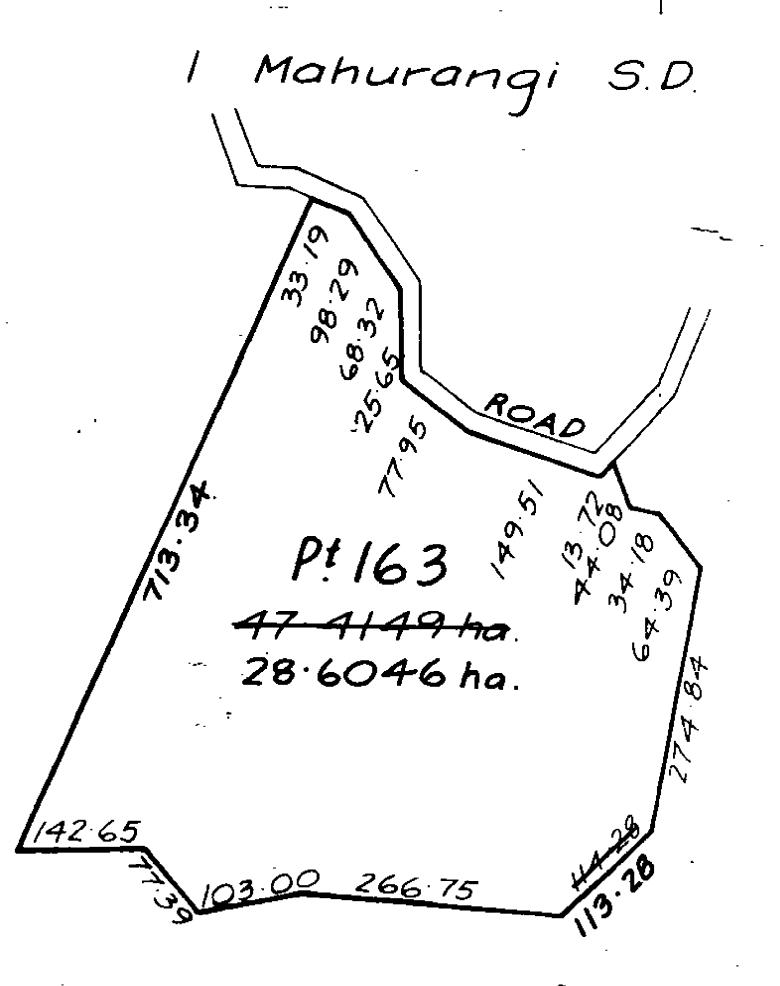
Waste Management NZ Limited

## Interests

Subject to Section 59 Land Act 1948

7931880.2 COVENANT UNDER SECTION 240 RESOURCE MANAGEMENT ACT 1991 (ALSO AFFECTS 278282, 393450 and NA138D/56) - 10.9.2008 at 9:00 am

Land Covenant in Easement Instrument 8271005.1 - 9.10.2009 at 10:13 am



# MEASUREMENTS ARE METRIC

5.0.37831.





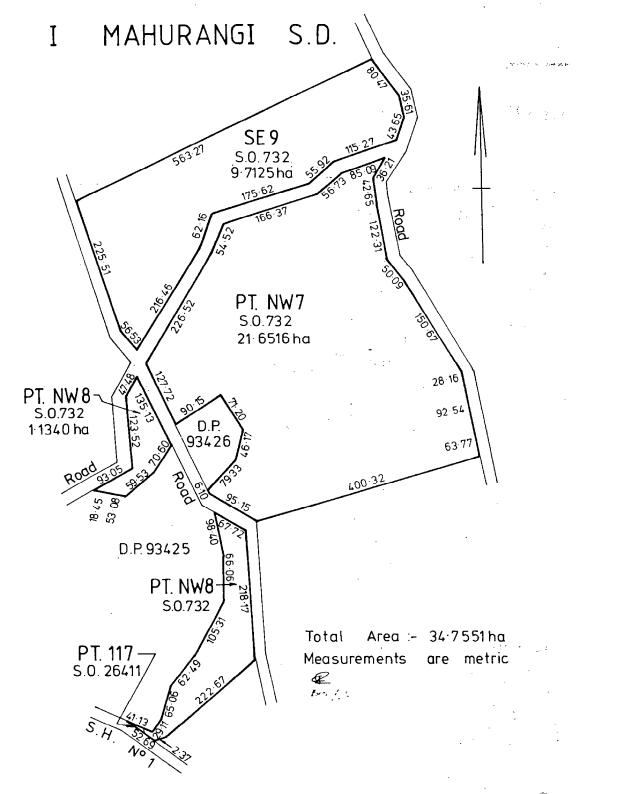
Identifier	NA50B/713
Land Registration District	North Auckland
Date Issued	13 May 1982

<b>Prior References</b> NA1598/65	NA1615/28	NA599/242		
Estate	Fee Simple			
Area	34.7551 hectares more	or less		
Legal Description	Part North Western Por Parish of Hoteo, Part N Portion Allotment 8 Par South Eastern Portion A of Hoteo and Part Allot Hoteo	orth Western rish of Hoteo, Part Allotment 9 Parish		
<b>Registered Owner</b> Matariki Forests	S			

### Interests

Subject to Section 308 (4) Local Government Act 1974

556523.1 Gazette Notice (1978 p. 730) declaring the adjoining State Highway to be a limited access road - 12.4.1978 at 10.46 am





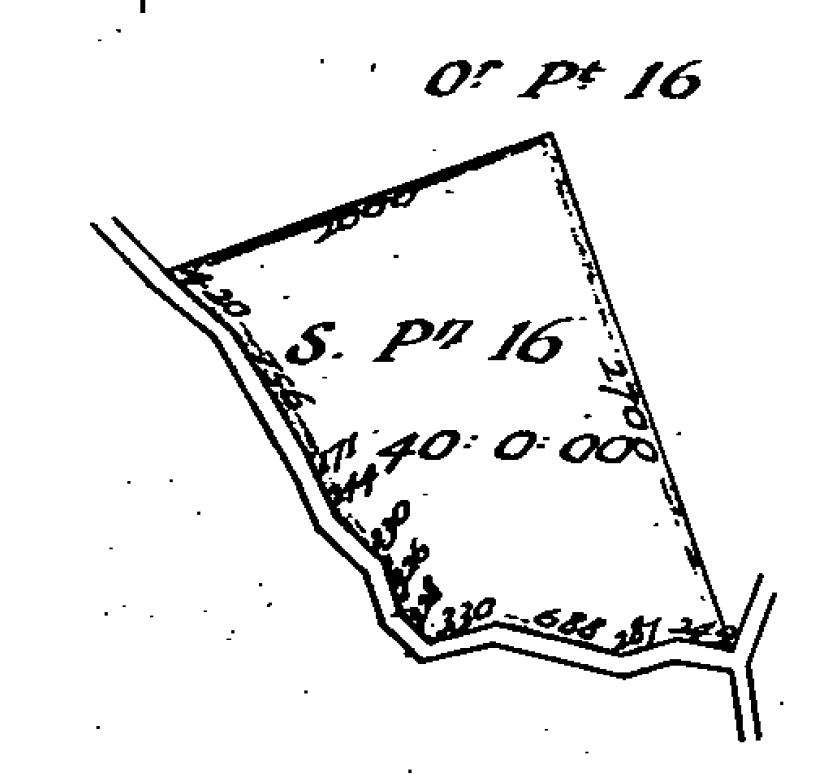


Identifier	NA599/296
Land Registration District	North Auckland
Date Issued	10 January 1938

#### **Prior References** DI 4B 224

DI 4B.224	
Estate	Fee Simple
Area	16.1874 hectares more or less
Legal Description	Southern Portion Allotment 16 Parish of Hoteo
Registered Owners Matariki Forests	5

## Interests







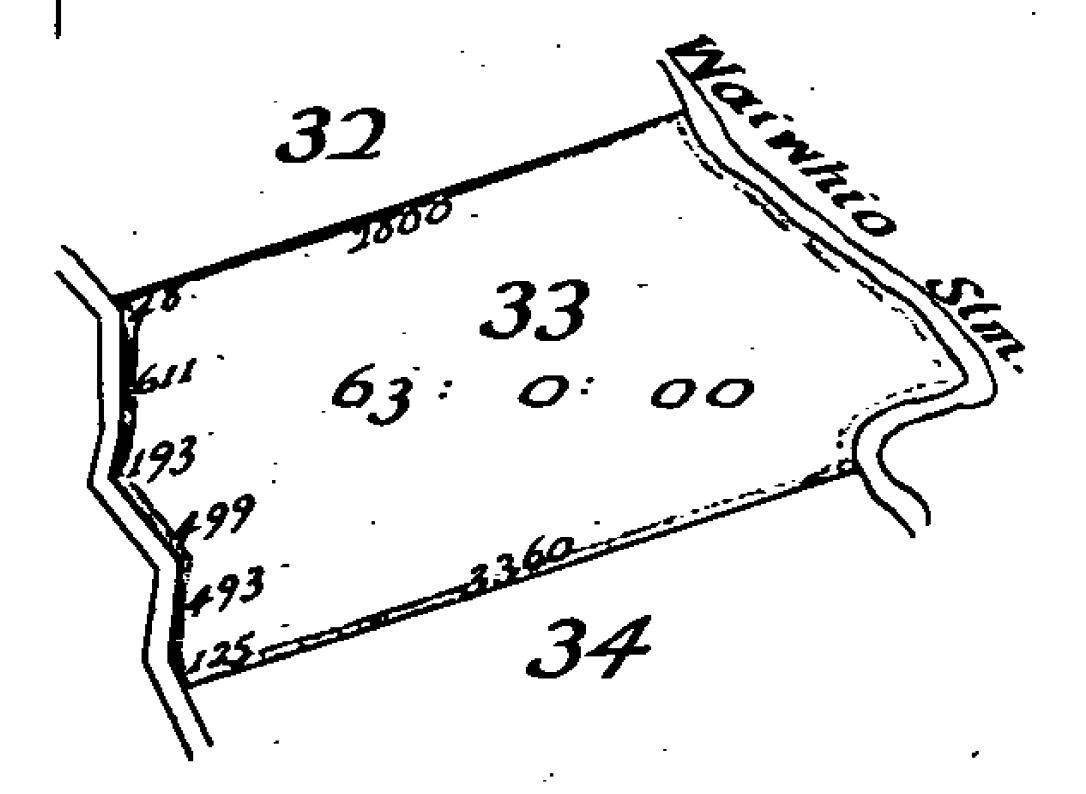
Identifier	NA599/297
Land Registration District	North Auckland
Date Issued	10 January 1938

# **Prior References** DI 5B, 64

D15D.01	
Estate	Fee Simple
Area	25.4952 hectares more or less
Legal Description	Allotment 33 Parish of Hoteo
<b>Registered Owner</b>	'S

Matariki Forests

## Interests





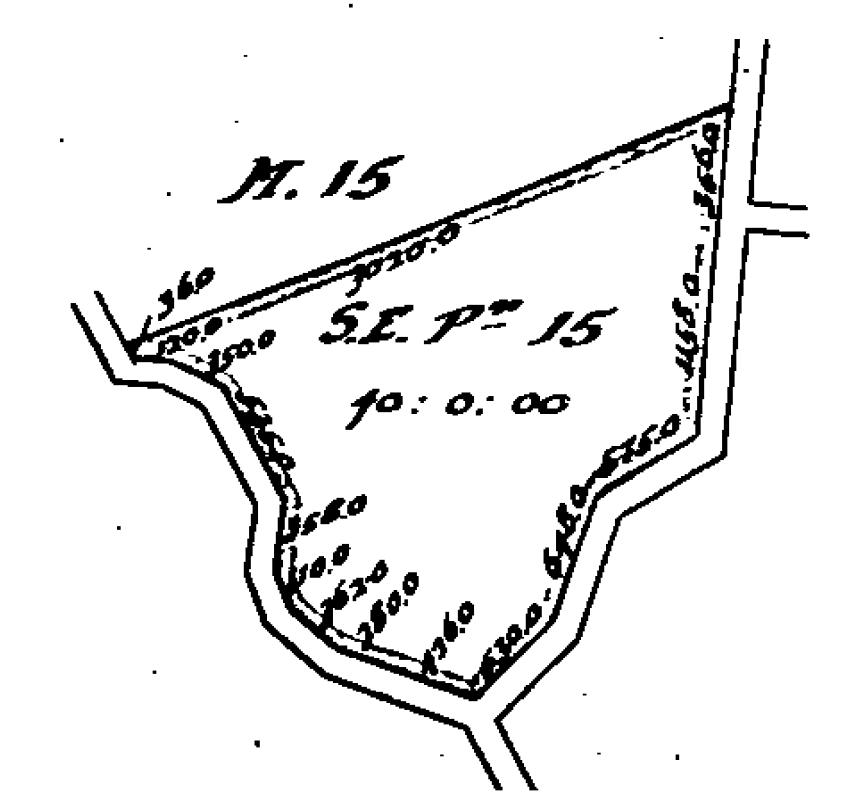


Identifier	NA599/299
Land Registration District	North Auckland
Date Issued	10 January 1938

Prior References

DI 5B.19	
Estate	Fee Simple
Area	16.1874 hectares more or less
Legal Description	South Eastern Portion Allotment 15 Parish of Hoteo
Registered Owners Matariki Forests	s

### Interests





## RECORD OF TITLE UNDER LAND TRANSFER ACT 2017 FREEHOLD

Search Copy

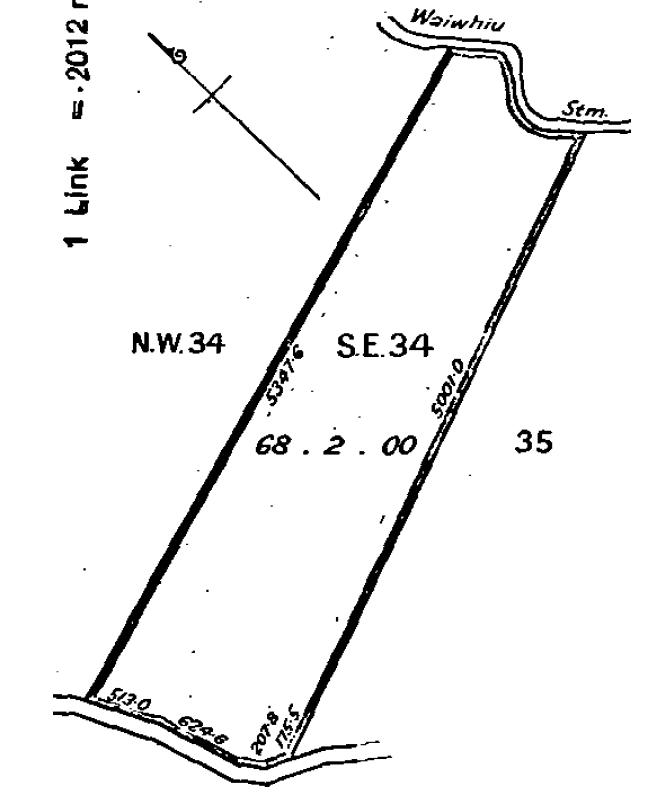


Identifier	NA634/125
Land Registration District	North Auckland
Date Issued	13 July 1932

<b>Prior References</b> NAPR177/100	WA 3260
Estate	Fee Simple
Area	27.7210 hectares more or less
Legal Description	Allotment S.E. 34 Parish of Hoteo
<b>Registered Owners</b> Matariki Forests	S

### Interests

8855149.1 Notice pursuant to Section 195(2) Climate Change Response Act 2002 - - 6.9.2011 at 3:04 pm





### RECORD OF TITLE UNDER LAND TRANSFER ACT 2017 FREEHOLD Search Copy

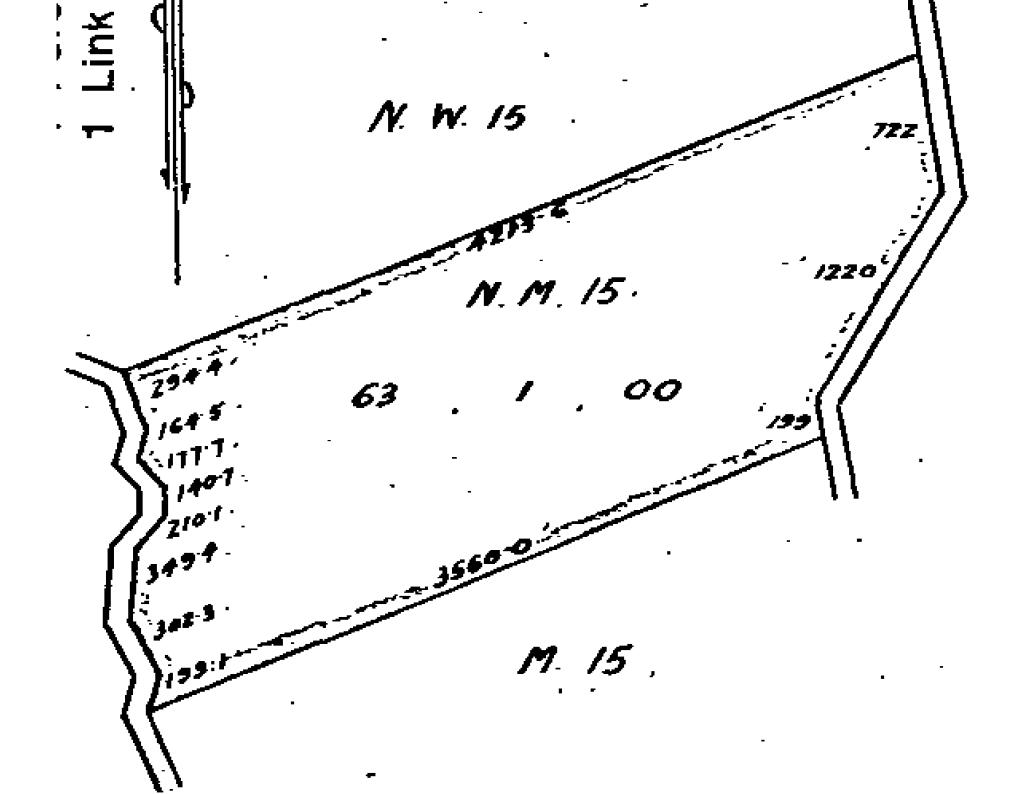


Identifier	NA643/294
Land Registration District	North Auckland
Date Issued	17 November 1933

<b>Prior References</b> NAPR177/245	WA 3341
Estate	Fee Simple
Area	25.5964 hectares more or less
Legal Description	Allotment N.M. 15 Parish of Hoteo
<b>Registered Owner</b> Matariki Forests	s

### Interests

8855149.1 Notice pursuant to Section 195(2) Climate Change Response Act 2002 - - 6.9.2011 at 3:04 pm





## RECORD OF TITLE UNDER LAND TRANSFER ACT 2017 FREEHOLD Limited as to Parcels Search Copy



Identifier	NA761/222
Land Registration District	North Auckland
Date Issued	30 April 1940

Prior References

DI 6B.363	
Estate	Fee Simple
Area	25.4952 hectares more or less
Legal Description	North Western Portion Allotment 34 Parish of Hoteo
<b>Registered Owners</b> Matariki Forests	s

### Interests

8855149.1 Notice pursuant to Section 195(2) Climate Change Response Act 2002 - - 6.9.2011 at 3:04 pm

12000 . thle Ente Stm Waliwhia <u>he</u>s <u>]]],</u> N.W. P. 35 63: 0: 00 33 Mortziege Liter 11. Or P. 34 C 24 L



### RECORD OF TITLE UNDER LAND TRANSFER ACT 2017 FREEHOLD Search Copy

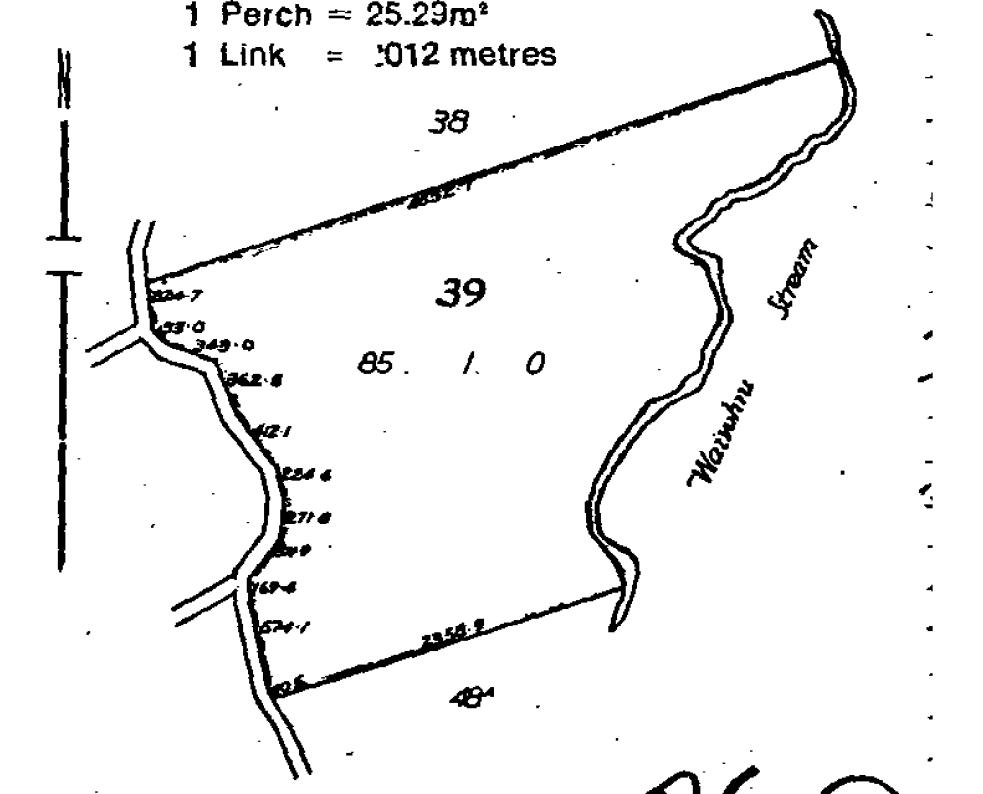


Identifier	NA870/214
Land Registration District	North Auckland
Date Issued	18 November 1947

<b>Prior References</b> NAPR192/298	WA 4792
Estate	Fee Simple
Area	34.4995 hectares more or lea
Legal Description	Allotment 39 Parish of Hote
<b>Registered Owners</b> Matariki Forests	3

### Interests

8860623.1 Notice pursuant to Section 195(2) Climate Change Response Act 2002 - - 9.9.2011 at 3:08 pm





## RECORD OF TITLE UNDER LAND TRANSFER ACT 2017 FREEHOLD

Search Copy

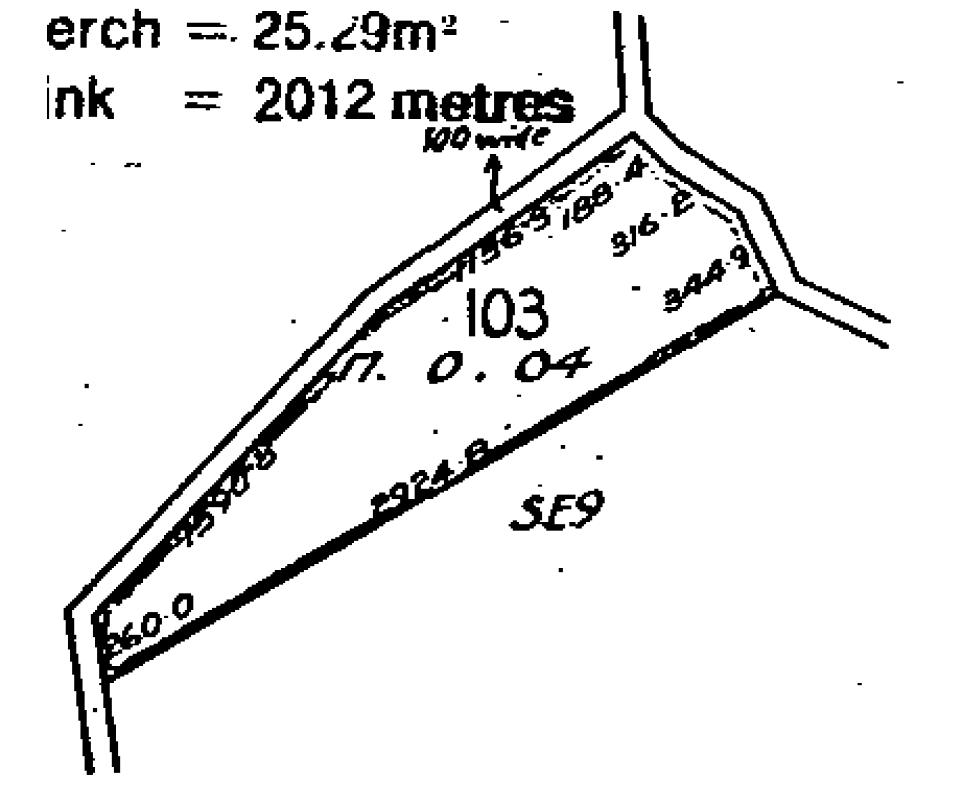


Identifier	NA907/217
Land Registration District	North Auckland
Date Issued	19 May 1949

<b>Prior References</b> NAPR193/232	WA 4947
Estate	Fee Simple
Area	6.8898 hectares more or less
Legal Description	Allotment 103 Hoteo Parish
<b>Registered Owner</b> Matariki Forests	s

### Interests

8860623.1 Notice pursuant to Section 195(2) Climate Change Response Act 2002 - - 9.9.2011 at 3:08 pm





### RECORD OF TITLE UNDER LAND TRANSFER ACT 2017 FREEHOLD Limited as to Parcels Search Copy



Identifier	NA939/169
Land Registration District	North Auckland
Date Issued	07 October 1949

# Prior References

NA308/133	
Estate	Fee Simple
Area	25.6975 hectares more or less
Legal Description	Part Allotment 68 and Part Allotment 69 Parish of Hoteo

### **Registered Owners**

Waste Management NZ Limited

#### Interests

Subject to a pipeline right over parts marked E and F on Plan 99611 created by Transfer B342695.1 - 25.10.1984 at 9.52 am

Subject to a pipeline right (in gross) over parts marked E and F on Plan 99611 in favour of The Natural Gas Corporation of New Zealand Limited created by Transfer B342695.1 - 25.10.1984 at 9.52 am

Land Covenant in Easement Instrument 8271005.1 - 9.10.2009 at 10:13 am

Plan 99611 led AREA IS XII Pakiri S 5.64 S. ersion Factors:  $e^{-} = 4046m^{2}$ ch = 25.29m\* = - 1012 metres <u>Pt.69</u> C.68 (730al A 63. c.68 lð an inci zo: 🔂, 68



## RECORD OF TITLE UNDER LAND TRANSFER ACT 2017 FREEHOLD

Search Copy



Identifier	NA27D/570
Land Registration District	North Auckland
Date Issued	23 August 1974

<b>Prior References</b> NA1090/1	
Estate	Fee Simple
Area	1.8387 hectares more or less
Legal Description	Lot 2 Deposited Plan 71574
<b>Registered</b> Owner	S

Matariki Forests

#### Interests

Subject to Section 59 Land Act 1948

556524.1 Gazette Notice declaring the adjoining State Highway to be a limited access road - 12.4.1978 at 10.46 am 8854986.1 Notice pursuant to Section 195(2) Climate Change Response Act 2002 - - 6.9.2011 at 3:11 pm

