

Appendix 2: Graphic Supplement

Eastern Busway

Appendix 2 Graphic Supplement

Prepared by Boffa Miskell Ltd June 2022

DRAFT



Eastern Busway



Contents

MAPS (EB2)

FIGURE 1: EB2 - Site Location
FIGURE 2: EB2 - Landform
FIGURE 3: EB2 - Hydrology

FIGURE 4: EB2 - Open Space and Vegetation

FIGURE 5: EB2 - Statutory Context
FIGURE 6: EB2 - Viewpoint Locations

VISUAL SIMULATIONS (EB2)

VS1: Existing and Proposed Views from Ti Rakau Drive looking South (with landscape mitigation)
VS2: Existing and Proposed Views from Ti Rakau Drive looking North (with landscape mitigation)
VS3: Existing and Proposed Views from Reeves Road looking West (with landscape mitigation)

VS4: Existing and Proposed Views from William Roberts Road looking South (with landscape mitigation)


MAPS (EB3R)

FIGURE 1: EB3R - Site Location
FIGURE 2: EB3R - Landform
FIGURE 3: EB3R - Hydrology

FIGURE 4: EB3R - Open Space and Vegetation

FIGURE 5: EB3R - Statutory Context





NZ Roads


AMETI - EASTERN BUSWAY 2 (EB2)

Site Location

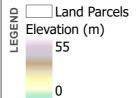
Date: 13 May 2022 | Revision: 0

Plan prepared by Boffa Miskell Limited





Projection: NZGD 2000 New Zealand Transverse Mercator




AMETI - EASTERN BUSWAY 2 (EB2)

Project Manager: Chris.Bentley@boffamiskell.co.nz | Drawn: SGa | Checked: TLi

Landform

Date: 13 May 2022 | Revision: 0 Plan prepared by Boffa Miskell Limited





Projection: NZGD 2000 New Zealand Transverse Mercator

Overland Flow Paths

3 ha and above

4000 m² to 3 ha


Flood Prone Areas Land Parcels

AMETI - EASTERN BUSWAY 2 (EB2)

Hydrology

Date: 03 June 2022 | Revision: 0 Plan prepared by Boffa Miskell Limited Project Manager: Chris.Bentley@boffamiskell.co.nz | Drawn: SGa | Checked: TLi





Projection: NZGD 2000 New Zealand Transverse Mercator

Public Open Space
Land Parcels


AMETI - EASTERN BUSWAY 2 (EB2)

Open Space and Vegetation

Date: 03 June 2022 | Revision: 0 Plan prepared by Boffa Miskell Limited

Project Manager: Chris.Bentley@boffamiskell.co.nz | Drawn: SGa | Checked: TLi





Projection: NZGD 2000 New Zealand Transverse Mercator

Notable Trees
Unitary Plan Zoning
Mixed Housing Suburban
Mixed Housing Urban

POS Informal Recreation Sport and Active Recreation Open Space Community Business Town Centre Terrace Housing & Apartments Neighbourhood Centre POS Conservation **Business Mixed Use**

Aurea Avenue

Special Purpose General Coastal Marine Coastal Mooring Coastal Minor Port

Coastal Transition

AMETI - EASTERN BUSWAY 2 (EB2) **Statutory Context**

Date: 13 May 2022 | Revision: 0

Plan prepared by Boffa Miskell Limited Project Manager: Chris.Bentley@boffamiskell.co.nz | Drawn: SGa | Checked: TLi Figure 5

Marriott Road





1:3,500 @ A3

DRAFT

Projection: NZGD 2000 New Zealand Transverse Mercator



Viewpoint Locations

AMETI - EASTERN BUSWAY 2 (EB2)

Viewpoint Locations

Date: 02 June 2022 | Revision: 0 Plan prepared by Boffa Miskell Limited

Project Manager: chris.bentley@boffamiskell.co.nz | Drawn: PMo | Checked:







NZTM Easting : 1 766 601.8 mE NZTM Northing : 5 912 970.4 mN Elevation/Eye Height : 8.6m / 1.6m Date of Photography : 4:46pm 17 Dec 2021 NZDT Horizontal Field of View Projection : Rectilinear Image Reading Distance @ A3 is 20 cm

EB234-1-RD-MD-Z2-ROAD_DESIGN_EB2.dwg Data Sources: EB-2-D-2-ST-MD-003100.rvt & EB-2-D-2-ST-MD-003110.rvt **DRAFT**

AMETI - EASTERN BUSWAY 2 (EB2) View from Ti Rakau Drive looking South

Project Manager: chris.bentley@boffamiskell.co.nz | Drawn: PMo/JMy | Checked: RGo

Date: June 2022 Revision: 1

Plan prepared by Boffa Miskell Limited

VS