





Rosedale Bus Station

entrance points to the RTN station

Rapid Transport Network (RTN) station

Whilst due care has been taken, Auckland Council gives no warranty as to the accuracy and completeness of any nformation on this map/plan and accepts to liability for any error, omission or use o he information.








Smales Farm Bus

entrance points to the RTN station

Rapid Transport Network (RTN) station

Whilst due care has been taken, Auckland Council gives no warranty as to the accuracy and completeness of any nformation on this map/plan and accepts no liability for any error, omission or use o the information.







Sturges Rd Train Station

entrance points to the RTN station

Rapid Transport Network (RTN) station

Whilst due care has been taken, Auckland Council gives no warranty as to the accuracy and completeness of any nformation on this map/plan and accepts to liability for any error, omission or use o he information.







Sunnynook Bus Station

entrance points to the RTN station

Rapid Transport Network (RTN) station

Whilst due care has been taken, Auckland Council gives no warranty as to the accuracy and completeness of any information on this map/plan and accepts no liability for any error, omission or use o the information.







Sunnyvale Train Station

entrance points to the RTN station

Rapid Transport Network (RTN) station

Whilst due care has been taken, Auckland Council gives no warranty as to the accuracy and completencess of any nformation on this map/plan and accepts no liability for any error, omission or use o the information.



Auckland Council




Swanson Train Station

entrance points to the RTN station

Rapid Transport Network (RTN) station

Whilst due care has been taken, Auckland Council gives no warranty as to the accuracy and completeness of any nformation on this map/plan and accepts no liability for any error, omission or use o the information.





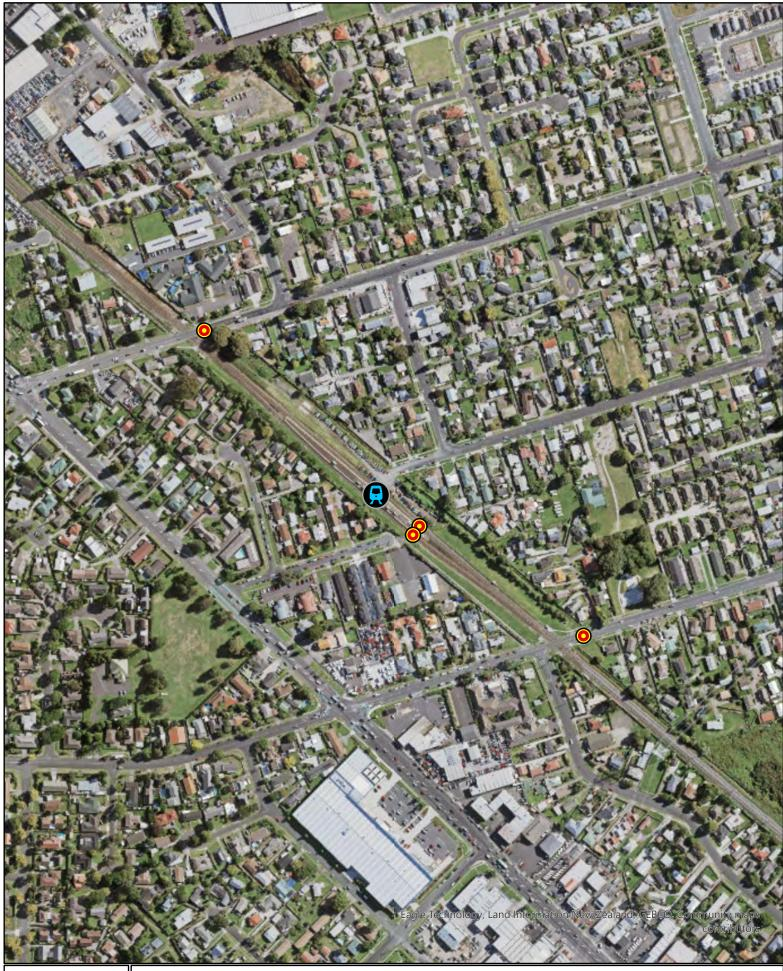


Sylvia Park Train Station

entrance points to the RTN station

Rapid Transport Network (RTN) station

Whilst due care has been taken, Auckland Council gives no warranty as to the accuracy and completencess of any information on this map/plan and accepts no liability for any error, omission or use o the information.







Takaanini Train Station

entrance points to the RTN station

Rapid Transport Network (RTN) station

Whilst due care has been taken, Auckland Council gives no warranty as to the accuracy and completeness of any nformation on this map/plan and accepts no liability for any error, omission or use of the information.







Te Mahia Train Station

entrance points to the RTN station

Rapid Transport Network (RTN) station

Whilst due care has been taken, Auckland Council gives no warranty as to the accuracy and completeness of any nformation on this map/plan and accepts to liability for any error, omission or use o he information.

Appendix 13

Metropolitan Centre zone edge: Zone 'entrance points' maps







Albany Metro Centre

entrance points to the Metro Centre Business - Metropolitan Centre Zone

nilst due care has been taken, Auckland no warranty as to the







Botany Metro Centre

entrance points to the Metro Centre Business - Metropolitan Centre Zone

hilst due care has been taken, Auckland puncil gives no warranty as to the nd accepts litv for ar





care has been taken, Auckland res no warranty as to the



Henderson Metro Centre

entrance points to the Metro Centre Business - Metropolitan Centre Zone







Manukau Metro Centre

entrance points to the Metro Centre Business - Metropolitan Centre Zone

care has been taken, Auckland anty as to the



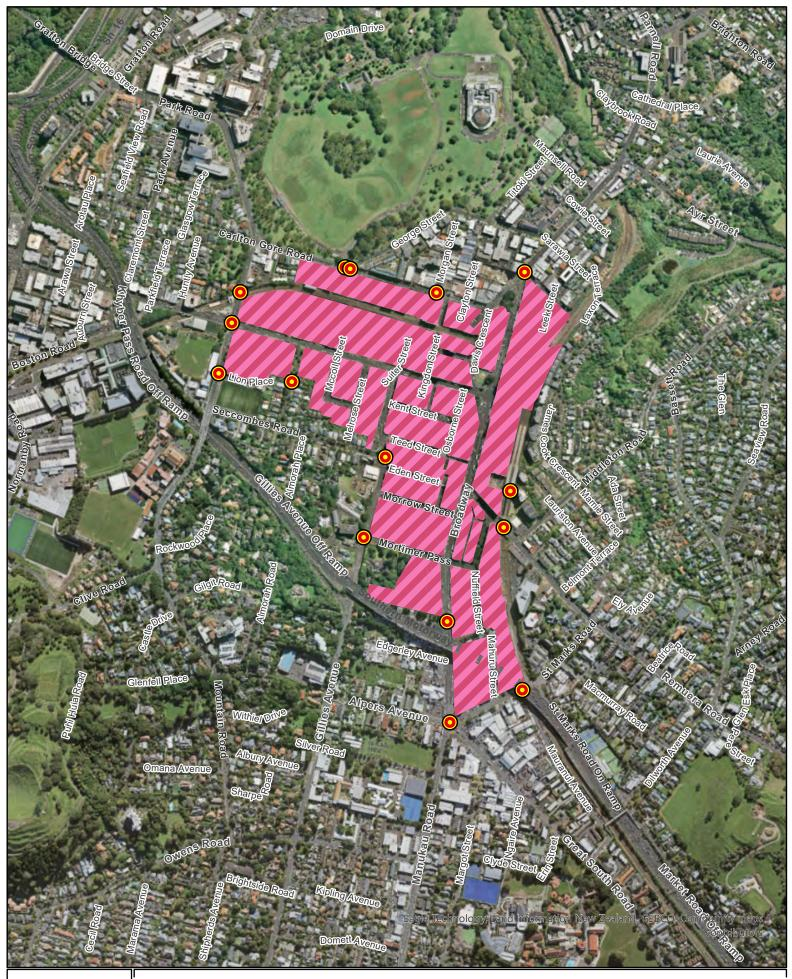




New Lynn Metro Centre

entrance points to the Metro Centre Business - Metropolitan Centre Zone

hilst due care has been taken, Auckland puncil gives no warranty as to the







Newmarket Metro Centre

o entrance points to the Metro Centre Business - Metropolitan Centre Zone

/hilst due care has been taken, Auckland ouncil gives no warranty as to the ccuracy and completeness of any this m and accepts lity for any





care has been taken, Auckland anty as to the



Papakura Metro Centre

o entrance points to the Metro Centre Business - Metropolitan Centre Zone





0

Sylvia Park Metro Centre

entrance points to the Metro Centre Business - Metropolitan Centre Zone

care has been taken, Auckland no war ranty as to the





Whilst due care has been taken, Auckland ouncil gives no warranty as to the ccuracy and completeness of any iformation on this map/plan and accepts o liability for any error, omission or use of he information.



Takapuna Metro Centre

o entrance points to the Metro Centre Business - Metropolitan Centre Zone







Westgate / Massey North Metro Centre

o entrance points to the Metro Centre Business - Metropolitan Centre Zone

hilst due care has been taken, Auckland ouncil gives no warranty as to the curracy and completeness of any this m nd accents ility for any

Appendix 14

City Centre zone edge: Zone 'entrance points' map



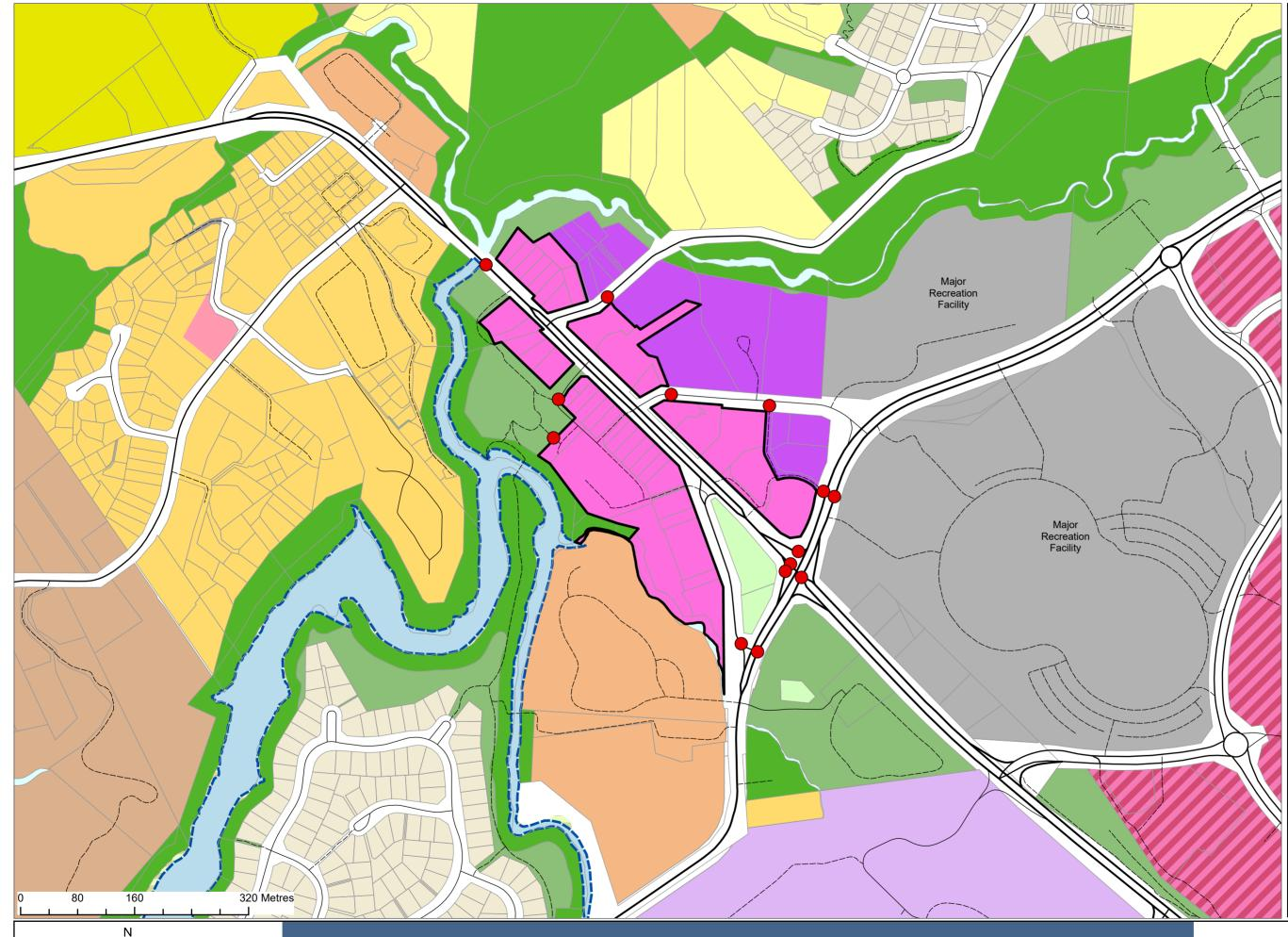
re has been taken. Auckland ranty as to the

Business - City Centre Zone o entrance points to the City Centre zone

**Appendix 15** 

200m walking distance from 28 local and town centres:

Zone 'entrance points' maps



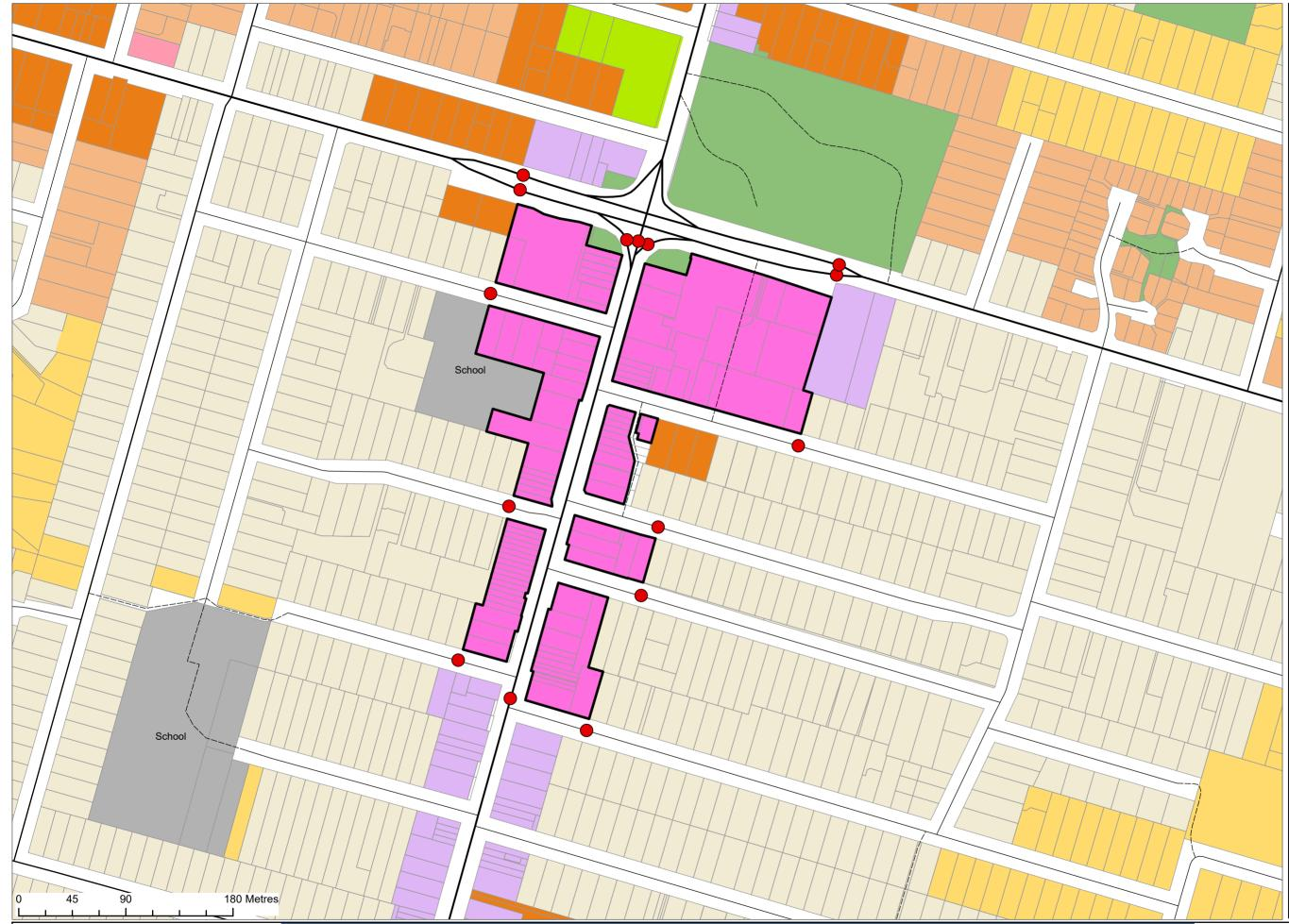


Albany Village Town Centre

	Centre Zone
	Centre Entrance
	Property Parcel
Auc	kland Unitary Plan Zones
	Residential - Large Lot Zone
	Residential - Rural and Coastal Settlement Zone
	Residential - Single House Zone
	Residential - Mixed Housing Suburban Zone
	Residential - Mixed Housing Urban Zone
	Residential -Terrace Housing and
	Apartment Buildings Zone
	Open Space - Conservation Zone
	Open Space - Informal Recreation Zone
	Open Space - Sport and Active Recreation Zone
	Open Space - Civic Spaces Zone
	Open Space - Community Zone
	Business - City Centre Zone
	Business - Metropolitan Centre Zone
	Business - Town Centre Zone
	Business - Local Centre Zone
	Business - Neighbourhood Centre Zone
	Business - Mixed Use Zone
	Business - General Business Zone
	Business - Business Park Zone
	Business - Heavy Industry Zone
	Business - Light Industry Zone
	Future Urban Zone
	Green Infrastructure Corridor (Operative in some Special Housing Areas)
	Rural - Rural Production Zone
	Rural - Mixed Rural Zone
	Rural - Rural Coastal Zone
	Rural - Rural Conservation Zone
	Rural - Countryside Living Zone
	Rural - Waitakere Foothills Zone
	Rural - Waitakere Ranges Zone
	Strategic Transport Corridor Zone
	Special Purpose Zone
	Coastal - General Coastal Marine Zone [rcp]
	Coastal - Marina Zone [rcp/dp]
	Coastal - Mooring Zone [rcp]
	Coastal - Minor Port Zone [rcp/dp]
	Coastal - Ferry Terminal Zone [rcp/dp]
	Coastal - Defence Zone [rcp]
	Coastal - Coastal Transition Zone
	Water [i]
	Hauraki Gulf Islands
	Road [i]



Plans and Places





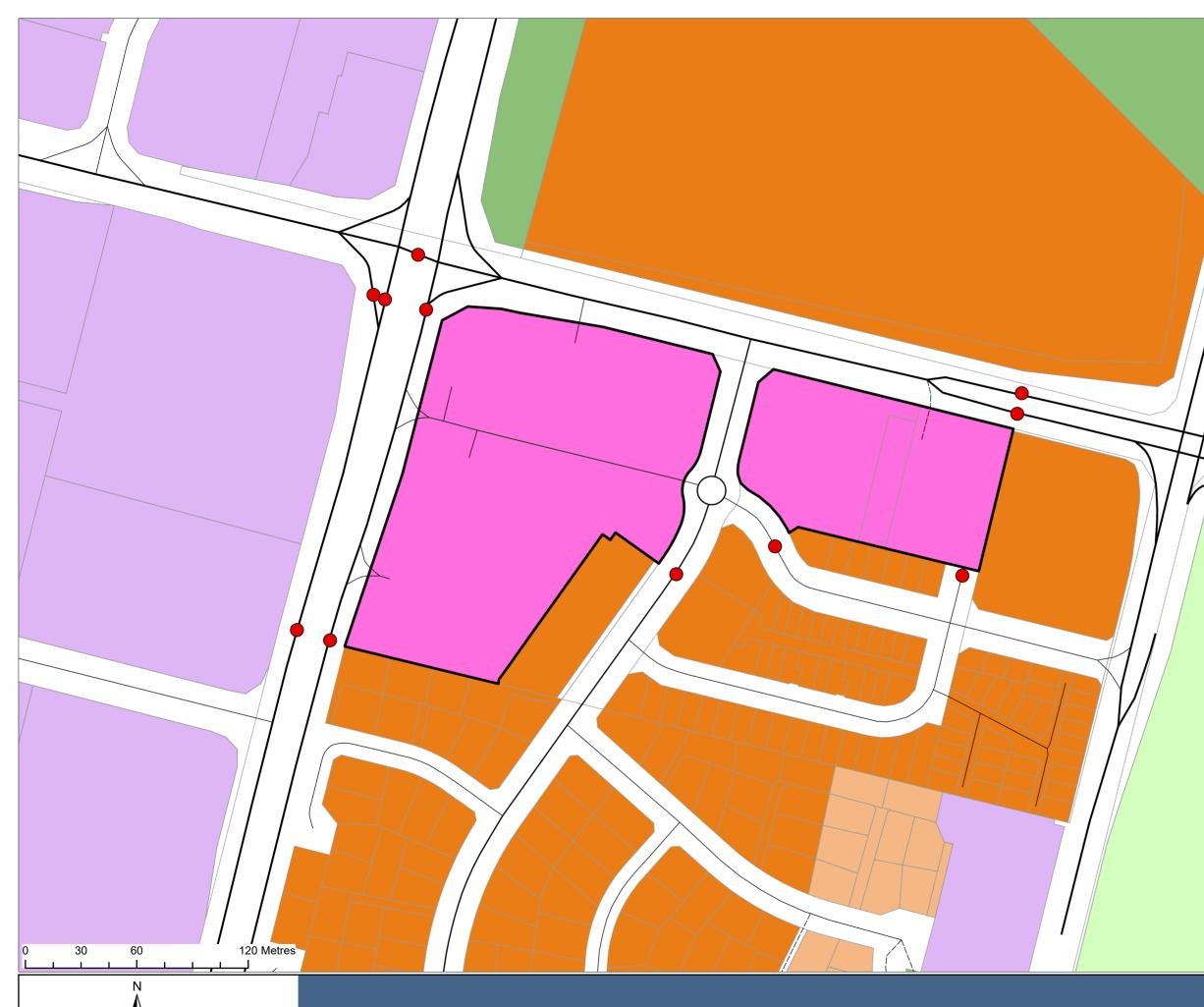
Ν

**Balmoral Town Centre** 

	Centre Zone
	Centre Entrance
	Property Parcel
Auc	kland Unitary Plan Zones
	Residential - Large Lot Zone
	Residential - Rural and Coastal Settlement Zone
	Residential - Single House Zone
	Residential - Mixed Housing Suburban Zone
	Residential - Mixed Housing Urban Zone
	Residential -Terrace Housing and
	Apartment Buildings Zone
	Open Space - Conservation Zone
	Open Space - Informal Recreation Zone
	Open Space - Sport and Active Recreation Zone
	Open Space - Civic Spaces Zone
	Open Space - Community Zone Business - City Centre Zone
	Business - Metropolitan Centre Zone
	Business - Town Centre Zone
	Business - Local Centre Zone
	Business - Neighbourhood Centre Zone
	Business - Mixed Use Zone
	Business - General Business Zone
	Business - Business Park Zone
	Business - Heavy Industry Zone
	Business - Light Industry Zone
	Future Urban Zone
	Green Infrastructure Corridor
	(Operative in some Special Housing Areas)
	Rural - Rural Production Zone
	Rural - Mixed Rural Zone
	Rural - Rural Coastal Zone
	Rural - Rural Conservation Zone
	Rural - Countryside Living Zone Rural - Waitakere Foothills Zone
	Rural - Waitakere Ranges Zone
	Strategic Transport Corridor Zone
	Special Purpose Zone
	Coastal - General Coastal Marine Zone [rcp]
	Coastal - Marina Zone [rcp/dp]
	Coastal - Mooring Zone [rcp]
	Coastal - Minor Port Zone [rcp/dp]
	Coastal - Ferry Terminal Zone [rcp/dp]
	Coastal - Defence Zone [rcp]
	Coastal - Coastal Transition Zone
	Water [i]
	Hauraki Gulf Islands
	Road [i]
1	




Plans and Places



Whilst due care has been taken, Auckland Council gives no warranty as to the accuracy and completeness of any information on this map/plan and accepts no liability for any error, omission or use of the information. **Botany Junction Town** 

Costal Co





Plans and Places