

Search Copy



Identifier Land Registration District North Auckland **Date Issued**

376597 18 November 2011

Prior References

110147

Fee Simple **Estate**

356 square metres more or less Area Legal Description Lot 2 Deposited Plan 394135

Registered Owners Zhongdong Yang

Fee Simple - 1/4 share **Estate**

108 square metres more or less Area **Legal Description** Lot 5 Deposited Plan 394135

Registered Owners Zhongdong Yang

Interests

C428346.1 Certificate pursuant to Section 94C Transit New Zealand Act 1989 declaring that part of State Highway 18 known as Hobsonville Road, commencing at its junction with State Highway 16 and proceeding in an eastern direction to Upper Harbour Drive to be a limited access road - 5.11.1992 at 2.01 pm

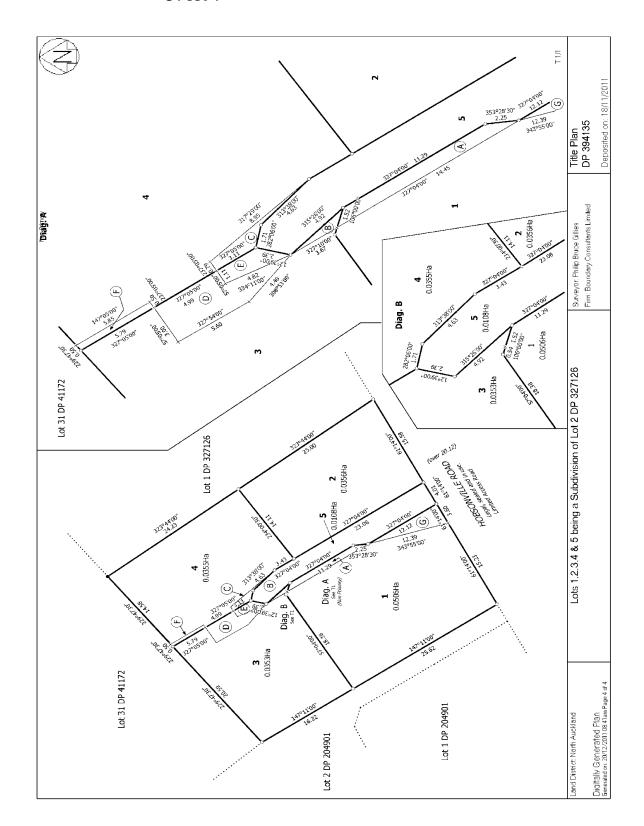
Appurtenant hereto is a stormwater drainage right created by Easement Instrument 5845394.3 - 18.12.2003 at 9:34 am

The easements created by Easement Instrument 5845394.3 are subject to Section 243 (a) Resource Management Act 1991

8887148.1 Consent Notice pursuant to Section 221 Resource Management Act 1991 - 18.11.2011 at 4:46 pm (affects Lot 2 DP 394135)

Subject to Section 241(2) Resource Management Act 1991 (affects DP 394135)

10966609.4 Mortgage to Industrial and Commercial Bank of China (New Zealand) Limited - 30.11.2017 at 4:51 pm





Search Copy



Identifier Land Registration District North Auckland **Date Issued**

376598 18 November 2011

Prior References

110147

Fee Simple **Estate**

353 square metres more or less Area Legal Description Lot 3 Deposited Plan 394135

Registered Owners

Jieun An

Fee Simple - 1/4 share **Estate**

Area 108 square metres more or less Legal Description Lot 5 Deposited Plan 394135

Registered Owners

Jieun An

Interests

C428346.1 Certificate pursuant to Section 94C Transit New Zealand Act 1989 declaring that part of State Highway 18 known as Hobsonville Road, commencing at its junction with State Highway 16 and proceeding in an eastern direction to Upper Harbour Drive to be a limited access road - 5.11.1992 at 2.01 pm

Appurtenant hereto is a stormwater drainage right created by Easement Instrument 5845394.3 - 18.12.2003 at 9:34 am

The easements created by Easement Instrument 5845394.3 are subject to Section 243 (a) Resource Management Act 1991

8887148.1 Consent Notice pursuant to Section 221 Resource Management Act 1991 - 18.11.2011 at 4:46 pm (affects Lot 3 DP 394135)

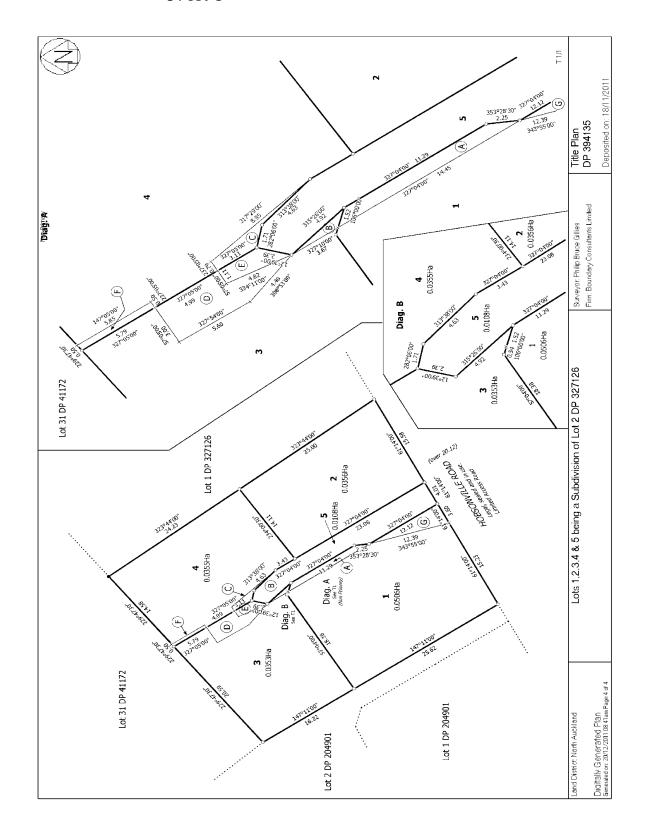
Subject to Section 241(2) Resource Management Act 1991 (affects DP 394135)

Subject to a right to convey electricity, gas, telecommunications, water and computer media over part Lot 3 DP 394135 marked B on DP 394135, stormwater drainage easement over part Lot 3 DP 394135 marked D on DP 394135 and right of way and stormwater drainage easement over part Lot 3 DP 394135 marked E on DP 394135 created by Easement Instrument 8887148.5 - 18.11.2011 at 4:46 pm

Appurtenant hereto is a right to convey electricity, gas, telecommunications, water and computer media and stormwater drainage easement and appurtenant to Lot 3 DP 394135 herein is a right of way created by Easement Instrument 8887148.5 - 18.11.2011 at 4:46 pm

Some of the easements created by Easement Instrument 8887148.5 are subject to Section 243 (a) Resource Management Act 1991 (see DP 394135)

11616310.3 Mortgage to ANZ Bank New Zealand Limited - 29.11.2019 at 4:16 pm





Search Copy



Identifier Land Registration District North Auckland **Date Issued**

376599 18 November 2011

Prior References

110147

Fee Simple **Estate**

Area 355 square metres more or less Legal Description Lot 4 Deposited Plan 394135

Registered Owners Yinan Pan and Jiayi Chen

Fee Simple - 1/4 share **Estate**

Area 108 square metres more or less Legal Description Lot 5 Deposited Plan 394135

Registered Owners Yinan Pan and Jiayi Chen

Interests

C428346.1 Certificate pursuant to Section 94C Transit New Zealand Act 1989 declaring that part of State Highway 18 known as Hobsonville Road, commencing at its junction with State Highway 16 and proceeding in an eastern direction to Upper Harbour Drive to be a limited access road - 5.11.1992 at 2.01 pm

Appurtenant hereto is a stormwater drainage right created by Easement Instrument 5845394.3 - 18.12.2003 at 9:34 am

The easements created by Easement Instrument 5845394.3 are subject to Section 243 (a) Resource Management Act 1991

8887148.1 Consent Notice pursuant to Section 221 Resource Management Act 1991 - 18.11.2011 at 4:46 pm (affects Lot 4 DP 394135)

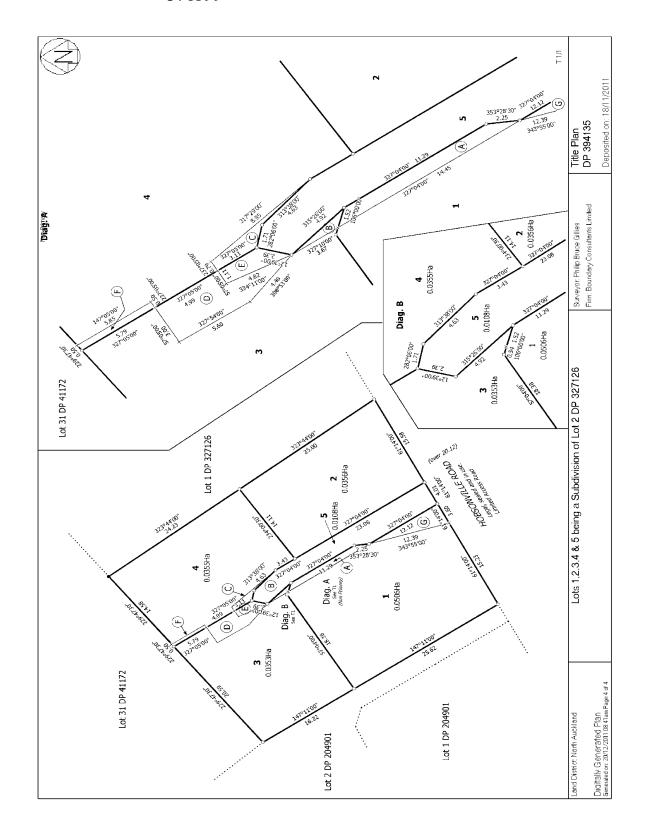
Subject to Section 241(2) Resource Management Act 1991 (affects DP 394135)

Subject to a right of way over part Lot 4 DP 394135 marked C on DP 394135 and stormwater drainage easement over part Lot 4 DP 394135 marked F on DP 394135 created by Easement Instrument 8887148.5 - 18.11.2011 at 4:46

Appurtenant hereto is a stormwater drainage easement, right to convey electricity, gas, telecommunications, water and computer media and appurtenant to Lot 4 DP 394135 herein is a right of way created by Easement Instrument 8887148.5 - 18.11.2011 at 4:46 pm

Some of the easements created by Easement Instrument 8887148.5 are subject to Section 243 (a) Resource Management Act 1991 (see DP 394135)

10023146.2 Mortgage to ANZ Bank New Zealand Limited - 14.4.2015 at 6:09 pm





RECORD OF TITLE UNDER LAND TRANSFER ACT 2017 GAZETTE NOTICE

Search Copy



Identifier

Land Registration District North Auckland **Date Registered**

570610

10 November 2011 07:00 am

Prior References

NA26B/617

Fee Simple GN 8910540.4 Type Instrument

Area 4.3746 hectares more or less

Legal Description Section 7 Survey Office Plan 445955

Purpose Severance

Registered Owners Her Majesty the Queen

Interests

Title Diagram GN 8910549.4

Extract from New Zealand Gazette, 3/11/2011, No. 168, p. 4704

Severance Taken—State Highway 16, Hobsonville, Auckland

Pursuant to section 119(1) of the Public Works Act 1981, and to a delegation from the Minister for Land Information, Ronald Alistair Jolly, Land Information New Zealand, declares the land described in the Schedule to this notice to be taken as severance and shall remain vested in the Crown on the date of publication hereof in the New Zealand Gazette.

North Auckland Land District—Auckland Schedule

Severance

Area ha

Description

4.3746 Part Lot 1 DP 67207 (part Computer Freehold Register NA26B/617); shown as Section 7 on SO 445955.

Dated at Wellington this 27th day of October 2011.

R. A. JOLLY, for the Minister for Land Information.
(LINZ CPC/2011/16290)

107673

NOTICE NO: 7673



RECORD OF TITLE UNDER LAND TRANSFER ACT 2017 GAZETTE NOTICE

Search Copy



Identifier 579742

Land Registration District North Auckland **Date Registered** 28 March 2012 07:00 am

Prior References

6039970.1 D622123.1 NA21C/1292

NA41D/693 NA41D/696

Type Fee Simple **Instrument** GN 9023653.1

Area 266 square metres more or less

Legal Description Section 35, 41-42, 45-46, 49, 51-54 Survey

Office Plan 447691

Purpose for the Functioning Indirectly of a Road

(Segregation Strip)

Registered Owners Her Majesty The Queen

Interests

Extract from New Zealand Gazette, 22/3/2012, No. 35, p. 1070.

Land Declared Road and Segregation Strip-State Highway 18, Hobsonville, Auckland

Pursuant to the Public Works Act 1981, and to a delegation from the Minister for Land Information, Kerry McPhail, Land Information New Zealand:

- (a) Pursuant to section 114, declares the land described in the First Schedule to this notice to be road which, pursuant to section 5 of the Land Transport Management Act 2003, forms part of State Highway 18 and remains vested in the Crown and which has the effect of adding the land in the Second Schedule to State Highway 18, pursuant to section 5 of the Land Transport Management Act 2003, and vests in the Crown. and vests in the Crown:
- (b) Declares the land described in the Third Schedule to this notice to be set apart, pursuant to section 52(1), for the functioning indirectly of a road (segregation strip) and shall remain vested in the Crown;
- (c) Pursuant to section 116, declares the road described in the Fourth Schedule to this notice to be stopped and, pursuant to section 52(1), is set apart for the functioning indirectly of a road (segregation strip) and shall remain varied in the Crown vested in the Crown

on the date of publication hereof in the New Zealand Gazette.

North Auckland Land District—Auckland First Schedule

Land Declared as Road

ha	Description
1.4493	Part Section 1 SO 70438 (part Gazette Notice D622123.1); shown as Section 1 on SO 447691.
1.6878	Part Lot 7 DP 62344 (part Computer Freehold Register NA41D/696); shown as Section 4 on SO 447691.
1.0303	Part Lot 4 DP 62344 (part Computer Freehold Register NA41D/693); shown as Section 5 on SO 447601

2.6396 Part Section 1 SO 332263 (part Gazette Notice 6039970.1); shown as Section 11 on SO 447691. Part Lot 2 DP 66045 (part Computer Freehold Register NA21C/1292); shown as Section 12 on 2.9965 SO 447691

Second Schedule

Legal Road to be Added to State Highway

cgar Ron	a to be Auden to State Highway
Area m ²	Description
9838	Part Legal Road (Trig Road); shown as Section 13 on SO 447691.
2908	Part Legal Road (Trig Road); shown as Section 23 on SO 447691.
5	Part Legal Road (Trig Road); shown as Section

43 on SO 447691. 7 Part Legal Road (Trig Road); shown as Section

44 on SO 447691.

Part Legal Road (Trig Road); shown as Section 59 on SO 447691.

Land Set Apart for the Functioning Indirectly of a Road (Segregation Strip)

Area

Description

Part Lot 7 DP 62344 (part Computer Freehold Register NA41D/696); shown as Section 35 on

SO 447691

- Part Section 1 SO 332263 (part Gazette Notice 6039970.1); shown as Section 41 on SO 447691.
- Part Section 1 SO 332263 (part Gazette Notice 6039970.1); shown as Section 42 on SO 447691.
- Part Section 1 SO 332263 (part Gazette Notice 6039970.1); shown as Section 45 on SO 447691.
- Part Lot 2 DP 66045 (part Computer Freehold Register NA21C/1292); shown as Section 46 on SO 447691.
- Part Lot 4 DP 62344 (part Computer Freehold Register NA41D/693); shown as Section 49 on SO 447691.
- Part Lot 4 DP 62344 (part Computer Freehold Register NA41D/693); shown as Section 51 on SO 447691.
- Part Lot 7 DP 62344 (part Computer Freehold Register NA41D/696); shown as Section 52 on SO 447691.
- Part Lot 7 D 62344 (part Computer Freehold Register NA41D/696); shown as Section 53 on SO 447691.
- Part Section 1 SO 70438 (balance Gazette Notice 48 D622123.1); shown as Section 54 on SO 447691.

Fourth Schedule

Road Stopped and Set Apart for the Functioning Indirectly of a Road (Segregation Strip)

Area. Description Part State Highway; shown as Section 43 on SO 447691. Part State Highway; shown as Section 44 on SO 447691. Part State Highway; shown as Section 59 on

SO 447691. Dated at Wellington this 15th day of March 2012. K. MCPHAIL, for the Minister for Land Information. (LINZ CPC/2011/16289)

Title Diagram Title Dia 001.12/04/12.08:16

NOTICE NO: 1753



RECORD OF TITLE UNDER LAND TRANSFER ACT 2017 GAZETTE NOTICE

Search Copy



Identifier

Date Registered

579743 Land Registration District North Auckland

28 March 2012 07:00 am

Prior References

9023653.1

Fee Simple GN 9023653.1 Type Instrument

Area 69 square metres more or less **Legal Description** Section 43-44, 59 Survey Office Plan

447691

for the Functioning Indirectly of a Road **Purpose**

(Segregation Strip)

Registered Owners Her Majesty the Queen

Interests

Extract from New Zealand Gazetta, 22/3/2012, No. 35, p. 1070

Land Declared Road and Segregation Strip— State Highway 18, Hobsonville, Auckland

Pursuant to the Public Works Act 1981, and to a delegation from the Minister for Land Information, Kerry McPhail, Land Information New Zealand:

- (a) Pursuant to section 114, declares the land described in the First Schedule to this notice to be road which, pursuant to section 5 of the Land Transport Management Act 2003, forms part of State Highway 18 and remains vested in the Crown and which has the effect of adding the land in the Second Schedule to State Highway 18, pursuant to section 5 of the Land Transport Management Act 2003, and vests in the Crown;
- (b) Declares the land described in the Third Schedule to this notice to be set apart, pursuant to section 52(1), for the functioning indirectly of a road (segregation strip) and shall remain vested in the Crown;
- (c) Pursuant to section 116, declares the road described in the Fourth Schedule to this notice to be stopped and, pursuant to section 52(1), is set apart for the functioning indirectly of a road (segregation strip) and shall remain vested in the Crown

on the date of publication hereof in the New Zealand Gazette.

North Auckland Land District—Auckland

First Schedule

Area

Land Declared as Road

ha	Description
1.4493	Part Section 1 SO 70438 (part Gazette Notice D622123.1); shown as Section 1 on SO 447691.
1.6878	Part Lot 7 DP 62344 (part Computer Freehold Register NA41D/696); shown as Section 4 on SO 447691.
1.0303	Part Lot 4 DP 62344 (part Computer Freehold Revisier NA41D/693); shown as Section 5 on

Description

Register NA41D/693); shown as Section 5 of SO 447691.

2.6396 Part Section 1 SO 332263 (part Gazette Notice

2.6396 Part Section 1 SO 332263 (part Gazette Notice 6039970.1); shown as Section 11 on SO 447691.

2.9965 Part Lot 2 DP 66045 (part Computer Freehold Register NA21C/1292); shown as Section 12 on SO 447691.

Second Schedule

Legal Road to be Added to State Highway

44 on SO 447691.

Area m²	Description
9838	Part Legal Road (Trig Road); shown as Section 13 on SO 447691.
2908	Part Legal Road (Trig Road); shown as Section 23 on SO 447691.
5	Part Legal Road (Trig Road); shown as Section

57 Part Legal Road (Trig Road); shown as Section 59 on SO 447691. Third Schedule

Land Set Apart for the Functioning Indirectly of a Road (Segregation Strip)

Area m²

Description

Part Legal Road (Trig Road); shown as Section

Part Lot 7 DP 62344 (part Computer Freehold Register NA41D/696); shown as Section 35 on SO 447691.

- 10 Part Section 1 SO 332263 (part Gazette Notice 6039970.1); shown as Section 41 on SO 447691.
- 11 Part Section 1 SO 332263 (part Gazette Notice 6039970.1); shown as Section 42 on SO 447691.
- Part Section 1 SO 332263 (part Gazette Notice 6039970.1); shown as Section 45 on SO 447691.
- Part Lot 2 DP 66045 (part Computer Freehold Register NA21C/1292); shown as Section 46 on SO 447691.
- Part Lot 4 DP 62344 (part Computer Freehold Register NA41D/693); shown as Section 49 on SO 447691.
- 40 Part Lot 4 DP 62344 (part Computer Freehold Register NA41D/693); shown as Section 51 on SO 447691.
- 8 Part Lot 7 DP 62344 (part Computer Freehold Register NA41D/696); shown as Section 52 on SO 447691.
- 24 Part Lot 7 D 62344 (part Computer Freehold Register NA41D/696); shown as Section 53 on SO 447691.
- 48 Part Section 1 SO 70438 (balance Gazette Notice D622123.1); shown as Section 54 on SO 447691.

Fourth Schedule

Road Stopped and Set Apart for the Functioning Indirectly of a Road (Segregation Strip)

Area Description

- 5 Part State Highway; shown as Section 43 on SO 447691.
- 7 Part State Highway; shown as Section 44 on SO 447691.
- 57 Part State Highway; shown as Section 59 on SO 447691.

Dated at Wellington this 15th day of March 2012. K. MCPHAIL, for the Minister for Land Information. (LINZ CPC/2011/16289)

Title Diagram Title Dia



NOTICE NO: 1753



Search Copy



Identifier Land Registration District North Auckland **Date Issued**

649590 17 October 2014

Prior References

NA1921/84

Fee Simple **Estate**

Area 459 square metres more or less Legal Description Lot 1 Deposited Plan 467569

Registered Owners

Samuel Joseph Peterson as to a 1/2 share Janessa Rachelle Bartsch as to a 1/2 share

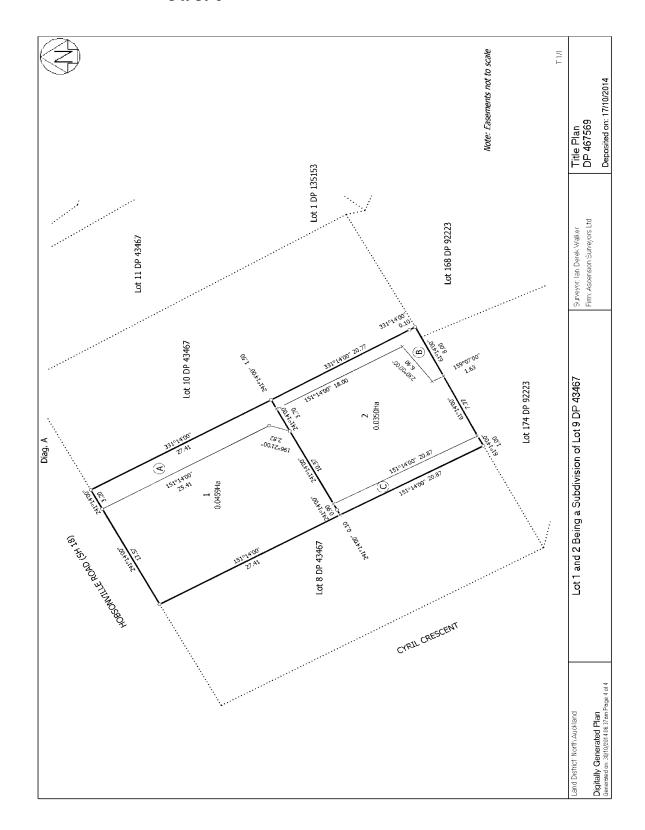
Interests

5:09 pm

9858227.5 Consent Notice pursuant to Section 221 Resource Management Act 1991 - 17.10.2014 at 5:09 pm Subject to a right to convey telecommunications and computer media in gross over part marked A on DP 467569 in favour of Chorus New Zealand Limited created by Easement Instrument 9858227.6 - 17.10.2014 at 5:09 pm Subject to a right of way and a right to convey water, electricity, telecommunications and computer media over part marked A on DP 467569 created by Easement Instrument 9858227.8 - 17.10.2014 at 5:09 pm Appurtenant hereto is a right to convey wastewater created by Easement Instrument 9858227.8 - 17.10.2014 at

The easements created by Easement Instrument 9858227.8 are subject to Section 243 (a) Resource Management Act 1991

10042305.3 Mortgage to Westpac New Zealand Limited - 30.4.2015 at 4:41 pm





Search Copy



Identifier Land Registration District North Auckland **Date Issued**

756484

06 November 2017

Prior References

NA106C/433 NA106C/432

Fee Simple **Estate**

Area 890 square metres more or less

Legal Description Lot 1-2 Deposited Plan 503537 and Lot 2

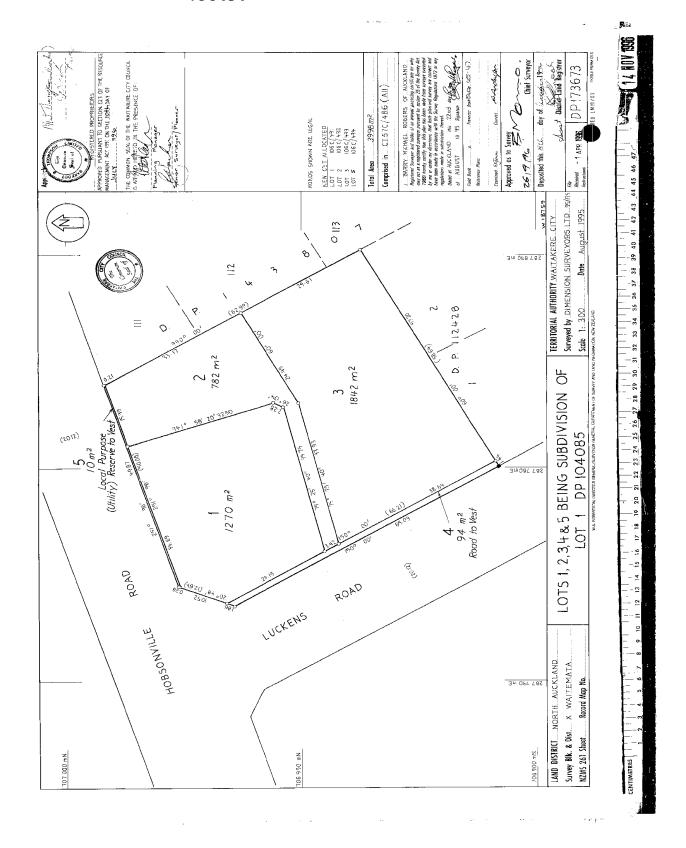
Deposited Plan 173673

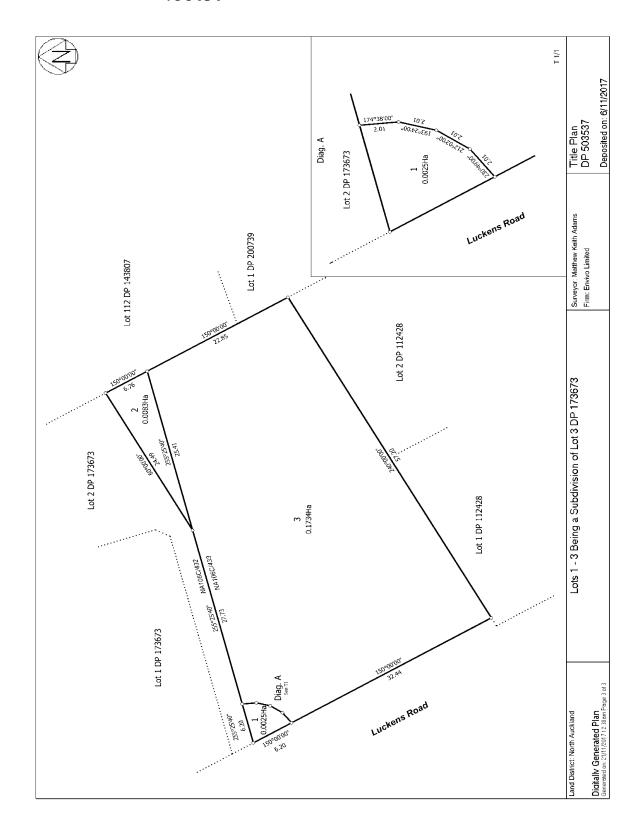
Registered Owners

Christopher Lewis Keall, Heather Janet Keall and Rowan Stanley Kingstone

Interests

Subject to Section 241(2) Resource Management Act 1991 (see DP 503537) Land Covenant in Covenant Instrument 12315797.1 - 1.2.2022 at 9:53 am







Search Copy



Identifier Land Registration District North Auckland **Date Issued**

1000393

19 May 2022

Prior References

NA11A/79

Fee Simple **Estate**

136 square metres more or less Area Legal Description Lot 1, 6 Deposited Plan 563162

Registered Owners

Mark Darron Waller, Ruth Vivienne Waller and DHT (2020) 4 Limited

Fee Simple - 1/4 share **Estate**

Area 181 square metres more or less Legal Description Lot 5 Deposited Plan 563162

Registered Owners

Mark Darron Waller, Ruth Vivienne Waller and DHT (2020) 4 Limited

Interests

Subject to Section 241(2) Resource Management Act 1991 (affects DP 563162)

12252703.2 Consent Notice pursuant to Section 221 Resource Management Act 1991 - 19.5.2022 at 11:09 am (affects Lot 1 DP 563162)

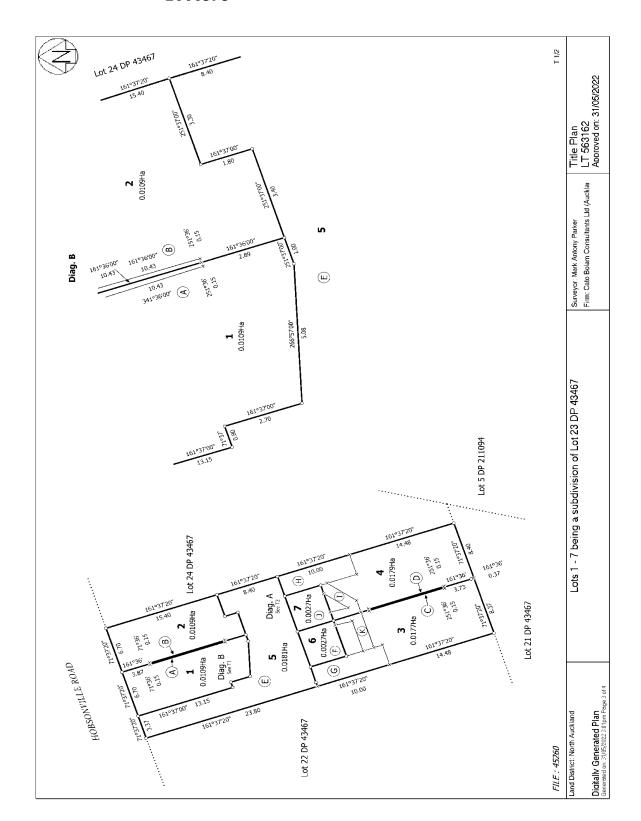
Subject to a right (in gross) to convey telecommunications over part Lot 5 DP 563162 marked E on DP 563162 in favour of Chorus New Zealand Limited created by Easement Instrument 12252703.3 - 19.5.2022 at 11:09 am

Subject to a right to convey water, electricity and telecommunications and right to drain water over part Lot 5 DP 563162 marked E, right to a party wall over part Lot 1 DP 563162 marked A, right to drain water and convey electricty over part Lot 6 DP 563162 marked F all on DP 563162 created by Easement Instrument 12252703.4 -19.5.2022 at 11:09 am

Appurtenant hereto is a right to drain water, to Lot 1 DP 563162 is a right to a party wall and to Lot 1 and 6 DP 563162 is a right to convey water, electricity and telecommunications and created by Easement Instrument 12252703.4 - 19.5.2022 at 11:09 am

The easements created by Easement Instrument 12252703.4 are subject to Section 243 (a) Resource Management Act 1991

Land Covenant in Covenant Instrument 12252703.5 - 19.5.2022 at 11:09 am (affects Lot 1 and 6 DP 563162)





Search Copy



Identifier Land Registration District North Auckland **Date Issued**

1000394

19 May 2022

Prior References

NA11A/79

Fee Simple **Estate**

136 square metres more or less Area Legal Description Lot 2, 7 Deposited Plan 563162

Registered Owners

Mark Darron Waller, Ruth Vivienne Waller and DHT (2020) 4 Limited

Fee Simple - 1/4 share **Estate**

Area 181 square metres more or less Legal Description Lot 5 Deposited Plan 563162

Registered Owners

Mark Darron Waller, Ruth Vivienne Waller and DHT (2020) 4 Limited

Interests

Subject to Section 241(2) Resource Management Act 1991 (affects DP 563162)

12252703.2 Consent Notice pursuant to Section 221 Resource Management Act 1991 - 19.5.2022 at 11:09 am (affects Lot 2 DP 563162)

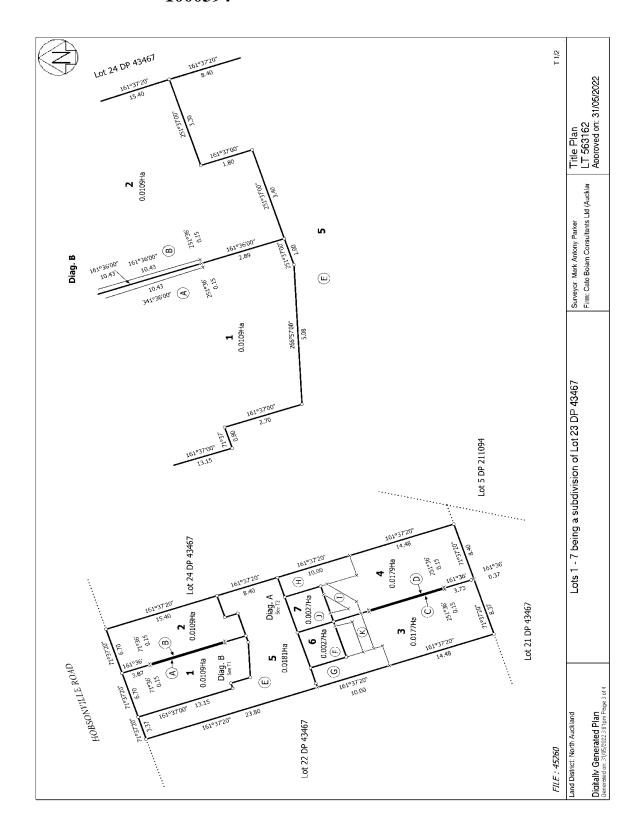
Subject to a right (in gross) to convey telecommunications over part Lot 5 DP 563162 marked E on DP 563162 in favour of Chorus New Zealand Limited created by Easement Instrument 12252703.3 - 19.5.2022 at 11:09 am

Subject to a right to convey water, electricity and telecommunications and right to drain water over part Lot 5 DP 563162 marked E, right to a party wall over part Lot 2 DP 563162 marked B, right to drain water and convey water, electricty and telecommunications over part Lot 7 DP 563162 marked J all on DP 563162 created by Easement Instrument 12252703.4 - 19.5.2022 at 11:09 am

Appurtenant hereto is a right to drain water, to Lot 2 DP 563162 is a right to a party wall and to Lot 2 and 7 DP 563162 is a right to convey water, electricity and telecommunications and created by Easement Instrument 12252703.4 - 19.5.2022 at 11:09 am

The easements created by Easement Instrument 12252703.4 are subject to Section 243 (a) Resource Management Act 1991

Land Covenant in Covenant Instrument 12252703.5 - 19.5.2022 at 11:09 am (affects Lot 2 and 7 DP 563162)





Search Copy



Identifier Land Registration District North Auckland **Date Issued**

1000395

19 May 2022

Prior References

NA11A/79

Fee Simple **Estate**

177 square metres more or less Area Legal Description Lot 3 Deposited Plan 563162

Registered Owners

Mark Darron Waller, Ruth Vivienne Waller and DHT (2020) 4 Limited

Fee Simple - 1/4 share **Estate**

Area 181 square metres more or less Legal Description Lot 5 Deposited Plan 563162

Registered Owners

Mark Darron Waller, Ruth Vivienne Waller and DHT (2020) 4 Limited

Interests

Subject to Section 241(2) Resource Management Act 1991 (affects DP 563162)

12252703.2 Consent Notice pursuant to Section 221 Resource Management Act 1991 - 19.5.2022 at 11:09 am (affects Lot 3 DP 563162)

Subject to a right (in gross) to convey telecommunications over part Lot 5 DP 563162 marked E on DP 563162 in favour of Chorus New Zealand Limited created by Easement Instrument 12252703.3 - 19.5.2022 at 11:09 am

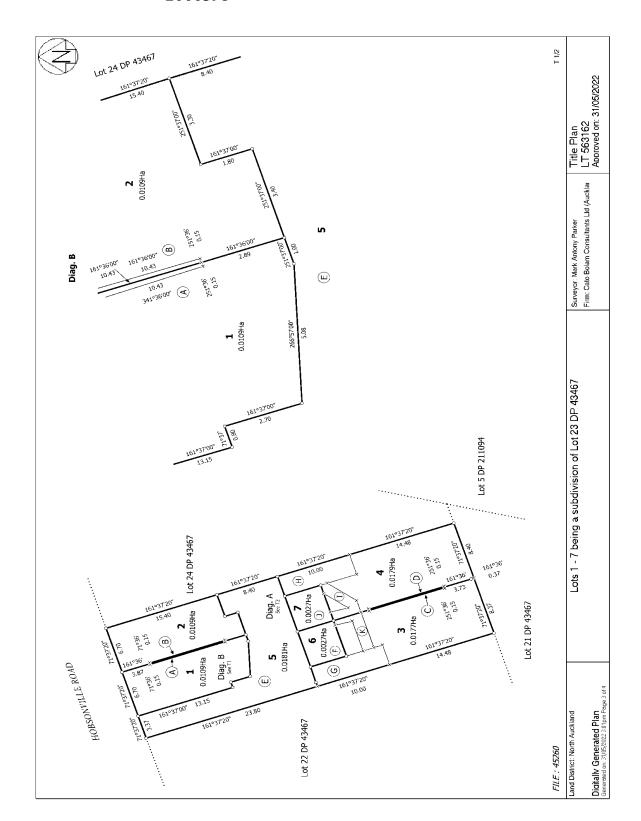
Subject to a right to convey water, electricity and telecommunications and right to drain water over part Lot 5 DP 563162 marked E, right to a party wall over part Lot 3 DP 563162 marked C and right to drain water over part Lot 3 DP 563162 marked G and K all on DP 563162 created by Easement Instrument 12252703.4 - 19.5.2022 at 11:09 am

Appurtenant hereto is a right to drain water, to Lot 3 DP 563162 is a right to a party wall and to Lot 3 DP 563162 is a right to convey water, electricity and telecommunications and created by Easement Instrument 12252703.4 -19.5.2022 at 11:09 am

The easements created by Easement Instrument 12252703.4 are subject to Section 243 (a) Resource Management Act 1991

Land Covenant in Covenant Instrument 12252703.5 - 19.5.2022 at 11:09 am (affects Lot 3 DP 563162)

403-3873





Search Copy



Identifier Land Registration District North Auckland **Date Issued**

1000396

19 May 2022

Prior References

NA11A/79

Fee Simple **Estate**

Area 179 square metres more or less Legal Description Lot 4 Deposited Plan 563162

Registered Owners

Mark Darron Waller, Ruth Vivienne Waller and DHT (2020) 4 Limited

Fee Simple - 1/4 share **Estate**

Area 181 square metres more or less Legal Description Lot 5 Deposited Plan 563162

Registered Owners

Mark Darron Waller, Ruth Vivienne Waller and DHT (2020) 4 Limited

Interests

Subject to Section 241(2) Resource Management Act 1991 (affects DP 563162)

12252703.2 Consent Notice pursuant to Section 221 Resource Management Act 1991 - 19.5.2022 at 11:09 am (affects Lot 4 DP 563162)

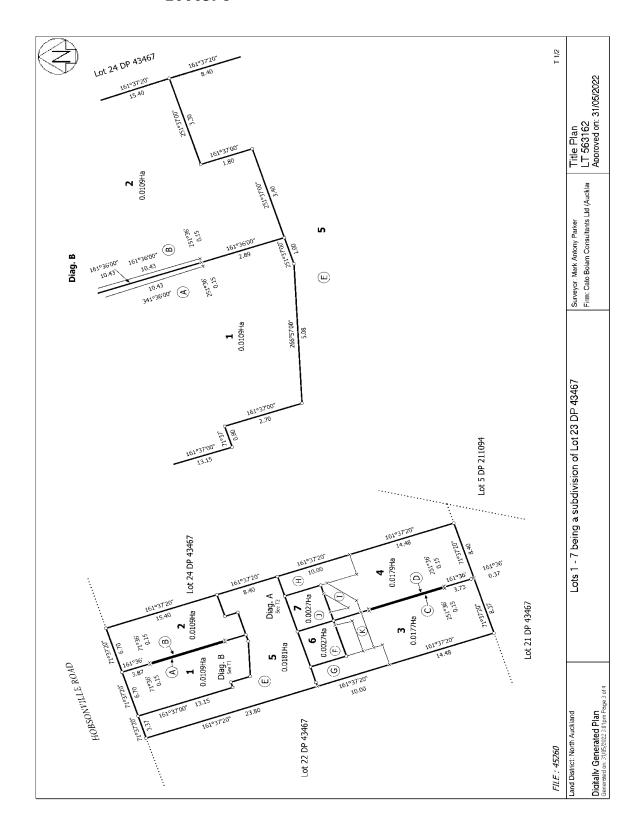
Subject to a right (in gross) to convey telecommunications over part Lot 5 DP 563162 marked E on DP 563162 in favour of Chorus New Zealand Limited created by Easement Instrument 12252703.3 - 19.5.2022 at 11:09 am

Subject to a right to convey water, electricity and telecommunications and right to drain water over part Lot 5 DP 563162 marked E, right to a party wall over part Lot 4 DP 563162 marked D and right to drain water over part Lot 4 DP 563162 marked H and I all on DP 563162 created by Easement Instrument 12252703.4 - 19.5.2022 at 11:09 am

Appurtenant hereto is a right to drain water, to Lot 4 DP 563162 is a right to a party wall and to Lot 4 DP 563162 is a right to convey water, electricity and telecommunications and created by Easement Instrument 12252703.4 -19.5.2022 at 11:09 am

The easements created by Easement Instrument 12252703.4 are subject to Section 243 (a) Resource Management Act 1991

Land Covenant in Covenant Instrument 12252703.5 - 19.5.2022 at 11:09 am (affects Lot 4 DP 563162)





Search Copy



Identifier Land Registration District North Auckland **Date Issued**

NA3C/1174 06 May 1964

Prior References

NA840/245

Fee Simple **Estate**

Area 809 square metres more or less Legal Description Lot 10 Deposited Plan 43467

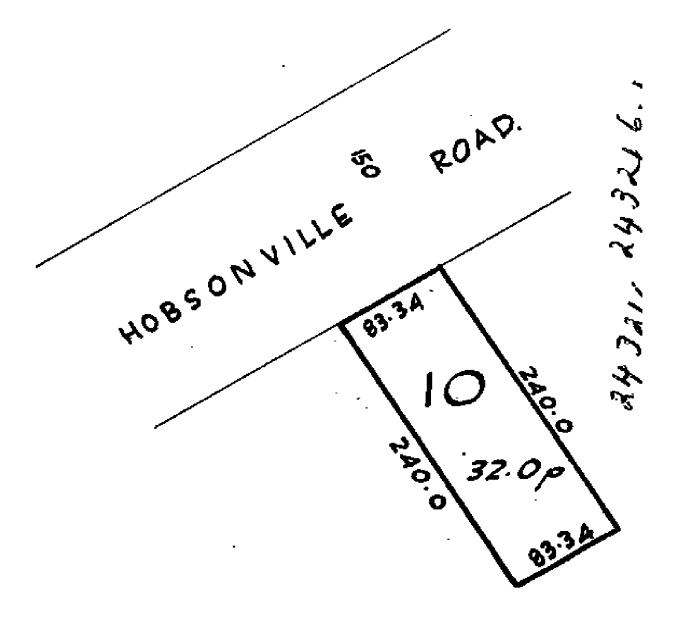
Registered Owners Rohan Keshavan Kuttuva

Interests

Subject to a drainage right in favour of The Waitemata County Council created by Transfer 572524 Fencing Agreement in Transfer A5942 - 6.5.1964

11036099.3 Mortgage to ANZ Bank New Zealand Limited - 6.3.2018 at 2:49 pm

Identifier NA3C/1174





Search Copy



Identifier Land Registration District North Auckland **Date Issued**

NA7D/1392 23 February 1966

Prior References

NA840/245

Fee Simple Estate

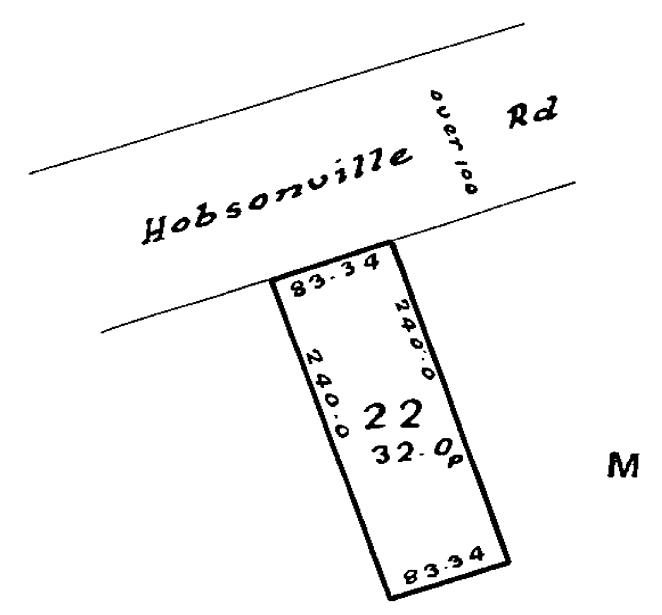
Area 809 square metres more or less Legal Description Lot 22 Deposited Plan 43467

Registered Owners

Jerry's Home (2013) Limited

Interests

12216548.3 Mortgage to Cressida Capital One Limited - 18.8.2021 at 3:35 pm





Search Copy



Identifier Land Registration District North Auckland **Date Issued**

NA10D/299 21 January 1966

Prior References

NA1611/79

Fee Simple **Estate**

Area 951 square metres more or less **Legal Description** Lot 40 Deposited Plan 41172

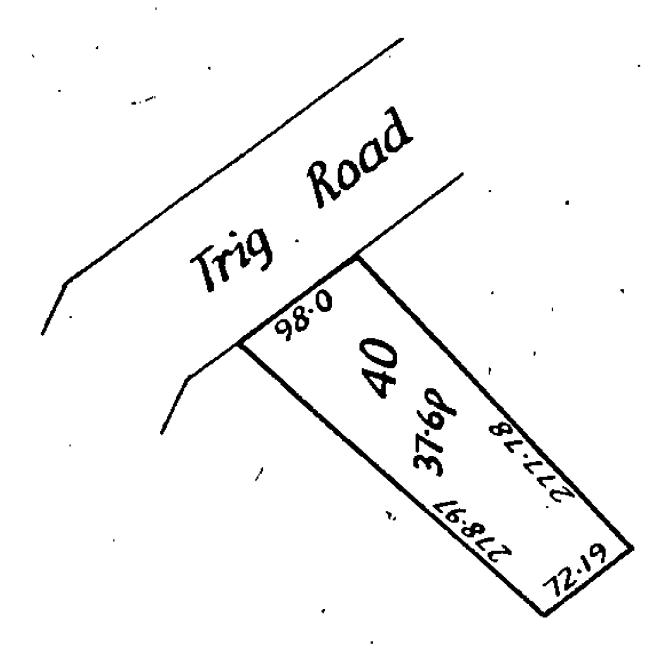
Registered Owners

Gayo Edward Vodanovich and Yvonne Pauline Vodanovich

Interests

Subject to a drainage right (in gross) over part in favour of The Waitemata County Council created by Transfer 534328

Identifier NA10D/299





Search Copy



Identifier Land Registration District North Auckland **Date Issued**

NA11A/72 02 May 1967

Prior References

NA840/245

Fee Simple Estate

Area 1047 square metres more or less Legal Description Lot 14 Deposited Plan 43467

Registered Owners

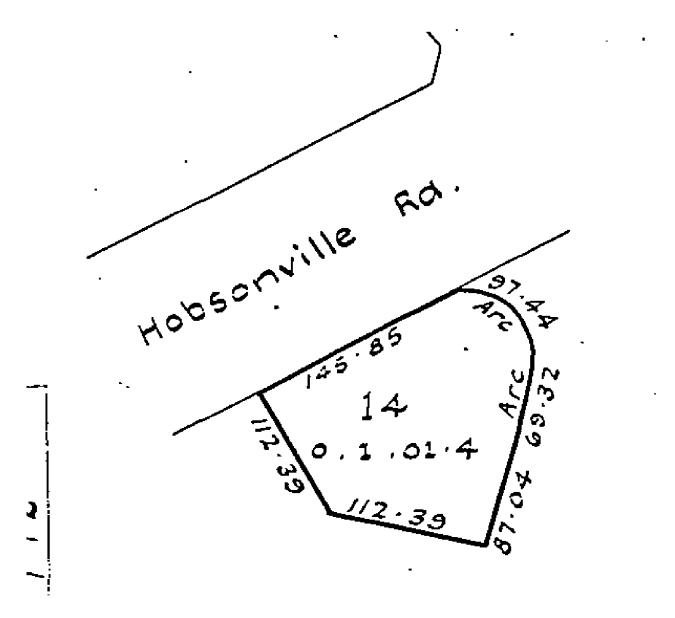
Kevin John Hooper and Geertruida Maria Hooper

Interests

C379567.3 Mortgage to ASB Bank Limited - 27.5.1992 at 10.51 am

Identifier

NA11A/72





Search Copy



Identifier Land Registration District North Auckland **Date Issued**

NA11A/76 02 May 1967

Prior References

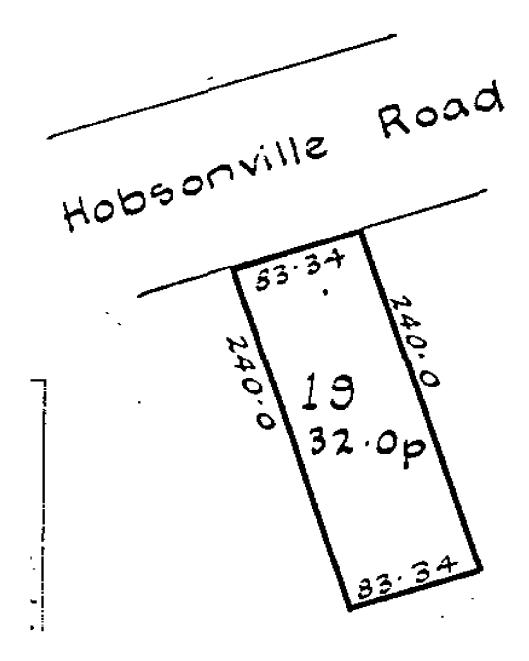
NA840/245

Fee Simple Estate

Area 809 square metres more or less Legal Description Lot 19 Deposited Plan 43467

Registered Owners Tawaki Views Limited

Interests





Search Copy



Identifier Land Registration District North Auckland **Date Issued**

NA11A/77 02 May 1967

Prior References

NA840/245

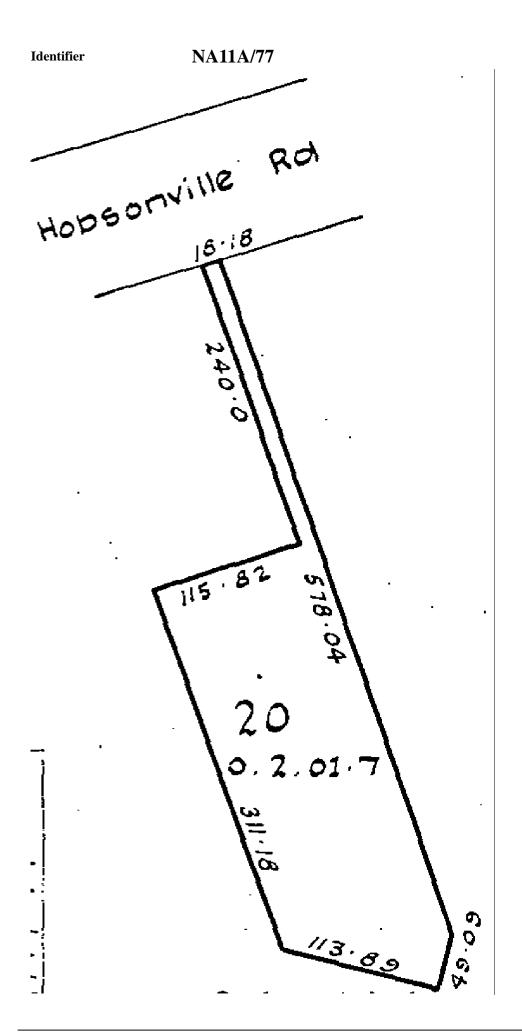
Fee Simple Estate

Area 2066 square metres more or less Legal Description Lot 20 Deposited Plan 43467

Registered Owners Tawaki Views Limited

Interests

11576516.1 Mortgage to Kiwibank Limited - 18.10.2019 at 4:56 pm





Search Copy



Identifier Land Registration District North Auckland **Date Issued**

NA21C/1293 26 November 1971

Prior References

NA578/66

Fee Simple Estate

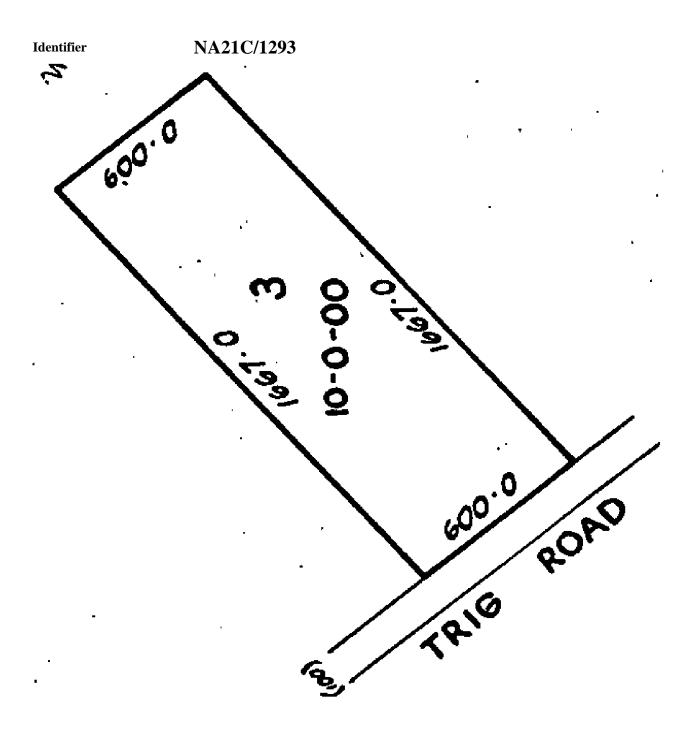
Area 4.0469 hectares more or less Legal Description Lot 3 Deposited Plan 66045

Registered Owners

Jui-Yin Huang Hu (also known as Huang Jui-Yin Hu)

Interests

Fencing Covenant in Transfer C877701.4 - 15.8.1995 at 11.51 am Land Covenant in Transfer C877701.4 - 15.8.1995 at 11:51 am





Search Copy



Identifier Land Registration District North Auckland **Date Issued**

NA21C/1294 26 November 1971

Prior References

NA578/66

Fee Simple Estate

Area 4.3600 hectares more or less Legal Description Lot 4 Deposited Plan 66045

Registered Owners

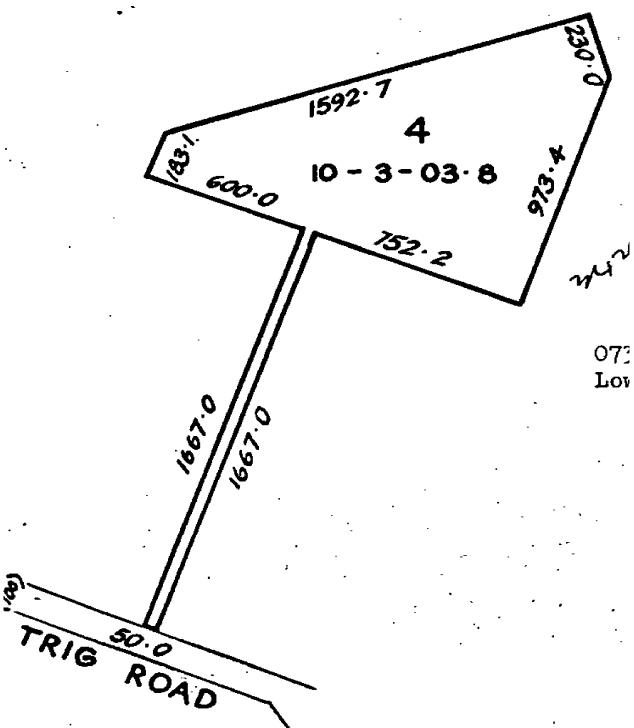
Hsiu-Ho Lin

Interests

Fencing Covenant in Transfer C877701.4 - 15.8.1995 at 11.51 am Land Covenant in Transfer C877701.4 - 15.8.1995 at 11:51 am



NA21C/1294





Search Copy



Identifier Land Registration District North Auckland **Date Issued**

NA21C/1296 26 November 1971

Prior References

NA578/66

Fee Simple Estate

Area 4.0469 hectares more or less Legal Description Lot 6 Deposited Plan 66045

Registered Owners

Weimei Wu and Yau Min Chan

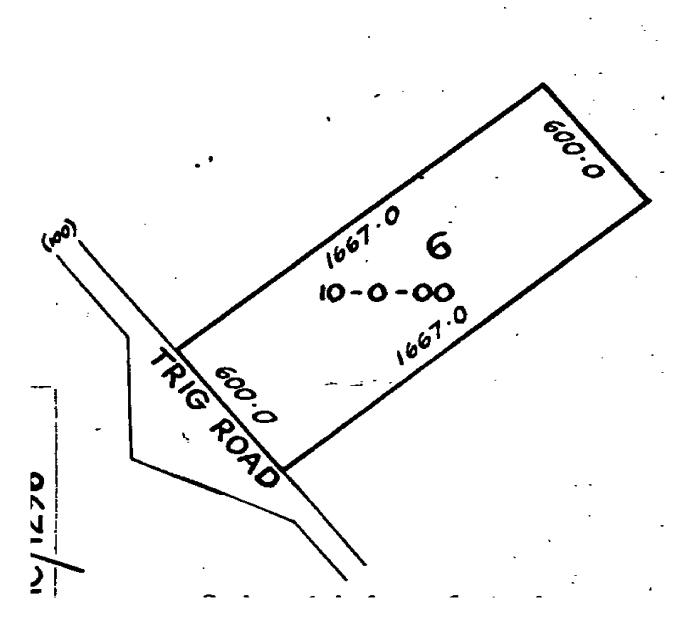
Interests

10835066.3 Mortgage to ANZ Bank New Zealand Limited - 3.7.2017 at 11:17 am

Identifier

NA21C/1296

X Waitemata S.D.





Search Copy



Identifier Land Registration District North Auckland **Date Issued**

NA21C/1297 26 November 1971

Prior References

NA578/67 NA578/66

Fee Simple Estate

Area 4.0610 hectares more or less **Legal Description** Lot 7 Deposited Plan 66045

Registered Owners Pauline Diane Howlett

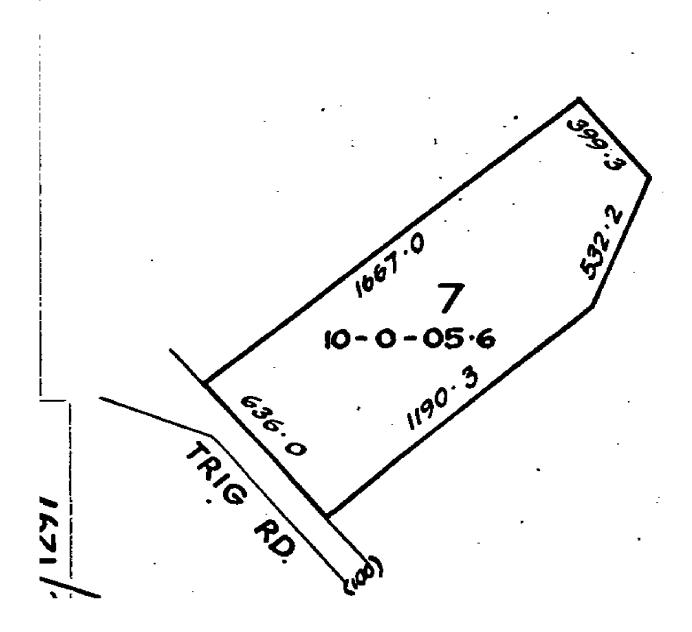
Interests

B053335.1 Settled under the Joint Family Homes Act 1964 - 14.4.1982 at 11.25 am

Identifier

NA21C/1297

X Waitemata S.D.





Search Copy



Identifier Land Registration District North Auckland **Date Issued**

NA21C/1298 26 November 1971

Part-Cancelled

Prior References

NA578/66 NA578/67

Fee Simple **Estate**

Area 4.0481 hectares more or less **Legal Description** Lot 8 Deposited Plan 66045

Registered Owners

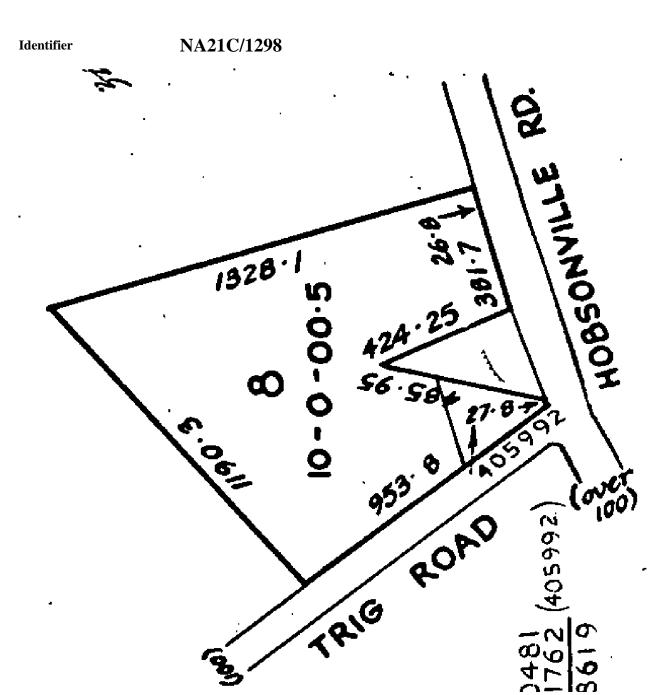
Chiang Lin-Hwa Shih as to a 1/4 share

Kite Tseng as to a 1/2 share Kite Tseng as to a 1/4 share

Interests

405992.1 Gazette Notice taking part within land ("A on S.O. 48997) 1762m² for electrical works vested in the Waitemata Electric Power Board from and after the 1st day of May 1975 - 19.6.1975 at 9.33 am

C428346.1 Certificate pursuant to Section 94(c) Transit New Zealand Act 1989 declaring that part of State Highway No.18 known as Hobsonville Road, commencing at its junction with State Highway 16 and proceeding in an eastern direction to Upper Harbour Drive to be a limited access road - 5.1.1992 at 2.01 pm





Search Copy



Identifier Land Registration District North Auckland **Date Issued**

NA21C/1299 26 November 1971

Prior References

NA578/67

Fee Simple **Estate**

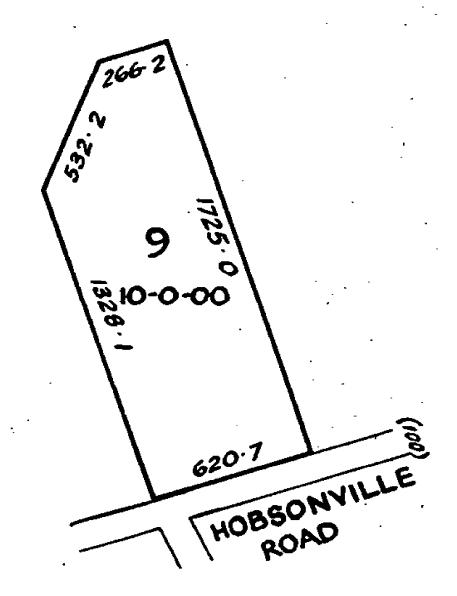
Area 4.0469 hectares more or less Legal Description Lot 9 Deposited Plan 66045

Registered Owners 78 Hobsonville Limited

Interests

C428346.1 Notice pursuant to Section 94C Transit New Zealand Act 1989 declaring the adjoining State Highway No.18 known as Hobsonville Road, commencing at its junction with State Highway 16 and proceeding in an eastern direction to Upper Harbour Drive to be a limited access road - 5.1.1992 at 2.01 pm

X Waitemata S.D.



1299



Search Copy



Identifier Land Registration District North Auckland **Date Issued**

NA21C/1300 26 November 1971

Prior References

NA578/67

Fee Simple **Estate**

Area 4.1809 hectares more or less Legal Description Lot 10 Deposited Plan 66045

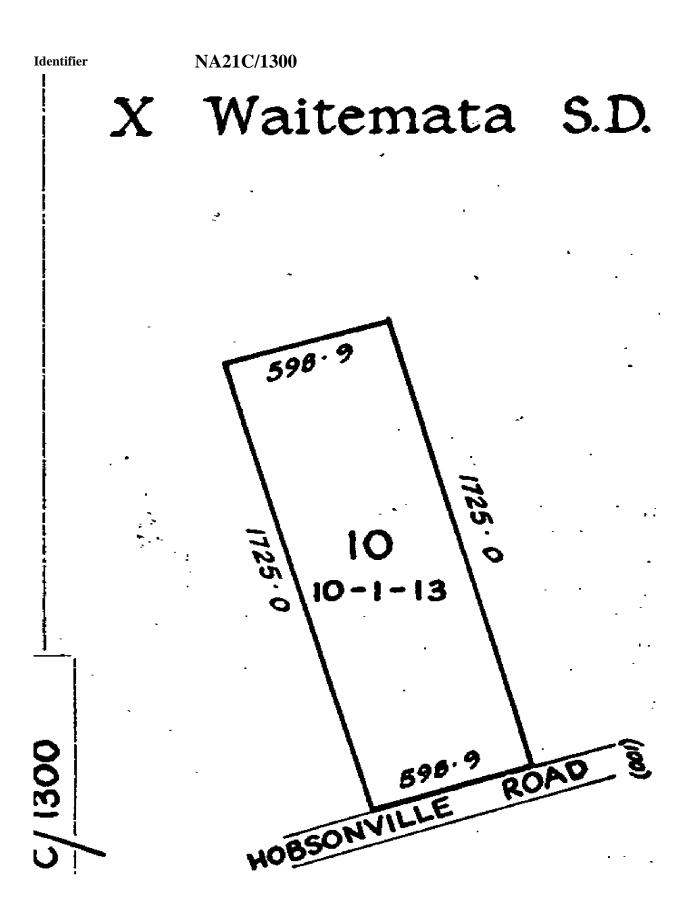
Registered Owners

Xianlong He

Interests

C428346.1 Notice pursuant to Section 94C Transit New Zealand Act 1989 declaring the adjoining State Highway No.18 known as Hobsonville Road, commencing at its junction with State Highway 16 and proceeding in an eastern direction to Upper Harbour Drive to be a limited access road - 5.1.1992 at 2.01 pm

10361918.4 Mortgage to ANZ Bank New Zealand Limited - 23.3.2016 at 12:50 pm





Search Copy



Identifier Land Registration District North Auckland **Date Issued**

NA22D/1210 02 June 1972

Prior References

NA20B/136

Fee Simple Estate

Area 857 square metres more or less Legal Description Lot 11 Deposited Plan 43467

Registered Owners Bo Yu and Lulu Wang

Interests

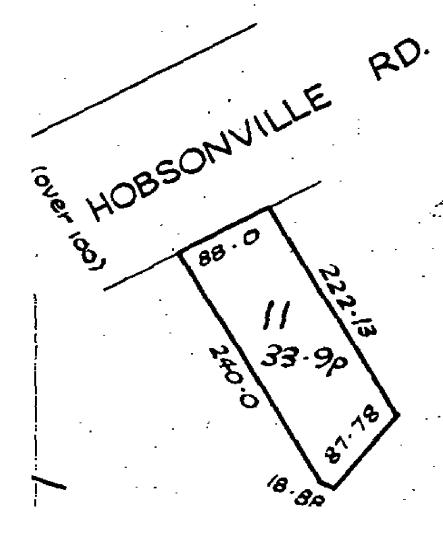
Subject to Section 59 Land Act 1948

11778423.3 Mortgage to Westpac New Zealand Limited - 30.6.2020 at 4:20 pm

Identifier

NA22D/1210

X Waitemata S.D.





Search Copy



Identifier Land Registration District North Auckland **Date Issued**

NA26B/618 26 March 1974

Prior References

NA1022/205

Fee Simple Estate

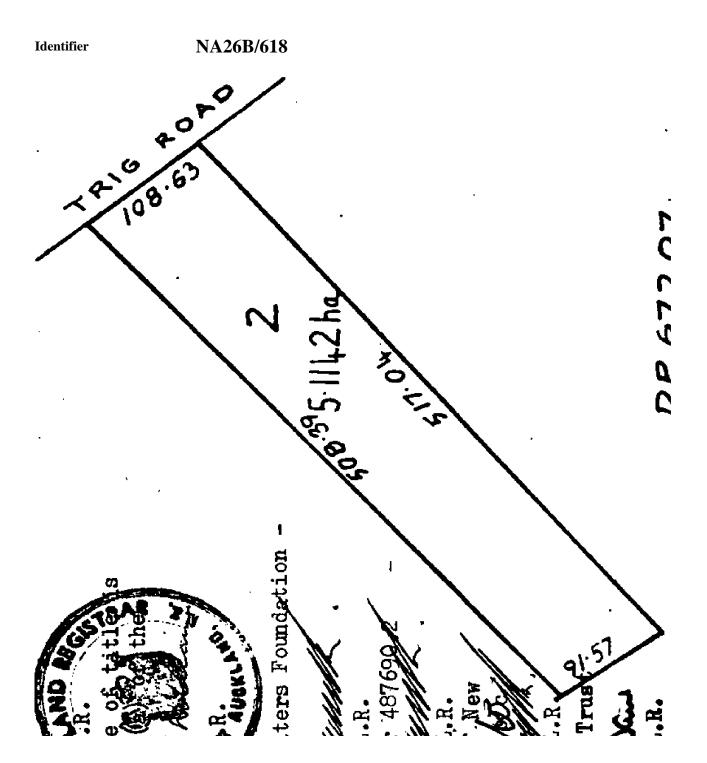
Area 5.1142 hectares more or less Legal Description Lot 2 Deposited Plan 67207

Registered Owners

Han-Ting Lin as to a 1/20 share Han-Chun Lin as to a 1/20 share

Che Lung Huang and Hung Sai Chao Huang as to a 2/5 share Yung-Hsiang Hsu and Lien-Ying Chen as to a 1/2 share

Interests





Search Copy



Identifier Land Registration District North Auckland **Date Issued**

NA31C/472 07 August 1975

Prior References

GN 405992.1

Fee Simple **Estate**

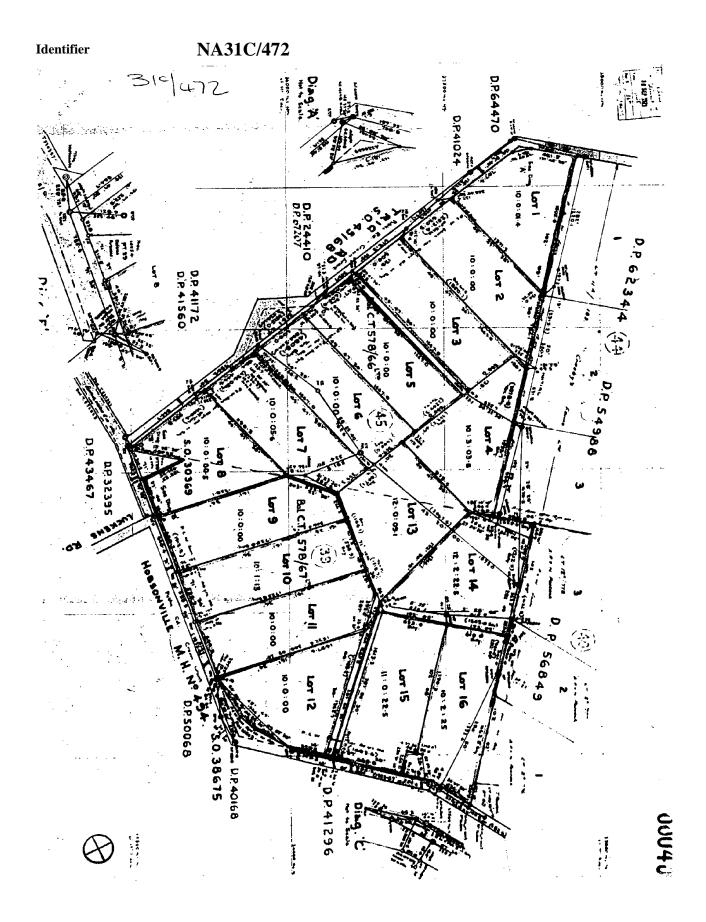
Area 1762 square metres more or less Legal Description Part Lot 8 Deposited Plan 66045

Registered Owners

Vector Northern Property Limited

Interests

C428346.1 Certificate pursuant to Section 94C Transit New Zealand Act 1989 declaring that part of State Highway No.18 known as Hobsonville Road, commencing at its junction with State Highway 16 and proceeding in an eastern direction to Upper Harbour Drive to be a limited access road - 5.11.1992 at 2.01 pm





Search Copy



Identifier Land Registration District North Auckland **Date Issued**

NA38A/548 06 May 1977

Prior References

NA20B/136

Fee Simple Estate

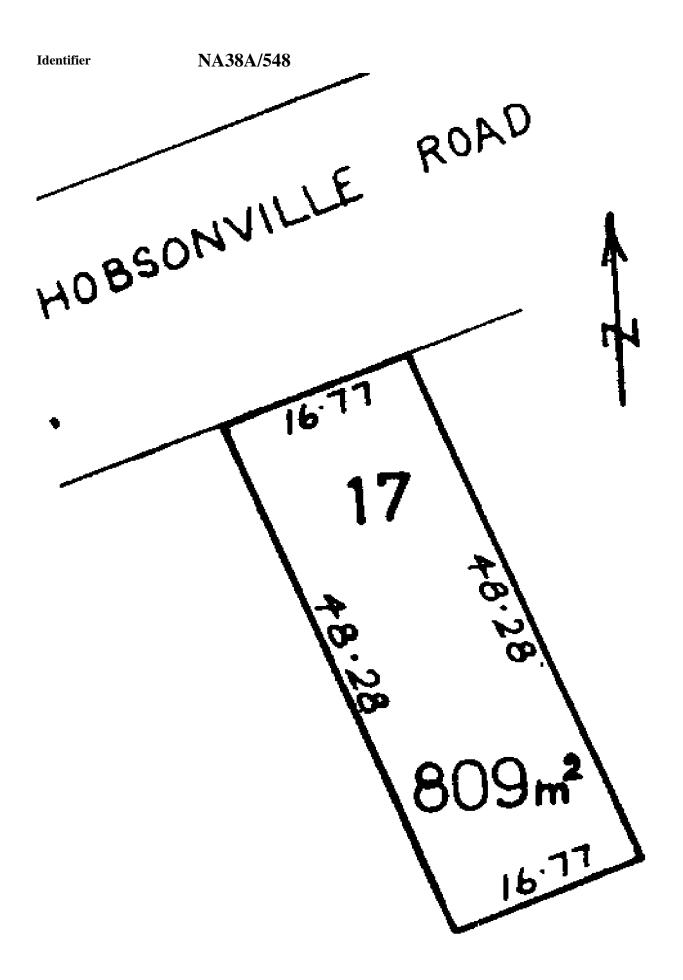
Area 809 square metres more or less Legal Description Lot 17 Deposited Plan 43467

Registered Owners Eric Ngan and Peixia Feng

Interests

Subject to Section 59 Land Act 1948

10855324.2 Mortgage to ANZ Bank New Zealand Limited - 18.8.2017 at 2:09 pm





Search Copy



Identifier Land Registration District North Auckland **Date Issued**

NA38A/715

28 June 1977

Prior References

NA20B/136

Fee Simple Estate

Area 1540 square metres more or less Legal Description Lot 21 Deposited Plan 43467

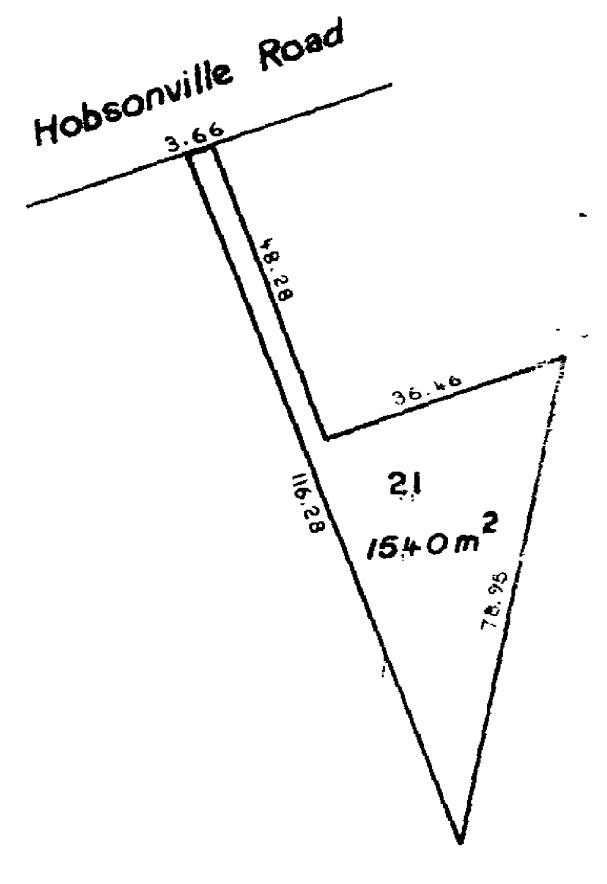
Registered Owners

Jerry's Home (2013) Limited

Interests

Subject to Section 59 Land Act 1948

12216009.3 Mortgage to Cressida Capital One Limited - 18.8.2021 at 3:34 pm



DP 43467



Search Copy



Identifier Land Registration District North Auckland **Date Issued**

NA46C/506 25 October 1979

Prior References

NA26B/619

Fee Simple **Estate**

Area 5.2103 hectares more or less Legal Description Lot 3 Deposited Plan 67207

Registered Owners

David Lin as to a 1/5 share

Chien-Yeh Sun as to a 1/5 share

Wendy Jao and Prince & Partners Trustee Company Limited as to a 2/5 share

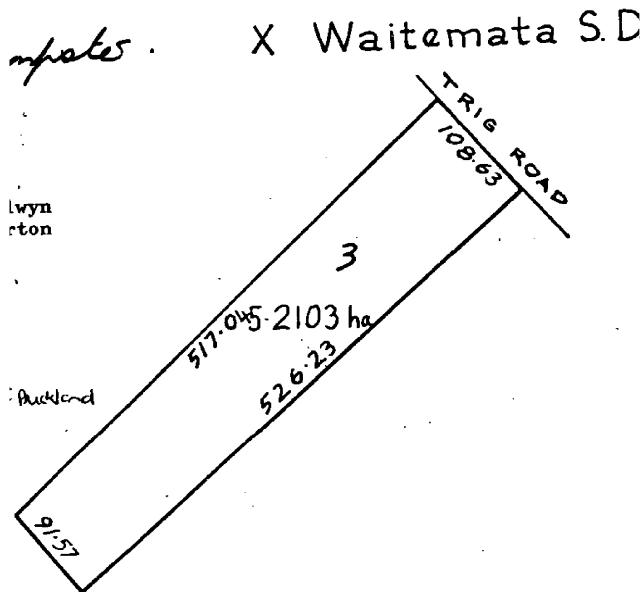
Hsu-Huang Cheng, Chung-Ling Chang and Benjamin Ban Chong Bong as to a 1/10 share

Huei Fu Jack Lin, Hsin Yi Chu and Yen-Hung Henry Lin as to a 1/10 share

Interests



NA46C/506



DP 677 07.



Search Copy



Identifier Land Registration District North Auckland **Date Issued**

NA61D/402 13 May 1986

Prior References

NA44B/813

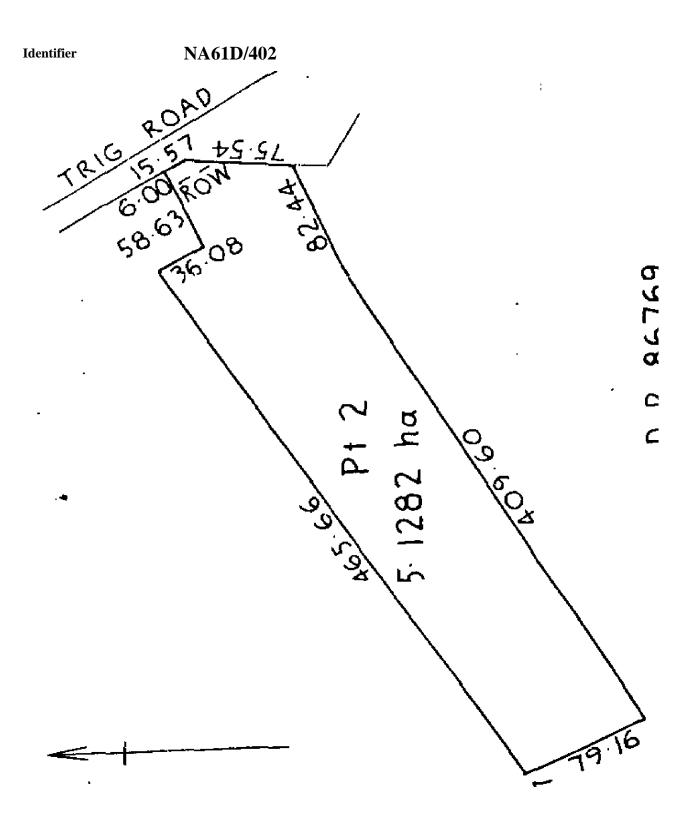
Fee Simple Estate

Area 5.1282 hectares more or less Legal Description Part Lot 2 Deposited Plan 86769

Registered Owners Li-O Lee as to a 2/5 share Su-Chin Lin as to a 7/20 share Shu-Cheng Chen as to a 1/4 share

Interests

Subject to a right of way over part marked A on DP 86769 specified in Easement Certificate 398232.4 7179382.4 Mortgage to Westpac New Zealand Limited - 3.1.2007 at 9:00 am





Search Copy



Identifier Land Registration District North Auckland **Date Issued**

NA62A/827

13 May 1986

Prior References

NA44B/812 NA44B/813

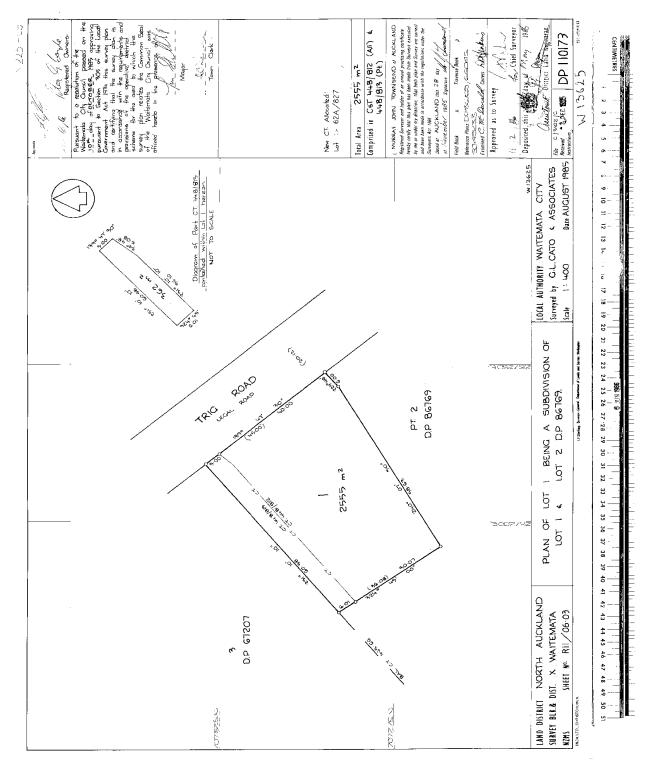
Fee Simple Estate

Area 2555 square metres more or less **Legal Description** Lot 1 Deposited Plan 110173

Registered Owners Auckland Council

Interests

Appurtenant hereto is a right of way specified in Easement Certificate 398232.4 (Affects part)





RECORD OF TITLE **UNDER LAND TRANSFER ACT 2017 CROSS LEASE**

Search Copy



Identifier Land Registration District North Auckland **Date Issued**

NA74D/281 12 December 1988

Prior References

NA11A/71

Fee Simple - 1/2 share **Estate**

Area 845 square metres more or less Legal Description Lot 13 Deposited Plan 43467

Registered Owners Anne Shepperd

Leasehold Instrument L B927007.3 **Estate**

> Term 999 years commencing on the 14.11.1988

Legal Description Flat 1 Deposited Plan 128226

Registered Owners Anne Shepperd

Interests

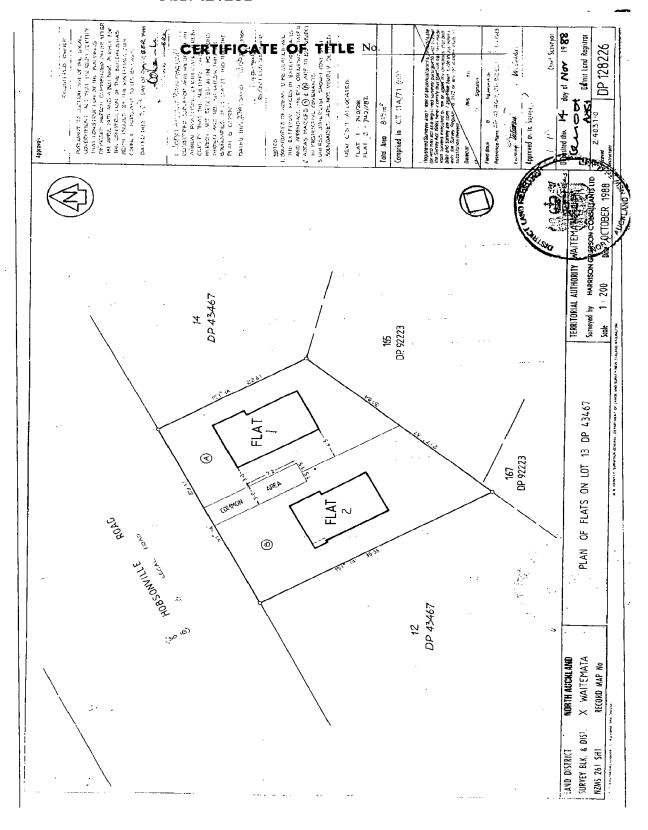
B927007.3 Lease of Flat 1 DP 128226 Term 999 years commencing on the 14.11.1988 Composite CT NA74D/281 issued - 12.12.1988 at 11.52 am (Affects Fee Simple)

Land Covenant in Lease B927007.3 - 12.12.1988 at 11.52 am (Affects Fee Simple)

B927007.4 Lease of Flat 2 Composite 74D/282 issued - 12.12.1988 at 11.52 am (Affects Fee Simple)

Land Covenant in Lease B927007.4 - 12.12.1988 at 11.52 am (Affects Fee Simple)

D324123.2 Mortgage to Mortgage Holding Trust Company Limited - 27.10.1998 at 3.20 pm





RECORD OF TITLE **UNDER LAND TRANSFER ACT 2017 CROSS LEASE**

Search Copy



Identifier Land Registration District North Auckland **Date Issued**

NA74D/282 12 December 1988

Prior References

NA11A/71

Fee Simple - 1/2 share **Estate**

Area 845 square metres more or less Legal Description Lot 13 Deposited Plan 43467

Registered Owners

Michael Bruce Coutts and Jane Louise Coutts

Leasehold Instrument L B927007.4 **Estate**

> Term 999 years commencing on the 14.11.1988

Legal Description Flat 2 Deposited Plan 128226

Registered Owners

Michael Bruce Coutts and Jane Louise Coutts

Interests

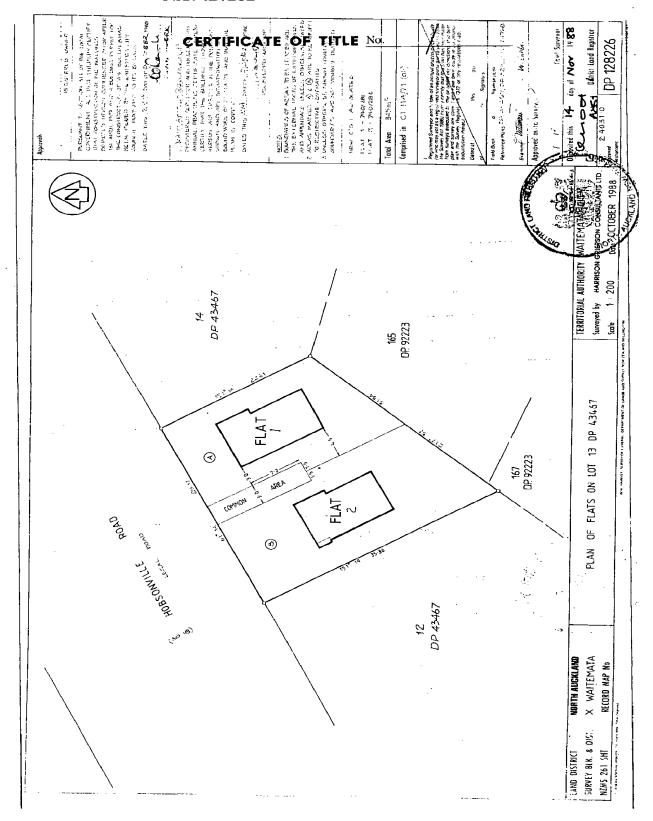
B927007.3 Lease of Flat 1 Composite CT NA74D/281 issued - 12.12.1988 at 11.52 am (Affects Fee Simple)

Land Covenant in Lease B927007.3 - 12.12.1988 at 11.52 am (Affects Fee Simple)

Land Covenant in Lease B927007.4 - 12.12.1988 at 11.52 am (Affects Fee Simple)

B927007.4 Lease of Flat 2 DP 128226 Term 999 years commencing on the 14.11.1988 Composite CT NA74D/282 issued - 12.12.1988 at 11.52 am (Affects Fee Simple)

11354503.3 Mortgage to ANZ Bank New Zealand Limited - 28.2.2019 at 4:25 pm





RECORD OF TITLE **UNDER LAND TRANSFER ACT 2017 CROSS LEASE**

Search Copy



Identifier Land Registration District North Auckland **Date Issued**

NA76B/800 19 April 1989

Prior References

NA11A/75

Fee Simple - 1/2 share **Estate**

Area 809 square metres more or less Legal Description Lot 18 Deposited Plan 43467

Registered Owners

Stephanie Louise Rae and Alex Robin Nieuwenhuis

Leasehold Instrument L B981247.5 **Estate**

> Term 999 years as from and including 14.3.1989

Legal Description Flat 1 Deposited Plan 130372 and Carport

1 Deposited Plan 130372

Registered Owners

Stephanie Louise Rae and Alex Robin Nieuwenhuis

Interests

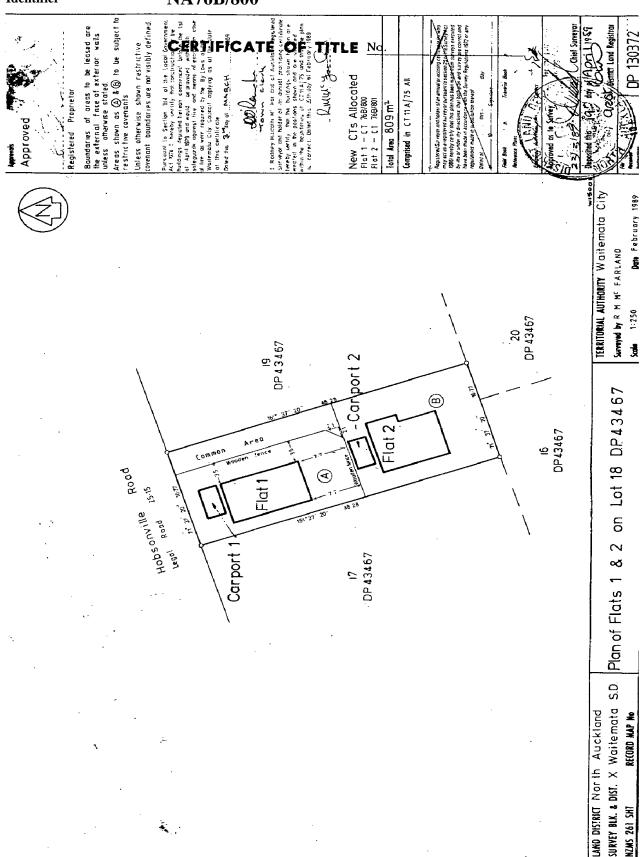
B981247.5 Lease of Flat 1 and Carport 1 DP 130372 for the space of 999 years as from and including 14.3.1989 Composite CT NA76B/800 issued - 19.4.1989 at 1.37 pm (Affects Fee Simple)

Land Covenant in Lease B981247.5 - 19.4.1989 at 1.37 pm (Affects Fee Simple)

B981247.6 Lease of Flat 2 and Carport 2 Composite CT NA76B/801 issued - 19.4.1989 at 1.37 pm (Affects Fee Simple)

Land Covenant in Lease B981247.6 - 19.4.1989 at 1.37 pm (Affects Fee Simple)

12266273.3 Mortgage to Westpac New Zealand Limited - 15.10.2021 at 11:29 am





Search Copy



Identifier Land Registration District North Auckland **Date Issued**

NA76B/801 19 April 1989

Prior References

NA11A/75

Fee Simple - 1/2 share **Estate**

Area 809 square metres more or less Legal Description Lot 18 Deposited Plan 43467

Registered Owners

Dylan Depak Patel and Nitisha Limbachia

Leasehold Instrument L B981247.6 **Estate**

> Term 999 years as from and including 14.3.1989

Legal Description Flat 2 Deposited Plan 130372 and Carport

2 Deposited Plan 130372

Registered Owners

Dylan Depak Patel and Nitisha Limbachia

Interests

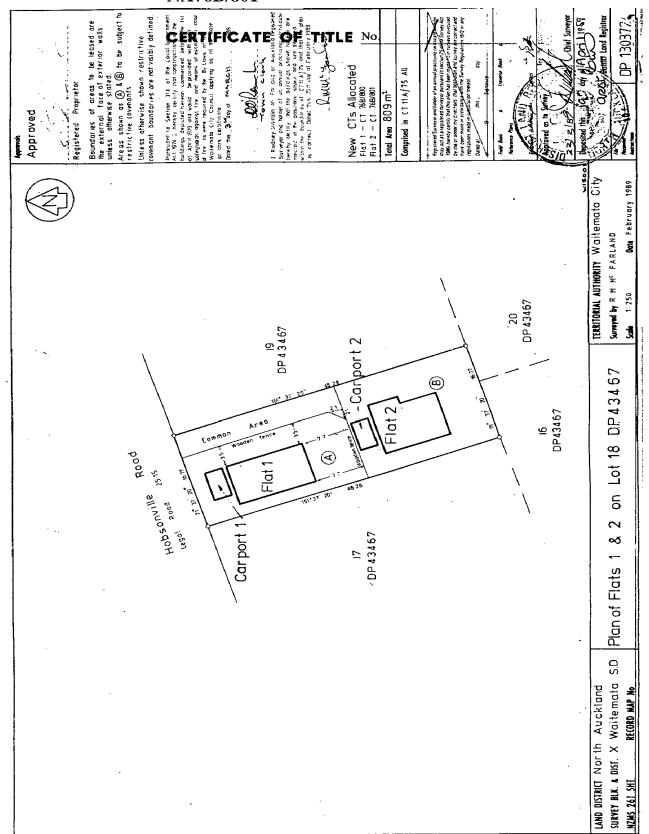
B981247.5 Lease of Flat 1 and Carport 1 Composite CT NA76B/800 issued - 19.4.1989 at 1.37 pm (Affects Fee

Land Covenant in Lease B981247.5 - 19.4.1989 at 1.37 pm (Affects Fee Simple)

Land Covenant in Lease B981247.6 - 19.4.1989 at 1.37 pm (Affects Fee Simple)

B981247.6 Lease of Flat 2 and Carport 2 DP 130372 for the space of 999 years as from and including 14.3.1989 Composite CT NA76B/801 issued - 19.4.1989 at 1.37 pm (Affects Fee Simple)

12268636.2 Mortgage to Westpac New Zealand Limited - 22.10.2021 at 3:18 pm





Search Copy



Identifier Land Registration District North Auckland **Date Issued**

NA79B/111 13 October 1989

Prior References

NA79A/579

Fee Simple - 1/7 share **Estate**

2595 square metres more or less Area Legal Description Lot 1 Deposited Plan 133982

Registered Owners Carl Patrick Smith

Leasehold Instrument L C054438.4 Estate

> Term 999 years as from and including 22

> > September 1989

Legal Description Flat 1 Deposited Plan 134241 and Carport

1 Deposited Plan 134241

Registered Owners Carl Patrick Smith

Interests

Fencing Agreement in Transfer A132916 (Affects Fee Simple)

C054438.4 Lease of Flat 1 and Carport 1 Deposited Plan 134241 for the space of 999 years as from and including 22 September 1989 Composite CT NA79B/111 issued - 13.10.1989 at 1.32 pm (Affects Fee Simple)

Land Covenant in Lease C054438.4 - 13.10.1989 at 1.32 pm (Affects Fee Simple)

C054438.5 Lease of Flat 2 Composite CT NA79B/112 issued - 13.10.1989 at 1.32 pm (Affects Fee Simple)

Land Covenant in Lease C054438.5 - 13.10.1989 at 1.32 pm (Affects Fee Simple)

C054438.6 Lease of Flat 3 Composite CT NA79B/113 issued - 13.10.1989 at 1.32 pm (Affects Fee Simple)

Land Covenant in Lease C054438.6 - 13.10.1989 at 1.32 pm (Affects Fee Simple)

C054438.7 Lease of Flat 4 Composite CT NA79B/114 issued - 13.10.1989 at 1.32 pm (Affects Fee Simple)

Land Covenant in Lease C054438.7 - 13.10.1989 at 1.32 pm (Affects Fee Simple)

C054438.8 Lease of Flat 5 Composite CT NA79B115 issued - 13.10.1989 at 1.32 pm (Affects Fee Simple)

Land Covenant in Lease C054438.8 - 13.10.1989 at 1.32 pm (Affects Fee Simple)

C054438.9 Lease of Flat 6 Composite CT NA79B/116 issued - 13.10.1989 at 1.32 pm (Affects Fee Simple)

Land Covenant in Lease C054438.9 - 13.10.1989 at 1.32 pm (Affects Fee Simple)

C054438.10 Lease of Flat 7 Composite CT NA79B/117 issued - 13.10.1989 at 1.32 pm (Affects Fee Simple)

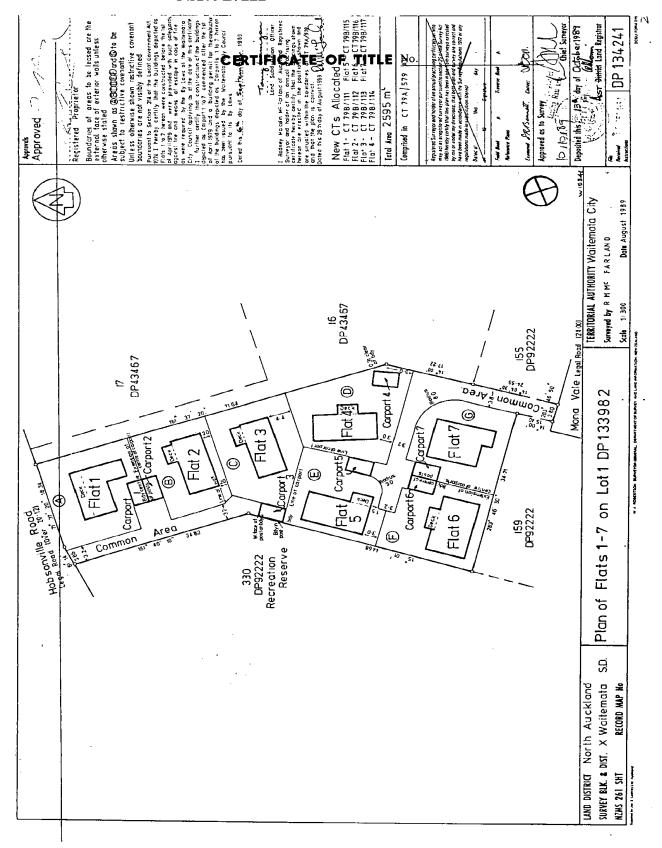
Land Covenant in Lease C054438.10 - 13.10.1989 at 1.32 pm (Affects Fee Simple)

10803753.2 Mortgage to Bank of New Zealand - 29.5.2017 at 4:21 pm

Search Copy Dated 14/12/22 2:54 pm, Page 1 of 2 Register Only

Client Reference

403-3873





Search Copy



Identifier Land Registration District North Auckland **Date Issued**

NA79B/112 13 October 1989

Prior References

NA79A/579

Fee Simple - 1/7 share **Estate**

2595 square metres more or less Area Legal Description Lot 1 Deposited Plan 133982

Registered Owners

Erica Laurie Crump as to a 1/2 share Shane Eric Crump as to a 1/2 share

L C054438.5 Leasehold Instrument **Estate**

Term 999 years as from and including 22

September 1989

Legal Description Flat 2 Deposited Plan 134241 and Carport

2 Deposited Plan 134241

Registered Owners

Erica Laurie Crump as to a 1/2 share Shane Eric Crump as to a 1/2 share

Interests

Fencing Agreement in Transfer A132196 (Affects Fee Simple)

C054438.4 Lease of Flat 1 Composite CT NA79B/111 issued - 13.10.1989 at 1.32 pm (Affects Fee Simple)

Land Covenant in Lease C054438.4 - 13.10.1989 at 1.32 pm (Affects Fee Simple)

Land Covenant in Lease C054438.5 - 13.10.1989 at 1.32 pm (Affects Fee Simple)

C054438.5 Lease of Flat 2 and Carport 2 DP 134241 for the space of 999 years as from and including 22 September

1989 Composite NA79B/112 issued - 13.10.1989 at 1.32 pm (Affects Fee Simple)

C054438.6 Lease of Flat 3 Composite CT NA79B/113 issued - 13.10.1989 at 1.32 pm (Affects Fee Simple)

Land Covenant in Lease C054438.6 - 13.10.1989 at 1.32 pm (Affects Fee Simple)

C054438.7 Lease of Flat 4 Composite CT NA79B/114 issued - 13.10.1989 at 1.32 pm (Affects Fee Simple)

Land Covenant in Lease C054438.7 - 13.10.1989 at 1.32 pm (Affects Fee Simple)

C054438.8 Lease of Flat 5 Composite CT NA79B/115 issued - 13.10.1989 at 1.32 pm (Affects Fee Simple)

Land Covenant in Lease C054438.8 - 13.10.1989 at 1.32 pm (Affects Fee Simple)

C054438.9 Lease of Flat 6 Composite CT NA79B/116 issued - 13.10.1989 at 1.32 pm (Affects Fee Simple)

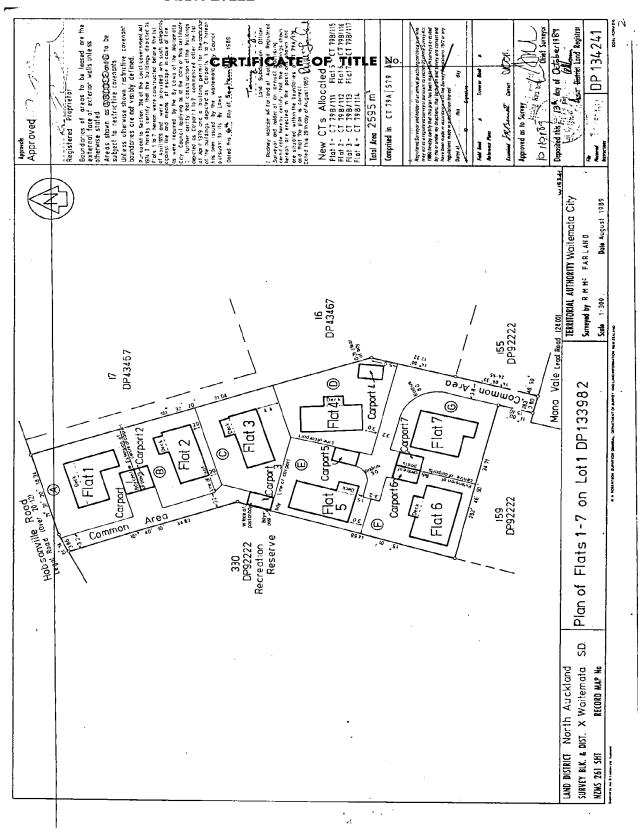
Land Covenant in Lease C054438.9 - 13.10.1989 at 1.32 pm (Affects Fee Simple)

C054438.10 Lease of Flat 7 Composite CT NA79B/117 issued - 13.10.1989 at 1.32 pm (Affects Fee Simple)

Land Covenant in Lease C054438.10 - 13.10.1989 at 1.32 pm (Affects Fee Simple)

8689970.3 Mortgage to Bank of New Zealand - 11.2.2011 at 12:02 pm

Search Copy Dated 14/12/22 2:55 pm, Page 1 of 2 Register Only





Search Copy



Identifier Land Registration District North Auckland **Date Issued**

NA79B/113 13 October 1989

Prior References

NA79A/579

Fee Simple - 1/7 share **Estate**

2595 square metres more or less Area Legal Description Lot 1 Deposited Plan 133982

Registered Owners

Marvin Rey Garcia Garcia and Hannah Roselle Baltazar Chan

Leasehold Instrument L C054438.6 Estate

> Term 999 years as from and including 22

> > September 1989

Legal Description Flat 3 Deposited Plan 134241 and Carport

3 Deposited Plan 134241

Registered Owners

Marvin Rey Garcia Garcia and Hannah Roselle Baltazar Chan

Interests

Fencing Agreement in Transfer A132196 (Affects Fee Simple)

C054438.4 Lease of Flat 1 Composite CT NA79B/111 issued - 13.10.1989 at 1.32 pm (Affects Fee Simple)

Land Covenant in Lease C054438.4 - 13.10.1989 at 1.32 pm (Affects Fee Simple)

C054438.5 Lease of Flat 2 Composite CT NA79B/112 issued - 13.10.1989 at 1.32 pm (Affects Fee Simple)

Land Covenant in Lease C054438.5 - 13.10.1989 at 1.32 pm (Affects Fee Simple)

Land Covenant in Lease C054438.6 - 13.10.1989 at 1.32 pm (Affects Fee Simple)

C054438.6 Lease of Flat 3 and Carport 3 DP 134241 for the space of 999 years as from and including 22 September 1989 Composite CT NA79B/113 issued - 13.10.1989 at 1.32 pm (Affects Fee Simple)

C054438.7 Lease of Flat 4 Composite CT NA79B/114 issued - 13.10.1989 at 1.32 pm (Affects Fee Simple)

Land Covenant in Lease C054438.7 - 13.10.1989 at 1.32 pm (Affects Fee Simple)

C054438.8 Lease of Flat 5 Composite CT NA79B/115 issued - 13.10.1989 at 1.32 pm (Affects Fee Simple)

Land Covenant in Lease C054438.8 - 13.10.1989 at 1.32 pm (Affects Fee Simple)

C054438.9 Lease of Flat 6 Composite CT NA79B/116 issued - 13.10.1989 at 1.32 pm (Affects Fee Simple)

Land Covenant in Lease C054438.9 - 13.10.1989 at 1.32 pm (Affects Fee Simple)

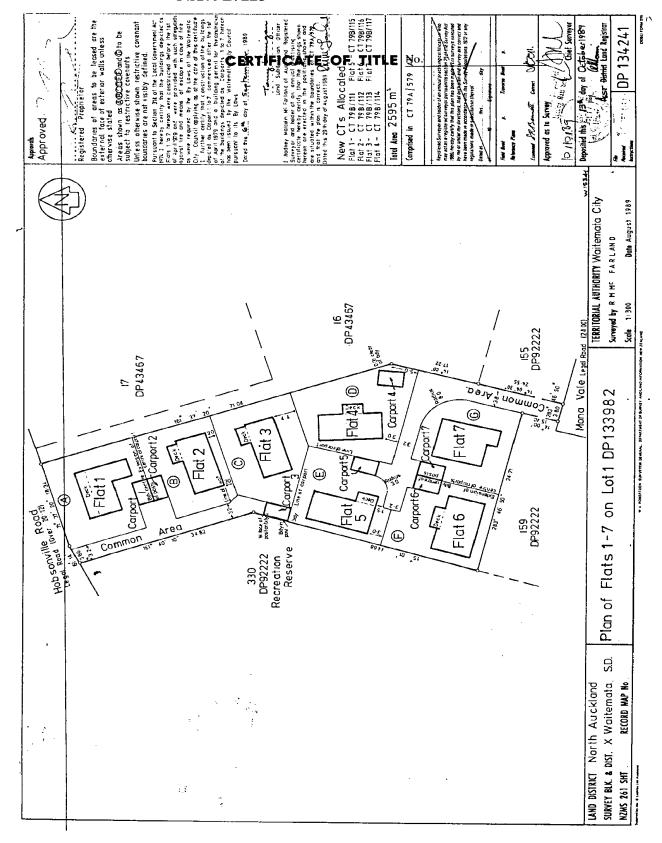
C054438.10 Lease of Flat 7 Composite CT NA79B/117 issued - 13.10.1989 at 1.32 pm (Affects Fee Simple)

Land Covenant in Lease C054438.10 - 13.10.1989 at 1.32 pm (Affects Fee Simple)

12297635.2 Mortgage to Westpac New Zealand Limited - 17.12.2021 at 3:17 pm

Search Copy Dated 14/12/22 2:55 pm, Page 1 of 2 Register Only

Identifier





Search Copy



Identifier Land Registration District North Auckland **Date Issued**

NA79B/114 13 October 1989

Prior References

NA79A/579

Fee Simple - 1/7 share **Estate**

2595 square metres more or less Area Legal Description Lot 1 Deposited Plan 133982

Registered Owners Jodi Anna Nehring

Leasehold Instrument L C054438.7 Estate

> Term 999 years as from and including 22nd

> > September 1989

Legal Description Flat 4 Deposited Plan 134241 and Carport

4 Deposited Plan 134241

Registered Owners Jodi Anna Nehring

Interests

Fencing Agreement in Transfer A132916 (Affects Fee Simple)

C054438.4 Lease of Flat 1 Composite CT NA79B/111 issued - 13.10.1989 at 1.32 pm (Affects Fee Simple)

Land Covenant in Lease C054438.4 - 13.10.1989 at 1.32 pm (Affects Fee Simple)

C054438.5 Lease of Flat 2 Composite CT NA79B/112 issued - 13.10.1989 at 1.32 pm (Affects Fee Simple)

Land Covenant in Lease C054438.5 - 13.10.1989 at 1.32 pm (Affects Fee Simple)

C054438.6 Lease of Flat 3 Composite CT NA79B/113 issued - 13.10.1989 at 1.32 pm (Affects Fee Simple)

Land Covenant in Lease C054438.6 - 13.10.1989 at 1.32 pm (Affects Fee Simple)

Land Covenant in Lease C054438.7 - 13.10.1989 at 1.32 pm (Affects Fee Simple)

C054438.7 Lease of Flat 4 and Carport 4 DP 134241 for the space of 999 years as from and including 22nd September 1989 Composite CT NA79B/114 issued - 13.10.1989 at 1.32 pm (Affects Fee Simple)

C054438.8 Leaseof Flat 5 Composite CT NA79B/115 issued - 13.10.1989 at 1.32 pm (Affects Fee Simple)

Land Covenant in Lease C054438.8 - 13.10.1989 at 1.32 pm (Affects Fee Simple)

C054438.9 Lease of Flat 6 Composite CT NA79B/116 issued- 13.10.1989 at 1.32 pm (Affects Fee Simple)

C054438.10 Lease of Flat 7 Composite CT NA79B/117 issued - 13.10.1989 at 1.32 pm (Affects Fee Simple)

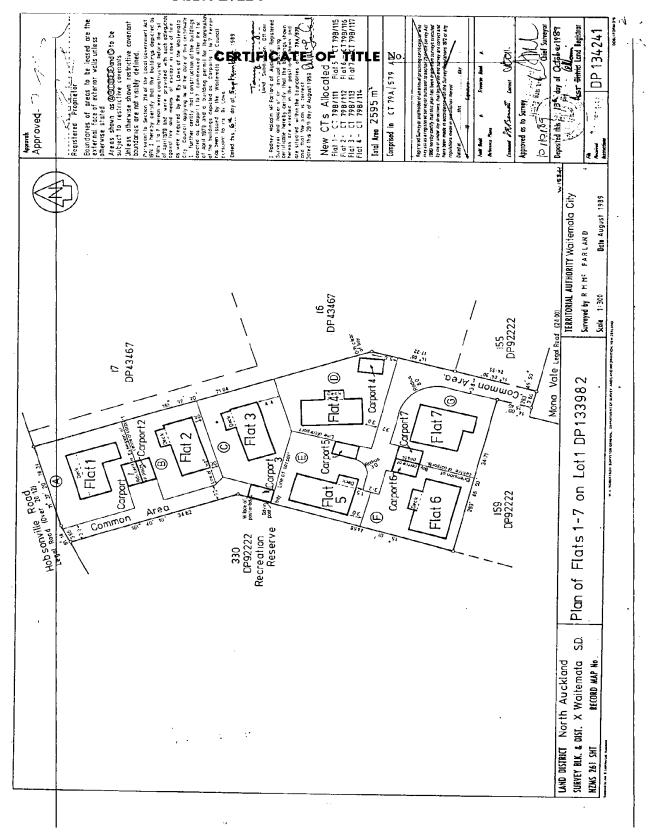
Land Covenant in Lease C054438.10 - 13.10.1989 at 1.32 pm (Affects Fee Simple)

8076528.2 Mortgage to ASB Bank Limited - 23.2.2009 at 11:42 am

Search Copy Dated 14/12/22 2:56 pm, Page 1 of 2 Register Only

403-3873

Identifier





Search Copy



Identifier Land Registration District North Auckland **Date Issued**

NA79B/115 13 October 1989

Prior References

NA79A/579

Fee Simple - 1/7 share **Estate**

2595 square metres more or less Area Legal Description Lot 1 Deposited Plan 133982

Registered Owners Arleen McCracken

Leasehold Instrument L C054438.8 Estate

> Term 999 years as from and including 22nd

> > September 1989

Legal Description Flat 5 Deposited Plan 134241 and Carport

5 Deposited Plan 134241

Registered Owners Arleen McCracken

Interests

Fencing Agreement in Transfer A132916 (Affects Fee Simple)

C054438.4 Lease of Flat 1 Composite CT NA79B/111 issued - 13.10.1989 at 1.32 pm (Affects Fee Simple)

Land Covenant in Lease C054438.4 - 13.10.1989 at 1.32 pm (Affects Fee Simple)

C054438.5 Lease of Flat 2 Composite CT NA79B/112 issued - 13.10.1989 at 1.32 pm (Affects Fee Simple)

Land Covenant in Lease C054438.5 - 13.10.1989 at 1.32 pm (Affects Fee Simple)

C054438.6 Lease of Flat 3 Composite CT NA79B/113 issued - 13.10.1989 at 1.32 pm (Affects Fee Simple)

Land Covenant in Lease C054438.6 - 13.10.1989 at 1.32 pm (Affects Fee Simple)

C054438.7 Lease of Flat 4 Composite CT NA79B/114 issued- 13.10.1989 at 1.32 pm (Affects Fee Simple)

Land Covenant in Lease C054438.7 - 13.10.1989 at 1.32 pm (Affects Fee Simple)

Land Covenant in Lease C054438.8 - 13.10.1989 at 1.32 pm (Affects Fee Simple)

C054438.8 Lease of Flat 5 and Carport 5 DP 134241 for the space of 999 years as from and including 22nd September 1989 Composite CT NA79B/115 issued - 13.10.1989 at 1.32 pm (Affects Fee Simple)

C054438.9 Lease of Flat 6 Composite CT NA79B/116 issued - 13.10.1989 at 1.32 pm (Affects Fee Simple)

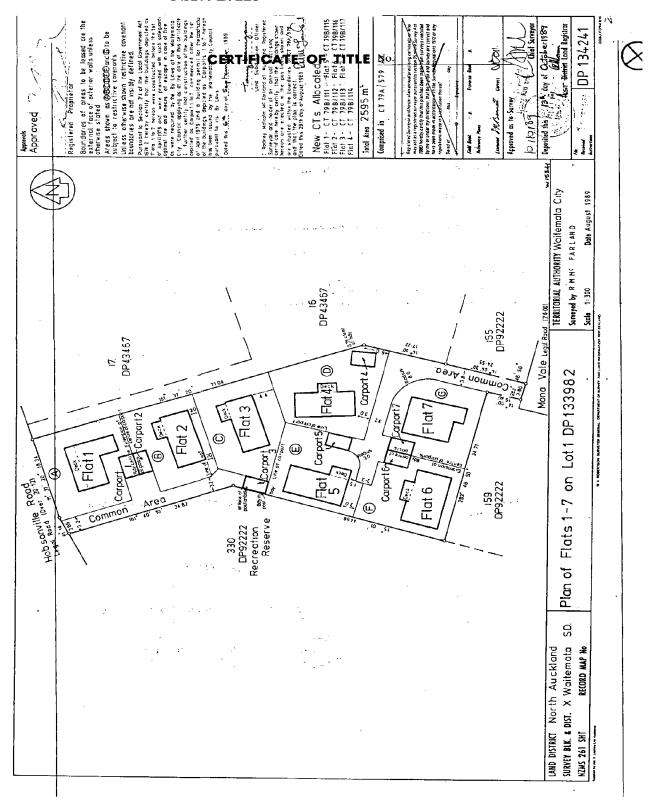
Land Covenant in Lease C054438.9 - 13.10.1989 at 1.32 pm (Affects Fee Simple)

C054438.10 Lease of Flat 7 Composite CT NA79B/117 issued - 13.10.1989 at 1.32 pm (Affects Fee Simple)

Land Covenant in Lease C054438.10 - 13.10.1989 at 1.32 pm (Affects Fee Simple)

Transaction Id Search Copy Dated 14/12/22 2:56 pm, Page 1 of 2 Client Reference 403-3873 Register Only

Identifier





Search Copy



Identifier Land Registration District North Auckland **Date Issued**

NA79B/116 13 October 1989

Prior References

NA79A/579

Fee Simple - 1/7 share **Estate**

2595 square metres more or less Area Legal Description Lot 1 Deposited Plan 133982

Registered Owners

Chendong Wu and Wenwei Dai

Leasehold Instrument L C054438.9 Estate

> Term 999 years as from and including 22nd

> > September 1989

Legal Description Flat 6 Deposited Plan 134241 and Carport

6 Deposited Plan 134241

Registered Owners

Chendong Wu and Wenwei Dai

Interests

Transaction Id

Client Reference

Fencing Agreement in Transfer A132916 (Affects Fee Simple)

C054438.4 Lease of Flat 1 Composite CT NA79B/111 issued - 13.10.1989 at 1.32 pm (Affects Fee Simple)

Land Covenant in Lease C054438.4 - 13.10.1989 at 1.32 pm (Affects Fee Simple)

C054438.5 Lease of Flat 2 Composite CT NA79B/112 issued - 13.10.1989 at 1.32 pm (Affects Fee Simple)

Land Covenant in Lease C054438.5 - 13.10.1989 at 1.32 pm (Affects Fee Simple)

C054438.6 Lease of Flat 3 Composite CT NA79B/113 issued - 13.10.1989 at 1.32 pm (Affects Fee Simple)

Land Covenant in Lease C054438.6 - 13.10.1989 at 1.32 pm (Affects Fee Simple)

C054438.7 Lease of Flat 4 Composite CT NA79B/114 issued - 13.10.1989 at 1.32 pm (Affects Fee Simple)

Land Covenant in Lease C054438.7 - 13.10.1989 at 1.32 pm (Affects Fee Simple)

C054438.8 Lease of Flat 5 Composite CT NA79B/115 issued - 13.10.1989 at 1.32 pm (Affects Fee Simple)

Land Covenant in Lease C054438.8 - 13.10.1989 at 1.32 pm (Affects Fee Simple)

Land Covenant in Lease C054438.9 - 13.10.1989 at 1.32 pm (Affects Fee Simple)

C054438.9 Lease of Flat 6 and Carport 6 DP 134241 for the space of 999 years as from and including 22nd September 1989 Composite CT NA79B/116 issued - 13.10.1989 at 1.32 pm (Affects Fee Simple)

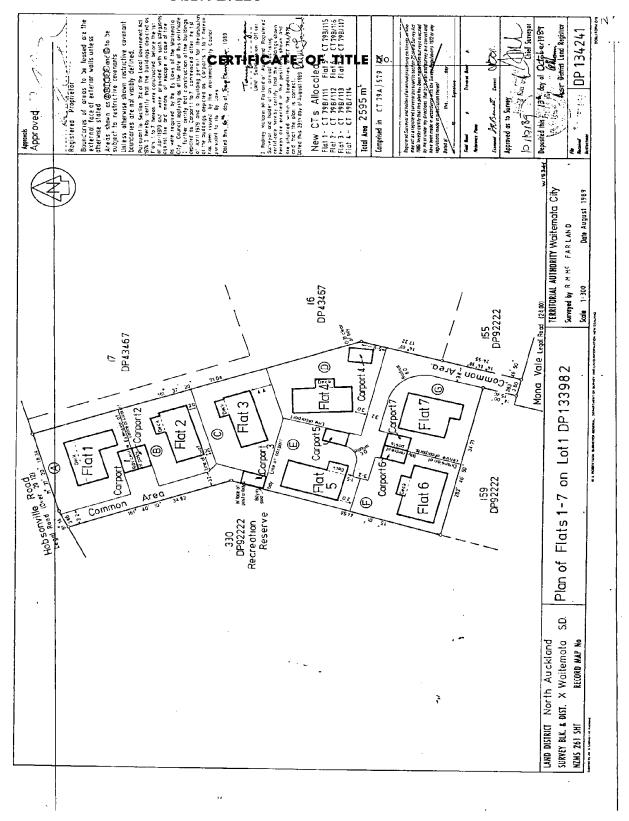
C054438.10 Lease of Flat 7 Composite CT NA79B/117 issued - 13.10.1989 at 1.32 pm (Affects Fee Simple)

Land Covenant in Lease C054438.10 - 13.10.1989 at 1.32 pm (Affects Fee Simple)

11868137.2 Mortgage to ASB Bank Limited - 30.9.2020 at 12:21 pm

Search Copy Dated 14/12/22 2:57 pm, Page 1 of 2 403-3873 Register Only

Identifier





Search Copy



Identifier Land Registration District North Auckland **Date Issued**

NA79B/117 13 October 1989

Prior References

NA79A/579

Fee Simple - 1/7 share **Estate**

2595 square metres more or less Area Legal Description Lot 1 Deposited Plan 133982

Registered Owners

Stuart Gregory Gamble and Anita Joan Gamble

Leasehold Instrument L C054438.10 Estate

> Term 999 years as from and including 22nd

> > September 1989

Legal Description Flat 7 Deposited Plan 134241 and Carport

7 Deposited Plan 134241

Registered Owners

Stuart Gregory Gamble and Anita Joan Gamble

Interests

Fencing Agreement in Transfer A132916 (Affects Fee Simple)

C054438.4 Lease of Flat 1 Composite CT NA79B/111 issued - 13.10.1989 at 1.32 pm (Affects Fee Simple)

Land Covenant in Lease C054438.4 - 13.10.1989 at 1.32 pm (Affects Fee Simple)

C054438.5 Lease of Flat 2 Composite CT NA79B/112 issued - 13.10.1989 at 1.32 pm (Affects Fee Simple)

Land Covenant in Lease C054438.5 - 13.10.1989 at 1.32 pm (Affects Fee Simple)

C054438.6 Lease of Flat 3 Composite CT NA79B/113 issued - 13.10.1989 at 1.32 pm (Affects Fee Simple)

Land Covenant in Lease C054438.6 - 13.10.1989 at 1.32 pm (Affects Fee Simple)

C054438.7 Lease of Flat 4 Composite CT NA79B/114 issued - 13.10.1989 at 1.32 pm (Affects Fee Simple)

Land Covenant in Lease C054438.7 - 13.10.1989 at 1.32 pm (Affects Fee Simple)

C054438.8 Lease of Flat 5 Composite CT NA79B/115 issued - 13.10.1989 at 1.32 pm (Affects Fee Simple)

Land Covenant in Lease C054438.8 - 13.10.1989 at 1.32 pm (Affects Fee Simple)

C054438.9 Lease of Flat 6 Composite CT NA79B/116 issued - 13.10.1989 at 1.32 pm (Affects Fee Simple)

Land Covenant in Lease C054438.9 - 13.10.1989 at 1.32 pm (Affects Fee Simple)

Land Covenant in Lease C054438.10 - 13.10.1989 at 1.32 pm (Affects Fee Simple)

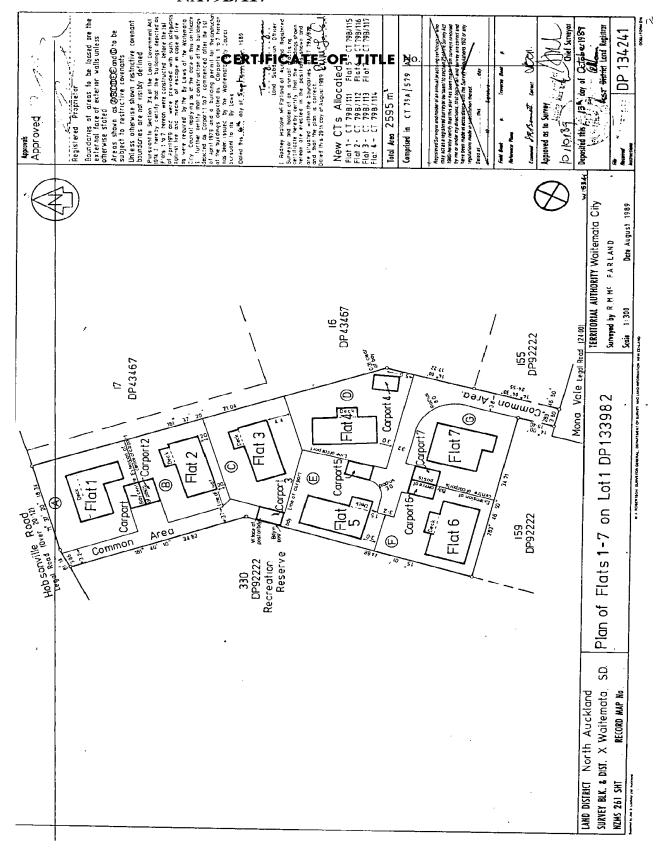
C054438.10 Lease of Flat 7 and Carport 7 DP 134241 for the space of 999 years as from and including 22nd September 1989 Composite CT NA79B/117 issued - 13.10.1989 at 1.32 pm (Affects Fee Simple)

8003603.2 Mortgage to ASB Bank Limited - 26.11.2008 at 1:41 pm

12222734.1 Variation of Mortgage 8003603.2 - 19.8.2021 at 10:15 am

Transaction Id Search Copy Dated 14/12/22 2:58 pm, Page 1 of 2 Client Reference 403-3873 Register Only

Identifier





Search Copy



Identifier Land Registration District North Auckland **Date Issued**

NA83C/586 21 September 1990

Prior References

NA11A/80

Fee Simple - 1/2 share **Estate**

Area 829 square metres more or less Legal Description Lot 24 Deposited Plan 43467

Registered Owners

Mark Darron Waller, Ruth Vivienne Waller and DHT (2020) 4 Limited

Leasehold Instrument L C191809.2 **Estate**

> Term 999 years commencing on the 24th August

Legal Description Flat 1 Deposited Plan 140836 and Carport

1 Deposited Plan 140836

Registered Owners

Mark Darron Waller, Ruth Vivienne Waller and DHT (2020) 4 Limited

Interests

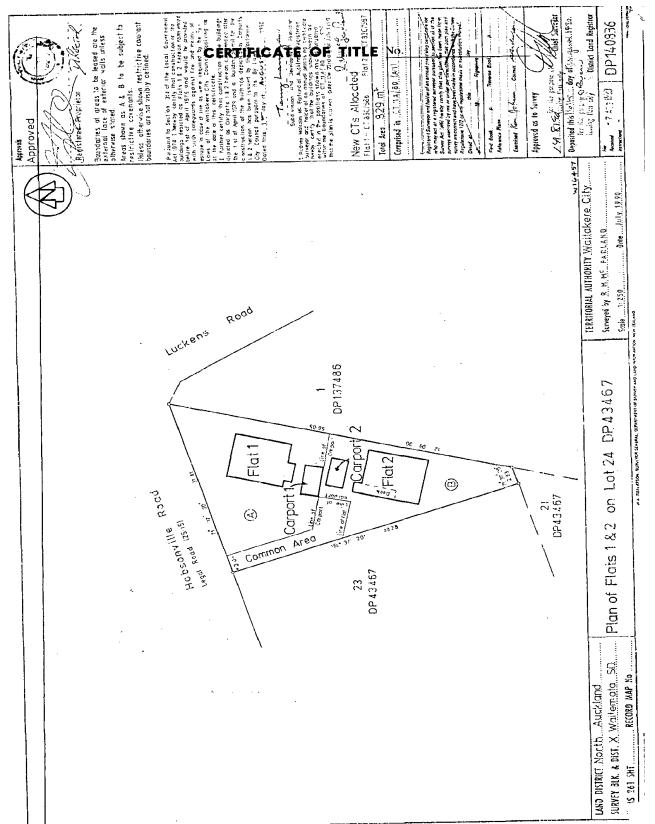
C191809.2 Lease of Flat 1 and Carport 1 DP 140836 Term 999 years commencing on the 24th August 1990 Composite CT NA83C/586 issued - 21.9.1990 (Affects Fee Simple)

Land Covenant in Lease C191809.2 - 21.9.1990 (Affects Fee Simple)

C191809.3 Lease of Flat 2 Composite CT NA83C/587 issued - 21.9.1990 (Affects Fee Simple)

Land Covenant in Lease C191809.3 - 21.9.1990 (Affects Fee Simple)

11822727.5 Mortgage to ASB Bank Limited - 5.11.2021 at 5:19 pm





Search Copy



Identifier Land Registration District North Auckland **Date Issued**

NA83C/587 21 September 1990

Prior References

NA11A/80

Fee Simple - 1/2 share **Estate**

Area 829 square metres more or less Legal Description Lot 24 Deposited Plan 43467

Registered Owners

Mark Darron Waller, Ruth Vivienne Waller and DHT (2020) 4 Limited

Leasehold Instrument L C191809.3 **Estate**

> Term 999 years commencing on the 24th August

Legal Description Flat 2 Deposited Plan 140836 and Carport

2 Deposited Plan 140836

Registered Owners

Mark Darron Waller, Ruth Vivienne Waller and DHT (2020) 4 Limited

Interests

C191809.2 Lease of Flat 1 Composite CT NA83C/586 issued - 21.9.1990 at 9.15 am (Affects Fee Simple)

Land Covenant in Lease C191809.2 - 21.9.1990 at 9.15 am (Affects Fee Simple)

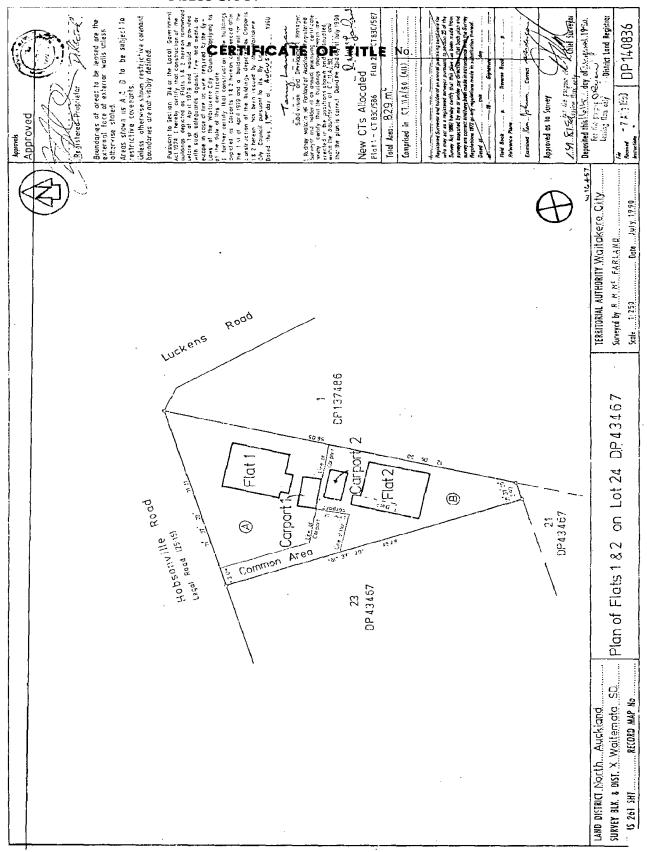
Land Covenant in Lease C191809.3 - 21.9.1990 at 9.15 am (Affects Fee Simple)

C191809.3 Lease of Flat 2 and Carport 2 DP 140836 Term 999 years commencing on the 24th August 1990

Composite CT NA83C/587 issued - 21.9.1990 at 9.15 am (Affects Fee Simple)

11822727.6 Mortgage to ASB Bank Limited - 5.11.2021 at 5:19 pm

NA83C/587





Search Copy



Identifier Land Registration District North Auckland **Date Issued**

NA85B/400 25 February 1991

Prior References

NA11A/73

Fee Simple - 1/3 share **Estate**

1889 square metres more or less Area Legal Description Lot 16 Deposited Plan 43467

Registered Owners

Douglas Robert MacKay and John Donald MacKay

Leasehold Instrument L C240972.1 **Estate**

> Term 999 years commencing on the 8th February

Legal Description Flat 1 Deposited Plan 143651 and Garage

1 Deposited Plan 143651

Registered Owners

Douglas Robert MacKay and John Donald MacKay

Interests

C240972.1 Lease of Flat 1 and Garage 1 DP 143651 Term 999 years commencing on the 8th February 1991 Composite CT NA85B/400 issued - 25.2.1991 (Affects Fee Simple)

Land Covenant in Lease C240972.1 - 25.2.1991 (Affects Fee Simple)

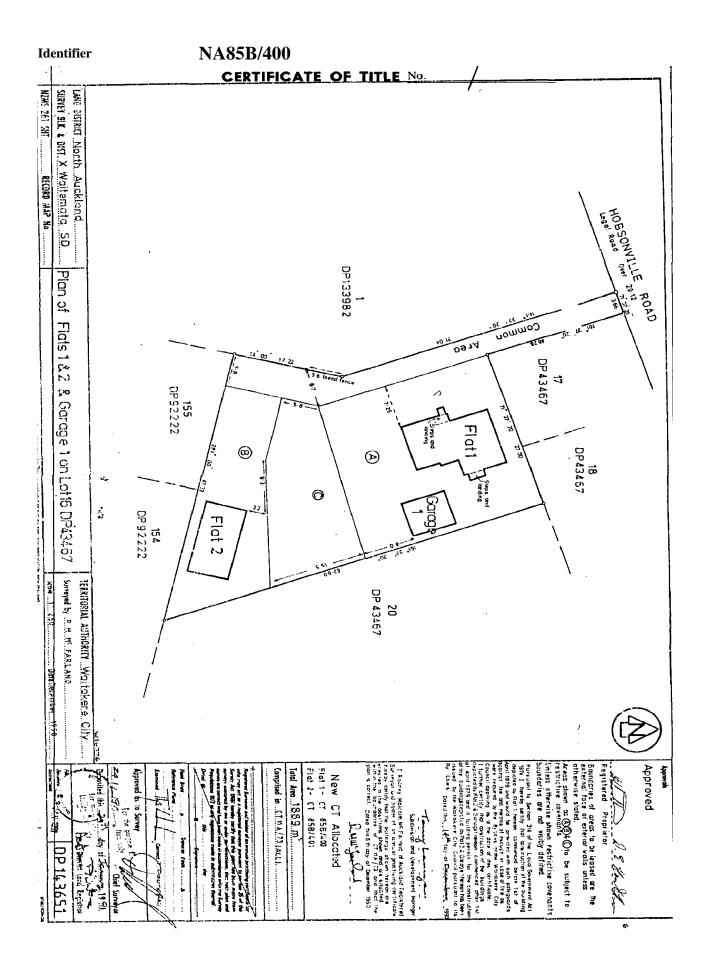
C240972.2 Lease of Flat 2 Composite CT NA85B/401 issued - 25.2.1991 (Affects Fee Simple)

Land Covenant in Lease C240972.2 - 25.2.1991 (Affects Fee Simple)

D622583.3 Lease of Carport 2 DP 156405 Term 989 years 3 months commencing on 8 November 2000 Composite CT NA94A/24 issued - produced 17.7.2001 at 11.46 am and entered 2.8.2001 at 11.27 am

D622583.4 Lease of Flat 3 and Carport 3 DP 156405 Term 989 years 3 months commencing on 8 November 2000 Composite CT NA94A/23 issued - produced 17.7.2001 at 11.46 am and entered 2.8.2001 at 11.27 am

Search Copy Dated 14/12/22 2:59 pm, Page 1 of 2 Transaction Id Client Reference 403-3873 Register Only





Search Copy



Identifier Land Registration District North Auckland **Date Issued**

NA94A/23 02 August 2001

Prior References

85B/400-401 NA11A/73

Fee Simple - 1/3 share **Estate**

1889 square metres more or less Area Legal Description Lot 16 Deposited Plan 43467

Registered Owners Brapol Limited

Leasehold Instrument L D622583.4 **Estate**

> 989 years 3 months commencing on 8 Term

> > November 2000

Legal Description Flat 3 Deposited Plan 156405 and Carport

3 Deposited Plan 156405

Registered Owners Brapol Limited

Interests

C240972.1 Lease of Flat 1 & Garage 1 DP 143651 CT NA85B/400 issued (Affects Fee Simple)

C240972.2 Lease of Flat 2 DP 143651 CT NA94A/24 issued (Affects Fee Simple)

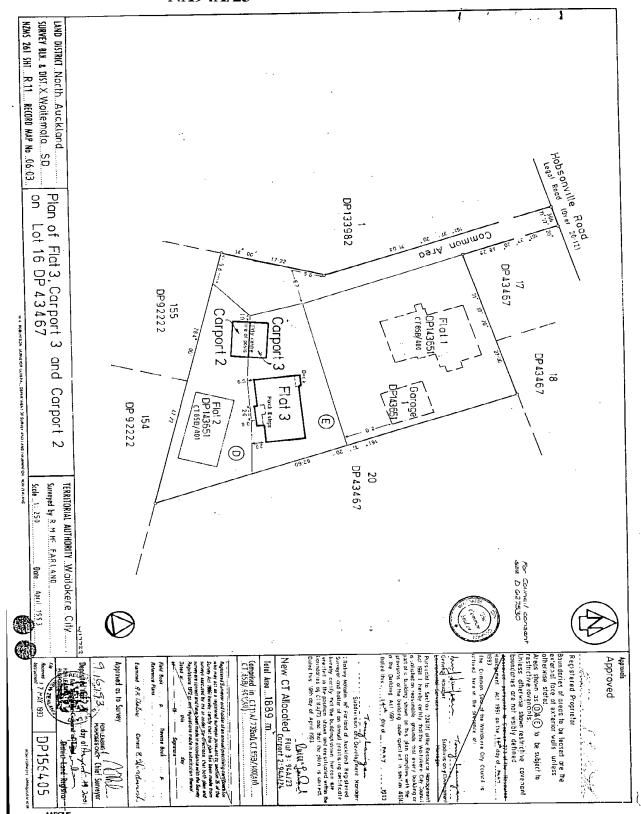
D622583.3 Lease of Carport 2 DP 156405 CT NA94A/24 issued - 2.8.2001 (Affects Fee Simple)

D622583.4 Lease of Flat 3 and Carport 3 DP 156405 Term 989 years 3 months commencing on 8 November 2000

Composite CT NA94A/23 issued - 2.8.2001 (Affects Fee Simple)

8694148.3 Mortgage to ANZ National Bank Limited - 15.2.2011 at 3:16 pm

NA94A/23





Search Copy



Identifier Land Registration District North Auckland **Date Issued**

NA94A/24 02 August 2001

Prior References

NA11A/73 85B/400-401

Fee Simple - 1/3 share **Estate**

1889 square metres more or less Area Legal Description Lot 16 Deposited Plan 43467

Registered Owners

Ameer Rajwani and Afrose Rajwani

Leasehold Instrument L C240972.2 **Estate**

> Term 999 years commencing on 8 February 1991

Legal Description Flat 2 Deposited Plan 143651

Registered Owners

Ameer Rajwani and Afrose Rajwani

L D622583.3 Leasehold Instrument Estate

989 years 3 months commencing on 8 Term

November 2000

Legal Description Carport 2 Deposited Plan 156405

Registered Owners

Ameer Rajwani and Afrose Rajwani

Interests

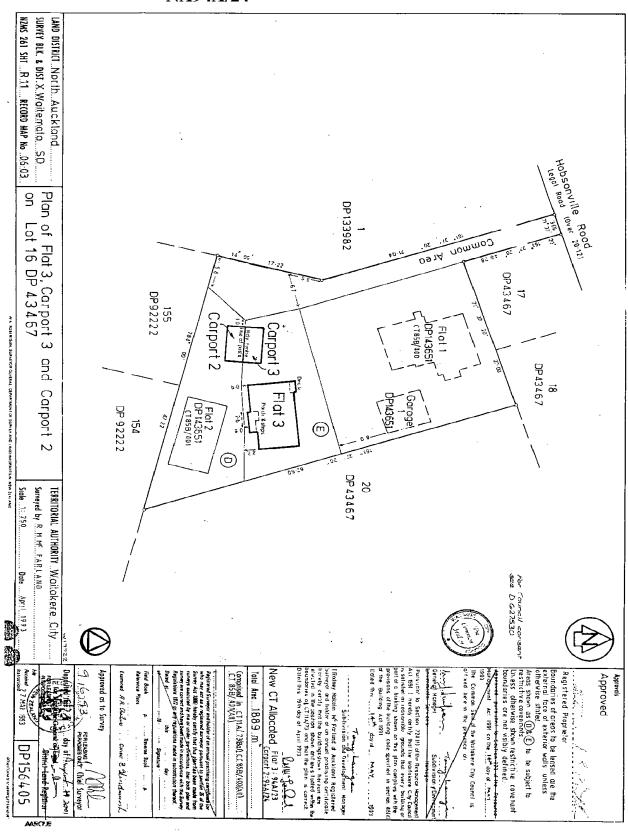
C240972.1 Lease of Flat 1 & Garage 1 DP 143651 CT NA85B/400 issued (Affects Fee Simple)

C240972.2 Lease of Flat 2 DP 143651 Term 999 years commencing on 8 February 1991 Composite CT NA94A/24 issued (Affects Fee Simple)

D622583.3 Lease of Carport 2 DP 156405 Term 989 years 3 months commencing on 8 November 2000 Composite CT NA94A/24 issued - 2.8.2001 (Affects Fee Simple)

D622583.4 Lease of Flat 3 & Carport 3 DP 156405 CT NA94A/23 issued - 2.8.2001 (Affects Fee Simple)

11489111.3 Mortgage to Bank of New Zealand - 11.7.2019 at 2:48 pm





Search Copy



Identifier Land Registration District North Auckland **Date Issued**

NA106C/431 08 November 1996

Prior References

NA57C/486

Fee Simple Estate

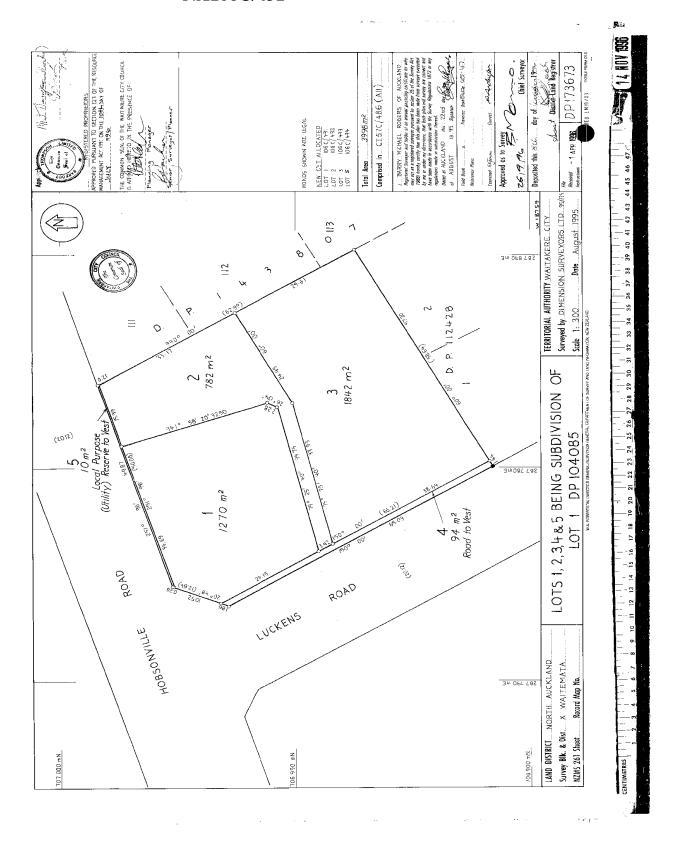
Area 1270 square metres more or less **Legal Description** Lot 1 Deposited Plan 173673

Registered Owners

Barfoot & Thompson Property Limited

Interests

C861583.2 Encumbrance to Caltex Oil (N.Z.) Limited - 5.7.1995 at 11.06 am





Search Copy



Identifier Land Registration District North Auckland **Date Issued**

NA106C/434 08 November 1996

Prior References

NA57C/486

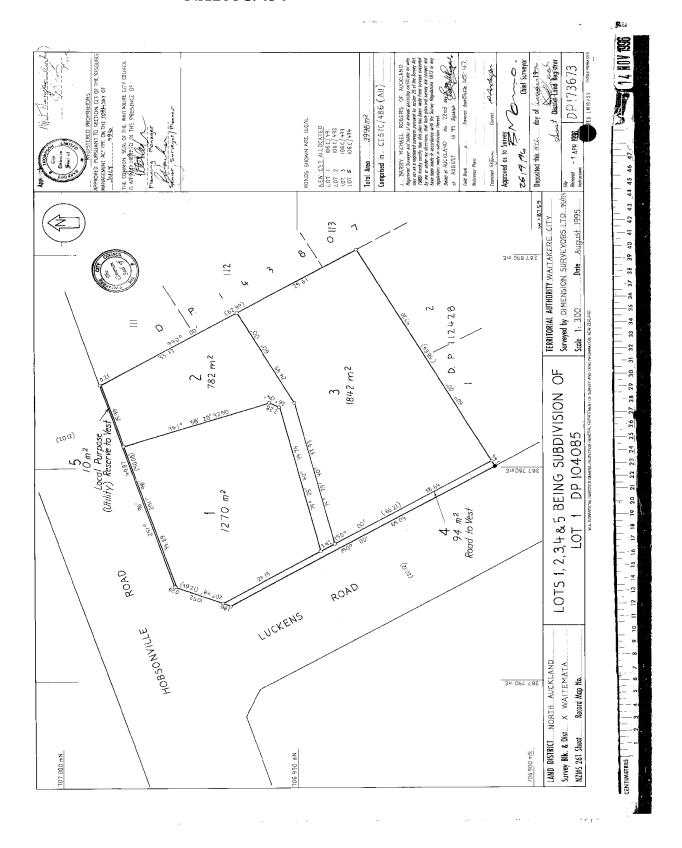
Fee Simple Estate

Area 10 square metres more or less **Legal Description** Lot 5 Deposited Plan 173673 **Purpose** local purpose (utility) reserve

Registered Owners Auckland Council

Interests

SUBJECT TO THE RESERVES ACT 1977





Search Copy



Identifier Land Registration District North Auckland **Date Issued**

NA111C/539

05 June 1998

Prior References

NA1950/6 NA47A/564

Fee Simple Estate

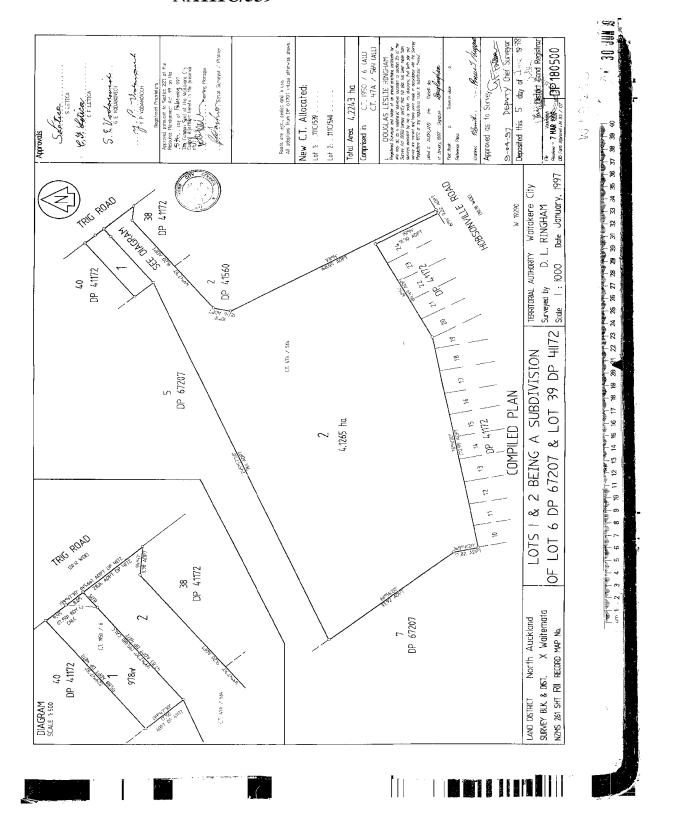
Area 978 square metres more or less Legal Description Lot 1 Deposited Plan 180500

Registered Owners

Gayo Edward Vodanovich and Yvonne Pauline Vodanovich

Interests

D404001.4 Mortgage to The National Bank of New Zealand Limited - 29.6.1999 at 9.00 am





Search Copy



Identifier Land Registration District North Auckland **Date Issued**

NA111C/540

05 June 1998

Prior References

NA47A/564

Fee Simple Estate

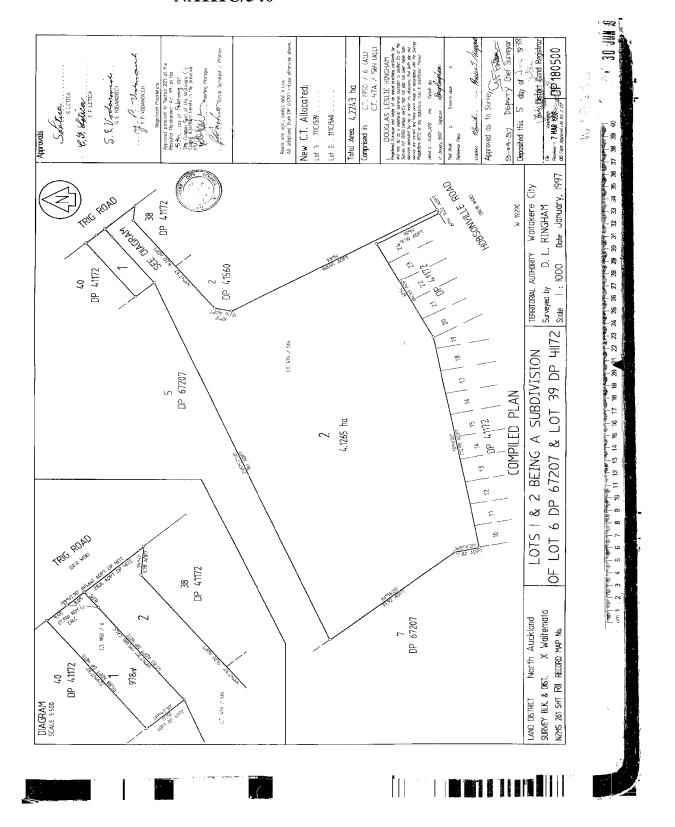
Area 4.1265 hectares more or less Legal Description Lot 2 Deposited Plan 180500

Registered Owners

CDL Land New Zealand Limited

Interests

C428346.1 Certificate pursuant to Section 94C Transit New Zealand Act 1989 declaring the adjoining State Highway No. 18 known as Hobsonville Road to be a limited access road - 5.11.1992 at 2.10 pm





Search Copy



Identifier Land Registration District North Auckland **Date Issued**

NA133B/324 25 January 2001

Prior References

NA1349/78

Fee Simple **Estate**

Area 400 square metres more or less Legal Description Lot 1 Deposited Plan 204901

Registered Owners

Jiayun Wang

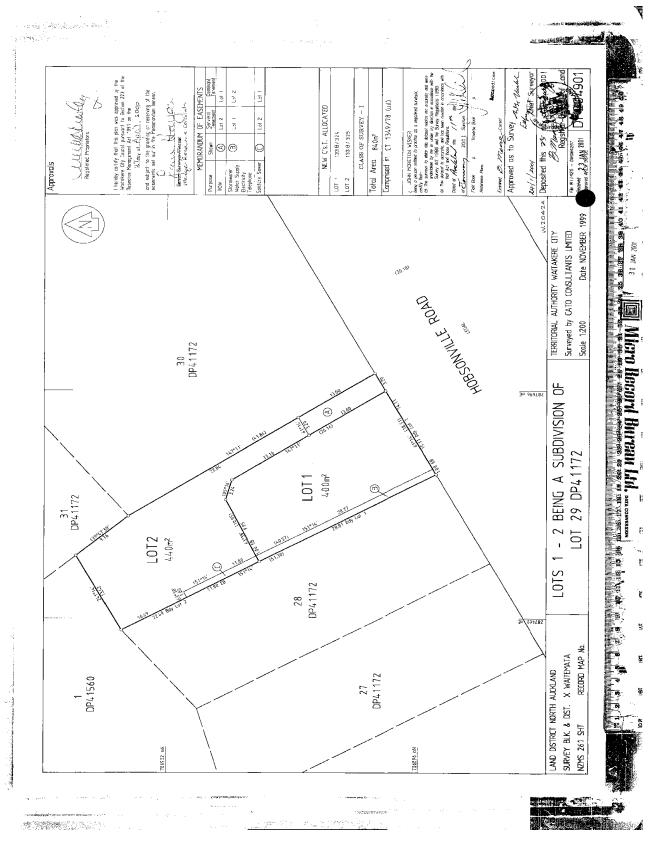
Interests

Appurtenant hereto is a right of way and a sewerage right specified in Easement Certificate D573807.3 produced 23.1.2001 at 2.12 pm and entered 25.1.2001 at 9.00 am

Subject to stormwater, water supply, electricity and telephone rights over part marked B on DP 204901 specified in Easement Certificate D573807.3 - produced 23.1.2001 at 2.12 pm and entered 25.1.2001 at 9.00 am

The easements specified in Easement Certificate D573807.3 are subject to Section 243 (a) Resource Management Act 1991

11525999.2 Mortgage to ANZ Bank New Zealand Limited - 2.9.2019 at 1:28 pm





Search Copy



Identifier Land Registration District North Auckland **Date Issued**

NA133B/325 25 January 2001

Prior References

NA1349/78

Fee Simple **Estate**

Area 440 square metres more or less Legal Description Lot 2 Deposited Plan 204901

Registered Owners

Manubhai Rambhai Patel and Jyotsnaben Manubhai Patel

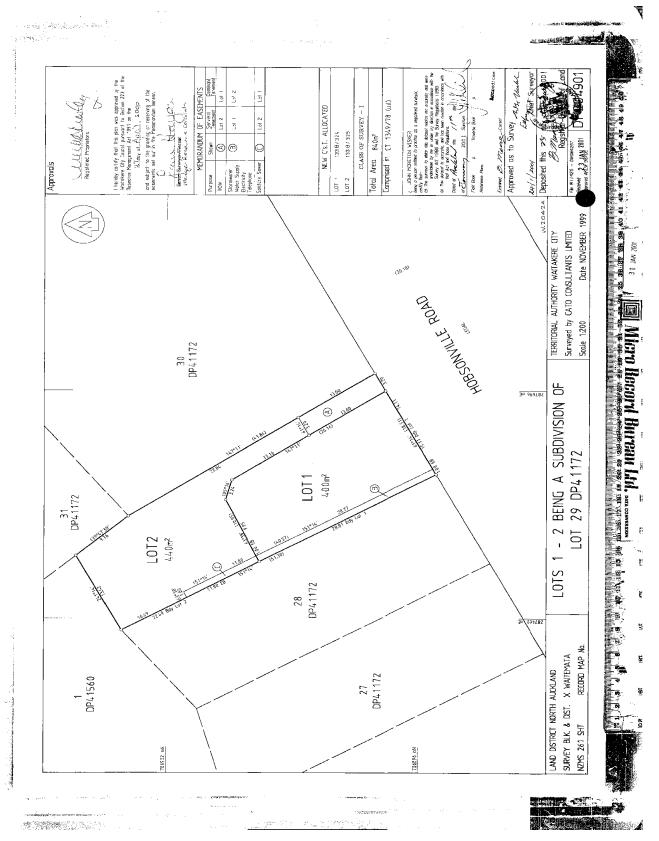
Interests

Appurtenant hereto are stormwater, water supply, electricity & telephone rights specified in Easement Certificate D573807.3 - produced 23.1.2001 at 2.12 pm and entered 25.1.2001 at 9.00 am

Subject to a right of way over part marked A and a sewerage right over part marked C on DP 204901specified in Easement Certificate D573807.3 - produced 23.1.2001 at 2.12 pm and entered 25.1.2001 at 9.00 am

The easements specified in Easement Certificate D573807.3 are subject to Section 243 (a) Resource Management Act 1991

12445770.3 Mortgage to ASB Bank Limited - 20.5.2022 at 1:04 pm





Search Copy



Identifier Land Registration District North Auckland **Date Issued**

NA1136/106 30 March 1955

Prior References

NA1025/254

Fee Simple Estate

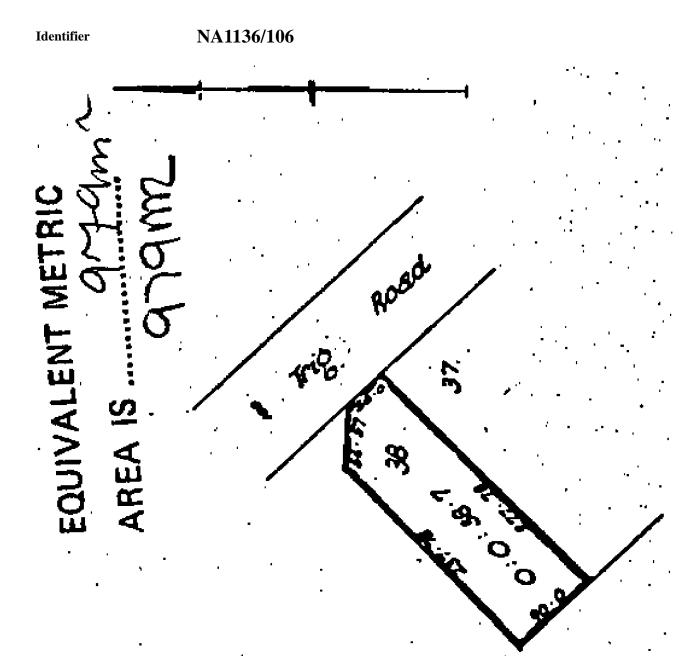
Area 979 square metres more or less Legal Description Lot 38 Deposited Plan 41172

Registered Owners

Jia Ma and Leslie Hills Trustees Limited

Interests

12059430.3 Mortgage to CFML Lending Limited - 31.3.2021 at 4:06 pm





Search Copy



Identifier Land Registration District North Auckland **Date Issued**

NA1155/1 23 August 1955

Prior References

NA1025/254

Fee Simple Estate

Area 1012 square metres more or less **Legal Description** Lot 37 Deposited Plan 41172

Registered Owners

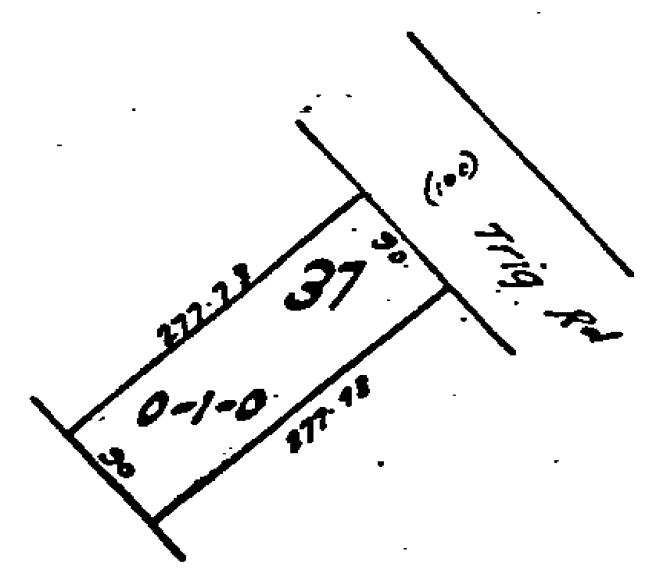
Hak Hung Wong, Kexin Ma and Brav Trustees No 2 Limited

Interests

12067205.2 Mortgage to ASB Bank Limited - 1.4.2021 at 4:00 pm

Identifier

NA1155/1





Search Copy



Identifier Land Registration District North Auckland **Date Issued**

NA1199/49 23 April 1956

Prior References

NA1107/266

Fee Simple Estate

Area 4889 square metres more or less Legal Description Lot 1 Deposited Plan 41560

Registered Owners

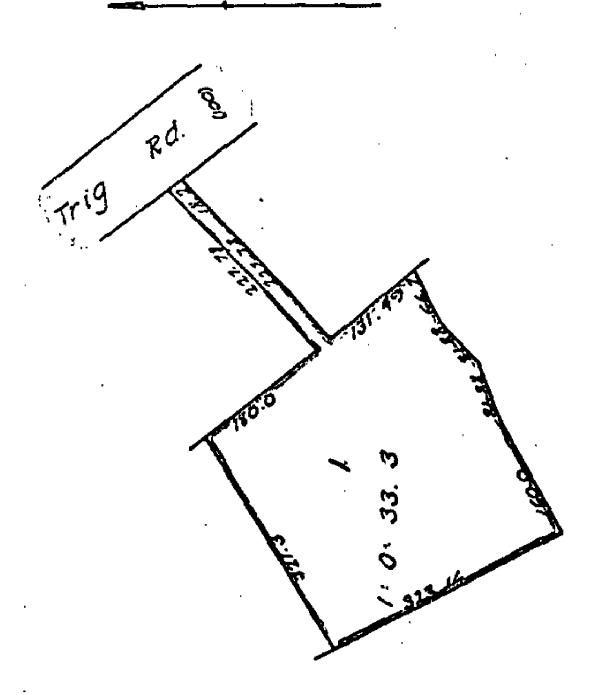
Amy Melinda Anderson, Stephen Mark Anderson and Smith & Partners Trustee Co. Limited

Interests

11665906.9 Mortgage to Westpac New Zealand Limited - 3.4.2020 at 3:31 pm

Identifier NA1199/49







Search Copy



Identifier Land Registration District North Auckland **Date Issued**

NA1313/4

15 June 1956

Prior References

NA1166/6

Fee Simple Estate

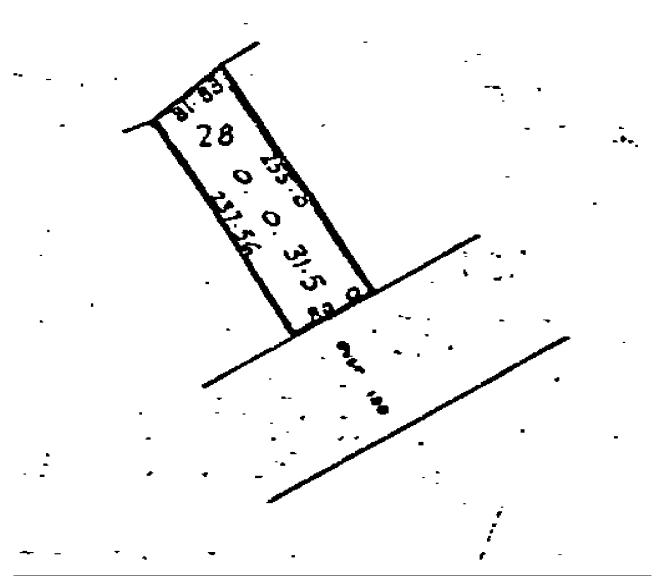
Area 797 square metres more or less Legal Description Lot 28 Deposited Plan 41172

Registered Owners Evan Paul Moon

Interests

7374544.2 Mortgage to ASB Bank Limited - 17.5.2007 at 9:00 am

Identifier NA1313/4





Search Copy



Identifier Land Registration District North Auckland **Date Issued**

NA1332/82 25 September 1956

Prior References

NA1150/10

Fee Simple Estate

Area 878 square metres more or less Legal Description Lot 24 Deposited Plan 41172

Registered Owners Fantastic Trustee Limited

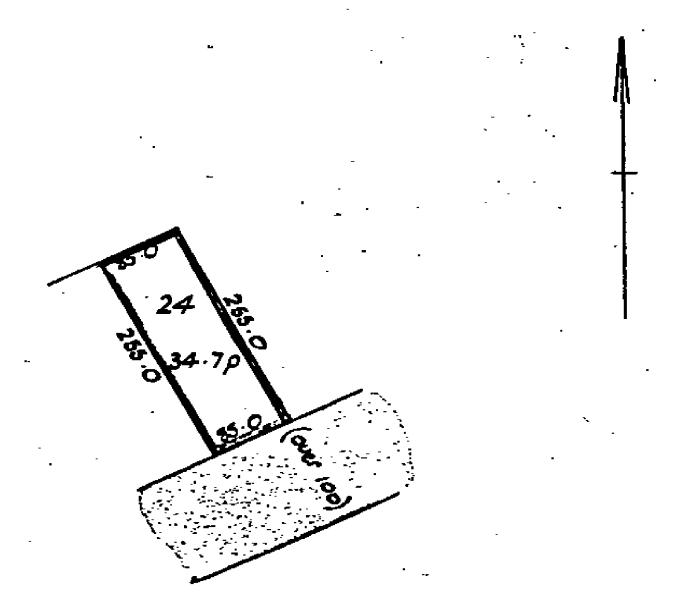
Interests

K47130 Building Line Restriction

7549566.2 Mortgage to ANZ National Bank Limited - 1.10.2007 at 1:19 pm

Identifier

NA1332/82 A VICHUETT KAKA J. L.





Search Copy



Identifier Land Registration District North Auckland **Date Issued**

NA1353/93 17 December 1956

Prior References

NA1150/9

Fee Simple Estate

Area 4770 square metres more or less Legal Description Lot 2 Deposited Plan 41560

Registered Owners

Do-Hyun Kim and Jin-Kyung Kim

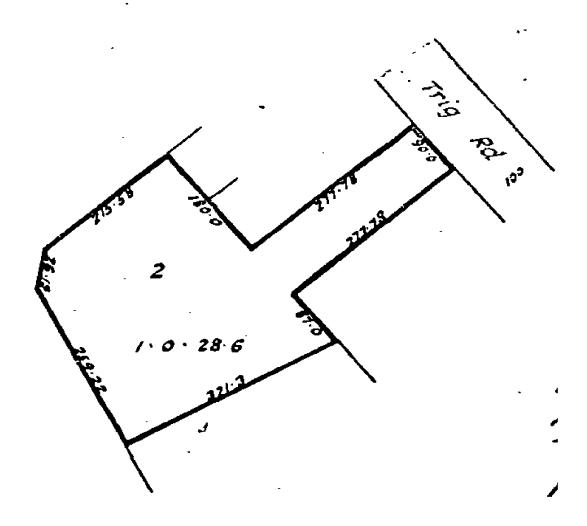
Interests

9983624.2 Mortgage to ANZ Bank New Zealand Limited - 27.2.2015 at 12:36 pm

Identifier

NA1353/93

x Waitemata S.D.





Search Copy



Identifier Land Registration District North Auckland **Date Issued**

NA1387/91

27 June 1957

Prior References

NA1150/9

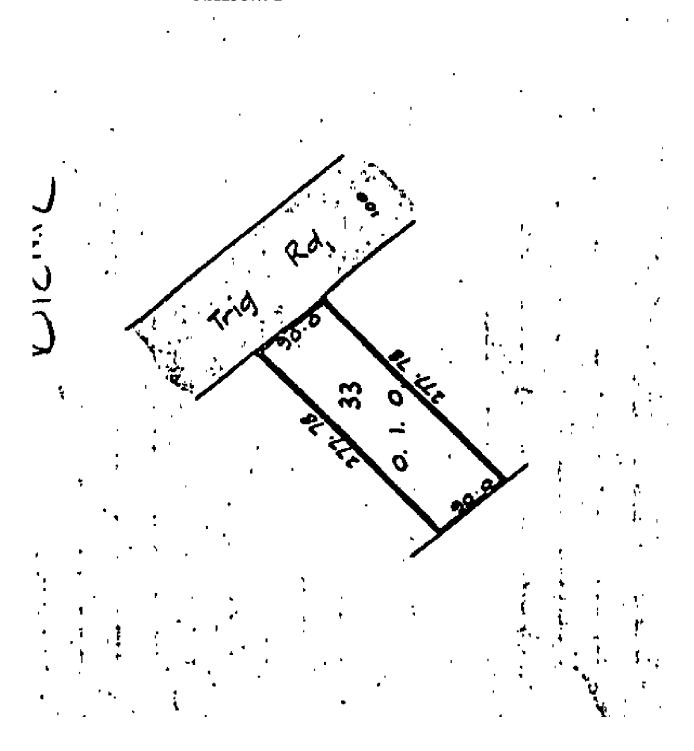
Fee Simple Estate

Area 1012 square metres more or less Legal Description Lot 33 Deposited Plan 41172

Registered Owners Martha Patricia Hartwell

Interests

Fencing Agreement in Transfer 589952 - 27.6.1957





Search Copy



Identifier Land Registration District North Auckland **Date Issued**

NA1529/13 23 December 1957

Prior References

NA1166/6

Fee Simple Estate

Area 1012 square metres more or less **Legal Description** Lot 34 Deposited Plan 41172

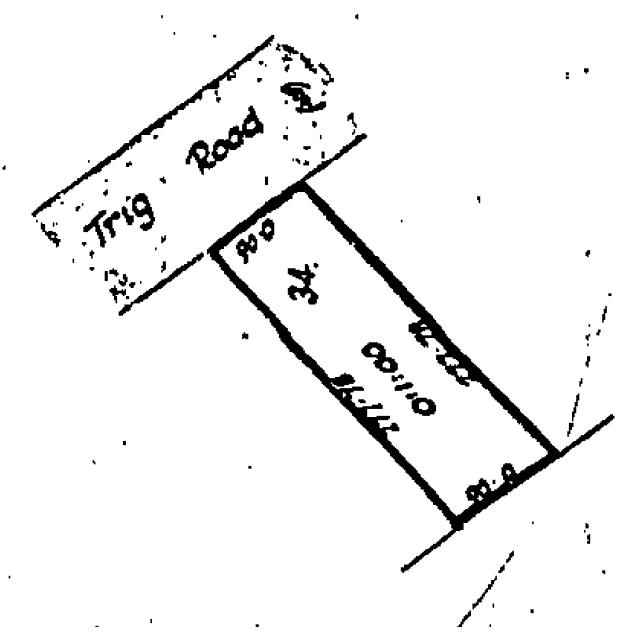
Registered Owners

Bharat Unka and Kalavati Unka

Interests

C043966.3 Mortgage to ASB Bank Limited - 21.9.1989 at 11.08 am 8885086.1 Variation of Mortgage C043966.3 - 21.10.2011 at 10:13 am 11404617.1 Variation of Mortgage C043966.3 - 5.4.2019 at 10:14 am

Identifier NA1529/13





Search Copy



Identifier Land Registration District North Auckland **Date Issued**

NA1539/84 12 March 1958

Prior References

NA1150/9

Fee Simple Estate

Area 981 square metres more or less Legal Description Lot 41 Deposited Plan 41172

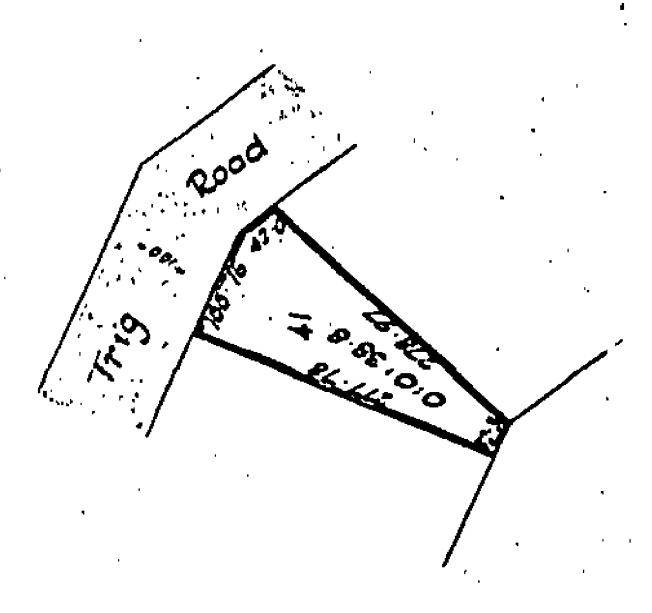
Registered Owners

Blair Leighton Christiansen and Tracey Louise Christiansen

Interests

Subject to a drainage right (in gross) in favour of The Waitemata County Council created by Transfer 534328 8258349.4 Mortgage to ANZ National Bank Limited - 4.9.2009 at 3:47 pm

Identifier





Search Copy



Identifier Land Registration District North Auckland **Date Issued**

NA1600/93 05 November 1958

Prior References

NA1150/10

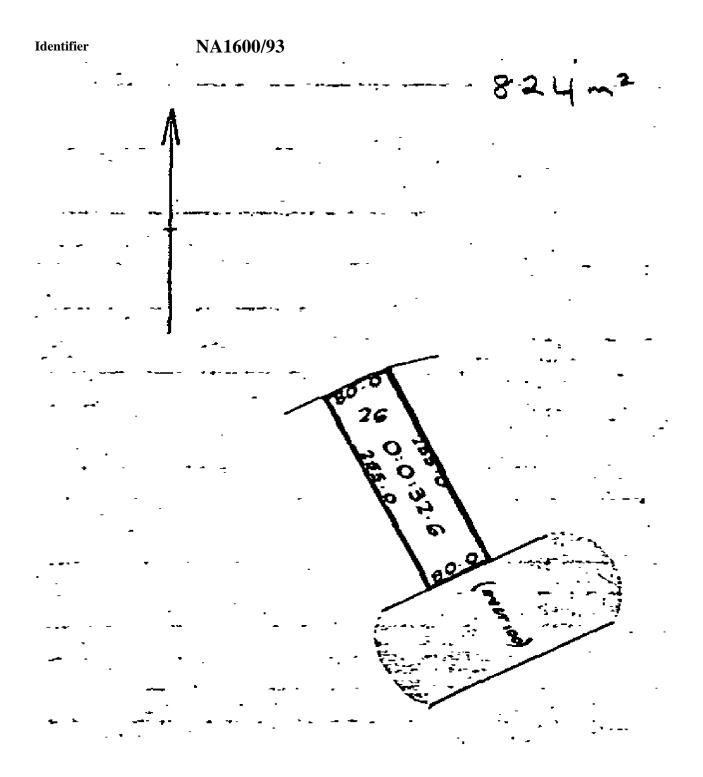
Fee Simple Estate

Area 825 square metres more or less **Legal Description** Lot 26 Deposited Plan 41172

Registered Owners

Owen Henry Freeman as to a 1/2 share Joan Miriam Freeman as to a 1/2 share

Interests





Search Copy



Identifier Land Registration District North Auckland **Date Issued**

NA1621/89 17 February 1959

Prior References

NA1150/9

Fee Simple Estate

Area 825 square metres more or less **Legal Description** Lot 25 Deposited Plan 41172

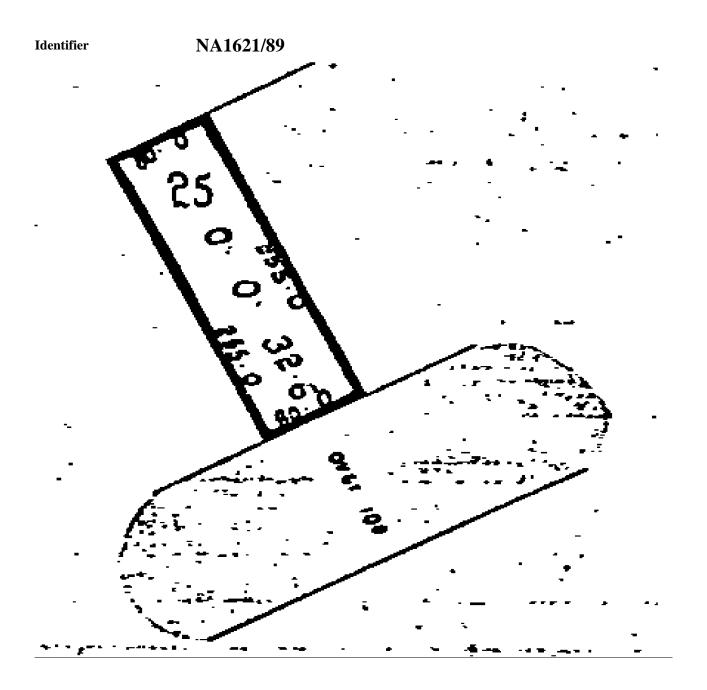
Registered Owners

Fu Yun Lau, Siu Fong Sheran Lau and Kenneth Ah Kan Koo

Interests

K47130 Building Line Restriction

11799770.2 Mortgage to ANZ Bank New Zealand Limited - 24.7.2020 at 2:18 pm





Search Copy



Identifier Land Registration District North Auckland **Date Issued**

NA1894/66 15 December 1960

Prior References

NA1150/10

Fee Simple Estate

Area 979 square metres more or less Legal Description Lot 35 Deposited Plan 41172

Registered Owners Grant Ronald Foulds

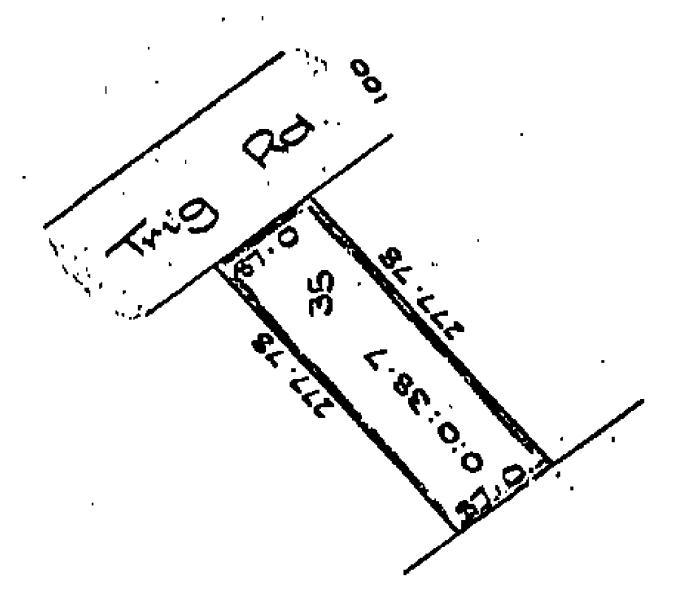
Interests

B950894.4 Mortgage to (now) Westpac New Zealand Limited - 10.2.1989 at 9.02 am

D470255.1 Variation of Mortgage B950894.4 - 18.1.2000 at 2.16 pm

Identifier

NA1894/66





Search Copy



Identifier Land Registration District North Auckland **Date Issued**

NA1950/7

11 July 1961

Prior References

NA1611/79

Fee Simple Estate

Area 797 square metres more or less Legal Description Lot 27 Deposited Plan 41172

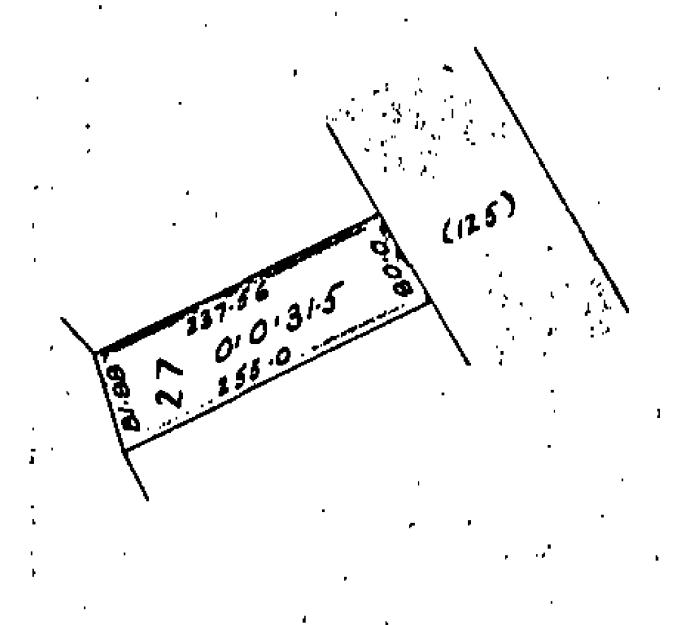
Registered Owners

Evan Paul Moon and Milica Zjajic-Moon

Interests

5803205.3 Mortgage to ASB Bank Limited - 18.11.2003 at 9:00 am

Identifier NA1950/7





Search Copy



Identifier Land Registration District North Auckland **Date Issued**

NA1968/84 06 September 1961

Prior References

NA840/245

Fee Simple Estate

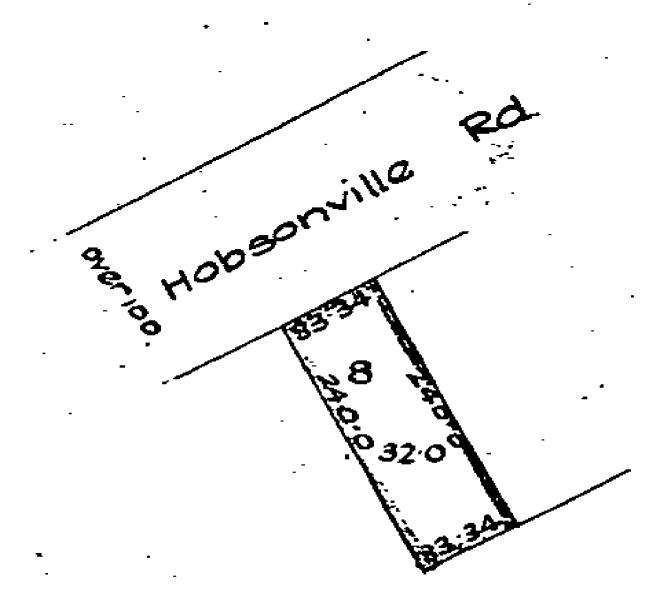
Area 809 square metres more or less Legal Description Lot 8 Deposited Plan 43467

Registered Owners Asiri Holdings Limited

Interests

10567548.3 Mortgage to ANZ Bank New Zealand Limited - 22.9.2016 at 4:53 pm

Identifier NA1968/84





Search Copy



Identifier Land Registration District North Auckland **Date Issued**

NA1999/58 24 January 1962

Prior References

NA1554/76

Fee Simple Estate

Area 1012 square metres more or less Legal Description Lot 31 Deposited Plan 41172

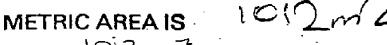
Registered Owners

Vijaya Bhaskar Kosna and Sunitha Kosna

Interests

10333536.3 Mortgage to ANZ Bank New Zealand Limited - 19.2.2016 at 4:36 pm





1012w² Conversion Factors: $1 \text{ Acre} = 4046 \text{m}^2$

1 Perch = 25.29m²

1 Link = .2012 metres

R 0:1:00



Search Copy



Identifier Land Registration District North Auckland **Date Issued**

NA2053/54 24 May 1962

Prior References

NA1554/76

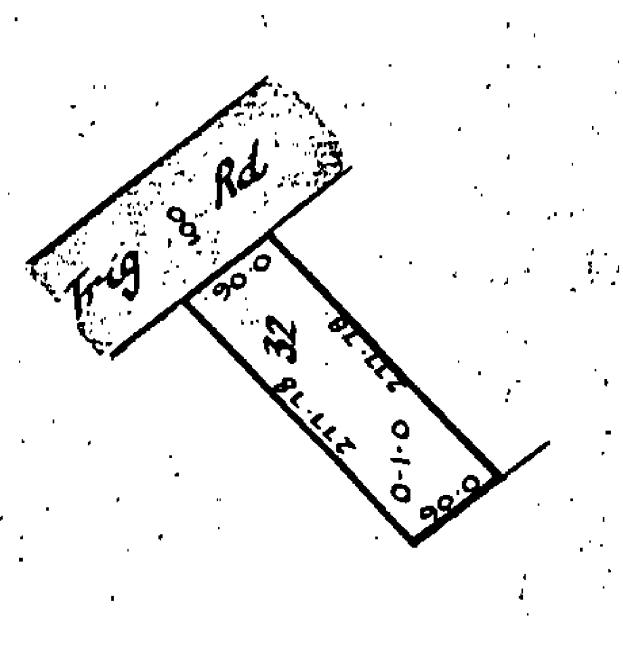
Fee Simple Estate

Area 1012 square metres more or less Legal Description Lot 32 Deposited Plan 41172

Registered Owners Francis John Mullan

Interests

Fencing Agreement in Transfer 680190 - 24.5.1962 9967574.3 Mortgage to ASB Bank Limited - 12.2.2015 at 5:10 pm Identifier NA2053/54





Search Copy



Identifier Land Registration District North Auckland **Date Issued**

110146 18 December 2003

Prior References

NA1096/247

Fee Simple **Estate**

Area 1120 square metres more or less Legal Description Lot 1 Deposited Plan 327126

Registered Owners

Bruce Stanley Coutts, Andrea Joy Covich Coutts and Bernard George Allen as to a 1/2 share Bruce Stanley Coutts, Andrea Joy Covich Coutts and Bernard George Allen as to a 1/2 share

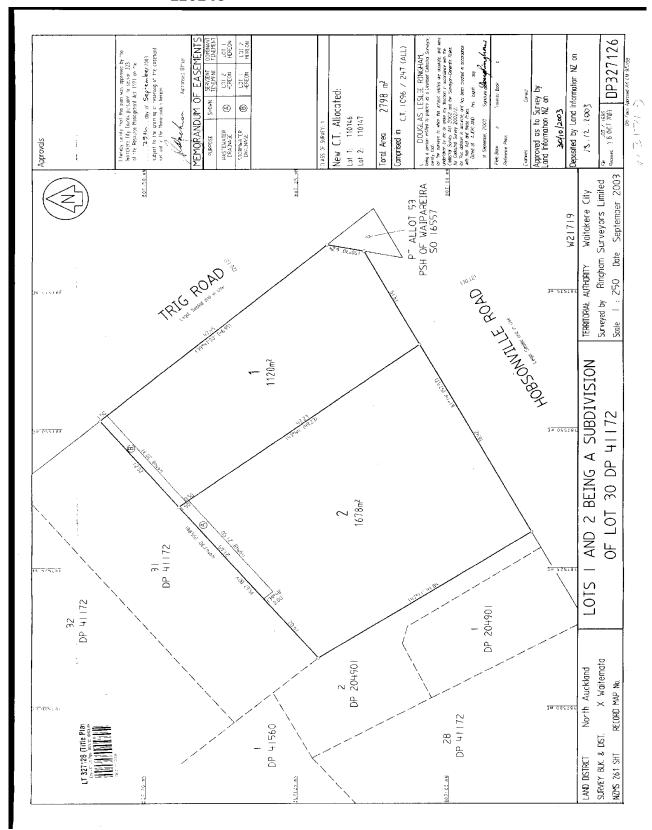
Interests

C428346.1 Certificate pursuant to Section 94C Transit New Zealand Act 1989 declaring that part of State Highway 18 known as Hobsonville Road, commencing at its junction with State Highway 16 and proceeding in an eastern direction to Upper Harbour Drive to be a limited access road - 5.11.1992 at 2.01 pm

Subject to a stormwater drainage right over part marked B on DP 327126 created by Easement Instrument 5845394.3 - 18.12.2003 at 9:34 am

The easements created by Easement Instrument 5845394.3 are subject to Section 243 (a) Resource Management Act 1991

9293393.2 Mortgage to Westpac New Zealand Limited - 31.1.2013 at 2:09 pm





RECORD OF TITLE UNDER LAND TRANSFER ACT 2017 GAZETTE NOTICE

Search Copy



Identifier 192542

Land Registration District
Date Registered

North Auckland
09 March 2005 09:00 am

Prior References

NA21C/1295

Type Fee Simple **Instrument** GN 6339011.4

Area 4.0469 hectares more or less **Legal Description** Lot 5 Deposited Plan 66045

Purpose State School

Registered Owners Her Majesty the Queen

Interests

Extract from New Zealand Gazette, 24/2/2005, No. 41, p. 1064

Land Acquired for State School— Trig Road, Hobsonville

Pursuant to section 20 of the Public Works Act 1981, and to a delegation from the Minister for Land Information, Stephen Robert Gilbert, Land Information New Zealand, declares that, agreements to that effect having been entered into, the land described in the Schedule to this notice is hereby acquired for a state school and vests in the Crown on the date of publication of this notice in the New Zealand Gazette.

North Auckland Land Registry—Waitakere City Schedule

Area ha

Description

4.0469 Lot 5, DP 66045, all Computer Freehold Register NA21C/1295.

Dated at Christchurch this 22nd day of November 2004. S. R. GILBERT, for the Minister for Land Information. (LINZ CPC/1999/3753) Title Diagram CT192542

Cpy - 01/01.Pgs - 001.22/03/05.08.75

Double 31/85/4/11

NOTICE NO: 1034



Search Copy



Identifier Land Registration District North Auckland **Date Issued**

199623 26 July 2005

Prior References

NA11A/60

Fee Simple **Estate**

Area 400 square metres more or less Legal Description Lot 1 Deposited Plan 348652

Registered Owners

Xixiu Ma

Interests

Appurtenant hereto is a right to convey stormwater & sanitary sewer and a maintenance and support easement created by Easement Instrument 6509588.4 - 26.7.2005 at 9:00 am

The easements created by Easement Instrument 6509588.4 are subject to Section 243 (a) Resource Management Act 1991

12029053.3 Mortgage to Bank of China (New Zealand) Limited - 26.2.2021 at 3:11 pm

Approvals Hereay Central Tay Thy Day Mas 275 Entral Case of the	NEW C'ST ALLOCATED LOT 1 - 199624 LOT 2 - 199624	CLASS OF SURVEYS. Total Area BSZm² Comprised in CT NA11A/60 Comprised in CT NA11A/60		2 Deposited by Land information NZ 5 on 26/7/2005 6 on 1755 7 on 26/7/2005
Total Ole Tota	%- 012226		. <u>™ 0'</u> CC70 <u>0</u>	AUTHORITY WAITAKERE CITY AUTHORITY WAITAKERE CITY FAIRP ANDREWS 3 PARTIMERS US 200 Date DECEMBER 200
310 015(48)	Shrift the single state of the	LOT 2 452m²	DP 135153	UBDIVISION
CADA TIMMOS BOH	TO7	18 16 16 16 16 18 18 18 18 18 18 18 18 18 18 18 18 18		LAN OF LOTS 1 & 2 OF LOT 12
17 348652 (Title Plan)				NORTH AUCKLAND
30 T36C N	9C77930		(8070CC nn	LAND DISTRICT



Search Copy



Identifier Land Registration District North Auckland **Date Issued**

199624

26 July 2005

Prior References

NA11A/60

Fee Simple **Estate**

Area 452 square metres more or less Legal Description Lot 2 Deposited Plan 348652

Registered Owners

Rav Singh Property Limited

Interests

Subject to a right to convey stormwater over part marked A, B, C and E, maintenance and support easement over part marked B & C and a right to convey sanitary sewer over part marked D on DP 348652 created by Easement Instrument 6509588.4 - 26.7.2005 at 9:00 am

The easements created by Easement Instrument 6509588.4 are subject to Section 243 (a) Resource Management Act 1991

12491933.3 Mortgage to Bank of New Zealand - 1.7.2022 at 3:45 pm

Approvals Hereay Central Tay Thy Day Mas 275 Entral Case of the	NEW C'ST ALLOCATED LOT 1 - 199624 LOT 2 - 199624	CLASS OF SURVEYS. Total Area BSZm² Comprised in CT NA11A/60 Comprised in CT NA11A/60		2 Deposited by Land information NZ 5 on 26/7/2005 6 on 1755 7 on 26/7/2005
Total Ole Tota	%- 012226		. <u>™ 0'</u> CC70 <u>0</u>	AUTHORITY WAITAKERE CITY AUTHORITY WAITAKERE CITY FAIRP ANDREWS 3 PARTIMERS US 200 Date DECEMBER 200
310 015(48)	Shrift the single state of the	LOT 2 452m²	DP 135153	UBDIVISION
CADA TIMMOS BOH	TO7	18 16 16 16 16 18 18 18 18 18 18 18 18 18 18 18 18 18		LAN OF LOTS 1 & 2 OF LOT 12
17 348652 (Title Plan)				NORTH AUCKLAND
30 T36C N	9C77930		(8070CC nn	LAND DISTRICT



Search Copy



Identifier Land Registration District North Auckland **Date Issued**

287255

01 May 2006

Prior References

GN 6844619.1

Fee Simple **Estate**

Area 2358 square metres more or less **Legal Description** Section 1 Survey Office Plan 364200

Registered Owners

Watercare Services Limited

Interests

Subject to Part IVA Conservation Act 1987

Subject to Section 11 Crown Minerals Act 1991

8447500.1 Compensation Certificate pursuant to Section 19 Public Works Act 1981 - 22.3.2010 at 12:08 pm

8934563.1 Notice pursuant to Section 91 Government Roading Powers Act 1989 - 6.12.2011 at 7:00 am

Subject to a right (in gross) to convey electricity over part marked A on DP 432994 in favour of Vector Limited created by Easement Instrument 9345003.1 - 30.4.2013 at 7:57 am

Subject to a right (in gross) to convey telecommunications and computer media over part marked A on SO 364200 and part marked A on DP 438695 in favour of Her Majesty the Queen created by Easement Instrument 10504407.2 - 19.7.2016 at 7:00 am

10504407.3 Partial discharge of Compensation Certificate 8447500.1 - 19.7.2016 at 7:00 am

Approvals Schedule of Areas Land Resulted for Use in Connection with a Materiary Shown Description of Reference Area Sec 1 PA Allot 33 Prod 10554 23256m² Land to be Acquired for Road Sec 2 Pt. Allot 35 Prox 10644 NOW?		CLASS OF SURVEY Total Area Comprised in 1, Sheen James Green, beng a person emitted to practise as a Leanered character survey. Comprised in 11 he surveys to which the character survey compared to the surveys to which the character survey compared to the surveys to which the character survey character is considered to the surveys to which the character is considered to the surveys to which the character is considered to the surveys to the surveys character in accordance with that the surveys to the surveys character in accordance with that the surveys the surveys character in accordance with that the surveys and the surveys character in accordance with that the surveys that the surveys character is a survey by Land Information NZ on The surveys at JAN 1006. The surveys of the surveys that the surveys of the surveys at JAN 1006. Surveys and the surveys of the survey of the surveys of the survey of the surveys of the survey of the surveys of the s
		LEGALISATION PLAN EL Surveyed by CKL Surveys Ltd H3167 Scale 1:300 Date November 2005
	15723 (86.35)	LEG LEGISTON OF THE PROPERTY O
	31 56 31 56 31 56 32 SS 32 SS 33 SS 34 SS 35 SS 36 SS 37 SS 38	SECTIONS 1 - 2 AND EASEMENTS TO BE ACQUIRED
SO 364200 (Title Plan) Special Section (Title Plan)	Pt - 10T 8 D>66045	PP B DP 66045 20125-TN DISTRICT North Auckland



Search Copy



Identifier Land Registration District North Auckland **Date Issued**

376596 18 November 2011

Prior References

110147

Fee Simple **Estate**

506 square metres more or less Area Legal Description Lot 1 Deposited Plan 394135

Registered Owners Xingyu Pan and Xiao Yan

Fee Simple - 1/4 share **Estate**

108 square metres more or less Area Legal Description Lot 5 Deposited Plan 394135

Registered Owners Xingyu Pan and Xiao Yan

Interests

C428346.1 Certificate pursuant to Section 94C Transit New Zealand Act 1989 declaring that part of State Highway 18 known as Hobsonville Road, commencing at its junction with State Highway 16 and proceeding in an eastern direction to Upper Harbour Drive to be a limited access road - 5.11.1992 at 2.01 pm

Appurtenant hereto is a stormwater drainage right created by Easement Instrument 5845394.3 - 18.12.2003 at 9:34 am

The easements created by Easement Instrument 5845394.3 are subject to Section 243 (a) Resource Management Act 1991

8887148.1 Consent Notice pursuant to Section 221 Resource Management Act 1991 - 18.11.2011 at 4:46 pm (affects Lot 1 DP 394135)

Subject to Section 241(2) Resource Management Act 1991 (affects DP 394135)

Subject to a right to convey electricity, gas, telecommunications, water and computer media over part Lot 1 DP 394135 marked A and G on DP 394135 created by Easement Instrument 8887148.5 - 18.11.2011 at 4:46 pm

Some of the easements created by Easement Instrument 8887148.5 are subject to Section 243 (a) Resource Management Act 1991 (see DP 394135)

9615010.3 Mortgage to Bank of New Zealand - 18.2.2014 at 10:45 am

