
Appendix 3: Part A, Graphic Supplement

Auckland Regional Landfill Proposed Facility



Part A Appendix 3: Graphic Supplement May 2019

Table of Contents



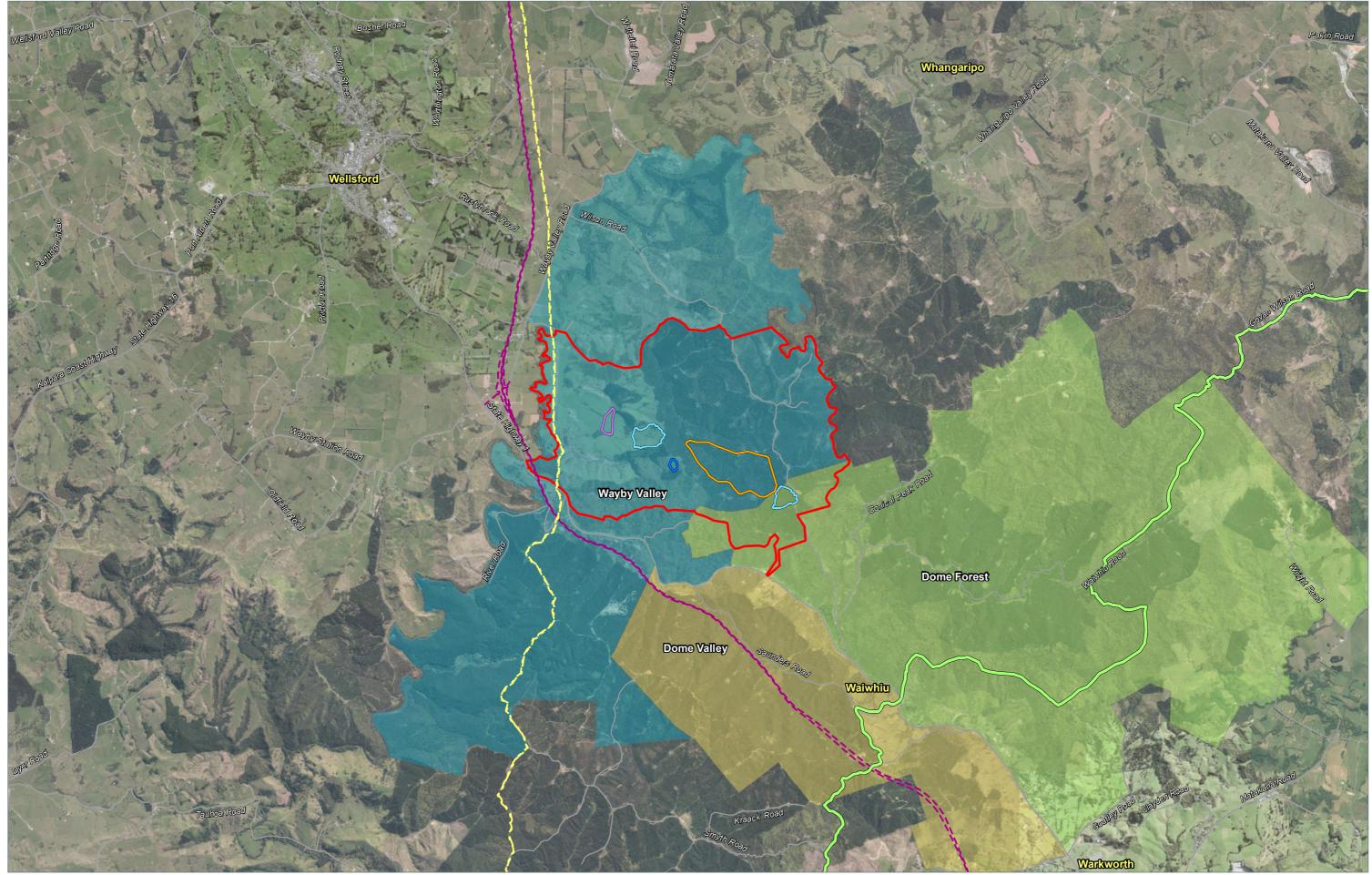
FIGURES

FIGURE 1:	Site Context
FIGURE 2:	Project Area
FIGURE 3:	Elevation Map
FIGURE 4:	Land Cover
FIGURE 5:	Overland Flow Paths
FIGURE 6:	AUP Zones
FIGURE 7:	Outstanding Natural Features and Landscapes
FIGURE 8:	Significant Ecological Areas
FIGURE 9:	Visibility Analysis of the Proposed Fill Valley
FIGURE 10:	Visibility Analysis of the Proposed Stockpile Areas
FIGURE 11:	Visibility Analysis of the Proposed Road
FIGURE 12:	Visibility Analysis of the Fill Valley Buildings
FIGURE 13:	Visibility Analysis of the Bin Exchange Area Building
FIGURE 14:	Mitigation Plan 1/2
FIGURE 15:	Mitigation Plan 2/2
FIGURE 16:	Location of Site Context Photographs
FIGURE 17:	Site Context Photographs 1 & 2 (Wellsford Convent
FIGURE 18:	Site Context Photographs 3 & 4 (Memorial Park + D
FIGURE 19:	Site Context Photographs 5 & 6 (Port Albert Road +
FIGURE 20:	Site Context Photographs 7 & 8 (Hoteo North Ceme
FIGURE 21:	Site Context Photographs 9 & 10 (Wayby Station Ro
FIGURE 22:	Site Context Photographs 11 & 12 (Wayby Valley Ro
FIGURE 23:	Site Context Photographs 13 & 14 (Kraack Road + D
FIGURE 24:	Site Context Photographs 15 (Govan Wilson Road)

Aerial Oblique Photograph 1 FIGURE 25: Aerial Oblique Photograph 2 FIGURE 26: Aerial Oblique Photograph 3 FIGURE 27: Aerial Oblique Photograph 4 FIGURE 28: Aerial Oblique Photograph 5 FIGURE 29:

Buildings

Convention Centre + Mobil Service Station) Park + Davies Road) Road + Prictor Road) rth Cemetery + Wayby Station Road VP1) tation Road VP2 + State Highway VP1) Valley Road + State Highway VP2) Road + Dome Summit)





This plan has been prepared by Boffa Miskell Limited on the specific instructions of our Client. It is solely for our Clients use in accordance with the agreed scope of work. Any use or reliance by a third party is at that partys own risk. Where information has been supplied by the Client or obtained from other external sources, it has been assumed that it is accurate. No liability or responsibility is accepted by Boffa Miskell Limited for any errors or omissions to the extent that they arise from inaccurate information provided by the Client or any external source.



Data Sources: LINZ Aerials, Tonkin + Taylor, BML, Stats NZ Meshblocks

2 km

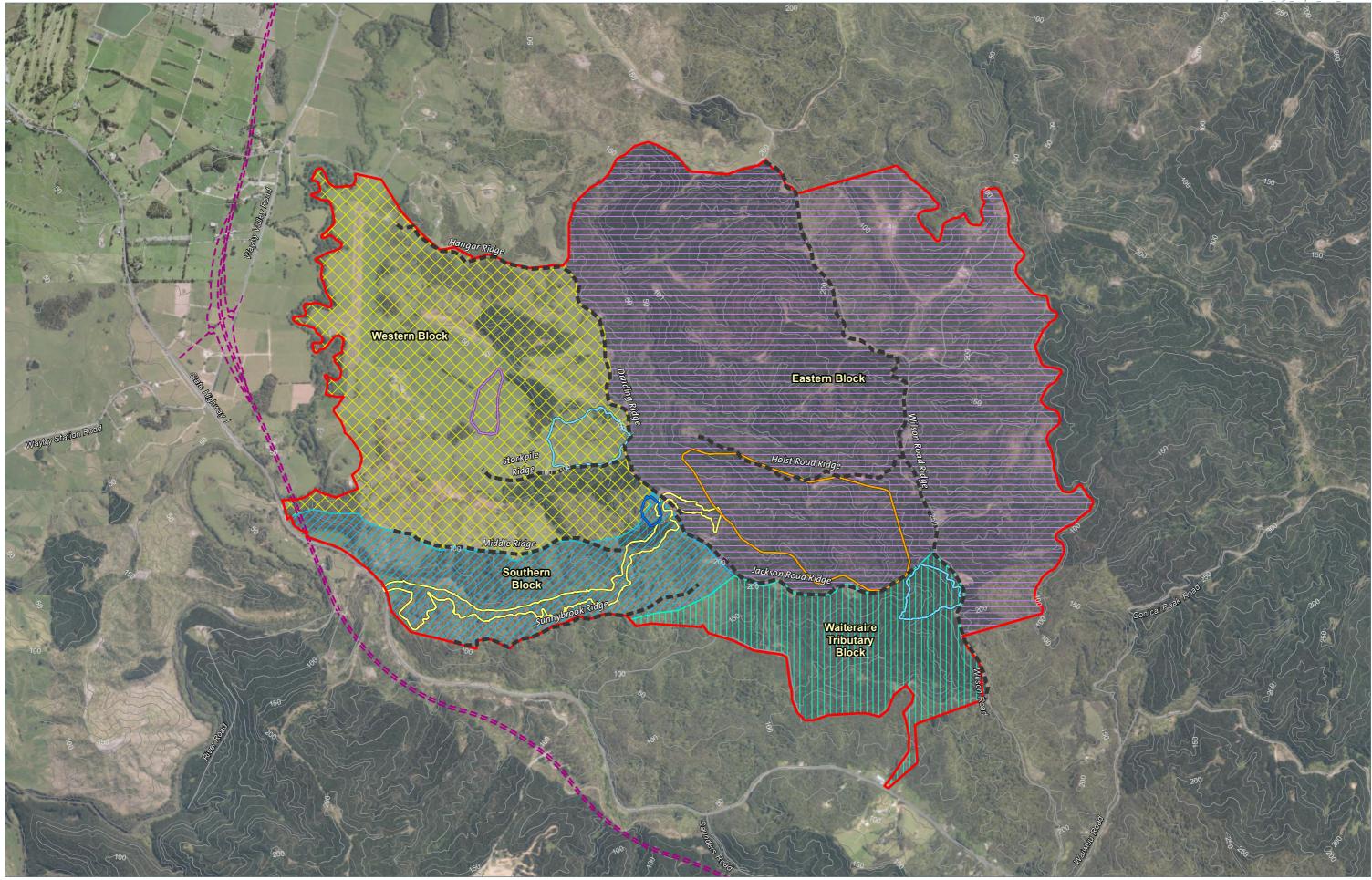
Projection: NZGD 2000 New Zealand Transverse Mercator

- Te Araroa Trail WMNZ Landholding Proposed Fill Valley Stockpile Areas Topsoil Stockpile
- Clay Borrow Pit Pipeline Designation Dome Forest Dome Valley Wayby Valley

 Warkworth to Wellsford Indicative Alignment

A18038 AUCKLAND REGIONAL LANDFILL

Figure 1: Site Context





This plan has been prepared by Boffa Miskell Limited on the specific instructions of our Client. It is solely for our Clients use in accordance with the agreed scope of work. Any use or reliance by a third party is at that partys own risk. Where information has been supplied by the Client or obtained from other external sources, it has been assumed that it is accurate. No liability or responsibility is accepted by Boffa Miskell Limited for any errors or omissions to the extent that they arise from inaccurate information provided by the Client or any external source. any external source.



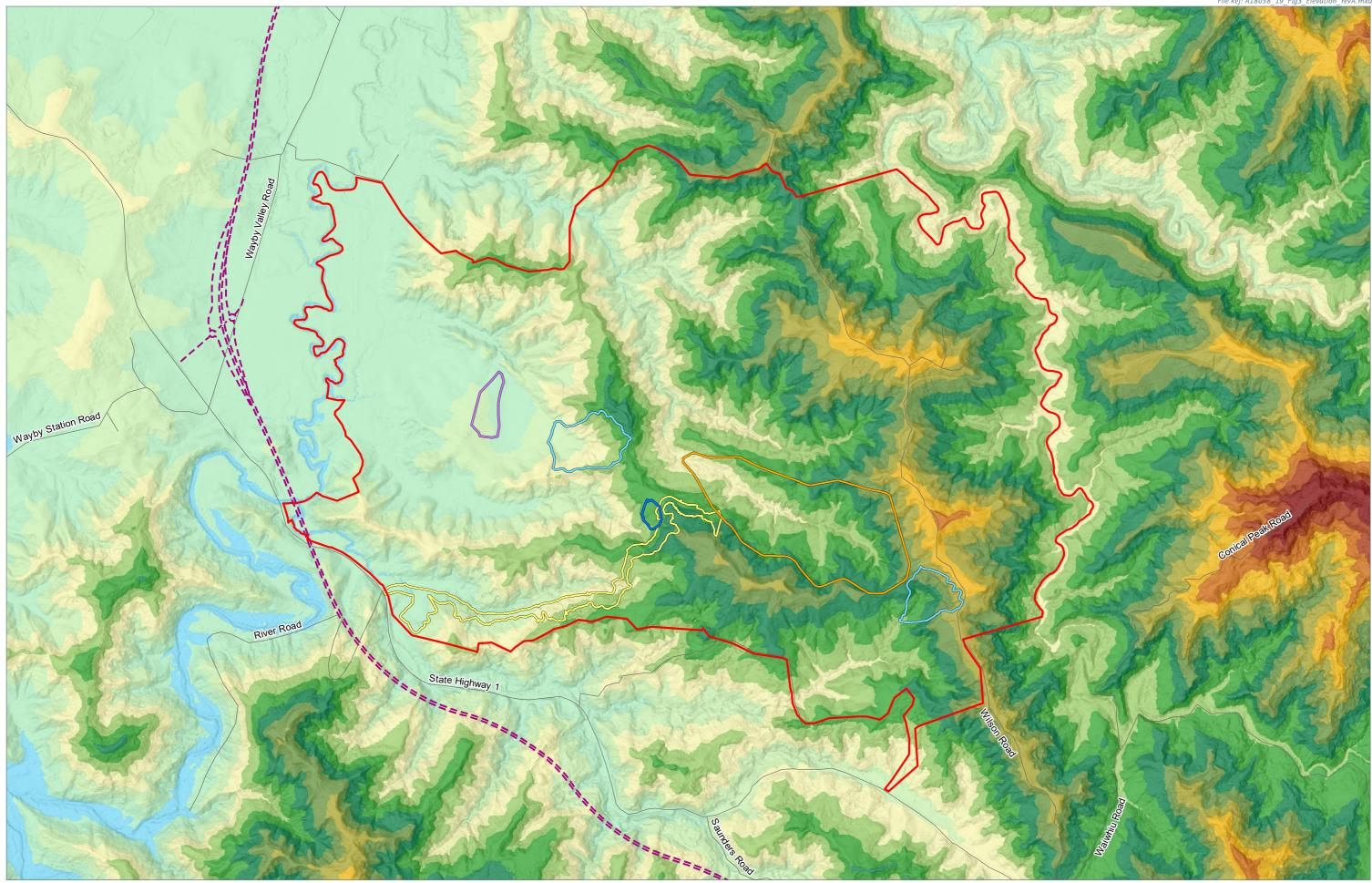
Data Sources: Auckland Council (Contours), LINZ Aerial, Tonkin + Taylor, BML

Projection: NZGD 2000 New Zealand Transverse Mercator

- WMNZ Landholding 🖑 🔲 Proposed Fill Valley Stockpile Areas Topsoil Stockpile Clay Borrow Pit
- Proposed Road Extent Contours 20m Interval
- Ridge Lines
- Indicative Alignment
- Site Areas Eastern Block
- 🔀 Western Block
- -- Warkworth to Wellsford Zouthern Block
 - Waiteraire Tributary Block

A18038 AUCKLAND REGIONAL LANDFILL

Figure 2: Project Area



WMNZ Landholding

Proposed Fill Valley

Stockpile Areas

Proposed Road Extent

Topsoil Stockpile

ee ee Clay Borrow Pit

Elevation (In Metres)

16

-- Warkworth to Wellsford Indicative Alignment

25 50 75 | 125 150 175 | 225 250 275 100 200

300 338

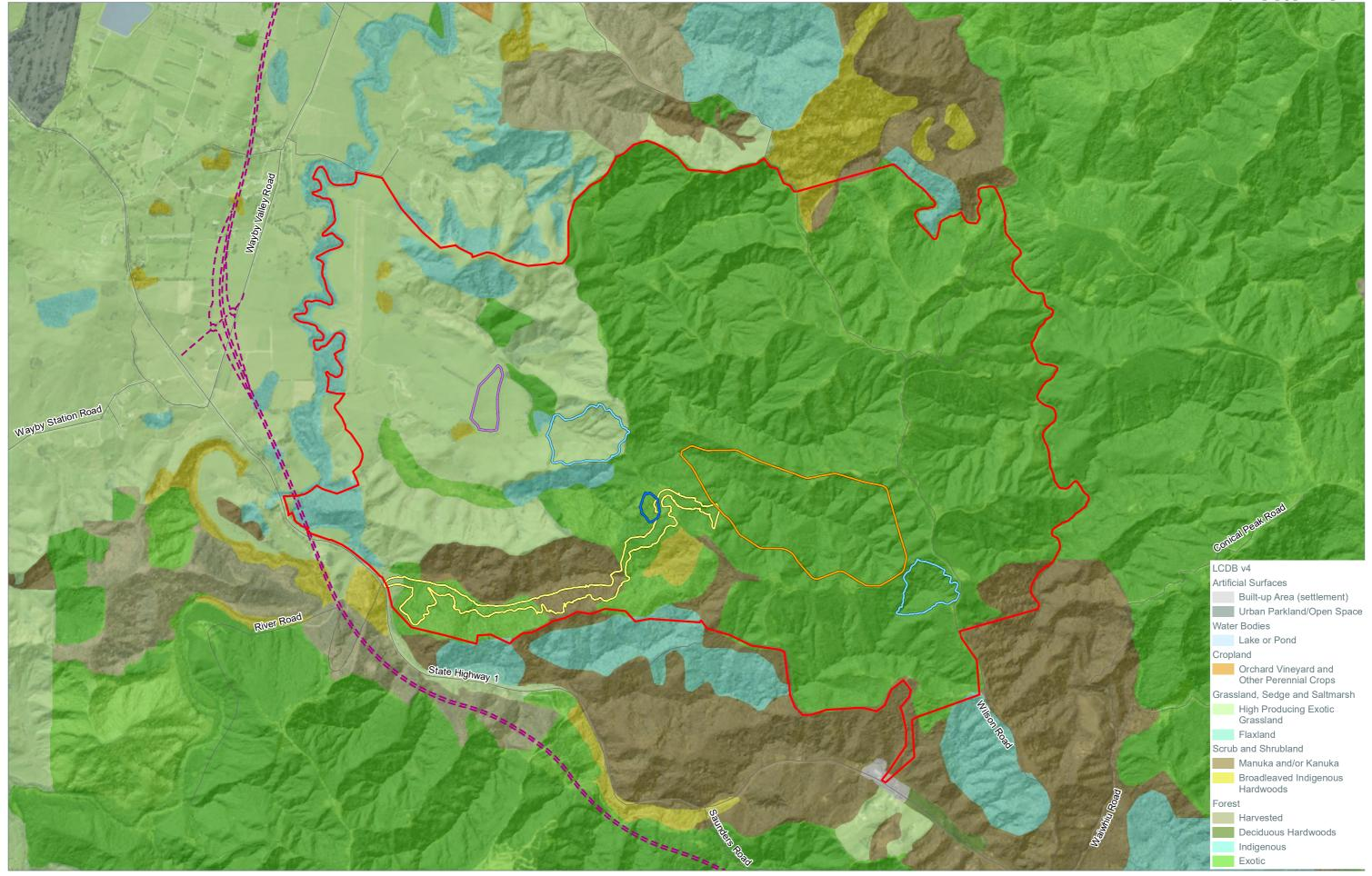


This plan has been prepared by Boffa Miskell Limited on the specific instructions of our Client. It is solely for our Clients use in accordance with the agreed scope of work. Any use or reliance by a third party is at that partys own risk. Where information has been supplied by the Client or obtained from other external sources, it has been assumed that it is accurate. No liability or responsibility is accepted by Boffa Miskell Limited for any errors or omissions to the extent that they arise from inaccurate information provided by the Client or any external source.



A18038 AUCKLAND REGIONAL LANDFILL

Figure 3: Elevation Map





This plan has been prepared by Boffa Miskell Limited on the specific instructions of our Client. It is solely for our Clients use in accordance with the agreed scope of work. Any use or reliance by a third party is at that partys own risk. Where information has been supplied by the Client or obtained from other external sources, it has been assumed that it is accurate. No liability or responsibility is accepted by Boffa Miskell Limited for any errors or omissions to the extent that they arise from inaccurate information provided by the Client or any external source. any external source.



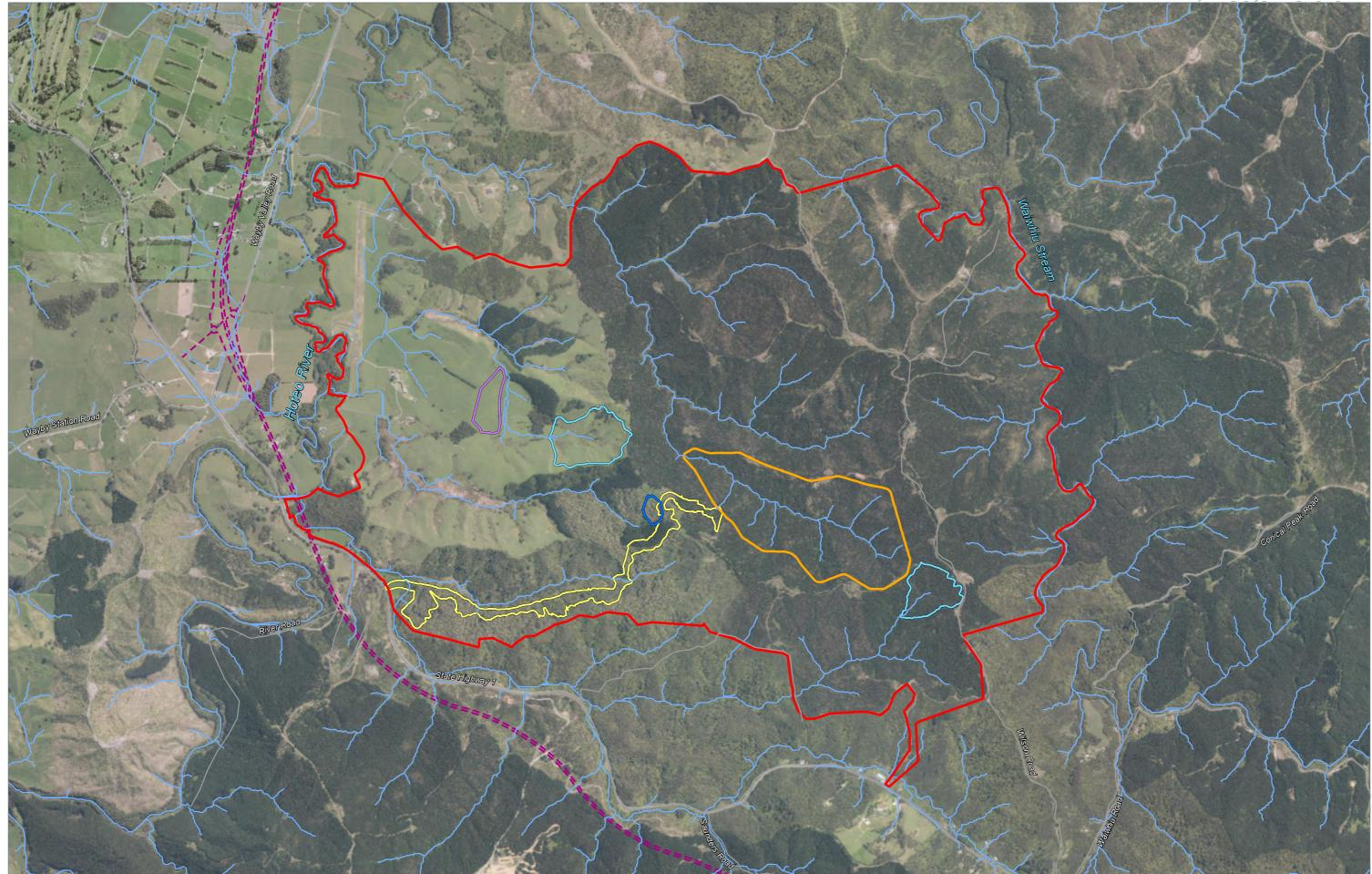
Data Sources: LRIS (LCDB4), LINZ Aerial, Tonkin + Taylor, BML

Projection: NZGD 2000 New Zealand Transverse Mercator

- WMNZ Landholding 📱 🔲 Proposed Fill Valley Stockpile Areas Topsoil Stockpile Proposed Road Extent
- Clay Borrow Pit -- Warkworth to Wellsford Indicative Alignment

A18038 AUCKLAND REGIONAL LANDFILL

Figure 4: Land Cover





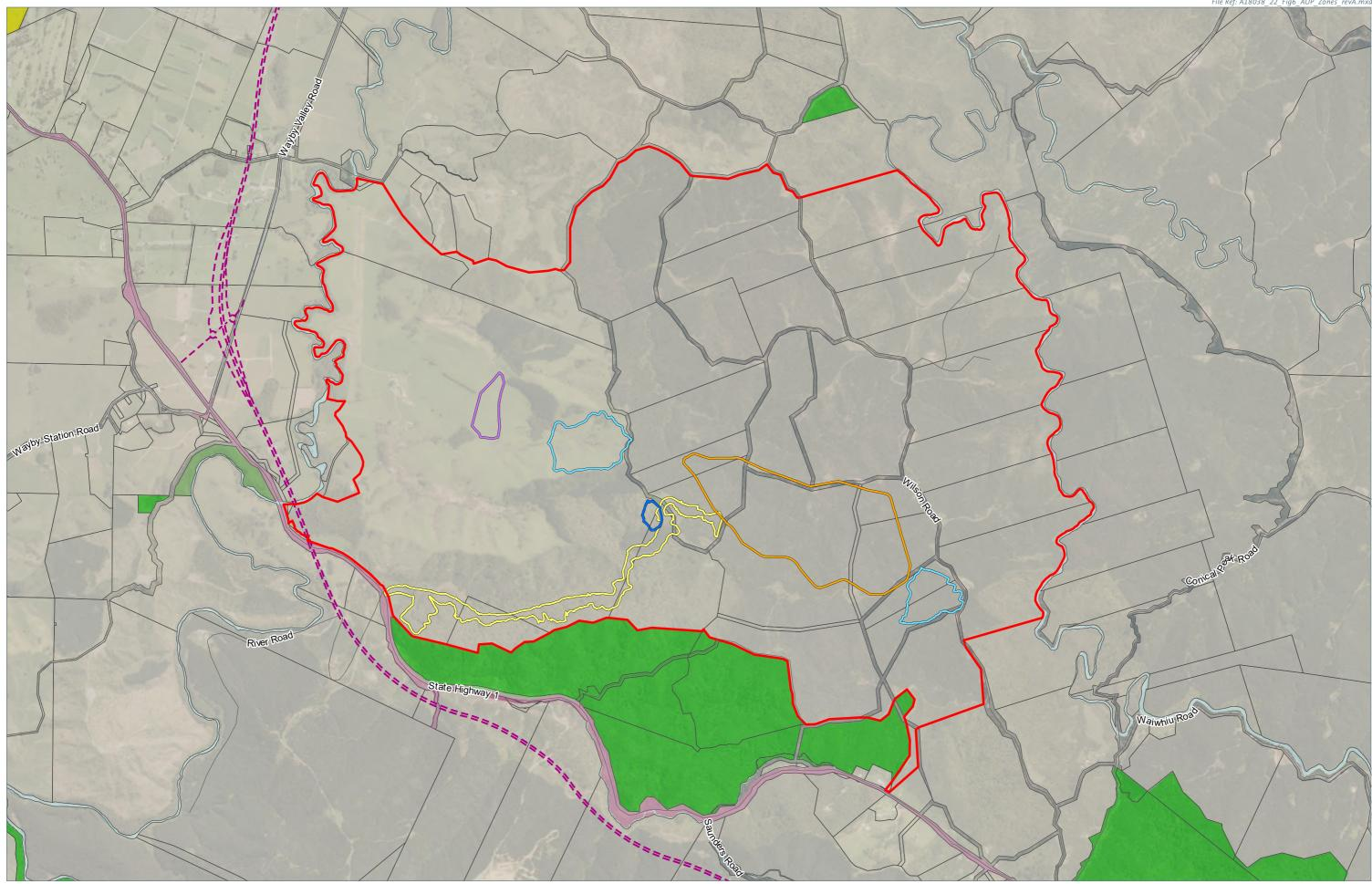
This plan has been prepared by Boffa Miskell Limited on the specific instructions of our Client. It is solely for our Clients use in accordance with the agreed scope of work. Any use or reliance by a third party is at that partys own risk. Where information has been supplied by the Client or obtained from other external sources, it has been assumed that it is accurate. No liability or responsibility is accepted by Boffa Miskell Limited for any errors or omissions to the extent that they arise from inaccurate information provided by the Client or any external source.



Data Sources: Auckland Council (Overland Flow Paths), LINZ Aerial, Tonkin + Taylor, BML Projection: NZGD 2000 New Zealand Transverse Mercator WMNZ Landholding Proposed Fill Valley Stockpile Areas Topsoil Stockpile Proposed Road Extent

 Overland Flow Paths (3 ha and above)
Clay Borrow Pit
Warkworth to Wellsford Indicative Alignment

A18038 AUCKLAND REGIONAL LANDFILL Figure 5: Overland Flow Paths





This plan has been prepared by Boffa Miskell Limited on the specific instructions of our Client. It is solely for our Clients use in accordance with the agreed scope of work. Any use or reliance by a third party is at that partys own risk. Where information has been supplied by the Client or obtained from other external sources, it has been assumed that it is accurate. No liability or responsibility is accepted by Boffa Miskell Limited for any errors or omissions to the extent that they arise from inaccurate information provided by the Client or any external source. any external source.

0.25 0.5 km 1:20,000 @ A3

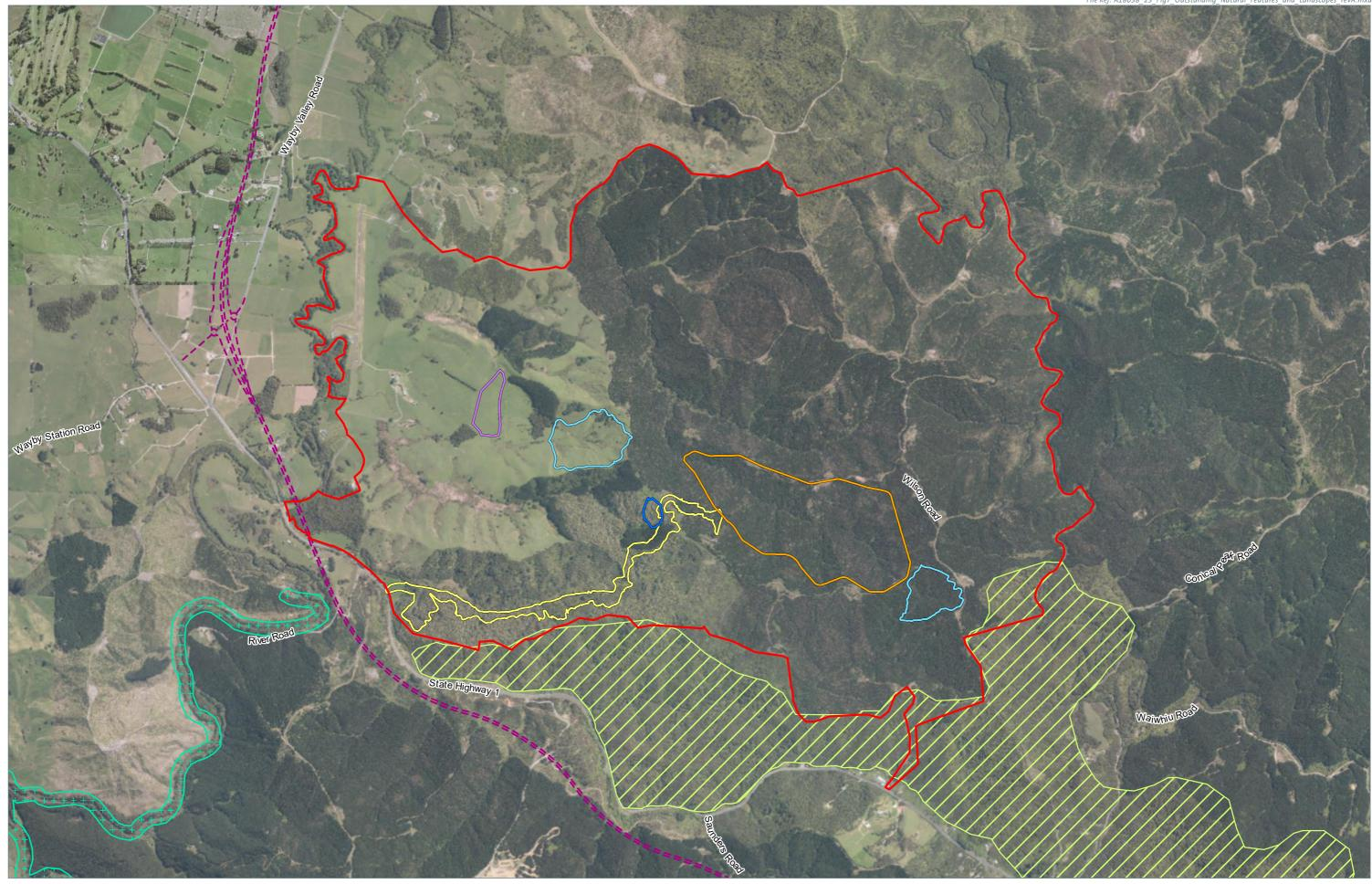
Data Sources: Auckland Council (Overland Flow Paths), LINZ Aerial, Tonkin + Taylor, BML Projection: NZGD 2000 New Zealand Transverse Mercator

- WMNZ Landholding 🖁 🦲 Proposed Fill Valley Stockpile Areas Topsoil Stockpile Proposed Road Extent
- Clay Borrow Pit -- Warkworth to Wellsford Indicative Alignment Unitary Plan Zoning Conservation
- Informal Recreation Rural Production Future Urban Strategic Transport Corridor



A18038 AUCKLAND REGIONAL LANDFILL

Figure 6: AUP Zones





This plan has been prepared by Boffa Miskell Limited on the specific instructions of our Client. It is solely for our Clients use in accordance with the agreed scope of work. Any use or reliance by a third party is at that partys own risk. Where information has been supplied by the Client or obtained from other external sources, it has been assumed that it is accurate. No liability or responsibility is accepted by Boffa Miskell Limited for any errors or omissions to the extent that they arise from inaccurate information provided by the Client or any external source.



Data Sources: Auckland Council (AUP Overlays), LINZ Aerial, Tonkin + Taylor, BML Projection: NZGD 2000 New Zealand Transverse Mercator WMNZ Landholding Proposed Fill Valley Stockpile Areas Topsoil Stockpile Proposed Road Extent

 Clay Borrow Pit
Warkworth to Wellsford Indicative Alignment
Outstanding Natural Landscape
Outstanding Natural Features



A18038 AUCKLAND REGIONAL LANDFILL Figure 7: Outstanding Natural Features and Landscapes