

- 1. Wellsford Convention Centre
- 2. Mobel Service Station
- 3. Memorial Park

Wellsford Valley

- 4. Port Albert Road
- Davies Road 5.
- 6. Prictor Road
- Hoteo North Cemetery 7.
- 8. Wayby Station Road
- 9. Wayby Station Road
- 10. State Highway 1
- Wayby Valley Road 11.
- 12. State Highway 1
- 13. Kraack Road 14.
- Dome Summit
- 15. Govan Wilson Road



This plan has been prepared by Boffa Miskell Limited on the specific instructions of our Client. It is solely for our Clients use in accordance with the agreed scope of work. Any use or reliance by a third party is at that partys own risk. Where information has been supplied by the Client or obtained from other external sources, it has been assumed that it is accurate. No liability or responsibility is accepted by Boffa Miskell Limited for any errors or omissions to the extent that they arise from inaccurate information provided by the Client or any external source. any external source.

1:50,000 @ A3 Data Sources: LINZ Aerials, Tonkin + Taylor, BML

Projection: NZGD 2000 New Zealand Transverse Mercator

2 km

- WMNZ Landholding Droposed Road Extent Clay Borrow Pit Stockpile Areas Topsoil Stockpile
- Proposed Fill Valley Te Araroa Trail -- Warkworth to Wellsford - Site Context Photos Indicative Alignment
- Aerial Oblique Photos

Waiwhiu

Whangaripo



A18038 AUCKLAND REGIONAL LANDFILL Figure 16: Location of Site Context Photographs

Date: 14 May 2019 | Revision: A Plan prepared by Boffa Miskell Limited Project Manager: Tom Lines | Drawn: SGa | Checked: TLi







NZTM Easting : 1736 939 mE NZTM Northing : 5 982 573 mN Elevation/Eye Height: 86m / 1.6m Date of Photography : 3:18pm 27/08/2018 NZST

PHOTO 1

PHOTO 2

NZTM Easting : 1736 855 mE NZTM Northing : 5 982 317 mN Elevation/Eye Height: 75m / 1.6m Date of Photography: 3:23 27/08/2018 NZST

File Ref: A18038_GraphicSupplement_A3L_CC2018.indd

AUCKLAND REGIONAL LANDFILL PROPOSED FACILITY Site Context Photographs 1 & 2 | Date: May 2019 | Revision: 2 Plan prepared by Boffa Miskell Limited

Project Manager: tom.lines@boffamiskell.co.nz | Drawn: JMa | Checked: TLi

FIGURE 17







🚊 РНОТО З NZTM Easting : 1736734 mE NZTM Northing : 5 981 890 mN Elevation/Eye Height: 82m / 1.6m Date of Photography: 3:30 27/08/2018 NZST PHOTO 4

NZTM Easting : 1735 513 mE NZTM Northing : 5 981 704 mN Elevation/Eye Height: 90m / 1.6m Date of Photography : 3:43pm 27/08/2018 NZST

AUCKLAND REGIONAL LANDFILL PROPOSED FACILITY Site Context Photographs 3 & 4 | Date: May 2019 | Revision: 2 Plan prepared by Boffa Miskell Limited Project Manager: tom.lines@boffamiskell.co.nz | Drawn: JMa | Checked: TLi

FIGURE







PHOTO 5

NZTM Easting : 1736 669 mE : 5 981 580 mN NZTM Northing Elevation/Eye Height : 96m / 1.6m Date of Photography: 3:38pm 27/08/2018 NZST

PHOTO 6

NZTM Easting : 1736 467 mE NZTM Northing : 5 980 410 mN Elevation/Eye Height: 63m / 1.6m Date of Photography: 4:04pm 12/07/2018 NZST

AUCKLAND REGIONAL LANDFILL PROPOSED FACILITY Site Context Photographs 5 & 6 | Date: May 2019 | Revision: 2 Plan prepared by Boffa Miskell Limited Project Manager: tom.lines@boffamiskell.co.nz | Drawn: JMa | Checked: TLi

FIGURE







PHOTO 7

NZTM Easting : 1734 221 mE NZTM Northing :5 978 868 mN Elevation/Eye Height: 98m / 1.6m Date of Photography : 3:50 12/07/2018 NZST

PHOTO 8

: 1734 587 mE NZTM Easting NZTM Northing : 5 978 826 mN Elevation/Eye Height: 72m / 1.6m Date of Photography: 3:51pm 27/08/2018 NZST

AUCKLAND REGIONAL LANDFILL PROPOSED FACILITY Site Context Photographs 7 & 8 | Date: May 2019 | Revision: 2 Plan prepared by Boffa Miskell Limited Project Manager: tom.lines@boffamiskell.co.nz | Drawn: JMa | Checked: TLi

FIGURE







PHOTO 9

: 1735703 mE NZTM Easting NZTM Northing : 5 978 234 mN Elevation/Eye Height: 44m / 1.6m Date of Photography : 3:58 12/07/2018 NZST

PHOTO 10

NZTM Easting : 1738 519 mE NZTM Northing : 5 978 804 mN Elevation/Eye Height: 44m / 1.6m Date of Photography: 4:12 12/07/2018 NZST



AUCKLAND REGIONAL LANDFILL PROPOSED FACILITY Site Context Photographs 9 & 10 | Date: May 2019 | Revision: 2 Plan prepared by Boffa Miskell Limited Project Manager: tom.lines@boffamiskell.co.nz | Drawn: JMa | Checked: TLi

FIGURE 21







PHOTO 11

NZTM Easting : 1 738 934 mE NZTM Northing : 5 978 830 mN Elevation/Eye Height: 29.7m / 1.6m Date of Photography : 2:22pm 27/08/2018 NZST

PHOTO 12

NZTM Easting : 1739 822 mE NZTM Northing : 5 977 348 mN Elevation/Eye Height: 36m / 1.6m Date of Photography: 2:48 12/07/2018 NZST

AUCKLAND REGIONAL LANDFILL PROPOSED FACILITY Site Context Photographs 11 & 12 | Date: May 2019 | Revision: 2 Plan prepared by Boffa Miskell Limited Project Manager: tom.lines@boffamiskell.co.nz | Drawn: JMa | Checked: TLi

FIGURE








PHOTO 13

NZTM Easting : 1 744 179 mE NZTM Northing : 5 973 887 mN Elevation/Eye Height: 272m / 1.6m Date of Photography : 4:36 12/07/2018 NZST

PHOTO 14

NZTM Easting : 1745 643 mE NZTM Northing : 5 975 010 mN Elevation/Eye Height: 330m / 1.6m Date of Photography: 1:13pm 27/08/2018 NZST

Project Manager: tom.lines@boffamiskell.co.nz | Drawn: JMa | Checked: TLi

AUCKLAND REGIONAL LANDFILL PROPOSED FACILITY Site Context Photographs 13 & 14 | Date: May 2019 | Revision: 2 Plan prepared by Boffa Miskell Limited

FIGURE






PHOTO 15

NZTM Easting : 1 749 126 mE NZTM Northing : 5 980 162 mN Elevation/Eye Height: 345m / 1.6m Date of Photography : 2:15 27/08/2018 NZST Note: Project not visible in View

AUCKLAND REGIONAL LANDFILL PROPOSED FACILITY Site Context Photograph 15 | Date: May 2019 | Revision: 1 Plan prepared by Boffa Miskell Limited

Project Manager: tom.lines@boffamiskell.co.nz | Drawn: JMa | Checked: TLi

FIGURE





These images have been prepared by Boffa Miskell Limited on the specific instructions of our Client. It is solely for our Client's use in accordance with the agreed scope of work. Any use or reliance by a third party is at that party's own risk. Where information has been supplied by the Client or obtained from other external sources, it has been assumed that it is accurate. No liability or responsibility is accepted by Boffa Miskell Limited for any errors or omissions to the extent that they arise from inaccurate
omissions to the extent that they arise from inaccurate information provided by the Client or any external source.

	NZTM Easting	:	1 743 124 mE
	NZTM Northing	:	5 980 595 mN
	Elevation/Eye Height	:	483m / 1.6m
	Date of Photography	:	11:16am 27/08/2018 N
-			

	Horizontal Field of View	: 40°
	Vertical Field of View	: 25°
	Projection	: NA
NZST	Optimum viewing distance @ A3	: 50 cm

Data sources: Photography - BML/ Contours ACC Rural 1m/ 5m 2008; 3D/ CAD Data - Tonkin & Taylor

AUCKLAND REGIONAL LANDFILL PROPOSED FACILITY Aerial Oblique Photograph 1 | Date: May 2019 | Revision: 1

Plan prepared by Boffa Miskell Limited Project Manager: tom.lines@boffamiskell.co.nz | Drawn: JMa | Checked: TLi FIGURE





2	NZTM Easting	:	1 738 315 mE
L L	NZTM Northing	:	5 978 640 mN
ה ד	Elevation/Eye Height	:	593m / 1.6m
	Date of Photography	:	11:21am 27/08/2018 NZST
>		_	

Horizontal Field of View	: 40°
Vertical Field of View	:25°
Projection	: NA
Optimum viewing distance @ A3	: 50 ci

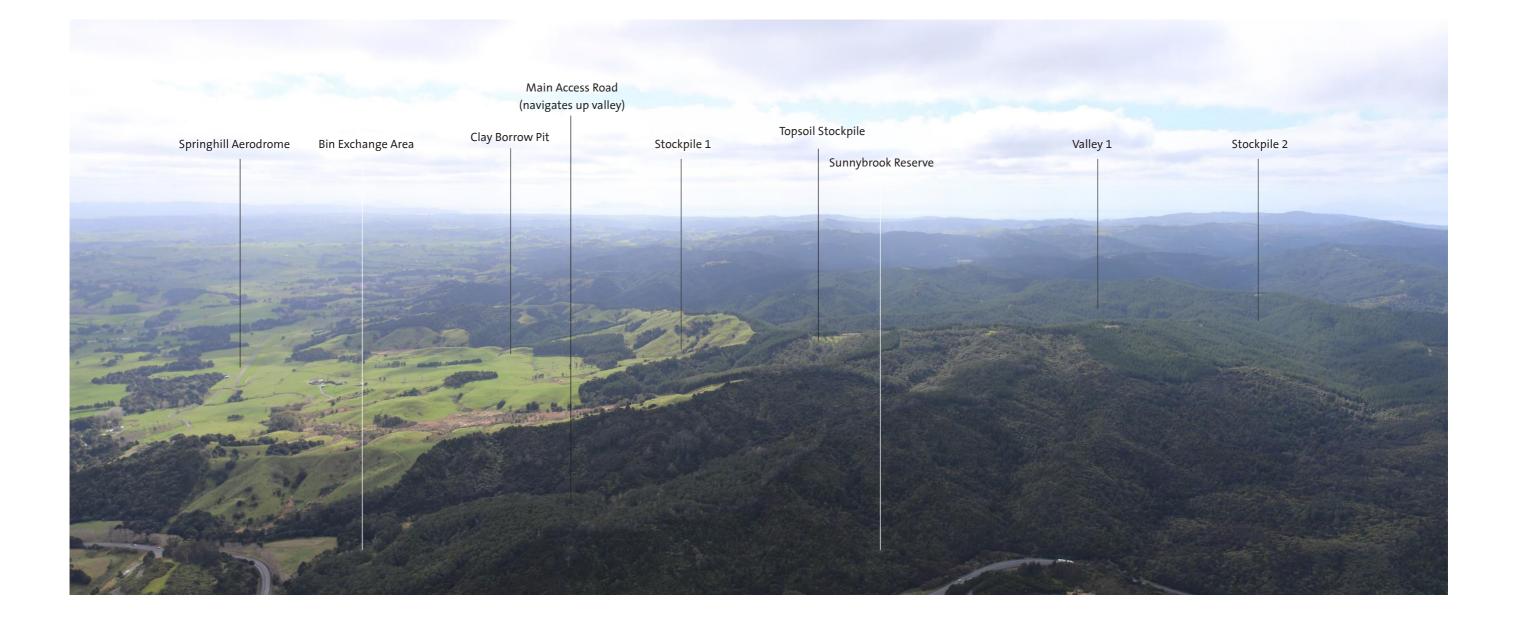
Vertical Field of View	: 25°	
Projection	: NA	
Optimum viewing distance @ A3	: 50 cm	

Data sources: Photography - BML/ Contours ACC Rural 1m/ 5m 2008; 3D/ CAD Data - Tonkin & Taylor



AUCKLAND REGIONAL LANDFILL PROPOSED FACILITY Aerial Oblique Photograph 2 | Date: May 2019 | Revision: 1

Plan prepared by Boffa Miskell Limited Project Manager: tom.lines@boffamiskell.co.nz | Drawn: JMa | Checked: TLi FIGURE





NZTM Easting : 1739982mE NZTM Northing : 5 976 055 mN Elevation/Eye Height: 618m / 1.6m Date of Photography: 11:31am 27/08/2018 NZST

Data - Tonkin & Taylor

Horizontal Field of View Projection

Vertical Field of View :25° : NA Optimum viewing distance @ A3 : 30 cm Data sources: Photography - BML/ Contours ACC Rural 1m/ 5m 2008; 3D/ CAD

: 90°

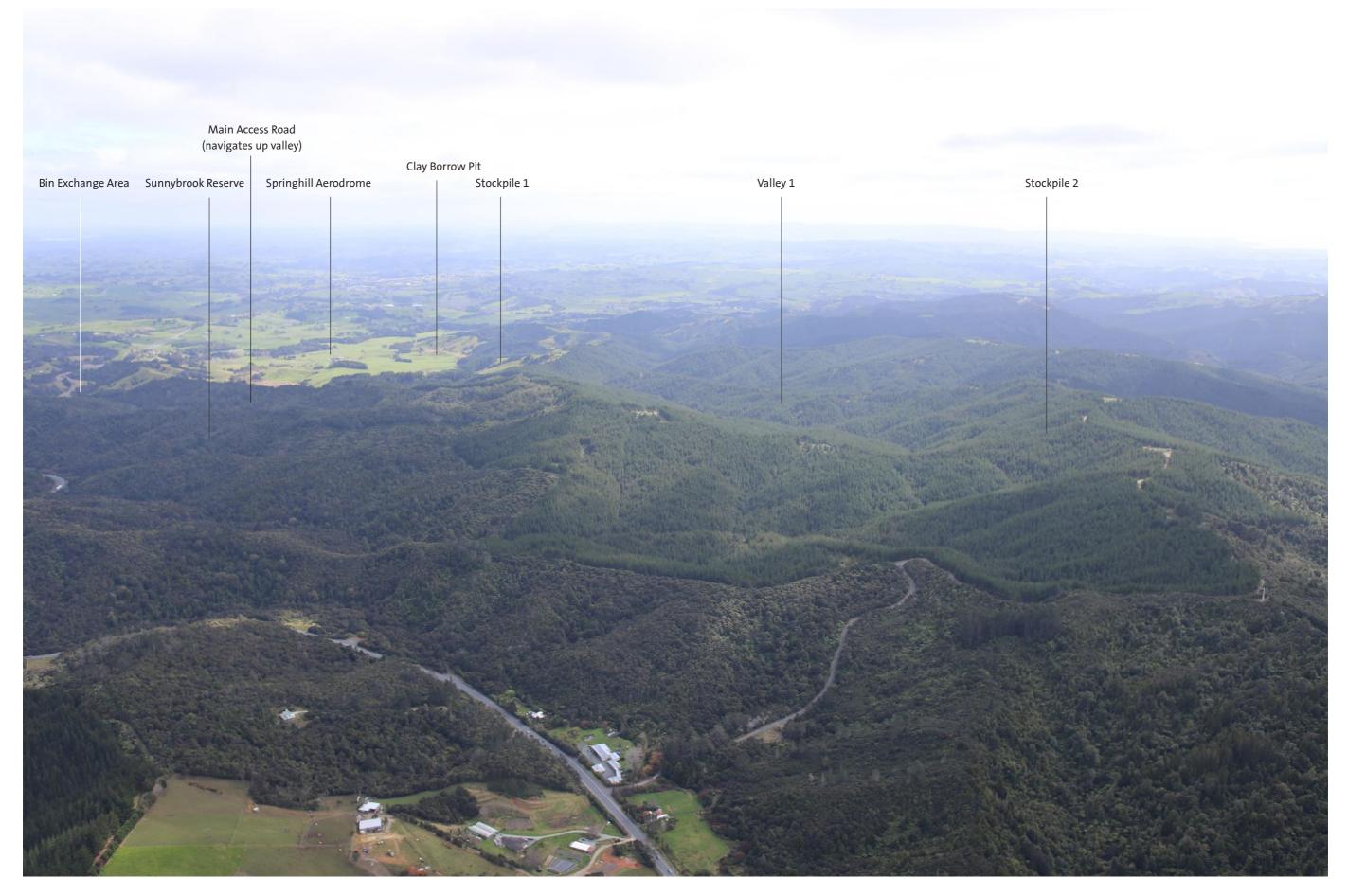
AUCKLAND REGIONAL LANDFILL PROPOSED FACILITY Aerial Oblique Photograph 3

FIGURE

27

Plan prepared by Boffa Miskell Limited Project Manager: tom.lines@boffamiskell.co.nz | Drawn: JMa | Checked: TLi

| Date: May 2019 | Revision: 1





These images have been prepared by Boffa Miskell Limited
on the specific instructions of our Client. It is solely for
our Client's use in accordance with the agreed scope of
work. Any use or reliance by a third party is at that party's
own risk. Where information has been supplied by the
Client or obtained from other external sources, it has been
assumed that it is accurate. No liability or responsibility
is accepted by Boffa Miskell Limited for any errors or
omissions to the extent that they arise from inaccurate
information provided by the Client or any external source.

/iewpoint Details	NZTM Easting : 1 743 242 mE NZTM Northing : 5 975 394 mN Elevation/Eye Height : 652m / 1.6m Date of Photography : 11:34am 27/08/2018 NZST	Horizontal Field of Vie Vertical Field of View Projection Optimum viewing dist			
View	Data sources: Photography - BML/ Contours ACC Rural 1m/ 5m 2008; 3D/ CAD Data - Tonkin & Taylor				

	Horizontal Field of View
	Vertical Field of View
	Projection
NZST	Optimum viewing distance @ A3

ontal Field of View	: 40°
cal Field of View	: 25°
ction	: NA
num viewing distance @ A3	: 50 cm

AUCKLAND REGIONAL LANDFILL PROPOSED FACILITY Aerial Oblique Photograph 4 | Date: May 2019 | Revision: 1

Plan prepared by Boffa Miskell Limited Project Manager: tom.lines@boffamiskell.co.nz | Drawn: JMa | Checked: TLi FIGURE





	NZTM Easting	:	1 744 003 mE
	NZTM Northing	:	5 977 080 mN
	Elevation/Eye Height	:	415m / 1.6m
_	Date of Photography	:	11:12am 27/08/2018 NZST

Horizontal Field of View :40° Vertical Field of View :25° Projection : NA Optimum viewing distance @ A3 : 50 cm

Data sources: Photography - BML/ Contours ACC Rural 1m/ 5m 2008; 3D/ CAD Data - Tonkin & Taylor

AUCKLAND REGIONAL LANDFILL PROPOSED FACILITY Aerial Oblique Photograph 5 | Date: May 2019 | Revision: 1

Plan prepared by Boffa Miskell Limited Project Manager: tom.lines@boffamiskell.co.nz | Drawn: JMa | Checked: TLi FIGURE