

BEACHLANDS SOUTH LIMITED PARTNERSHIP

The built form in these visual simulations is representative of the Illustrative Scenario as presented in the Masterplan Design Report. Whilst it represents just one potential development scenario, it is considered a realistic scenario based on the proposed zoning and planning provisions.



Viewpoint Location Map



BEACHLANDS SOUTH LIMITED PARTNERSHIP

• Viewpoint 01 Winterman Road

(E)420492.33 (N)799114.91

 Viewpoint 02 Keshvara Road

(E)420904.26 (N)798880.89

Viewpoint 03 Angiangi Crescent

(E)421102.40 (N)798484.47

• Viewpoint 04 Beachlands Road

(E)421712.12 (N)798972.41

• Viewpoint 05 Whitford - Maraetai Road

(E)422120.56 (N)797887.44

Viewpoint 06 Whitford - Maraetai Road

(E)421612.04 (N)796664.24

• Viewpoint 07

Whitford - Maraetai Road (E)421493.54 (N)796103.17

• Viewpoint 08 Clifton Peninsula

(E)419451.25 (N)796587.68

• Viewpoint 09

Pine Harbour - Auckland Ferry (E)419247.17 (N)799138.46

NOTE:

The built form in these visual simulations is representative of the Illustrative Scenario as presented in the Masterplan Design Report. Whilst it represents just one potential development scenario, it is considered a realistic scenario based on the proposed zoning and planning provisions.

LEGEND:

Residential THAB Zone

Residential MHU Zone

Residential Large Lot Zone

Business - Local Centre


Business - Mixed Use

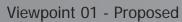
Business - Light Industrial

Future Urban Zone











Easting: 420492.33 Northing: 799114.91 Elevation: 15.13m Height of Camera: 1.40m Orientation of View: S

Date of Photography : 9 November 2021 Time of Photography : 9:41am

BEACHLANDS SOUTH LIMITED PARTNERSHIP

Viewpoint 01 - Winterman Road

NOTES: All photos were taken by Stephen Brown Photo positions were located by Stephen Brown. Dashed white line indicates cropped viewpoint portion. Trees shown at approximately year 10 growth from planting.





Viewpoint 01a - Existing

IMAGE TO BE VIEWED AT 50cm FROM EYE FOR CORRECT VIEWING SCALE WHEN PRINTED AT A3



Easting: 420492.33 Northing: 799114.91 Elevation: 15.13m Height of Camera: 1.40m Orientation of View : S Date of Photography : 9 November 2021 Time of Photography : 9:41am

BEACHLANDS SOUTH LIMITED PARTNERSHIP

Viewpoint 01 - Winterman Road

NOTES: All photos were taken by Stephen Brown Photo positions were located by Stephen Brown. Trees shown at approximately year 10 growth from planting.





Viewpoint 1a - Proposed

IMAGE TO BE VIEWED AT 50cm FROM EYE FOR CORRECT VIEWING SCALE WHEN PRINTED AT A3



Easting: 420492.33 Northing: 799114.91 Elevation: 15.13m Height of Camera: 1.40m Orientation of View : S Date of Photography : 9 November 2021 Time of Photography : 9:41am

BEACHLANDS SOUTH LIMITED PARTNERSHIP

Viewpoint 01 - Winterman Road

NOTES: All photos were taken by Stephen Brown Photo positions were located by Stephen Brown. Trees shown at approximately year 10 growth from planting.





Viewpoint 01b - Existing

IMAGE TO BE VIEWED AT 50cm FROM EYE FOR CORRECT VIEWING SCALE WHEN PRINTED AT A3



Easting: 420492.33 Northing: 799114.91 Elevation: 15.13m Height of Camera: 1.40m Orientation of View: S

Date of Photography: 9 November 2021
Time of Photography: 9:41am

BEACHLANDS SOUTH LIMITED PARTNERSHIP

Viewpoint 01 - Winterman Road

NOTES: All photos were taken by Stephen Brown.

Photo positions were located by Stephen Brown.

Trees shown at approximately year 10 growth from planting.





Viewpoint 01b - Proposed

IMAGE TO BE VIEWED AT 50cm FROM EYE FOR CORRECT VIEWING SCALE WHEN PRINTED AT A3



Easting: 420492.33 Northing: 799114.91 Elevation: 15.13m Height of Camera: 1.40m Orientation of View: S Date of Photography: 9 November 2021 Time of Photography: 9:41am

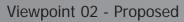
BEACHLANDS SOUTH LIMITED PARTNERSHIP

Viewpoint 01 - Winterman Road

NOTES: All photos were taken by Stephen Brown.
Photo positions were located by Stephen Brown.
Trees shown at approximately year 10 growth from planting.









Easting: 420904.26 Northing: 798880.89 Elevation: 30.44m Height of Camera: 1.40m Orientation of View: S Date of Photography: 9 November 2021 Time of Photography: 9:48am

BEACHLANDS SOUTH LIMITED PARTNERSHIP

Viewpoint 02 - Keshvara Road

NOTES: All photos were taken by Stephen Brown.

Photo positions were located by Stephen Brown.

Dashed white line indicates cropped viewpoint portion.

Trees shown at approximately year 10 growth from planting.





Viewpoint 02a - Existing

IMAGE TO BE VIEWED AT 50cm FROM EYE FOR CORRECT VIEWING SCALE WHEN PRINTED AT A3



Easting: 420904.26 Northing: 798880.89 Elevation: 30.44m Height of Camera: 1.40m Orientation of View : S Date of Photography : 9 November 2021 Time of Photography : 9:48am

BEACHLANDS SOUTH LIMITED PARTNERSHIP

Viewpoint 02 - Keshvara Road

NOTES: All photos were taken by Stephen Brown Photo positions were located by Stephen Brown Trees shown at approximately year 10 growth from planting.

Version info: 0003



Viewpoint 02a - Proposed

IMAGE TO BE VIEWED AT 50cm FROM EYE FOR CORRECT VIEWING SCALE WHEN PRINTED AT A3



Easting: 420904.26 Northing: 798880.89 Elevation: 30.44m Height of Camera: 1.40m Orientation of View: S Date of Photography: 9 November 2021 Time of Photography: 9:48am

BEACHLANDS SOUTH LIMITED PARTNERSHIP

Viewpoint 02 - Keshvara Road

NOTES: All photos were taken by Stephen Brown.
Photo positions were located by Stephen Brown.
Trees shown at approximately year 10 growth from planting.





Viewpoint 02b - Existing

IMAGE TO BE VIEWED AT 50cm FROM EYE FOR CORRECT VIEWING SCALE WHEN PRINTED AT A3



Easting: 420904.26 Northing: 798880.89 Elevation: 30.44m Height of Camera: 1.40m Orientation of View: S Date of Photography: 9 November 2021 Time of Photography: 9:48am

BEACHLANDS SOUTH LIMITED PARTNERSHIP

Viewpoint 02 - Keshvara Road

NOTES: All photos were taken by Stephen Brown.

Photo positions were located by Stephen Brown.

Trees shown at approximately year 10 growth from planting.





Viewpoint 02b - Proposed

IMAGE TO BE VIEWED AT 50cm FROM EYE FOR CORRECT VIEWING SCALE WHEN PRINTED AT A3



Easting: 420904.26 Northing: 798880.89 Elevation: 30.44m Height of Camera: 1.40m Orientation of View: S Date of Photography: 9 November 2021 Time of Photography: 9:48am

BEACHLANDS SOUTH LIMITED PARTNERSHIP

Viewpoint 02 - Keshvara Road

NOTES: All photos were taken by Stephen Brown.

Photo positions were located by Stephen Brown.

Trees shown at approximately year 10 growth from planting.





Viewpoint 03 - Existing



Viewpoint 03 - Proposed



Easting: 421102.40 Northing: 798484.47 Elevation: 26.14m Height of Camera: 1.40m Orientation of View: S Date of Photography: 9 November 2021 Time of Photography: 9:52am

BEACHLANDS SOUTH LIMITED PARTNERSHIP

Viewpoint 03 Left - Angiangi Crescent

NOTES: All photos were taken by Stephen Brown. Photo positions were located by Stephen Brown. Dashed white line indicates cropped viewpoint portion. Trees shown at approximately year 10 growth from planting.





Viewpoint 03 - Existing



Viewpoint 03 - Proposed



Easting: 421102.40 Northing: 798484.47 Elevation: 26.14m Height of Camera: 1.40m Orientation of View: S Date of Photography: 9 November 2021 Time of Photography: 9:52am

BEACHLANDS SOUTH LIMITED PARTNERSHIP

Viewpoint 03 Right - Angiangi Crescent

NOTES: All photos were taken by Stephen Brown Photo positions were located by Stephen Brown. Dashed white line indicates cropped viewpoint portion. Trees shown at approximately year 10 growth from planting





Viewpoint 03a - Existing

IMAGE TO BE VIEWED AT 50cm FROM EYE FOR CORRECT VIEWING SCALE WHEN PRINTED AT A3



Easting: 421102.40 Northing: 798484.47 Elevation: 26.14m Height of Camera: 1.40m Orientation of View: S

ew: S aphy: 9 November 2021 Viewpoint 03 - Angiangi Crescent

Date of Photography : 9 November 2021 Time of Photography : 9:52am

BEACHLANDS SOUTH LIMITED PARTNERSHIP

NOTES: All photos were taken by Stephen Brown.
Photo positions were located by Stephen Brown.
Trees shown at approximately year 10 growth from planting.





Viewpoint 03a - Proposed

IMAGE TO BE VIEWED AT 50cm FROM EYE FOR CORRECT VIEWING SCALE WHEN PRINTED AT A3



Easting: 421102.40 Northing: 798484.47 Elevation: 26.14m Height of Camera: 1.40m Orientation of View: S Date of Photography: 9 November 2021 Time of Photography: 9:52am

BEACHLANDS SOUTH LIMITED PARTNERSHIP

Viewpoint 03 - Angiangi Crescent

NOTES: All photos were taken by Stephen Brown.

Photo positions were located by Stephen Brown.

Trees shown at approximately year 10 growth from planting.





Viewpoint 03b - Existing

IMAGE TO BE VIEWED AT 50cm FROM EYE FOR CORRECT VIEWING SCALE WHEN PRINTED AT A3



Easting: 421102.40 Northing: 798484.47 Elevation: 26.14m Height of Camera: 1.40m Orientation of View: S Date of Photography: 9 November 2021 Time of Photography: 9:52am

BEACHLANDS SOUTH LIMITED PARTNERSHIP

Viewpoint 03 - Angiangi Crescent

NOTES: All photos were taken by Stephen Brown.

Photo positions were located by Stephen Brown.

Trees shown at approximately year 10 growth from planting.





Viewpoint 03b - Proposed

IMAGE TO BE VIEWED AT 50cm FROM EYE FOR CORRECT VIEWING SCALE WHEN PRINTED AT A3



Easting: 421102.40 Northing: 798484.47 Elevation: 26.14m Height of Camera: 1.40m Orientation of View: S Date of Photography : 9 November 2021 Time of Photography : 9:52am

BEACHLANDS SOUTH LIMITED PARTNERSHIP

Viewpoint 03 - Angiangi Crescent

NOTES: All photos were taken by Stephen Brown. Photo positions were located by Stephen Brown. Trees shown at approximately year 10 growth from planting.





Viewpoint 03c - Existing

IMAGE TO BE VIEWED AT 50cm FROM EYE FOR CORRECT VIEWING SCALE WHEN PRINTED AT A3



Easting: 421102.40 Northing: 798484.47 Elevation: 26.14m Height of Camera: 1.40m Orientation of View: S

Date of Photography: 9 November 2021
Time of Photography: 9:52am

BEACHLANDS SOUTH LIMITED PARTNERSHIP

Viewpoint 03 - Angiangi Crescent

NOTES: All photos were taken by Stephen Brown.
Photo positions were located by Stephen Brown.
Trees shown at approximately year 10 growth from planting.





Viewpoint 03c - Proposed

IMAGE TO BE VIEWED AT 50cm FROM EYE FOR CORRECT VIEWING SCALE WHEN PRINTED AT A3



Easting: 421102.40 Northing: 798484.47 Elevation: 26.14m Height of Camera: 1.40m Orientation of View: S Date of Photography: 9 November 2021 Time of Photography: 9:52am

BEACHLANDS SOUTH LIMITED PARTNERSHIP


Viewpoint 03 - Angiangi Crescent

NOTES: All photos were taken by Stephen Brown.

Photo positions were located by Stephen Brown.

Trees shown at approximately year 10 growth from planting.





Viewpoint 04 - Existing



Viewpoint 04 - Proposed



Easting: 421712.12 Northing: 798972.41 Elevation: 42.68m Height of Camera: 1.40m Orientation of View: S

Date of Photography : 9 November 2021 Time of Photography : 9:59am

BEACHLANDS SOUTH LIMITED PARTNERSHIP

Viewpoint 04 - Beachlands Road

NOTES: All photos were taken by Stephen Brown Photo positions were located by Stephen Brown. Dashed white line indicates cropped viewpoint portion. Trees shown at approximately year 10 growth from planting





Viewpoint 04a - Existing

IMAGE TO BE VIEWED AT 50cm FROM EYE FOR CORRECT VIEWING SCALE WHEN PRINTED AT A3



Easting: 421712.12 Northing: 798972.41 Elevation: 42.68m Height of Camera: 1.40m Orientation of View: S

Date of Photography: 9 November 2021
Time of Photography: 9:59am

BEACHLANDS SOUTH LIMITED PARTNERSHIP

Viewpoint 04 - Beachlands Road

NOTES: All photos were taken by Stephen Brown.

Photo positions were located by Stephen Brown.

Trees shown at approximately year 10 growth from planting.





Viewpoint 04a - Proposed

IMAGE TO BE VIEWED AT 50cm FROM EYE FOR CORRECT VIEWING SCALE WHEN PRINTED AT A3



Easting: 421712.12 Northing: 798972.41 Elevation: 42.68m Height of Camera: 1.40m Orientation of View: S

Date of Photography: 9 November 2021
Time of Photography: 9:59am

BEACHLANDS SOUTH LIMITED PARTNERSHIP

Viewpoint 04 - Beachlands Road

NOTES: All photos were taken by Stephen Brown.
Photo positions were located by Stephen Brown.
Trees shown at approximately year 10 growth from planting.





Viewpoint 04b - Existing

IMAGE TO BE VIEWED AT 50cm FROM EYE FOR CORRECT VIEWING SCALE WHEN PRINTED AT A3



Easting: 421712.12 Northing: 798972.41 Elevation: 42.68m Height of Camera: 1.40m Orientation of View: S Date of Photography : 9 November 2021 Time of Photography : 9:59am

BEACHLANDS SOUTH LIMITED PARTNERSHIP

Viewpoint 04 - Beachlands Road

NOTES: All photos were taken by Stephen Brown. Photo positions were located by Stephen Brown. Trees shown at approximately year 10 growth from planting.





Viewpoint 04b - Proposed

IMAGE TO BE VIEWED AT 50cm FROM EYE FOR CORRECT VIEWING SCALE WHEN PRINTED AT A3



Easting: 421712.12 Northing: 798972.41 Elevation: 42.68m Height of Camera: 1.40m Orientation of View: S

Date of Photography: 9 November 2021
Time of Photography: 9:59am

BEACHLANDS SOUTH LIMITED PARTNERSHIP

Viewpoint 04 - Beachlands Road

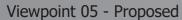
NOTES: All photos were taken by Stephen Brown.

Photo positions were located by Stephen Brown.

Trees shown at approximately year 10 growth from planting.









Easting: 422120.56 Northing: 797887.44 Elevation: 58.05m Height of Camera: 1.40m Orientation of View: W

Date of Photography : 9 November 2021 Time of Photography : 10:05am

BEACHLANDS SOUTH LIMITED PARTNERSHIP

Viewpoint 05 - Whitford - Maraetai Road

NOTES: All photos were taken by Stephen Brown Photo positions were located by Stephen Brown. Dashed white line indicates cropped viewpoint portion. Trees shown at approximately year 10 growth from planting





Viewpoint 05a - Existing

IMAGE TO BE VIEWED AT 50cm FROM EYE FOR CORRECT VIEWING SCALE WHEN PRINTED AT A3



Easting: 422120.56 Northing: 797887.44 Elevation: 58.05m Height of Camera: 1.40m Orientation of View : W Date of Photography : 9 November 2021 Time of Photography : 10:05am

BEACHLANDS SOUTH LIMITED PARTNERSHIP

Viewpoint 05 - Whitford - Maraetai Road

NOTES: All photos were taken by Stephen Brown Photo positions were located by Stephen Brown. Trees shown at approximately year 10 growth from planting.





Viewpoint 05a - Proposed

IMAGE TO BE VIEWED AT 50cm FROM EYE FOR CORRECT VIEWING SCALE WHEN PRINTED AT A3



Easting: 422120.56 Northing: 797887.44 Elevation: 58.05m Height of Camera: 1.40m Orientation of View : W Date of Photography : 9 November 2021 Time of Photography : 10:05am

BEACHLANDS SOUTH LIMITED PARTNERSHIP

Viewpoint 05 - Whitford - Maraetai Road

NOTES: All photos were taken by Stephen Brown. Photo positions were located by Stephen Brown. Trees shown at approximately year 10 growth from planting.

Version info: 0003



Viewpoint 05b - Existing

IMAGE TO BE VIEWED AT 50cm FROM EYE FOR CORRECT VIEWING SCALE WHEN PRINTED AT A3



Easting: 422120.56
Northing: 797887.44
Elevation: 58.05m
Height of Camera: 1.40m
Orientation of View: W
Date of Photography: 9 November 2021
Time of Photography: 10:05am

BEACHLANDS SOUTH LIMITED PARTNERSHIP

Viewpoint 05 - Whitford - Maraetai Road

NOTES: All photos were taken by Stephen Brown.

Photo positions were located by Stephen Brown.

Trees shown at approximately year 10 growth from planting.





Viewpoint 05b - Proposed

IMAGE TO BE VIEWED AT 50cm FROM EYE FOR CORRECT VIEWING SCALE WHEN PRINTED AT A3



Easting: 422120.56 Northing: 797887.44 Elevation: 58.05m Height of Camera: 1.40m Orientation of View : W

Date of Photography : 9 November 2021 Time of Photography : 10:05am


BEACHLANDS SOUTH LIMITED PARTNERSHIP

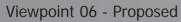
Viewpoint 05 - Whitford - Maraetai Road

NOTES: All photos were taken by Stephen Brown. Photo positions were located by Stephen Brown. Trees shown at approximately year 10 growth from planting.











Easting: 421612.04 Northing: 796664.24 Elevation: 65.00m Height of Camera: 1.40m Orientation of View: W Date of Photography: 9 November 2021 Time of Photography: 10:11am

BEACHLANDS SOUTH LIMITED PARTNERSHIP

Viewpoint 06 - Whitford - Maraetai Road

NOTES: All photos were taken by Stephen Brown.
Photo positions were located by Stephen Brown.
Dashed white line indicates cropped viewpoint portion.
Trees shown at approximately year 10 growth from planting.





Viewpoint 06a - Existing

IMAGE TO BE VIEWED AT 50cm FROM EYE FOR CORRECT VIEWING SCALE WHEN PRINTED AT A3



Easting: 421612.04 Northing: 796664.24 Elevation: 65.00m Height of Camera: 1.40m Orientation of View: W Date of Photography: 9 November 2021 Time of Photography: 10:11am

BEACHLANDS SOUTH LIMITED PARTNERSHIP

Viewpoint 06 - Whitford - Maraetai Road

NOTES: All photos were taken by Stephen Brown.
Photo positions were located by Stephen Brown.
ees shown at approximately year 10 growth from planting.





Viewpoint 06a - Proposed

IMAGE TO BE VIEWED AT 50cm FROM EYE FOR CORRECT VIEWING SCALE WHEN PRINTED AT A3



Easting: 421612.04 Northing: 796664.24 Elevation: 65.00m Height of Camera: 1.40m Orientation of View: W Date of Photography: 9 November 2021 Time of Photography: 10:11am

BEACHLANDS SOUTH LIMITED PARTNERSHIP

Viewpoint 06 - Whitford - Maraetai Road

NOTES: All photos were taken by Stephen Brown.
Photo positions were located by Stephen Brown.
ees shown at approximately year 10 growth from planting.





Viewpoint 06b - Existing

IMAGE TO BE VIEWED AT 50cm FROM EYE FOR CORRECT VIEWING SCALE WHEN PRINTED AT A3



Easting: 421612.04 Northing: 796664.24 Elevation: 65.00m Height of Camera: 1.40m Orientation of View: W Date of Photography: 9 November 2021 Time of Photography: 10:11am

Viewpoint 06 - Whitford - Maraetai Road

BEACHLANDS SOUTH LIMITED PARTNERSHIP

NOTES: All photos were taken by Stephen Brown.
Photo positions were located by Stephen Brown.
Frees shown at approximately year 10 growth from planting.





Viewpoint 06b - Proposed

IMAGE TO BE VIEWED AT 50cm FROM EYE FOR CORRECT VIEWING SCALE WHEN PRINTED AT A3



Easting: 421612.04 Northing: 796664.24 Elevation: 65.00m Height of Camera: 1.40m Orientation of View: W Date of Photography: 9 November 2021 Time of Photography: 10:11am

BEACHLANDS SOUTH LIMITED PARTNERSHIP

Viewpoint 06 - Whitford - Maraetai Road

NOTES: All photos were taken by Stephen Brown.
Photo positions were located by Stephen Brown.
ees shown at approximately year 10 growth from planting.





Viewpoint 07 - Existing



Viewpoint 07 - Proposed



Easting: 421493.54 Northing: 796103.17 Elevation: 78.23m Height of Camera: 1.40m Orientation of View: NW Date of Photography: 9 November 2021 Time of Photography: 10:15am

BEACHLANDS SOUTH LIMITED PARTNERSHIP

Viewpoint 07 - Whitford - Maraetai Road

NOTES: All photos were taken by Stephen Brown.
Photo positions were located by Stephen Brown.
Dashed white line indicates cropped viewpoint portion.
Trees shown at approximately year 10 growth from planting.



Viewpoint 07a - Existing

IMAGE TO BE VIEWED AT 50cm FROM EYE FOR CORRECT VIEWING SCALE WHEN PRINTED AT A3



Easting: 421493.54 Northing: 796103.17 Elevation: 78.23m Height of Camera: 1.40m Orientation of View: NW

Date of Photography: 9 November 2021
Time of Photography: 10:15am

Viewpoint 07 - Whitford - Maraetai Road

BEACHLANDS SOUTH LIMITED PARTNERSHIP

NOTES: All photos were taken by Stephen Brown.

Photo positions were located by Stephen Brown.
rees shown at approximately year 10 growth from planting.





Viewpoint 07a - Proposed

IMAGE TO BE VIEWED AT 50cm FROM EYE FOR CORRECT VIEWING SCALE WHEN PRINTED AT A3



Easting: 421493.54
Northing: 796103.17
Elevation: 78.23m
Height of Camera: 1.40m
Orientation of View: NW
Date of Photography: 9 November 2021
Time of Photography: 10:15am

BEACHLANDS SOUTH LIMITED PARTNERSHIP

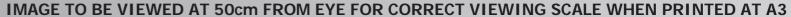
Viewpoint 07 - Whitford - Maraetai Road

NOTES: All photos were taken by Stephen Brown.
Photo positions were located by Stephen Brown.
rees shown at approximately year 10 growth from planting.





Viewpoint 07b - Existing





Easting: 421493.54 Northing: 796103.17 Elevation: 78.23m Height of Camera: 1.40m Orientation of View: NW Date of Photography : 9 November 2021 Time of Photography : 10:15am

BEACHLANDS SOUTH LIMITED PARTNERSHIP

Viewpoint 07 - Whitford - Maraetai Road

NOTES: All photos were taken by Stephen Brown Photo positions were located by Stephen Brown. Trees shown at approximately year 10 growth from planting





Viewpoint 07b - Proposed





Easting: 421493.54 Northing: 796103.17 Elevation: 78.23m Height of Camera: 1.40m Orientation of View: NW

Date of Photography : 9 November 2021 Time of Photography : 10:15am

BEACHLANDS SOUTH LIMITED PARTNERSHIP

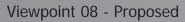
Viewpoint 07 - Whitford - Maraetai Road

NOTES: All photos were taken by Stephen Brown Photo positions were located by Stephen Brown. Trees shown at approximately year 10 growth from planting











Easting: 419451.25 Northing: 796587.68 Elevation: 2.00m Height of Camera: 1.40m Orientation of View : NE Date of Photography : 9 November 2021 Time of Photography : 10:30am

BEACHLANDS SOUTH LIMITED PARTNERSHIP

Viewpoint 08 - Clifton Peninsula

NOTES: All photos were taken by Stephen Brown Photo positions were located by Stephen Brown. Dashed white line indicates cropped viewpoint portion

Version info: 0003



Viewpoint 08a - Existing

IMAGE TO BE VIEWED AT 50cm FROM EYE FOR CORRECT VIEWING SCALE WHEN PRINTED AT A3



Easting: 419451.25 Northing: 796587.68 Elevation: 2.00m Height of Camera: 1.40m Orientation of View: NE Date of Photography: 9 November 2021 Time of Photography: 10:30am

BEACHLANDS SOUTH LIMITED PARTNERSHIP

Viewpoint 08 - Clifton Peninsula

NOTES: All photos were taken by Stephen Brown.

Photo positions were located by Stephen Brown.

Trees shown at approximately year 10 growth from planting.





Viewpoint 08a - Proposed

IMAGE TO BE VIEWED AT 50cm FROM EYE FOR CORRECT VIEWING SCALE WHEN PRINTED AT A3



Easting: 419451.25 Northing: 796587.68 Elevation: 2.00m Height of Camera: 1.40m Orientation of View: NE

Date of Photography : 9 November 2021
Time of Photography : 10:30am

BEACHLANDS SOUTH LIMITED PARTNERSHIP

Viewpoint 08 - Clifton Peninsula

NOTES: All photos were taken by Stephen Brown.
Photo positions were located by Stephen Brown.
Trees shown at approximately year 10 growth from planting.





Viewpoint 08b - Existing

IMAGE TO BE VIEWED AT 50cm FROM EYE FOR CORRECT VIEWING SCALE WHEN PRINTED AT A3



Easting: 419451.25 Northing: 796587.68 Elevation: 2.00m Height of Camera: 1.40m Orientation of View : NE

Date of Photography : 9 November 2021 Time of Photography : 10:30am

BEACHLANDS SOUTH LIMITED PARTNERSHIP

Viewpoint 08 - Clifton Peninsula

NOTES: All photos were taken by Stephen Brown Photo positions were located by Stephen Brown. Trees shown at approximately year 10 growth from planting





Viewpoint 08b - Proposed

IMAGE TO BE VIEWED AT 50cm FROM EYE FOR CORRECT VIEWING SCALE WHEN PRINTED AT A3



Easting: 419451.25 Northing: 796587.68 Elevation: 2.00m Height of Camera: 1.40m Orientation of View : NE Date of Photography : 9 November 2021 Time of Photography : 10:30am

BEACHLANDS SOUTH LIMITED PARTNERSHIP

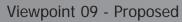
Viewpoint 08 - Clifton Peninsula

NOTES: All photos were taken by Stephen Brown Photo positions were located by Stephen Brown. Trees shown at approximately year 10 growth from planting











Easting: 419247.17 Northing: 799138.46 Elevation: 1.00m Height of Camera: 1.40m Orientation of View : SE Date of Photography : 9 November 2021 Time of Photography : 09:09am

BEACHLANDS SOUTH LIMITED PARTNERSHIP

Viewpoint 09 - Pine Harbour - Auckland Ferry

NOTES: All photos were taken by Stephen Brown. Photo positions were located by Stephen Brown. Dashed white line indicates cropped viewpoint portion. Trees shown at approximately year 10 growth from planting.





Viewpoint 09a - Existing

IMAGE TO BE VIEWED AT 50cm FROM EYE FOR CORRECT VIEWING SCALE WHEN PRINTED AT A3



Easting: 419247.17 Northing: 799138.46 Elevation: 1.00m Height of Camera: 1.40m Orientation of View : SE

Date of Photography : 9 November 2021 Time of Photography : 09:09am

BEACHLANDS SOUTH LIMITED PARTNERSHIP

Viewpoint 09 - Pine Harbour - Auckland Ferry

NOTES: All photos were taken by Stephen Brown. Photo positions were located by Stephen Brown. Trees shown at approximately year 10 growth from planting.





Viewpoint 09a - Proposed

IMAGE TO BE VIEWED AT 50cm FROM EYE FOR CORRECT VIEWING SCALE WHEN PRINTED AT A3



Easting: 419247.17 Northing: 799138.46 Elevation: 1.00m Height of Camera: 1.40m Orientation of View: SE Date of Photography: 9 November 2021 Time of Photography: 09:09am

BEACHLANDS SOUTH LIMITED PARTNERSHIP

Viewpoint 09 - Pine Harbour - Auckland Ferry

NOTES: All photos were taken by Stephen Brown.

Photo positions were located by Stephen Brown.

Trees shown at approximately year 10 growth from planting.



Viewpoint 09b - Existing

IMAGE TO BE VIEWED AT 50cm FROM EYE FOR CORRECT VIEWING SCALE WHEN PRINTED AT A3



Easting: 419247.17 Northing: 799138.46 Elevation: 1.00m Height of Camera: 1.40m Orientation of View: SE Date of Photography: 9 November 2021 Time of Photography: 09:09am

BEACHLANDS SOUTH LIMITED PARTNERSHIP

Viewpoint 09 - Pine Harbour - Auckland Ferry

NOTES: All photos were taken by Stephen Brown.

Photo positions were located by Stephen Brown.

Trees shown at approximately year 10 growth from planting.





Viewpoint 09b - Proposed

IMAGE TO BE VIEWED AT 50cm FROM EYE FOR CORRECT VIEWING SCALE WHEN PRINTED AT A3



Easting: 419247.17 Northing: 799138.46 Elevation: 1.00m Height of Camera: 1.40m Orientation of View : SE Date of Photography : 9 November 2021 Time of Photography : 09:09am

BEACHLANDS SOUTH LIMITED PARTNERSHIP

Viewpoint 09 - Pine Harbour - Auckland Ferry

NOTES: All photos were taken by Stephen Brown. Photo positions were located by Stephen Brown. Trees shown at approximately year 10 growth from planting.

