

#### Hibiscus and Bays Local Board Workshop Programme

Date of Workshop:Tuesday 16 April 2024Time:10:00am – 1:30pmVenue:Local board office – 2 Glen Road, Browns BayApologies:

Item	Time	Workshop Item	Presenter	Governance role	Proposed Outcome(s)
		Welcome and apologies	<b>Julia Parfitt</b> Chairperson		
1.	10:00am	LBAP 8 - Annual Budget consultation feedback and regional input (including fees and charges) (NON-PUBLIC)	Rita Bento-Allpress Senior Local Board Advisor Hao Chen Lead Financial Advisor		
2.	11:30am	Te Kete Rukuruku Attachment • Presentation: Te Kete Rukuruku – Māori naming of parks and places	Dawn Bardsley Naming lead	Keeping informed	Receive an update on progress and review the process for tranche two.



	12:00pm	BREAK			
3.	12:30pm	Auckland Transport: Local board Transport Capital Fund	Raman Singh Senior Transportation Engineer	Keeping informed	Receive an update on progress of LBTCF projects.
			<b>Arvind Sima</b> Programme Support Manager		
		Attachment			
		Memo: Local board Transport Capital Fund programme update	Beth Houlbrooke		
			Elected Member Relationship		
			Partner		
	1:30pm	Workshop concludes			

Role of workshop:

- (a) Workshops do not have decision-making authority.
- (b) Workshops are used to canvass issues, prepare local board members for upcoming decisions and to enable discussion between elected members and staff.
- (C) Workshops are not open to the public as decisions will be made at a formal, public local board business meeting.
- (d) Members are respectfully reminded of their Code of Conduct obligations with respect to conflicts of interest and confidentiality.
- (e) Workshops for groups of local boards can be held giving local boards the chance to work together on common interests or topics.

# Hibiscus and Bays Local Board Workshop

Dawn Bardsley

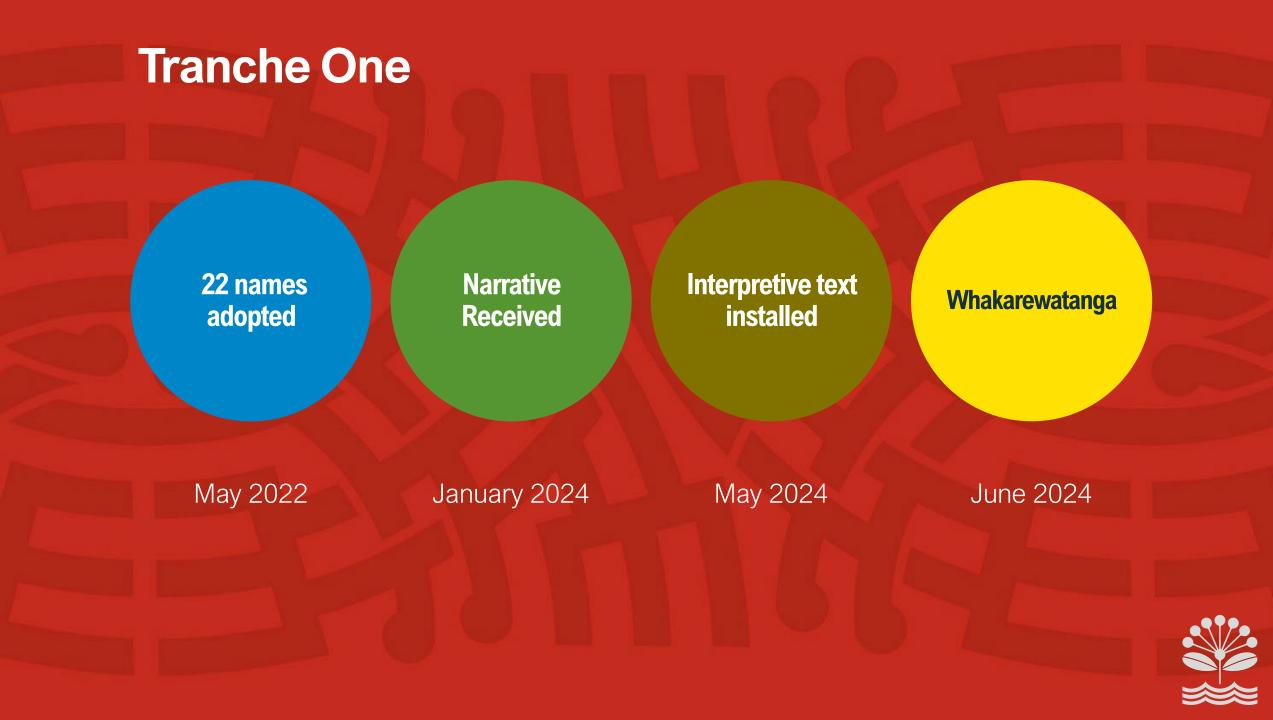
16 April 2024

# Te Kete Rukuruku

Māori Naming of Parks and Places

Tranche One update Tranche Two discussion





## Whakarewatanga

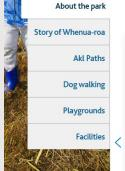
THE DRUGS

- Unveil the interpretive text
- Celebrate the names with key community interests





Whenua-roa / D'Oyly Reserve Also known as Stanmore Bay Weir Reserve Charlotte Street, Stanmore Bay



About Whenua-roa / D'Oyly Reserve


Search again for a park or beach



## Sharing names with your community

- Kura
- Council website
  - Local libraries
  - Murals

- Books
- Maps
- Waiata
- Whakarewatanga







# **Tranche Two**

Report to come to business meeting for site selection Budget \$3,000 for phase one

Ngāti Manuhiri Settlement Trust Ngāi Tai ki Tāmaki Ngā Maunga Whakahii o Kaipara Ngaati Whanaunga



# Discussion

- 37 sites for consideration and discussion
- 24 recommended

•

- If a site has an existing Māori name this may be removed and an alternative adopted?
- Parks with addresses for names and TEMP names would have sole Māori names?
- No point naming small street to street accessways if they do not have ID signage?



# 36 Hibiscus Coast Highway

recommended

- Service Assessment adopted in 2020
- No current name





# 86 Harvest Avenue

recommended

- Concept plan approved 2023
- No current name







# Arran Point (part of Te Ara Tahuna / Ōrewa Estuary) Path

- Arran Point
  reserves
  recommended
- Accessways for discussion
- Maka Road named by iwi





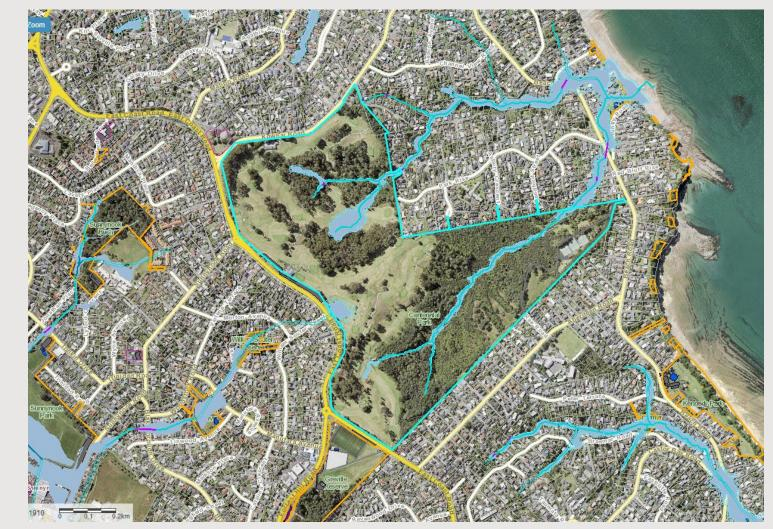
### **Bonair Crescent Reserves**

- Playground and stormwater pond recommended
- Numerous accessways for discussion
- Healthy Waters manage part of this site



### Centennial Park recommended

- Requested by iwi
- Crown land vested to council to manage





## **Hatfields Beach**

#### recommended

Are there any family that need to be informed that this will have a dual name?



# **Inlet Views**

#### recommended

Small suburban park connecting to driveway located on road reserve



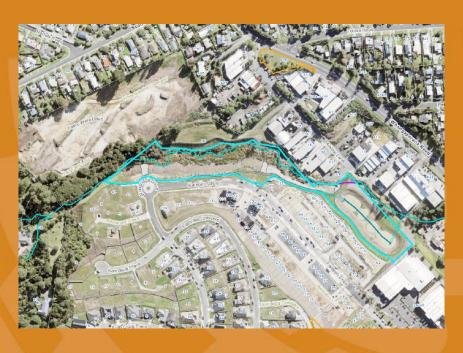
# TEMP NAMES recommended Sole Māori names here?

### Kahu Reserve



### Karepiro Reserve

### Kukuwai Reserve







### Long Bay area for discussion

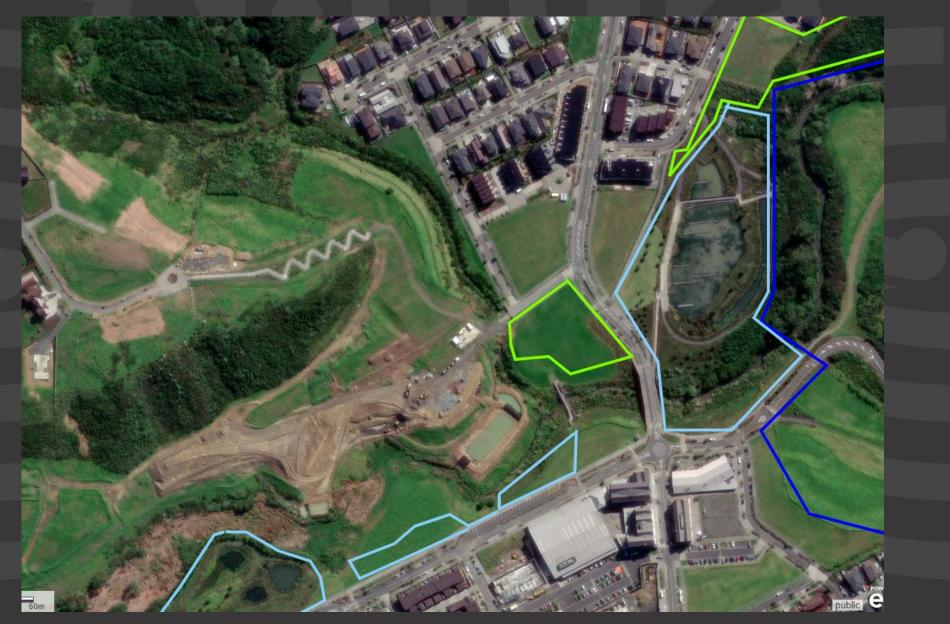
Glenvar Ridge Road sites
 Glenvar Ridge stormwater pond
 10 Longshore Drive Reserve
 Longshore Drive wetland
 Streamview Way Park
 NB: Long Bay Regional Park is also being named

Light blue:	Stormwater
Light green:	Parks and Community Facilities
Dark blue:	Regional Park

Zoom in on next slide



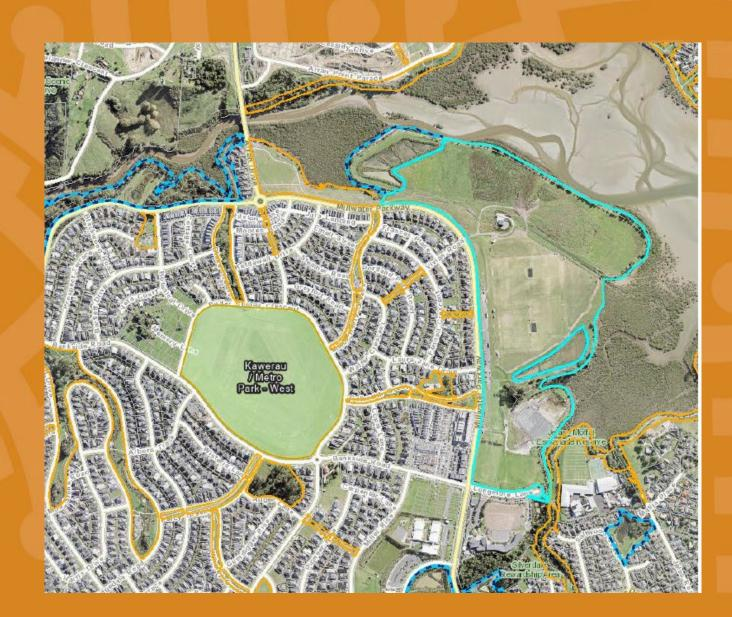
# Close up





# Metro Park- East recommended

Kawerau / Metro Park-West named in tranche one

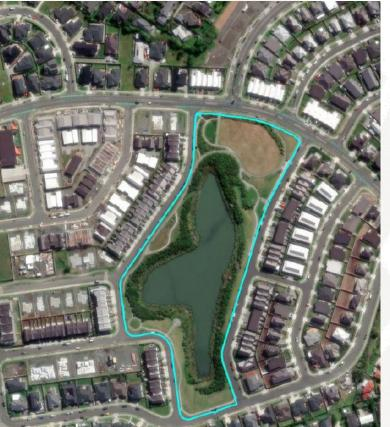




### More TEMP names recommended

#### Oro Lane Reserve





### Red Beach Development

### **Ringi Lane**



# Stillwater Reserve recommended



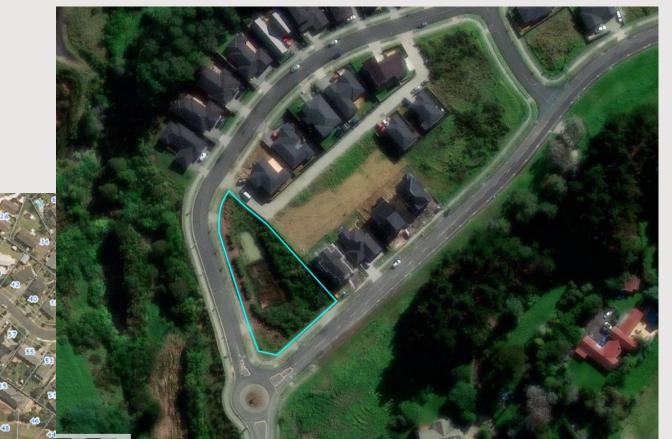
Strand Reserve Waiwera and Waiwera Hill Scenic Reserve should we include Waiwera Place Reserve as well?



## More TEMP names

for discussion

West Hoe Heights stormwater pond



#### Surfview Crescent North and South accessways









### East Coast Bays Library (English name change also?) Whangaparāoa Library Ōrewa Library

**Regional Naming Convention** 

Te Pātaka Kōrero o (Māori name)



# WWW Te Kete WWW Rukuruku

Māori naming of parks and places

### Memorandum



To:	Hibiscus & Bays Local Board
From:	Beth Houlbrooke – Elected Member Relationship Partner
Date:	16 April 2024
Subject:	Local Board Transport Capital Fund Programme Update

#### Purpose

To inform the local board of progress of their Local Board Transport Capital Fund (LBTCF) projects.

#### Background

On 24 October 2023 the Hibiscus & Bays Local Board passed the following resolution in respect of the proposed LBTCF programme for the current electoral term (2022-2025):

Resolution number HB/2023/156

MOVED by Deputy Chairperson J Parfitt, seconded by Member V Short:

#### That the Hibiscus and Bays Local Board:

- a) allocate the Local Board Transport Capital Fund 2022-2025 as follows:
  - whakaae / approve \$800,000 for a raised pedestrian crossing, footpath on the island, driver feedback sign at of Whangaparāoa Road and Hibiscus Coast Highway and a new footpath this crossing to 57A Hibiscus Coast Highway.
  - ii) whakaae / approve \$375,000 to construct a raised pedestrian crossing at Saddleback Rise, Murrays Bay
  - iii) whakaae / approve \$148,965 to make safety improvements for East Coast Bays Schools
  - iv) whakaae / approve \$30,000 for Torbay Plaza enhancement project
  - v) whakaae / approve \$350,000 for a pedestrian crossing at 141 Deep Creek Road, Torbay
  - vi) whakaae / approve \$150,000 for a new pedestrian refuge island on Whangaparāoa Road, Manly, near the Fire Station
- b) whakaū / confirm priorities for further projects should funds become available as:
  - i) \$450,000 for one-way traffic treatment at Bakehouse Lane, Ōrewa
  - ii) \$600,000 for a safe crossing at or near 672 Beach Road, Browns Bay
- c) tuhi ā-taipitopito / note that \$35,000 additional budget has been approved to cover current contractual commitments for Ōrewa Boulevard Stage 3.

This memo seeks to update the local board with progress or otherwise on the above projects.



### Memorandum



#### Discussion

Below is a summary of the current projects and their status:

HIBISCUS & BAYS LOCAL BOARD TRANSPORT CAPITAL FUND PROJECTS 2022- 2025				
PROJECT MANAGERS – HANAN ABDALLA (HA), GURJANT SINGH (GS), VUKASIN SIBINOVSKI (VS), ARVIN KUMAR (AK)				
Project name	Project Description	Project Update		
Projects Impacted by vertical deflection AT review				
Whangaparāoa Road and Hibiscus Coast Highway crossing improvements GS	A raised pedestrian crossing, footpath on the island, driver feedback sign on Whangaparāoa Road and new footpath to the first driveway (57A Hibiscus Coast Highway) to connect to an existing footpath - \$800,000	Design review decision- Remove the raised device and redesign it with an at-grade mid- block signalised pedestrian crossing.		
		The designer is updating the design. Project Delivery expected next Financial Year.		
Deep Creek Road, Torbay crossing	\$350,000 for a pedestrian crossing at 141 Deep Creek Road, Torbay	Design review decision-		
HA		As part of the design and investigation undertake a pedestrian survey to determine the appropriate facility.		
		Project Manager (PM) assigned and a designer engaged for this project. Project Delivery expected next Financial Year.		
Completed Projects				
Orewa Boulevard Stage 3 AK	Completion of replanting following storm damage	Completed		



### Memorandum



Other Projects		
Safety improvements for East Coast Bays Schools HA	To make small improvements only such as SLOW or SCHOOL marking red surfacing, even at Kindys in East Coast Bays schools area. The PM assigne designer engage options being pro- Project Delivery expected early n Financial Year.	
Torbay Plaza enhancement project VS	Planter boxes and a new truck loading area.	The PM assigned and a designer engaged; options being investigated. Project Delivery expected next Financial Year.
Raised pedestrian crossing at Saddleback Rise, Murrays Bay HA	Providing a new raised zebra crossing at 81 Saddleback Rise	Investigation works including surveys underway. Project Delivery expected next Financial Year.
HB Whangaparaoa Rd Xing GS	New pedestrian refuge island on Whangaparāoa Road, Manly, near the fire station	Consultant engaged; scheme design commenced. Project Delivery expected next Financial Year.

#### **Next Steps**

• Next update June 2024.

