

Mahere Whakatauira Mana Whakahaere Papa Rēhia ā-Rohe o Hibiscus and Bays

# Hibiscus and Bays Local Parks Management Plan

Volume 2, M-Z July 2022



# **Rārangi Upoko / Table of Contents**

12 Ng	ā Papa Rēhia Tū Takitahi / Individual Parks	245
12.1	Me pēhea te pānui i ngā whārangi papa rēhia takitahi / How to read the individu	
12.2	Pae tohu / Map key	
12.3	Suburb maps	251
12.4	Ngā whārangi papa rēhia tū takitahi / Individual park sheets	258
Мајо	r Henry Greens Reserve	259
Maka	a Terrace Park and Arran Point to Maka Terrace Accessway	261
Manl	y Park	262
Mare	llen Drive Beach Reserve	265
Mata	katia Parade Beachfront Reserve	266
Mata	katia Parade Reserve	268
Mata	katia Scenic Reserve	270
Maye	grove Esplanade Reserve	271
Maye	grove Reserve	273
Mayl	ee Crescent Reserve	275
McKe	enzie Avenue Reserve	276
Metr	o Park – East	277
Metr	o Park – West	280
Millw	ater Park Playground Reserve	282
Millw	vater Parkway Bush Reserve	283
Moar	na Reserve	285
Moer	nui Avenue Reserve	287
Molly	yhawk Reserve	288
Moor	res Road Reserve	290
More	eton Drive Bush Reserve	291
Ngah	nere Jelas Reserve	292
Nicke	ell Place Reserve	293
Nuku	ımea Common Reserve	294
Okor	omai - Clansman Reserve	295
Okur	a River Esplanade	297
Orew	a Estuary South Bridge Esplanade Reserve	298
Orew	va Marine Parade Reserve	299

Orewa North Lookout	301
Orewa Reserve	302
Ormonde Drive Reserve	305
Otanerua Reserve	306
Owens Lookout Reserve	307
Pacific Cliffs Drive Reserve	308
Pacific Parade Coastal Reserve	309
Palmgreen Reserve and Rata Road Accessway	311
Parkside Drive Reserve	312
Percy Greens Reserve	313
Pinecrest Drive Reserve	314
Pioneer Rise Reserve	315
Pohutukawa Reserve and Esplanade	316
Polkinghorne Reserve	318
Poplar Road Esplanade Reserve	319
Portland Park Road Reserve	320
Puriri Boulevard Reserve	321
Puriri Bush Reserve	322
Rakauananga Point Esplanade Reserve	323
Red Beach Lookout Reserve	325
Red Beach Park	326
Red Beach Waterfront Reserve	328
Regency Park Drive Plantation Reserve	330
Regency Park Drive Reserve	331
Remembrance Reserve	332
Ringi Lane Reserve	333
Riverhaven Drive Esplanade	334
Riverhaven Drive Reserve	335
Riverside Road Esplanade Reserve	336
Roberta Crescent Reserve	337
Rosario Reserve	338
Seagate Reserve	339
Settlers Grove Reserve (Eastern)	340
Settlers Grove Reserve (Western)	341
Shadon - Springtime Reserve	342

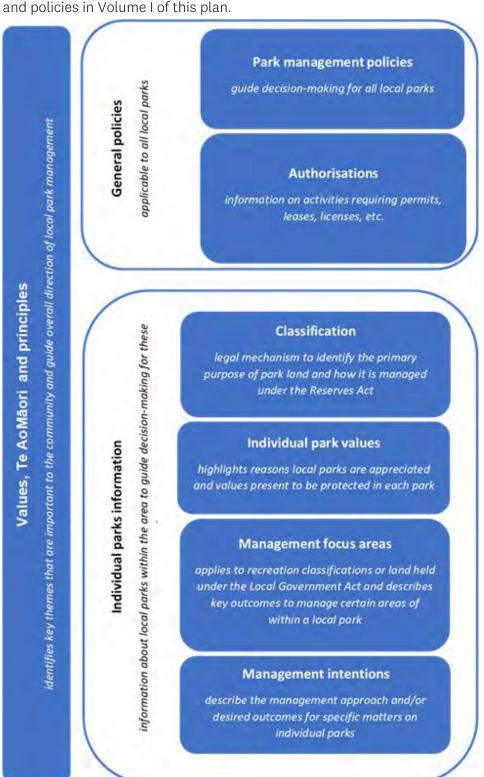
Shakespear Esplanade Reserve	343
Shuttleworth Reserve and Garroway Green Reserve	344
Siesta Terrace Reserve	346
Silverdale Hall	347
Silverdale Reserve	348
Silverdale War Memorial Park	350
South Avenue Reserve	352
Stanmore Bay East Beach Reserve	353
Stanmore Bay Park	355
Stanmore Bay Road - Ardern Avenue Accessway	358
Stanmore Bay Road West Beach Reserve	360
Stillwater Reserve	361
Stoney Homestead	363
Strand Reserve Waiwera	365
Sundown Reserve	366
Swann Beach Reserve	367
Taikura Avenue Reserve	368
Tatou Pounamu Park	369
Tavern Road Esplanade Reserve	370
Te Motu-o-Marae-Ariki (Crocodile Island)	371
The Esplanade - Manly Beachfront (East)	372
Tindalls Bay Road to Crown Road Esplanade & Tindalls Bay Road Plantation Reserve	374
Tindalls Beachfront Reserve	375
Tindalls Beach to Coal Mine Bay Esplanade	377
Tiri Reserve	378
Tiri Road Esplanade	379
Titan Place Reserve	380
Totara Views Reserve	381
Victor Eaves Park	383
Vipond Road Beach Reserve	385
Wade Heads Esplanade	386
Wade Landing Reserve	387
Wade River Road Reserves	389
Waiora Reserve	391
Waiwera Hill Scenic Reserve	392

Waiwera Place Reserve	394
Waiwera Road Esplanade Reserve	395
Waldorf Reserve	396
Weiti Esplanade Reserve Accessway	397
Weiti River Foundry Road Esplanade	398
Weiti River Lennon Access Road Esplanade Reserve	399
Weiti River Titan Place Esplanade	400
Weiti Views Reserve	401
Western Reserve	402
Whale Cove Reserve	404
Whaley Greens Reserve	405
Whangaparaoa Community Centre	406
Willow Lane Reserve	408
Zita Reserve	409

# 12 Ngā Papa Rēhia Tū Takitahi /

# **Individual Parks**

This section covers the 285 parks in Hibiscus and Bays which are presented in individual sheets in alphabetical order. Please note these need to be read in conjunction with the park management principles and policies in Volume I of this plan.



# 12.1 Me pēhea te pānui i ngā whārangi papa rēhia takitahi /

# How to read the individual park sheets

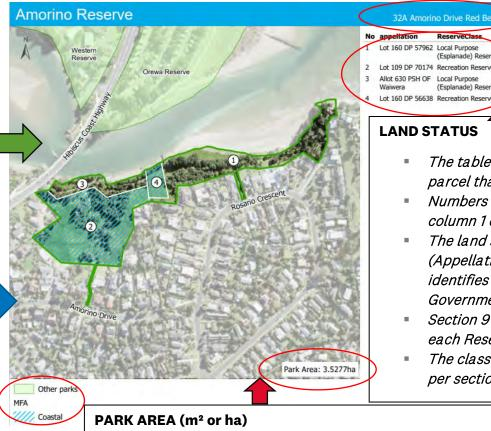
The following template explains how the content of the individual park sheets have been populated, including reference documents.

# Amorino Reserve

Local parks that are adjacent, or in close proximity to a park will often be visible on the тар.

In this example Orewa Reserve and Western Reserve sit on the north side of the estuary from Amorino Reserve.

The hatching shows management focus areas for land classified as recreation reserve or land held under the Local Government Act. In this example the recreation reserve has a Coastal management focus.



### **ADDRESS**

- Physical street address derived from Auckland Council rate database.
- Some parks don't have a street number.

### **LAND STATUS**

(Esplanade) Reserve

- The table shows the land status for each land parcel that makes up the park.
- Numbers on the map correspond to numbers in column 1 of the table.
- The land status includes the lot number (Appellation) and Reserves Act classification or identifies that the parcel is held under the Local Government Act 2002.
- Section 9 of this plan contains a description of each Reserves Act classification.
- The classification of a reserve can be changed as per section 24 of the Reserves Act

This is the total area of all land parcels that make up the park. The area is in square metres (m2) if the park is under one ha in size.

The scale of the maps varies depending on the size and configuration of the park.

# **LEASES & LICENCES**

**Example:** Current or contemplated leases and licences within existing footprints for:

Organised sport and facilities including lawn bowls and petanque (recreation reserve)

- This section identifies the types of leases and licence activities that are contemplated within existing lease area footprints. It will generally reflect the current lease/licence activities on the park and identify the land classification where these types of lease or licence activities can occur i.e., recreation reserve or local purpose (community use) reserve.
- Note: if new future leases types/activities are known/anticipated these will be identified/contemplated in the management intention section.

# VALUES KNOWN CULTURAL VALUES

- This section identifies areas of cultural significance to mana whenua. The examples below show the different levels of information how it will be displayed. All examples emphasise the need to discuss potential impacts on cultural values with mana whenua.
- **Example 1:** Area of cultural significance refer to mana whenua.
  - This indicates areas that are likely to have significance for mana whenua. For example, many coastal or estuarine areas in Hibiscus and Bays may have been traditional food gathering or fishing areas, transportation routes or part of a wider cultural landscapes. This information is often not recorded or available to the public.
- Example 2: Recorded archeological site(s) of Māori origin – refer to mana whenua. This indicates a recorded Cultural Heritage Inventory (CHI) site of Māori origin. For example, common CHI sites in Hibiscus and Bays are middens, pits, and terraces.

- Example 3 Ringditch Pā site (CHI No. 11637) close to the Hillcrest Road boundary extending over lots 11 to 15 - refer to mana whenua.
  - This indicates in more detail a significant or unique recorded CHI site. This level of detail is only provided for larger or more prominent recorded sites.
- Example 4 Refer to mana whenua. 'Refer to mana whenua' will be displayed when an area or specific site has not been identified. Mana whenua may not always want to indicate or publicise areas or sites of cultural significance. Therefore, it is important to refer to mana whenua to ensure activities on parks can avoid impact on cultural values where no specific information is given in this section.

### **KEY RECREATIONAL VALUES**

- This section outlines a list of key recreational activities currently associated with the park. The impact on these need to be considered alongside other park values when approving/determining what activities can take place on parks. Refer to the table in Appendix I later in Part D for descriptions of these values.
- This is not an exhaustive list or the only recreational values for a park but is intended to be a start point that indicates known prominent values associated with that park.
- Example: Beach access / Connection / Play space

### SIGNIFICANT NATURAL VALUES

- Example 1: WF11 Kauri podocarp broadleaved forest.
- Example 2: High quality native vegetation including Kauri forest remnant at the east end, which includes mature Kauri – oldest estimated at 300 years.
- This section is predominantly populated from data contained in the *Indigenous terrestrial*

### and wetland ecosystems of Auckland 2017.

The document describes 36 terrestrial and wetland ecosystems in the Auckland region and is based on the national ecosystem classification system. The description in example 1 above *WF11 Kauri podocarp broadleaved forest* relates to the relevant section in the document which provides details on ICUN threat status (e.g., least concern, vulnerable, endangered, critically endangers, collapse). as well as distribution, characteristics, threats etc.

- Some parks may have additional information as described in example 2 where additional information on specific or unique known natural values may be useful.
- Note: Most parks by virtue have a variety of natural values the intention of this section is to identify known significant or unique values that may not be covered by the Auckland Unitary Plan Significant Ecological Area overlays.

### **HERITAGE VALUES**

- **Example:** Historic Structure Military gun emplacement (CHI No. 3234)
- This section identifies recorded Cultural Heritage Inventory sites other than sites listed in the Known Cultural Values Section above. Examples include military structures, monuments, historic trees and places.

### **OTHER INFORMATION**

- This section covers miscellaneous information specific to the park that may impact use or development.
  - **Example:** Contaminated Land Closed Landfill
- Environmental monitoring and asset management, monitoring and inspections to ensure safe use by public.
- Potential constraints on ground intrusive projects and activities and notification of potential hazards.

### **KEY MANAGEMENT ISSUES**

- Example: Stream bank erosion within the park is increasing as intensification of the surrounding residential area grows and more stormwater is discharged into the catchment.
   This section outlines management issues specific to the particular park.
- Note: this is not intended to be an exhaustive list of general park issues. Not all parks have a specific management issues, often issues are common to parks in general or to parks with the same management focus. These issues are generally covered in Part C under the management focus overview in Section 10 or in general policies in Section 11.

### **MANAGEMENT FOCUS**

### Examples:

- Informal recreation, see 10.2
- Organised sport and recreation, see 10.5
   Note: The management focus areas only apply to the land classified recreation reserve under the Reserves
   Act 1977 and the land subject to the Local Government
- Refer to Section 10 for a comprehensive explanation of how management focus areas apply to parks.
- Example 1: Maintain the informal recreation and coastal open space character of the park by balancing demands for increasing use of the park, particularly the beach frontage north of Laurence Street, for formal recreational activities and events (including those organised by lessees located on the park).
- Example 2: Consider implementing event free rest periods for parts of the park, or the whole park, to enable parkland to recover and protect causal use of the park during peak summer periods.

### **MANAGEMENT PRINCIPLES**

Refer to Section 8

### **GENERAL POLICIES**

### **MANAGEMENT INTENTION**

- Management intentions describe the management approach and/or desired outcomes for specific activities, experiences or issues on individual parks.
- This section may also provide direction on how specific activities should be provided for (i.e., maintaining public access to the beach) or what park unique features are intended to be retained, maintained altered or protected. It also may signal development opportunities (if known) that may be considered in the future.

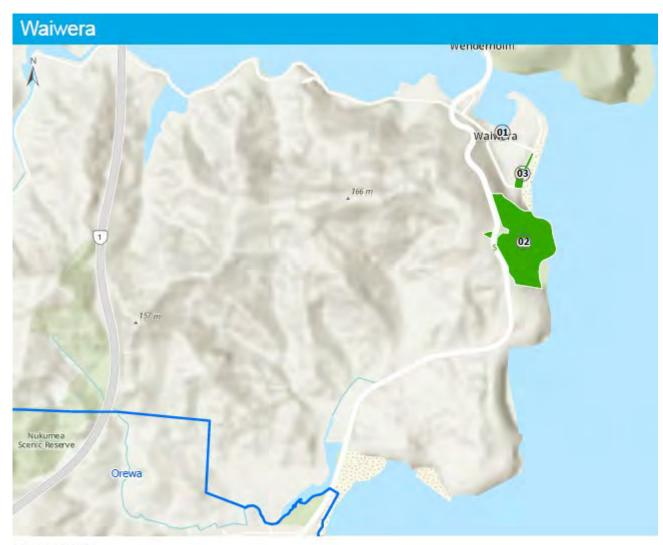
# 12.2 Pae tohu /

# Map key



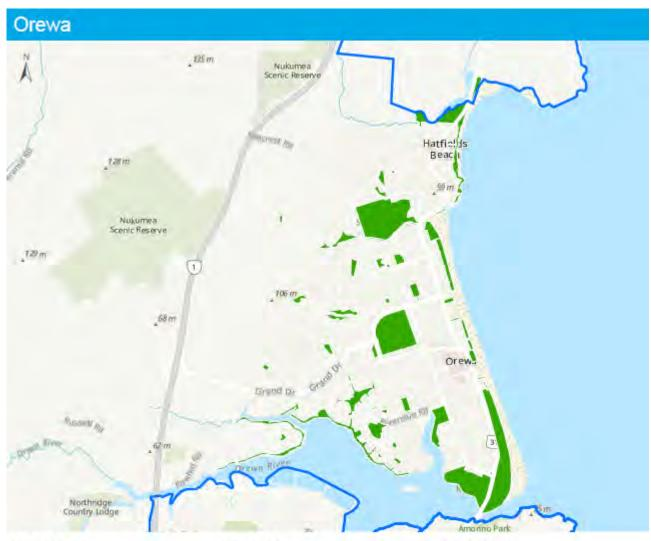
# 12.3 Suburb maps



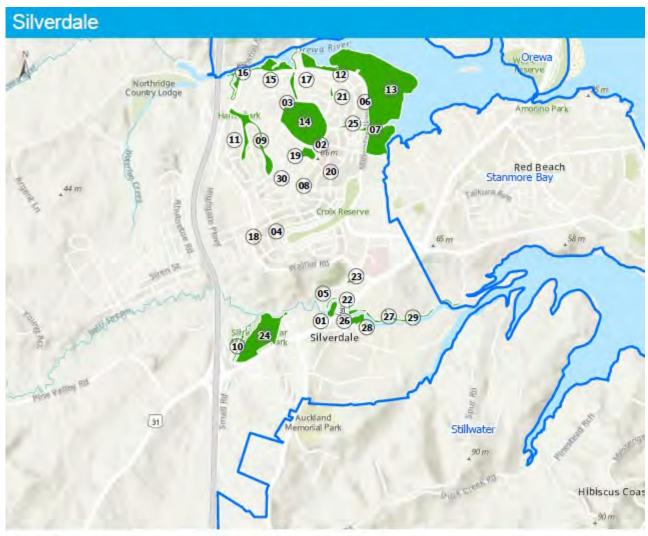


### ID Park Name

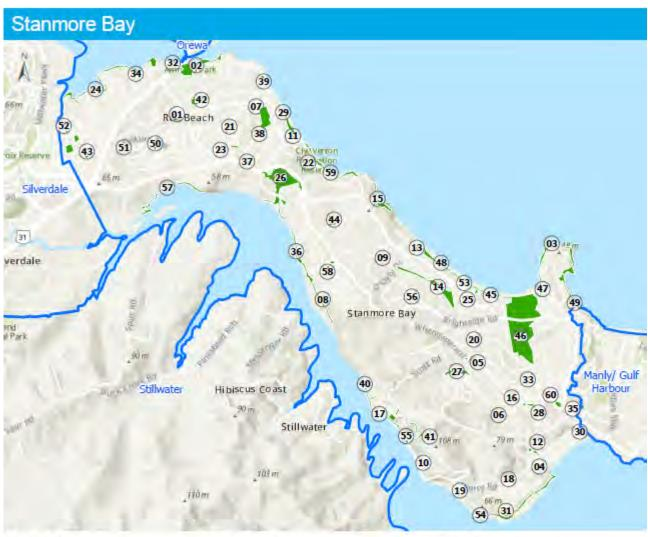
- 01 James Titford Reserve
- 02 Waiwera Hill Scenic Reserve
- 03 Waiwera Place Reserve



ID	Park Name	ID	Park Name	ID	Park Name
01	Alice Eaves Scenic Reserve	16	Kensington Drive Reserve	31	Orewa North Lookout
02	Arran Point Esplanade Reserve	17	Kinloch Reserve	32	Orewa Reserve
03	Arundel Reserve	18	Lakeside Reserve	33	Otanerua Reserve
04	Ascot Way Reserve	19	Landmark Terrace Reserve	34	Parkside Drive Reserve
05	Beachwood Drive Reserve	20	Loop Road Reserve	35	Puriri Boulevard Reserve
06	Brunton Park	21	Maka Terrace Park and Arran Point to	36	Puriri Bush Reserve
07	Centreway Reserve		Maka Terrace Accessway	37	Remembrance Reserve
08	Centreway and Florence Avenue Reserve	22	Maygrove Esplanade Reserve	38	Ringi Lane Reserve
09	Crampton Court Reserve	23	Maygrove Reserve	39	Riverside Road Esplanade Reserve
10	Forest Glen Esplanade	24	Moana Reserve	40	Roberta Crescent Reserve
11	Grant Park	25	Moenui Avenue Reserve	41	Settlers Grove Reserve (Eastern)
12	Grovenor Drive Reserve	26	Ngahere Jelas Reserve	42	Settlers Grove Reserve (Western)
13	Harvest Avenue Reserve	27	Nickell Place Reserve	43	Victor Eaves Park
14	Hatfields Beach Reserve	28	Nukumea Common Reserve	44	Waldorf Reserve
15	Jamie Hansen Park	29	Ocean View Road Plantation Reserve	45	Western Reserve
_	30	30	Orewa Marine Parade Reserve		



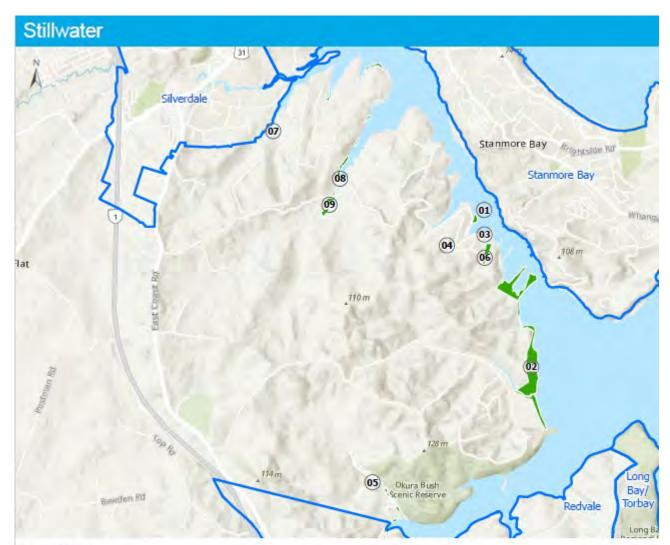
ID	Park Name	ID	Park Name
01	36 Hibiscus Coast Highway Reserve	16	Millwater Parkway Bush Reserve
02	Auger Lane Reserve	17	Moores Road Reserve
03	Blake Greens Reserve	18	Ormonde Drive Reserve
04	Croix Green Reserve	19	Percy Greens Reserve
05	Esplanade Reserve Off Industrial Court	20	Pioneer Rise Reserve
06	Fennell Crescent to Millwater Parkway	21	Portland Park Road Reserve
	Accessway	22	Silverdale Hall
07	Galbraith Greens	23	Silverdale Reserve
80	Grut Greens	24	Silverdale War Memorial Park
09	Harris Reserve	25	Stoney Homestead
10	Johns Creek Reserve	26	Tavern Road Esplanade Reserve
11	Kelly Greens Reserve	27	Titan Place Reserve
12	Major Henry Greens Reserve	28	Wade Landing Reserve
13	Metro Park - East	29	Weiti River Titan Place Esplanade
14	Metro Park - West	30	Whaley Greens Reserve
15	Millwater Park Playground Reserve	50	many steels the



ID Park	k Name	ID	Park Name	ID	Park Name
01 Albat	tross Reserve	21	Gilshennan Reserve	41	Riverhaven Drive Reserve
2 Amo	orino Reserve	22	Glenelg Reserve	42	Rosario Reserve
03 Arde	em Lookout Reserve	23	Higham Ferrers Reserve	43	Seagate Reserve
4 Arkle	es Strand Reserve	24	Jelas / Moffat Esplanade Reserve	44	Shadon-Springtime Reserve
5 Arklo	ow Reserve	25	Joydon Place Reserve	45	Stanmore Bay East Beach Reserve
6 Barw	vick Reserve	26	Karaka Cove	46	Stanmore Bay Park
and the same	Street Reserve	27 28	Karepiro Drive Reserve Link Crescent Reserve	47	Stanmore Bay Road-Ardem Avenue Accessway
	Heron Rise Esplanade okvale Reserve	29	Marellen Drive Beach Reserve	48	Stanmore Bay West Beach Reserve
0 Bruo	e Scott Reserve	30	McKenzie Avenue Reserve	49	Swann Beach Reserve
1 Chel	verton Reserve	31	Mollyhawk Reserve	50	Taikura Avenue Reserve
2 Coch	nrane-Mckenzie Reserve	32	Orewa Estuary South Bridge Esplanade	51	Tatou Pounamu Park
3 Coop	per - Lea Reserve		Reserve	52	Totara Views Reserve
4 D'Oy	/ly/Stanmore Bay Weir Reserve	33	Palmgreen Reserve and Rata Road	53	Vipond Road Beach Reserve
-	cansby Lookout and Esplanade	34	Accessway Pohutukawa Reserve and Esplanade	54 55	Wade Heads Esplanade Wade River Road Reserves
6 Elan	Reserve	35	Polkinghome Reserve	56	Waiora Reserve
7 Fairh	naven Walk	36	Poplar Road Esplanade Reserve	57	Weiti Esplanade Reserve Accessway
8 Ferry	Ferry Road / Hawalian Parade Junction	37	Red Beach Lookout Reserve	58	Weiti Views Reserve
		38	Red Beach Park	59	Whale Cove Reserve
9 Ferry	y Road Reserve	39	Red Beach Waterfront Reserve	60	Whangaparaoa Community Centre
20 France	cis Avenue Reserve	40	Riverhaven Drive Esplanade		

# Manly/ Gulf Harbour Ä 15 46 (11) (19) (43) (14) (14) (36) Shakespear Regional Park 01 (21) 34, 19 (05) 10 27 03 12 22 32 31 Gulf Harbour Country (140) 02

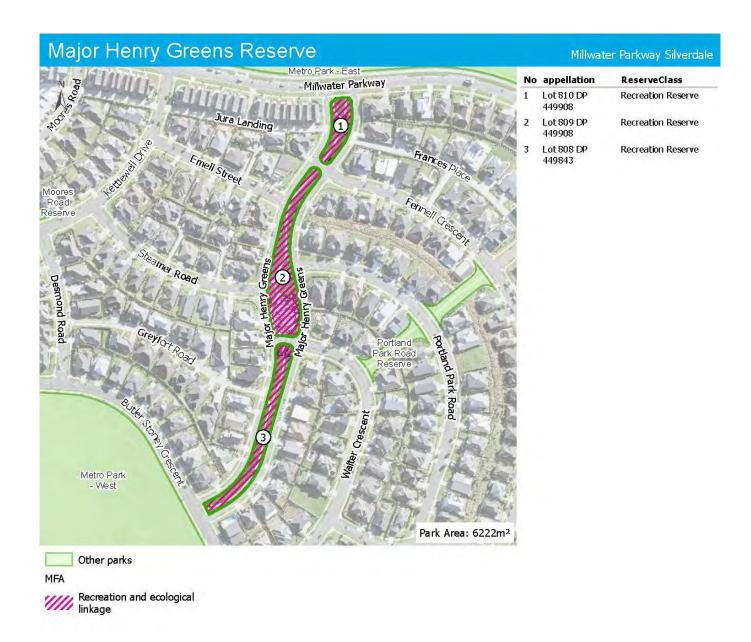
ID	Park Name	ID	Park Name	ID	Park Name
01	Alverna Heights Reserve	19	Famell-Cascaden Reserve	37	Owens Lookout Reserve
02	Arkles Strand Esplanade Reserve	20	Fisherman's Rock Reserve	38	Pacific Cliffs Drive Reserve
03	Balboa Reserve	21	Gulf Harbour Drive Plantation Reserve	39	Pacific Parade Coastal Reserve
04	Beauvoir Avenue Reserve	22	Gulf Harbour Marina Hammerhead	40	Pinecrest Drive Reserve
05	Belle-Mer Place Reserve		Reserve	41	Rakauananga Point Esplanade Reserve
06	Brandon Reserve	23	Gulf Harbour Recreation Reserve	42	Regency Park Drive Plantation Reserve
07	Browns Walk Reserve	24	Gulf Harbour Village Reserve	43	Regency Park Drive Reserve
80	Buccaneer Court Recreation Reserve	25	Gulf Harbour to Matakatia Esplanade	44	Shakespeare Esplanade Reserve
09	Burwood Reserve	26	Hardley Reserve	45	Shuttleworth Reserve and Garroway Green Reserve
10	Cape Cod Drive	27	Island View Drive Reserve		
11	Castaway Place - Admiralty Rise	28	Kensington Terrace Reserve	46	Siesta Terrace Reserve
	Accessway	29	Little Manly Beach Reserve	47	South Avenue Reserve
12	Chatham Hill Reserve	30	Manly Park	48	Sundown Reserve
13	Crown Reserve	31	Matakatia Parade Beachfront Reserve	49	The Esplanade - Manly Beachfront (East)
14	Dacre Grove Reserve	32	Matakatia Parade Reserve	50	Tindalls Bay Road to Crown Road
15	Double Bay Place Reserve	33	Matakatia Scenic Reserve		Esplanade & Tindalls Bay Road Plantation Reserve
16	East Avenue Tiri Road Esplanade	34	Maylee Crescent Reserve	51	Tindalls Beach to Coal Mine Bay Esplanade
	Reserve	35	Moreton Drive Bush Reserve	31	
17	Edith Hopper Park	36	Okoromai-Clansman Reserve	52	Tindalls Beachfront Reserve
18	Everard Reserve			53	Tiri Reserve
				54	Zita Reserve



### ID Park Name

- 01 Buster Elliot Memorial Landing Reserve
- 02 Dacre Historic and Esplanade Reserve
- 03 Duck Creek Reserve
- 04 Inlet Views Reserve
- 05 Okura River Esplanade
- 06 Stillwater Reserve
- 07 Weiti River Foundry Road Esplanade
- 08 Weiti River Lennon Access Road Esplanade Reserve
- 09 Willow Lane Reserve

# 12.4 Ngā whārangi papa rēhia tū takitahi / Individual park sheets



# **Major Henry Greens Reserve**

### **VALUES**

### **KNOWN CULTURAL VALUES**

Refer to mana whenua.

### **KEY RECREATIONAL VALUES**

- Connection
- Informal recreation general
- Play space

### OTHER INFORMATION

- Access through the park links Metro Park West and Metro Park East.
- Arran Point Reserve, Auger Lane Reserve, Blake Greens Reserve, Fennell Crescent to

- Millwater Parkway Accessway, Galbraith Greens Reserve, Major Henry Greens Reserve, Millwater Parkway Bush Reserve, Moores Road Reserve, Percy Greens Reserve, Portland Park Road Reserve and Stoney Homestead are also nearby.
- Access through this park links Millwater Parkway, Frances Place, Fennell Crescent, Portland Park Road, Walter Crescent, Butler Stoney Crescent, Greyfort Road, Steamer Road, Emell Street and Jura Landing.

### **MANAGEMENT FOCUS**

Recreation and ecological linkage, see 10.4

### **MANAGEMENT PRINCIPLES**

### **GENERAL POLICIES**

Refer to Section 8

### Maka Terrace Park and Arran Point to Maka Terrace Aceessmayerrace Silverdale No appellation ReserveClass Esplanade A Lot 101 DP subject to Local Reserve 509954 Government Act 2002 Lot 99 DP 509751 subject to Local Government Act 2002 Lot 100 DP subject to Local Government Act 2002 509751 Lot 98 DP 526814 subject to Local 6 Government Act 2002 Lot 97 DP 526814 subject to Local Government Act 2002 Lot 800 DP Local Purpose (Accessway) Reserve 509751 Park Area: 3783m<sup>2</sup> Other parks Subject to Local - I Government Act

# Maka Terrace Park and Arran Point to Maka Terrace Accessway

### **VALUES**

MFA

### **KNOWN CULTURAL VALUES**

Refer to mana whenua.

//// Informal recreation

### **KEY RECREATIONAL VALUES**

- Connection
- Informal recreation general

### **OTHER INFORMATION**

- Access through the parks link Arran Parade,
   Maka Terrace and Cassidy Drive.
- Arran Point Reserve, Maygrove Esplanade Reserve and Metro Park – East are nearby.

### **MANAGEMENT FOCUS**

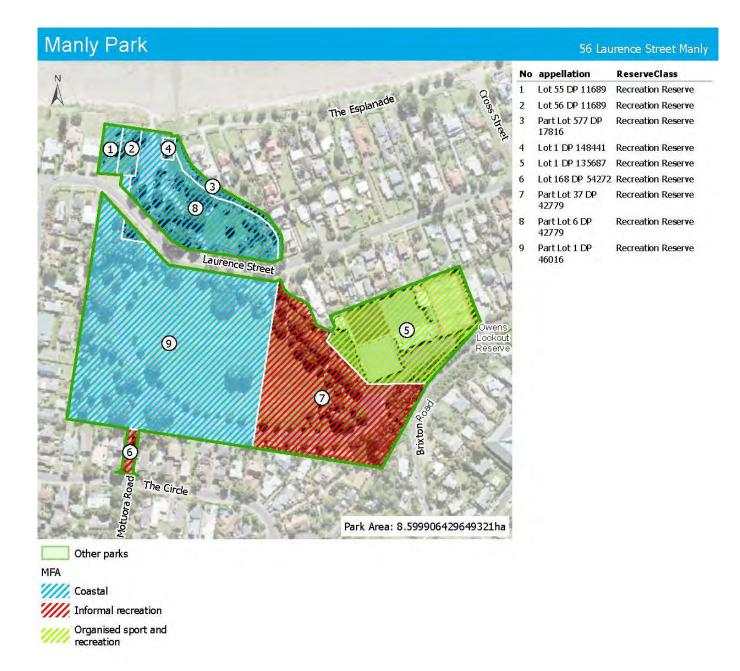
Informal recreation, see 10.2

Note: The management focus only applies to the land classified recreation reserve under the Reserves Act 1977.

### **MANAGEMENT PRINCIPLES**

Refer to Section 8

### **GENERAL POLICIES**



# **Manly Park**

### **LEASES & LICENCES**

Current and contemplated leases and Licences within existing footprints for:

 Organised sport and facilities including for bowling, tennis and sailing (Lot 1 DP 135687 and Lot 1 DP 148441).

### **VALUES**

### **KNOWN CULTURAL VALUES**

 Area of cultural significance - refer to mana whenua.

### **KEY RECREATIONAL VALUES**

- Beach access
- Boat launching
- Community events
- Informal recreation general
- Organised sport
- Play space
- Water based activities

### **SIGNIFICANT NATURAL VALUES**

DN2 Spinifex pīngao.

### **OTHER INFORMATION**

- May be subject to coastal inundation during storm events.
- Much of the dune system along the coastal frontage of the park is located on unformed legal road and is out of scope of this plan.
- While Auckland Council maintains this land, it is under the jurisdiction of Auckland Transport. The general policies and provisions of this plan will guide the local board's position and any future input into management or development of this area where it is sought.
- Access through this park links Manly Beach, The Esplanade, Laurence Street, Manly Park Avenue (via Tulip Close), The Circle, Motuora Road and Brixton Road.
- Brandon Reserve, Edith Hopper Park, Moreton Drive Bush Reserve, Owens Reserve, Shuttleworth Reserve, Swann Beach Reserve and The Esplanade - Manly Beachfront (East) are all nearby.

### **KEY MANAGEMENT ISSUES**

- 1. Much of the park including the location of the existing sailing club and toilet block buildings, is low lying and subject to coastal inundation including future sea level rise and inundation.
- 2. Limited beach frontage results in most park activities funneling through a small area causing congestion and conflicts between park users.
- 3. The Manly Sailing Club's expanding membership has created demand for new facilities that are better able to support their activities, including additional boat storage and rigging space.
- 4. The increasing number of high-profile events held at the park impact casual use of the beach frontage and access to the beach.
- 5. Stormwater channel movement north along the beach during easterly storm events can damage dunes and remove sand from the end of the boat ramp impacting ramp use.
- 6. Wind-blown sand build-up reduces width and subsequent launching capacity of the boat ramp.

- 7. Pressure on public toilets and limited parking particularly for boat trailers adds to congestion on busy summer days and during events.
- 8. Invasive weed species particularly in the bush area below Brixton Road.

### **MANAGEMENT FOCUS (refer to map)**

- Coastal, see 10.1
- Informal recreation, see 10.2
- Organised sport and recreation, see 10.5

### **MANAGEMENT PRINCIPLES**

Refer to Section 8

### **GENERAL POLICIES**

Refer to Section 11

### MANAGEMENT INTENTIONS

- 1. Maintain the informal recreation and coastal open space character of the park by balancing demands for increasing use, particularly the beach frontage north of Laurence Street, for formal recreational activities and events (including those organised by lessees located on the park).
- 2. Maintain practical public access to the beach for casual park use at all times.
- 3. Provide for temporary use of the beach front area (outside the sailing club lease footprint) for sailing club activities whilst retaining public access to the beach, beachfront area and park facilities.
- 4. When approving events utilising the area north of Laurence Street consideration will be given to the high level of casual use of this area during peak times.
- 5. Maintain existing capacity and functionality of the Manly Park boat ramp.
- 6. Any future proposals for new facilities on the park need to recognise the potential impact of coastal inundation and not detract from the park's character or casual recreational use.
- 7. In addition to 6 encourage the sailing club to consider alternate storage options, including off-site locations.

- 8. Consider opportunities for natural play and adventure play particularly for younger children as well as exercise and fitness-based recreation suitable for a wide range of users.
- 9. Improve the shared space feel of the loop roadway for pedestrians / cyclists and vehicles.
- 10. Encourage activation of the extensive green space south of Laurence Street for community events.
- 11. To work with Auckland Transport over the management of The Esplanade.



### **Marellen Drive Beach Reserve**

### **VALUES**

### **KNOWN CULTURAL VALUES**

 Area of cultural significance - refer to mana whenua.

### **KEY RECREATIONAL VALUES**

- Beach access
- Informal recreation general
- water based activities

### **OTHER INFORMATION**

- Coastal processes have eroded the park and as a result a portion of the park may now be located in the common marine and coastal area (CMCA).
- Access through the park links to Red Beach / Puawai Bay and adjoins Chelverton Reserve to the south.

### **MANAGEMENT PRINCIPLES**

Refer to Section 8

### **GENERAL POLICIES**



## **Matakatia Parade Beachfront Reserve**

### **VALUES**

### **KNOWN CULTURAL VALUES**

 Area of cultural significance – refer to mana whenua.

### **KEY RECREATIONAL VALUES**

- Beach access
- Boat launching
- Informal recreation general
- Water based activities

### **OTHER INFORMATION**

- May be subject to coastal inundation during storm events.
- Coastal processes have eroded the park and as a result a portion of the park may now be

- almost entirely located in the common marine and coastal area (CMCA).
- Matakatia Scenic Reserve is to the east.
   Matakatia Parade Reserve just across
   Matakatia Parade.
- The legal status of the open grassed area along the water frontage (between Matakatia Parade and the park), which is used for casual recreation is unformed legal road and is out of scope of this plan.
- While Auckland Council maintains this land, it is under the jurisdiction of Auckland Transport. The general policies and provisions of this plan will guide the local board's position and any future input into

management or development of this area where it is sought.

### **KEY MANAGEMENT ISSUES**

- Coastal erosion has limited useable space to the narrow grass berm of the unformed legal road between Matakatia Parade and the coastal edge.
- 2. The narrowness of Matakatia Parade and the lack of formed carparking means public parking is restricted to the grass berm. The car parking on the grass berm along the coastal edge causes damage to the berm and makes maintaining grass cover difficult.

3. Options to form or restrict carparking in most areas are limited due to space and potential impact on adjacent landowners.

### **MANAGEMENT PRINCIPLES**

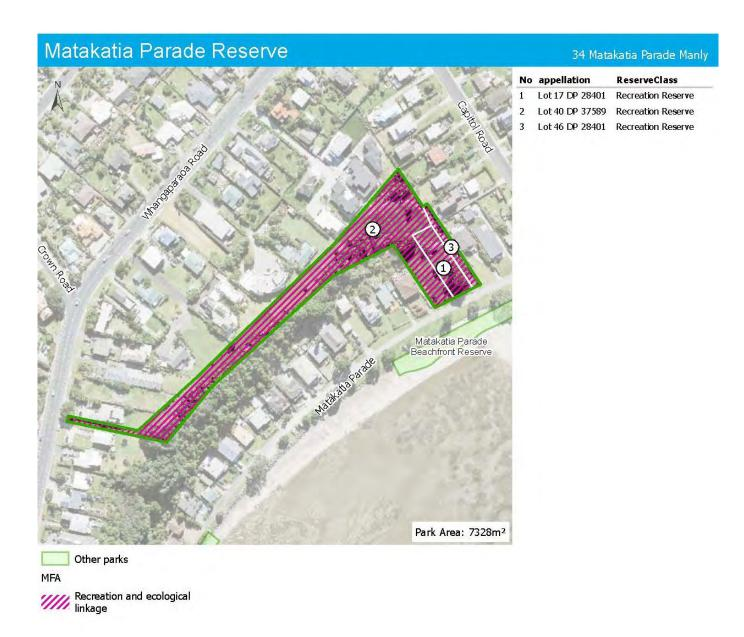
Refer to Section 8

### **GENERAL POLICIES**

Refer to Section 11

### **MANAGEMENT INTENTION**

1. To work with Auckland Transport over the management of Matakatia Parade Beachfront Reserve.



# **Matakatia Parade Reserve**

### **VALUES**

### **KNOWN CULTURAL VALUES**

 Area of cultural significance - refer to mana whenua.

### **KEY RECREATIONAL VALUES**

- Connection
- Informal recreation general

### **SIGNIFICANT NATURAL VALUES**

WF4 Pohutukawa puriri broadleaved forest.

### **OTHER INFORMATION**

 May be subject to coastal inundation during storm events.

- Access through the park links Whangaparaoa
   Road and Matakatia Parade and the adjacent
   Matakatia Bay.
- Browns Walk Reserve, Crown Reserve, Gulf Harbour to Matakatia Esplanade, Hardley Reserve, Matakatia Parade Beachfront Reserve, Matakatia Scenic Reserve, The Esplanade - Manly Beachfront (East), Tindalls Bay Road Plantation Reserve, Tindalls Bay Road to Crown Road Esplanade, Tindalls Beachfront Reserve, Tiri Road Esplanade and Zita Reserve are nearby.

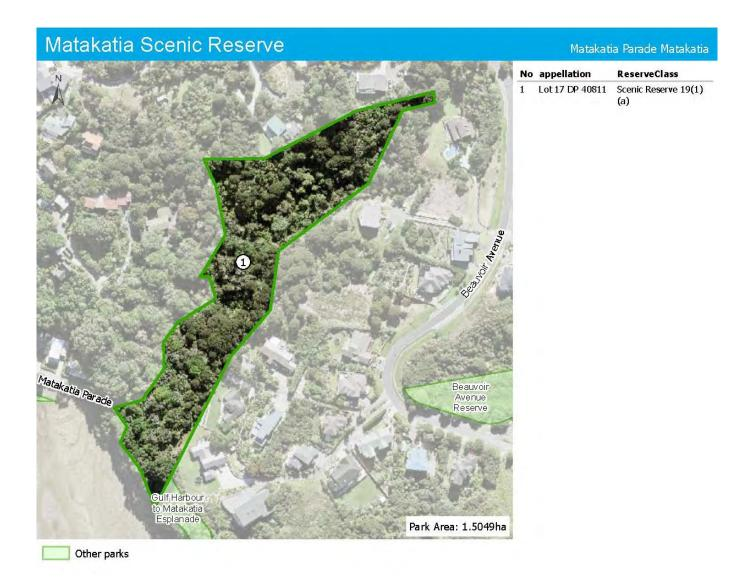
### **MANAGEMENT FOCUS**

• Recreation and ecological linkage, see 10.4

### **MANAGEMENT PRINCIPLES**

Refer to Section 8

### **GENERAL POLICIES**



### **Matakatia Scenic Reserve**

### **VALUES**

### **KNOWN CULTURAL VALUES**

Refer to mana whenua.

### **KEY RECREATIONAL VALUE**

Connection

### **SIGNIFICANT NATURAL VALUES**

- Puriri / kohekohe-dominated coastal forest.
- Gumland scrub

### **OTHER INFORMATION**

- May be subject to coastal inundation during storm events subject to coastal hazards.
- Balboa Reserve, Beauvoir Avenue Reserve, Gulf Harbour Marina Hammerhead Reserve, Gulf Harbour to Matakatia Esplanade,

Matakatia Parade Beachfront Reserve, Matakatia Parade Reserve and Zita Reserve are all nearby.

### **MANAGEMENT PRINCIPLES**

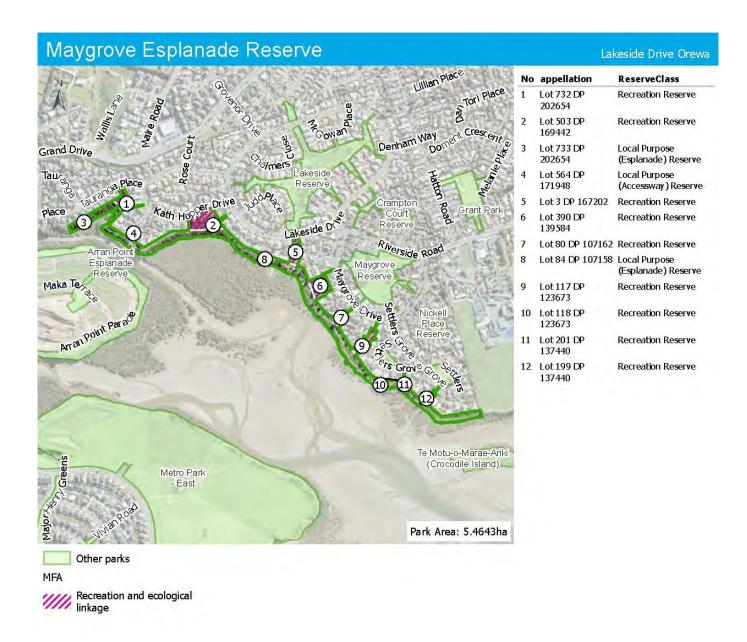
Refer to Section 8

### **GENERAL POLICIES**

Refer to Section 11

### **MANAGEMENT INTENTION**

- 1. Actively protect and enhance natural values within the park particularly native vegetation, wildlife and associated ecosystems.
- Consider opportunities to improve connections through the park and deliver on the Hibiscus and Bays Greenways / Local Paths Plan 2016.



# **Maygrove Esplanade Reserve**

### **VALUES**

### **KNOWN CULTURAL VALUES**

 Recorded archaeological sites of Māori origin refer to mana whenua.

### **KEY RECREATIONAL VALUES**

- Connection
- Informal recreation general
- Shared path

### **OTHER INFORMATION**

 May be subject to coastal inundation during storm events.

- Te Ara Tahuna Cycleway runs the length of the park along the edge of the Orewa River / Estuary.
- The eastern end of the park adjoins Orewa College. Towards the western end of the park a link exists via foot bridge to Arran Point Parade and multiple shared path connections link to Settlers Grove, Maygrove Drive, Lakeside Drive and Keith Hopper Drive.

### **MANAGEMENT FOCUS**

Recreation and ecological linkage, see 10.4

Note: The management focus only applies to the land classified recreation reserve under the Reserves Act 1977.

### **MANAGEMENT PRINCIPLES**

Refer to Section 8

### **GENERAL POLICIES**

Refer to Section 11

### **MANAGEMENT INTENTION**

 Encourage initiatives and consider opportunities that deliver on (implement) the Orewa Estuary Te Ara Tahuna Community Restoration Plan 2017.

No appellation ReserveClass

1 Lot 83 DP 107159 Recreation Reserve



Other parks

MFA

//// Informal recreation

# **Maygrove Reserve**

### **VALUES**

### **KNOWN CULTURAL VALUES**

 Area of cultural significance - refer to mana whenua.

### **KEY RECREATIONAL VALUES**

- Connection
- Informal recreation general
- Play space

### **OTHER INFORMATION**

 Pathways through the park provide multiple connections to Maygrove Drive and to Riverside Road.  Centreway Reserve, Crampton Court Reserve, Grant Park, Lakeside Reserve, Maygrove Esplanade Reserve, Nickell Place Reserve, Riverside Road Esplanade Reserve, Settlers Grove Reserve (Eastern) and Settlers Grove Reserve (Western) are nearby.

### **MANAGEMENT FOCUS**

Informal recreation, see 10.2

### **MANAGEMENT PRINCIPLES**

Refer to Section 8

### **GENERAL POLICIES**

### **MANAGEMENT INTENTIONS**

 Consider formalising all-weather pathway connections from Maygrove Drive to the concreted Te Ara Tahuna Walkway.



# **Maylee Crescent Reserve**

### **VALUES**

### **KNOWN CULTURAL VALUES**

Refer to mana whenua.

### **KEY RECREATIONAL VALUE**

Informal recreation - general

### **OTHER INFORMATION**

- Access through the park links Gulf Harbour Drive and Maylee Crescent.
- Belle-Mer Place Reserve, Dacre Grove Reserve, Farnell-Cascaden Reserve, Island View Drive Gulf Harbour, Okoromai-Clansman Reserve, Rakauananga Point Esplanade Reserve and Shakespeare Esplanade Reserve are nearby.

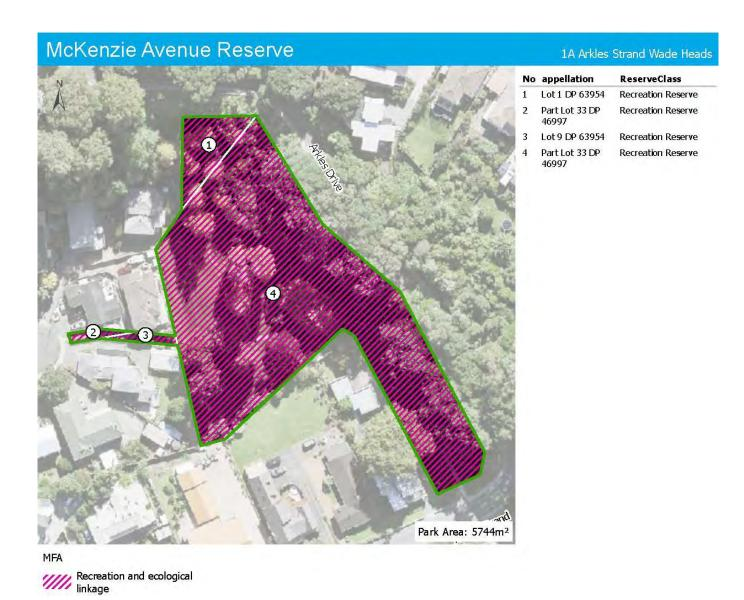
### **MANAGEMENT FOCUS**

Informal recreation, see 10.2

### **MANAGEMENT PRINCIPLES**

Refer to Section 8

### **GENERAL POLICIES**



## **McKenzie Avenue Reserve**

#### **VALUES**

#### **KNOWN CULTURAL VALUES**

 Area of cultural significance - refer to mana whenua.

#### **KEY RECREATIONAL VALUES**

Connection

#### **OTHER INFORMATION**

- Access through the park links Whangaparaoa Road (via. Arkles Strand), Mckenzie Avenue and Arkles Beach.
- Arkles Bay Beachfront Reserve, Arkles Strand Esplanade Reserve, Edith Hopper Park, Link Crescent Reserve, Polkinghorne Reserve and Whangaparaoa Community Centre are nearby.

#### **MANAGEMENT FOCUS**

Recreation and ecological linkage, see 10.4

#### **MANAGEMENT PRINCIPLES**

Refer to Section 8

#### **GENERAL POLICIES**



#### **Metro Park - East**

#### **LEASES & LICENCES**

Current and contemplated leases and licences within existing footprints on recreation reserve for:

 Organised sport and facilities (Pt Lot 5 DP 168591).

#### **VALUES**

#### **KNOWN CULTURAL VALUES**

 Recorded archaeological sites of Māori origin refer to mana whenua.

#### **KEY RECREATIONAL VALUES**

- Community events
- Connection
- Cycling
- Informal recreation general
- Organised sport
- Play space
- Shared paths

#### **SIGNIFICANT NATURAL VALUES**

SA1 Mangrove forest scrub.

 Orewa Estuary is home to a range of wading birds, including Godwits (September to March).

#### **HERITAGE VALUES**

 Historic Site - Gumdigging camp (CHI No.11165).

#### **OTHER INFORMATION**

- May be subject to coastal inundation during storm events.
- The Metro Park Community Sports Charitable Trust was established to assist the development and management of sports and community facilities on the park.
- Te Ara Tahuna Cycleway route runs through the park linking Millwater Parkway Bush Reserve in the west Jelas / Moffat Esplanade Reserve to the south east.
- Other nearby parks are Arran Point Reserve, Blake Greens Reserve, Galbraith Greens Reserve, Grut Greens Reserve, Major Henry Greens Reserve, Maka Terrace Park and Arran Point to Maka Terrace Accessway, Metro Park - West, Millwater Park Playground Reserve, Moores Road Reserve, Portland Park Road Reserve, Stoney Homestead and Totara Views Reserve.
- The Hibiscus and Bays Greenways / Local Paths Plan 2016 has identified a potential greenway connection around the estuarine edge of the park and through the park to Millwater Parkway. The Millwater Greenway Path is one of seven high priority greenway connections for Hibiscus and Bays.
- The northern end of the reserve is largely reclaimed land from the Orewa Estuary.
- The wastewater pump station located near the northern boundary of Part Lot 5 DP 168591 is the responsibility of Watercare and requires 24/7 access for maintenance. From time to time an odour is produced from the operation of the pump station.
- Two stormwater detention ponds located at the western end of Allot 676 Parish of Waiwera SO 52461 and along the eastern edge of Part Lot 5 DP 168591 (refer to map) are the

- responsibility of council's stormwater management team.
- A concept plan has been prepared for the park - the Metro Park Concept Plan 2017.
- Access through this park links Millwater
   Parkway, Longmore Lane and Arran Drive.

#### **KEY MANAGEMENT ISSUES**

- 1. Poor drainage due to the parks low-lying location and reclaimed nature of the land.
- 2. High demand for use of the park for formal sport, active recreation and space for ancillary facilities.

#### **MANAGEMENT FOCUS (refer to map)**

- Informal recreation, see 10.2
- Organised sport and recreation, see 10.5
   Note: The management focus areas only apply to the land classified recreation reserve under the Reserves Act 1977.

#### MANAGEMENT PRINCIPLES

Refer to Section 8

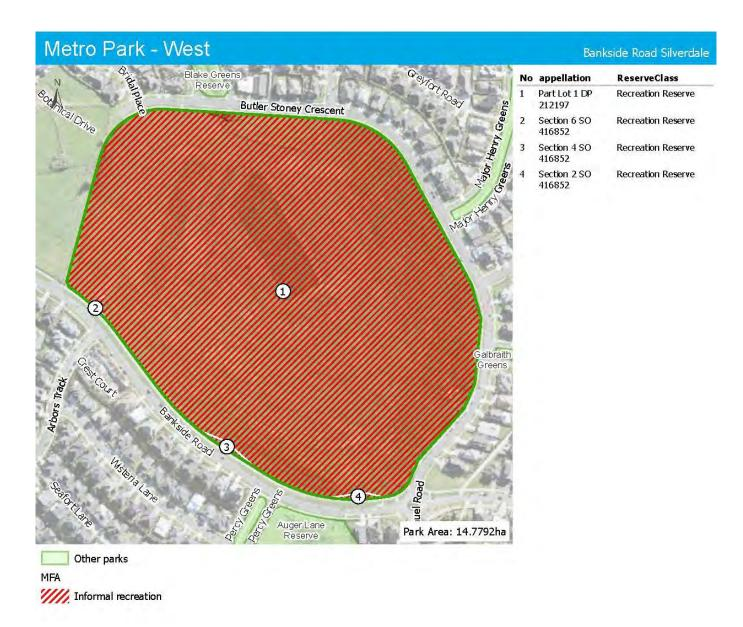
#### **GENERAL POLICIES**

Refer to Section 11

#### **MANAGEMENT INTENTIONS**

- 1. Manage Metro Park East as a sub- regional sporting facility and the premier sporting hub for Silverdale, Millwater and Orewa, that provides for a range of indoor and outdoor recreational activities and use by a wide variety of sports and community groups.
- 2. Encourage a range of events to be held at the park for the park become a venue for regional and national age group events for cricket, football, rugby and other sports.
- Consider opportunities to accommodate additional sports groups and sports codes to maximise use of the park and alleviate pressure on facilities and space in other parks.
- 4. When considering future park development proposals take account of outcomes and development concepts identified in the Metro Park Multi-Sport Feasibility Study and Metro Park Concept Plan 2017.
- 5. Promote protection of environmental and landscape values particularly along the

- estuarine edge by retaining a buffer between park infrastructure and the Orewa Estuary.
- 6. Encourage initiatives and consider opportunities that deliver on (implement) the Orewa Estuary Te Ara Tahuna Community Restoration Plan 2017.
- 7. Consider opportunities to improve connections through the park and deliver on the Hibiscus and Bays Greenways / Local Paths Plan 2016.
- 8. Consider play and active recreation opportunities other than sport for older children and teens.
- 9. Consider the open space needs of wading birds when undertaking restoration planting initiatives and future park development in the vicinity of the parks estuarine edge.



#### **Metro Park - West**

#### **VALUES**

#### **KNOWN CULTURAL VALUES**

Refer to mana whenua.

#### **KEY RECREATIONAL VALUES**

- Connection
- Informal recreation general

#### **OTHER INFORMATION**

- A concept plan has been prepared for the park - the Metro Park West Revised Concept Proposal 2019.
- The park is surrounded by a number of streets (Butler Stoney Crescent, Bridal Place, Blake Greens, Desmond Road, Major Henry Greens,

Walter Crescent, Galbraith Greens, Bankside Road, Manuel Road, Percy Greens and Arbors Track) and reserves (Auger Lane Reserve, Blake Greens Reserve, Fennell Crescent to Millwater Parkway Accessway, Galbraith Greens Reserve, Grut Greens Reserve, Harris Reserve, Kelly Greens Reserve, Major Henry Greens Reserve, Metro Park - East, Millwater Park Playground Reserve, Millwater Parkway Bush Reserve, Moores Road Reserve, Percy Greens Reserve, Pioneer Rise Reserve, Portland Park Road Reserve, Stoney Homestead Silverdale, Whaley Greens Reserve.

#### **MANAGEMENT FOCUS**

Informal recreation, see 10.2

#### **MANAGEMENT PRINCIPLES**

Refer to Section 8

#### **GENERAL POLICIES**

Refer to Section 11

#### **MANAGEMENT INTENTIONS**

- Consider improving and developing recreational use, amenity, ecological enhancement and delivering on the aspirations and development concepts identified in <u>Metro Park West Revised</u> <u>Concept Proposal 2019.</u>
- 2. Take account of the impact on views from the park, particularly out to the Hauraki Gulf, when planning future planting and other park developments.

- Consider opportunities to improve and naturalise stormwater runoff through the park and combine this with recreation development where practical.
- 4. Consider opportunities to establish a formal vehicle connection between Bankside Drive and Butler Stoney Crescent and a park arrival area that includes car parking and access into to the park.
- 5. Consider activating the park though markets and other events.

# Millwater Park Playground Reserve

2 Botanical Drive Silverdale

No	appellation	ReserveClass	
1	Lot 805 DP	Recreation Reserve	
	429635		



# Millwater Park Playground Reserve

#### **VALUES**

//// Informal recreation

#### **KNOWN CULTURAL VALUES**

Refer to mana whenua.

#### **KEY RECREATIONAL VALUES**

- Connection
- Informal recreation general
- Play space

#### **OTHER INFORMATION**

- Access through the park links Millwater
   Parkway, Botanical Drive and Whares Court.
- Nearby parks include Arran Point Reserve,
   Blake Greens Reserve, Harris Reserve, Metro
   Park East, Metro Park West, Millwater

Parkway Bush Reserve and Moores Road Reserve.

#### **MANAGEMENT FOCUS**

Citrus Crescent

Park Area: 3844m<sup>2</sup>

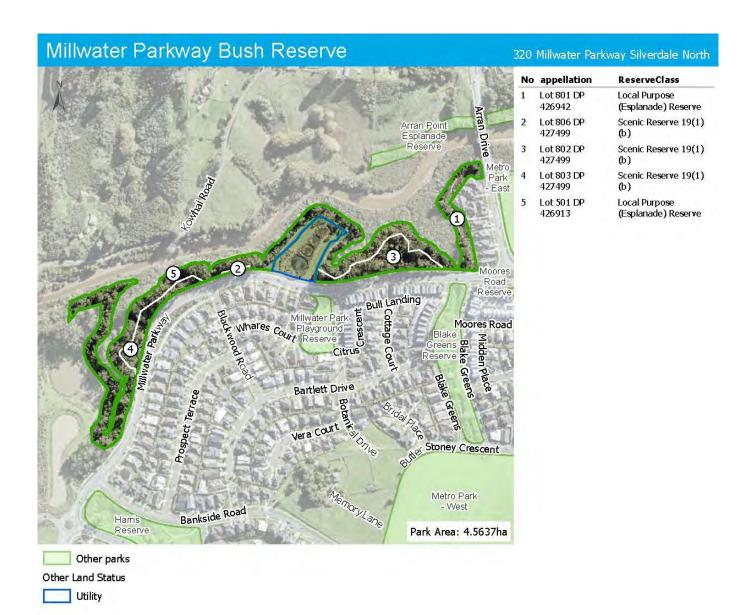
**Bull Landing** 

Informal recreation, see 10.2

#### **MANAGEMENT PRINCIPLES**

Refer to Section 8

#### **GENERAL POLICIES**



# **Millwater Parkway Bush Reserve**

#### **VALUES**

#### **KNOWN CULTURAL VALUES**

 Recorded archaeological sites of Māori origin refer to mana whenua.

#### **KEY RECREATIONAL VALUES**

- Connection
- Informal recreation general

#### **SIGNIFICANT NATURAL VALUES**

Native vegetation.

#### **OTHER INFORMATION**

 May be subject to coastal inundation during storm events.

- A pedestrian access alternative to the road edge footpath runs through a large portion of the park from Millwater Parkway to Arran Drive. This also forms part of the Te Ara Tahuna cycleway route.
- Arran Point Reserve, Blake Greens Reserve, Harris Reserve, Kelly Greens Reserve, Major Henry Greens Reserve, Metro Park – East, Metro Park – West, Millwater Park Playground Reserve and Moores Road Reserve are nearby.
- Lot 701 DP 427499 has a primary stormwater management function which is the responsibility of council's stormwater

management team and is out of scope of this plan.

#### **MANAGEMENT PRINCIPLES**

Refer to Section 8

#### **GENERAL POLICIES**

Refer to Section 11

#### **MANAGEMENT INTENTIONS**

1. Actively protect and enhance natural values within the park particularly native vegetation, wildlife and associated ecosystems.

- 2. Encourage initiatives and consider opportunities that deliver on (implement) the Orewa Estuary Te Ara Tahuna Community Restoration Plan 2017.
- 3. Consider opportunities to improve connections through the park and deliver on the Hibiscus and Bays Greenways / Local Paths Plan 2016.



#### **Moana Reserve**

#### **VALUES**

#### **KNOWN CULTURAL VALUES**

 Area of cultural significance - refer to mana whenua.

#### **KEY RECREATIONAL VALUES**

- Beach access
- Informal recreation general
- Water based activities

#### **HERITAGE VALUES**

 Historic Structure - Military Pillbox (CHI No.13671).

#### **OTHER INFORMATION**

- May be subject to coastal inundation during storm events.
- The park is a key connection and visual linkage between the Orewa town centre and Orewa Beach.
- The northern boundary of the park also connects to Orewa Marine Parade Reserve.
- Centreway & Florence Avenue Reserve,
   Moenui Avenue Reserve, Orewa Reserve and
   Remembrance Reserve are nearby.

#### **MANAGEMENT FOCUS**

Coastal, see 10.1

#### **MANAGEMENT PRINCIPLES**

Refer to Section 8

#### **GENERAL POLICIES**

Refer to Section 11

#### **MANAGEMENT INTENTION**

1. Consider location of a lifeguard tower at the park that supports the Orewa Beach Surf Lifesaving Club extending their formal service along the length of Orewa Beach.



# **Moenui Avenue Reserve**

#### **VALUES**

#### **KNOWN CULTURAL VALUES**

Refer to mana whenua.

#### **KEY RECREATIONAL VALUES**

- Beach access
- Connection
- Informal recreation general

#### **OTHER INFORMATION**

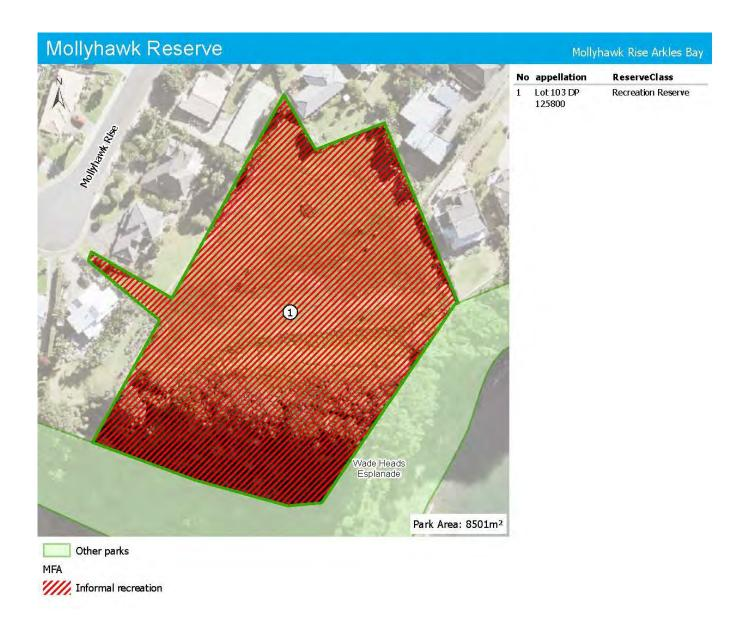
- May be subject to coastal inundation during storm events.
- The park is part of a network of parks that provide foreshore amenity and public access to Orewa Beach from Hibiscus Coast Highway.

Nearby parks include Centreway Reserve,
 Moana Reserve, Orewa Marine Parade Reserve and Orewa Reserve.

#### **MANAGEMENT PRINCIPLES**

Refer to Section 8

#### **GENERAL POLICIES**



# **Mollyhawk Reserve**

#### **VALUES**

#### **KNOWN CULTURAL VALUES**

 Area of cultural significance including Pā site ring ditch (CHI No. 6794) adjoins Wade Heads Esplanade - refer to mana whenua.

#### **KEY RECREATIONAL VALUES**

- Connection
- Informal recreation general

#### **SIGNIFICANT NATURAL VALUES**

WF4 Pohutukawa puriri broadleaved forest.

#### **OTHER INFORMATION**

- Exposed coastal cliffs form the seaward boundary of the park and are prone to instability and slips.
- Access through the park links Mollyhawk Rise with Palm Cove via a road / accessway, which is subject to the Local Government Act 2002.
- Ferry Road / Hawaiian Parade Junction Reserve and Wade Heads Esplanade are nearby.

#### **MANAGEMENT FOCUS**

Informal recreation, see 10.2

#### **MANAGEMENT PRINCIPLES**

#### **GENERAL POLICIES**

Refer to Section 11

#### **MANAGEMENT INTENTIONS**

- 1. Actively protect and enhance natural values within the park particularly native vegetation including pohutukawa, puriri broadleaved forest along the park's coastal cliff edge, wildlife and associated ecosystems.
- 2. Protect the natural character and cultural heritage associated with the park, including the ring ditch Pā site, particularly when considering future development or park enhancement.



#### **Moores Road Reserve**

#### **VALUES**

#### **KNOWN CULTURAL VALUES**

Refer to mana whenua.

#### **KEY RECREATIONAL VALUES**

- Connection
- Informal recreation general

#### **OTHER INFORMATION**

- Access through this park links Arran Drive, Millwater Parkway, Rilston Lane, Moores Road, Kettlewell Drive and Desmond Road.
- Nearby parks include Arran Point Reserve, Blake Greens Reserve, Major Henry Greens Reserve, Metro Park - East, Metro Park -

West, Millwater Park Playground Reserve, Millwater Parkway Bush Reserve and Portland Park Road Reserve.

#### **MANAGEMENT FOCUS**

Informal recreation, see 10.2

#### **MANAGEMENT PRINCIPLES**

Refer to Section 8

#### **GENERAL POLICIES**



ReserveClass 1 Lot 279 DP 40296 Recreation Reserve

### **Moreton Drive Bush Reserve**

#### **VALUES**

#### **KNOWN CULTURAL VALUES**

Refer to mana whenua.

environment

#### **KEY RECREATIONAL VALUE**

Informal recreation - general

#### **SIGNIFICANT NATURAL VALUES**

CL1 Pohutukawa treeland flaxland rockland.

#### **OTHER INFORMATION**

- May be subject to coastal inundation during storm events.
- The adjacent stream mouth has moved northward. As a result, a portion of the park

- may now be located in the common marine and coastal area (CMCA).
- Swann Beach Reserve is adjacent to the park. Other nearby reserves are Manly Park and Shuttleworth Reserve.

#### **MANAGEMENT FOCUS**

Protection of the natural environment, see

#### **MANAGEMENT PRINCIPLES**

Refer to Section 8

#### **GENERAL POLICIES**



Reserve, Roberta Crescent Reserve and Waldorf Reserve are all nearby.

28 Ngahere Views Orewa

ReserveClass

# **Ngahere Jelas Reserve**

#### **VALUES**

#### **KNOWN CULTURAL VALUES**

Refer to mana whenua.

#### **OTHER INFORMATION**

- Access through the park links Ngahere Views and West Hoe Heights.
- Alice Eaves Scenic Reserve, Ascot Way Reserve, Forest Glen Esplanade, Kensington Drive Reserve, Landmark Terrace Reserve, Nukumea Common Reserve, Parkside Drive Reserve, Puriri Boulevard Reserve, Puriri Bush

#### **MANAGEMENT FOCUS**

Informal recreation, see 10.2

#### **MANAGEMENT PRINCIPLES**

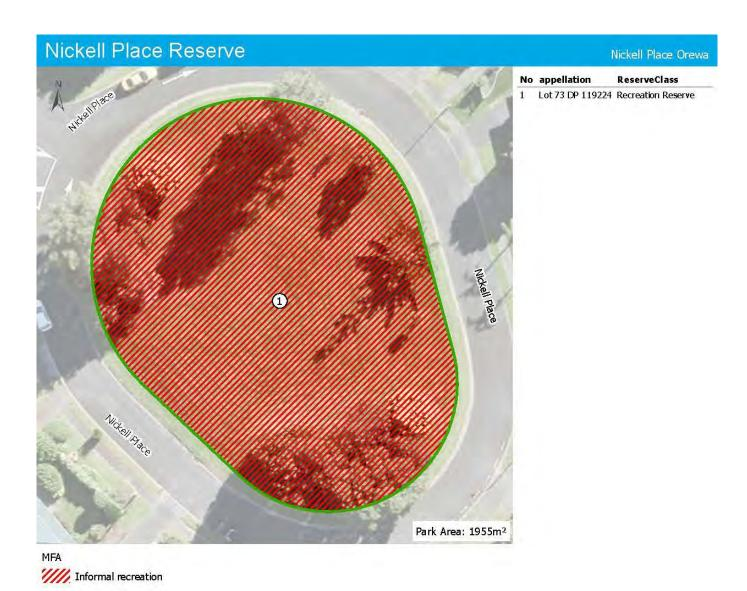
Refer to Section 8

#### **GENERAL POLICIES**

Refer to Section 11

#### **KEY RECREATIONAL VALUE**

Informal recreation - general



# **Nickell Place Reserve**

#### **VALUES**

#### **KNOWN CULTURAL VALUES**

Refer to mana whenua.

#### **KEY RECREATIONAL VALUE**

• Informal recreation – general

#### **OTHER INFORMATION**

Centreway Reserve, Crampton Court Reserve, Grant Park, Lakeside Reserve, Maygrove Esplanade Reserve, Maygrove Reserve, Riverside Road Esplanade Reserve, Settlers Grove Reserve (Eastern) and Settlers Grove Reserve (Western) and Te Motu-o-Marae-Ariki (Crocodile Island) are all nearby.

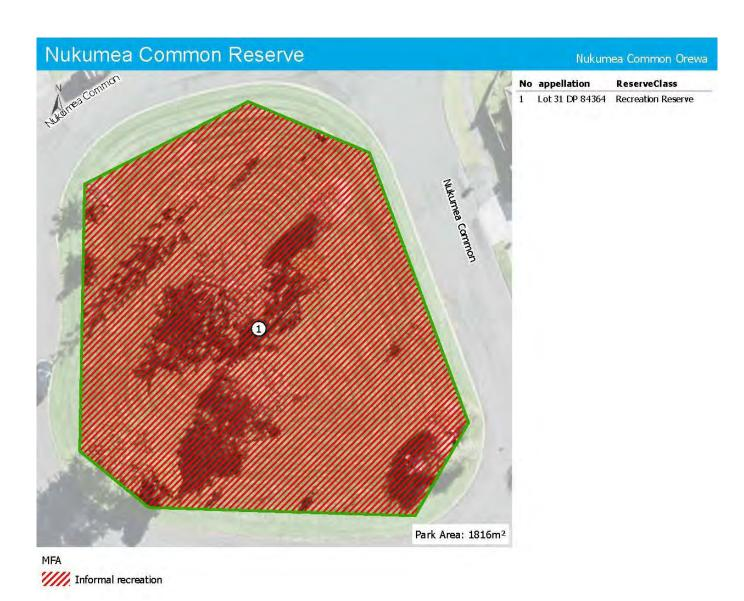
#### **MANAGEMENT FOCUS**

Informal recreation, see 10.2

#### **MANAGEMENT PRINCIPLES**

Refer to Section 8

#### **GENERAL POLICIES**



# **Nukumea Common Reserve**

#### **VALUES**

#### **KNOWN CULTURAL VALUES**

Refer to mana whenua.

#### **KEY RECREATIONAL VALUES**

Informal recreation - general

#### **OTHER INFORMATION**

Ascot Way Reserve, Brunton Park Reserve, Kensington Drive Reserve, Landmark Terrace Reserve, Ngahere Jelas Reserve, Parkside Drive Reserve, Puriri Boulevard Reserve, Puriri Bush Reserve and Victor Eaves Park are all nearby.

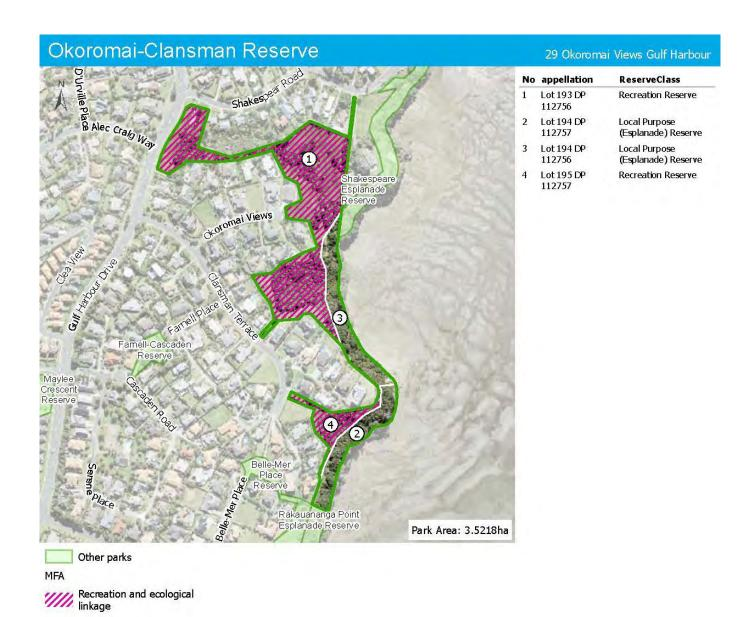
#### **MANAGEMENT FOCUS**

• Informal recreation, see 10.2

#### **MANAGEMENT PRINCIPLES**

Refer to Section 8

#### **GENERAL POLICIES**



# Okoromai - Clansman Reserve

#### **VALUES**

#### **KNOWN CULTURAL VALUES**

Refer to mana whenua.

#### **KEY RECREATIONAL VALUES**

- Connection
- Informal recreation general

#### **SIGNIFICANT NATURAL VALUES**

- VS3 Manuka kanuka scrub.
- WF4 Pohutukawa puriri broadleaved forest.

#### **OTHER INFORMATION**

- May be subject to coastal inundation during storm events.
- Access through the park links Okoromai Views, Clansman Terrace and Shakespear Road.
- The southern boundary of the park connects to Belle-Mer Reserve and the Rakauanga Point Esplanade Reserve.
- Dacre Grove Reserve, Double Bay Place Reserve, Everard Reserve, Farnell-Cascaden Reserve, Island View Drive Gulf Harbour, Maylee Crescent Reserve and Shakespeare Esplanade Reserve are also nearby.

#### **MANAGEMENT FOCUS**

Recreation and ecological linkage, see 10.4 Note: The management focus only applies to the land classified recreation reserve under the Reserves Act 1977

#### **MANAGEMENT PRINCIPLES**

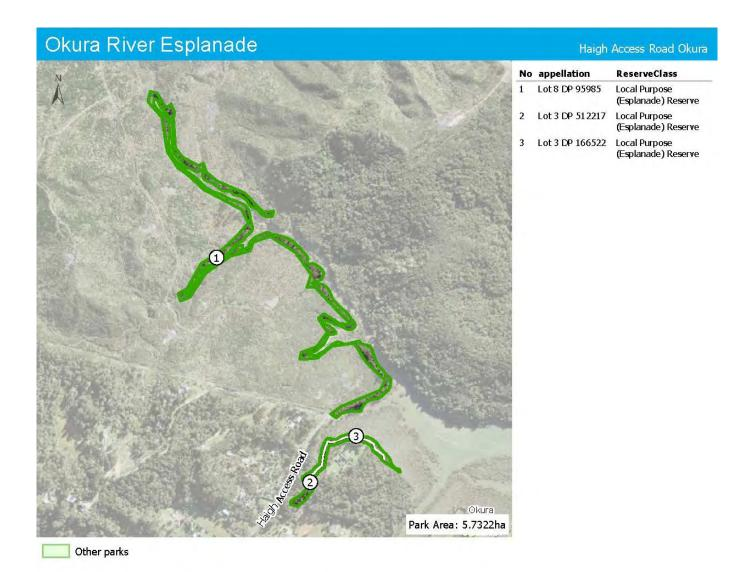
Refer to Section 8

#### **GENERAL POLICIES**

Refer to Section 11

#### **MANAGEMENT INTENTION**

 Actively protect and enhance natural values within the park particularly native vegetation including Pohutukawa, Puriri broadleaved forest and manuka kanuka scrub, wildlife and associated ecosystems.



# **Okura River Esplanade**

#### **VALUES**

#### **KNOWN CULTURAL VALUES**

 Recorded archaeological sites of Māori origin refer to mana whenua.

#### **SIGNIFICANT NATURAL VALUES**

- SA1 Mangrove forest scrub.
- VS2 Kanuka scrub forest.
- VS5 Broadleaved scrub forest.

#### **OTHER INFORMATION**

- May be subject to coastal inundation during storm events.
- Okura River Esplanade is an extensive esplanade reserve following the Okura Estuary edge between the Department of Conservation owned Okura Estuary Scenic

Reserve and Haigh Access Road. The park also includes a disconnected secondary stretch of esplanade reserve south of the Haigh Access Road.

#### **MANAGEMENT PRINCIPLES**

Refer to Section 8

#### **GENERAL POLICIES**

# Orewa Estuary South Bridge Esplanade Reserve

Hibiscus Coast Highway Orewa



No	appellation	ReserveClass
1	Lot 5 DP 54513	Local Purpose (Esplanade) Reserve

# Orewa Estuary South Bridge Esplanade Reserve

#### **VALUES**

#### **KNOWN CULTURAL VALUES**

Refer to mana whenua.

#### **KEY RECREATIONAL VALUES**

- Connection
- Informal recreation general

#### **OTHER INFORMATION**

- May be subject to coastal inundation during storm events.
- Te Ara Tahuna Cycleway route passes through the park.
- To the west the park and cycleway connects with Pohutukawa Reserve and to the east the path under the Orewa Estuary Bridge connects to Amorino Reserve.
- While Auckland Council maintains a large area of the adjacent road reserve as part of the

park, this is under the jurisdiction of Auckland Transport, and out of scope of this plan. The general policies and provisions of this plan will guide the local board's position and any future input into management or development of this area where it is sought.

#### **MANAGEMENT PRINCIPLES**

Refer to Section 8

#### **GENERAL POLICIES**

Refer to Section 11

#### **MANAGEMENT INTENTION**

 Encourage initiatives and consider opportunities that deliver on (implement) the Orewa Estuary Te Ara Tahuna Community Restoration Plan 2017.



#### **Orewa Marine Parade Reserve**

#### **VALUES**

#### **KNOWN CULTURAL VALUES**

 Area of cultural significance – refer to mana whenua.

#### **KEY RECREATIONAL VALUES**

- Connection
- Informal recreation general

#### **SIGNIFICANT NATURAL VALUES**

Dune ecosystem.

#### **OTHER INFORMATION**

- Te Araroa (New Zealand's Trail) route passes through the park.
- The park includes three disconnected esplanade reserve land parcels adjoining

- Orewa beach. The land parcel Section 1 SO 64794 adjoins Arundel Reserve at the northern end of Orewa Beach and Section 2 SO 64797 adjoins Moana Reserve further along the beach. Section 1 SO 64797 and Section 2 SO 64797 are separated by unformed legal road.
- Reserve, Centreway & Florence Avenue
  Reserve, Forest Glen Esplanade, Hatfields
  Beach Reserve, Kinloch Reserve, Moenui
  Avenue Reserve, Orewa North Lookout, Orewa
  Reserve, Puriri Bush Reserve, Remembrance
  Reserve and Victor Eaves Park are also
  nearby.

- Coastal hazards have eroded large portions of all the land parcels that make up the park. As a result, despite historic coastal protection structures extending along the sea frontage the width of the park has been significantly reduced and the majority of the former land in the parcels may now be located in the common marine and coastal area (CMCA).
- There are formalised easements over the park from Kohu Street and Marine View where residents access over the esplanade reserve via formed driveways to private property.

#### **KEY MANAGEMENT ISSUE**

 Susceptible to coastal erosion that causes significant damage to dunes, parkland, threatens park assets and impacts access to and along the foreshore.

#### **MANAGEMENT PRINCIPLES**

Refer to Section 8

#### **GENERAL POLICIES**



#### **Orewa North Lookout**

#### **VALUES**

#### **KNOWN CULTURAL VALUES**

 Area of cultural significance - refer to mana whenua.

#### **KEY RECREATIONAL VALUE**

Informal recreation - general

#### **SIGNIFICANT NATURAL VALUES**

CL1 Pohutukawa treeland flaxland rockland.

#### **HERITAGE VALUES**

 Historic Structure - Military Gun emplacement (CHI No.3032).

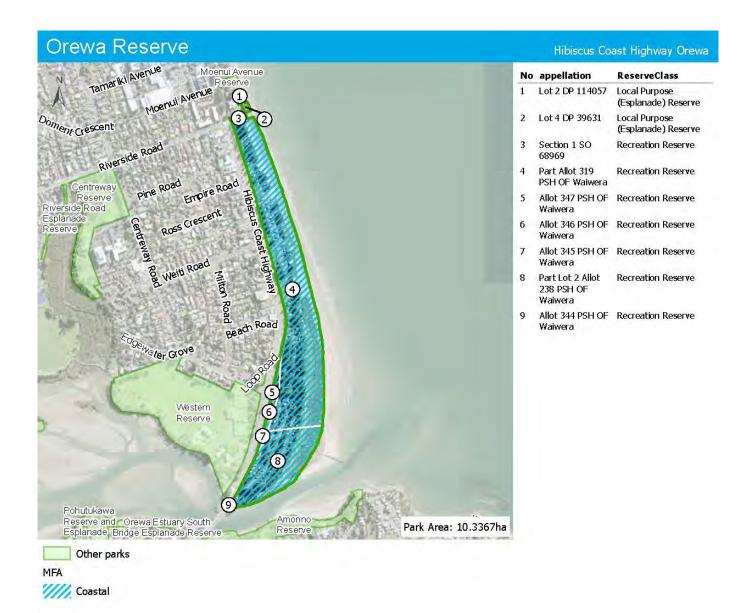
#### **OTHER INFORMATION**

- May be subject to coastal inundation during storm events.
- Alice Eaves Scenic Reserve, Arundel Reserve, Beachwood Drive Reserve, Forest Glen Esplanade, Hatfields Beach Reserve, Orewa Marine Parade Reserve and Puriri Bush Reserve are all nearby.

#### **MANAGEMENT PRINCIPLES**

Refer to Section 8

#### **GENERAL POLICIES**



#### **Orewa Reserve**

#### **LEASES & LICENCES**

Leases and licences are contemplated on the recreation reserve land for:

 Marine related recreation, education and safety activities including the Orewa Surf Lifesaving Club Inc (Pt Allot 319 Psh of Waiwera).

#### **VALUES**

#### **KNOWN CULTURAL VALUES**

 Area of cultural significance - refer to mana whenua.

#### **KEY RECREATIONAL VALUES**

Beach access

- Community events
- Connection
- Fitness and exercise activities
- Informal recreation general
- Play space
- Surf lifesaving
- Water based activities

#### SIGNIFICANT NATURAL VALUES

 Sensitive coastal dune system particularly at the southern end of the park adjacent to the campground.

#### **OTHER INFORMATION**

- The Orewa Beach Holiday Park with camping, glamping and cabins is located in the southern end of the park.
- Te Araroa (New Zealand's Trail) route passes through the park.
- Amorino Reserve, Centreway Reserve, Loop Road Reserve, Moana Reserve, Moenui Avenue Reserve, Orewa Estuary South Bridge Esplanade Reserve, Orewa Marine Parade Reserve, Pohutukawa Reserve and Esplanade and Western Reserve are all nearby.
- Coastal processes have caused erosion along the foreshore of the northern half of the park and as a result a portion of this may now be located in the common marine and coastal area (CMCA).

#### **KEY MANAGEMENT ISSUES**

- Subject to coastal inundation during storm events.
- 2. Balancing the high number and frequency of events held at the park and the impact on the experience of casual park users, park facilities and ability for grass areas to recover.
- 3. Growing surf lifesaving club with increasing requirements for storage and space to carry out their core and ancillary activities.
- 4. Demand for space and competing use between water-based activities that utilise the park in conjunction with the beach and ocean. For example: swimmers, kite surfers and surf lifesaving club activities.
- 5. Wind-blown sand build-up on path, playground, road and carpark surfaces.
- 6. Unauthorised freedom camping in parking areas conflicts with the established pay to stay campground located at the southern end of the park. It also increases pressure on car parking space that is already in high demand by park users. Other issues include noise, litter and unhygienic use of the public facilities for dish washing, personal bathing and laundry.

#### **MANAGEMENT FOCUS**

Coastal, see 10.1
 Note: The management focus only applies to the land

classified recreation reserve under the Reserves Act 1977

#### MANAGEMENT PRINCIPLES

Refer to Section 8

#### **GENERAL POLICIES**

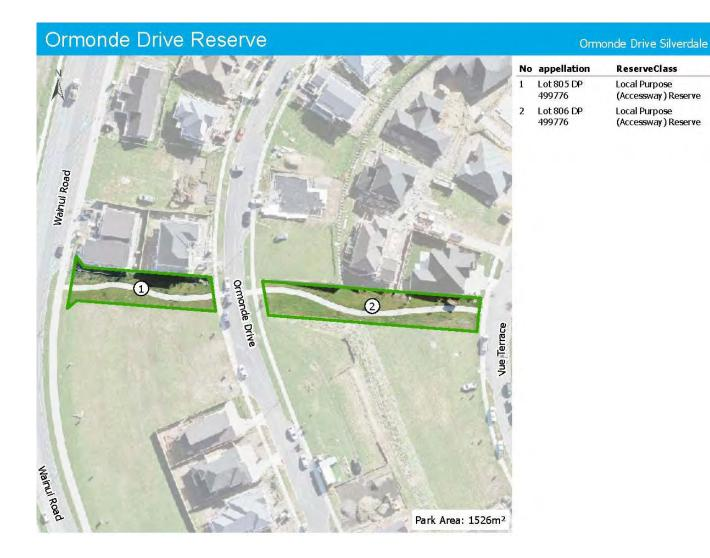
Refer to Section 11

#### **MANAGEMENT INTENTIONS**

- 1. Manage Orewa Reserve as a coastal park that provides a destination recreation experience with a wide variety of activities and events.
- 2. Consider opportunities to minimise conflict between recreational use of the foreshore, beach and ocean, including the allocation of space or time for certain activities and improving direct access between the park and the beach.
- 3. Encourage temporary sporting and cultural events, with an emphasis on water related activities, while not detracting from casual user's recreation experience.
- 4. Consider implementing event free rest periods for parts of the park, or the whole park, to enable parkland to recover and protect casual use of the park during peak summer periods.
- 5. Continue to provide a 'classic' Kiwi holiday park experience within the existing campground including overnight accommodation options ranging from camping to cabins.
- 6. Protect and enhance the important dune and estuarine values of the reserve particularly adjacent to the campground.
- 7. Consider opportunities to improve the park layout and function to enhance the destination recreation experience for all park users. For example, the potential reconfiguration of car parking and green space.
- 8. Recognise the benefit of the ongoing operation of the surf lifesaving service to the community and park management.
- 9. Acknowledge the surf club's aspiration to develop a new facility within the park that extends beyond their current footprint and

includes a cafe, ensuring consideration is given to:

- a. the potential impact of coastal, and
- b. not detracting from the park's character or casual recreational use.
- 10. Support temporary overnight accommodation at the surf club for on duty lifeguards to maintain an effective lifesaving and emergency response service.
- 11. Work with Auckland Transport to determine the safest pedestrian access points from the Hibiscus Coast Highway when planning internal park pathways.



# **Ormonde Drive Reserve**

#### **VALUES**

#### **KEY RECREATIONAL VALUES**

Connection

#### **MANAGEMENT PRINCIPLES**

Refer to Section 8

#### **GENERAL POLICIES**

Refer to Section 11

#### **OTHER INFORMATION**

- The park connects Wainui Road, Ormonde Drive and Vue Terrace.
- Croix Green Reserve is to the east.

#### **VALUES**

#### **KNOWN CULTURAL VALUES**

- Refer to mana whenua.
- Informal recreation general

# Otanerua Reserve Otanerua Road Park Area: 1.0749ha

#### **Otanerua Reserve**

#### **VALUES**

#### **KNOWN CULTURAL VALUES**

Refer to mana whenua.

#### **KEY RECREATIONAL VALUES**

- Informal recreation general
- Walking trails

#### **SIGNIFICANT NATURAL VALUES**

 Mature stand of kanuka and a variety of other native lowland coastal vegetation.

#### **OTHER INFORMATION**

- May be subject to coastal inundation during storm events.
- Otanerua Stream runs along the park's northern boundary.
- The Hibiscus and Bays Greenways / Local Paths Plan 2016 identifies a potential

greenway connection through the park from Otanerua Road to link with future trails on the northern side of Otanerua Stream. The Alice Eaves Scenic Reserve to Hatfields Path is one of seven high priority greenway connections for Hibiscus and Bays.

Otanerua Road Hatfields Beach

Lot 29 DP 41598 Scenic Reserve 19(1)

ReserveClass

No appellation

Hatfields Beach Reserve is to the east.

#### **MANAGEMENT PRINCIPLES**

Refer to Section 8

#### **GENERAL POLICIES**

Refer to Section 11

#### **MANAGEMENT INTENTION**

 Consider opportunities to improve connections through the park and deliver on the Hibiscus and Bays Greenways / Local Paths Plan 2016

No	appellation	ReserveClass
1	Section 1 SO	Local Purpose
	381155	(Lookout) Reserve
2	Part Lot 363 DP	Local Purpose
	17817	(Lookout) Reserve

A soad		
A Brixton Road	A STATE OF THE STA	
	1)	18
	The second second	The second
***		100
	2	
		The Park
	10 PM	> //
		Leaf Place
1.6		Park Area: 1459m²

# **Owens Lookout Reserve**

#### **VALUES**

#### **KNOWN CULTURAL VALUES**

Refer to mana whenua.

#### **KEY RECREATIONAL VALUES**

- Connection
- Informal recreation general

#### **OTHER INFORMATION**

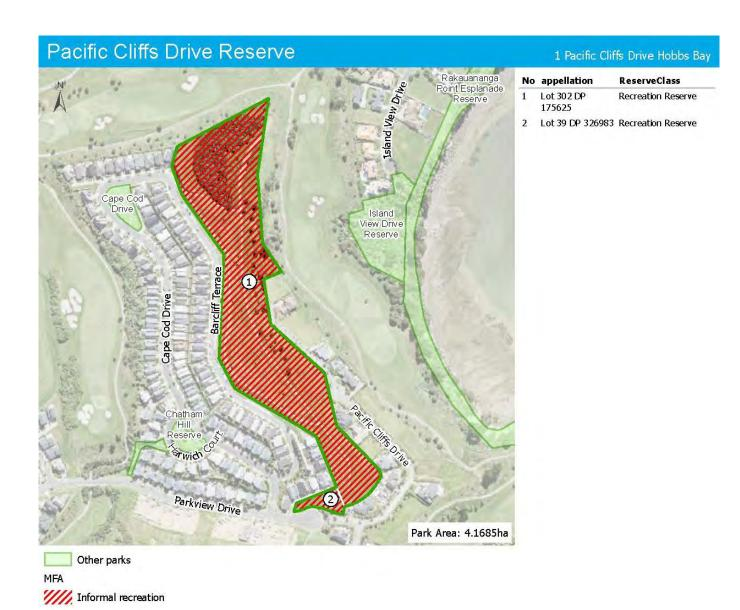
 Access through the park links Brixton Road and Rawhiti Road.

- Also known as Brixton Lookout Reserve or Garden Reserve.
- Nearby parks are Brandon Reserve, Manly Park and The Esplanade - Manly Beachfront (East).

#### **MANAGEMENT PRINCIPLES**

Refer to Section 8

#### **GENERAL POLICIES**



# **Pacific Cliffs Drive Reserve**

#### **VALUES**

#### **KNOWN CULTURAL VALUES**

Refer to mana whenua.

#### **KEY RECREATIONAL VALUES**

- Connection
- Informal recreation general

#### **OTHER INFORMATION**

- Access through the park links Parkview Drive, Barcliff Terrace and Cape Cod Drive.
- The park adjoins the Gulf Harbour Country Club golf course along the north and eastern boundary.

Belle-Mer Place Reserve, Cape Cod Drive Reserve, Chatham Hill Reserve, Island View Drive Gulf Harbour, Island View Drive Reserve, Pinecrest Drive Reserve and Rakauananga Point Esplanade Reserve are all nearby.

#### **MANAGEMENT FOCUS**

Informal recreation, see 10.2

#### **MANAGEMENT PRINCIPLES**

Refer to Section 8

#### **GENERAL POLICIES**



#### **Pacific Parade Coastal Reserve**

#### **VALUES**

#### **KNOWN CULTURAL VALUES**

 Area of cultural significance - refer to mana whenua.

#### **KEY RECREATIONAL VALUES**

- Beach access
- Connection
- Informal recreation general

#### **SIGNIFICANT NATURAL VALUES**

- CL1 Pohutukawa treeland flaxland rockland.
- WF4 Pohutukawa puriri broadleaved forest.

#### OTHER INFORMATION

- May be subject to coastal inundation during storm events.
- Exposed coastal cliffs are prone to instability and slips. Portions of the park have eroded and are now located in the common marine and coastal area (CMCA).
- The park adjoins Fisherman's Reserve to the west and Shakespear Regional Park to the east. Access to the shoreline is available at the eastern end of the park.
- Access through this park links Fisherman's Cove Road and various park entrances on Pacific Parade and Whangaparaoa Road (via Fisherman's Rock Reserve)

#### **MANAGEMENT FOCUS**

Recreation and ecological linkage, see 10.4 Note: The management focus only applies to the land classified recreation reserve under the Reserves Act 1977.

#### **MANAGEMENT PRINCIPLES**

Refer to Section 8

#### **GENERAL POLICIES**

Refer to Section 11

#### **MANAGEMENT INTENTIONS**

1. Actively protect and enhance natural values within the park particularly native vegetation as described in the significant natural values above, wildlife and associated ecosystems.



38 Palmgreen Court Stanmore Bay

No appellation ReserveClass
Lot 72 DP 326475 Recreation Reserve
Lot 37 DP 156896 Recreation Reserve

3 Lot 71 DP 326475 Recreation Reserve

# Palmgreen Reserve and Rata Road Accessway

#### **VALUES**

linkage

#### **KNOWN CULTURAL VALUES**

Recreation and ecological

Refer to mana whenua.

#### **KEY RECREATIONAL VALUES**

- Connection
- Informal recreation general

# SIGNIFICANT Natural watercourse and native riparian vegetation.

#### **OTHER INFORMATION**

Access through the park links Palmgreen
 Crescent, Red Hibiscus Road and Rata Road.

Barwick Reserve, Elan Reserve, Link Crescent Reserve, Stanmore Bay Park and Whangaparaoa Community Centre are nearby.

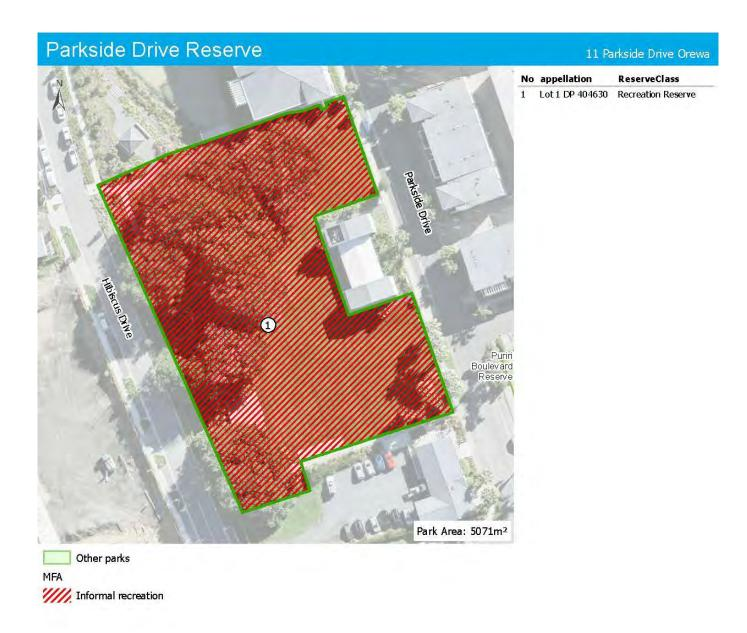
#### **MANAGEMENT FOCUS**

Recreation and ecological linkage, see 10.4

#### **MANAGEMENT PRINCIPLES**

Refer to Section 8

#### **GENERAL POLICIES**



# **Parkside Drive Reserve**

#### **VALUES**

#### **KNOWN CULTURAL VALUES**

Refer to mana whenua.

#### **KEY RECREATIONAL VALUES**

- Connection
- Informal recreation general

#### **OTHER INFORMATION**

- The park is situated between Parkside Drive and Hibiscus Drive.
- Alice Eaves Scenic Reserve, Brunton Park Reserve, Forest Glen Esplanade, Kensington Drive Reserve, Landmark Terrace Reserve,

Ngahere Jelas Reserve, Nukumea Common Reserve, Puriri Boulevard Reserve, Puriri Bush Reserve, Roberta Crescent Reserve and Victor Eaves Park are all nearby.

#### **MANAGEMENT FOCUS**

Informal recreation, see 10.2

# **MANAGEMENT PRINCIPLES**

Refer to Section 8

#### **GENERAL POLICIES**



# **Percy Greens Reserve**

#### **VALUES**

#### **KNOWN CULTURAL VALUES**

Refer to mana whenua.

#### **KEY RECREATIONAL VALUE**

Connection

#### **OTHER INFORMATION**

- Access through the park links Metro Park West and Harris Reserve.
- Access through this park also links to Bankside Road, Percy Greens, Auger Lane, Whaley Greens, Madison Terrace, Ridgedale Road and Wisteria Lane.

Auger Lane Reserve, Galbraith Greens Reserve, Grut Greens Reserve, Kelly Greens Reserve, Major Henry Greens Reserve, Pioneer Rise Reserve and Whaley Greens Reserve are all nearby.

#### **MANAGEMENT FOCUS**

Recreation and ecological linkage, see 10.4

#### **MANAGEMENT PRINCIPLES**

Refer to Section 8

#### **GENERAL POLICIES**



# **Pinecrest Drive Reserve**

#### **VALUES**

## **KNOWN CULTURAL VALUES**

Refer to mana whenua.

#### **KEY RECREATIONAL VALUE**

Informal recreation - general

# **SIGNIFICANT NATURAL VALUES**

Native vegetation.

#### **OTHER INFORMATION**

- Adjoins Rakauananga Point Esplanade.
- Reserve along the seaward boundary.

#### **MANAGEMENT PRINCIPLES**

Refer to Section 8

#### **GENERAL POLICIES**

Refer to Section 11

#### **MANAGEMENT INTENTION**

1. Actively protect and enhance natural values within the park particularly native vegetation, wildlife and associated ecosystems.



# **Pioneer Rise Reserve**

#### **VALUES**

## **KNOWN CULTURAL VALUES**

Refer to mana whenua.

#### **KEY RECREATIONAL VALUES**

- Connection
- Informal recreation general

## **OTHER INFORMATION**

- Access through this park links Miller Rise, Pioneer Rise, and Manuel Road.
- Auger Lane Reserve, Galbraith Greens Reserve, Grut Greens Reserve, Harris Reserve, Metro Park - East, Metro Park - West, Percy Greens Reserve and Whaley Greens Reserve are all nearby.

#### **MANAGEMENT PRINCIPLES**

ReserveClass

Local Purpose (Accessway) Reserve

Local Purpose (Accessway) Reserve

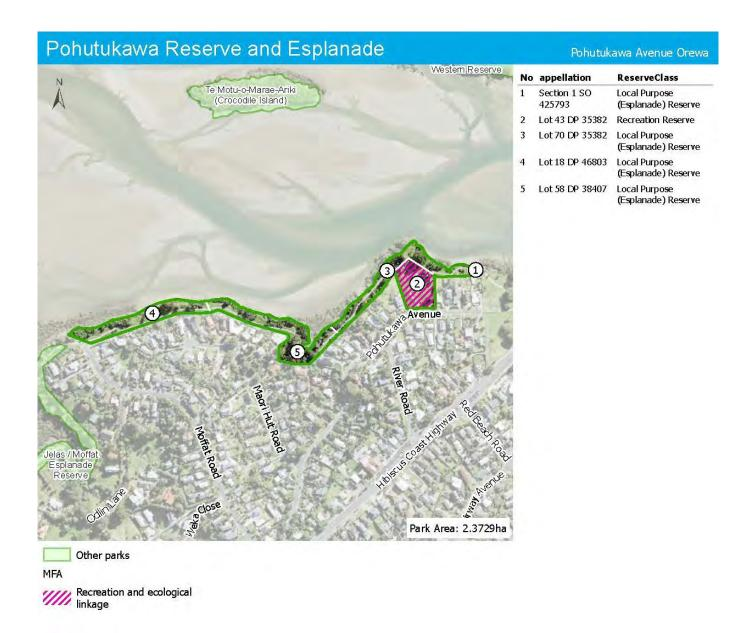
Lot 818 DP

472234 Lot 819 DP

472234

Refer to Section 8

#### **GENERAL POLICIES**



# **Pohutukawa Reserve and Esplanade**

#### **VALUES**

#### **KNOWN CULTURAL VALUES**

 Recorded archaeological sites of Māori origin refer to mana whenua.

#### **KEY RECREATIONAL VALUES**

- Connection
- Cycling
- Informal recreation general
- Shared paths

#### **SIGNIFICANT NATURAL VALUES**

Significant wading bird area.

#### OTHER INFORMATION

- May be subject to coastal inundation during storm events.
- Te Araroa (New Zealand's Trail) route passes through the park.
- Te Ara Tahuna Cycleway route runs through the park next to the Orewa River linking Moffat Road and Pohutukawa Avenue. It continues over the adjoining unformed legal road to Orewa South Bridge Esplanade Reserve to the east and Jelas / Moffat Esplanade Reserve to the west.

#### **MANAGEMENT FOCUS**

 Recreation and ecological linkage, see 10.4
 Note: The management focus only applies to the land classified recreation reserve under the Reserves Act 1977

#### **MANAGEMENT PRINCIPLES**

Refer to Section 8

# **GENERAL POLICIES**

Refer to Section 11

#### **MANAGEMENT INTENTION**

- Consider opportunities to link and extend any future fitness network along Te Ara Tahuna Cycle way and Orewa Estuary loop.
- 2. Support initiatives and consider opportunities that deliver on (implement) the Orewa Estuary Te Ara Tahuna Community Restoration Plan 2017.



# **Polkinghorne Reserve**

#### **VALUES**

#### **KNOWN CULTURAL VALUES**

Refer to mana whenua.

#### **OTHER INFORMATION**

- Named for the early settler family Polkinghorne.
- Arkles Bay Beachfront Reserve, Arkles Strand Esplanade Reserve, Edith Hopper Park, Elan Reserve, Link Crescent Reserve, McKenzie Avenue Reserve and Whangaparaoa Community Centre are all nearby.

#### **MANAGEMENT FOCUS**

Informal recreation, see 10.2

722 Whangaparaoa Road Manly

ReserveClass

Recreation Reserve

Recreation Reserve

Recreation Reserve

## **MANAGEMENT PRINCIPLES**

Refer to Section 8

## **GENERAL POLICIES**

Refer to Section 11

#### **KEY RECREATIONAL VALUES**

Informal recreation - general



# **Poplar Road Esplanade Reserve**

#### **VALUES**

#### **KNOWN CULTURAL VALUES**

 Area of cultural significance - refer to mana whenua.

#### SIGNIFICANT NATURAL VALUES

WF4 Pohutukawa puriri broadleaved forest.

#### **OTHER INFORMATION**

- May be subject to coastal inundation during storm events.
- Blue Heron Rise Esplanade, Karaka Cove, Shadon-Springtime Reserve and Weiti Views Reserve are all nearby.

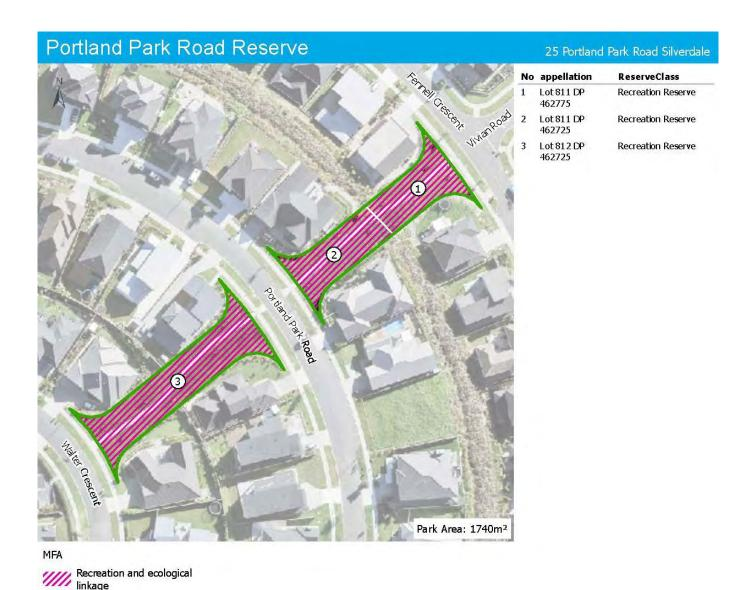
#### **MANAGEMENT FOCUS**

Recreation and ecological linkage, see 10.4 Note: The management focus only applies to the land classified recreation reserve under the Reserves Act 1977.

#### **MANAGEMENT PRINCIPLES**

Refer to Section 8

#### **GENERAL POLICIES**



# **Portland Park Road Reserve**

#### **VALUES**

#### **KNOWN CULTURAL VALUES**

Refer to mana whenua.

#### **KEY RECREATIONAL VALUES**

- Connection
- Informal recreation general

#### **OTHER INFORMATION**

- Access through this park links Walter Crescent, Portland Park Road, Fennell Crescent and Vivian Road.
- Blake Greens Reserve, Fennell Crescent to Millwater Parkway Accessway, Galbraith Greens Reserve, Major Henry Greens Reserve,

Metro Park – East, Metro Park – West, Moores Road Reserve and Stoney Homestead are all nearby.

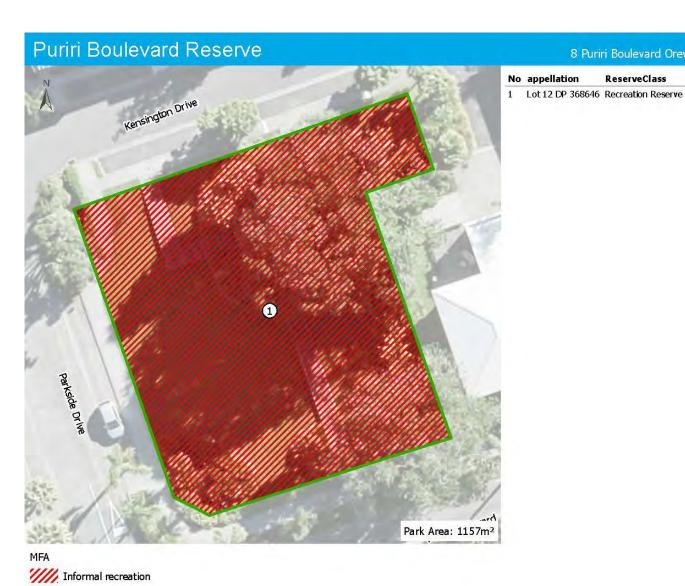
#### **MANAGEMENT FOCUS**

Recreation and ecological linkage, see 10.4

#### **MANAGEMENT PRINCIPLES**

Refer to Section 8

# **GENERAL POLICIES**



Common Reserve, Parkside Drive Reserve, Puriri Boulevard Reserve, Roberta Crescent Reserve and Victor Eaves Park are all nearby.

ReserveClass

# **Puriri Boulevard Reserve**

#### **VALUES**

#### **KNOWN CULTURAL VALUES**

Refer to mana whenua.

#### **KEY RECREATIONAL VALUES**

- Connection
- Informal recreation general

# **OTHER INFORMATION**

- Access through the park links Puriri Boulevard and Kensington Drive.
- Alice Eaves Scenic Reserve, Arundel Reserve, Brunton Park Reserve, Forest Glen Esplanade, Kensington Drive Reserve, Landmark Terrace Reserve, Ngahere Jelas Reserve, Nukumea

#### **MANAGEMENT FOCUS**

Informal recreation, see 10.2

#### **MANAGEMENT PRINCIPLES**

Refer to Section 8

# **GENERAL POLICIES**

# Puriri Bush Reserve 2 Perk Area: 8043m²

# **Puriri Bush Reserve**

#### **VALUES**

#### **KNOWN CULTURAL VALUES**

Refer to mana whenua.

#### **SIGNIFICANT NATURAL VALUES**

Native vegetation.

#### **OTHER INFORMATION**

Alice Eaves Scenic Reserve, Arundel Reserve, Brunton Park Reserve, Forest Glen Esplanade, Kensington Drive Reserve, Landmark Terrace Reserve, Ngahere Jelas Reserve, Nukumea Common Reserve, Parkside Drive Reserve, Puriri Boulevard Reserve, Roberta Crescent Reserve and Victor Eaves Park are all nearby.

#### **MANAGEMENT PRINCIPLES**

Refer to Section 8

#### **GENERAL POLICIES**

Refer to Section 11

#### **MANAGEMENT INTENTION**

 Actively protect and enhance natural values within the park particularly native vegetation, wildlife and associated ecosystems

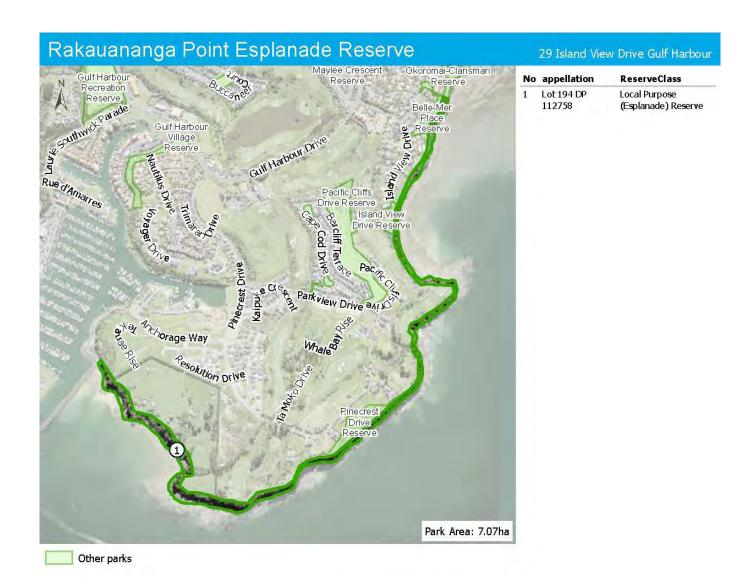
No appellation

Lot 9 DP 158749

2 Lot 36 DP 43768 Scenic Reserve 19(1)

ReserveClass

Scenic Reserve 19(1)



# Rakauananga Point Esplanade Reserve

#### **VALUES**

## **KNOWN CULTURAL VALUES**

Area of cultural significance including Pā sitering ditch (CHI No. 6792) adjoins Wade Heads
 Esplanade - refer to mana whenua.

#### SIGNIFICANT NATURAL VALUES

- CL1 Pohutukawa treeland flaxland rockland.
- WF4 Pohutukawa puriri broadleaved forest.

# **OTHER INFORMATION**

- May be subject to coastal inundation during storm events.
- Exposed coastal cliffs are prone to instability and slips. Portions of the esplanade reserve have eroded and may now be located in the common marine and coastal area (CMCA).

The park extends around the coastal cliffs from Gulf Harbour Marina to Okoromai Bay. Along its long extent it adjoins Pinecrest Drive Reserve and Island View Drive Reserve, it borders the Gulf Harbour Country Club golf course and to the north Okoromai-Clansman Reserve and Belle- Mar Place Reserve.

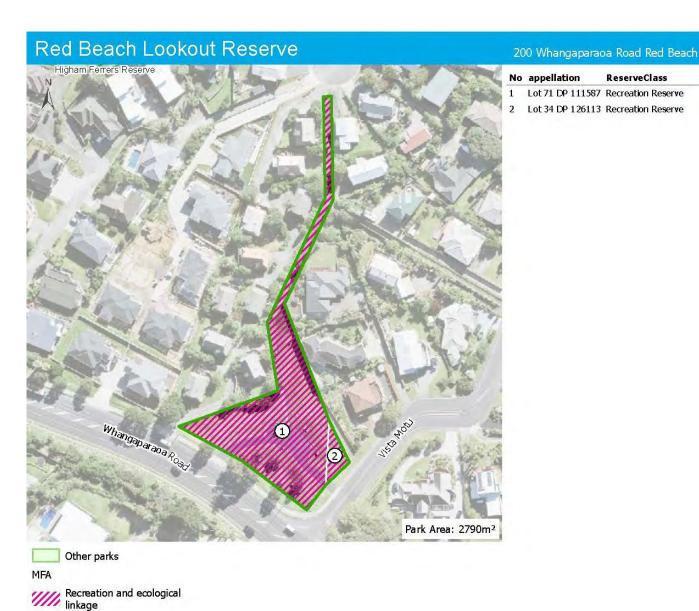
#### **MANAGEMENT PRINCIPLES**

Refer to Section 8

#### **GENERAL POLICIES**

# **MANAGEMENT INTENTION**

1. Actively protect and enhance natural values within the park particularly native vegetation described in the significant natural values section above, wildlife and associated ecosystems.



Gilshennan Reserve, Higham Ferrers Reserve,

ReserveClass

# **Red Beach Lookout Reserve**

# **VALUES**

#### **KNOWN CULTURAL VALUES**

Refer to mana whenua.

#### **KEY RECREATIONAL VALUES**

- Connection
- Informal recreation general

#### **OTHER INFORMATION**

Access through the park links Vista Motu, William Bayes Place and Whangaparaoa Road.

# Karaka Cove and Red Beach Park are nearby. **MANAGEMENT FOCUS**

Recreation and ecological linkage, see 10.4

#### **MANAGEMENT PRINCIPLES**

Refer to Section 8

#### **GENERAL POLICIES**



# **Red Beach Park**

#### **VALUES**

#### **KNOWN CULTURAL VALUES**

Refer to mana whenua.

#### **KEY RECREATIONAL VALUES**

- Connection
- Informal recreation general
- Organised sport
- Play space
- Shared paths

#### **OTHER INFORMATION**

- Access through the park links William Bayes
   Place, Esther Place and Marellen Drive.
- Bay Street Reserve, Chelverton Reserve, Gilshennan Reserve, Higham Ferrers Reserve, Marellen Drive Beach Reserve, Red Beach Lookout Reserve and Red Beach Waterfront Reserve are nearby.

#### **KEY MANAGEMENT ISSUE**

1. Poor drainage at the southern end of the park near the play space.

# **MANAGEMENT FOCUS (refer to map)**

- Organised sport and recreation, see 10.5
- Informal recreation, see 10.2

# **MANAGEMENT PRINCIPLES**

Refer to Section 8

#### **GENERAL POLICIES**

Refer to Section 11

#### **MANAGEMENT INTENTIONS**

- To maximise use of the sports playing field for competition and training purposes and in doing so contribute to the capacity of the Hibiscus and Bays sports park network.
- 2. Consider opportunities to expand the play offer particularly for older children and teens.



# **Red Beach Waterfront Reserve**

# **LEASES & LICENCES**

Current and contemplated leases and Licences within existing footprints for:

 Marine related recreation and education and safety activities including the Red Beach Surf Lifesaving Club (Lot 17 DP 19458).

#### **VALUES**

# **KNOWN CULTURAL VALUES**

 Area of cultural significance - refer to mana whenua.

## **KEY RECREATIONAL VALUES**

- Beach access
- Boat launching

- Community events
- Informal recreation general
- Surf lifesaving
- Water based activities

#### **OTHER INFORMATION**

- Coastal processes have eroded the park and as a result a portion of the park may now be located in the common marine and coastal area (CMCA).
- The adjacent road reserve on the seaward side of Ngapara Street provides a grassed area and parking that supports use of the park and beach.

Bay Street Reserve, Chelverton Reserve,
 Marellen Drive Beach Reserve and Red Beach
 Park are nearby.

#### **KEY MANAGEMENT ISSUES**

- There is limited parking to cater for the high use of the Red Beach waterfront and beach.
   This contributes to high vehicle movements at the road end in front of the surf club during summer presenting safety issues for pedestrians in the area.
- 2. The relatively small reserve has limited capacity to cater for further growth in surf club membership particularly regarding onsite parking and storage of surf club equipment.
- 3. Unauthorised freedom camping impacts on the limited car parking space.
- 4. Maintaining the condition of the open grassed area is a challenge due to the high level of use particularly from vehicles and equipment parking and maneuvering.

#### **MANAGEMENT FOCUS**

Coastal, see 10.1

#### **MANAGEMENT PRINCIPLES**

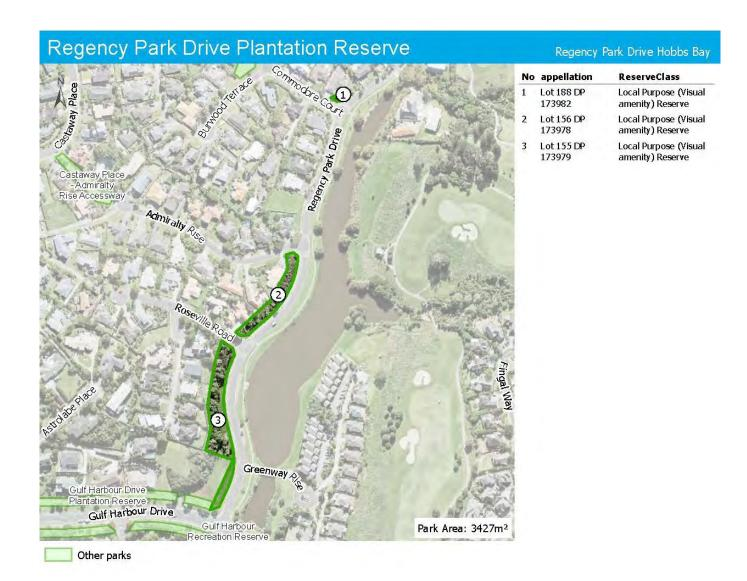
Refer to Section 8

#### **GENERAL POLICIES**

Refer to Section 11

#### **MANAGEMENT INTENTIONS**

- 1. Consider park use, maintenance and development opportunities that help maintain an effective lifesaving service operating from the park including fit for purpose facilities, access to the beach, park use and layout of the park.
- 2. Encourage alternative offsite options for nonsurf lifesaving activities and equipment storage unrelated or non- essential to surf lifesaving.
- 3. Consider opportunities to improve the durability and condition of the open grass area behind the public toilets.



# **Regency Park Drive Plantation Reserve**

#### **VALUES**

## **KNOWN CULTURAL VALUES**

- Refer to mana whenua.
- Burwood Reserve, Castaway Place Admiralty Rise Accessway, Fisherman's Rock Reserve, Gulf Harbour Drive Plantation Reserve, Gulf Harbour Recreation Reserve, Kensington Terrace Reserve, Laurie Southwick Parade, Pacific Parade Coastal Reserve and Regency Park Drive Reserve are nearby.

#### **MANAGEMENT PRINCIPLES**

Refer to Section 8


## **GENERAL POLICIES**

# Regency Park Drive Reserve

#### 68 Regency Park Drive Hobbs Bay

No	appellation	ReserveClass
1	Lot 160 DP	Recreation Reserve
	183252	

	Whangaparaoa Road	1
	1 0 0 0 0 0 0 0 0 0 0 0 0 0 0 0 0 0 0 0	-
		13.20
		De Villa
	1	100
Quit S		- A A
		-
	Park Area: 2755m <sup>2</sup>	



# **Regency Park Drive Reserve**

#### **VALUES**

#### **KNOWN CULTURAL VALUES**

Refer to mana whenua.

#### **KEY RECREATIONAL VALUES**

- Connection
- Informal recreation general

#### **OTHER INFORMATION**

- Access through this park links Regency Park Drive and Whangaparaoa Road.
- Burwood Reserve, Castaway Place Admiralty Rise Accessway, Fisherman's Rock Reserve, Pacific Parade Coastal Reserve and Regency Park Drive Plantation Reserve are nearby.

#### **MANAGEMENT FOCUS**

Informal recreation, see 10.2

# **MANAGEMENT PRINCIPLES**

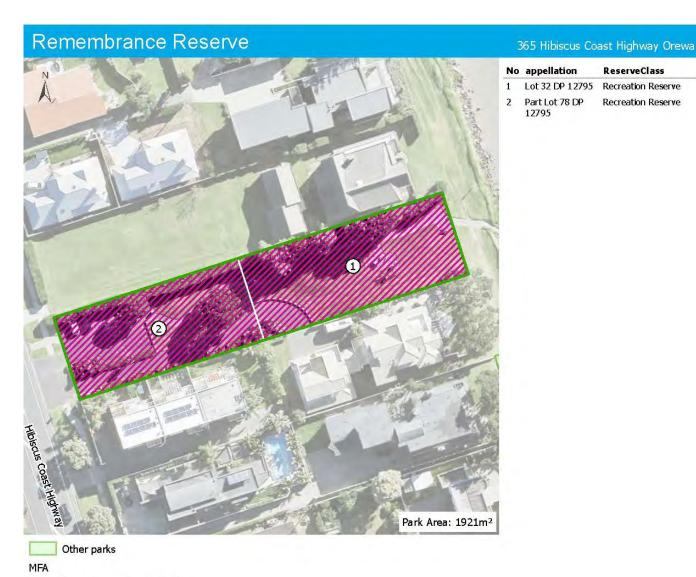
Refer to Section 8

## **GENERAL POLICIES**

Refer to Section 11

#### **MANAGEMENT INTENTION**

 Consider opportunities to utilise the park to extend and connect with any future fitness network between Army Bay and Gulf Harbour.



Nearby parks include Brunton Park Reserve, Centreway & Florence Avenue Reserve, Kinloch Reserve, Moana Reserve, Orewa Marine Parade Reserve and Victor Eaves Park.

ReserveClass

Recreation Reserve

Recreation Reserve

# **Remembrance Reserve**

#### **VALUES**

#### **KNOWN CULTURAL VALUES**

Recreation and ecological

Refer to mana whenua.

#### **KEY RECREATIONAL VALUES**

- Beach access
- Connection
- Informal recreation general

#### **OTHER INFORMATION**

This park is part of a network of connections providing access to Orewa Beach from Hibiscus Coast Highway.

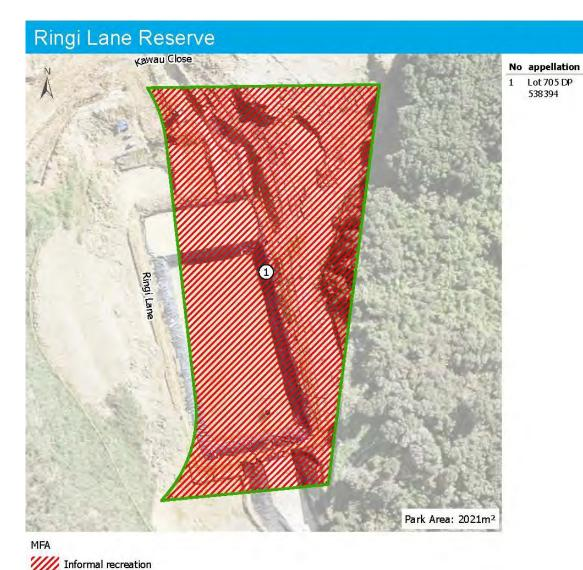
#### **MANAGEMENT FOCUS**

Recreation and ecological linkage, see 10.4

# **MANAGEMENT PRINCIPLES**

Refer to Section 8

#### **GENERAL POLICIES**



# **Ringi Lane Reserve**

#### **VALUES**

#### **KNOWN CULTURAL VALUES**

Refer to mana whenua.

#### **KEY RECREATIONAL VALUES**

- Connection
- Informal recreation general
- Play space

#### **OTHER INFORMATION**

- Note the aerial of the park does not show development as of 2020.
- Access through this park links Ringi Lane and Kawau Close.
- Roberta Crescent Reserve is nearby.

# **MANAGEMENT FOCUS**

Informal recreation, see 10.2

16 Ringi Lane Orewa

Recreation Reserve

ReserveClass

## **MANAGEMENT PRINCIPLES**

Refer to Section 8

## **GENERAL POLICIES**



# **Riverhaven Drive Esplanade**

#### **VALUES**

#### **KNOWN CULTURAL VALUES**

 Area of cultural significance - refer to mana whenua.

# **SIGNIFICANT NATURAL VALUES**

WF4 Pohutukawa puriri broadleaved forest.

# **OTHER INFORMATION**

 May be subject to coastal inundation during storm events.  This park adjoins Fairhaven Walk on its southern boundary.

Cedar Terrace Stanmore Bay

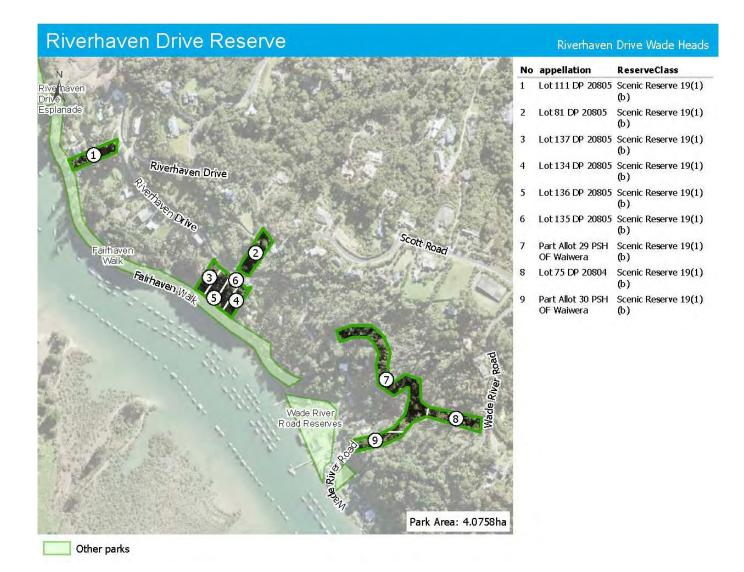
ReserveClass

Local Purpose (Esplanade) Reserve

#### **MANAGEMENT PRINCIPLES**

Refer to Section 8

## **GENERAL POLICIES**



# **Riverhaven Drive Reserve**

#### **VALUES**

#### **KNOWN CULTURAL VALUES**

Refer to mana whenua

# **SIGNIFICANT NATURAL VALUES**

Native vegetation.

#### **OTHER INFORMATION**

 This parkland is made up of a number of disconnected parcels. Those on the west side of Riverhaven Drive abut Fairhaven Walk.

#### **MANAGEMENT PRINCIPLES**

Refer to Section 8

# **GENERAL POLICIES**



# **Riverside Road Esplanade Reserve**

#### **VALUES**

## **KNOWN CULTURAL VALUES**

Refer to mana whenua.

#### **KEY RECREATIONAL VALUES**

- Connection
- Informal recreation general

#### **OTHER INFORMATION**

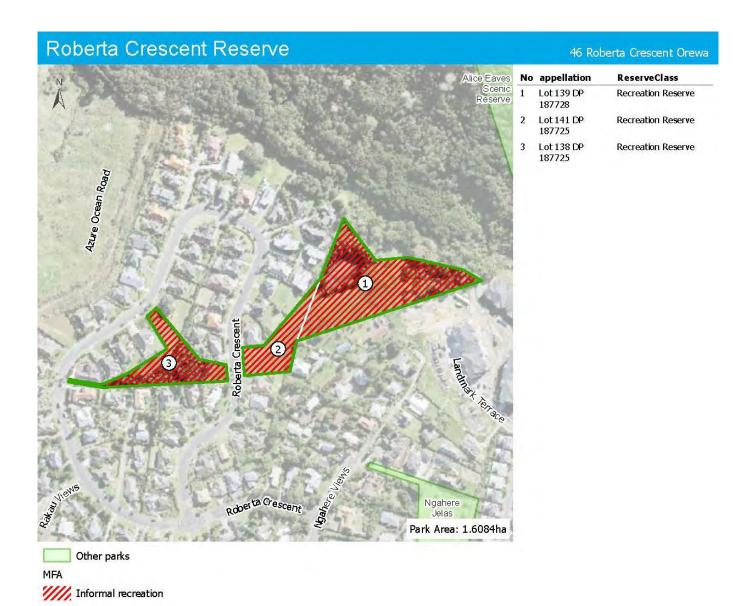
- May be subject to coastal inundation during storm events.
- The park extends from Riverside Road to Orewa College. A pedestrian bridge across an adjoining tributary of the Orewa River also links the park with Centreway Reserve.
- Crampton Court Reserve, Grant Park,
   Maygrove Esplanade Reserve, Maygrove

Reserve, Nickell Place Reserve, Riverside Road Esplanade Reserve, Settlers Grove Reserve (Eastern), Settlers Grove Reserve (Western) and Western Reserve are nearby.

#### **MANAGEMENT PRINCIPLES**

Refer to Section 8

#### **GENERAL POLICIES**



# **Roberta Crescent Reserve**

# **VALUES**

#### **KNOWN CULTURAL VALUES**

Refer to mana whenua

# **KEY RECREATIONAL VALUE**

Informal recreation – general

#### **OTHER INFORMATION**

 The western boundary of this reserve adjoins the Nukumea Stream a short distance west of the Alice Eaves Reserve.

#### **MANAGEMENT FOCUS**

• Informal recreation, see 10.2

# **MANAGEMENT PRINCIPLES**

Refer to Section 8

#### **GENERAL POLICIES**



# **Rosario Reserve**

## **VALUES**

#### **KNOWN CULTURAL VALUES**

Refer to mana whenua.

## **KEY RECREATIONAL VALUES**

- Connection
- Informal recreation general
- Play space

#### **OTHER INFORMATION**

- Access through the park links Rosario
   Crescent, Bay Street, Quo Vadis Place and
   Thorburn Avenue.
- Nearby parks include Albatross Reserve, Amorino Reserve, Gilshennan Reserve and

Orewa Estuary South Bridge Esplanade Reserve.

#### **MANAGEMENT FOCUS**

Informal recreation, see 10.2

#### **MANAGEMENT PRINCIPLES**

Refer to Section 8

#### **GENERAL POLICIES**



# **Seagate Reserve**

## **VALUES**

#### **KNOWN CULTURAL VALUES**

Refer to mana whenua.

#### **KEY RECREATIONAL VALUES**

- Connection
- Informal recreation general

#### **OTHER INFORMATION**

- Access through the park links Seagate Place,
   Driftwood Drive and Spyglass Street.
- Tatou Pounamu Park and Totara Views Reserve are nearby parks.

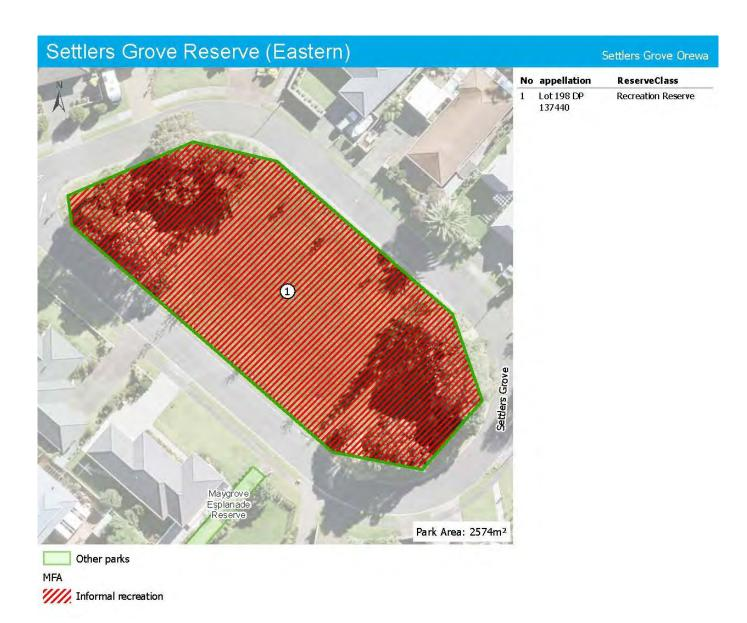
#### **MANAGEMENT FOCUS**

• Informal recreation, see 10.2 Note: The management focus only applies to the land classified recreation reserve under the Reserves Act 1977.

#### **MANAGEMENT PRINCIPLES**

Refer to Section 8

#### **GENERAL POLICIES**



# **Settlers Grove Reserve (Eastern)**

#### **VALUES**

#### **KNOWN CULTURAL VALUES**

Refer to mana whenua.

## **KEY RECREATIONAL VALUES**

Informal recreation - general

#### **OTHER INFORMATION**

- May be subject to coastal inundation during storm events.
- Centreway Reserve, Crampton Court Reserve, Grant Park, Maygrove Esplanade Reserve, Maygrove Reserve, Nickell Place Reserve, Riverside Road Esplanade Reserve, Settlers Grove Reserve (Western), Te Motu-o-Marae-

Ariki (Crocodile Island) and Western Reserve are all nearby.

# **MANAGEMENT FOCUS**

Informal recreation, see 10.2

#### **MANAGEMENT PRINCIPLES**

Refer to Section 8

#### **GENERAL POLICIES**



# **Settlers Grove Reserve (Western)**

## **VALUES**

#### **KNOWN CULTURAL VALUES**

Refer to mana whenua.

# **KEY RECREATIONAL VALUE**

Informal recreation – general

#### **OTHER INFORMATION**

Centreway Reserve, Crampton Court Reserve, Grant Park, Maygrove Esplanade Reserve, Maygrove Reserve, Nickell Place Reserve, Riverside Road Esplanade Reserve, Settlers Grove Reserve (Eastern), Te Motu-o-Marae-Ariki (Crocodile Island) and Western Reserve are all nearby.

#### **MANAGEMENT FOCUS**

Informal recreation, see 10.2

# **MANAGEMENT PRINCIPLES**

Refer to Section 8

#### **GENERAL POLICIES**

ř	No	appellation	ReserveClass
Į.	1	Lot 17 DP 113929	Recreation Reserve
i	2	Lot 14 DP 110035	Recreation Reserve
ĕ	3	Lot 13 DP 110035	Recreation Reserve



//// Informal recreation

# **Shadon - Springtime Reserve**

#### **VALUES**

#### **KNOWN CULTURAL VALUES**

Refer to mana whenua.

#### **KEY RECREATIONAL VALUES**

- Connection
- Informal recreation general
- Play space

#### **OTHER INFORMATION**

- Access through the park links Shadon Place, Springtime Crescent and Brian Crescent.
- Duncansby Lookout & Esplanade Reserve, Karaka Cove, Poplar Road Esplanade Reserve, Weiti Views Reserve and Whale Cove Reserve are nearby.

#### **MANAGEMENT FOCUS**

Informal recreation, see 10.2

## **MANAGEMENT PRINCIPLES**

Refer to Section 8

## **GENERAL POLICIES**

Refer to Section 11

# **MANAGEMENT INTENTION**

1. Consider and encourage opportunities to naturalise the waterway running through the park to improve stream ecology and amenity, considering the stormwater function, recreational use of the parks' open space and the impact on park maintenance operations.



# **Shakespear Esplanade Reserve**

#### **VALUES**

#### **KNOWN CULTURAL VALUES**

Refer to mana whenua.

## **KEY RECREATIONAL VALUE**

Connection

#### **OTHER INFORMATION**

- May be subject to coastal inundation during storm events.
- The esplanade reserve links Shakespear Road and Shakespear Regional Park to the north and adjoins Okoromai-Clansman Reserve to the south. However, there is no practical access through this reserve.
- Belle-Mer Place Reserve, Double Bay Place Reserve, Everard Reserve, Farnell-Cascaden Reserve, Island View Drive Gulf Harbour,

Maylee Crescent Reserve and Rakauananga Point Esplanade Reserve are nearby.

#### **MANAGEMENT PRINCIPLES**

Refer to Section 8

#### **GENERAL POLICIES**

Refer to Section 11

## **MANAGEMENT INTENTION**

 Actively protect and enhance natural values within the park particularly native vegetation, wildlife and associated ecosystems.

# Shuttleworth Reserve and Garroway Green Reserve 44 Glengarry Avenue Manly No appellation ReserveClass Moreton 5 Part Allot 683 Recreation Reserve PSH OF Waiwera Lot 40 DP 30450 Recreation Reserve Lot 3 DP 35217 Recreation Reserve Lot 24 DP 114154 Recreation Reserve Glamis Avenue Lot 24 DP 114153 Recreation Reserve Lot 12 DP 108386 Recreation Reserve 6 Park Area: 1.8387ha //// Informal recreation

# **Shuttleworth Reserve and Garroway Green Reserve**

#### **VALUES**

#### **KNOWN CULTURAL VALUES**

Refer to mana whenua.

#### **KEY RECREATIONAL VALUES**

- Connection
- Informal recreation general

#### **SIGNIFICANT NATURAL VALUES**

VS3 Manuka kanuka scrub.

#### **OTHER INFORMATION**

 Access through the park links Shuttleworth Place, Monyash Road, Moreton Drive, Glamis and Glengarry Avenues and Layton Road.

- The park adjoins unformed legal road at the end of Layton Road. While Auckland Council maintains this land, it is under the jurisdiction of Auckland Transport and out of scope of this plan. The general policies and provisions of this plan will guide the local board's position and any future input into management or development of this area where it is sought.
- Edith Hopper Park, Manly Park, Moreton Drive Bush Reserve and Swann Beach Reserve are nearby.

#### **MANAGEMENT FOCUS**

Informal recreation, see 10.2

# **MANAGEMENT PRINCIPLES**

Refer to Section 8

# **GENERAL POLICIES**

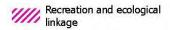
# Siesta Terrace Reserve

Siesta Terrace Army Bay

1	No	appellation	ReserveClass
	1	Lot 5 DP 61681	Recreation Reserve



MFA



# **Siesta Terrace Reserve**

## **VALUES**

#### **KNOWN CULTURAL VALUES**

Refer to mana whenua.

## **OTHER INFORMATION**

Burwood Reserve, Castaway Place - Admiralty Rise Accessway, Fisherman's Rock Reserve, Kensington Terrace Reserve and Tindalls Beach to Coal Mine Bay Esplanade are all nearby.

# **MANAGEMENT FOCUS**

Recreation and ecological linkage, see 10.4

# **MANAGEMENT PRINCIPLES**

Refer to Section 8

#### **GENERAL POLICIES**



# Silverdale Hall

# **VALUES**

#### **KNOWN CULTURAL VALUES**

• Refer to mana whenua.

#### **KEY RECREATIONAL VALUES**

- Community events
- Community leisure and recreation

# **HERITAGE VALUES**

 Historic Structure - Silverdale Hall (CHI No. 16081).

#### **OTHER INFORMATION**

 Industrial Court Esplanade Reserve, Silverdale Reserve, Tavern Road Esplanade Reserve, Titan Place Reserve, Wade Landing Reserve and Weiti River Titan Place Esplanade are all nearby.

#### **MANAGEMENT FOCUS**

Community use, see 10.6

#### **MANAGEMENT PRINCIPLES**

Refer to Section 8

#### **GENERAL POLICIES**



# Silverdale Reserve

#### **LEASES & LICENCES**

Current and contemplated leases and licences within existing footprints for:

Provision of community activities and services including for including senior adult education and historic society activities and early childhood education services (Allot 556 Waiwera Parish and Lot 1 DP 63376).

#### **VALUES**

#### **KNOWN CULTURAL VALUES**

Refer to mana whenua.

# **KEY RECREATIONAL VALUES**

- Community events
- Community leisure and recreation

- Connection
- Education
- Informal recreation general

#### **HERITAGE VALUES**

Historic Structure - House (CHI No.16082).

ReserveClass

Recreation Reserve

Local Purpose (Community buildings)

Local Purpose (Community buildings)

Reserve

- Historic Structure House (CHI No.16058).
- Historic Structure Silverdale Pioneer Village Methodist Chapel (CHI No.3018).
- Historic Structure Former Wade School (CHI No.16059).
- Historic Structure House (CHI No.16083).

# OTHER INFORMATION

36 Hibiscus Coast Highway Reserve, Industrial Court Esplanade Reserve, Silverdale Hall,

Tavern Road Esplanade Reserve, Titan Place Reserve, Wade Landing Reserve and Weiti River Titan Place Esplanade are all nearby.

# **MANAGEMENT FOCUS**

• Informal recreation, see 10.2 Note: The management focus only applies to the land classified recreation reserve under the Reserves Act 1977.

# **MANAGEMENT PRINCIPLES**

Refer to Section 8

# **GENERAL POLICIES**



# Silverdale War Memorial Park

#### **LEASES & LICENCES**

Current and contemplated leases and licences are contemplated within existing footprints for:

- Organised sport and facilities including tennis (Part Lot 1 DP 37919).
- Provision of community activities and services including for the men's shed (Part Lot 1 DP 37919).

# **VALUES**

#### **KNOWN CULTURAL VALUES**

Refer to mana whenua.

# **KEY RECREATIONAL VALUES**

- Community events
- Community leisure and recreation
- Informal recreation general
- Organised sport
- Play space

# SIGNIFICANT NATURAL VALUES

WF11 Kauri podocarp broadleaved forest.

# **HERITAGE VALUES**

 Historic Structure - Monument WW1 Memorial (CHI No.17040).

#### **OTHER INFORMATION**

- Silverdale United Rugby and Sports Club and the Silverdale Rotary Club are located immediately adjacent to the park on their own land.
- 36 Hibiscus Coast Highway Reserve, Industrial Court Esplanade Reserve and Johns Creek Reserve are nearby.

#### **KEY MANAGEMENT ISSUES**

- 1. Residential development in the surrounding Silverdale and Milldale areas is expected to increase demand for sporting, casual recreation and community use of the park.
- 2. Balancing local demand for improved floodlighting and field upgrade with regional sports park network priorities.
- Occupation of car parking space by commuters as parking overflow from the adjacent Auckland Transport 'park and ride' facility.

#### **MANAGEMENT FOCUS**

 Organised sport and recreation, see 10.5
 Note: The management focus only applies to the land classified recreation reserve under the Reserves Act 1977.

#### **MANAGEMENT PRINCIPLES**

Refer to Section 8

#### **GENERAL POLICIES**

Refer to Section 11

#### **MANAGEMENT INTENTIONS**

- 1. Consider opportunities to expand the play offering from a neighbourhood to community scale play space to service growing residential areas near the park.
- 2. Maximise use of the sports playing field for competition and training purposes and in doing so contribute to the capacity of the Hibiscus and Bays sports park network and alleviate pressure on facilities and space in other parks.
- 3. Develop a new replacement community facility within the park.
- 4. Actively protect and enhance natural values within the park particularly native vegetation including kauri podocarp broadleaved forest, other native riparian vegetation, wildlife and associated ecosystems.
- 5. Support opportunities to protect the park from pathogen incursion, such as kauri dieback, including opportunities to improve, realign or relocate paths through the park particularly those near kauri.
- 6. Investigate options for the future use of the area currently used as a park's storage depot adjacent to Jack Hawkin Lane.



# **South Avenue Reserve**

# **VALUES**

#### **KNOWN CULTURAL VALUES**

Refer to mana whenua.

# **KEY RECREATIONAL VALUES**

- Beach access
- Informal recreation general

# **SIGNIFICANT NATURAL VALUES**

WF4 Pohutukawa puriri broadleaved forest.

## **OTHER INFORMATION**

- May be subject to coastal inundation during storm events.
- Arkles Strand Esplanade Reserve, Brandon Reserve, East Avenue Tiri Road Esplanade

Reserve, Little Manly Beach Reserve, Sundown Reserve and Tiri Road Esplanade are nearby.

# **MANAGEMENT FOCUS**

Informal recreation, see 10.2

#### **MANAGEMENT PRINCIPLES**

Refer to Section 8

# **GENERAL POLICIES**



# **Stanmore Bay East Beach Reserve**

#### **VALUES**

#### **KNOWN CULTURAL VALUES**

Refer to mana whenua.

#### **KEY RECREATIONAL VALUES**

- Beach access
- Connection
- Informal recreation general

#### **OTHER INFORMATION**

- Coastal processes have eroded the park and as a result a portion of the park may now be located in the common marine and coastal area (CMCA).
- The park provides access from Claude Road and Langton Road to Stanmore Bay Beach.

- Joyden Place Reserve also provides access to the park from Joydon Place.
- Stanmore Bay West Beach Reserve adjoins the park to the north west and Stanmore Bay Park adjoins the eastern boundary.
- Cooper Lea Reserve, D'Oyly/Stanmore Bay Weir Reserve, Joydon Place Reserve, Stanmore Bay Park, Stanmore Bay Rd-Ardern Ave Accessway and Vipond Road Beach Reserve are also nearby.
- The public toilets at the end of Langton Road are located on unformed legal road.
- While Auckland Council maintains this land, it is under the jurisdiction of Auckland Transport. The general policies and provisions of this plan will guide the local board's

position and any future input into management or development of this area where it is sought.

# **KEY MANAGEMENT ISSUES**

- 1. Management and control of invasive weed species throughout the park.
- 2. Coastal erosion threatens mature Pohutukawa trees along the coastal edge.

# **MANAGEMENT PRINCIPLES**

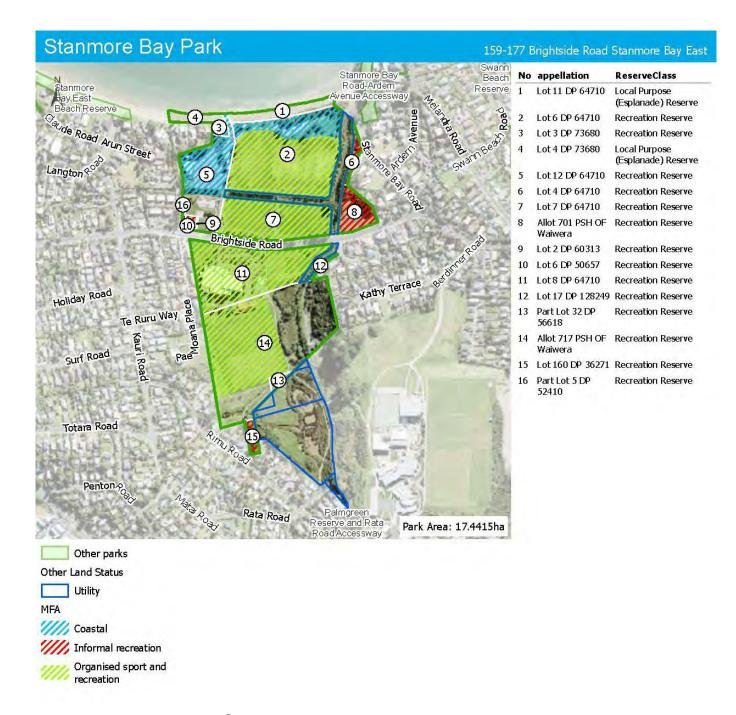
Refer to Section 8

# **GENERAL POLICIES**

Refer to Section 11

# **MANAGEMENT INTENTIONS**

1. Consider initiatives for re-establishing native coastal vegetation.



# **Stanmore Bay Park**

#### **LEASES & LICENCES**

Current and contemplated leases and licences within existing footprints on the recreation reserve land for:

- Marine related recreation, education and safety activities including boating club and sea rescue (Lot 12 DP 64710).
- Organised sport and facilities including rugby league and football (Lot 12 DP 64710, Allot 717 Psh of Waiwera SO 59176).

 Organised recreation and education activities and facilities including Scouts (Lot 4 DP 64710).

#### **VALUES**

# **KNOWN CULTURAL VALUES**

 Area of cultural significance - refer to mana whenua

#### **KEY RECREATIONAL VALUES**

Beach access

- Boat launching
- Community events
- Community leisure and recreation
- Informal recreation general
- Organised sport
- Play space

#### **OTHER INFORMATION**

- Coastal processes have eroded the park and as a result a significant portion of the esplanade reserves may now be located in the common marine and coastal area (CMCA).
- Stanmore Bay Pool and Leisure Centre is located on the park.
- There are several open stormwater drainage channels running through the park and an area of land dedicated to stormwater management to the south of the park being: Sections 1-4 and Section 8 SO 417244, Lots 5 and 9 DP 64710.
- Council's stormwater management team is responsible for managing the stormwater function of these parcels and they are out of scope of this plan. However, the general policies and provisions of this plan will guide the board's position and input into future management or development of this area where it is required.
- To the east, the park adjoins Stanmore Bay East Beach Reserve.
- Access through this park links Stanmore Bay Road, Brightside Road, Rata Road, Rimu Road and Te Ruru Way.
- Ardern Lookout Reserve, Elan Reserve, Francis Avenue Reserve, Joydon Place Reserve, Palmgreen Reserve & Rata Road Accessway, Stanmore Bay East Beach Reserve, Stanmore Bay Rd-Ardern Ave Accessway, Swann Beach Reserve and Whangaparaoa Community Centre are all nearby.

#### **KEY MANAGEMENT ISSUES**

 Parking capacity is stretched particularly on weekends and weeknights due to heavy use of

- the leisure center, public boat ramp and sports fields.
- 2. Susceptible to flooding and stormwater overflow when periods of high rainfall and high tides coincide due to the low-lying nature of the land and open stormwater drains that run through the park.
- 3. Control and management of invasive plant and animal pests particularly in native bush and wetland areas of the park and adjoining stormwater management areas.
- 4. The park's coastal edge is particularly susceptible to erosion resulting in a high risk of loss or damage to parkland and/or a park asset located near the beachfront during severe storm events.

#### **MANAGEMENT FOCUS (refer to map)**

- Coastal, see 10.4.1.
- Informal recreation, see 10.2
- Organised sport and recreation, see 10.5
   Note: The management focus areas only apply to the land classified recreation reserve under the Reserves Act 1977.

#### **MANAGEMENT PRINCIPLES**

Refer to Section 8

#### **GENERAL POLICIES**

Refer to Section 11

#### **MANAGEMENT INTENTIONS**

- Monitoring the impact of storm events and rate of coastal erosion and responding, where possible, by managing the coastal interface particularly the dune system and the retreat of infrastructure where necessary.
- 2. Consider implementing outcomes and recommendations of any future coastal compartment management planning for Stanmore Bay where it applies and interfaces with the park.
- 3. Consider opportunities to expand play provision to include court space.
- 4. Consider the options for managing demand for car parking particularly at peak times to improve parking access and availability for

- the wide variety of park users utilising the park and leisure centre.
- 5. Actively protect and enhance natural values within the park particularly native vegetation, wildlife and associated ecosystems.

# Stanmore Bay Road-Ardern Avenue Accessway Ardem Avenue Stanmore Bay No appellation ReserveClass Lot 292 DP 37178 Local Purpose (Esplanade) Reserve Section 4 SO Local Purpose 64331 (Esplanade) Reserve Lot 2 DP 146368 Local Purpose (Esplanade) Reserve Part Allot 51 PSH Historic Reserve OF Waiwera Stanmore Park Area: 4487m<sup>2</sup> Other parks

# **Stanmore Bay Road - Ardern Avenue Accessway**

#### **VALUES**

#### **KNOWN CULTURAL VALUES**

 Area of cultural significance - refer to mana whenua.

# **KEY RECREATIONAL VALUES**

- Connection
- Informal recreation general

#### **SIGNIFICANT NATURAL VALUES**

CL1 Pohutukawa treeland flaxland rockland.

# **HERITAGE VALUES**

Cemetery - Stanmore Bay Cemetery (CHI No. 3020).

# **OTHER INFORMATION**

- May be subject to coastal inundation during storm events Subject to coastal hazards.
- Ardern Lookout Reserve, Stanmore Bay East Beach Reserve, Stanmore Bay Park and Swann Beach Reserve are nearby.

#### **KEY MANAGEMENT ISSUES**

- 1. The historic Stanmore Bay Cemetery is located near the southern entrance to the park in Part Allotment 51 Parish of Waiwera (classified as a historic reserve).
- 2. Access through the park links Ardern Avenue and Stanmore Bay Road through to Stanmore Bay Park and beach.

# **MANAGEMENT PRINCIPLES**

Refer to Section 8

# **GENERAL POLICIES**



# **Stanmore Bay Road West Beach Reserve**

#### **VALUES**

# **KNOWN CULTURAL VALUES**

 Area of cultural significance - refer to mana whenua.

# **KEY RECREATIONAL VALUES**

- Beach access
- Connection
- Informal recreation general

#### SIGNIFICANT NATURAL VALUES

CL1 Pohutukawa treeland flaxland rockland.

#### **OTHER INFORMATION**

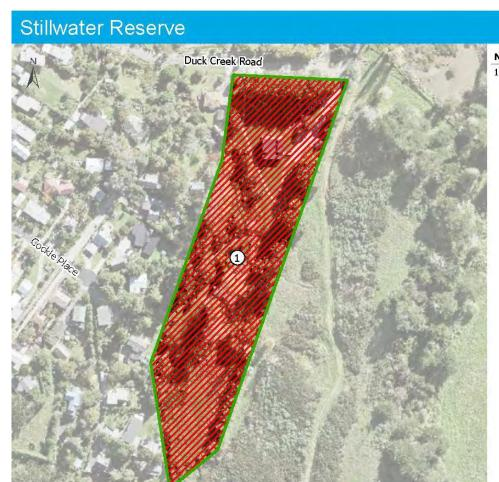
 Coastal processes have eroded the park and as a result a portion of the park may now be

- located in the common marine and coastal area (CMCA).
- The park adjoins Cooper-Lee Reserve in the north east and Stanmore Bay East Reserve to the southeast and access through the park links Vipond Road to Stanmore Bay Beach.
- Brookvale Reserve, D'Oyly/Stanmore Bay Weir Reserve, Joydon Place Reserve, Vipond Road Beach Reserve and Waiora Reserve are also nearby.

## **MANAGEMENT PRINCIPLES**

Refer to Section 8

#### **GENERAL POLICIES**



1A Duck Creek Road Stillwater

No appellation ReserveClass
1 Lot 188 DP 42684 Recreation Reserve

//// Informal recreation

# **Stillwater Reserve**

#### **LEASES & LICENCES**

Current and contemplated leases and licences within existing footprints for:

 Community-based activities and services including residents and ratepayer group meetings (Lot 188 DP 42684).

#### **VALUES**

#### **KNOWN CULTURAL VALUES**

Refer to mana whenua.

# **KEY RECREATIONAL VALUES**

- Connection
- Informal recreation general
- Play space

#### **OTHER INFORMATION**

Park Area: 1.9217ha

- May be subject to coastal inundation during storm events.
- The northern entrance to the Okura-Stillwater Walkway is located adjacent to the park at the end of Duck Creek Road.
- Access through this park links Duck Creek
   Road and Cockle Place.
- Buster Elliot Memorial Landing Reserve, Dacre Historic & Esplanade Reserve, Duck Creek Reserve, Fairhaven Walk and Riverhaven Drive Reserve are nearby.

# **MANAGEMENT FOCUS**

Informal recreation, see 10.2

# **MANAGEMENT PRINCIPLES**

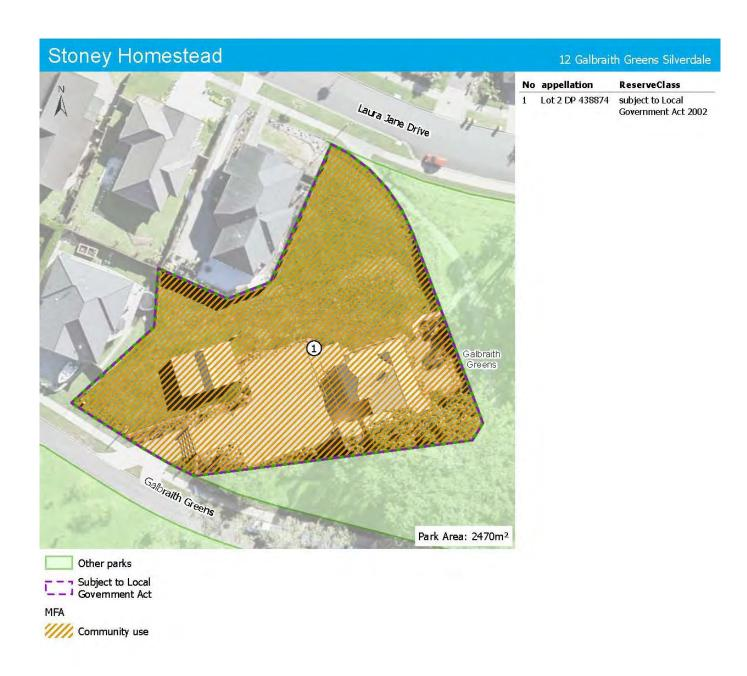
Refer to Section 8

# **GENERAL POLICIES**

Refer to Section 11

# **MANAGEMENT INTENTION**

1. Consider opportunities to expand and add variety to the play offering at the park.



# **Stoney Homestead**

# **LEASES & LICENCES**

Current and contemplated leases and licences within existing footprints for:

 Provision of community activities and services including for the Stoney Homestead Community Hub (Lot 2 DP 438874).

# **VALUES**

#### **KNOWN CULTURAL VALUES**

Refer to mana whenua.

# **KEY RECREATIONAL VALUES**

- Connection
- Community events
- Community leisure and recreation
- Informal recreation general

# **HERITAGE VALUES**

Historic Stoney Homestead.

### **OTHER INFORMATION**

 The homestead was built by early pioneering family of Major Henry Butler Stoney.

- Stoney Homestead which is cared for and run by the Stoney Homestead Trust, is available for small groups to book.
- The park adjoins Galbraith Greens Reserve.
- It connects Laura Jane Drive and Galbraith Greens.
- Auger Lane Reserve, Fennell Crescent to Millwater Parkway Accessway, Galbraith Greens Reserve, Jelas/Moffat Esplanade Reserve, Major Henry Greens Reserve, Metro Park – East, Metro Park – West and Portland Park Road Reserve are nearby.

#### **MANAGEMENT FOCUS**

Community use, see 10.6

#### **MANAGEMENT PRINCIPLES**

Refer to Section 8

# **GENERAL POLICIES**

Refer to Section 11

# **MANAGEMENT INTENTION**

1. Protect the heritage character of Stoney
Homestead and consider opportunities to
improve park users' experience and
understanding of this rare example of early
pioneering and farming life on the Hibiscus
Coast.

The Strand Waiwera

 No
 appellation
 ReserveClass

 1
 Part Allot 219
 Local Purpose

 PSH OF Waiwera
 (Esplanade) Reserve

# **Strand Reserve Waiwera**

#### **VALUES**

## **KNOWN CULTURAL VALUES**

 Area of cultural significance - refer to mana whenua.

# **KEY RECREATIONAL VALUES**

- Beach access
- Informal recreation general

# **OTHER INFORMATION**

- Coastal hazards have significantly eroded this park. As a result, Allotment 224 Parish of Waiwera now almost entirely sits on the beach.
- The legal status of the open grassed area along the water frontage used for casual recreation is unformed legal road and is out of scope of this plan.

- While Auckland Council maintains this land, it is under the jurisdiction of Auckland Transport. The general policies and provisions of this plan will guide the local board's position and any future input into management or development of this area where it is sought.
- James Titford Reserve, Waiwera Hill Scenic Reserve, Waiwera Place Reserve and Waiwera Rd Esplanade Reserve are nearby.

#### **MANAGEMENT PRINCIPLES**

Refer to Section 8

Park Area: 4046m<sup>2</sup>

#### **GENERAL POLICIES**

# Sundown Reserve Park Area: 6793m²

# **Sundown Reserve**

//// Informal recreation

#### **VALUES**

#### **KNOWN CULTURAL VALUES**

Refer to mana whenua.

#### **KEY RECREATIONAL VALUES**

Informal recreation - general

# **OTHER INFORMATION**

- Access through the park links Whagaparaoa Road and Sundown Avenue.
- Arkles Strand Esplanade Reserve, East Avenue Tiri Road Esplanade Reserve, Little Manly Beach Reserve and South Avenue Reserve are nearby.
- An open concrete lined stormwater drain passes through the middle of the park.

#### **MANAGEMENT FOCUS**

• Informal recreation, see 10.2

862a Whangaparaoa Road Manly

Lot 21 DP 44233 Recreation Reserve Lot 31 DP 46948 Recreation Reserve

ReserveClass

No appellation

# **MANAGEMENT PRINCIPLES**

Refer to Section 8

# **GENERAL POLICIES**



# **Swann Beach Reserve**

#### **VALUES**

# **KNOWN CULTURAL VALUES**

Refer to mana whenua.

#### **KEY RECREATIONAL VALUES**

- Beach access
- Connection
- Informal recreation general

#### **SIGNIFICANT NATURAL VALUES**

CL1 Pohutukawa treeland flaxland rockland.

#### **OTHER INFORMATION**

- May be subject to coastal inundation during storm events.
- Access through the park links Swan Beach
   Road, Hurdlow Place, Moreton Drive, Moreton

- Drive Bush Reserve and the northern end of Manly Beach.
- Also known as Swann Beach Road- Hurdlow Place Esplanade Reserve.
- Ardern Lookout Reserve, Manly Park, Moreton Drive Bush Reserve, Shuttleworth Reserve, Stanmore Bay Park and Stanmore Bay Rd-Ardern Ave Accessway are nearby.

# **MANAGEMENT PRINCIPLES**

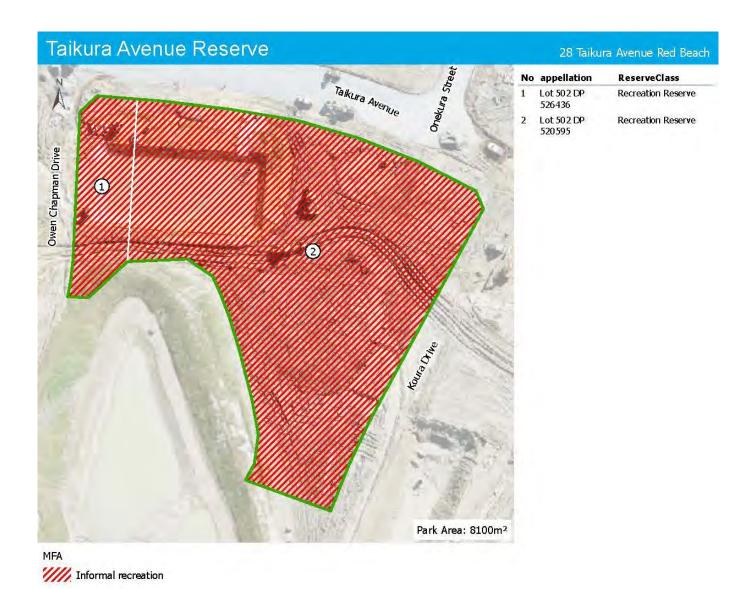
Refer to Section 8

#### **GENERAL POLICIES**

Refer to Section 11

#### **MANAGEMENT INTENTIONS**

1. Consider opportunities to improve all weather access through the reserve.



# **Taikura Avenue Reserve**

#### **VALUES**

# **KNOWN CULTURAL VALUES**

Refer to mana whenua.

#### **KEY RECREATIONAL VALUES**

- Connection
- Informal recreation general

# **OTHER INFORMATION**

- Note the aerial of the park does not show development as of 2020.
- Albatross Reserve, Taikura Avenue Reserve, Tatou Pounamu Park and Weiti Esplanade Reserve Accessway are nearby.

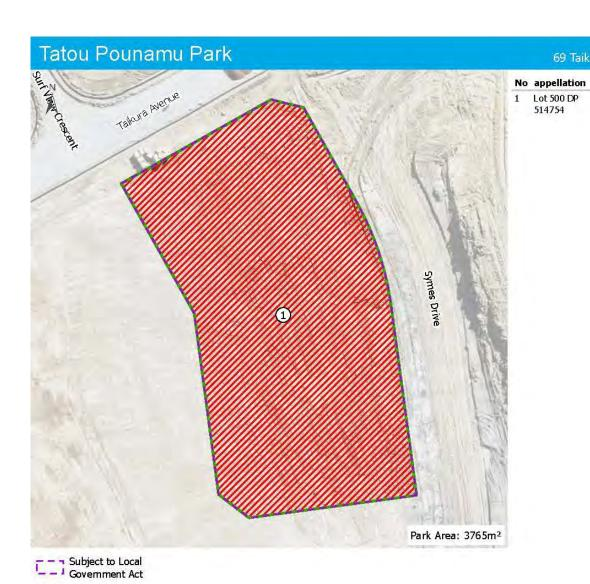
# **MANAGEMENT FOCUS**

Informal recreation, see 10.2

# **MANAGEMENT PRINCIPLES**

Refer to Section 8

# **GENERAL POLICIES**



# **Tatou Pounamu Park**

#### **VALUES**

#### **KNOWN CULTURAL VALUES**

Refer to mana whenua.

//// Informal recreation

#### **KEY RECREATIONAL VALUES**

- Connection
- Informal recreation general

# **OTHER INFORMATION**

- Note the aerial of the park does not show development as of 2020.
- Seagate Reserve and Taikura Avenue Reserve are nearby.

#### **MANAGEMENT FOCUS**

Informal recreation, see 10.2

ReserveClass

subject to Local

Government Act 2002

# **MANAGEMENT PRINCIPLES**

Refer to Section 8

#### **GENERAL POLICIES**



# **Tavern Road Esplanade Reserve**

#### **VALUES**

#### **KNOWN CULTURAL VALUES**

Refer to mana whenua.

#### **OTHER INFORMATION**

- May be subject to coastal inundation during storm events.
- 36 Hibiscus Coast Highway Reserve, Industrial Court Esplanade Reserve, Silverdale Hall, Silverdale Reserve, Tavern Road Esplanade Reserve, Titan Place Reserve, Wade Landing Reserve and Weiti River Titan Place Esplanade are all nearby.

#### **MANAGEMENT PRINCIPLES**

Refer to Section 8

# **GENERAL POLICIES**



# Te Motu-o-Marae-Ariki (Crocodile Island)

#### **VALUES**

#### **KNOWN CULTURAL VALUES**

 Area of cultural significance - refer to mana whenua.

# **SIGNIFICANT NATURAL VALUES**

Native vegetation.

# **OTHER INFORMATION**

- Formally renamed by Gazette (2013 p 2532) as part of Ngāti Whātua o Kaipara treaty settlement, to recognise the cultural significance of the area.
- The park is a small, isolated island located within the Orewa River / Estuary accessible by foot at low tide.

#### **MANAGEMENT PRINCIPLES**

Refer to Section 8

#### **GENERAL POLICIES**

Refer to Section 11

#### **MANAGEMENT INTENTION**

1. Actively protect and enhance natural values within the park particularly native vegetation, wildlife and associated ecosystems.



# The Esplanade - Manly Beachfront (East)

#### **VALUES**

# **KNOWN CULTURAL VALUES**

 Area of cultural significance - refer to mana whenua.

# **KEY RECREATIONAL VALUES**

- Beach access
- Connection
- Informal recreation general
- Water based activities

# **SIGNIFICANT NATURAL VALUES**

DN2 Spinifex pīngao.

#### **OTHER INFORMATION**

 May be subject to coastal inundation during storm events.

- Coastal processes have eroded the park along the foreshore and as a result, the north western corner of the park has eroded into the common marine and coastal area (CMCA).
- Nearby parks are Browns Walk Reserve, Manly Park, Matakatia Parade Beachfront Reserve, Matakatia Parade Reserve, Owens Reserve, Tindalls Bay Road Plantation Reserve, Tindalls Bay Road to Crown Road Esplanade and Tiri Road Esplanade.
- Legal unformed road separates the park from Tindalls to Crown Road Reserve to the east. However, the unformed legal road is maintained and utilised as an extension of the park and contains public toilets. To the west the park adjoins The Esplanade which

consists of both formed and unformed legal road. This stretch of Manly beachfront is maintained as parkland but as legal road it falls under the jurisdiction of Auckland Transport and is out of scope of this plan.

#### **KEY MANAGEMENT ISSUES**

 The narrowness of The Esplanade and demand for parking along the coastal edge causes damage to grass and exacerbates erosion in places.

# **MANAGEMENT PRINCIPLES**

Refer to Section 8

#### **GENERAL POLICIES**

Refer to Section 11

#### **MANAGEMENT INTENTION**

- Prior to any future park development consider infrastructure location and retaining open areas to support use of the park for rigging and launching kite surf, windsurf and other recreational watercraft.
- 2. To work with Auckland Transport over the management of The Esplanade.



# Tindalls Bay Road to Crown Road Esplanade & Tindalls Bay Road Plantation Reserve

#### **VALUES**

#### **KNOWN CULTURAL VALUES**

 Area of cultural significance - refer to mana whenua.

# **KEY RECREATIONAL VALUES**

- Beach access
- Connection
- Informal recreation general

#### **OTHER INFORMATION**

- May be subject to coastal inundation during storm events.
- The park follows the coastal cliffs between Manly Beach and Tindalls Beach.

- Access through the park links Tindalls Beach and the adjoining Tindalls Bay Road
   Plantation Reserve. The eastern end of the reserve adjoins Tindalls Beachfront Reserve.
- Fisherman's Rock Reserve, Gulf Harbour Drive Plantation Reserve, Hardley Reserve and Siesta Terrace Reserve are also nearby.

#### **MANAGEMENT PRINCIPLES**

Refer to Section 8

#### **GENERAL POLICIES**



# **Tindalls Beachfront Reserve**

#### **VALUES**

#### **KNOWN CULTURAL VALUES**

 Area of cultural significance - refer to mana whenua.

# **KEY RECREATIONAL VALUES**

- Beach access
- Boat launching
- Connection
- Informal recreation general
- Water based activities

#### **SIGNIFICANT NATURAL VALUES**

- CL1 Pohutukawa treeland flaxland rockland.
- WF4 Pohutukawa puriri broadleaved forest.

#### **OTHER INFORMATION**

- Coastal hazards have eroded a significant portion of the park. As a result, most of the park's former land parcel may now be located in common marine and coastal area (CMCA).
- The widest most useable parts of the park are at the south western end where it adjoins Crown Reserve and Tindalls Bay Road to Crown Road Esplanade, and the north eastern end where it adjoins Tindalls Beach to Coal Mine Bay Esplanade.
- Access though this reserve links De Luen Avenue, Hardley Avenue and Tindalls Bay Road.
- Tindalls Beach to Coal Mine Bay Esplanade,
   Tindalls Bay Road to Crown Road Esplanade

and Crown Reserve adjoin this reserve. Hardley Reserve, Matakatia Parade Beachfront Reserve, Matakatia Parade Reserve, Tindalls Bay Road Plantation Reserve and Zita Reserve are also nearby.

# **MANAGEMENT PRINCIPLES**

Refer to Section 8

# **GENERAL POLICIES**

# Tindalls Beach to Coal Mine Bay Esplanade Whangaparaoa Road Tindalls Beach No appellation ReserveClass Lot 3 DP 98532 Local Purpose (Esplanade) Reserve Lot 3 DP 142080 Local Purpose (Esplanade) Reserve Lot 4 DP 63532 Local Purpose (Esplanade) Reserve Local Purpose Lot 4 DP 31630 (Esplanade) Reserve Gulf Haibour Drive Clayden Drive Park Area: 3.9281ha Other parks

# **Tindalls Beach to Coal Mine Bay Esplanade**

#### **VALUES**

#### **KNOWN CULTURAL VALUES**

 Area of cultural significance - refer to mana whenua.

# **SIGNIFICANT NATURAL VALUES**

- VS2 Kanuka scrub forest.
- WF4 Pohutukawa puriri broadleaved forest.
- Likely kororā (Little Blue Penguin) nesting site.

# **OTHER INFORMATION**

- May be subject to coastal inundation during storm events.
- The park is made up of two disconnected land parcels that contain the coastal cliffs between Tindalls Beach and Coal Mine Bay.

 The western end of the park adjoins the Tindalls Beachfront Reserve.

# **MANAGEMENT PRINCIPLES**

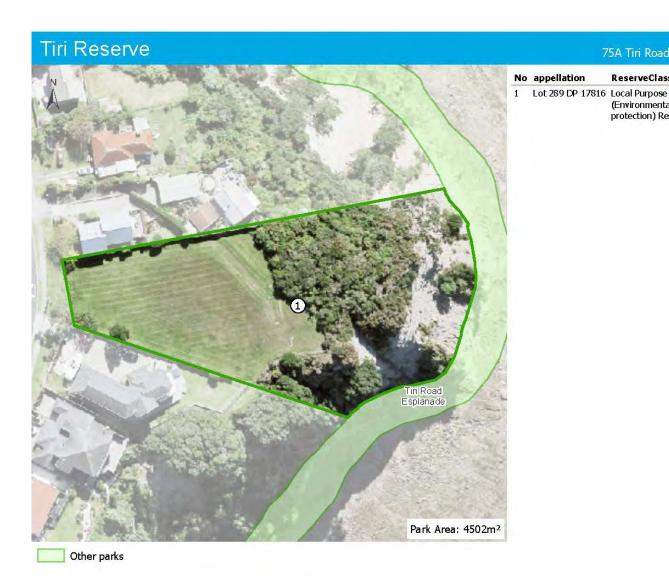
Refer to Section 8

#### **GENERAL POLICIES**

Refer to Section 11

# **MANAGEMENT INTENTIONS**

1. Consider pest and predator control initiatives within the park particularly those that benefit native species known to nest within the area, such as kororā (Little Blue Penguin).



# **Tiri Reserve**

#### **VALUES**

#### **KNOWN CULTURAL VALUES**

Refer to mana whenua.

#### **KEY RECREATIONAL VALUE**

Informal recreation - general

# **SIGNIFICANT NATURAL VALUES**

WF4 Pohutukawa puriri broadleaved forest.

# **OTHER INFORMATION**

- Tiri Road Esplanade adjoins the park below the coastal cliff along the eastern boundary.
- Brandon Reserve, Browns Walk Reserve, East Avenue Tiri Road Esplanade Reserve and Matakatia Parade Beachfront Reserve are also nearby.

#### **MANAGEMENT PRINCIPLES**

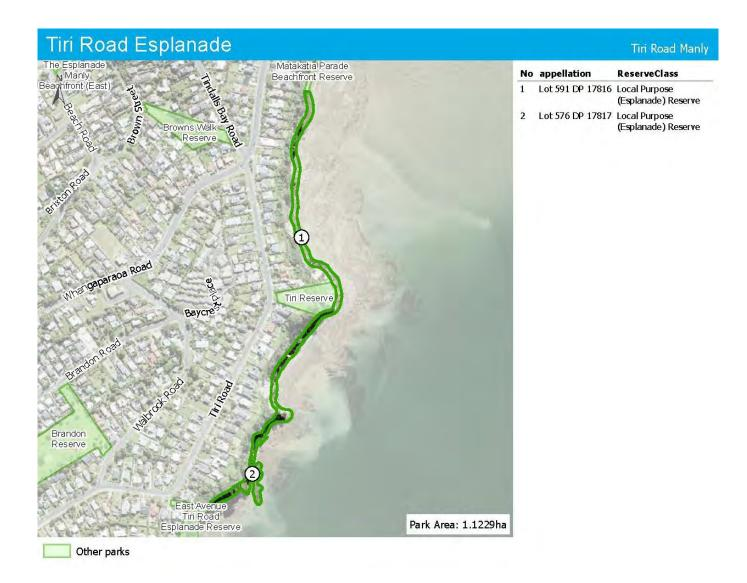
Refer to Section 8

# **GENERAL POLICIES**

Refer to Section 11

ReserveClass

(Environmental protection) Reserve



# Tiri Road Esplanade

#### **VALUES**

#### **KNOWN CULTURAL VALUES**

Refer to mana whenua.

#### **SIGNIFICANT NATURAL VALUES**

- CL1 Pohutukawa treeland flaxland rockland.
- WF4 Pohutukawa puriri broadleaved forest.

#### **OTHER INFORMATION**

- The park extends along the coast from the East Avenue Tiri Road Esplanade Reserve in the south to Matakatia Parade Beachfront Reserve in the north. Tiri Reserve is directly adjacent.
- Brandon Reserve, Browns Walk Reserve, Matakatia Parade Reserve, South Avenue Reserve, The Esplanade - Manly Beachfront

- (East), Tindalls Bay Road Plantation Reserve and Tindalls Bay Road to Crown Road Esplanade are also nearby.
- Coastal processes have eroded the park and as a result most of the park's land parcels are either steep coastal cliff or may now be located in the common marine and coastal area (CMCA).

#### **MANAGEMENT PRINCIPLES**

Refer to Section 8

# **GENERAL POLICIES**

# Titan Place Reserve Weti River Titan Place Esplanada Park Area: 2323m²

 No
 appellation
 ReserveClass

 1
 Part Lot 11 DP 118622
 Recreation Reserve

15 Titan Place Silverdale

**Titan Place Reserve** 

# **VALUES**

MFA

#### **KNOWN CULTURAL VALUES**

Refer to mana whenua.

Other parks

Recreation and ecological

# **KEY RECREATIONAL VALUES**

- Connection
- Shared path

#### **OTHER INFORMATION**

- Access through the park links to the adjoining Weiti River Titan Place Reserve.
- 36 Hibiscus Coast Highway Reserve, Industrial Court Esplanade Reserve, Silverdale Hall, Silverdale Reserve, Tavern Road Esplanade

Reserve, Wade Landing Reserve and Weiti River Titan Place Esplanade are nearby.

# **MANAGEMENT FOCUS**

Recreation and ecological linkage, see 10.4

# **MANAGEMENT PRINCIPLES**

Refer to Section 8

#### **GENERAL POLICIES**



# **Totara Views Reserve**

#### **VALUES**

#### **KNOWN CULTURAL VALUES**

Refer to mana whenua.

#### **OTHER INFORMATION**

- The park is made up of three disconnected parcels.
- Lot 601 DP 381611 adjoining the esplanade reserve has a stormwater management function which is the responsibility of council's stormwater management team and is out of scope of this plan.
- Access through the parks links Totara Views Drive, Springtide Place, Anchorite Way and Driftwood Place.
- Galbraith Greens Reserve, Grut Greens Reserve, Jelas Saltwood Pond Reserve, Jelas/Moffat Esplanade Reserve, Metro Park – East, Seagate Reserve and Totara Views Reserve are all nearby.

# **MANAGEMENT FOCUS**

 Informal recreation, see 10.2
 Note: The management focus only applies to the land classified recreation reserve under the Reserves Act 1977

# **MANAGEMENT PRINCIPLES**

Refer to Section 8

# **GENERAL POLICIES**



# **Victor Eaves Park**

# **LEASES & LICENCES**

Current and contemplated leases and licences within existing footprints on the recreation reserve land for:

- Organised sport and facilities including tennis, badminton and baseball, cricket and touch rugby (Lot 1 DP 201105, Lot 1 and 2 DP 89502).
- Organised recreation and education activities and facilities including bridge (Lot 2 DP 201105).

#### **VALUES**

#### **KNOWN CULTURAL VALUES**

Refer to mana whenua.

# **KEY RECREATIONAL VALUES**

- Community leisure and recreation
- Connection
- Informal recreation general
- Organised sport
- Play space

#### **OTHER INFORMATION**

- Named for Victor Eaves, a member of the prominent Eaves family of Orewa, who had a farm in the area of the park.
- Access through the park links Florence Avenue, West Hoe Road and Centreway Road.

- Nearby parks are Ascot Way Reserve, Brunton Park Reserve, Centreway & Florence Avenue Reserve, Grant Park, Grovenor Drive Reserve, Kinloch Reserve, Lakeside Reserve, Landmark Terrace Reserve, Nukumea Common Reserve, Orewa Marine Parade Reserve, Parkside Drive Reserve, Puriri Boulevard Reserve, Puriri Bush Reserve and Remembrance Reserve.
- A condition of the Assignment of Lease to the Sharks Sports Club Incorporated is that the council and the tenant will jointly maintain a management committee to oversee the management and control of the lease area and facilities.

#### **KEY MANAGEMENT ISSUES**

- Optimal use and the ability for clubs to share resources, expertise and costs for maintenance and development is limited by the lack of co-location and shared use of facilities.
- 2. Unauthorised camping and long-term campervan/fifth wheeler parking within the park.

- 3. Controlling the spread invasive bamboo around tennis courts.
- 4. The lack of stormwater outlet infrastructure limits effective functioning of open swales and contributes poor drainage and flooding in parts of the park.

#### **MANAGEMENT FOCUS**

Organised sport and recreation, see 10.5

#### **MANAGEMENT PRINCIPLES**

Refer to Section 8

#### **GENERAL POLICIES**

Refer to Section 11

#### MANAGEMENT INTENTION

 Encourage intensified and shared use of facilities at the park and consider opportunities to rationalise built facilities at the end of their economic life, taking account of local and sub-regional sport facility needs.

No appellation ReserveClass

1 Lot 126 DP 38691 Recreation Reserve



Other parks

4E4

MFA

//// Recreation and ecological linkage

# **Vipond Road Beach Reserve**

#### **VALUES**

#### **KNOWN CULTURAL VALUES**

Refer to mana whenua.

#### **KEY RECREATIONAL VALUES**

- Beach access
- Connection
- Informal recreation general

#### **OTHER INFORMATION**

 Access through the park links Vipond Road and Stanmore Bay Beach (East) Reserve and Stanmore Bay Beach.

#### **MANAGEMENT FOCUS**

Recreation and ecological linkage, see 10.4

#### **MANAGEMENT PRINCIPLES**

Refer to Section 8

#### **GENERAL POLICIES**



# **Wade Heads Esplanade**

#### **VALUES**

#### **KNOWN CULTURAL VALUES**

 Recorded archaeological sites of Māori origin refer to mana whenua.

#### **SIGNIFICANT NATURAL VALUES**

WF4 Pohutukawa puriri broadleaved forest.

#### **OTHER INFORMATION**

- May be subject to coastal inundation during storm events.
- The esplanade reserve runs along exposed coastal cliffs towards Arkles Bay. These are prone to instability and slips and portions have eroded and may now be located in the common marine and coastal area (CMCA).
- Lot 4 is isolated from the other parcels.

A stretch of the esplanade reserve borders Mollyhawk Reserve. Other nearby parks are Arkles Bay Beachfront Reserve, Arkles Strand Reserve, Cochrane-Mckenzie Reserve, Ferry Road / Hawaiian Parade Junction Reserve and Ferry Road Reserve.

#### **MANAGEMENT PRINCIPLES**

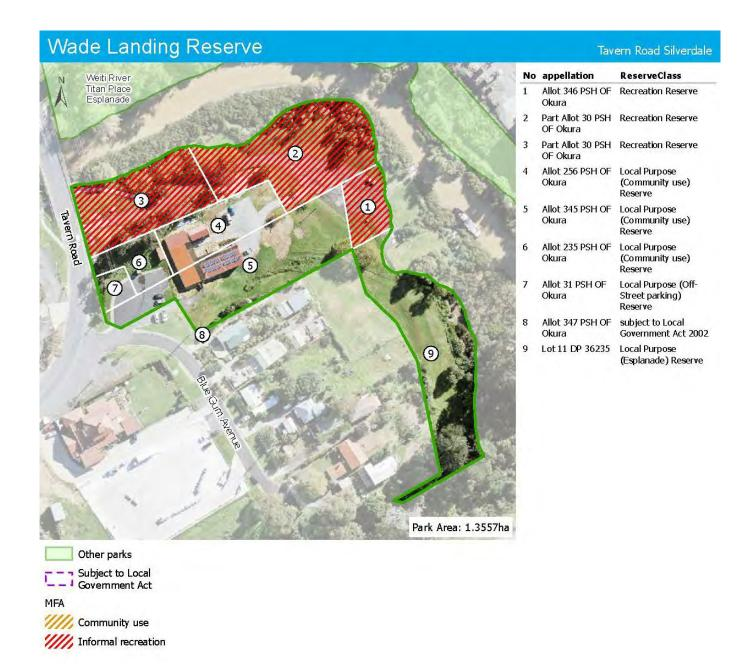
Refer to Section 8

#### **GENERAL POLICIES**

Refer to Section 11

#### **MANAGEMENT INTENTION**

 Actively protect and enhance natural values within the park particularly native vegetation including Pohutukawa broadleaved forest, wildlife and associated ecosystems.



# **Wade Landing Reserve**

#### **LEASES & LICENCES**

Existing lease for:

 Te Herenga Waka o Orewa Marae (Allot 31, 235, 256 and 345 Parish of Okura)

#### **VALUES**

#### **KNOWN CULTURAL VALUES**

Refer to mana whenua.

#### **KEY RECREATIONAL VALUES**

- Community leisure and recreation
- Informal recreation general

#### OTHER INFORMATION

- Te Herenga Waka O Orewa (Mataawaka Marae) is based at the park and take an active role in the management of the grounds inside and outside of their leased area.
- 36 Hibiscus Coast Highway Reserve, Industrial Court Esplanade Reserve, Silverdale Hall, Silverdale Reserve, Tavern Road Esplanade Reserve, Titan Place Reserve and Weiti River Titan Place Esplanade are nearby.

#### **MANAGEMENT FOCUS**

- Informal recreation (recreation reserve), see 10.2
- Community use (land subject to Local Government Act 2002), see 10.6 Note: The management focus areas only apply to the land classified recreation reserve under the Reserves Act 1977 and the land subject to the Local Government Act 2002.

#### **MANAGEMENT PRINCIPLES**

Refer to Section 8

#### **GENERAL POLICIES**



# **Wade River Road Reserves**

#### **LEASES & LICENCES**

Existing lease for:

 Marine related recreation, boating club and maintenance including Weiti Boating Club Inc (Allotment 667 Parish of Waiwera).

#### **VALUES**

#### **KNOWN CULTURAL VALUES**

 Area of cultural significance - refer to mana whenua.

#### **KEY RECREATIONAL VALUES**

- Boat launching
- Informal recreation general
- Water based activities

#### **SIGNIFICANT NATURAL VALUES**

WF4 Pohutukawa puriri broadleaved forest.

#### OTHER INFORMATION

- May be subject to coastal inundation during storm events subject to coastal hazards.
- (Potentially) contaminated land potentially contaminated underground storage tanks onsite.
- This park is made up of three disconnected land parcels with the Weiti Boating Club and facilities located on the largest parcel Allot 667 Parish of Waiwera. This parcel also adjoins Fairhaven Walk along the park's northern boundary.

 Bruce Scott Reserve, Dacre Historic & Esplanade Reserve, Ferry Road Reserve and Riverhaven Drive Reserve are also nearby.

#### **KEY MANAGEMENT ISSUES**

- Potential constraints on ground intrusive projects and activities due to potential contamination, and notification of potential hazards may be required for some activities.
- 2. Risk of boat maintenance activities carried out on the park affecting the water quality of Weiti River.

#### **MANAGEMENT FOCUS**

Coastal, see 10.1

#### **MANAGEMENT PRINCIPLES**

Refer to Section 8

#### **GENERAL POLICIES**

Refer to Section 11

#### **MANAGEMENT INTENTIONS**

- Ongoing monitoring and inspections of potential contamination to ensure safe use by public.
- 2. Manage activities undertaken on the park, particularly boat maintenance and park development, to protect the water quality of the Weiti River.
- 3. To maintain and consider opportunities to enhance safe and obvious public access to the park's water frontage and public use of the boat launching facilities.



# **Waiora Reserve**

#### **VALUES**

#### **KNOWN CULTURAL VALUES**

Refer to mana whenua.

#### **KEY RECREATIONAL VALUES**

- Community events
- Community leisure and recreation
- Informal recreation general

#### **OTHER INFORMATION**

- Access through the park links Waiora Road and Brightside Road.
- Brookvale Reserve, D'Oyly/Stanmore Bay Weir Reserve and Stanmore Bay West Beach Reserve are nearby.

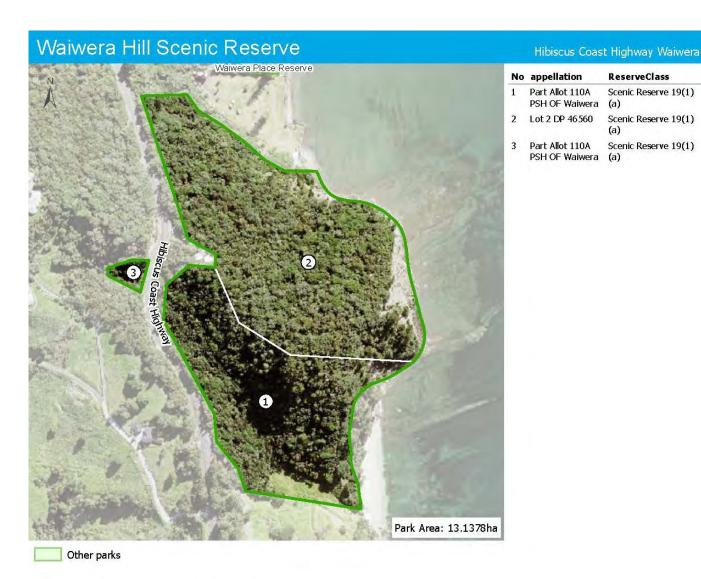
#### **MANAGEMENT FOCUS**

Informal recreation, see 10.2

#### **MANAGEMENT PRINCIPLES**

Refer to Section 8

#### **GENERAL POLICIES**



# **Waiwera Hill Scenic Reserve**

#### **VALUES**

#### **KNOWN CULTURAL VALUES**

Area of cultural significance - refer to mana whenua.

#### **KEY RECREATIONAL VALUES**

- Informal recreation general
- Walking trails

#### SIGNIFICANT NATURAL VALUES

WF4 Coastal broadleaved forest - with the canopy dominated by pohutukawa, nikau, kowhai, karaka and puriri. Tawapou (threatened species) have been found in the park.

#### **OTHER INFORMATION**

There is a small area of parkland on the western side of Hibiscus Coast Highway which is part of Part Allotment 110A DP 7552.

ReserveClass

Scenic Reserve 19(1)

Scenic Reserve 19(1)

Scenic Reserve 19(1)

- James Titford Reserve, Strand Reserve Waiwera and Waiwera Place Reserve are nearby.
- An adjacent area of Watercare managed land with tanks, being Allotment 660 Parish of Waiwera, is out of scope of this plan.

#### **KEY MANAGEMENT ISSUE**

1. Invasive pest plants particularly on the edge of the bush and at the northern end of the park and coastal cliffs include pampas, tree privet, cotoneaster, climbing asparagus and other non-native vegetation such as phoenix palms and pine trees.

#### **MANAGEMENT PRINCIPLES**

Refer to Section 8

#### **GENERAL POLICIES**

Refer to Section 11

#### **MANAGEMENT INTENTION**

1. Protect the natural values and character of the park and consider implementing pest animal control, and pest plant control focusing along the park's road edge and coastal cliff edge.



# **Waiwera Place Reserve**

#### **VALUES**

#### **KNOWN CULTURAL VALUES**

Refer to mana whenua.

#### **KEY RECREATIONAL VALUES**

- Beach access
- Connection
- Informal recreation general

#### **HERITAGE VALUE**

Historic Tree - Exotic Pine (CHI No.16181).

#### **OTHER INFORMATION**

 Coastal hazards have eroded parts of the park. As a result, a significant part of the park's former land may now be located in the common marine and coastal area (CMCA).

- Access through the park links Waiwera Place and Waiwera Road.
- James Titford Reserve, Strand Reserve Waiwera, Waiwera Hill Scenic Reserve and Waiwera Rd Esplanade Reserve are nearby.

#### **MANAGEMENT FOCUS**

Recreation and ecological linkage, see 10.4 Note: The management focus only applies to the land classified recreation reserve under the Reserves Act 1977.

#### **MANAGEMENT PRINCIPLES**

Refer to Section 8

#### **GENERAL POLICIES**

# Waiwera Road Esplanade Reserve No appellation

James Titford Reserve, Strand Reserve

Waiwera Road Waiwera

ReserveClass

(Esplanade) Reserve

Allot 646 PSH OF Local Purpose

Waiwera

# **Waiwera Road Esplanade Reserve**

#### **VALUES**

#### **KNOWN CULTURAL VALUES**

Area of cultural significance - refer to mana whenua.

#### **OTHER INFORMATION**

May be subject to coastal inundation during storm events.

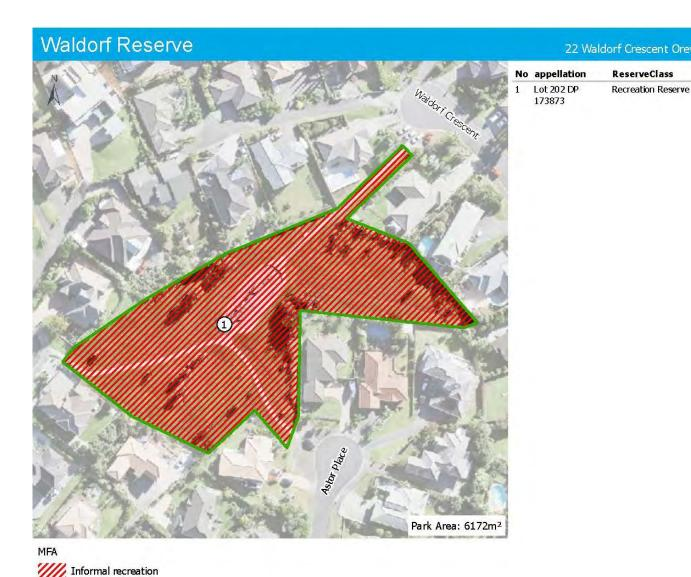
Waiwera and Waiwera Place Reserve are nearby.

#### **MANAGEMENT PRINCIPLES**

Refer to Section 8

Park Area: 415m<sup>2</sup>

#### **GENERAL POLICIES**



# **Waldorf Reserve**

#### **VALUES**

#### **KNOWN CULTURAL VALUES**

Refer to mana whenua

#### **KEY RECREATIONAL VALUES**

Informal recreation - general

#### **OTHER INFORMATION**

 Access through the park link Astor Place and Waldorf Crescent.  Ascot Way Reserve, Grovenor Drive Reserve, Ngahere Jelas Reserve and Roberta Crescent Reserve are nearby.

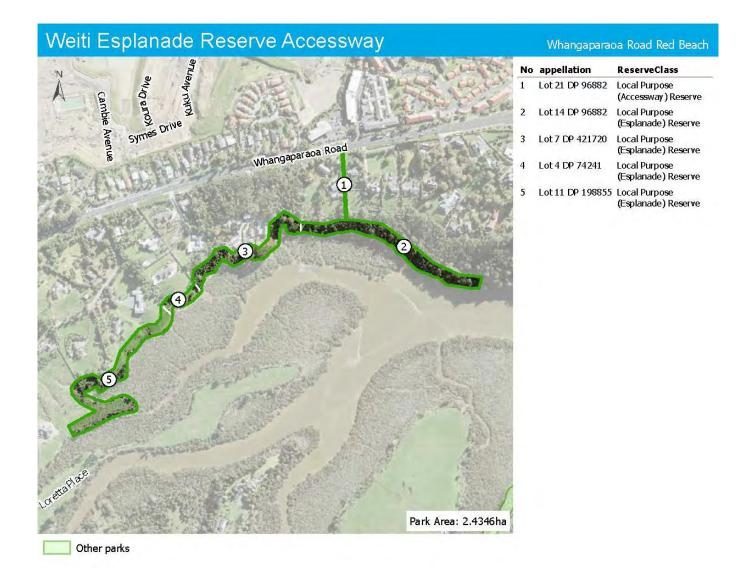
#### **MANAGEMENT FOCUS**

Informal recreation, see 10.2

#### **MANAGEMENT PRINCIPLES**

Refer to Section 8

#### **GENERAL POLICIES**



# Weiti Esplanade Reserve Accessway

#### **VALUES**

#### **KNOWN CULTURAL VALUES**

Refer to mana whenua.

#### **SIGNIFICANT NATURAL VALUES**

- SA1 Mangrove forest scrub.
- VS2 Kanuka scrub forest.
- WF4 Pohutukawa puriri broadleaved forest.

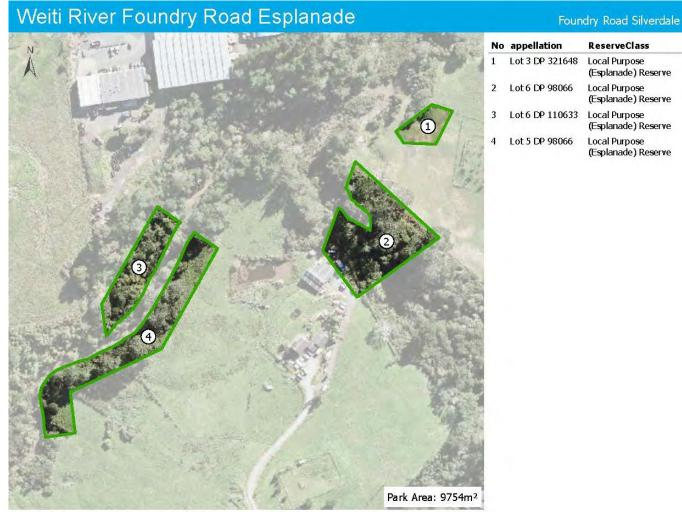
#### **OTHER INFORMATION**

 May be subject to coastal inundation during storm events.  Taikura Avenue Reserve, Weiti River Lennon Access Road Esplanade and Weiti River Titan Place Esplanade are nearby.

#### **MANAGEMENT PRINCIPLES**

Refer to Section 8

#### **GENERAL POLICIES**



# **Weiti River Foundry Road Esplanade**

#### **VALUES**

#### **KNOWN CULTURAL VALUES**

Refer to mana whenua.

#### **SIGNIFICANT NATURAL VALUES**

- SA1 Mangrove forest scrub.
- VS3 Manuka kanuka scrub.

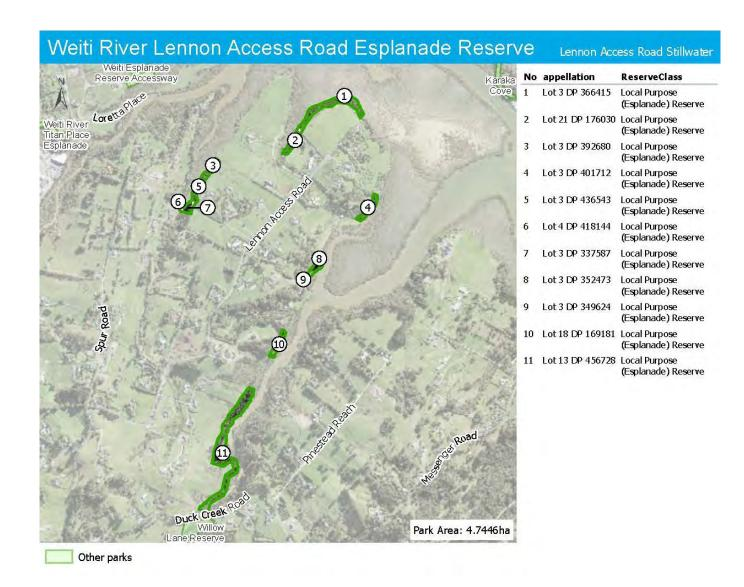
#### **OTHER INFORMATION**

 May be subject to coastal inundation during storm events.

#### **MANAGEMENT PRINCIPLES**

Refer to Section 8

#### **GENERAL POLICIES**



# Weiti River Lennon Access Road Esplanade Reserve

#### **VALUES**

#### **KNOWN CULTURAL VALUES**

Refer to mana whenua.

#### **OTHER INFORMATION**

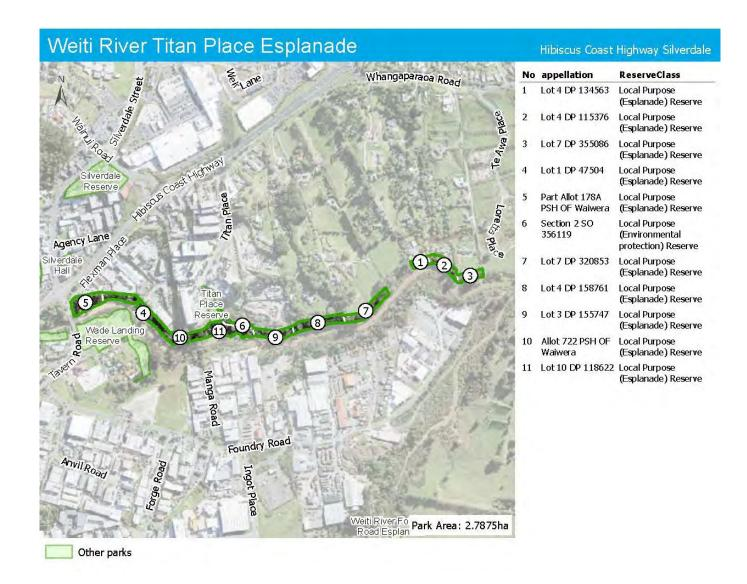
- May be subject to coastal inundation during storm events.
- The park is made up of a number of disconnected parcels.

 Weiti Esplanade Reserve Accessway and Willow Lane Reserve are nearby.

#### **MANAGEMENT PRINCIPLES**

Refer to Section 8

#### **GENERAL POLICIES**



# Weiti River Titan Place Esplanade

#### **VALUES**

#### **KNOWN CULTURAL VALUES**

Refer to mana whenua.

#### **KEY RECREATIONAL VALUES**

- Connection
- Informal recreation general

#### **SIGNIFICANT NATURAL VALUES**

SA1 Mangrove forest scrub.

#### **OTHER INFORMATION**

- May be subject to coastal inundation during storm events.
- The shared path through the park alongside the Weiti River connects Titan Place Reserve and Flexman Place.

 36 Hibiscus Coast Highway Reserve, Industrial Court Esplanade Reserve, Silverdale Hall, Silverdale Reserve, Tavern Road Esplanade Reserve, Wade Landing Reserve Weiti Esplanade Reserve Accessway are also nearby.

#### **MANAGEMENT PRINCIPLES**

Refer to Section 8

#### **GENERAL POLICIES**



# **Weiti Views Reserve**

#### **VALUES**

#### **KNOWN CULTURAL VALUES**

Refer to mana whenua

#### **KEY RECREATIONAL VALUES**

- Connection
- Informal recreation general
- Play space

#### **OTHER INFORMATION**

Blue Heron Rise Esplanade, Brookvale
 Reserve, Poplar Road Esplanade Reserve and
 Shadon-Springtime Reserve are nearby.

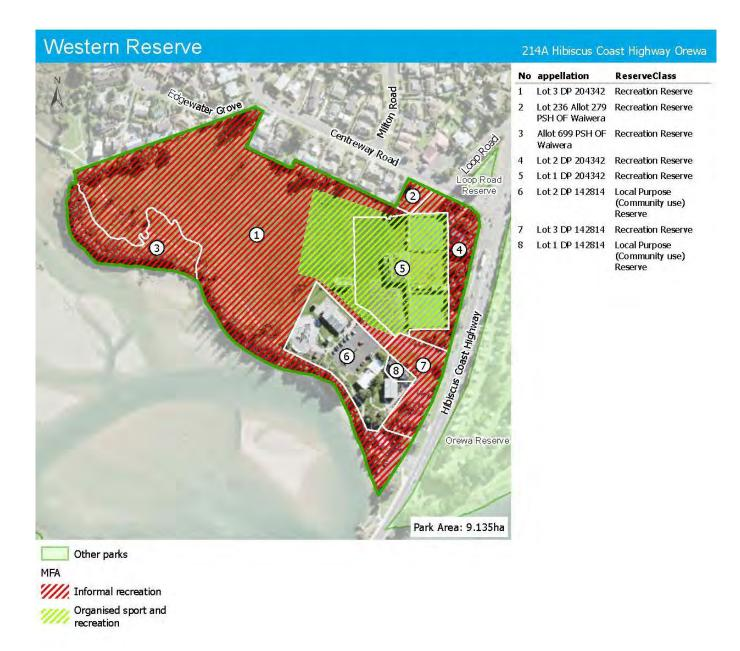
#### **MANAGEMENT FOCUS**

Informal recreation, see 10.2

#### **MANAGEMENT PRINCIPLES**

Refer to Section 8

#### **GENERAL POLICIES**



#### **Western Reserve**

#### **LEASES & LICENCES**

Current and contemplated leases and licences within existing footprints for:

- Organised sport and facilities including lawn bowls and petanque (Lot 1 DP 204342).
- Organised recreation and education activities and facilities including for dog training.
- Provision of community activities and services including for community house and childcare services, youth centre and café (Lot 2 DP 142814, Lot 2 DP 204342).

 Activities, services and associated facilities relating to performing and visual arts including for teaching, exhibition and shows (Lot 1 and 2 DP 142814).

#### **VALUES**

#### **KNOWN CULTURAL VALUES**

 Area of cultural significance – refer to mana whenua.

#### **KEY RECREATIONAL VALUES**

- Boat launching
- Community events
- Community leisure and recreation

- Connection
- Cycling
- Education
- Informal recreation general
- Organised sport
- Play space
- Shared paths
- Water based activities

#### SIGNIFICANT NATURAL VALUES

SA1 Mangrove forest scrub.

#### **OTHER INFORMATION**

- May be subject to coastal inundation during storm events.
- Closed landfill. Ongoing environmental monitoring and inspections of the closed landfill to ensure safe use by public.
- The Orewa Millennium Walkway and Te Ara Tahuna Cycleway and walk routes follow the Orewa River edge along the park's southern boundary.
- The park and walkway adjoin the Riverside Marginal Strip on its north western boundary.
- Amorino Reserve, Centreway Reserve, Loop Road Reserve, Maygrove Esplanade Reserve, Orewa Estuary South Bridge Esplanade Reserve, Orewa Reserve, Pohutukawa Reserve and Esplanade, Riverside Road Esplanade Reserve, Settlers Grove Reserve (Eastern) and Te Motu-o-Marae-Ariki (Crocodile Island) are nearby parks.

#### **KEY MANAGEMENT ISSUES**

1. Historic land reclamation including a historic landfill backing onto the estuary margin contributes to poor winter drainage, boggy depressions and uneven ground.

- 2. Boat ramp usability is restricted due to the height of the Hibiscus Coast Highway Road bridge over the Orewa Estuary.
- 3. Limited passive surveillance from outside the park due to the combination of buildings around the park's periphery, portions of walkway routes located behind buildings, fence styles and car parking in the southeastern corner.
- 4. Potential constraints for ground intrusive projects and activities in area of closed landfill. Notification of potential hazards may be required for some activities.

#### **MANAGEMENT FOCUS (refer to map)**

- Informal recreation, see 10.2
- Organised sport and recreation, see 10.5
   Note: The management focus areas only apply to the land classified recreation reserve under the Reserves Act 1977.

#### MANAGEMENT PRINCIPLES

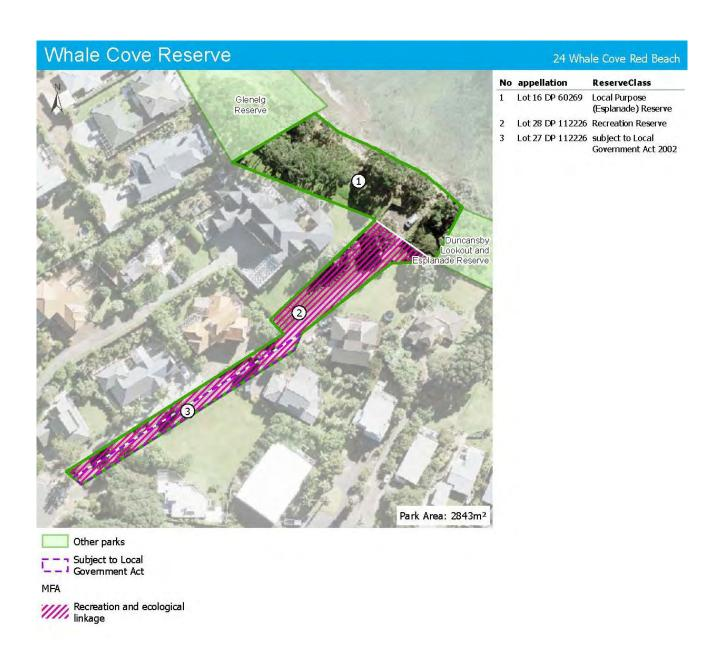
Refer to Section 8

#### **GENERAL POLICIES**

Refer to Section 11

#### **MANAGEMENT INTENTIONS**

- Encourage initiatives and consider opportunities that deliver on (implement) the Orewa Estuary Te Ara Tahuna Community Restoration Plan 2017.
- 2. Consider opportunities for individual, family and group fitness including proposals that link to and extend any future fitness network along Te Ara Tahuna Cycle way and Orewa River loop.
- Encourage initiatives and consider opportunities to maximise the use of the open space area of the park for events and casual park use.



### **Whale Cove Reserve**

#### **VALUES**

#### **KNOWN CULTURAL VALUES**

 Area of cultural significance - refer to mana whenua.

#### **KEY RECREATIONAL VALUES**

- Beach access
- Connection

#### **OTHER INFORMATION**

- May be subject to coastal inundation during storm events.
- Access through the park links Whale Cove with Puawai Bay. The park adjoins Glenelg

Reserve to the north and Duncansby Lookout and Esplanade Reserve to the south.

#### **MANAGEMENT FOCUS**

Recreation and ecological linkage, see 10.4
 Note: The management focus only applies to the land classified recreation reserve under the Reserves Act 1977.

#### **MANAGEMENT PRINCIPLES**

Refer to Section 8

#### **GENERAL POLICIES**



# **Whaley Greens Reserve**

#### **VALUES**

#### **KNOWN CULTURAL VALUES**

Refer to mana whenua.

#### **KEY RECREATIONAL VALUES**

Connection

#### **OTHER INFORMATION**

- Access through this park links Manuel Road, Outlook Terrace, Gumdigger Rise and Percy Greens
- Auger Lane Reserve, Grut Greens Reserve, Harris Reserve, Metro Park – West, Percy

Greens Reserve and Pioneer Rise Reserve are nearby.

#### **MANAGEMENT FOCUS**

Recreation and ecological linkage, see 10.4

#### **MANAGEMENT PRINCIPLES**

Refer to Section 8

#### **GENERAL POLICIES**



# **Whangaparaoa Community Centre**

#### **LEASES & LICENCES**

Current and contemplated leases and licenses within existing footprints for:

 Community-based activities and services including support services for the development health and wellbeing of children including Plunket.

#### **VALUES**

#### **KNOWN CULTURAL VALUES**

Refer to mana whenua.

#### **KEY RECREATIONAL VALUES**

- Community events
- Community leisure and recreation
- Education

#### **OTHER INFORMATION**

- The reserve provides access to the rear of the adjacent Whangaparaoa Community Hall.
- Arkles Bay Beachfront Reserve, Arkles Strand Esplanade Reserve, Edith Hopper Park, Elan Reserve, Link Crescent Reserve, McKenzie Avenue Reserve, Palmgreen Reserve & Rata Road Accessway, Polkinghorne Reserve and Stanmore Bay Park are all nearby.

#### **MANAGEMENT PRINCIPLES**

Refer to Section 8

#### **GENERAL POLICIES**

#### **MANAGEMENT INTENTIONS**

1. Investigate options to formalise the existing driveway through the reserve that leads to the rear of the Whangaparaoa Community Hall.



# **Willow Lane Reserve**

#### **VALUES**

#### **KNOWN CULTURAL VALUES**

Refer to mana whenua.

#### **OTHER INFORMATION**

 Weiti River Lennon Access Road Esplanade is to the north.

#### **MANAGEMENT PRINCIPLES**

Refer to Section 8

#### **GENERAL POLICIES**





MANAGEMENT FOCUS

Informal recreation, see 10.2

No appellation

ReserveClass

Lot 17 DP 53791 Recreation Reserve

#### **MANAGEMENT PRINCIPLES**

Refer to Section 8

#### **GENERAL POLICIES**

Refer to Section 11

# **Zita Reserve**

//// Informal recreation

#### **VALUES**

#### **KNOWN CULTURAL VALUES**

Refer to mana whenua.

#### **KEY RECREATIONAL VALUES**

• Informal recreation - general

#### **OTHER INFORMATION**

Beauvoir Avenue Reserve, Tindalls Beachfront Reserve, Gulf Harbour to Matakatia Esplanade, Hardley Reserve, Matakatia Parade Beachfront Reserve, Matakatia Parade Reserve and Matakatia Scenic Reserve are all nearby.

