

Mahere Whakatauira Mana Whakahaere Papa Rēhia ā-Rohe o Hibiscus and Bays

Hibiscus and Bays Local Parks Management Plan

Volume 2, A-L July 2022



aucklandcouncil.govt.nz

Rārangi Upoko / Table of Contents

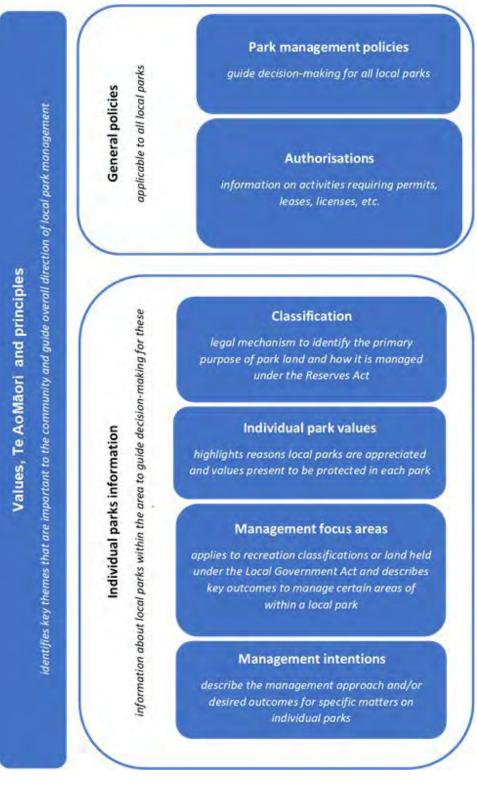
12 Ng	ā Papa Rēhia Tū Takitahi / Individual Parks	
12.1	Me pēhea te pānui i ngā whārangi papa rēhia takitahi / How to read the individu	•
12.2	Pae tohu / Map key	104
12.3	Suburb maps	
12.4	Ngā whārangi papa rēhia tū takitahi / Individual park sheets	
36 Hi	ibiscus Coast Highway Reserve	
Albat	tross Reserve	115
Alice	Eaves Scenic Reserve	117
Alver	na Heights Reserve	119
Amoi	rino Reserve	120
Arde	rn Lookout Reserve	122
Arkle	es Bay Beachfront Reserve	123
Arkle	es Strand Esplanade Reserve	125
Arkle	es Strand Reserve	
Arklo	ow Reserve	127
Arrar	ר Point Esplanade Reserve	
Arun	del Reserve	
Asco	t Way Reserve	131
Auge	r Lane Reserve	132
Balbo	Da Reserve	133
Barw	ick Reserve	134
Bay S	Street Reserve	135
Beac	hwood Drive Reserve	
Beau	voir Avenue Reserve	137
Belle	-Mer Place Reserve	
Blake	e Greens Reserve	140
Blue	Heron Rise Esplanade	142
Bran	don Reserve	143
Broo	kvale Reserve	144
Brow	ns Walk Reserve	145
Bruce	e Scott Reserve	146
Brun	ton Park	147

Buccaneer Court Recreation Reserve	148
Burwood Reserve	149
Buster Elliot Memorial Landing Reserve	150
Cape Cod Drive Reserve	152
Castaway Place – Admiralty Rise Accessway	153
Centreway and Florence Avenue Reserve	154
Centreway Reserve	155
Chatham Hill Reserve	157
Chelverton Reserve	158
Cochrane-Mckenzie Reserve	160
Cooper-Lea Reserve	161
Crampton Court Reserve	
Croix Green Reserve	164
Crown Reserve	165
Dacre Grove Reserve	166
Dacre Historic and Esplanade Reserve	
Double Bay Place Reserve	169
D'Oyly/Stanmore Bay Weir Reserve	171
Duck Creek Reserve	173
Duncansby Lookout and Esplanade Reserve	174
East Avenue Tiri Road Esplanade Reserve	175
Edith Hopper Park	176
Elan Reserve	
Everard Reserve	180
Fairhaven Walk	
Farnell-Cascaden Reserve	
Fennell Crescent to Millwater Parkway Accessway	184
Ferry Road / Hawaiian Parade Junction Reserve	
Ferry Road Reserve	186
Fisherman's Rock Reserve	
Forest Glen Esplanade	189
Francis Avenue Reserve	190
Galbraith Greens Reserve	191
Gilshennan Reserve	
Glenelg Reserve	194

Grant Park	195
Grovenor Drive Reserve	197
Grut Greens Reserve	198
Gulf Harbour Drive Plantation Reserve	200
Gulf Harbour Marina Hammerhead Reserve	201
Gulf Harbour Marina Recreation Reserve	203
Gulf Harbour to Matakatia Esplanade	205
Gulf Harbour Village Reserve	206
Hardley Reserve	208
Harris Reserve	209
Harvest Avenue Reserve	210
Hatfields Beach Reserve	
Higham Ferrers Reserve	213
Industrial Court Esplanade Reserve	214
Inlet Views Reserve	215
Island View Drive Reserve	216
James Titford Reserve	217
Jamie Hansen Park	218
Jelas/Moffat Esplanade Reserve	219
Johns Creek Reserve	221
Joydon Place Reserve	222
Karaka Cove	223
Karepiro Drive Reserve	225
Kelly Greens Reserve	227
Kensington Drive Reserve	228
Kensington Terrace Reserve	229
Kinloch Reserve	230
Lakeside Reserve	231
Landmark Terrace Reserve	233
Link Crescent Reserve	234
Little Manly Beach Reserve	236
Loop Road Reserve	238

12 Ngā Papa Rēhia Tū Takitahi / Individual Parks

This section covers the 285 parks in Hibiscus and Bays which are presented in individual sheets in alphabetical order. Please note these need to be read in conjunction with the park management principles and policies in Volume I of this plan.



12.1 Me pēhea te pānui i ngā whārangi papa rēhia takitahi / How to read the individual park sheets

size.

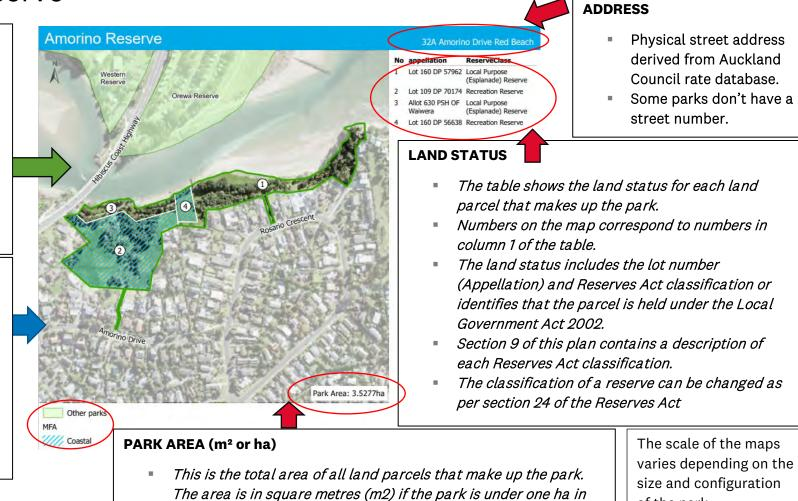
The following template explains how the content of the individual park sheets have been populated, including reference documents.

Amorino Reserve

Local parks that are adjacent, or in close proximity to a park will often be visible on the map.

In this example Orewa Reserve and Western Reserve sit on the north side of the estuary from Amorino Reserve.

The hatching shows management focus areas for land classified as recreation reserve or land held under the Local Government Act. In this example the recreation reserve has a Coastal management focus.



of the park.

LEASES & LICENCES

Example: Current or contemplated leases and licences within existing footprints for:

Organised sport and facilities including lawn bowls and petanque (recreation reserve)

- This section identifies the types of leases and licence activities that are contemplated within existing lease area footprints. It will generally reflect the current lease/licence activities on the park and identify the land classification where these types of lease or licence activities can occur i.e., recreation reserve or local purpose (community use) reserve.
- Note: if new future leases types/activities are known/anticipated these will be identified/contemplated in the management intention section.

VALUES KNOWN CULTURAL VALUES

- This section identifies areas of cultural significance to mana whenua. The examples below show the different levels of information how it will be displayed. All examples emphasise the need to discuss potential impacts on cultural values with mana whenua.
- **Example 1:** Area of cultural significance– refer to mana whenua.

This indicates areas that are likely to have significance for mana whenua. For example, many coastal or estuarine areas in Hibiscus and Bays may have been traditional food gathering or fishing areas, transportation routes or part of a wider cultural landscapes. This information is often not recorded or available to the public.

 Example 2: Recorded archeological site(s) of Māori origin – refer to mana whenua. This indicates a recorded Cultural Heritage Inventory (CHI) site of Māori origin. For example, common CHI sites in Hibiscus and Bays are middens, pits and terraces.

 Example 3 - Ringditch Pa site (CHI No. 11637) close to the Hillcrest Road boundary extending over lots 11 to 15 - refer to mana whenua.

This indicates in more detail a significant or unique recorded CHI site. This level of detail is only provided for larger or more prominent recorded sites.

 Example 4 - Refer to mana whenua. 'Refer to mana whenua' will be displayed when an area or specific site has not been identified. Mana whenua may not always want to indicate or publicise areas or sites of cultural significance. Therefore, it is important to refer to mana whenua to ensure activities on parks can avoid impact on cultural values where no specific information is given in this section.

KEY RECREATIONAL VALUES

- This section outlines a list of key recreational activities currently associated with the park. The impact on these need to be considered alongside other park values when approving/determining what activities can take place on parks. Refer to the table in Appendix I later in Part D for descriptions of these values.
- This is not an exhaustive list or the only recreational values for a park but is intended to be a start point that indicates known prominent values associated with that park.
- Example: Beach access / Connection / Play space

SIGNIFICANT NATURAL VALUES

- **Example 1:** WF11 Kauri podocarp broadleaved forest.
- Example 2: High quality native vegetation including Kauri forest remnant at the east end, which includes mature Kauri – oldest estimated at 300 years.

- This section is predominantly populated from data contained in the *Indigenous terrestrial and wetland ecosystems of Auckland 2017*. The document describes 36 terrestrial and wetland ecosystems in the Auckland region and is based on the national ecosystem classification system. The description in example 1 above *WF11 Kauri podocarp broadleaved forest* relates to the relevant section in the document which provides details on ICUN threat status (e.g., least concern, vulnerable, endangered, critically endangers, collapse). as well as distribution, characteristics, threats etc.
 - Some parks may have additional information as described in example 2 where additional information on specific or unique known natural values may be useful.
 - Note: Most parks by virtue have a variety of natural values the intention of this section is to identify known significant or unique values that may not be covered by the Auckland Unitary Plan Significant Ecological Area overlays.

HERITAGE VALUES

 Example: Historic Structure – Military gun emplacement (CHI No. 3234)

This section identifies recorded Cultural Heritage Inventory sites other than sites listed in the Known Cultural Values Section above. Examples include military structures, monuments, historic trees and places.

OTHER INFORMATION

 This section covers miscellaneous information specific to the park that may impact use or development.

Example: Contaminated Land – Closed Landfill

- Environmental monitoring and asset management, monitoring and inspections to ensure safe use by public.
- Potential constraints on ground intrusive projects and activities and notification of potential hazards.

KEY MANAGEMENT ISSUES

- Example: Stream bank erosion within the park is increasing as intensification of the surrounding residential area grows and more stormwater is discharged into the catchment. This section outlines management issues specific to the particular park.
- Note: this is not intended to be an exhaustive list of general park issues. Not all parks have a specific management issues, often issues are common to parks in general or to parks with the same management focus. These issues are generally covered in Part C under the management focus overview in Section 10 or in general policies in Section 11.

MANAGEMENT FOCUS

Examples:

- Informal recreation, see 10.2
- Organised sport and recreation, see 10.5
 Note: The management focus areas only apply to the land classified recreation reserve under the Reserves
 Act 1977 and the land subject to the Local Government Act 2002.
- Refer to Section 10 for a comprehensive explanation of how management focus areas apply to parks.
- Example 1: Maintain the informal recreation and coastal open space character of the park by balancing demands for increasing use of the park, particularly the beach frontage north of Laurence Street, for formal recreational activities and events (including those organised by lessees located on the park).
- Example 2: Consider implementing event free rest periods for parts of the park, or the whole park, to enable parkland to recover and protect causal use of the park during peak summer periods.

MANAGEMENT PRINCIPLES

GENERAL POLICIES

Refer to Section 11

MANAGEMENT INTENTION

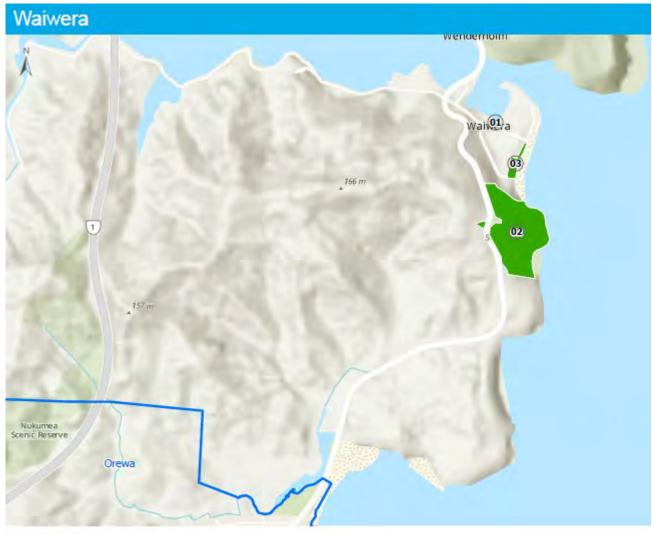
- Management intentions describe the management approach and/or desired outcomes for specific activities, experiences or issues on individual parks.
- This section may also provide direction on how specific activities should be provided for (i.e., maintaining public access to the beach) or what park unique features are intended to be retained, maintained altered or protected. It also may signal development opportunities (if known) that may be considered in the future.

12.2 Pae tohu / Map key

- Other parks
 Subject to Local Government Act
 Other Land Status
 Legal Road
 Crown
 Utility
 Management Focus Areas
 Coastal
 Community use
 Informal recreation
 Organised sport and recreation
 Protection of the natural environment
- Recreation and ecological linkage

12.3 Suburb maps





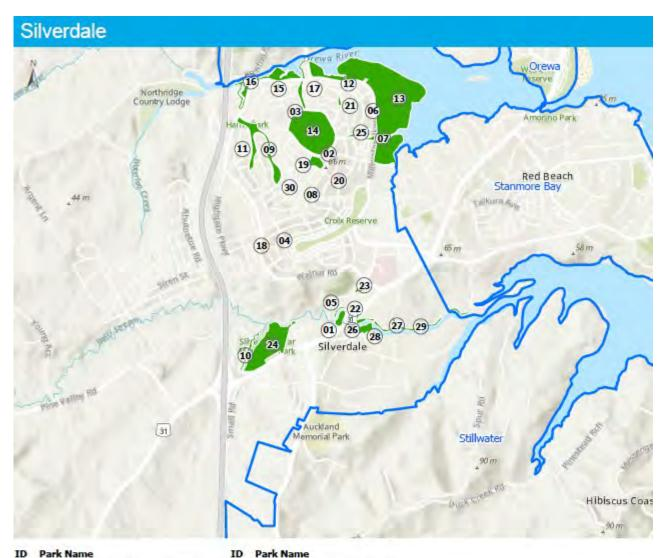
- ID Park Name
- 01 James Titford Reserve
- 02 Waiwera Hill Scenic Reserve
- 03 Waiwera Place Reserve



- 10 Forest Glen Esplanade
- 11 Grant Park
- 12 Grovenor Drive Reserve
- Harvest Avenue Reserve 13
- 14 Hatfields Beach Reserve
- 15 Jamie Hansen Park

- 23 Maygrove Reserve
- Moana Reserve 24
- 25 Moenui Avenue Reserve
- 26 Ngahere Jelas Reserve
- Nickell Place Reserve 27
- 28 Nukumea Common Reserve
- 29 Ocean View Road Plantation Reserve
- 30 Orewa Marine Parade Reserve

- 39 Riverside Road Esplanade Reserve
- 40 Roberta Crescent Reserve
- 41 Settlers Grove Reserve (Eastern)
- Settlers Grove Reserve (Western) 42
- Victor Eaves Park 43
- Waldorf Reserve 44
- 45 Western Reserve



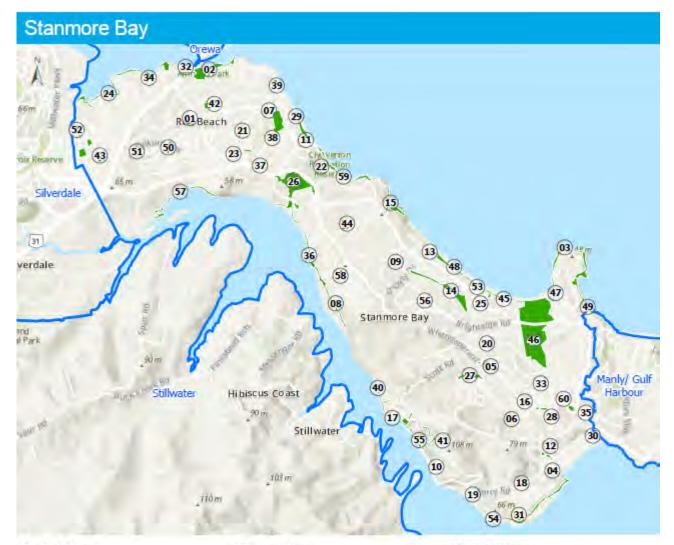
ID	Park Name
01	36 Hibiscus Coast Highway Reserve
02	Auger Lane Reserve
03	Blake Greens Reserve
04	Croix Green Reserve
05	Esplanade Reserve Off Industrial Court
06	Fennell Crescent to Millwater Parkway Accessway
07	Galbraith Greens
80	Grut Greens
09	Harris Reserve

- 10 Johns Creek Reserve
- Kelly Greens Reserve 11
- Major Henry Greens Reserve 12
- 13 Metro Park - East
- Metro Park West 14
- 15 Millwater Park Playground Reserve

ID Park Name

- 16 Millwater Parkway Bush Reserve
- 17 Moores Road Reserve
 - Ormonde Drive Reserve 18
 - Percy Greens Reserve 19
 - **Pioneer Rise Reserve** 20
 - 21 Portland Park Road Reserve

 - 22 Silverdale Hall
 - 23 Silverdale Reserve
 - Silverdale War Memorial Park 24
 - 25 Stoney Homestead
 - Tavern Road Esplanade Reserve 26
 - 27 Titan Place Reserve
 - 28 Wade Landing Reserve
 - 29 Weiti River Titan Place Esplanade
 - 30 Whaley Greens Reserve



- ID Park Name
- 01 Albatross Reserve
- 02 Amorino Reserve
- 03 Ardem Lookout Reserve
- 04 Arkles Strand Reserve
- 05 Arklow Reserve
- 06 Barwick Reserve
- 07 Bay Street Reserve
- 08 Blue Heron Rise Esplanade
- 09 Brookvale Reserve
- 10 Bruce Scott Reserve
- 11 Chelverton Reserve
- 12 Cochrane-Mckenzie Reserve
- 13 Cooper Lea Reserve
- 14 D'Oyly/Stanmore Bay Weir Reserve
- 15 Duncansby Lookout and Esplanade Reserve
- 16 Elan Reserve
- 17 Fairhaven Walk
- 18 Ferry Road / Hawaiian Parade Junction Reserve
- 19 Ferry Road Reserve
- 20 Francis Avenue Reserve

ID Park Name

- 21 Gilshennan Reserve
- 22 Glenelg Reserve
- 23 Higham Ferrers Reserve
- 24 Jelas / Moffat Esplanade Reserve
- 25 Joydon Place Reserve
- 26 Karaka Cove
- 27 Karepiro Drive Reserve
- 28 Link Crescent Reserve
- 29 Marellen Drive Beach Reserve
- 30 McKenzie Avenue Reserve
- 31 Mollyhawk Reserve
- 32 Orewa Estuary South Bridge Esplanade Reserve
- 33 Palmgreen Reserve and Rata Road Accessway
- 34 Pohutukawa Reserve and Esplanade
- 35 Polkinghome Reserve
- 36 Poplar Road Esplanade Reserve
- 37 Red Beach Lookout Reserve
- 38 Red Beach Park
- 39 Red Beach Waterfront Reserve
- 40 Riverhaven Drive Esplanade

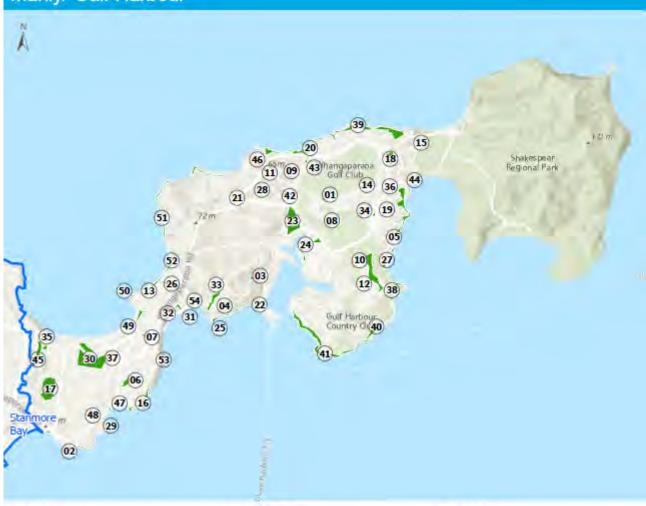
ID Park Name

- 41 Riverhaven Drive Reserve
- 42 Rosario Reserve
- 43 Seagate Reserve
- 44 Shadon-Springtime Reserve
- 45 Stanmore Bay East Beach Reserve
- 46 Stanmore Bay Park
- 47 Stanmore Bay Road-Ardem Avenue Accessway
- 48 Stanmore Bay West Beach Reserve
- 49 Swann Beach Reserve
- 50 Taikura Avenue Reserve
- 51 Tatou Pounamu Park
- 52 Totara Views Reserve
- 53 Vipond Road Beach Reserve
 - Wade Heads Esplanade
- 55 Wade River Road Reserves
- 56 Waiora Reserve

54

- 57 Weiti Esplanade Reserve Accessway
- 58 Weiti Views Reserve
- 59 Whale Cove Reserve
- 60 Whangaparaoa Community Centre

Manly/ Gulf Harbour



ID Park Name

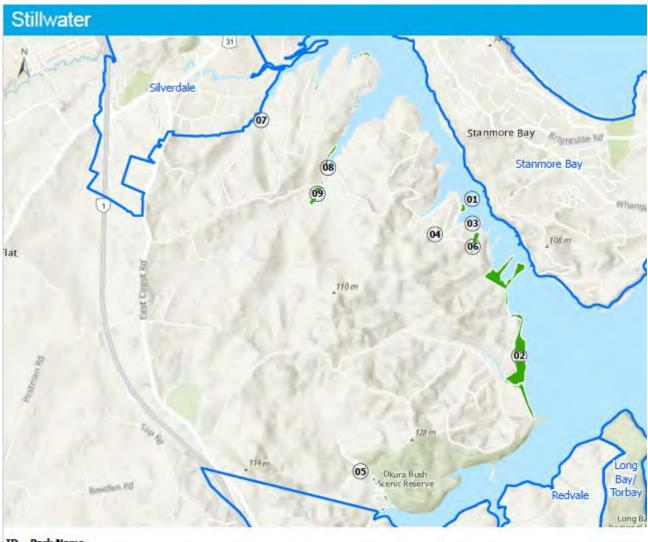
- 01 Alverna Heights Reserve
- 02 Arkles Strand Esplanade Reserve
- 03 Balboa Reserve
- 04 Beauvoir Avenue Reserve
- 05 Belle-Mer Place Reserve
- 06 Brandon Reserve
- 07 Browns Walk Reserve
- 08 Buccaneer Court Recreation Reserve
- 09 Burwood Reserve
- 10 Cape Cod Drive
- 11 Castaway Place Admiralty Rise Accessway
- 12 Chatham Hill Reserve
- 13 Crown Reserve
- 14 Dacre Grove Reserve
- 15 Double Bay Place Reserve
- 16 East Avenue Tiri Road Esplanade Reserve
- 17 Edith Hopper Park
- 18 Everard Reserve

ID Park Name

- 19 Famell-Cascaden Reserve
- 20 Fisherman's Rock Reserve
- 21 Gulf Harbour Drive Plantation Reserve
- 22 Gulf Harbour Marina Hammerhead
- Reserve
- 23 Gulf Harbour Recreation Reserve
- 24 Gulf Harbour Village Reserve
- 25 Gulf Harbour to Matakatia Esplanade
- 26 Hardley Reserve
- 27 Island View Drive Reserve
- 28 Kensington Terrace Reserve
- 29 Little Manly Beach Reserve
- 30 Manly Park
- 31 Matakatia Parade Beachfront Reserve
- 32 Matakatia Parade Reserve
- 33 Matakatia Scenic Reserve
- 34 Maylee Crescent Reserve
- 35 Moreton Drive Bush Reserve
- 36 Okoromai-Clansman Reserve

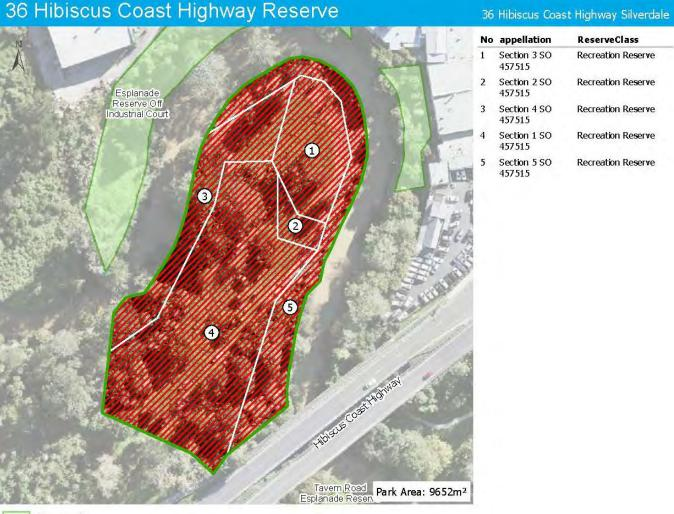
ID Park Name

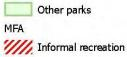
- 37 Owens Lookout Reserve
- 38 Pacific Cliffs Drive Reserve
- 39 Pacific Parade Coastal Reserve
- 40 Pinecrest Drive Reserve
- 41 Rakauananga Point Esplanade Reserve
- 42 Regency Park Drive Plantation Reserve
- 43 Regency Park Drive Reserve
- 44 Shakespeare Esplanade Reserve
- 45 Shuttleworth Reserve and Garroway Green Reserve
- 46 Siesta Terrace Reserve
- 47 South Avenue Reserve
- 48 Sundown Reserve
- 49 The Esplanade Manly Beachfront (East)
- 50 Tindalls Bay Road to Crown Road Esplanade & Tindalls Bay Road Plantation Reserve
- 51 Tindalls Beach to Coal Mine Bay Esplanade
- 52 Tindalls Beachfront Reserve
- 53 Tiri Reserve
- 54 Zita Reserve



- ID Park Name
- Buster Elliot Memorial Landing Reserve 01
- 02 Dacre Historic and Esplanade Reserve
- 03 Duck Creek Reserve
- 04 Inlet Views Reserve
- 05 Okura River Esplanade
- 06 Stillwater Reserve
- 07 Weiti River Foundry Road Esplanade
- 08 Weiti River Lennon Access Road Esplanade Reserve
- 09 Willow Lane Reserve

12.4 Ngā whārangi papa rēhia tū takitahi / Individual park sheets





36 Hibiscus Coast Highway Reserve

VALUES

KNOWN CULTURAL VALUES

Refer to mana whenua.

KEY RECREATIONAL VALUE

Informal recreation – general

SIGNIFICANT NATURAL VALUES

 Native vegetation including kauri, totara, manuka and tanekaha.

OTHER INFORMATION

The Weiti Stream surrounds the park on three sides.

 Industrial Court Esplanade Reserve is on the other side of Weiti River; Tavern Road Esplanade Reserve is on the other side of Hibiscus Coast Highway. Silverdale Hall, Silverdale Reserve and Wade Landing Reserve are also nearby.

KEY MANAGEMENT ISSUE

1. Pest plants threatening the ecological integrity of riparian areas.

MANAGEMENT FOCUS

Informal recreation, see 10.2

MANAGEMENT PRINCIPLES

GENERAL POLICIES

Refer to Section 11

MANAGEMENT INTENTION

- To protect and enhance the natural values of the park including kauri, totara, manuka and tanekaha, native wildlife and associated ecosystems.
- 2. Consider improving recreational access, use and ecological enhancement including the proposals outlined in the <u>36 Hibiscus Coast</u> <u>Highway Concept Plan</u>.
- 3. Consider formally naming the park.

Albatross Reserve

7 Albatross Road Red Beach appellation ReserveClass

N	R	No
2024		1 2
P Abatross Road	1084	3
Par Andra	P	
	2	
	10:12	
	1	
	2	
	/	
ALLA Long	A AND	
Nerte	Carton to	
Kukuwai Averue	ENERGY ST	
	Park Area: 3968m ²	
Other Land Status		

No appellation Reser

Lot 21 DP 55108	Recreation Reserve
Part Lot 59 DP 43890	Local Purpose (Accessway) Reserve
Lot 45 DP 57023	Recreation Reserve

Other Land Status Utility MFA Informal recreation

Albatross Reserve

VALUES

KNOWN CULTURAL VALUES

Refer to mana whenua.

KEY RECREATIONAL VALUES

- Connection
- Informal recreation general

OTHER INFORMATION

 Access through this park and the adjacent stormwater pond links Albatross Road and Kukuwai Avenue.

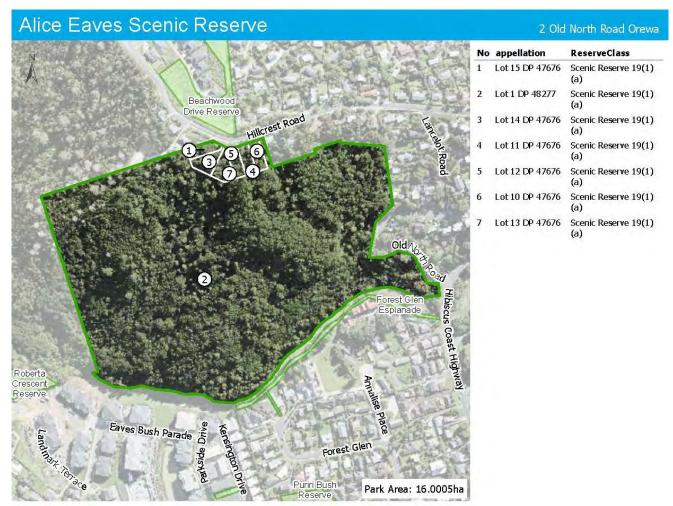
- Nearby parks are Rosario Reserve to the north-east and Taikura Avenue Reserve to the south-west.
- Council's stormwater management team are responsible for managing the Kukuwai Avenue stormwater detention pond predominantly located on the adjoining Lot 500 DP 496280. This lot provides access to the park from Kukuwai Avenue but is outside the scope of this plan.

MANAGEMENT FOCUS

 Informal recreation, see 10.2
 Note: The management focus only applies to the land classified recreation reserve under the Reserves Act 1977.

MANAGEMENT PRINCIPLES

- Refer to Section 8GENERAL POLICIES
- Refer to Section 11



Other parks

Alice Eaves Scenic Reserve

VALUES

KNOWN CULTURAL VALUES

 Ring ditch Pa site (CHI No. 11637) close to the Hillcrest Rd boundary extending over Lots 11 to 15 - refer to mana whenua.

KEY RECREATIONAL VALUES

- Connection
- Informal recreation general
- Nature based activities
- Walking trails

SIGNIFICANT NATURAL VALUES

- WF11 Kauri podocarp broadleaved forest.
- High quality native vegetation including kauri forest remnant at the east end, which includes mature kauri – oldest estimated at

300 years, other mixed podocarps and a range of indigenous hardwoods, low growing mosses, ferns and orchids.

- Habitat for range of rare and threatened botanical species including: Angramma Leptophylla, Astellia Grandis and Pterostylis cardiostigma.
- Nukumea Stream runs along the parks southern boundary.
- Glow worm grotto.

HERITAGE VALUES

 For the park's historical background refer to the previous Alice Eaves Scenic Reserve Management Plan 1998 (amended 2008).

OTHER INFORMATION

- Named after Alice Caroline Eaves whose family bequeathed the land to the nation in 1960.
- The Eaves Bush Appreciation Group along with the Orewa Lions Club undertake pest control and track maintenance in this reserve.
- The Hibiscus and Bays Greenways / Local Paths Plan 2016 identifies a potential Greenway connection through the park between Hillcrest Road and Old North Road. The Alice Eaves Scenic Reserve to Hatfield's Path is one of seven high priority greenway connections for Hibiscus and Bays.
- Access through the park links Hillcrest Road, Old North Road, Hibiscus Coast Highway and Eaves Bush Parade.
- Nearby parks include Arundel Reserve (via a path under the highway bridge), the Forest Glen Esplanade Reserve (separated through Nukumea Stream) and Beachwood Drive Reserve.

KEY MANAGEMENT ISSUES

- Risk of pathogen incursion, such as kauri dieback, infecting remnant kauri and other native vegetation due the to the extensive track network through the park, proximity of kauri to existing formed walking tracks and lack of board-walking.
- 2. Lower tracks used to access bike park on adjoining private property require higher levels of maintenance particularly in damp and swampy areas.

3. Incursion of invasive weed and animal pests.

MANAGEMENT PRINCIPLES

Refer to Section 8

GENERAL POLICIES

Refer to Section 11

MANAGEMENT INTENTIONS

- Actively protect and enhance natural values within the park particularly native vegetation, wildlife and associated ecosystems.
- 2. Support opportunities to protect the park from pathogen incursion, such as kauri dieback, including opportunities to improve, realign or relocate paths through the park particularly those near kauri.
- 3. Protect the natural character of the reserve and consider opportunities to improve park users' experience and ability to connect with nature.
- 4. Protect cultural heritage associated with the park including the remnant ring ditch Pa site particularly when considering any future development or park enhancement.
- Consider opportunities to improve connections through the park and deliver on the Hibiscus and Bays Greenways / Local Paths Plan 2016.
- 6. Consider rationalising underutilised and lowquality tracks, if required, to ensure limited maintenance resource can be focused on high use tracks and connections

Averna Heights Reserve

MFA

Alverna Heights Reserve

VALUES

KNOWN CULTURAL VALUES

Refer to mana whenua.

KEY RECREATIONAL VALUES

Informal recreation – general

OTHER INFORMATION

Buccaneer Court Recreation Reserve is to the south.

MANAGEMENT FOCUS

Informal recreation, see 10.2

GENERAL POLICIES

Amorino Reserve



32A Amorino Drive Red Beach

No	appellation	ReserveClass
1	Lot 160 DP 57962	Local Purpose (Esplanade) Reserve
2	Lot 109 DP 70174	Recreation Reserve
3	Allot 630 PSH OF Waiwera	Local Purpose (Esplanade) Reserve
4	Lot 160 DP 56638	Recreation Reserve

 The southern bank of the Orewa river mouth/estuary entrance forms the northern boundary of the park and may be subject to coastal inundation during storm events.

OTHER INFORMATION

- A public jetty located at the western end of Lot 160 DP 57962 provides recreational access from the park to the Orewa Estuary.
- Access through this park links Rosario Crescent, Amorino Drive and Hibiscus Coast Highway.
- Te Ara Tahuna cycleway route passes through the park.

Amorino Reserve

Other parks

VALUES

Coastal

MFA

KNOWN CULTURAL VALUES

 Area of cultural significance - refer to mana whenua.

KEY RECREATIONAL VALUES

- Connection
- Cycling
- Informal recreation general
- Shared paths

HERITAGE VALUES

 Historic Structure - Military Gun emplacement (CHI No.3033). Nearby parks include the Orewa Estuary South Bridge Reserve, Orewa Reserve and Western Reserve.

KEY MANAGEMENT ISSUES

 A combination of Onehari Chaos soil type and the impact of coastal hazards have resulted in poor drainage and erosion along the parks Orewa River / Estuary bank boundary.

MANAGEMENT FOCUS

Coastal, see 10.1

Note: The management focus only applies to the land classified recreation reserve under the Reserves Act 1977.

MANAGEMENT PRINCIPLES

Refer to Section 8

GENERAL POLICIES

Ardern Lookout Reserve No appellation Reserve Class 1 Lot 281 DP 39432 Local Purpose (Esplanade) Reserve

Other parks

Ardern Lookout Reserve

VALUES

KNOWN CULTURAL VALUES

 Area of cultural significance - refer to mana whenua.

KEY RECREATIONAL VALUE

Informal recreation – general

SIGNIFICANT NATURAL VALUES

CL1 Pohutukawa treeland flaxland rockland.

OTHER INFORMATION

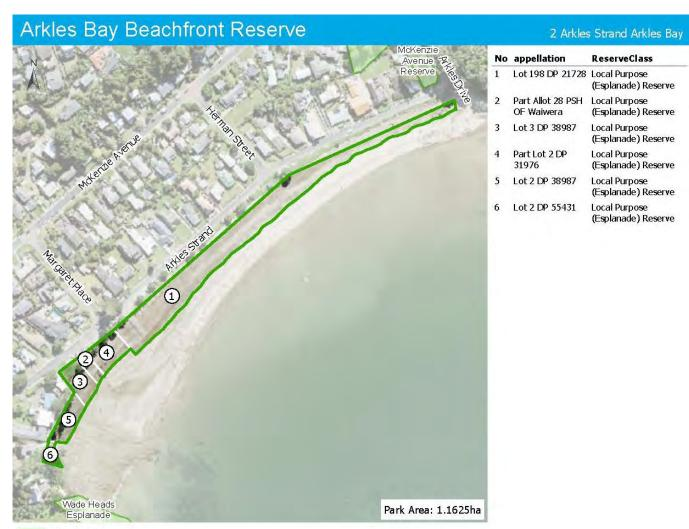
- May be subject to coastal inundation during storm events.
- The park connects to Stanmore Bay Road Accessway in the southwest and Swann Beach Reserve in the southeast.

- Access through this park links Ardern Avenue and Swann Beach Road.
- Stanmore Bay Road Ardern Avenue Accessway Reserve borders the park to the south-west; Swann Beach Reserve borders the park in the south-east.

MANAGEMENT PRINCIPLES

Refer to Section 8

GENERAL POLICIES



Other parks

Arkles Bay Beachfront Reserve

VALUES

KNOWN CULTURAL VALUES

Refer to mana whenua.

KEY RECREATIONAL VALUES

- Beach access
- Boat launching
- Connection
- Informal recreation general

SIGNIFICANT NATURAL VALUES

WF4 Pohutukawa puriri broadleaved forest.

OTHER INFORMATION

 Coastal hazards have eroded the land parcels that make up Arkles Bay Beachfront Reserve. As a result, large portions of these parcels may now be located in the common marine and coastal area (CMCA).

- The legal status of the open grassed area along the water frontage used for casual recreation is unformed legal road and is out of scope of this plan.
- While Auckland Council maintains this land, it is under the jurisdiction of Auckland Transport. The general policies and provisions of this plan will guide the local board's position and any future input into management or development of this area where it is sought.
- Wade Heads Esplanade is to the south-west, McKenzie Avenue Reserve and Arkles Strand

Esplanade Reserve are to the northeast of the reserve.

KEY MANAGEMENT ISSUES

- Coastal erosion has limited useable space to predominantly the narrow grass berm of the unformed legal road between Arkles Strand and the coastal edge.
- 2. The narrowness of Arkles Strand and the lack of formed carparking means the grass berm is used for parking causing damage to the berm and makes maintaining grass cover difficult.
- 3. Options to form or restrict carparking in most areas are limited due to space and potential impact on adjacent landowners.

MANAGEMENT PRINCIPLES

Refer to Section 8

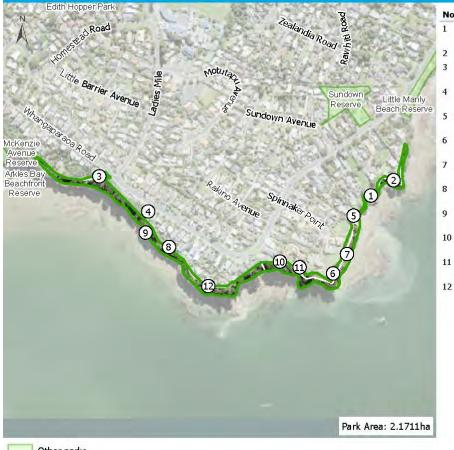
GENERAL POLICIES

Refer to Section 11

MANAGEMENT INTENTION

1. To work with Auckland Transport over the management of Arkles Bay Beachfront Reserve.

Arkles Strand Esplanade Reserve



appellation	ReserveClass
Lot 1 DP 44233	Local Purpose (Esplanade) Reserve
Lot 6 DP 55815	Recreation Reserve
Lot 17 DP 34179	Local Purpose (Accessway) Reserve
Lot 22 DP 34179	Local Purpose (Accessway) Reserve
Lot 5 DP 324368	Local Purpose (Esplanade) Reserve
Lot 5 DP 66744	Local Purpose (Esplanade) Reserve
Lot 12 DP 39198	Local Purpose (Esplanade) Reserve
Lot 3 DP 152919	Local Purpose (Esplanade) Reserve
Lot 18 DP 34179	Local Purpose (Esplanade) Reserve
Lot 3 DP 66744	Local Purpose (Esplanade) Reserve
Lot 4 DP 66744	Local Purpose (Esplanade) Reserve
Lot 4 DP 67047	Local Purpose (Esplanade) Reserve
	Lot 1 DP 44233 Lot 6 DP 55815 Lot 17 DP 34179 Lot 22 DP 34179 Lot 5 DP 324368 Lot 5 DP 66744 Lot 12 DP 39198 Lot 3 DP 152919 Lot 18 DP 34179 Lot 3 DP 66744 Lot 4 DP 66744

Arkles Strand Arkles Bay

Other parks
MFA
Recreation and ecological
linkage

Arkles Strand Esplanade Reserve

VALUES

KNOWN CULTURAL VALUES

Area of cultural significance - refer to mana whenua.

SIGNIFICANT NATURAL VALUES

WF4 Pohutukawa puriri broadleaved forest.

OTHER INFORMATION

- May be subject to coastal inundation during storm events.
- Access is limited to between Arkles Bay and Whangaparaoa Road as the majority of the park is located along steep exposed coastal cliffs that are prone to instability and slips.

- The park adjoins Arkles Bay Beachfront Reserve to the southeast.
- Access through this park links Whangaparaoa Road, Arkles Strand and Arkles Drive.
- Arkles Bay Beachfront Reserve and McKenzie Avenue Reserve are to the west.

MANAGEMENT FOCUS

 Recreation and ecological linkage, see 10.4
 Note: The management focus only applies to the land classified recreation reserve under the Reserves Act 1977.

MANAGEMENT PRINCIPLES

Refer to Section 8

GENERAL POLICIES

Arkles Strand Reserve

MFA

Arkles Strand Reserve

VALUES

KNOWN CULTURAL VALUES

Refer to mana whenua.

KEY RECREATIONAL VALUES

- Connection
- Informal recreation general

OTHER INFORMATION

 May be subject to coastal inundation during storm events.

- Access through the park links McKenzie Avenue and Arkles Strand.
- Cochrane-Mckenzie Reserve is to the north.

MANAGEMENT FOCUS

Park Area: 1940m²

Informal recreation, see 10.2

MANAGEMENT PRINCIPLES

Refer to Section 8

GENERAL POLICIES



MFA ///// Informal recreation

Arklow Reserve

VALUES

KNOWN CULTURAL VALUES

Refer to mana whenua.

KEY RECREATIONAL VALUE

Informal recreation – general

OTHER INFORMATION

 Francis Avenue Reserve is to the north-east, Karepiro Drive Reserve to the south-west.

MANAGEMENT FOCUS

Informal recreation, see 10.2

MANAGEMENT PRINCIPLES

Refer to Section 8

GENERAL POLICIES

Arran Point Esplanade Reserve Arran Drive Silverdale Crescu No appellation ReserveClass a Grover Street Lot 804 DP Local Purpose 1 GodfeyDrue Cee Tauranga place 501 394 (Esplanade) Reserve NO Bine 2 Lot 805 DP Local Purpose 505169 (Esplanade) Reserve laygrov Godfrey Drive splanade Place Tve Lot 806 DP Local Purpose 3 Reserve (Esplanade) Reserve 509751 Lot 806 DP Local Purpose 4 526814 (Esplanade) Reserve Local Purpose Lot 807 DP (2)5 (Esplanade) Reserve 530396 Paige Road Local Purpose (Esplanade) Reserve Lot 300 DP 6 463561 Maka Terrace Maka Terrace Park and Arran Point to Maka Terrace Accessway Arran Drive Cassidy Drive Kowha Arran Point Parade 4 6 Jane Straw. Metro Park Millwater - East Parkway Bush Reserve Millwater Parkway Major Henry Blake Moores Road Greens Reserve Reserve Greens Park Area: 3.8191ha Reserve

55

Other parks

Arran Point Esplanade Reserve

VALUES

KNOWN CULTURAL VALUES

Refer to mana whenua.

KEY RECREATIONAL VALUES

Connection

OTHER INFORMATION

Maka Terrace Park and Arran Point to Maka Terrace Accessway, Maygrove Esplanade

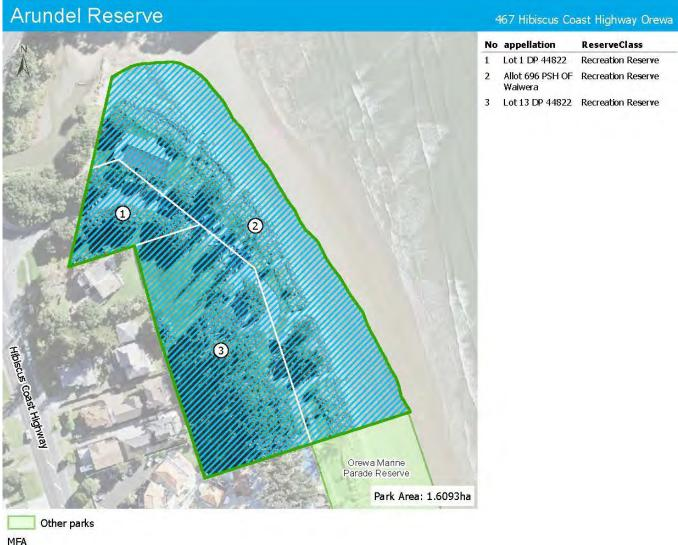
Reserve, Metro Park - East, Millwater Park Playground Reserve and Moores Road Reserve are nearby.

MANAGEMENT PRINCIPLES

Refer to Section 8

GENERAL POLICIES

Refer to Section 11 н.



Coastal

Arundel Reserve

LEASES & LICENCES

Current and contemplated leases and licences within existing footprints for:

 Organised marine recreation and education activities including Scouts (Allot 696 Psh of Waiwera SO 47562)

VALUES

KNOWN CULTURAL VALUES

 Area of cultural significance - refer to mana whenua.

KEY RECREATIONAL VALUES

Beach access

- Community leisure and recreation
- Connection
- Informal recreation general
- Water based activities

SIGNIFICANT NATURAL VALUES

- Sensitive coastal dune system.
- Multiple mature Pohutukawa throughout the park.

OTHER INFORMATION

- May be subject to coastal inundation during storm events
- Te Araroa (New Zealand's Trail) route passes through the park.

- Orewa Marine Parade Reserve is to the south, Forest Glen Esplanade Reserve and Alice Eaves Scenic Reserve are to the west of the park.
- The legal status of the open grassed area between Hibiscus Coast Highway and the reserve, used for casual recreation, is unformed legal road and is out of scope of this plan.
- While Auckland Council maintains this land, it is under the jurisdiction of Auckland Transport. The general policies and provisions of this plan will guide the local board's position and any future input into management or development of this area where it is sought.

KEY MANAGEMENT ISSUES

- Popular unauthorised freedom camping location due to the proximity to the coast as well as parking and toilet facilities. Car park access, congestion, noise, litter, and antisocial behaviour have been issues on site.
- 2. Orewa Sea Scouts existing building is at capacity to accommodate rising membership and interest in the group.

 Storm events and coastal hazards have caused erosion, loss of dune planting and exposure of the toe of the backstop sea wall during significant storm events.

MANAGEMENT FOCUS

Coastal, see 10.1

MANAGEMENT INTENTIONS

- If the Sea Scouts building is unable to accommodate increased capacity for their activities, encourage reconfiguration of the building, off park storage and other options that recognise the need to retain open space and the constraints of building in a dynamic coastal environment.
- 2. Consider location of a lifeguard tower at the park that supports the Orewa Beach Surf Lifesaving Service extending their formal service along the length of Orewa Beach.

MANAGEMENT PRINCIPLES

Refer to Section 8

GENERAL POLICIES

Ascot Way Reserve

Ambassador Glade Orewa

(b)

(b)

Scenic Reserve 19(1)

Scenic Reserve 19(1)



Ascot Way Reserve

VALUES

KNOWN CULTURAL VALUES

Refer to mana whenua.

KEY RECREATIONAL VALUE

Connection

OTHER INFORMATION

- Access through the park links Ascot Way and Ambassador Glade.
- Grovenor Drive Reserve, Landmark Terrace Reserve, Ngahere Jelas Reserve, Nukumea Common Reserve, Victor Eaves Reserve and Waldorf Reserve are nearby.

MANAGEMENT PRINCIPLES

Refer to Section 8

GENERAL POLICIES

Refer to Section 11

MANAGEMENT INTENTIONS

- 1. Protect the natural values and character of the park and improve park users' experience and ability to connect with nature.
- 2. Consider opportunities to improve connections through the park and deliver on the Hibiscus and Bays Greenways / Local Paths Plan 2016.



Other parks

Auger Lane Reserve

VALUES

KNOWN CULTURAL VALUES

Refer to mana whenua.

KEY RECREATIONAL VALUES

- Connection
- Informal recreation general

OTHER INFORMATION

Galbraith Greens Reserve, Grut Greens
 Reserve, Metro Park - West and Metro Park -

East, Percy Greens, Pioneer Rise Reserve and Whaley Greens Reserve are all nearby.

MANAGEMENT PRINCIPLES

Refer to Section 8

GENERAL POLICIES

Refer to Section 11

MANAGEMENT INTENTIONS

1. Protect the natural values and character of the park and improve park users' experience and ability to connect with nature.



MFA Recreation and ecological linkage

Balboa Reserve

VALUES

KNOWN CULTURAL VALUES

Refer to mana whenua.

KEY RECREATIONAL VALUES

- Connection
- Informal recreation general

SIGNIFICANT NATURAL VALUES

- CL1 Pohutukawa treeland flaxland rockland.
- VS3 Manuka kanuka scrub.

OTHER INFORMATION

 May be subject to coastal inundation during storm events.

- Access through the park and across a bridged stormwater drainage channel links Balboa
 Drive, Laguna Place and Laurie Southwick
 Parade.
- Beauvoir Avenue Reserve, Matakatia Scenic Reserve and Gulf Harbour Marina Hammerhead Reserve are nearby.

MANAGEMENT FOCUS

Recreation and ecological linkage, see 10.4

MANAGEMENT PRINCIPLES

Refer to Section 8

GENERAL POLICIES



MFA

Barwick Reserve

VALUES

KNOWN CULTURAL VALUES

Refer to mana whenua.

KEY RECREATIONAL VALUES

Informal recreation – general

OTHER INFORMATION

Link Crescent Reserve and Elan Reserve are to the north-east.

MANAGEMENT FOCUS

Informal recreation, see 10.2

MANAGEMENT PRINCIPLES

Refer to Section 8

GENERAL POLICIES



MFA

Bay Street Reserve

VALUES

KNOWN CULTURAL VALUES

Refer to mana whenua.

KEY RECREATIONAL VALUE

Informal recreation – general

OTHER INFORMATION

Gilshennan Reserve is to the south-west.
 Marellen Drive Beach Reserve, Red Beach

Park and Red Beach Waterfront Reserve are all within walking distance to the east.

MANAGEMENT FOCUS

Informal recreation, see 10.2

MANAGEMENT PRINCIPLES

Refer to Section 8

GENERAL POLICIES

Beachwood Drive Reserve



45 Beachwood Drive Hatfields Beach

 No
 appellation

 1
 Lot 602 DP 467056

ReserveClass Recreation Reserve

Other parks MFA ///// Informal recreation

Beachwood Drive Reserve

VALUES

KNOWN CULTURAL VALUES

Refer to mana whenua.

KEY RECREATIONAL VALUES

Informal recreation – general

OTHER INFORMATION

 Nearby parks include Alice Eaves Scenic Reserve, Forest Glen Esplanade Reserve and Jamie Hansen Park.

KEY MANAGEMENT ISSUE

1. Flat park space for recreation is limited to a narrow strip adjoining Beachwood Drive, the rest of the park is steep planted hillside that is difficult to maintain.

MANAGEMENT FOCUS

Informal recreation, see 10.2

MANAGEMENT PRINCIPLES

Refer to Section 8

GENERAL POLICIES

Refer to Section 11

MANAGEMENT INTENTIONS

- Consider utilising the flat area of the park adjoining Beachwood Drive to provide neighborhood play opportunities particularly for junior and intermediate age children.
- 2. To work with mana whenua to name the park.

Beauvoir Avenue Reserve No Securo Avenue Matadata Securo Avenue Matadata Securo Avenue Matadata No Securo Avenue Matadata Securo Avenue Matadata Securo Avenue Matadata No Securo Avenue Matadata Securo Avenue Matadata Securo Avenue Matadata No Securo Avenue Matadata Securo Avenue Matadata Securo Avenue Matadata No Securo Avenue Matadata Securo Avenue Matadata Securo Avenue Matadata No Securo Avenue Matadata Securo Avenue Matadata Secu

Beauvoir Avenue Reserve

VALUES

KNOWN CULTURAL VALUES

Refer to mana whenua.

SIGNIFICANT NATURAL VALUES

WL1 Gumland heath.

OTHER INFORMATION

 Gulf Harbour Marina Hammerhead Reserve, Gulf Harbour to Matakatia Esplanade, Matakatia Scenic Reserve, Matakatia Parade Beachfront Reserve and Zita Reserve are nearby.

MANAGEMENT PRINCIPLES

Refer to Section 8

GENERAL POLICIES

Belle-Mer Place Reserve



29 Island View Drive Okoromai Bay

No	appellation Lot 107 DP 155835	ReserveClass Recreation Reserve		
1				
2	Lot 107 DP 155834	Recreation Reserve		

Other parks
MFA
Recreation and ecological
linkage

Belle-Mer Place Reserve

VALUES

KNOWN CULTURAL VALUES

Refer to mana whenua.

KEY RECREATIONAL VALUES

Connection

SIGNIFICANT NATURAL VALUES

- Native coastal vegetation.
- particularly native vegetation, wildlife and associated ecosystems.

OTHER INFORMATION

 Access through the park links Island View Drive, Belle-Mer Place, Clansman Terrace (via an accessway). The park adjoins Rakauananga Point Esplanade to the east and Okoromai-Clansman Reserve to the north.

MANAGEMENT FOCUS

Recreation and ecological linkage, see 10.4

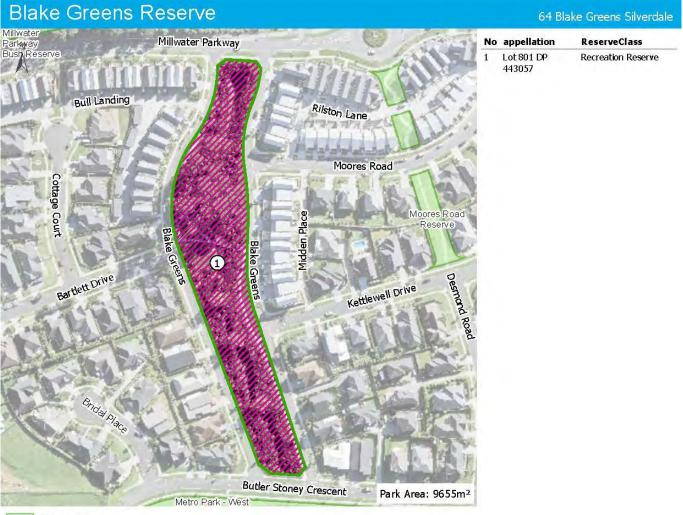
MANAGEMENT PRINCIPLES

Refer to Section 8

GENERAL POLICIES

MANAGEMENT INTENTION

- 1. Informal recreation general
- 2. Actively protect and enhance natural values within the park



Other parks

Recreation and ecological linkage

Blake Greens Reserve

VALUES

KNOWN CULTURAL VALUES

Refer to mana whenua.

KEY RECREATIONAL VALUES

- Connection
- Informal recreation general

SIGNIFICANT NATURAL VALUES

 The presence of native fish has been identified in the small stream that runs through the park.

OTHER INFORMATION

- Access through the park links either side of Blake Greens.
- Access through the park provides a walkway link between Metro Park East and Metro Park West and surrounding residential development, via Millwater Parkway, Blake Greens and Butler Stoney Crescent.
- Nearby parks include Major Henry Greens Reserve, Metro Park - East, Metro Park - West, Millwater Parkway, Millwater Park Playground Reserve, Moores Road Reserve and Millwater Parkway Bush Reserve.

MANAGEMENT FOCUS

Recreation and ecological linkage, see 10.4

MANAGEMENT PRINCIPLES

Refer to Section 8

GENERAL POLICIES

Blue Heron Rise Esplanade



R38 Blue Heron Rise Stanmore Bay

No	appellation Lot 126 DP 181158	ReserveClass Recreation Reserve		
1				
2	Section 1 SO 396648	Recreation Reserve		
3	Lot 122 DP 181158	Local Purpose (Esplanade) Reserve		
4	Lot 6 DP 324129	Local Purpose (Esplanade) Reserve		
5	Lot 3 DP 76799	Local Purpose (Esplanade) Reserve		

Other parks

Recreation and ecological linkage

Blue Heron Rise Esplanade

VALUES

KNOWN CULTURAL VALUES

Refer to mana whenua.

SIGNIFICANT NATURAL VALUES

WF4 Pohutukawa puriri broadleaved forest.

OTHER INFORMATION

- May be subject to coastal inundation during storm events.
- The park adjoins Poplar Road Esplanade Reserve to the north.

MANAGEMENT FOCUS

 Recreation and ecological linkage, see 10.4 Note: The management focus only applies to the land classified recreation reserve under the Reserves Act 1977.

MANAGEMENT PRINCIPLES

Refer to Section 8

GENERAL POLICIES

Brandon Reserve

15 Brandon Road Manly



- 1 Lot 498 DP 17817 Recreation Reserve
- 2 Lot 520 DP 17817 Recreation Reserve
- 3 Lot 487 DP 17817 Recreation Reserve

MFA

Brandon Reserve

VALUES

KNOWN CULTURAL VALUES

Refer to mana whenua.

KEY RECREATIONAL VALUES

- Connection
- Informal recreation general
- Play space

OTHER INFORMATION

 Access through the park links Brandon Road, Tiri Road and Walbrook Road. East Avenue Tiri Road Esplanade Reserve, Owens Reserve and South Avenue Reserve are nearby

MANAGEMENT FOCUS

Informal recreation, see 10.2

MANAGEMENT PRINCIPLES

Refer to Section 8

GENERAL POLICIES

Brookvale Reserve

Brookvale Park Stanmore Bay

ReserveClass

(Accessway) Reserve



MFA Recreation and ecological 1111 linkage

Brookvale Reserve

VALUES

KNOWN CULTURAL VALUES

Refer to mana whenua.

KEY RECREATIONAL VALUE

Connection

OTHER INFORMATION

- Access through the park links Brookvale Park, Logan Lane and Malby Court.
- D'Oyly/Stanmore Bay Weir Reserve is to the east.

MANAGEMENT FOCUS

Recreation and ecological linkage, see 10.4 Note: The management focus only applies to the land classified recreation reserve under the Reserves Act 1977

MANAGEMENT PRINCIPLES

Refer to Section 8

GENERAL POLICIES

Browns Walk Reserve



MFA //// Recreation and ecological linkage

Browns Walk Reserve

VALUES

KNOWN CULTURAL VALUES

Refer to mana whenua.

KEY RECREATIONAL VALUES

- Connection
- Informal recreation general

OTHER INFORMATION

 Access through the park links Logan Lane and Brookvale Park. The Esplanade - Manly Beachfront (East), Tindalls Bay Road Plantation Reserve and Tiri Reserve are nearby.

13 Brown Street Manly

ReserveClass

Lot 155 DP 17816 Recreation Reserve

MANAGEMENT FOCUS

Recreation and ecological linkage, see 10.4

MANAGEMENT PRINCIPLES

Refer to Section 8

GENERAL POLICIES

Bruce Scott Reserve 249 Wate New House Matches No appellation Secret Class 1 Int IDP 7017 Secret Reserve 19(1) 2 Part to 71 DP Secret Reserve 19(1) 0 appellation Genet Reserve 19(1) 0 appellation GenetReserve 1

Other parks

Bruce Scott Reserve

VALUES

KNOWN CULTURAL VALUES

Refer to mana whenua.

SIGNIFICANT NATURAL VALUES

WF4 Pohutukawa puriri broadleaved forest.

OTHER INFORMATION

- Named after Bruce Scott, a local lawyer who resided in the area and opened his home to homeless people.
- Wade River Road Reserves are to the north.

MANAGEMENT PRINCIPLES

Refer to Section 8

GENERAL POLICIES

Brunton Park Ital version Reserve I Lot 14 DP 44225 Recreation Reserve

MFA

Brunton Park

VALUES

KNOWN CULTURAL VALUES

Refer to mana whenua.

KEY RECREATIONAL VALUES

- Connection
- Informal recreation general
- Play space

SIGNIFICANT NATURAL VALUES

Mature pohutukawa

OTHER INFORMATION

 Access through the park links Centreway Road, Elizabeth Street and West Hoe Road. Kensington Drive Reserve, Kinloch Reserve, Landmark Terrace Reserve, Nukumea
 Common Reserve, Orewa Marine Parade
 Reserve, Parkside Drive Reserve, Puriri
 Boulevard Reserve, Puriri Bush Reserve,
 Remembrance Reserve and Victor Eaves Park
 are within walking distance.

MANAGEMENT FOCUS

Informal recreation, see 10.2

MANAGEMENT PRINCIPLES

Refer to Section 8

GENERAL POLICIES



ReserveClass



///// Informal recreation

Buccaneer Court Recreation Reserve

VALUES

KNOWN CULTURAL VALUES

Refer to mana whenua.

KEY RECREATIONAL VALUE

Informal recreation – general

OTHER INFORMATION

Alverna Heights Reserve is to the north.

MANAGEMENT FOCUS

- Informal recreation, see 10.2 **MANAGEMENT PRINCIPLES**
- . Refer to Section 8

GENERAL POLICIES



Burwood Reserve

VALUES

KNOWN CULTURAL VALUES

Refer to mana whenua.

KEY RECREATIONAL VALUE

Informal recreation – general

OTHER INFORMATION

 Castaway Place - Admiralty Rise Accessway, Regency Park Drive Plantation Reserve and Regency Park Drive Reserve are nearby.

MANAGEMENT PRINCIPLES

Refer to Section 8

GENERAL POLICIES



MFA ///// Coastal

Buster Elliot Memorial Landing Reserve

LEASES & LICENCES

Existing lease for:

 Marine related recreation and activities including boating club and boat maintenance including the Stillwater Boating Club Inc (Section 1 SO 65441)

VALUES

KNOWN CULTURAL VALUES

Area of cultural significance - refer to mana whenua.

KEY RECREATIONAL VALUES

- Boat launching
- Informal recreation general
- Water based activities

OTHER INFORMATION

- Named after Buster Elliot, a member of the Stillwater Boating Club, who was the driving force behind the reclamation of land to create this park.
- May be subject to coastal inundation during storm events.
- The park is predominantly reclaimed land projecting into the Weiti River.
- Buster Elliot was the driving force behind the Stillwater Boating Club's construction of the reclamation in the 1970s.
- The area to the south is stopped road outside of Section 1 SO 65441 and while maintained as

part of the park is outside the scope of the plan.

 Nearby parks include Duck Creek Reserve and Stillwater Reserve.

KEY MANAGEMENT ISSUES

- 1. Limited practical public access to the park and perception of exclusive use and access.
- 2. Limited trailer parking and space for boat rigging.
- 3. The size of the water bore and capacity and quality of the water supply system at the park is often insufficient to supply the public toilets and boating club activities simultaneously.
- 4. Risk of boat maintenance activities carried out on the park affecting the water quality of Weiti River.

MANAGEMENT FOCUS

Coastal, see 10.1

MANAGEMENT INTENTIONS

1. To maintain and consider opportunities.

- 2. to enhance safe and obvious public access to the park's water frontage and public use of the boat launching facilities.
- 3. Consider options to separate and improve the public toilet and boat club's water supply.
- 4. Manage activities undertaken on the park, particularly boat maintenance and park development, to protect the water quality of the Weiti River.
- 5. to enhance safe and obvious public access to the park's water frontage and public use of the boat launching facilities.
- 6. Consider options to separate and improve the public toilet and boat club's water supply.
- Manage activities undertaken on the park, particularly boat maintenance and park development, to protect the water quality of the Weiti River.

MANAGEMENT PRINCIPLES

Refer to Section 8

GENERAL POLICIES



MFA

Cape Cod Drive Reserve

VALUES

KNOWN CULTURAL VALUES

Refer to mana whenua.

KEY RECREATIONAL VALUE

Informal recreation – general

OTHER INFORMATION

 Chatham Hill Reserve, Island View Drive Reserve, Pacific Cliffs Drive Reserve and Rakauananga Point Esplanade Reserve are nearby.

MANAGEMENT FOCUS

- Informal recreation, see 10.2
- MANAGEMENT PRINCIPLES
- Refer to Section 8

GENERAL POLICIES

Castaway Place - Admirality Rise Accessway Admirality Rise Hobbs Bay						
N	No	appellation	ReserveClass			
	1	Lot 157 DP 173981	Local Purpose (Accessway) Reserve			
Park Area: 850m ²						

Castaway Place - Admiralty Rise Accessway

VALUES

KNOWN CULTURAL VALUES

Refer to mana whenua.

KEY RECREATIONAL VALUES

- Connection
- Informal recreation general

OTHER INFORMATION

- Access through the park links Castaway Place and Admiralty Rise.
- Burwood Reserve, Fisherman's Rock Reserve, Gulf Harbour Drive Plantation Reserve, Gulf Harbour Recreation Reserve, Kensington Terrace Reserve, Regency Park Drive Plantation Reserve, Regency Park Drive Reserve and Siesta Terrace Reserve are all nearby.

MANAGEMENT PRINCIPLES

Refer to Section 8

GENERAL POLICIES

Centreway and Florence Avenue Reserve No appellation 1 Lot 28 DP 38916 Recreation Reserve Florence Avenue 1 Park Area: 433m²

MFA ///// Informal recreation

Centreway and Florence Avenue Reserve

VALUES

KNOWN CULTURAL VALUES

Refer to mana whenua. .

KEY RECREATIONAL VALUES

Informal recreation – general

OTHER INFORMATION

Grant Park, Moana Reserve, Orewa Marine Parade Reserve, Remembrance Reserve and Victor Eaves Park are nearby.

MANAGEMENT FOCUS

Informal recreation, see 10.2

MANAGEMENT PRINCIPLES

Refer to Section 8

GENERAL POLICIES

Refer to Section 11

ReserveClass

Centreway Reserve

60 Centreway Road Orewa

ReserveClass

Local Purpose

Local Purpose

Reserve

Reserve

Recreation Reserve

(Community buildings)

(Community buildings)

Lot 1 DP 177482

Lot 1 DP 112337

Lot 2 DP 112337



Other parks Other Land Status Crown MFA ///// Informal recreation

Centreway Reserve

LEASES & LICENCES

Current and contemplated leases and licences within existing footprints for:

Activities, services and associated facilities relating to performing and visual arts (Lot 1 DP 112337).

VALUES

KNOWN CULTURAL VALUES

Area of cultural significance - refer to mana whenua.

KEY RECREATIONAL VALUES

- Community leisure and recreation
- Cycling н.
- Informal recreation general
- Shared paths

SIGNIFICANT NATURAL VALUES

SA1 Mangrove forest scrub.

OTHER INFORMATION

May be subject to coastal inundation during storm events.

- Riverside Marginal Strip held under the Conservation Act 1987, adjoins the park's western and southern boundaries. This links with Western Reserve to the south and provides for the Orewa Millennium Walkway and Te Ara Tahuna Cycleway. Auckland Council has a management agreement with the Department of Conservation to manage this crown-owned marginal strip.
- Access through this park also links Centreway Road, Riverside Road, and to Hibiscus Coast Highway (via the Riverside Marginal Strip and Western Reserve).
- Crampton Court Reserve, Grant Park, Loop Road Reserve, Maygrove Esplanade Reserve, Maygrove Reserve, Moenui Avenue Reserve, Nickell Place Reserve, Orewa Estuary South Bridge Esplanade Reserve, Orewa Reserve, Pohutukawa Reserve and Esplanade, Riverside Road Esplanade Reserve, Settlers Grove Reserve (Eastern) and Te Motu-o-Marae-Ariki (Crocodile Island) are all nearby.

KEY MANAGEMENT ISSUES

- Susceptible to flooding and inundation particularly when severe storm events and king tide coincide.
- 2. Limited parking for the Centrestage Theatre may come under further pressure when the Auckland Council Orewa offices are divested and privately developed.

MANAGEMENT FOCUS

 Informal recreation, see 10.2 Note: The management focus only applies to the land classified recreation reserve under the Reserves Act 1977.

MANAGEMENT PRINCIPLES

Refer to Section 8

GENERAL POLICIES

Chatham Hill Reserve

15 Harwich Court Hobbs Bay



MFA

Chatham Hill Reserve

VALUES

KNOWN CULTURAL VALUES

Refer to mana whenua.

KEY RECREATIONAL VALUES

- Informal recreation general
- Play space

OTHER INFORMATION

- Harwich Court separates the two land parcels that make up the park.
- The accessway links Harwich Court and Parkview Drive.

 Cape Cod Drive Reserve, Chatham Hill Reserve, Island View Drive Reserve, Pacific Cliffs Drive Reserve and Rakauananga Point Esplanade Reserve are nearby.

MANAGEMENT FOCUS

Informal recreation, see 10.2

Note: The management focus only applies to the land classified recreation reserve under the Reserves Act 1977.

MANAGEMENT PRINCIPLES

Refer to Section 8

GENERAL POLICIES



MFA

Chelverton Reserve

VALUES

KNOWN CULTURAL VALUES

Refer to mana whenua.

KEY RECREATIONAL VALUES

- Beach access
- Informal recreation general
- Water based activities

OTHER INFORMATION

 May be subject to coastal inundation during storm events.

- The park adjoins Marellen Drive Beach Reserve to the north Glenelg Reserve to the south.
- Bay Street Reserve, Chelverton Reserve, Duncansby Lookout & Esplanade Reserve, Glenelg Reserve, Karaka Cove, Marellen Drive Beach Reserve, Red Beach Park, Red Beach Waterfront Reserve and Whale Cove Reserve are all nearby.

MANAGEMENT FOCUS

Informal recreation, see 10.2

MANAGEMENT PRINCIPLES

Refer to Section 8

GENERAL POLICIES



MFA MFA Recreation and ecological linkage

Cochrane-Mckenzie Reserve

VALUES

KNOWN CULTURAL VALUES

Refer to mana whenua.

SIGNIFICANT NATURAL VALUES

WF4 Pohutukawa puriri broadleaved forest.

OTHER INFORMATION

 Arkles Bay Beachfront Reserve, Arkles Strand Reserve, Barwick Reserve, Cochrane-Mckenzie Reserve, Elan Reserve, Ferry Road / Hawaiian Parade Junction Reserve, Link Crescent Reserve and Wade Heads Esplanade are nearby.

MANAGEMENT FOCUS

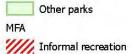
 Informal recreation, see 10.2 Note: The management focus only applies to the land classified recreation reserve under the Reserves Act 1977.

MANAGEMENT PRINCIPLES

Refer to Section 8

GENERAL POLICIES

Cooper-Loa Reserve



Cooper-Lea Reserve

VALUES

KNOWN CULTURAL VALUES

Refer to mana whenua.

KEY RECREATIONAL VALUES

- Boat launching
- Beach access
- Informal recreation general
- Water based activities

OTHER INFORMATION

 May be subject to coastal inundation during storm events.

- Majority of the beach frontage adjacent to the park is unformed legal road and is out of scope of this plan.
- While Auckland Council maintains this land, it is under the jurisdiction of Auckland Transport. The general policies and provisions of this plan will guide the local board's position and any future input into management or development of this area where it is sought.
- The park adjoins Stanmore Bay Beach Reserve in the southeast.
- To the northeast of the park is the Crownowned Stanmore Bay Marginal Strip. The

Department of Conservation is responsible for the management of the marginal strip.

- The walkway through the reserve connects Cooper Road and Lea Place.
- Brookvale Reserve, D'Oyly/Stanmore Bay Weir Reserve, Duncansby Lookout and Esplanade Reserve are nearby.

MANAGEMENT FOCUS

Informal recreation, see 10.2

MANAGEMENT PRINCIPLES

Refer to Section 8

GENERAL POLICIES

Refer to Section 11

MANAGEMENT INTENTION

1. To work with Auckland Transport over the management of the area of Cooper Road maintained by council.



MFA

Crampton Court Reserve

VALUES

KNOWN CULTURAL VALUES

Refer to mana whenua.

KEY RECREATIONAL VALUES

Informal recreation - general

OTHER INFORMATION

 Centreway Reserve, Crampton Court Reserve, Grant Park, Lakeside Reserve, Maygrove
 Esplanade Reserve, Maygrove Reserve, Nickell
 Place Reserve, Riverside Road Esplanade Reserve and Settlers Grove Reserve (Eastern) and Settlers Grove Reserve (Western) are nearby.

MANAGEMENT FOCUS

Informal recreation, see 10.2

MANAGEMENT PRINCIPLES

Refer to Section 8

GENERAL POLICIES

Croix Green Reserve No appellation ReserveClass Lot 802 DP Local Purpose (Amenity) Reserve 499776 Lot 801 DP Local Purpose 2 505106 (Amenity) Reserve Colonial Drive Settler Pass Croix Greers Od+ Greens 2/1 Park Area: 1751m²

Croix Green Reserve

VALUES

KNOWN CULTURAL VALUES

Refer to mana whenua.

KEY RECREATIONAL VALUES

- Connection
- Informal recreation general

OTHER INFORMATION

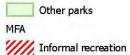
- The short walkway connections through the park connect surrounding streets.
- Grut Greens Reserve and Ormonde Drive Reserve are nearby.

MANAGEMENT PRINCIPLES

Refer to Section 8

GENERAL POLICIES





Crown Reserve

VALUES

KNOWN CULTURAL VALUES

Refer to mana whenua.

KEY RECREATIONAL VALUES

- Connection
- Informal recreation general

SIGNIFICANT NATURAL VALUES

CL1 Pohutukawa treeland flaxland rockland.

OTHER INFORMATION

 The park adjoins Tindall's to Crown Esplanade and provides access from Tindall's Bay Road through to the adjoining De Luen Avenue Beachfront Reserve and to Tindall's Beach.

 Hardley Reserve, Matakatia Parade Beachfront Reserve, Matakatia Parade Reserve and Tindalls Bay Road Plantation Reserve are also nearby.

MANAGEMENT FOCUS

Informal recreation, see 10.2

MANAGEMENT PRINCIPLES

Refer to Section 8

GENERAL POLICIES



MFA MFA Recreation and ecological linkage

Dacre Grove Reserve

VALUES

KNOWN CULTURAL VALUES

Refer to mana whenua.

KEY RECREATIONAL VALUES

- Connection
- Informal recreation general

OTHER INFORMATION

 The parks northern boundary adjoins the Whangaparāoa Golf Club course and access through the park links Dacre Grove and Tate Crescent.

MANAGEMENT FOCUS

 Recreation and ecological linkage, see 10.4 Note: The management focus only applies to the land classified recreation reserve under the Reserves Act 1977.

MANAGEMENT PRINCIPLES

Refer to Section 8

GENERAL POLICIES

Dacre Historic and Esplanade Reserve Ahumoana Road end Redvale Stillwater No appellation ReserveClass Reserve Lot 7 DP 95984 Local Purpose 1 ъĦ (Esplanade) Reserve Reserve Lot 6 DP 95984 Local Purpose 2 Wade Nade Piver Road (Esplanade) Reserve Part Lot 4 DP Historic Reserve 3 Road Reserves Ferry Ferry Road 95984 Part Lot 4 DP Local Purpose Road Reserve 4 heigh in (Esplanade) Reserve 95984 teste. Wade Heads Esplanade Ara Weiti Road Anumoana i Road Te Rata Road Park Area: 23.67ha

Other parks

Dacre Historic and Esplanade Reserve

VALUES

KNOWN CULTURAL VALUES

 Recorded archaeological site of Māori origin (Pa site). Refer to mana whenua.

KEY RECREATIONAL VALUES

- Beach access
- Camping (managed small groups)
- Connection
- Education
- Informal recreation general
- Nature based activities
- Walking trails
- Water based activities

SIGNIFICANT NATURAL VALUES

- CL1 Pohutukawa treeland flaxland rockland
- DN2 Spinifex pīngao.
- EF Exotic forest.
- EG Exotic grassland.
- ES Exotic scrub.
- SA1 Mangrove forest scrub.
- VS5 Broadleaved scrub forest.
- WF4 Pohutukawa puriri broadleaved forest.
- WL10 Oioi restiad rushland reedland.
- Kauri.
- The park contains one of the best remaining examples of lowland coastal forest.

- Variety of rare and threatened shore waders and birds particularly New Zealand Dotterel, Variable Oystercatcher, Shor Plover, Godwit, Caspian Turn, White faced and Reef Herron.
- Intertidal shell spits (chenier spits) located at the north of the park have been identified as some of the best examples of actively forming intertidal shell spits in New Zealand and have been classified as being of international importance (Kenny and Hayward 1993).

HERITAGE VALUES

Historic Dacre Cottage.

OTHER INFORMATION

- Named after early settler Randulph Dacre, who owned the land in the 1840's.
- Dacre Cottage is cared for by the Dacre Cottage Management Committee and is available for small groups to book.
- For a brief history of the park including background on the Okura walkway that passes through the park refer to the previous Dacre Historic and Esplanade Reserve Management Plan 2000.
- Te Araroa (New Zealand's Trail) route passes through the park.
- An easement over adjacent Lot 170 DP 513840 provides access from the carpark on Ara Weiti Road down to the park.
- Access through the park links to the Department of Conservation's Okura Bush Walkway and the Okura Estuary Scenic Reserve (Currently closed due to kauri die back).
- May be subject to coastal inundation during storm events.

KEY MANAGEMENT ISSUES

 Accelerated erosion of the Karepiro Stream bank and beach dune system due to the increased stormwater discharged from adjoining residential land development.

- 2. Decline of rare and threatened wildlife and their habitat, particularly foreshore wading birds, is anticipated to increase as access to the park is made available from the residential development adjoining the park; any future reopening of the Okura Bush walkway on adjacent Department of Conservation land; and stormwater runoff and sediment pollution outlined in management issue 1 above.
- 3. Risk of pathogen incursion, such as kauri dieback, infecting remnant kauri forest and other native vegetation, particularly on the northern side of Karepiro Stream, due to the proximity of kauri to existing formed walking tracks.

MANAGEMENT PRINCIPLES

Refer to Section 8

GENERAL POLICIES

Refer to Section 11

MANAGEMENT INTENTIONS

- Protect the natural character of the park and support opportunities to protect and improve ecology and wildlife habitat, particularly for rare and threatened coastal bird species that inhabit the park and adjacent coastal environment.
- 2. Consider opportunities to develop and enhance access through the park to help manage the impact of increased park use, particularly where it impacts wildlife and their habitat, natural features such as dunes and spits, native vegetation and/or cultural and historic sites.
- Consider opportunities to improve park users' experience, including the ability to connect with and learn about the nature, wildlife and history of the park.
- 4. Work together with the Department of Conservation to manage the pedestrian connection between the Okura Bush Reserve and Dacre Historic and Esplanade Reserve.

Racific Parade Opesial Reserve Whangaparape Road No Vianue 0 0 Vianue 0<

Doub	Baur	Place.	Armai	Bau
Doub	ie Day	Flace.	ALLIN	Day

No	appellation	ReserveClass
1	Lot 51 DP 209056	Recreation Reserve
2	Lot 51 DP 210322	Recreation Reserve

3 Lot 53 DP 211918 Local Purpose (accessway) Reserve

	Other parks
Other	Land Status
	Utility
MFA	
////	Recreation and ecological linkage

Double Bay Place Reserve

VALUES

KNOWN CULTURAL VALUES

Refer to mana whenua.

KEY RECREATIONAL VALUE

Connection

OTHER INFORMATION

 Access through the park links Double Bay Place, Kotanui Avenue, Whangaparaoa Road and Shakespear Regional Park. Other nearby parks include Everard Reserve, OkoromaiClansman Reserve, Pacific Parade Coastal Reserve and Shakespeare Esplanade Reserve.

 Lot 52 DP 209056 has a primary stormwater management function which is the responsibility of council's stormwater management team and is out of scope of this plan.

MANAGEMENT FOCUS

 Recreation and ecological linkage, see 10.4 Note: The management focus only applies to the land classified recreation reserve under the Reserves Act 1977.

MANAGEMENT PRINCIPLES

Refer to Section 8

GENERAL POLICIES



63 Charlotte Street Stanmore Bay West

No	appellation	ReserveClass
1	Lot 61 DP 167947	Recreation Reserve
2	Lot 58 DP 167948	Recreation Reserve
3	Lot 23 DP 161237	Recreation Reserve
4	Lot 57 DP 167949	Recreation Reserve
5	Lot 50 DP 1 56221	Recreation Reserve
6	Lot 221 DP 111660	Recreation Reserve
7	Lot 13 DP 183796	Recreation Reserve
8	Lot 49 DP 156222	Recreation Reserve
9	Lot 306 DP 150414	Recreation Reserve
	150414	

Other parks
MFA
MFA

D'Oyly/Stanmore Bay Weir Reserve

VALUES

KNOWN CULTURAL VALUES

Refer to mana whenua.

KEY RECREATIONAL VALUES

- Connection
- Informal recreation general
- Play space

OTHER INFORMATION

 Access through the park links Brightside Road, Knott Road, Jean Place, Charlotte, Greta Place and Donald Street.

- Brookvale Reserve, Cooper Lea Reserve, Francis Avenue Reserve, Joydon Place Reserve, Stanmore Bay East and Stanmore Bay West Beach Reserves, Vipond Road Beach Reserve and Waiora Reserve are all nearby.
- The reserve provides a stormwater management function which is the responsibility of council's stormwater management team.

MANAGEMENT FOCUS

Informal recreation, see 10.2

MANAGEMENT PRINCIPLES

Refer to Section 8

GENERAL POLICIES

Duck Creek Reserve 4 Duck Creek Road Stillwater No appellation ReserveClass Reclaimed Land Recreation Reserve 1 Survey Office Plan 46341 Closed Road Recreation Reserve 2 Survey Office Plan 46341 Reclaimed Land 3 **Recreation Reserve** Survey Office Plan 46341 Duck Creek Road 3 Park Area: 2335m²

MFA Protection of the natural environment

Duck Creek Reserve

VALUES

KNOWN CULTURAL VALUES

Refer to mana whenua.

KEY RECREATIONAL VALUES

Informal Recreation - general

OTHER INFORMATION

- May be subject to coastal inundation during storm events.
- Buster Elliot Memorial Landing Reserve, Fairhaven Walk, Riverhaven Drive Esplanade, Riverhaven Drive Reserve and Stillwater Reserve are nearby.

MANAGEMENT FOCUS

Informal recreation, see 10.2

MANAGEMENT PRINCIPLES

Refer to Section 8

GENERAL POLICIES



Other parks

Duncansby Lookout and Esplanade Reserve

VALUES

KNOWN CULTURAL VALUES

 Area of cultural significance - refer to mana whenua.

OTHER INFORMATION

- May be subject to coastal inundation during storm events.
- Exposed coastal cliffs are prone to instability and slips. Portions of the park have eroded and may now be located in the common marine and coastal area (CMCA).

- The park adjoins Whale Cove Reserve to the east.
- Chelverton Reserve, Cooper Lea Reserve, Glenelg Reserve, Karaka Cove and Shadon-Springtime Reserve are nearby.

MANAGEMENT PRINCIPLES

Refer to Section 8

GENERAL POLICIES



Other parks

East Avenue Tiri Road Esplanade Reserve

VALUES

KNOWN CULTURAL VALUES

 Pa site - Headland (CHI No.6793) - refer to mana whenua

SIGNIFICANT NATURAL VALUES

- CL1 Pohutukawa treeland flaxland rockland.
- WF4 Pohutukawa puriri broadleaved forest.

OTHER INFORMATION

 The park extends along the coast from the East Point Road to the west and adjoins the Tiri Road Esplanade in the north.

- Arkles Strand Esplanade Reserve, Brandon Reserve, Little Manly Beach Reserve, South Avenue Reserve, Sundown Reserve, Tiri Reserve and Tiri Road Esplanade are nearby.
- Coastal hazards have eroded parts of the park and as a result a portion of the park's land parcel is either steep coastal cliff or may now be located in the common marine and coastal area (CMCA).

MANAGEMENT PRINCIPLES

Refer to Section 8

GENERAL POLICIES

Edith Hopper Park

Prince Place

Ladies Mile Manly

No	appellation	ReserveClass
1	Part Lot 125 DP 81172	Recreation Reserve
2	Lot 1 DP 105837	Recreation Reserve
3	Lot 1 DP 163402	Recreation Reserve

- 4 Lot 1 DP 145464 Recreation Reserve
- 5 Lot 1 DP 206514 Recreation Reserve

MFA ///// Organised sport and recreation

Edith Hopper Park

LEASES & LICENCES

Current and contemplated leases and licences within existing footprints for:

- Organised sport and facilities including netball and tennis (Lot 1 DP 105837 and Lot 1 DP 163402).
- Organised recreation and education activities and facilities including bridge club (Lot 1 DP 145464).

VALUES

KNOWN CULTURAL VALUES

Refer to mana whenua.

KEY RECREATIONAL VALUES

- Connection
- Informal recreation general
- Organised sport
- Play space
- Shared paths

OTHER INFORMATION

- Named in memory of local postmistress Edith Hopper, whose family farmed the area since 1924.
- The park's entrance is marked by memorial gates to Edith Hopper. A memorial Oak tree planted between the bridge club and the tennis courts is also in her memory.

- Large open stormwater drains run around the southern and western sides and east-west through the middle of the park.
- Walkways through the park connect Ladies Mile, Kenneth Hopper Place, Onepu Lane and Homestead Place.
- Arkles Bay Beachfront Reserve, Arkles Strand Esplanade Reserve, Manly Park, McKenzie Avenue Reserve, Polkinghorne Reserve, Shuttleworth Reserve and Whangaparaoa Community Centre are all nearby.

MANAGEMENT FOCUS

Organised sport and recreation, see 10.5

MANAGEMENT PRINCIPLES

Refer to Section 8

GENERAL POLICIES

Refer to Section 11

MANAGEMENT INTENTIONS

- Consider improving play opportunities for older children and encouraging family use by providing opportunities for junior play.
- 2. Investigate improvements for netball and additional provision for tennis, including an option for a multi-use feasibility as identified in the 'Edith Hopper Court Development Feasibility Study 2020".
- 3. Consider improving amenity of the park and health of waterways through riparian planting considering the function of the waterway and the impact of planting on maintenance operations and adjacent recreation facilities.
- Consider expanding street to street connections through the park and providing for fitness-based recreation.

Elan Reserve

Elan Place Stanmore Bay



1

Lot 61 DP 203318 Recreation Reserve





Elan Reserve

VALUES

KNOWN CULTURAL VALUES

Refer to mana whenua.

KEY RECREATIONAL VALUE

Informal recreation – general

OTHER INFORMATION

Barwick Reserve, Cochrane-Mckenzie
 Reserve, Link Crescent Reserve, Palmgreen
 Reserve and Rata Road Accessway,
 Polkinghorne Reserve, Stanmore Bay Park and

Whangaparaoa Community Centre are all nearby.

 The adjoining Lot 5 DP 174277 has a primary stormwater management function, which is the responsibility of council's stormwater management team and is out of scope of this plan.

MANAGEMENT FOCUS

Informal recreation, see 10.2

MANAGEMENT PRINCIPLES

Refer to Section 8

GENERAL POLICIES

Everard Reserve

gaparaoa koac

(1)



MFA

Everard Reserve

VALUES

KNOWN CULTURAL VALUES

Refer to mana whenua.

KEY RECREATIONAL VALUES

- Connection
- Informal recreation general
- Play space

OTHER INFORMATION

 Access through the park links Whangaparaoa Road, Everard Avenue, Shakespear Road and Havilah View. Dacre Grove Reserve, Double Bay Place Reserve, Okoromai-Clansman Reserve, Pacific Parade Coastal Reserve and Shakespeare Esplanade Reserve are nearby.

MANAGEMENT FOCUS

Park Area: 1.8466ha

 Informal recreation, see 10.2 Note: The management focus only applies to the land classified recreation reserve under the Reserves Act 1977.

MANAGEMENT PRINCIPLES

MANAGEMENT INTENTION

 Consider expanding the play offering in the park to include more varied and challenging play opportunities particularly for older children in the Army Bay community.

GENERAL POLICIES



Other parks

Fairhaven Walk

VALUES

KNOWN CULTURAL VALUES

Refer to mana whenua.

KEY RECREATIONAL VALUES

- Connection
- Informal recreation general

SIGNIFICANT NATURAL VALUES

- SA1 Mangrove forest scrub.
- WF4 Pohutukawa puriri broadleaved forest.

OTHER INFORMATION

- May be subject to coastal inundation during storm events.
- Pedestrian access extends along the edge of the Weiti River.
- The park adjoins Wade River Road Reserve to the east and Riverhaven Drive Esplanade to the west.

MANAGEMENT PRINCIPLES

Refer to Section 8

GENERAL POLICIES

Farnell-Cascaden Reserve



21 Cascaden Road Okoromai Bay

- No appellation ReserveClass
- 1 Lot 51 DP 161880 Recreation Reserve

MFA //// Recreation and ecological linkage

Farnell-Cascaden Reserve

VALUES

KNOWN CULTURAL VALUES

Refer to mana whenua.

KEY RECREATIONAL VALUES

- Connection
- Informal recreation general

OTHER INFORMATION

- Access through the park links Farnell Place and Cascaden Road.
- Nearby parks include Belle-Mer Place
 Reserve, Dacre Grove Reserve, Island View

Drive Gulf Harbour, Maylee Crescent Reserve, Okoromai-Clansman Reserve, Rakauananga Point Esplanade Reserve and Shakespeare Esplanade Reserve.

MANAGEMENT FOCUS

Recreation and ecological linkage, see 10.4

MANAGEMENT PRINCIPLES

Refer to Section 8

GENERAL POLICIES

Fennel Crescent to Milwater Parkway Accessway 16 tensel Crescent Silverdel Image: Creation Reserve Class 1 Lot S13 DP Image: Creation Reserve Class 1 Lot

MFA //// Recreation and ecological linkage

Fennell Crescent to Millwater Parkway Accessway

VALUES

KNOWN CULTURAL VALUES

Refer to mana whenua.

KEY RECREATIONAL VALUES

- Connection
- Informal recreation general

OTHER INFORMATION

 Access through the park links Fennell Crescent and Millwater Parkway. Galbraith Greens Reserve, Jelas/Moffat Esplanade Reserve, Major Henry Greens Reserve, Metro Park – East and Metro Park – West, Portland Park Road Reserve and Stoney Homestead Silverdale are all nearby.

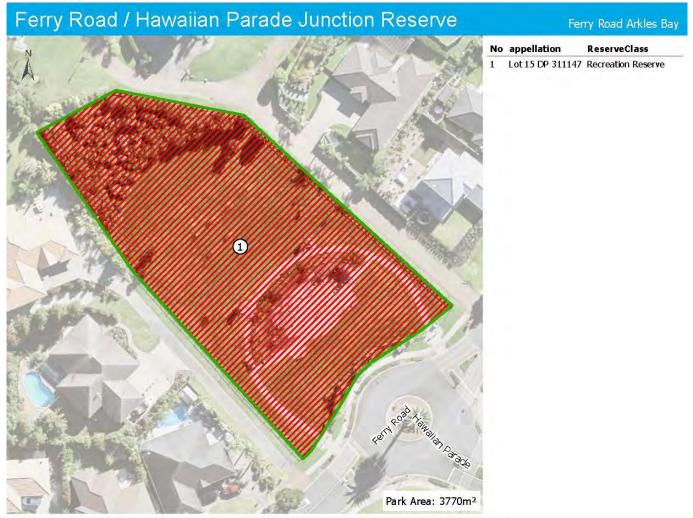
MANAGEMENT FOCUS

Recreation and ecological linkage, see 10.4

MANAGEMENT PRINCIPLES

Refer to Section 8

GENERAL POLICIES



MFA

Ferry Road / Hawaiian Parade Junction Reserve

VALUES

KNOWN CULTURAL VALUES

Refer to mana whenua.

KEY RECREATIONAL VALUES

- Informal recreation general
- Play space

OTHER INFORMATION

 Arkles Bay Beachfront Reserve, Arkles Strand Reserve, Cochrane-Mckenzie Reserve, Mollyhawk Reserve and Wade Heads Esplanade are nearby.

MANAGEMENT FOCUS

Informal recreation, see 10.2

MANAGEMENT PRINCIPLES

Refer to Section 8

GENERAL POLICIES



MFA ///// Informal recreation

Ferry Road Reserve

VALUES

KNOWN CULTURAL VALUES

Refer to mana whenua.

KEY RECREATIONAL VALUES

- Connection
- Informal recreation general

SIGNIFICANT NATURAL VALUES

WF4 Pohutukawa puriri broadleaved forest.

OTHER INFORMATION

 The park adjoins the entrance to the Weiti River and is subject to coastal hazards.

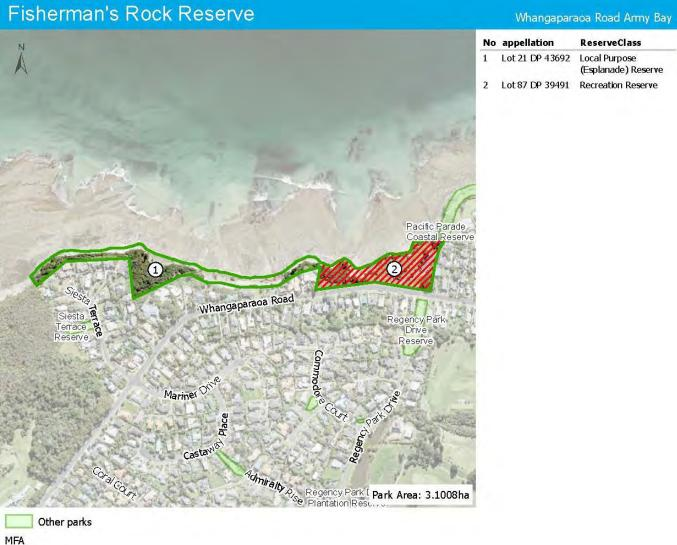
MANAGEMENT FOCUS

Informal recreation, see 10.2

MANAGEMENT PRINCIPLES

Refer to Section 8

GENERAL POLICIES



///// Informal recreation

Fisherman's Rock Reserve

VALUES

KNOWN CULTURAL VALUES

 Area of cultural significance - refer to mana whenua.

KEY RECREATIONAL VALUE

Informal recreation – general

OTHER INFORMATION

- May be subject to coastal inundation during storm events.
- Exposed coastal cliffs are prone to instability and slips. Portions of the park have eroded and may now be located in the common marine and coastal area (CMCA).
- The eastern boundary of the park adjoins Pacific Parade Coastal Reserve. Burwood Reserve, Castaway Place - Admiralty Rise Accessway, Kensington Terrace Reserve, Regency Park Drive Plantation Reserve, Regency Park Drive Reserve, Siesta Terrace Reserve and Tindalls Beach to Coal Mine Bay Esplanade are also nearby.

MANAGEMENT FOCUS

 Informal recreation, see 10.2 Note: The management focus only applies to the land classified recreation reserve under the Reserves Act 1977.

MANAGEMENT PRINCIPLES

Refer to Section 8

GENERAL POLICIES



Other parks

Forest Glen Esplanade

VALUES

KNOWN CULTURAL VALUES

Refer to mana whenua.

SIGNIFICANT NATURAL VALUES

• WF11 Kauri podocarp broadleaved forest.

OTHER INFORMATION

- May be subject to coastal inundation during storm events.
- The narrowness and topography of the land parcel means practical public access to this park is not available.
- Alice Eaves Scenic Reserve, Arundel Reserve, Beachwood Drive Reserve, Brunton Park Reserve, Hatfields Beach Reserve, Kensington

Drive Reserve, Landmark Terrace Reserve, Ngahere Jelas Reserve, Orewa Marine Parade Reserve, Orewa North Lookout, Parkside Drive Reserve, Puriri Boulevard Reserve, Puriri Bush Reserve and Roberta Crescent Reserve are all nearby.

MANAGEMENT PRINCIPLES

Refer to Section 8

GENERAL POLICIES

Refer to Section 11

MANAGEMENT INTENTION

 To protect natural values within the park particularly native vegetation including kauri podocarp broadleaved forest, wildlife and associated ecosystems.

Francis Avenue Reserve



MFA

Francis Avenue Reserve

VALUES

KNOWN CULTURAL VALUES

Refer to mana whenua.

KEY RECREATIONAL VALUES

Informal recreation – general

OTHER INFORMATION

 Arklow Reserve, D'Oyly/Stanmore Bay Weir Reserve, Karepiro Drive Reserve and Stanmore Bay Park are nearby.

MANAGEMENT FOCUS

Informal recreation, see 10.2

MANAGEMENT PRINCIPLES

Refer to Section 8

GENERAL POLICIES

- No appellation ReserveClass
- 1 Lot 165 DP 37425 Recreation Reserve

Galbraith Greens 180 Millwater Parkway Silverdale ennell Crescent to Millwater Major Henry No appellation ReserveClass Greens Reserve Geens Z arkway Accessway Lot 816 DP Recreation Reserve Road 1 415528 Fernell Crescent * thand Park J Lot 814 DP 2 Recreation Reserve 415528 Lot 815 DP Recreation Reserve Q'escer 3 415528 Nater Laura Jane Drive Tree Metro Park Millwater Parkway West Stoney 2 Butler Stoney Crescent Homestead $(\mathbf{1})$ Greens Galbraith Greens 3 Street Watermill Lane Stables Lane Sunview c 60 e The Settlement Metro Founding | Park Sapling Way East Bankside Road

Other parks MFA Recreation and ecological linkage

Galbraith Greens Reserve

VALUES

KNOWN CULTURAL VALUES

Refer to mana whenua.

KEY RECREATIONAL VALUES

- Connection
- Informal recreation general

OTHER INFORMATION

Access through the park links Millwater Parkway, Sawyer Lane and Butler Stoney Crescent.

- The park adjoins Stoney Homestead and access through the park links Metro Park West and Metro Park East.
- Auger Lane Reserve, Blake Greens Reserve, Fennell Crescent to Millwater Parkway Accessway, Jelas/Moffat Esplanade Reserve, Major Henry Greens Reserve, Percy Greens Reserve, Pioneer Rise Reserve, Portland Park Road Reserve, and Totara Views Reserve are also nearby.

MANAGEMENT FOCUS

Park Area: 9381m²

Recreation and ecological linkage, see 10.4

MANAGEMENT PRINCIPLES

Refer to Section 8

GENERAL POLICIES

Glenvar Close Reserve



R362 Glenvar Road Torbay

2	No	appellation	ReserveClass	
	1	Part Allot 324 PSH OF Okura	Local Purpose (Environmental protection) Reserve	
The second s	2	Part Allot 326 PSH OF Okura	Local Purpose (Environmental protection) Reserve	

Gilshennan Reserve

VALUES

KNOWN CULTURAL VALUES

Refer to mana whenua.

KEY RECREATIONAL VALUES

- Connection
- Informal recreation general
- Play space

OTHER INFORMATION

 Access through the park links Bay Vista Drive, Halldene Terrace, Gilshennan Valley and Rushden Terrace. Bay Street Reserve, Higham Ferrers Reserve, Marellen Drive Beach Reserve, Red Beach Lookout Reserve, Red Beach Park and Rosario Reserve are nearby.

MANAGEMENT FOCUS

 Informal recreation, see 10.2 Note: The management focus only applies to the land classified recreation reserve under the Reserves Act 1977.

MANAGEMENT PRINCIPLES

Refer to Section 8

GENERAL POLICIES

Cleneig Reserve

Other parks

Glenelg Reserve

VALUES

KNOWN CULTURAL VALUES

Refer to mana whenua.

KEY RECREATIONAL VALUES

- Beach access
- Connection
- Informal recreation general
- Water based activities

OTHER INFORMATION

 May be subject to coastal inundation during storm events. Access through the park links Glenelg Road and Elgin Place and adjoins Chelverton Reserve to the north and Duncansby Lookout and Esplanade Reserve to the south.

MANAGEMENT PRINCIPLES

Refer to Section 8

GENERAL POLICIES

Refer to Section 11

MANAGEMENT INTENTION

 Consider opportunities to develop and enhance paths through the park.

Grant Park

43 Hatton Road Orewa



No appellation ReserveClass

- 1 Lot 142 DP 53516 Recreation Reserve
- 2 Lot 144 DP 55073 Recreation Reserve
- 3 Lot 31 DP 52419 Recreation Reserve

Organised sport and recreation

MFA

Grant Park

LEASES & LICENCES

Current and contemplated leases and licences within existing footprints for:

 Organised sport and facilities including croquet (Lot 142 DP53516 and Lot 31 DP 52419).

VALUES

KNOWN CULTURAL VALUES

Refer to mana whenua.

KEY RECREATIONAL VALUES

- Connection
- Informal recreation general

Organised sport

OTHER INFORMATION

- May be subject to coastal inundation during storm events.
- Access through the park links Riverside Road, Hatton Road and Melanie Place.
- Centreway and Florence Avenue Reserve, Centreway Reserve, Crampton Court Reserve, Lakeside Reserve, Maygrove Esplanade Reserve, Maygrove Reserve, Nickell Place Reserve, Riverside Road Esplanade Reserve, Settlers Grove Reserve (Eastern) and Victor Eaves Park are all nearby.

MANAGEMENT FOCUS

- Organised sport and recreation, see 10.5
- MANAGEMENT PRINCIPLES

Refer to Section 8

GENERAL POLICIES

Grovenor Drive Reserve



Grovenor Drive Reserve

VALUES

KNOWN CULTURAL VALUES

Refer to mana whenua.

KEY RECREATIONAL VALUE

Connection

SIGNIFICANT NATURAL VALUES

Native vegetation.

OTHER INFORMATION

- Access through the park links Dorchester Place and Manhattan Rise.
- Ascot Way Reserve, Kahu Reserve, Lakeside Reserve, Victor Eaves Park and Waldorf Reserve are nearby.

MANAGEMENT PRINCIPLES

Refer to Section 8

GENERAL POLICIES

Refer to Section 11 .

MANAGEMENT INTENTIONS

1. Protect the natural values and character of the park and improve park users' experience and ability to connect with nature.

86 Grovenor Drive Orewa ReserveClass

(b)

Scenic Reserve 19(1)

Lot 654 DP

322833

2. Consider opportunities to improve connections through the park and deliver on the Hibiscus and Bays Greenways / Local Paths Plan 2016.



IIII Recreation and ecological linkage

Grut Greens Reserve

VALUES

KNOWN CULTURAL VALUES

Refer to mana whenua.

KEY RECREATIONAL VALUES

- Connection
- Informal recreation general

OTHER INFORMATION

 The name Grut Greens Reserve honours the local farming family Grut who established Benoir Farm.

- Access through the park links Manuel Road and Bonair Crescent, Colonial Drive, Miller Rise, Ormonde Drive, Pioneer Rise and Whaley Greens.
- Auger Lane Reserve, Croix Green Reserve, Harris Reserve, Metro Park – East and Metro Park – West, Percy Greens Reserve, Pioneer Rise Reserve, Totara Views Reserve and Whaley Greens Reserve are nearby.

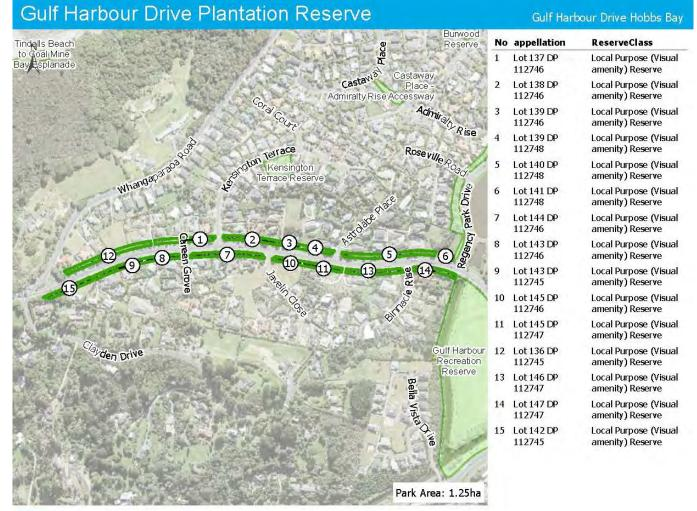
MANAGEMENT FOCUS

Recreation and ecological linkage, see 10.4

MANAGEMENT PRINCIPLES

Refer to Section 8

GENERAL POLICIES



Other parks

Gulf Harbour Drive Plantation Reserve

VALUES

KNOWN CULTURAL VALUES

Refer to mana whenua.

KEY RECREATIONAL VALUES

- Connection
- Informal recreation general

OTHER INFORMATION

 Burwood Reserve, Castaway Place - Admiralty Rise Accessway, Gulf Harbour Recreation Reserve, Kensington Terrace Reserve, Laurie Southwick Parade, Regency Park Drive Plantation Reserve and Tindalls Bay Road to Coal Mine Bay Esplanade.

MANAGEMENT PRINCIPLES

Refer to Section 8

GENERAL POLICIES

Refer to Section 11

MANAGEMENT INTENTION

 Consider opportunities to improve connections through the park and deliver on the Hibiscus and Bays Greenways / Local Paths Plan 2016.

Guif Harbour Marina Hammerhead Reserve 1:42 Laurie Southwick Parade Hobbs Bay No appellation ReserveClass 1 Lot 10 DP 127000 Recreation Reserve



Gulf Harbour Marina Hammerhead Reserve

VALUES

KNOWN CULTURAL VALUES

 Area of cultural significance – refer to mana whenua.

KEY RECREATIONAL VALUES

- Beach access
- Connection
- Informal recreation general
- Water based activities

OTHER INFORMATION

 May be subject to coastal inundation during storm events.

- The Gulf Harbour Marina public toilets and boat ramp at the end of Laurie Southwick Parade are not located within the park.
- To the west is the Gulf Harbour to Matakatia Esplanade. Balboa Reserve, Beauvoir Avenue Reserve, Laurie Southwick Parade, Matakatia Scenic Reserve and Rakauananga Point Esplanade Reserve are also nearby.

MANAGEMENT FOCUS

Park Area: 5780m²

Informal recreation, see 10.2

MANAGEMENT PRINCIPLES

GENERAL POLICIES

Refer to Section 11

MANAGEMENT INTENTION

 Consider opportunities to extend / connect with future fitness network provided at Gulf Harbour Recreation Reserve and along Laurie Southwick Parade.

Gulf Harbour Recreation Reserve



Laurie Southwick Parade Hobbs Bay

appellation	ReserveClass
Lot 1 DP 194956	Recreation Reserve
Lot 2 DP 194956	Recreation Reserve
	Lot 1 DP 194956



Gulf Harbour Marina Recreation Reserve

VALUES

KNOWN CULTURAL VALUES

Refer to mana whenua.

KEY RECREATIONAL VALUES

- Informal recreation general
- Organised sport
- Play space

OTHER INFORMATION

- May be subject to coastal inundation during storm events.
- Buccaneer Court Recreation Reserve, Castaway Place - Admiralty Rise Accessway, Gulf Harbour Drive Plantation Reserve, Gulf Harbour Village Reserve, Kensington Terrace Reserve, Laurie Southwick Parade and Regency Park Drive Plantation Reserve are nearby.
- Council owned Lot 7 DP 194956, which runs along the western southern boundaries has a primary stormwater management function which is the responsibility of council's

stormwater management team. This parcel is out of scope of this plan.

KEY MANAGEMENT ISSUE

1. Due to lack of mature vegetation and general park development the park is very exposed the wind and lacks shade.

MANAGEMENT FOCUS

• Organised sport and recreation, see 10.5

MANAGEMENT PRINCIPLES

Refer to Section 8

GENERAL POLICIES

Refer to Section 11

MANAGEMENT INTENTION

 Consider opportunities for individual, family and group fitness suitable for a wide agerange of users; particularly opportunities that compliment and link with any future fitness offer between Gulf Harbour and Army Bay.



Other parks

Gulf Harbour to Matakatia Esplanade

VALUES

KNOWN CULTURAL VALUES

Refer to mana whenua.

SIGNIFICANT NATURAL VALUES

WF4 Pohutukawa puriri broadleaved forest.

OTHER INFORMATION

 The park extends along the coast from Matakatia Scenic Reserve in the west to Gulf Harbour Hammerhead Reserve to the east. However, coastal hazards have eroded parts of the park and as a result a large portion of the park's land parcel is either steep coastal cliff or may now be located in the common marine and coastal area (CMCA).

 Other nearby parks include Balboa Reserve, Beauvoir Avenue Reserve and Zita Reserve.

MANAGEMENT PRINCIPLES

Refer to Section 8

GENERAL POLICIES



MFA

Gulf Harbour Village Reserve

VALUES

KNOWN CULTURAL VALUES

Refer to mana whenua.

KEY RECREATIONAL VALUES

- Connection
- Informal recreation general

OTHER INFORMATION

 A section of the marina walkway, that runs from Harbour Village Drive to Pinecrest Drive, passes through the western half of the park.

- Access through the eastern part of the reserve links Gulf Harbour Drive and Harbour Village Drive.
- Buccaneer Court Recreation Reserve, Gulf Harbour Recreation Reserve and Laurie Southwick Parade are nearby.

MANAGEMENT FOCUS

Informal recreation, see 10.2

Note: The management focus only applies to the land classified recreation reserve under the Reserves Act 1977.

MANAGEMENT PRINCIPLES

GENERAL POLICIES

Refer to Section 11

MANAGEMENT INTENTION

1. Consider improving connections through the park including creating a formed connection through the park to Nautilus Drive.

Hardley Reserve 25 Triclabs Reveal Triclabs Reserve I Lot 80 DP 43023 Recreation Reserve I Lot 80 DP 43023 Recreation Reserve I Lot 15 DP 35171 Recreation Reserve

MFA

Hardley Reserve

VALUES

KNOWN CULTURAL VALUES

Refer to mana whenua.

KEY RECREATIONAL VALUES

- Informal recreation general
- Play space

OTHER INFORMATION

 Crown Reserve, Matakatia Parade Beachfront Reserve, Matakatia Parade Reserve, Tindalls Bay Road Plantation Reserve, Tindalls Beachfront Reserve, Tindalls Beach to Coal Mine Bay Esplanade, Tindalls Bay Road to Crown Road Esplanade and Zita Reserve are nearby.

MANAGEMENT FOCUS

Informal recreation, see 10.2

MANAGEMENT PRINCIPLES

Refer to Section 8

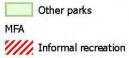
GENERAL POLICIES

Refer to Section 11

MANAGEMENT INTENTION

 Consider opportunities to improve the area utilised for informal boat parking and general beach parking.





Harris Reserve

VALUES

KNOWN CULTURAL VALUES

Refer to mana whenua.

KEY RECREATIONAL VALUES

- Connection
- Informal recreation general
- Play space

OTHER INFORMATION

- Access through the park links Bankside Road, Timberland Drive, Harris Drive, Moa-Stone Road and Ridgedale Road.
- Also known as Timberlands / Harris Reserve.

 Auger Lane Reserve, Blake Greens Reserve, Grut Greens Reserve, Kelly Greens Reserve, Metro Park – West, Millwater Park Playground Reserve, Millwater Parkway Bush Reserve, Percy Greens Reserve, Pioneer Rise Reserve and Whaley Greens Reserve are all nearby.

MANAGEMENT FOCUS

Informal recreation, see 10.2

MANAGEMENT PRINCIPLES

Refer to Section 8

GENERAL POLICIES



MFA

Harvest Avenue Reserve.

VALUES

KNOWN CULTURAL VALUES

Refer to mana whenua.

KEY RECREATIONAL VALUES

- Connection
- Informal recreation general

OTHER INFORMATION

 Access through the park links Harvest Avenue and Boocock Crescent. Kahu Reserve and Maygrove Esplanade Reserve are nearby.

MANAGEMENT FOCUS

Informal recreation, see 10.2

MANAGEMENT PRINCIPLES

Refer to Section 8

GENERAL POLICIES

Hatfields Beach Reserve



544 Hibiscus Coast Highway Hatfields Beach

No	appellation	ReserveClass
1	Allot 377 PSH OF Waiwera	Recreation Reserve
2	Allot 582 PSH OF Waiwera	Recreation Reserve
3	Lot 1 DP 155254	Local Purpose (Esplanade) Reserve
4	Part Allot 376 PSH OF Waiwera	Recreation Reserve
5	Part Allot 378 PSH OF Waiwera	Recreation Reserve
6	Lot 160 DP 25436	Recreation Reserve
11	Lot 157 DP 25436	Local Purpose (Accessway) Reserve
7	Lot 17 DP 53193	Local Purpose (Esplanade) Reserve
8	Lot 10 DP 51417	Local Purpose (Esplanade) Reserve
9 Lot 3 DP 87622 Local Purpose (Esplanade) Res		Local Purpose (Esplanade) Reserve
10	Lot 8 DP 39654	Local Purpose (Esplanade) Reserve

Other parks MFA ///// Coastal

Hatfields Beach Reserve

VALUES

KNOWN CULTURAL VALUES

 Area of cultural significance - refer to mana whenua.

KEY RECREATIONAL VALUES

- Beach access
- Boat launching
- Connection
- Informal recreation general
- Water based activities

SIGNIFICANT NATURAL VALUES

CL1 Pohutukawa treeland flaxland rockland.

- PL Planted vegetation.
- Otanerua Stream and riparian edge interface with the park along the northwestern boundary.

OTHER INFORMATION

- Coastal processes have eroded the park and as a result a portion of the park may now be located in the common marine and coastal area (CMCA).
- Contaminated land closed landfill. Ongoing monitoring and inspections of closed landfill to ensure safe use by public.

- Under the current Freedom Camping Bylaw 2015 (under review) there is a freedom camping designated site on the west side of the Hibiscus Coast Highway adjacent to the toilet block.
- Campervan dump station site.
- Otanerua Stream runs along the western boundary of the park.
- Access through the park links Hibiscus Coast Highway and Ocean View Road.
- Alice Eaves Scenic Reserve, Arundel Reserve, Forest Glen Esplanade, Orewa Marine Parade Reserve, Orewa North Lookout and Otanerua Reserve are nearby.

KEY MANAGEMENT ISSUES

- Unauthorised freedom camping particularly on the waterfront side of Hibiscus Coast Highway adds to congestion and displacement of beach, park and boat ramp users as this heavily used area that has limited space for car and trailer parking. Unauthorised freedom camping also occurs on the grass area to the landward side of Hibiscus Coast Highway, a known contaminated site. Soil disturbance from these unauthorised vehicles may be an issue on the capped contaminated land.
- 2. The Hibiscus Coast Highway bisects the park and constrains use of the popular waterfront area. Park users are required to cross the busy road to access the toilet facilities located on the landward side of the highway.
- 3. Potential constraints for ground intrusive projects and activities in area of closed

landfill. Notification of potential hazards may be required for some activities.

4. A large Future Urban Zone to the north of the park is anticipated to double the size of the existing residential areas nearby. This is likely to result in significant increase in the intensity of use and pressure on the park facilities.

MANAGEMENT FOCUS

 Coastal, see 10.1
 Note: The management focus only applies to the land classified recreation reserve under the Reserves Act 1977.

MANAGEMENT PRINCIPLES

Refer to Section 8

GENERAL POLICIES

Refer to Section 11

MANAGEMENT INTENTIONS

- Consider options for better connectivity to the waterfront part of the park including reconfiguring the car parking and working with Auckland Transport on the roading layout.
- 2. Consider opportunities to improve utilisation of the park on the western side of Hibiscus Coast Highway including expansion of public convenience facilities and requests to establish facilities for coastal, beach or marine related activities.
- 3. Manage the riparian edge of Otanerua Stream to protect ecological health and enhance visual amenity.

Higham Ferrers Reserve



Higham Ferrers Place Red Beach

No	appellation	ReserveClass
1	Lot 336 DP 83191	Recreation Reserve
2	Lot 337 DP 83192	Recreation Reserve
3	Lot 70 DP 111587	Local Purpose (Accessway) Reserve
4	Lot 6 DP 103057	Local Purpose (Accessway) Reserve

Other parks MFA ///// Informal recreation

Higham Ferrers Reserve

VALUES

KNOWN CULTURAL VALUES

Refer to mana whenua.

KEY RECREATIONAL VALUES

- Connection
- Informal recreation general

OTHER INFORMATION

 Access through the park links Higham Ferrers Place, Albert Hall Drive, Whangaparaoa Road and William Bayes Place. Gilshennan Reserve, Karaka Cove, Red Beach Lookout Reserve and Red Beach Park are nearby.

MANAGEMENT FOCUS

 Informal recreation, see 10.2
 Note: The management focus only applies to the land classified recreation reserve under the Reserves Act 1977

MANAGEMENT PRINCIPLES

Refer to Section 8

GENERAL POLICIES

Esplanade Reserve Off Industrial Court **Curley Avenue Silverdale** No appellation ReserveClass Lot 8 DP 72514 Local Purpose 1 (Esplanade) Reserve Lot 3 DP 194375 Local Purpose 2 (Esplanade) Reserve 36 Hibiscus Coast Highway Reserve Park Area: 4023m²

Other parks

Industrial Court Esplanade Reserve

VALUES

KNOWN CULTURAL VALUES

Refer to mana whenua.

KEY RECREATIONAL VALUES

- Connection
- Informal recreation general

OTHER INFORMATION

36 Hibiscus Coast Highway Reserve,
 Silverdale Hall, Silverdale Reserve, Silverdale

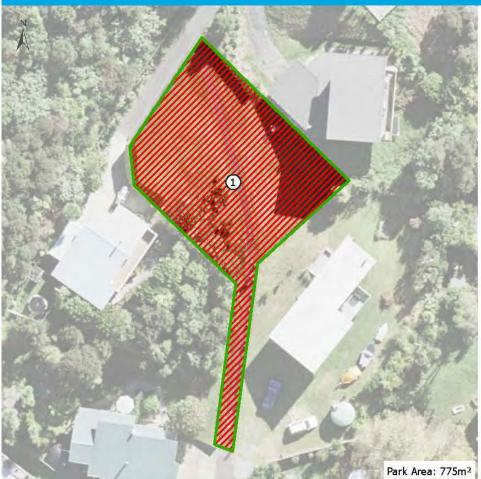
War Memorial Park, Tavern Road Esplanade Reserve, Titan Place Reserve, Wade Landing Reserve and Weiti River Titan Place Esplanade are nearby.

MANAGEMENT PRINCIPLES

Refer to Section 8

GENERAL POLICIES

Inlet Views Reserve



23 Inlet Views Stillwater

- No appellation ReserveClass
- 1 Lot 18 DP 205363 Recreation Reserve

MFA

Inlet Views Reserve

VALUES

KNOWN CULTURAL VALUES

• Refer to mana whenua.

KEY RECREATIONAL VALUES

- Connection
- Informal recreation general

OTHER INFORMATION

 Access through the park links Inlet Views with Donald Place.

MANAGEMENT FOCUS

Informal recreation, see 10.2

MANAGEMENT PRINCIPLES

Refer to Section 8

GENERAL POLICIES

Stand View Drive Reserve No appellation ReserveClass 1 Lot 303 CP Scriic Reserve 19(1) 1 175625 0;

Other parks

Island View Drive Reserve

VALUES

KNOWN CULTURAL VALUES

Refer to mana whenua.

SIGNIFICANT NATURAL VALUES

Native vegetation.

OTHER INFORMATION

- Rakauananga Point Esplanade Reserve abuts the park's eastern boundary and the Gulf Harbour Country Club golf course sits to the west.
- Belle-Mer Place Reserve, Dacre Grove Reserve, Farnell-Cascaden Reserve, Maylee Crescent Reserve, Okoromai-Clansman

Reserve, Pacific Cliffs Drive Reserve and Shakespeare Esplanade Reserve are also nearby.

 Also known as Golf Course Reserve and Park View to Island View 3.

MANAGEMENT PRINCIPLES

Refer to Section 8

GENERAL POLICIES

Refer to Section 11

MANAGEMENT INTENTION

1. Actively protect and enhance natural values within the park particularly native vegetation, wildlife and associated ecosystems.

James Titford Reserve ReserveClass No applation ReserveClass 1 Not 733 PSH OF ReserveClass Value Not 733 PSH OF ReserveClass 1 Not 740 PSH OF Rese

MFA MFA Recreation and ecological linkage

James Titford Reserve

VALUES

KNOWN CULTURAL VALUES

Refer to mana whenua.

KEY RECREATIONAL VALUES

- Connection
- Informal recreation general

OTHER INFORMATION

 Named for James Titford, a descendant of well-known Bohemian settlers in Pūhoi, whose family settled and established Titford House and Cottage, located 3km north-west of the park.

- The reserve abuts the inner reaches of the Waiwera estuary.
- Strand Reserve Waiwera, Waiwera Hill Scenic Reserve, Waiwera Place Reserve and Waiwera Rd Esplanade Reserve are nearby.

MANAGEMENT FOCUS

Recreation and ecological linkage, see 10.4

MANAGEMENT PRINCIPLES

Refer to Section 8

GENERAL POLICIES



MFA

Jamie Hansen Park

VALUES

KNOWN CULTURAL VALUES

Refer to mana whenua.

KEY RECREATIONAL VALUES

- Informal recreation general
- Play space

OTHER INFORMATION

 Alice Eaves Scenic Reserve and Beachwood Drive Reserve are nearby.

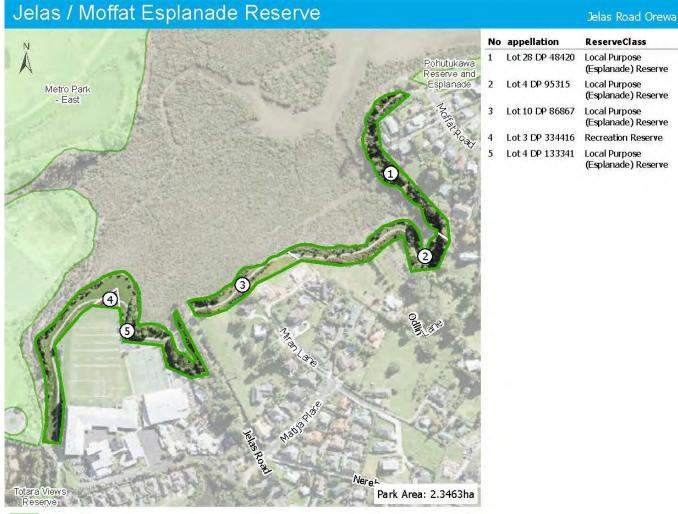
MANAGEMENT FOCUS

Informal recreation, see 10.2

MANAGEMENT PRINCIPLES

Refer to Section 8

GENERAL POLICIES



Other parks
MFA
Recreation and ecological
linkage

Jelas/Moffat Esplanade Reserve

VALUES

KNOWN CULTURAL VALUES

 Recorded archaeological sites of Māori origin refer to mana whenua.

KEY RECREATIONAL VALUES

- Connection
- Informal recreation general
- Shared path

OTHER INFORMATION

- Te Ara Tahuna Cycleway passes through the park along the edge of the Orewa River / Estuary.
- The park adjoins unformed legal road at the end of Moffat Road and Jelas Road. The unformed legal road is out of scope of this plan.
- While Auckland Council maintains this land, it is under the jurisdiction of Auckland Transport. The general policies and provisions of this plan will guide the local board's position and any future input into

management or development of this area where it is sought.

- The park connects to Longmore Lane and Metro Park via a footbridge over a tributary of the Orewa River to the west. It connects to Pohutukawa Esplanade Reserve to the east.
- Fennell Crescent to Millwater Parkway Accessway, Galbraith Greens Reserve, Stoney Homestead and Totara Views Reserve are also nearby.
- Access through this park links Jelas Road and Moffatt Road.

MANAGEMENT FOCUS

Recreation and ecological linkage, see 10.4

Note: The management focus only applies to the land classified recreation reserve under the Reserves Act 1977.

MANAGEMENT PRINCIPLES

Refer to Section 8

GENERAL POLICIES

Refer to Section 11

MANAGEMENT INTENTION

- Encourage initiatives and consider opportunities that deliver on (implement) the <u>Orewa Estuary Te Ara Tahuna Community</u> <u>Restoration Plan 2017</u>
- 2. Consider opportunities to provide formed pedestrian access to Odlin Lane.
- To work with Auckland Transport to seal the accessway that connect the unformed part of Jelas Road with the adjacent Jelas – Moffat Esplanade Reserve.

Johns Creek Reserve 4 Johns Creek Crescent Silverdale No appellation ReserveClass LOT 102 DP 1 Local Purpose 507 209 (Esplanade) Reserve Johns Creek Crescent St Claire Road Silverdale War Memorial Park ack Hanken Lane Ahorangi Road HIDIWAY Park Area: 1.0086ha

📃 Other parks

Johns Creek Reserve

VALUES

KNOWN CULTURAL VALUES

Refer to mana whenua.

KEY RECREATIONAL VALUES

- Connection
- Informal recreation general

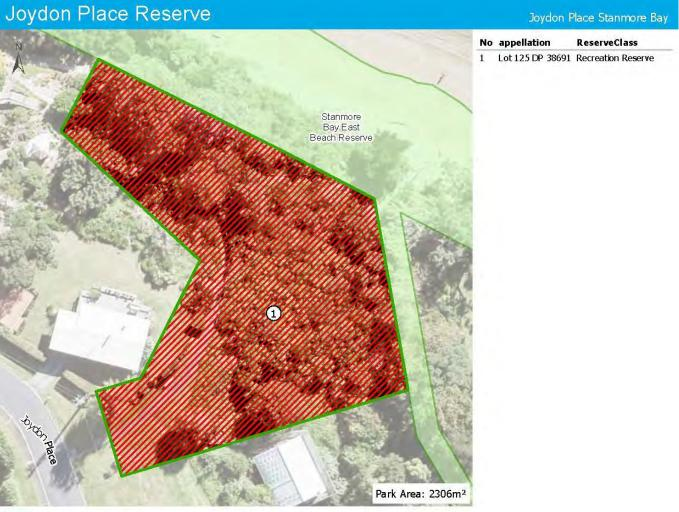
OTHER INFORMATION

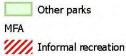
 The park borders the upper reaches of the Weiti Stream and sits opposite Silverdale War Memorial Park.

MANAGEMENT PRINCIPLES

Refer to Section 8

GENERAL POLICIES





Joydon Place Reserve

VALUES

KNOWN CULTURAL VALUES

Refer to mana whenua.

KEY RECREATIONAL VALUES

- Beach access
- Informal recreation general
- Play space

OTHER INFORMATION

 Access through the park links Joydon Place with Stanmore Bay Beach through the adjacent Stanmore Bay East Reserve. D'Oyly/Stanmore Bay Weir Reserve, Stanmore Bay Park, Stanmore Bay West Beach Reserve and Vipond Road Beach Reserve are also nearby.

MANAGEMENT FOCUS

Recreation and ecological linkage, see 10.4

MANAGEMENT PRINCIPLES

Refer to Section 8

GENERAL POLICIES

Karaka Cove



260	M/b=	Dabe	amaa.	Door	Dod	Beach
205	1110	IIUdu	alaua	Rudu	Reu	Deaur

No	appellation	ReserveClass
1	Lot 27 DP 342131	Local Purpose (Lookout) Reserve
2	Lot 32 DP 357819	Recreation Reserve
3	Lot 26 DP 342131	Local Purpose (Lookout) Reserve
4	Lot 25 DP 342131	Local Purpose (Lookout) Reserve
5	Lot 23 DP 357819	Recreation Reserve
6	Lot 28 DP 357819	subject to Local Government Act 2002
7	Lot 31 DP 342131	Recreation Reserve
8	Lot 30 DP 342131	Local Purpose (Esplanade) Reserve
9	Lot 8 DP 429799	Local Purpose (Esplanade) Reserve

Subject to Local Government Act
Other Land Status
Utility
MFA
Protection of the natural environment

Karaka Cove

VALUES

KNOWN CULTURAL VALUES

 Recorded archaeological sites of Māori origin refer to mana whenua.

KEY RECREATIONAL VALUES

- Connection
- Informal recreation general
- Walking trails

SIGNIFICANT NATURAL VALUES

- SA1 Mangrove forest scrub.
- VS2 Kanuka scrub forest.
- WF4 Pohutukawa puriri broadleaved forest.
- Kauri.

OTHER INFORMATION

- May be subject to coastal inundation during storm events.
- Walking trails through the park link
 Whangaparaoa Road and Matheson Road.

- Lot 29 DP 342131 and Lot 39 DP 362250 off the end of Matheson Road provide for utility purposes and are outside the scope of this plan.
- The Hibiscus and Bays Greenways / Local Paths Plan 2016 identifies a Greenway connection through the park.
- Chelverton Reserve, Duncansby Lookout and Esplanade Reserve, Glenelg Reserve, Higham Ferrers Reserve, Poplar Road Esplanade Reserve, Red Beach Lookout Reserve, Shadon-Springtime Reserve and Whale Cove Reserve are nearby.

KEY MANAGEMENT ISSUES

- 1. Threat of kauri dieback.
- 2. Control of invasive weed species throughout the park.

MANAGEMENT FOCUS

- Protection of the natural environment, see 10.3
- Note: The management focus areas only apply to the land classified recreation reserve under the Reserves Act 1977 and the land subject to the Local Government Act 2002.

MANAGEMENT PRINCIPLES

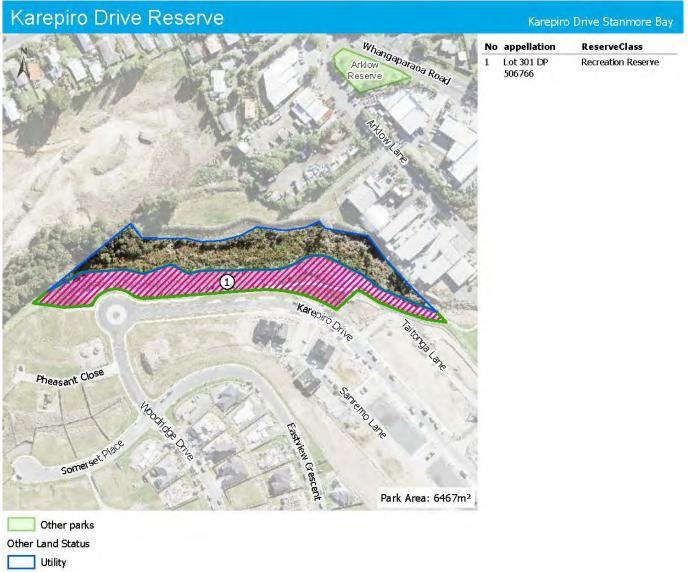
Refer to Section 8

GENERAL POLICIES

Refer to Section 11

MANAGEMENT INTENTION

- Actively protect and enhance natural values within the park particularly native vegetation including Pohutukawa Puriri broadleaved forest, mangrove scrub forest and kanuka scrub forest, wildlife and associated ecosystems.
- 2. Support opportunities to protect the park from pathogen incursion, such as kauri dieback, including opportunities to improve, realign or relocate paths through the park particularly those near kauri.
- 3. Protect the natural character of the park and improve park users' experience and ability to connect with nature.
- 4. Consider opportunities to enhance the recreational use of the park through improvements to existing trails, carefully planned new trails, connection to the Weiti River and provision of seating where compatible with management intentions 1, 2 and 3.
- 5. Work with volunteers on the ongoing restoration of the park including progressive removal of exotic vegetation and replacement with native species.



MFA

Recreation and ecological linkage

Karepiro Drive Reserve

VALUES

KNOWN CULTURAL VALUES

Refer to mana whenua.

KEY RECREATIONAL VALUES

- Connection
- Informal recreation general

OTHER INFORMATION

 Access through the park and adjacent stormwater reserve links Karepiro Drive with Arklow Lane.

- Arklow Reserve and Francis Avenue Reserve are nearby.
- The parcel sitting between the park and waterway has a primary stormwater management function which is the responsibility of council's stormwater management team and is out of scope of this plan.

MANAGEMENT FOCUS

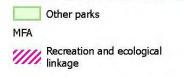
Recreation and ecological linkage, see 10.4

MANAGEMENT PRINCIPLES

Refer to Section 8

GENERAL POLICIES

Kelly Greens Reserve No appellation ReserveClass Lot 801 DP **Recreation Reserve** 1 461906 Millwater Parkway Lot 802 DP Recreation Reserve 2 461906 imberland Drive Greens Kelly Kelly Greet



Kelly Greens Reserve

VALUES

KNOWN CULTURAL VALUES

Refer to mana whenua.

KEY RECREATIONAL VALUE

Connection

OTHER INFORMATION

- Pedestrian connection through the park links Wainui Road and Harris Drive.
- Harris Reserve, Metro Park West, Millwater Parkway Bush Reserve and Percy Greens Reserve are nearby.

MANAGEMENT FOCUS

Park Area: 2457m²

Recreation and ecological linkage, see 10.4

MANAGEMENT PRINCIPLES

Refer to Section 8

GENERAL POLICIES

Kensington Drive Reserve



Kensington Drive Orewa

NoappellationReserveClass1Lot 7 DP 395329Recreation Reserve

MFA ///// Recreation and ecological linkage

Kensington Drive Reserve

VALUES

KNOWN CULTURAL VALUES

Refer to mana whenua.

KEY RECREATIONAL VALUE

Connection

OTHER INFORMATION

- Pedestrian connection through the park links Kensington Drive and Parkside Drive.
- Alice Eaves Scenic Reserve, Arundel Reserve, Brunton Park Reserve, Forest Glen Esplanade,

Landmark Terrace Reserve, Ngahere Jelas Reserve, Nukumea Common Reserve, Parkside Drive Reserve, Puriri Boulevard Reserve, Puriri Bush Reserve and Roberta Crescent Reserve are all nearby.

MANAGEMENT FOCUS

Recreation and ecological linkage, see 10.4

MANAGEMENT PRINCIPLES

Refer to Section 8

GENERAL POLICIES



MFA

Kensington Terrace Reserve

KNOWN CULTURAL VALUES

Refer to mana whenua.

KEY RECREATIONAL VALUES

- Informal recreation general
- Play space

OTHER INFORMATION

 Burwood Reserve, Castaway Place - Admiralty Rise Accessway, Fisherman's Rock Reserve, Gulf Harbour Drive Plantation Reserve, Gulf Harbour Recreation Reserve, Regency Park Drive Plantation Reserve and Siesta Terrace Reserve are nearby.

MANAGEMENT FOCUS

Informal recreation, see 10.2

MANAGEMENT PRINCIPLES

Refer to Section 8

GENERAL POLICIES

Refer to Section 11

MANAGEMENT INTENTION

 Consider improving play opportunities particularly for junior and intermediate age groups with a view to addressing the gap in play provision, in the residential area, between Gulf Harbour Drive, Whangaparaoa Road and Regency Park Drive.

Kinloch Reserve

385 Hibiscus Coast Highway Orewa

N CONTRACTOR STATE	No
	1
Contraction of the second s	2
	3
	4
2	
	5.
4	44
	13
Hibiscus coast Highway	1
S S	1ª
AT CONTRACTOR	
Same and the second sec	
	-
Park Area: 3862	2m ²
	-

No	appellation	ReserveClass
1	Section 1 SO 64798	Recreation Reserve
2	Section 2 SO 64798	Recreation Reserve
3	Section 3 SO 64798	Recreation Reserve
4	Part Lot 140 DP 12795	Recreation Reserve

MFA

Kinloch Reserve

VALUES

KNOWN CULTURAL VALUES

Refer to mana whenua.

KEY RECREATIONAL VALUES

- Beach access
- Informal recreation general

OTHER INFORMATION

- May be subject to coastal inundation during storm events.
- The park is part of a network of parks providing foreshore amenity and public

access to Orewa Beach from Hibiscus Coast Highway.

KEY MANAGEMENT ISSUE

 Coastal hazards particularly sea-level rise and coastal erosion threatening the loss and damage to parkland and park assets.

MANAGEMENT FOCUS

Informal recreation, see 10.2

MANAGEMENT PRINCIPLES

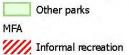
Refer to Section 8

GENERAL POLICIES

Lakeside Reserve

Lakeside Drive Orewa





Lakeside Reserve

VALUES

KNOWN CULTURAL VALUES

Refer to mana whenua.

KEY RECREATIONAL VALUES

- Connection
- Informal recreation general

OTHER INFORMATION

- Access through the park links Lakeside Drive, Chalmers Close, McGowan Place, Judd Place, Crampton Court, Riverside Road and Chesterfield Way.
- Arran Point Reserve, Crampton Court Reserve, Grant Park, Grovenor Drive Reserve, Maygrove Esplanade Reserve, Maygrove Reserve, Nickell Place Reserve, Settlers Grove Reserve (Western) and Victor Eaves Park are all nearby.
- The park has a significant stormwater management function with open stormwater ponds and drains passing through the park. These enter from the northern side of Lakeside Drive and exit into a drain running through Maygrove Esplanade Reserve on the south side of Lakeside Drive.

MANAGEMENT FOCUS

Informal recreation, see 10.2

MANAGEMENT PRINCIPLES

Refer to Section 8

GENERAL POLICIES

Landmark Terrace Reserve



21 Landmark Terrace Orewa

- No appellation ReserveClass
 - Lot 8 DP 405165 Recreation Reserve

MFA ///// Recreation and ecological linkage

Landmark Terrace Reserve

VALUES

KNOWN CULTURAL VALUES

Refer to mana whenua.

KEY RECREATIONAL VALUES

- Connection
- Informal recreation general

OTHER INFORMATION

- Access through the park links Landmark Terrace and Panorama Heights.
- Alice Eaves Scenic Reserve, Ascot Way Reserve, Brunton Park Reserve, Forest Glen

Esplanade, Kensington Drive Reserve, Ngahere Jelas Reserve, Nukumea Common Reserve, Parkside Drive Reserve, Puriri Boulevard Reserve, Puriri Bush Reserve, Roberta Crescent Reserve and Victor Eaves Park are all nearby.

MANAGEMENT FOCUS

Recreation and ecological linkage, see 10.4

MANAGEMENT PRINCIPLES

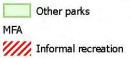
Refer to Section 8

GENERAL POLICIES

Link Crescent Reserve

8-11 Link Crescent Stanmore Bay





Link Crescent Reserve

VALUES

KNOWN CULTURAL VALUES

Refer to mana whenua.

KEY RECREATIONAL VALUES

- Connection
- Informal recreation general
- Play space

OTHER INFORMATION

- Access through the park links Link Crescent with Elan Place.
- Barwick Reserve, Cochrane-Mckenzie
 Reserve, Elan Reserve, McKenzie Avenue

Reserve, Palmgreen Reserve and Rata Road Accessway, Polkinghorne Reserve and Whangaparaoa Community Centre are all nearby.

MANAGEMENT FOCUS

 Informal recreation, see 10.2
 Note: The management focus only applies to the land classified recreation reserve under the Reserves Act 1977.

MANAGEMENT PRINCIPLES

Refer to Section 8

GENERAL POLICIES

MANAGEMENT INTENTION

1. Consider adding to existing play equipment at the park to enhance neighbourhood play

opportunities particularly for the primary and intermediate age children.

Little Manly Beach Reserve



No appellation ReserveClass

- Lot 579 DP 17817 Recreation Reserve
- 2 Part Allot 18 PSH Recreation Reserve OF Waiwera
- 3 Part Allot 18 PSH Recreation Reserve OF Waiwera

Other parks MFA Recreation and ecological linkage

Little Manly Beach Reserve

VALUES

KNOWN CULTURAL VALUES

Refer to mana whenua.

KEY RECREATIONAL VALUES

- Beach access
- Connection
- Informal recreation general
- Water based activities

SIGNIFICANT NATURAL VALUES

• WF4 Pohutukawa puriri broadleaved forest.

OTHER INFORMATION

- May be subject to coastal inundation during storm events.
- The park provides access from Whangaparaoa Road to the adjoining Little Manly Beach.
- Arkles Strand Esplanade Reserve, Brandon Reserve, East Avenue Tiri Road Esplanade Reserve, South Avenue Reserve and Sundown Reserve are nearby.

MANAGEMENT FOCUS

Recreation and ecological linkage, see 10.4

MANAGEMENT PRINCIPLES

Refer to Section 8

GENERAL POLICIES

Refer to Section 11

237



MFA

Loop Road Reserve

VALUES

KNOWN CULTURAL VALUES

Refer to mana whenua.

KEY RECREATIONAL VALUE

Informal recreation – general

OTHER INFORMATION

 Amorino Reserve, Centreway Reserve, Orewa Reserve and Western Reserve are nearby.

MANAGEMENT FOCUS

Informal recreation, see 10.2

MANAGEMENT PRINCIPLES

Refer to Section 8

GENERAL POLICIES

ISSN <mark>[xxxx-xxxx]</mark> (Print) ISSN <mark>[xxxx-xxxx]</mark> (PDF)

