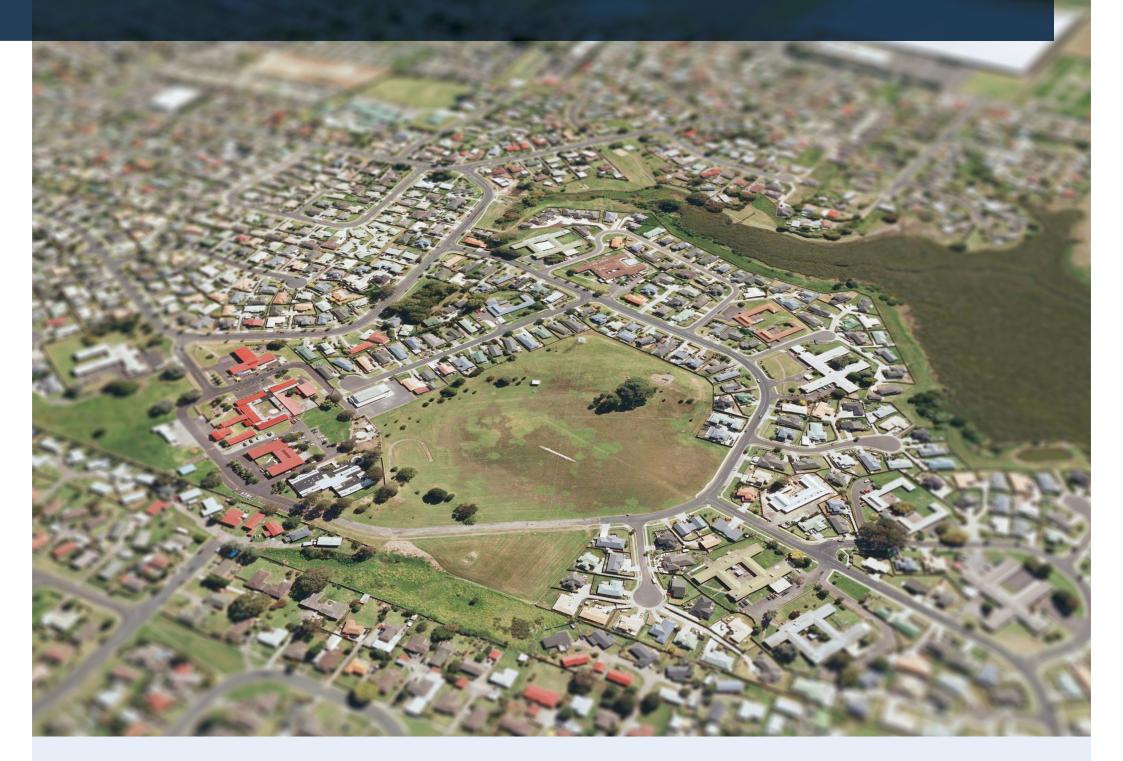
# Boggust Park Draft Concept Plan



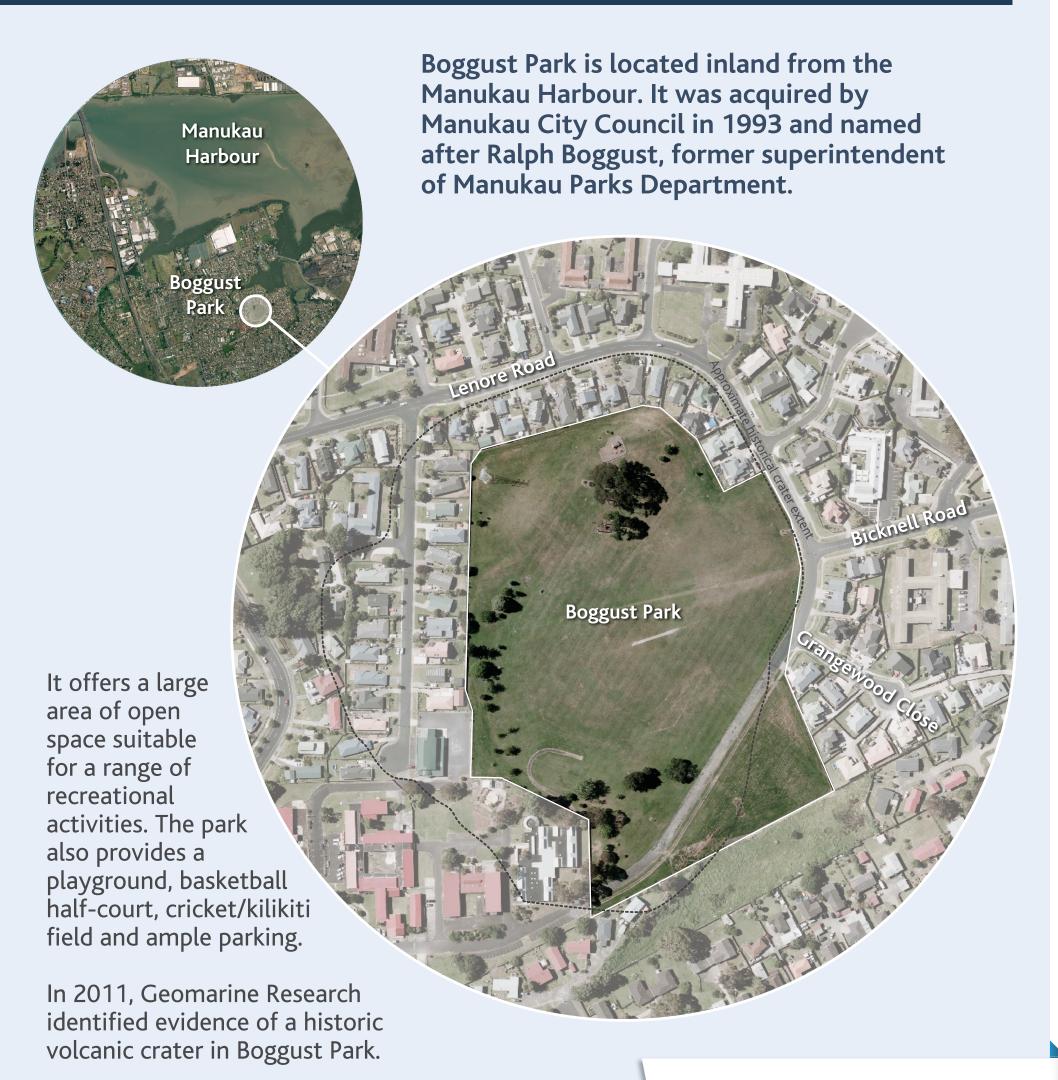
The Māngere-Ōtāhuhu Local Board are gathering feedback on the draft concept plan for Boggust Park. This is your opportunity to have your say on options we are considering.

Please read the information on the display banners and take time to complete the questionnaire. We'll use your comments to improve the draft concept plan.

Alternatively you can view the information and have your say at www.aucklandcouncil.govt.nz/haveyoursay (keywords: Boggust Park)



### Where is Boggust Park?




Find out more

visit www.aucklandcouncil.govt.nz/haveyoursay



## What is happening on this site?

Manukau City Council Sports Parks Management Plan identified future opportunities for the site. This plan was consulted on with the community in 2006:



Following consultation of the Management Plan in 2006, the site was identified as a volcanic crater (2011). This has resulted in amendments to the plan because of the nature and vulnerability of this feature. We would now like your feedback on the Draft Concept Plan on the next few pages.



### Boggust Park site photos



1			
2	3	4	5
6	7	8	9

Boggust Park - semi-circular tuff ring and crater Figure 1 Figure 2 existing park road Figure 3 unarranged thoroughfare through private property. Park boundary fence panels removed. basketball 1/2 court Figure 4 redundant path leading up to park boundary fence Figure 5 Figure 6 redundant path, uneven and cracked concrete. shattered glass on many hard surfaces within the park Figure 7 Figure 8 tight corner of the park between residential properties - potential crime risk existing speciman trees - some require felling for safety reasons Figure 9

Find out more

visit www.aucklandcouncil.govt.nz/haveyoursay



# Have your say Draft Concept Plan



## Have your say Draft Concept Plan

### **Draft Concept Plan legend:**

park boundary

contours (1m interval)

existing Roads

proposed car park

proposed overflow carparking (summer only)

proposed removal of road/path

- indicative location of 3m wide greenway cycle/pedestrian path
- potential future path
- proposed 2m wide loop path
- remove playground
- existing basketball 1/2 court
- proposed volleyball court
- existing trees (approx. locations)
- proposed tree planting (native)
- proposed tree removals (approx x5)
- proposed low growing planting
- high power transmission lines
- 2x rugby training fields
- 1x kilikiti playing pitch and field
- proposed junior and senior playground
- proposed fitness equipment
- proposed seating
- indicative location of car park and playing field lighting

### **Draft Concept Plan notes:**

- New junior and senior playground. Propose 10m offset from Lenore Road and additional low native vegetation buffer. Exact footprint to be confirmed during developed design
- 2. New toilet facility (x2 cubicles) with approximate maximum footprint of 5.8m x 3.5m. Set back 6m from adjacent property boundary.
- Maintain key views of geological feature/landform along edge of Lenore Road.
- 4. Maintain key views of geological feature/landform from Bicknell Road
- 5. Indicative location of 3m wide shared cycle/pedestrian path. Shared path to form part of the Mangere-Otahuhu Greenway Network
- 6. Stormwater raingarden to treat and clean surface runoff from proposed carpark (consenting requirement).
- 7. Raingarden/planter bed to reduce undesired vehicle movements in car park.
- 8. Proposed 60 car park spaces (asphalt or chip-seal). 30 spaces required per playing field. Lighting plan for car park to be confirmed during developed design. Lighting to be switched off at 10pm (refer to note 15.). Car park set back 6m from adjacent property boundary.
- 9. Proposed concrete volleyball court and 4x seats
- 10. Remove existing trees that sit within the proposed footprint of the playing fields or courts.
- 11. Proposed accessible (where possible) 2m wide circuit path. Potential to include fitness equipment along this circuit. Earthworks related to path construction to be kept to a minimum where possible.
- 12. Maintain driveway easement onto private property at 14 Otago Place.
- 13. Remove existing playground and reinstate with grass. Earthworks to be kept to a minimum during deconstruction.
- 14. Proposed 2x rugby training fields and 1x kilikiti playing pitch and field. 8x seats to be located between shared path (refer to note 5.) and fields.

- 15. Flood lighting plan for sports fields and lighting for car park to be confirmed during developed design.
- 16. Park entrance gate to be locked at 10pm (to be determined by requirements of sports field use)
- 17. Seating to be located at main sports fields/courts and at every 100m around circuit path.
- 18. Proposed overflow carparking, grassed, (peak summer use only) to be accessed from southern two carparks

### ADDITIONAL NOTES:

- Ensure that physical works do not affect the values of the geological feature/ landform. Where earthworks are required, minimise excavation where possible.
- All proposed tree species should have a high canopy to maintain sight lines and should not be planted on the crater slope.
- Cultural heritage values should be considered through consultation with local iwi.
- An interpretative/directional signage strategy should be confirmed during developed design.



### Thank you for your feedback

Please read the information on the display banners and then complete the questionnaire.

### Where to from here?

Your comments will be collated and used to inform the Boggust Park Concept Plan

We'll keep you updated through the 'have your say' page on the Mangere-Ōtāhuhu Local Board page at:

www.aucklandcouncil.govt.nz/haveyoursay (keywords: Boggust Park)

### Stay in touch

Drop us a line at mangereotahuhulocalboard@aucklandcouncil.govt.nz or on our Facebook page www.facebook.com/mangereotahuhu or phone 09 256 5133

Thank you.

