


ONEHUNGA RESERVE - LANDSCAPE CONCEPT PLAN - JULY 2012







View through playpark






Possible playpark elements









Feature screens to provide saftey element where required



View from reserve entry at bottom Normans Hill Rd along walkway to toilet block

01 Planting including Restoration

Parkland

Pohutukawa other small native tree species

Lagoon edge/Beach

Beach enrichment to compliment foreshore planting pallette

Restoration plantings/other structural plantings

Use of existing reveg and boundary planting pallettes













O2 Signage - Wayfinding and Interpretive
Interpretation panels could tell stories of:
maori and european history of area
waka landings - gathering food
original shoreline - reclamation

03 Walls / Swales

Retain existing volcanic stone seawalls around Lagoon but reduce at beach and replace with riprap






Retain historic rock wall to entry edge.









Similar suite of bench seats/BBQ and picnic tables/bins/bike racks











05 Paths / Surfaces

Soft paths - compacted gravel or Aggrok

Concrete paths - as per existing spec for paths within reserve

Boardwalk - Timber/Concrete/Aggrok

Concrete grass pavers or Gobi blocks with infill aggrok.

Onstreet parking - grass pavers













