









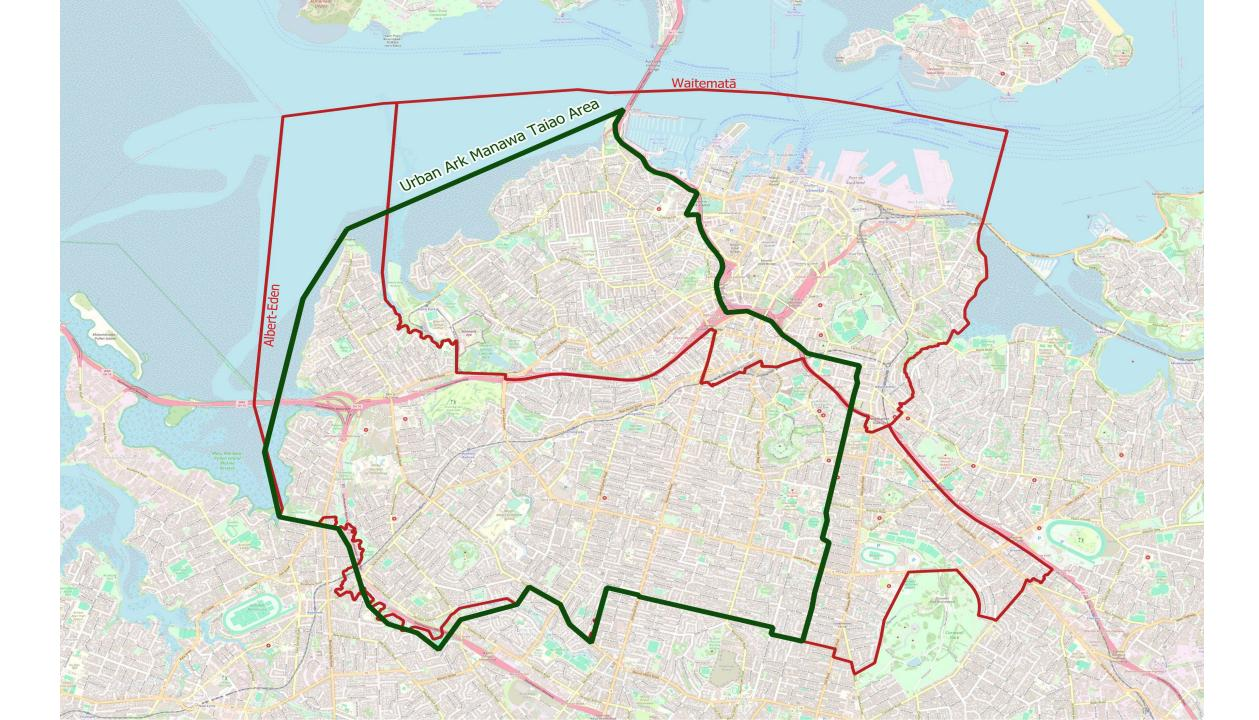




OUR VISION

Engaged communities in inner-west Auckland, creating healthy habitats where indigenous flora and fauna can thrive.

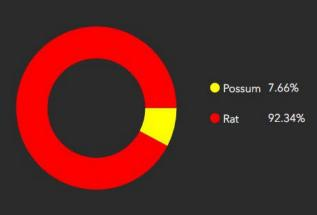




Trapping Zones



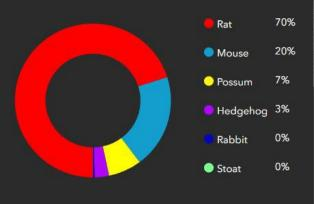
2,972 Total Traps

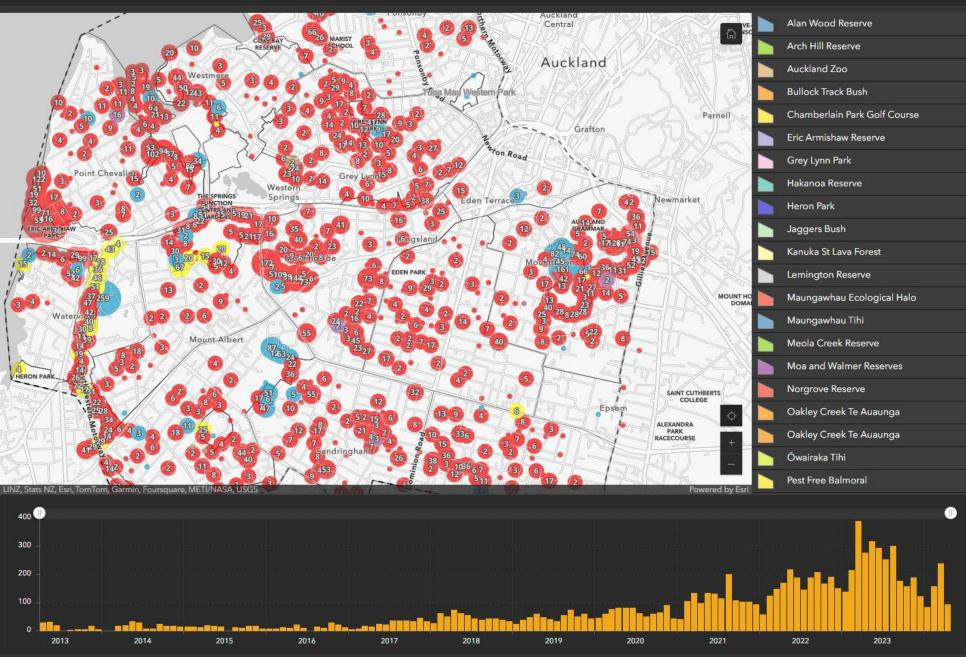


Inactive trap (no records in past year). Report the results of a check to your group leader to reactivate



9,547 Total catches







Exploring Grey Lynn's lost awa: **Öpoutūkeha Cox's Creek**





Urban Ark Education Programme: Te Wai Ōrea pilot



2023

Grey Lynn School – Year 2 – 40 tamariki Westmere School – Year 3 & 4 – 60 tamariki

2024 (so far)

Grey Lynn School – Year 5 & 6 – 90 tamariki Bayfield School – Year 4 – 70 tamariki

To come

Westmere School – Year 5 & 6 – 150 tamariki Ponsonby School – Year 4 – 45 tamariki

Working on Western Springs College and Pasadena Intermediate

Timeline

The initiatives, aligned with the refined strategic priorities or "north stars," include approximate timelines that indicate when they would be expected to be achieved. Due to limited time at the workshop's end, participants voted for their favourite initiatives using blue dots but lacked time for discussion or prioritisation. It was suggested to further assess / discuss these initiatives to prioritise them and understand their desirability, feasibility, and viability.

Continue supporting, and enhance existing

community groups


Public events & Public Relations (PR) /

2

Comms

Ecological corridors across inner west Auckland





COORDINATOR — PAUL WHITFIELD paul@urbanark.nz 021 150 8282


FACILITATOR — PHIL SIMPSON phil@urbanark.nz 021 509 292

BOARD CHAIR — STEFAN RÜEGG stefan@urbanark.nz 027 522 4891

TRUSTEES

SIAN BULEY sian@urbanark.nz

MARTINO DI MARCO martino@urbanark.nz
ANDREW BARKER andrew@urbanark.nz





www.urbanark.nz





Low Emission Ferry Programme

Downtown Ferry Terminal Landside Infrastructure Project





Workshop purpose

- Provide the Local Board with an update on the concept design for charging infrastructure on Queens Wharf.
- Outline our consenting and delivery approach and timeline.
- Answer questions from the Local Board.
- At our previous workshop in November 2023, the Local Board indicated an interest in the wider strategic planning for Queens Wharf. This piece of work will be led by Eke Panuku, with a funding decision expected in May.



Agenda

- 1. Programme overview
- 2. Landside project update
- 3. Charger building design
- 4. Consent and delivery
- 5. Cable route / power supply
- 6. Timeline






Enabling the future

Our big four challenges

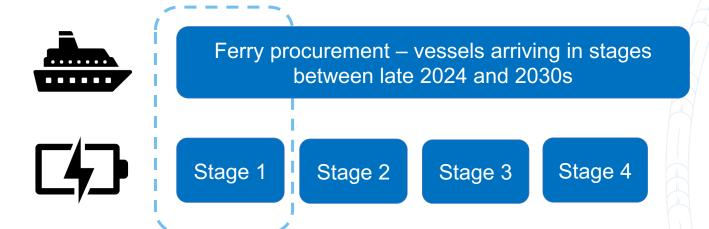
- 1. Auckland's ferry fleet requires replacement.
- 2. Many designs, sizes, speed, and passenger capacity:
 - Inconsistent customer experience
 - Maintenance and operator complexity
 - Wharf complexity.
- 3. Disproportionate environmental impact:
 - Ferries carry 6% of public transport passengers, generate 20% of public transport greenhouse gas emissions.
- 4. Ferry and wharf ownership sits with multiple parties.




Enabling the future

Future Ferry Strategy

- Staged replacement of ferries over a ~10-year timeframe.
- A shift away from diesel power to low emission technologies.
- Standardised, interoperable designs (incl megawatt level charging).
- Transition of vessels and wharf infrastructure to AT ownership.

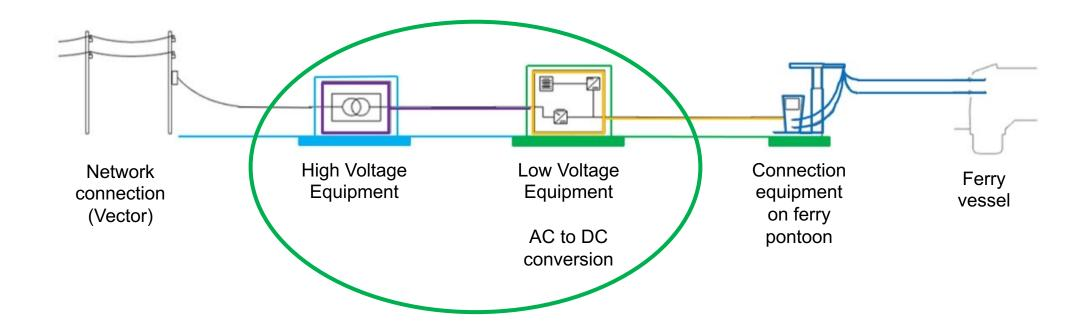




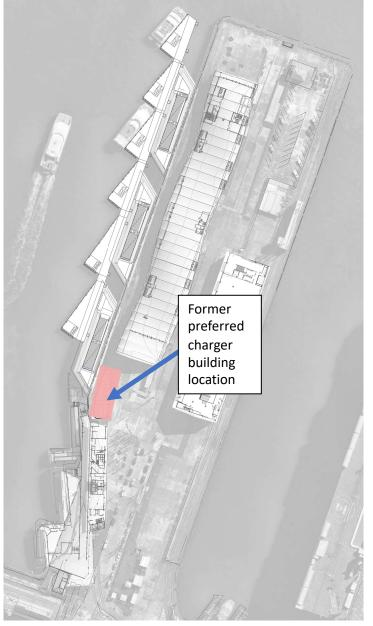
Downtown Landside Infrastructure project

Importance of Downtown:


- Regional hub of Auckland's ferry network all public transport services travel to or from Downtown
- Most important location for charging infrastructure to enable modern ferry designs



Downtown charging location

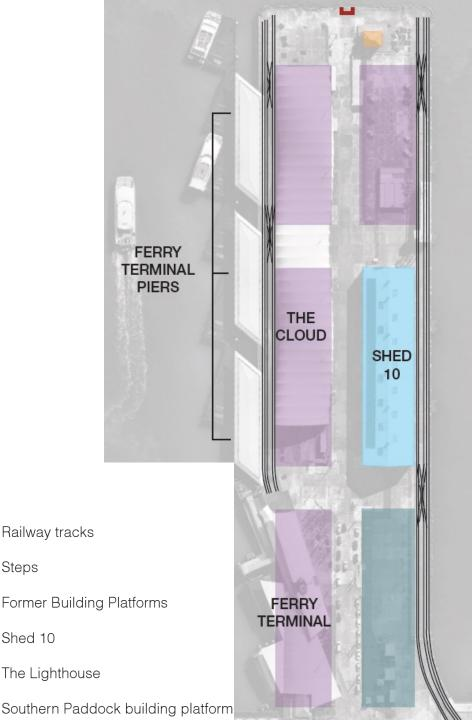


- Our preferred location for a charger building was north of the Downtown Ferry Terminal.
- Following review by the Eke Panuku Technical Advisory Group (TAG) in October 2023, this location has been determined as unsuitable:
 - Protection of the east-west viewshaft.
 - Prominent pedestrian area.
 - Sightlines to berths 4 and 5.
 - 'Front-of-house' location.
- We assessed other wharf locations and are proceeding with consenting for the southern end of the 'northern paddock'.
- This approach is supported by the Queens Wharf Governance Group and TAG.



Considerations

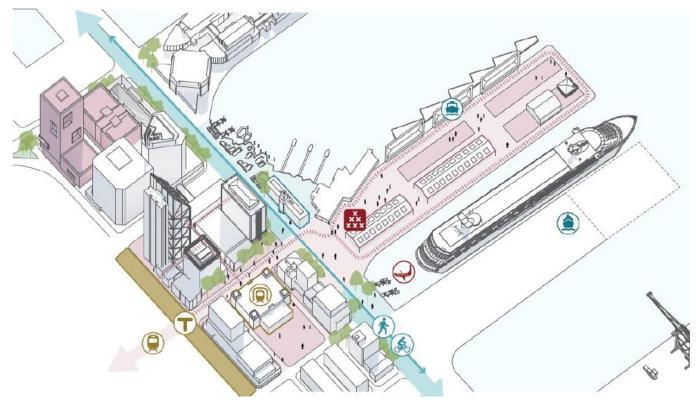
- Alignment with City Centre Masterplan.
- Operational use by Port of Auckland and Tātaki Auckland Unlimited.
- Aligning with future Port planning.
- Electric ferry delivery timelines.
- Consenting / minimising effects.
- Wharf structural condition.
- Minimising construction disruption.
- Public access now and future.
- Urban design and amenity outcomes.



LEGEND

Steps

Queens Wharf Strategic context



The City Centre Masterplan envisages the following outcomes:

- Removal of The Cloud.
- Further stages of ferry terminal development.
- Further stages of downtown public space development.
- A permanent cruise ship terminal on Captain Cook Wharf.
- Staged public space improvements to Queens Wharf.
- Return of Shed 11 to the south of Shed 10.
- Potential for a papa k\u00f6kiri facility.
- Further stages of Quay Street's waterfront boulevard, east of Commerce Street.
- Creation of Admiralty Basin public space.

Charger building layout options considered







Option 1.a


Option 2.a

Option 3.a










Option 1.k

Charger building concept – staged delivery





Stage 1



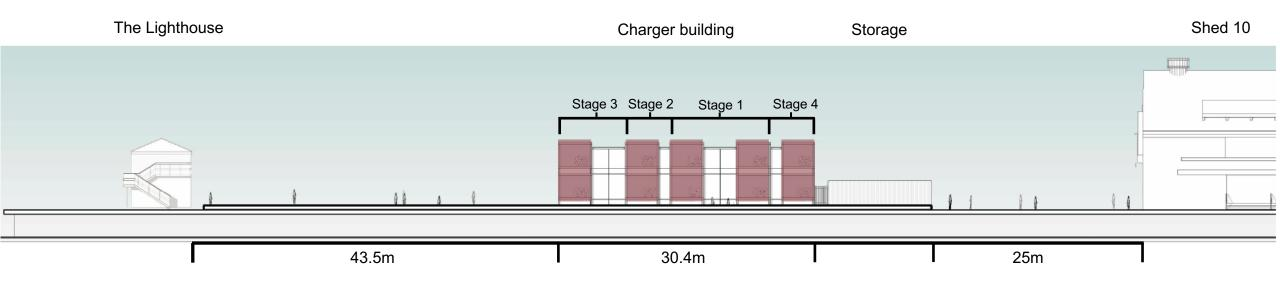
Stage 2



Stage 3

Stage 4

Charger building space requirements



Charger building concept – all stages



Charger building concept – all stages



Charger building concept – all stages







Indicative delivery approach

Modular design:

- Enables off-site equipment install and testing. Less work on wharf, less disruption.
- Simpler to construct and remove/upgrade in future.


Project staging/consenting strategy – two stage:

- Interim consent for Stage 1 (Piers 4, 5 and 2), lodgement late June 2024.
 - Focus on enabling charging by late 2025
 - Publicly notified
 - Consented for 5 years
- Permanent consent for all stages (35 years), lodgement TBC (targeting late 2024).

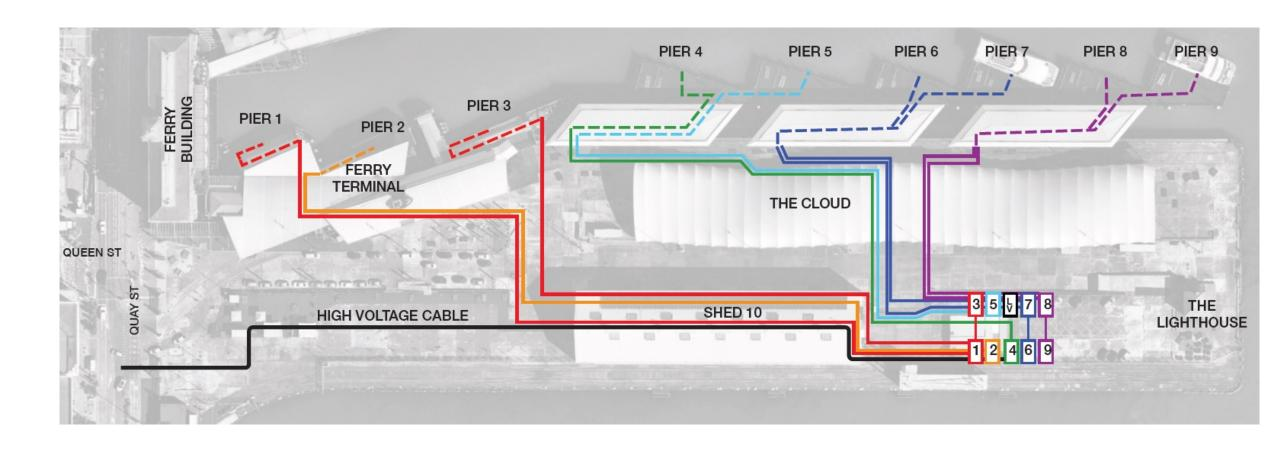


Interim - Consent Package 1

Permanent - Consent Package 2



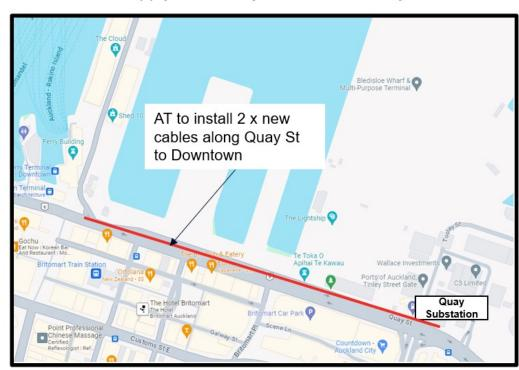
Indicative cable routing under wharf - all stages



Vector power supply options to Queens Wharf

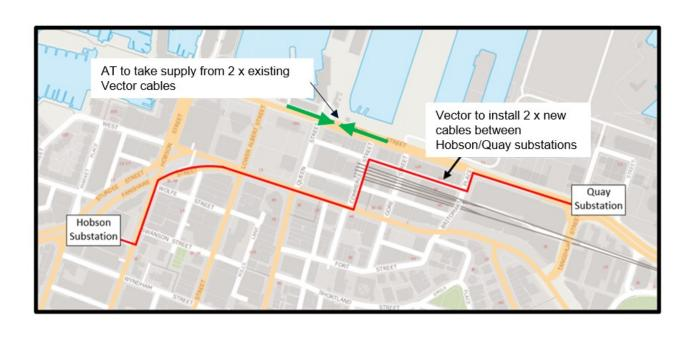
Option A

Supply from Quay St substation only



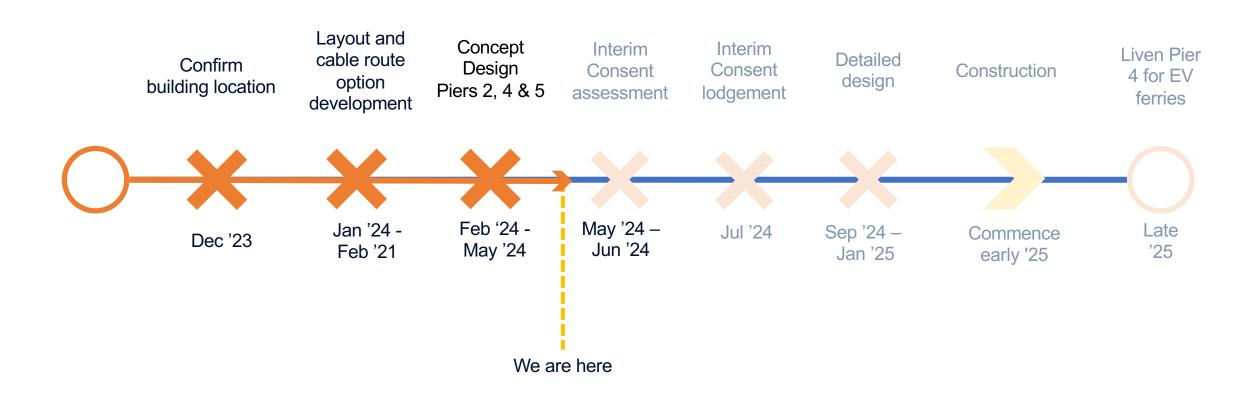
Option B (preferred)

Supply from Quay St and Hobson St zone substations



Awaiting feedback from Vector on exact route and feasibility of each option.

Looking forward









Memorandum 2 May 2024

To: Waitematā Local Board

Subject: City Centre update – workshop 7 May 2024

From: Simon Oddie, Priority Location Director – City Centre

Contact information: simon.oddie@ekepanuku.co.nz

Introduction

1. Staff from across the city centre team who will attend for the Waitematā Local Board workshop on 7 May are:

- Simon Oddie, Priority Location Director – City Centre 1.40pm

- Fiona Knox, Priority Local Director – City Centre Major Projects 1.45pm

Frith Walker, Head of Placemaking 2.30pm

- Marian Webb, GM Assets & Delivery – Eke Panuku 3.00pm

Items for discussion at this workshop:

2. These are the key items for discussion with the Local Board at the 7 May Workshop:

Item 1: Te Ara Tukutuku update - 1:45pm

Fiona Knox, Priority Location Director – City Centre Major Projects will provide the update.

Attachment: Power-Point presentation

Item 2: Te Komititanga Pilot update – 2:30pm

Frith Walker, Head of Placemaking will present the update. Attachment: Power-point presentation

Item 3: Wynyard Crossing Bridge Update - 3.00pm

Marian Webb, GM Assets & Delivery will provide an update on the Wynyard Crossing Bridge Attachment: Power-Point presentation

General updates

1. Update on Public Art projects in the city centre

To update the Waitematā Local Board on the status of Auckland Council Public Art projects intended for installation in the city centre. Four of these artworks are funded by the city centre targeted rate budget allocation and one is funded by the Public Art Regional capital expenditure budget.

Attachment: Memo update

2. Update on the Victoria Quarter Investment Programme

The City Centre Team, Development Programme Office is leading the investment planning for the Victoria Quarter/West Stitch Investment Programme.

The development of the programme business case phase for the Victoria Quarter/West Stitch precinct (2022-23) is now complete, and planning for the implementation phase is underway.

The City Centre Programmes team have commenced project planning with the focus on developing key safety and place activation outcomes. Community engagement planning has also started.

The board will be kept informed of progress.



Purpose Of This Workshop

- 1. Introduction Fiona Knox: Priority Location Director
- 2. Quick recap on our process to date: Why and how
- 3. Feedback on the Vision for Te Ara Tukutuku
- 4. Concept Design Development
- 5. Enabling works approach
- 6. Concept Design engagement phase how we'll work with WLB
- 7. Next steps









The Wynard Quarter Journey



Auckland Waterfront Vision 2040, 2005



Wynyard Quarter Urban Design framework 2007



Wynyard Quarter Plan Change Decision 2008



Wynyard Quarter Masterplan 2009



The Waterfront Plan 2012



City Centre Masterplan 2020 Refresh (included Waterfront Plan)



Te Ara Tukutuku Precinct Plan 2021



Te Ara Tukutuku Vision and Framework Plan 2023



Input into National Policy Statement Urban development 2023-24

Next Steps













Our Design & Delivery Process





Waterfront Open Space Design + Delivery

Te Ara Tukutuku - Take Mauri Take Hono

Key Activities

August - Dec 2022



Jan - July 2023



August - Nov 2023





Nov 2023 -July 2024

Concept Design Development

Continue consent process enabling works

Research & education outreach with partners.



May-Nov 2024

Concept Design Engagement

Activation continues Legacy Spaces sites (AC36 bases)

Late 2024

Early enabling works onsite*

*Subject to consent process **Developed Design**

Complete consent preparation and lodge with **Auckland Council**

2025+

STAGED delivery of enabling works and open space















Ongoing engagement and feedback as design evolves with Mana Whenua

Mana Whenua technical experts to inform RC material Participation in statutory process

Ongoing engagement and inputs from WLB, Councillors, AC and CCO's, Key stakeholders, as required







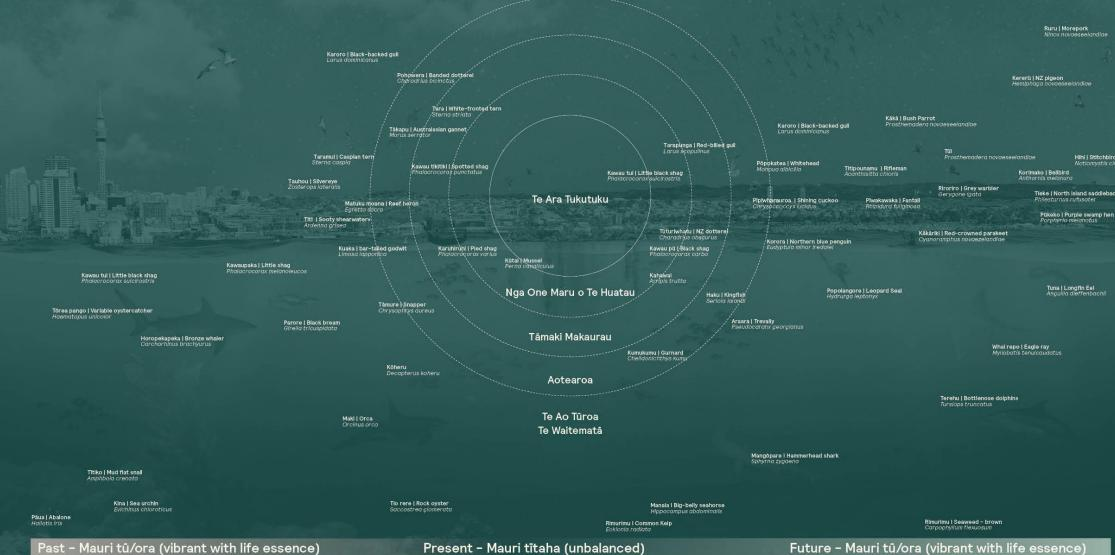
Ongoing public engagement & feedback as design evolves + onsite learning & education activities





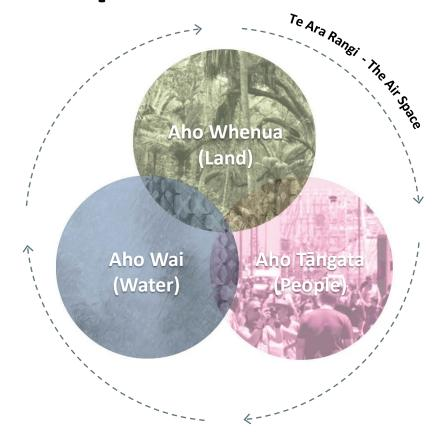
Regenerative Journey

Kāhu | NZ harrier hawk





Land + Water + People

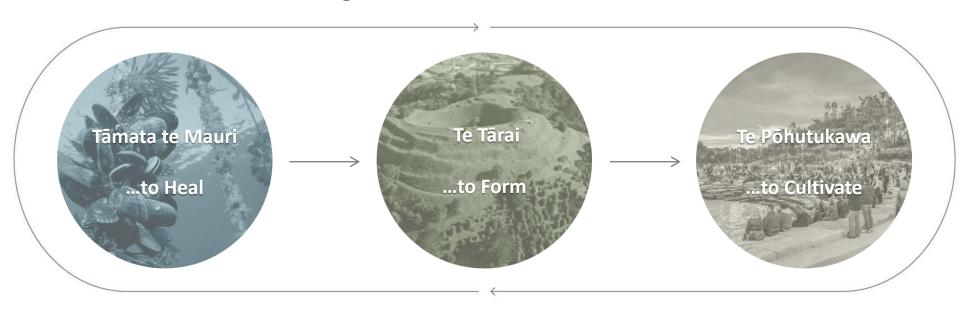


Te Ara Tukutuku is the restoration of land and water, connecting people and the interaction and flow between these, to enhance mauri.



Process

Regenerate & Enhance the Mauri





Te Ara Tukutuku - Take Mauri Take Hono















Now / Soon / Eventually







Tāmata te Mauri - Heal & transition from the industrial past.

Te Tārai - Forming of the site through initial establishment, remediation and coastal resiliency works.

Te Pōhutukawa - Cultivate coastal ecologies, activities and experiences.

Mixed-use development sites.







Te Ara Tukutuku Narrative

Te Ara Tukutuku is a waka metaphor for the binding of the land and the sea, and provides an elegant link between the domains of Tangaroa (the ocean), Tāwhirimātea (wind & atmosphere) and Papatūānuku (Mother Earth).



The vision for Te Ara Tukutuku is to create a living green open space sitting on Te Waitematā, a space to reconnect and rebind the relationship between Tangaroa (the ocean) and Papatūānuku (Mother Earth), connecting people back to the water.





Te Ara Tukutuku Plan Vision + Framework

In December 2023, the Vision for Te Ara Tukutuku was endorsed by the Waitematā Local Board and approved by the Eke Panuku Board.

Four key spatial moves:

01 – Headland

02 – Coastal Edge

03 – Urban Stitch

04 – Program + Activate

The narrative organising the spatial framework is the metaphor of a hoe, the paddle used for waka, reinforcing the connection and binding of tangata and moana to waka.



Summary of Engagement

October / November 2023

117,011

impressions (Facebook, Linkedin, Instagram) 1,400

people visited the AK Have Your Say Te Ara Tukutuku page

956

people visited the Eke Panuku Te Ara Tukutuku project webpage 345

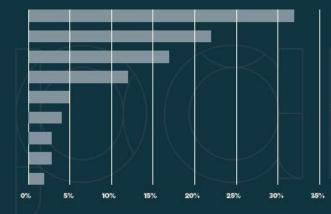
comments and 8 written submissions

103

people came to Wynyard Quarter Neighbours' Forum and open days 85%

of comments/ideas were aligned with the vision

Feedback themes



Recreational activities

Guardianship including stewardship, funding, learning

Supporting the natural environment

Built environment

Events

Access

Safety

Other

Food sustainability

Thank you for coming on this journey to connect people back to Te Waitemata.

The vision for this space is to lift, restore and enhance the mauri (life essence) of the moana (harbour), the whenua (land) and tangata (people). We've heard most people support the vision and these are things you would like to experience there.

Be involved in healing and caring for the space

Walking and cycling paths An enhanced marine environment

A diverse range of educational and research programmes Spaces for reading a book, quiet reflection, being in nature














Concept Design Phase







Refining design proposals.

Co-design continues – developing more detailed and coherent design proposals to engage further. Technical detail to inform consent material.

Engaging with stakeholders and public

Participation to help develop elements of design proposals, further engaging public on concept designs.

Later design phases 2025+

Developed and detailed design following concept design engagement – technical and detail focused.



Refining, Testing, Trialing & Engaging





Tāmata te Mauri – Whenua & Tāngata







Observation

It begins with observing coastal ngahere around Te Waitematā.

Sourcing seeds

The first seeds of the future ngahere have been sourced. Seeds from a range of native plants will be collected from up to eight locations across Te Waitematā.

Sorting and saving

The colourful, messy process of sorting seeds is an important step towards growing a future ngahere. Seeds are bagged, labeled and safely stored until time is right to germinate.



Tāmata te Mauri – Moana & Tāngata







Establishing coastal ecologies

Mātauranga knowledge, living structures, and korero combines with innovative 3-D technology to inform and test potential for enabling marine habitats.

Engaging with public on the possibilities for Te Waitematā

Building on knowledge gained through a series of trials, activations and interventions, engaging tamariki and public along the way.


Intergenerational knowledge exchange and education

Partnering with marine scientists, technical specialists and educators, including the Goat Island Marine Discovery Centre team. Hosting touch tanks and sea creatures onsite.









Existing Site Constraints

- 01 Contaminated Material
- 02 Contaminated Marine Sediment
- 03 Ground Water Leaching
- 04 Poor Condition Western Sea Wall
- 05 Poor Condition Wynyard Wharf North



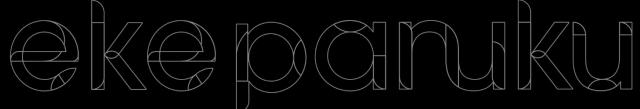


Enabling Works

- Managing stormwater and stabilising the site to provide platform for early works
- Secondary consideration to form the initial stage of main Te Ara Tukutuku Design
- Draft resource consent development underway – draft expected late May 2024
- We will continue to provide updates to Waitematā Local Board as we progress.
- Establishment with contractors late 2024







Indicative Construction Staging: Enabling works and beyond

- All of Eke Panuku's work programme is subject to LTP funding. Confirmation of funding for Eke Panuku's regeneration programme will be confirmed as part of the LTP decisions in June.
- Te Ara Tukutuku is a priority project for the City Centre Waterfront and has been prioritised in the WLB Local Board Plan.
- The pace of change on the site, will be influenced by funding, however the stages will remain the same. Heal first.

Current LTP


Subject to Future LTP funding



Stage 1 (Late 2024-2027)



Stage 2 (2028-2029)



Stage 3 (2030-2032)




2030-2032) Stage 4 (2033-2034)



Stage 5 (2035+)


Some public access to park begins











What's happening now:

- Eke Panuku, Mana Whenua Working Group and Toi Waihanga concept design draft review
- Drafting and lodging the resource consent for enabling works
- Preparing for key stakeholder engagement commencing in June 2024, including returning to Waitematā Local Board in June
- Preparing for wider public engagement commencing in September 2024






Engagement planning

- Engagement through place-based activation (e.g., guided & self- guided hikoi, hoarding wrap)
- Early engagement with AC whānau, and key stakeholders
- Engagement with tamariki, rangatahi, WQ residents and businesses
- Wider public engagement on concept designs, digitally, directly and 'in-place'.
- Education: furthering interactive place-based learning events
- What would the Waitematā Local Board like to see?







Te Ara Tukutuku Consortium



Eke Panuku Mana Whenua Partners



LandLAB
SCAPE
Mott MacDonald
DONE
Stellar Projects
Warren & Mahoney
BECA
Fresh Concept
Caleb Clarke
Charmaine Bailie
Jarrod Walker



Ngā mihi





Low Emission Ferry Programme


Downtown Ferry Terminal Landside Infrastructure Project





Agenda

- 1. Programme overview
- 2. Landside project update
- 3. Charger building design
- 4. Consent and delivery
- 5. Cable route / power supply
- 6. Timeline






Enabling the future

Our big four challenges


- 1. Auckland's ferry fleet requires replacement.
- 2. Many designs, sizes, speed, and passenger capacity:
 - Inconsistent customer experience
 - Maintenance and operator complexity
 - Wharf complexity.
- 3. Disproportionate environmental impact:
 - Ferries carry 6% of public transport passengers, generate 20% of public transport greenhouse gas emissions.
- 4. Ferry and wharf ownership sits with multiple parties.




Enabling the future

Future Ferry Strategy

- Staged replacement of ferries over a ~10-year timeframe.
- A shift away from diesel power to low emission technologies.
- Standardised, interoperable designs (incl megawatt level charging).
- Transition of vessels and wharf infrastructure to AT ownership.







Downtown Landside Infrastructure project

Importance of Downtown:


- Regional hub of Auckland's ferry network all public transport services travel to or from Downtown
- Most important location for charging infrastructure to enable modern ferry designs



Downtown charging location




- Our preferred location for a charger building was north of the Downtown Ferry Terminal.
- Following review by the Eke Panuku Technical Advisory Group (TAG) in October 2023, this location has been determined as unsuitable:
 - Protection of the east-west viewshaft.
 - Prominent pedestrian area.
 - Sightlines to berths 4 and 5.
 - 'Front-of-house' location.
- We assessed other wharf locations and are proceeding with consenting for the southern end of the 'northern paddock'.
- This approach is supported by the Queens Wharf Governance Group and TAG.



Considerations


- Alignment with City Centre Masterplan.
- Operational use by Port of Auckland and Tātaki Auckland Unlimited.
- Aligning with future Port planning.
- Electric ferry delivery timelines.
- Consenting / minimising effects.
- Wharf structural condition.
- Minimising construction disruption.
- Public access now and future.
- Urban design and amenity outcomes.



LEGEND

Steps

Queens Wharf Strategic context



The City Centre Masterplan envisages the following outcomes:

- Removal of The Cloud.
- Further stages of ferry terminal development.
- Further stages of downtown public space development.
- A permanent cruise ship terminal on Captain Cook Wharf.
- Staged public space improvements to Queens Wharf.
- Return of Shed 11 to the south of Shed 10.
- Potential for a papa k\u00f6kiri facility.
- Further stages of Quay Street's waterfront boulevard, east of Commerce Street.
- Creation of Admiralty Basin public space.

Charger building layout options considered







Option 1.a

Option 2.a

Option 3.a







Option 1.

Option 2.b

Charger building concept – staged delivery





Stage 1




Stage 2



Stage 3 Stage 4

Charger building space requirements



Charger building concept – all stages



Charger building concept – all stages



Charger building concept – all stages







Indicative delivery approach

Modular design:

- Enables off-site equipment install and testing. Less work on wharf, less disruption.
- Simpler to construct and remove/upgrade in future.


Project staging/consenting strategy – two stage:

- Interim consent for Stage 1 (Piers 4, 5 and 2), lodgement late June 2024.
 - Focus on enabling charging by late 2025
 - Publicly notified
 - Consented for 5 years
- Permanent consent for all stages (35 years), lodgement TBC (targeting late 2024).




Interim - Consent Package 1

Permanent - Consent Package 2




Indicative cable routing under wharf - all stages



Vector power supply options to Queens Wharf


Option A

Supply from Quay St substation only




Option B (preferred)

Supply from Quay St and Hobson St zone substations



Awaiting feedback from Vector on exact route and feasibility of each option.


Looking forward







Te Komititanga Place Pilot





Recap

- We are developing a Place Plan for Te Komititanga.
- The intention of the plan is to help realise the potential of the space for Auckland for future community and economic benefit.
- A ten month Place Pilot is underway which is trialling and testing activities and developing recommendations to inform the Place Plan.














What we learnt



Place Management

Ngā mihi

Wynyard Crossing Bridge Update

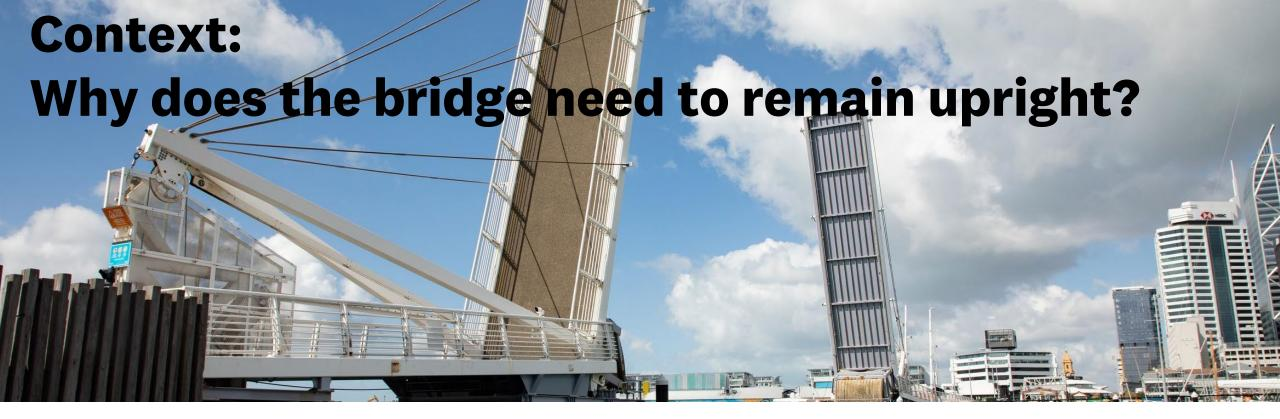
May 2024





Background

- Bridge installed in 2011 for the Rugby World Cup as a temporary bridge.
- Recent technical faults require work to repair.
- Steel anti-rust work has been brought forward.
- This maintenance work will lengthen the lifespan of this bridge and address health and safety issues.



Resource consent requirements:

The bridge must remain upright during maintenance to comply with its resource consent, allowing free access to marine traffic.

Maintenance works:

A large part of the work will require the bridge to be scaffolded, sand blasted, and coated with anti-rust coating, therefore, it would be impossible to make the bridge accessible to pedestrians through that process. Lowering the arms to leave the bridge open for public use when it has known technical issues also poses an unacceptable health and safety risk.

What are we doing to mitigate the disruption?

We are working on tightening the time frame for the maintenance programme so that it can be completed as quickly as possible.



We are investigating options for alternative access over the water

Temporary Ferry Service Trial in May.

Report into a range of alternatives released on May 1st.

We remain open to assessing any other viable options.



Increased promotion of the Wynyard Quarter and encouraging alternative transport options.

- Extensive communications campaign underway, including signage and social media.
- Winter marketing campaign being developed.
- Direct collaboration with effected businesses is ongoing.
- A series of short docu-videos are currently in production.
- Re-designing the Wynyard Quarter website to enable increased promotion of effected establishments and businesses.
- Free City Link Bus pass voucher offered to cruise ship visitors throughout April, with excellent uptake reported.







Questions?





Memorandum 15 April 2024

To: Waitematā Local Board

Subject: Update on Public Art projects in the city centre

From: Hayley Wolters, Manager Public Art

Contact information: hayley.wolters@aucklandcouncil.govt.nz

Purpose

 To update the Waitematā Local Board on the status of Auckland Council Public Art projects intended for installation in the city centre. Four of these artworks are funded by the city centre targeted rate budget allocation and one is funded by the Public Art Regional capital expenditure budget.

Summary

- 2. Four works are in development for sites around the city centre and are funded by the city centre targeted rate allocated budget.
- 3. The artworks are all at different stages and have been developed in consultation with mana whenua.
- 4. The sites for these artworks are Jean Batten Place, Victoria Street as part of Te Hā Noa, and Aotea Square.
- 5. *Waimahara*, the Myers Park underpass project, is funded by the Regional Public Art capital expenditure fund and will launch in June 2024.

Context

- 6. The Public Art team is utilising city centre targeted rate (CCTR) funding to progress four projects to be sited within the city centre. The total CCTR contribution is \$3,000,000 over the 2022/2023 to 2024/2025 financial years.
- 7. One of these projects will be located at the entrance/exit to the CRL's Te Waihorotiu station on Wellesley St West. Delivery is timed to coincide with this opening.
- 8. The other three artworks are on track to be delivered in the final two quarters of the 2024/2025 financial year.

Discussion

- 9. Ngāti Whātua Ōrākei artist Katz Maihi was commissioned to create an artwork for the Te Hā Noa linear path. The site on Victoria Street is near the entrance to Te Waihorotiu Station.
- 10. Maihi has designed a female figure wearing a korowai and giving a welcoming karanga to pedestrians arriving on to Victoria Street via the ramp from Te Waihorotiu Station. The artwork is currently called *Wāhine* and is in developed design phase.
- 11. The second artwork destined for Te Hā Noa is by Ngāti Paoa artists Chris Bailey and Sally Smith. The working title is *Horotiu* which refers to the taniwha of te Wai Horotiu Stream.
- 12. The sculpture is a 7m tuna kuwharuwharu (long-finned eel) and is currently in detailed design phase. Construction will commence in quarter four of financial year 2023/2024 and delivery will be in quarter three of financial year 2024/2025.



- 13. The artwork for Jean Batten Place is in preliminary design phase. The comissioned studio is currently working closely with Ngāti Whātua Ōrākei and Auckland Transport to develop the concept.
- 14. The final work of the four will also be by Katz Maihi and located in Aotea Square. This artwork is in early planning stages. Site analysis is underway to ensure that this new taonga will work well with the existing Waharoa by Selwyn Muru. The Waharoa sits at the edge of Aotea Square on the Queen Street side.
- 15. Developed and detailed design for the new work will be completed in December 2024. Delivery is on track for June 2025.
- 16. The artworks are aligned with the following objectives for public art as dictated by the The City Centre Public Art Plan within the Public Art Policy:
 - Deliver high profile, signature public artworks
 - Align with the City Centre Masterplan's focus of "less is more...doing a few things well"
 - Reinforce or activate a specific aspect of a specific precinct's character
 - Activate relationships and connections. This references relationships between people, the cultural landscape, the built environment and multi-modal (and increasingly social) transport passages across the city centre.
- 17. Key ideas projects must include:
 - Living / social the idea of an active, thriving, healthy and people-centric city centre
 environment, emphasising the increasing number of residents, workers, students,
 visitors and the wide range of human activities in the area
 - Future-focused / a historical cultural landscape this idea expresses the increasingly diverse social, cultural and commercial city Auckland is, within and in relationship to a historical cultural landscape. It asserts the significance of earlier populations and their interactions with natural and built environments.
- 18. The Myers Park underpass artwork, called *Waimahara*, was partially installed and launched late 2023. The final installation and celebration will occur as part of Matariki festivities in June 2024. This artwork is part of the Development Programme Office's upgrade of the northern end of Myers Park.

Next steps

19. Progression of all projects will continue until delivery. Concept designs will be presented to the local board when they are further developed.