## North Winter Sports Fields Maps

Updated 1 December 2023



#### **Table of Contents**

- 1. Albany Domain
- 2. Ashley Reserve
- 3. Barry's Point Reserve
- 4. Bay City Park
- 5. Bayswater Park
- 6. Becroft Park
- 7. Birkenhead War Memorial Park
- 8. Bourne Dean Recreation Reserve
- 9. Caribbean Reserve
- 10. Collins Park
- 11. Constellation Reserve
- 12. Dacre Park
- 13. Deep Creek Reserve
- 14. Devonport Domain
- 15. Edith Hopper Park
- 16. Fort Takapuna
- 17. Freyberg Park
- 18. Goodall Reserve
- 19. Greenhithe War Memorial Park
- 20. Greenslade Reserve
- 21. Greville Reserve
- 22. Gulf Harbour Recreation Reserve
- 23. Hato Petera College
- 24. Hobsonville War Memorial Park
- 25. Huapai Recreation Reserve
- 26. Kaipatiki Park
- 27. Little Shoal Bay (Dudding Park)
- 28. Mairangi Bay Park
- 29. McFetridge Park
- 30. Metro Park East
- 31. North Harbour Stadium
- 32. Onepoto Domain
- 33. Onewa Domain
- 34. Port Albert Recreation Reserve
- 35. Puhoi Pioneers Memorial Park
- 36. Rautawhiri Park
- 37. Red Beach Park
- 38. Riverhead War Memorial Park
- 39. Rosedale Park
- 40. Shepherds Park
- 41. Shoesmith Domain Recreation Reserve
- 42. Silverdale War Memorial Park
- 43. Sinclair Park
- 44. Stafford Park
- 45. Stanley Bay Park
- 46. Stanmore Bay Park

46. Sunnynook Park

47. Taharoto Park

48. Te Hana Reserve

49. Vauxhall Reserve

50. Victor Eaves Park

51. Wainoni Park North

52. Warkworth Showgrounds

53. Wellsford Centennial Park

54. Whangateau Domain Recreation Reserve

55. Windsor Park



## Albany Domain

#### Parks and Community Facilities - Sports Park Booking Plan







## **Ashley Reserve**

#### Parks and Community Facilities - Sports Park Booking Plan







#### Parks and Community Facilities - Sports Park Booking Plan



DISCLAIMER: This map/plan is illustrative only and all information should be independently verified on site before taking any action. Copyright Auckland Council. Land Parcel Boundary information from LINZ (Crown Copyright Reserved). Whilst due care has been taken, Auckland Council gives no warranty as to the accuracy and plan completeness of any information on this map/plan and accepts no liability for any error, omission or use of the information. Height datum: Auckland 1946.

## **Barrys Point Reserve**

0 10 20 30





## **Bay City Park**

#### Parks and Community Facilities - Sports Park Booking Plan







## **Bayswater Park**

#### Parks and Community Facilities - Sports Park Booking Plan








## **Becroft Park Reserve**

#### Parks and Community Facilities - Sports Park Booking Plan







## **Birkenhead War Memorial Park**

#### Parks and Community Facilities - Sports Park Booking Plan

0 10 20 30





## **Bourne Dean Recreation Reserve**

#### Parks and Community Facilities - Sports Park Booking Plan



Date Updated: 29/11/2023





## **Caribbean Reserve**

#### Parks and Community Facilities - Sports Park Booking Plan



Date Updated: 30/11/2023





## **Collins Park**

#### Parks and Community Facilities - Sports Park Booking Plan



Date Updated: 11/12/2023





## **Constellation Reserve**

#### Parks and Community Facilities - Sports Park Booking Plan







## **Dacre Park**

#### Parks and Community Facilities - Sports Park Booking Plan

) 10 20 30





## Deep Creek Reserve

#### Parks and Community Facilities - Sports Park Booking Plan







## **Devonport Domain**

#### Parks and Community Facilities - Sports Park Booking Plan







## Edith Hopper Park

#### Parks and Community Facilities - Sports Park Booking Plan







## Fort Takapuna

#### Parks and Community Facilities - Sports Park Booking Plan



Date Updated: 30/11/2023



#### Parks and Community Facilities - Sports Park Booking Plan



DISCLAIMER: This map/plan is illustrative only and all information should be independently verified on site before taking any action. Copyright Auckland Council. Land Parcel Boundary information from LINZ (Crown Copyright Reserved). Whilst due care has been taken, Auckland Council gives no warranty as to the accuracy and plan completeness of any information on this map/plan and accepts no liability for any error, omission or use of the information. Height datum: Auckland 1946.

## Freyberg Park

**E** 







## **Goodall Reserve**

#### Parks and Community Facilities - Sports Park Booking Plan


0 10 20 30





## Greenhithe War Memorial Park

#### Parks and Community Facilities - Sports Park Booking Plan







## **Greenslade Reserve**

#### Parks and Community Facilities - Sports Park Booking Plan



Date Updated: 30/11/2023





## **Greville Reserve**

#### Parks and Community Facilities - Sports Park Booking Plan

0 10 20 30





## **Gulf Harbour Recreation Reserve**

#### Parks and Community Facilities - Sports Park Booking Plan







## Hato Petera College

#### Parks and Community Facilities - Sports Park Booking Plan







## Hobsonville War Memorial

#### Parks and Community Facilities - Sports Park Booking Plan





#### Parks and Community Facilities - Sports Park Booking Plan



DISCLAIMER: This map/plan is illustrative only and all information should be independently verified on site before taking any action. Copyright Auckland Council. Land Parcel Boundary information from LINZ (Crown Copyright Reserved). Whilst due care has been taken, Auckland Council gives no warranty as to the accuracy and plan completeness of any information on this map/plan and accepts no liability for any error, omission or use of the information. Height datum: Auckland 1946.

## Huapai Recreation Reserve

0 10 20 30





## Kaipatiki Park

#### Parks and Community Facilities - Sports Park Booking Plan



Date Updated: 30/11/2023





# Little Shoal Bay - Dudding Park Sportsfield

#### Parks and Community Facilities - Sports Park Booking Plan





#### Parks and Community Facilities - Sports Park Booking Plan



DISCLAIMER: This map/plan is illustrative only and all information should be independently verified on site before taking any action. Copyright Auckland Council. Land Parcel Boundary information from LINZ (Crown Copyright Reserved). Whilst due care has been taken, Auckland Council gives no warranty as to the accuracy and plan completeness of any information on this map/plan and accepts no liability for any error, omission or use of the information. Height datum: Auckland 1946.

## Mairangi Bay Park







## McFetridge Park

#### Parks and Community Facilities - Sports Park Booking Plan





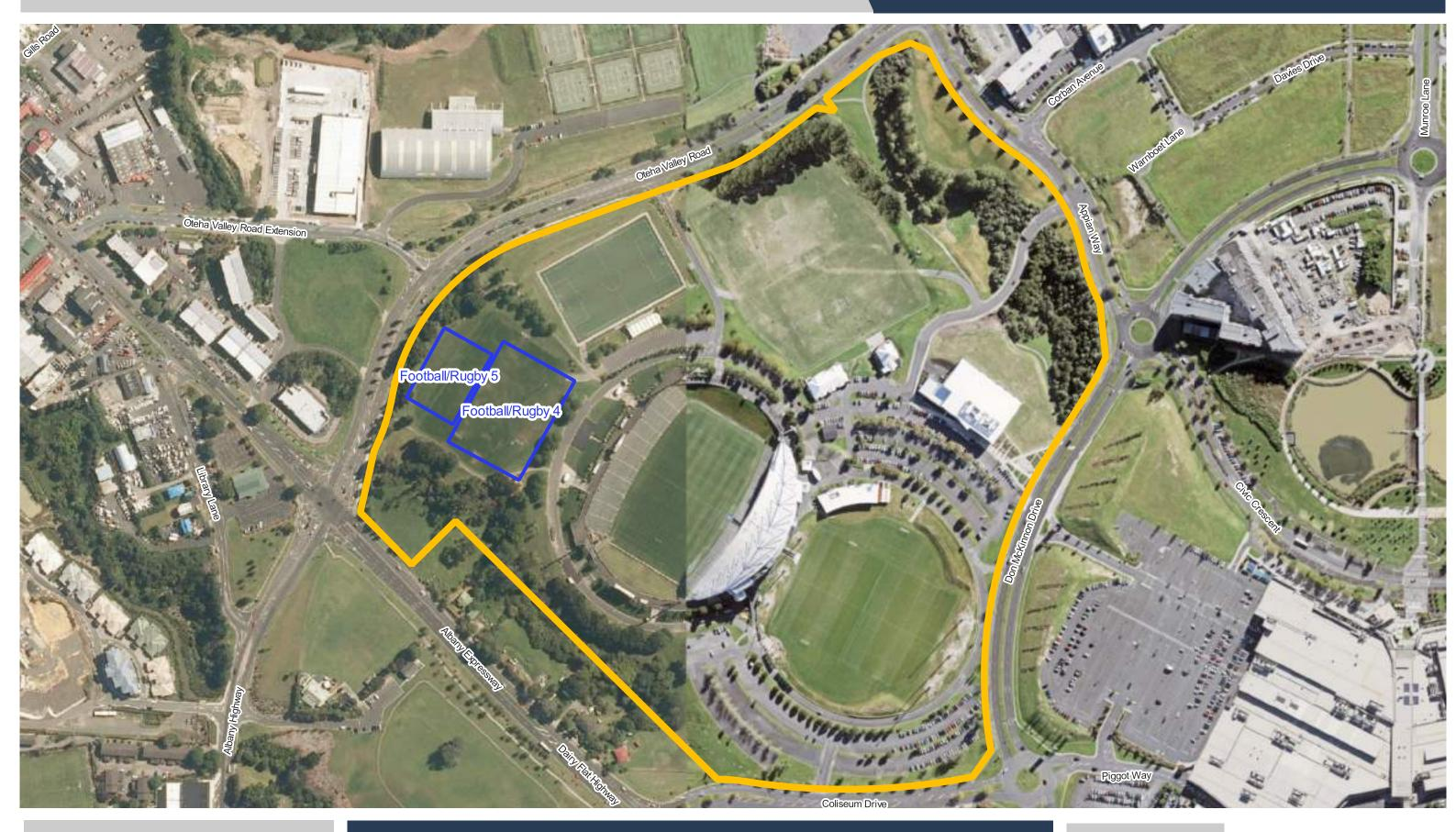


## Metro Park - East

#### Parks and Community Facilities - Sports Park Booking Plan

0 10 20 30





## North Harbour Stadium

#### Parks and Community Facilities - Sports Park Booking Plan

0 10 20 30

Date Updated: 30/11/2023





## **Onepoto Domain**

#### Parks and Community Facilities - Sports Park Booking Plan

0 10 20 30





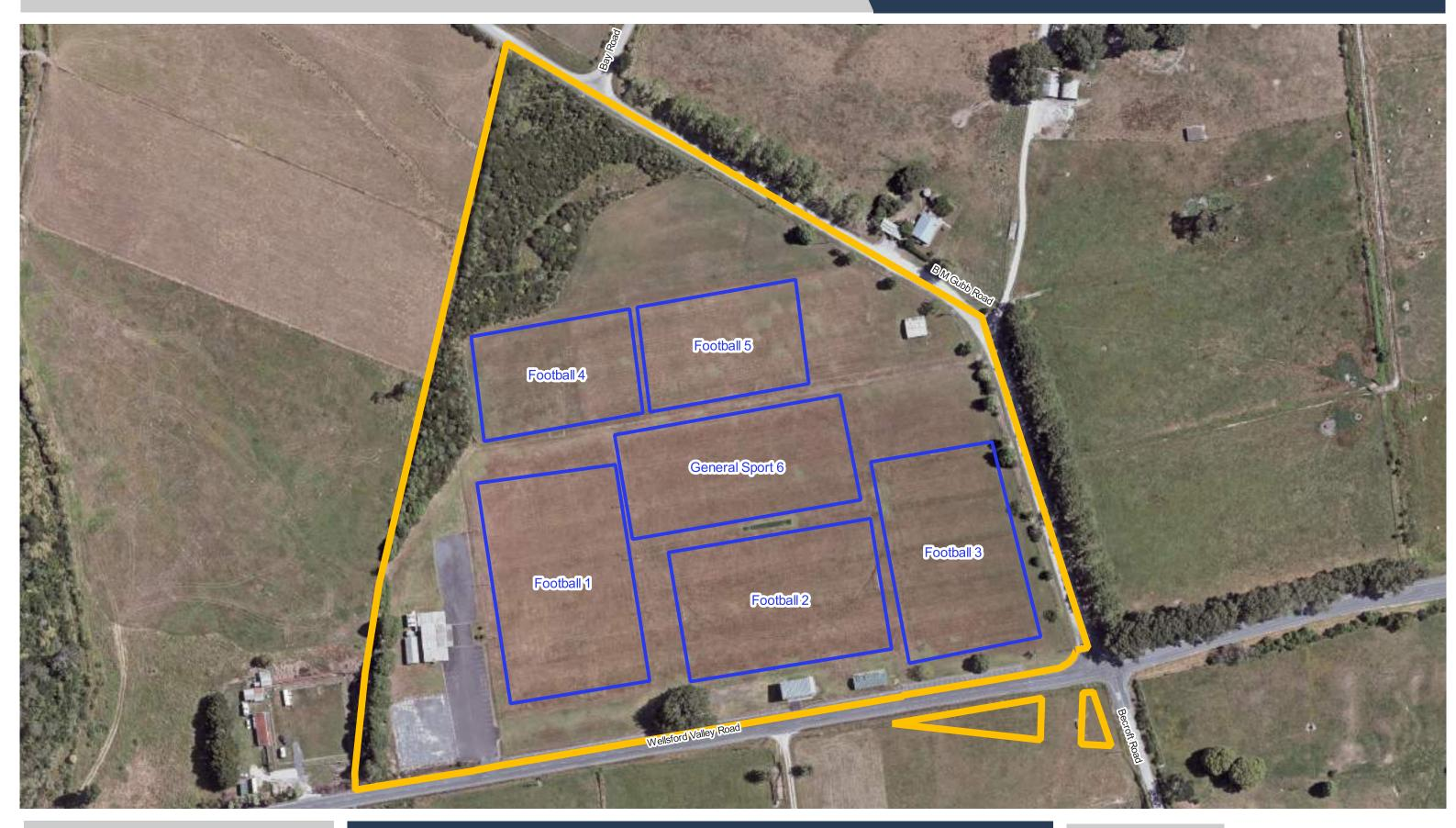
#### **Onewa Domain**



#### Parks and Community Facilities - Sports Park Booking Plan

0 10 20 30





## **Port Albert Recreation Reserve**

### Parks and Community Facilities - Sports Park Booking Plan







# **Puhoi Pioneers Memorial Park Domain**

#### Parks and Community Facilities - Sports Park Booking Plan







## Rautawhiri Park

#### Parks and Community Facilities - Sports Park Booking Plan





#### Parks and Community Facilities - Sports Park Booking Plan



DISCLAIMER: This map/plan is illustrative only and all information should be independently verified on site before taking any action. Copyright Auckland Council. Land Parcel Boundary information from LINZ (Crown Copyright Reserved). Whilst due care has been taken, Auckland Council gives no warranty as to the accuracy and plan completeness of any information on this map/plan and accepts no liability for any error, omission or use of the information. Height datum: Auckland 1946.

## **Red Beach Park**

0 -2







## **Riverhead War Memorial Park**

### Parks and Community Facilities - Sports Park Booking Plan





### Parks and Community Facilities - Sports Park Booking Plan



DISCLAIMER: This map/plan is illustrative only and all information should be independently verified on site before taking any action. Copyright Auckland Council. Land Parcel Boundary information from LINZ (Crown Copyright Reserved). Whilst due care has been taken, Auckland Council gives no warranty as to the accuracy and plan completeness of any information on this map/plan and accepts no liability for any error, omission or use of the information. Height datum: Auckland 1946.

## **Rosedale Park**

0 102030

Date Updated: 30/11/2023





# Shepherds Park



#### Parks and Community Facilities - Sports Park Booking Plan

0 10 20 30



#### Parks and Community Facilities - Sports Park Booking Plan



DISCLAIMER: This map/plan is illustrative only and all information should be independently verified on site before taking any action. Copyright Auckland Council. Land Parcel Boundary information from LINZ (Crown Copyright Reserved). Whilst due care has been taken, Auckland Council gives no warranty as to the accuracy and plan completeness of any information on this map/plan and accepts no liability for any error, omission or use of the information. Height datum: Auckland 1946.

## Shoesmith Domain Recreation Reserve

° -2







# Silverdale War Memorial Park

### Parks and Community Facilities - Sports Park Booking Plan

) 10 20 30





# Sinclair Park

### Parks and Community Facilities - Sports Park Booking Plan







## **Stafford Park**

#### Parks and Community Facilities - Sports Park Booking Plan







# **Stanley Bay Park**

### Parks and Community Facilities - Sports Park Booking Plan







# Stanmore Bay Park

**Date Updated:** 20/06/2023

#### Parks and Community Facilities - Sports Park Booking Plan

0 102030





# Sunnynook Park

#### Parks and Community Facilities - Sports Park Booking Plan

0 10 20 30

Date Updated: 11/12/2023





## Taharoto Park

### Parks and Community Facilities - Sports Park Booking Plan







# Te Hana Reserve

#### Parks and Community Facilities - Sports Park Booking Plan







# Vauxhall Sportsfields

### Parks and Community Facilities - Sports Park Booking Plan





### Parks and Community Facilities - Sports Park Booking Plan



DISCLAIMER: This map/plan is illustrative only and all information should be independently verified on site before taking any action. Copyright Auckland Council. Land Parcel Boundary information from LINZ (Crown Copyright Reserved). Whilst due care has been taken, Auckland Council gives no warranty as to the accuracy and plan completeness of any information on this map/plan and accepts no liability for any error, omission or use of the information. Height datum: Auckland 1946.

## **Victor Eaves Park**

2

0 10 20 30





# Wainoni Park North

#### Parks and Community Facilities - Sports Park Booking Plan

0 10 20 30





# Warkworth Showgrounds


### Parks and Community Facilities - Sports Park Booking Plan

0 10 20 30





## Wellsford Centennial Park



### Parks and Community Facilities - Sports Park Booking Plan

0 10 20 30





Whangateau Domain Recreation Reserve

#### Parks and Community Facilities - Sports Park Booking Plan







## Windsor Park

### Parks and Community Facilities - Sports Park Booking Plan



