Appendix B: Locations and conditions of use for the display of election signs on council-controlled public places

A <u>person</u> may display an election sign on a <u>council-controlled public place</u> identified in the table and maps below if –

- 1) the sign is displayed within the nine-week period before polling day (except for local government election signs on parks within the Ōrākei Local Board area which may only be displayed for a period of four weeks before polling day);
- 2) the sign complies at all times with any place-specific conditions specified in the map for that place; and
- 3) the sign complies with any applicable conditions in clause 17 of the Bylaw.

Key: Sites on roads

Sites on parks or on both roads and parks

Local Board	on parks or on both roads and parks Street name	Map	Location type	V Shape signs allowed?
Albert-Eden	Bond Street	C-AE1	Park	No
	Campbell Road / Wheturangi Road junction	C-AE2	Road	No
	Carrington Road	C-AE3	Road	No
	Dominion Road / Balmoral Road	C-AE4A	Park	No
	Gillies Avenue	C-AE20	Park	No
	Great North Road (1 of 2)	C-AE5A	Park	No
	Great North Road (2 of 2)	C-AE6	Park	Yes
	Green Lane West	C-AE7	Road	No
	Ian McKinnon Drive / Devon Street junction	C-AE8	Park	No
	Malvern Road	C-AE9	Both	No
	Manukau Road	C-AE10	Road	No
	Morningside Road	C-AE11B	Park	No
	New North Road	C-AE13	Park	No
	New North Road / St Lukes Road junction	C-AE14	Road	No
	Owairaka Avenue	C-AE16	Park	No
	Sandringham Road	C-AE17	Park	No
	Sandringham Road / Balmoral Road junction	C-AE18	Road	No
	Western Springs Road	C-AE19	Both	No
Devonport -	Esmonde Road	N-DT1	Road	No
Takapuna	Seabreeze Road / Lake Road junction	N-DT2	Road	No
	Sunset Road	N-DT3	Road	No
Franklin	Awhitu Road	S-F1	Road	No
	Beach Road	S-F2	Road	Yes
	Buckland Road	S-F3A	Road	No
	Clarks Beach Road	S-F7A	Road	No
	Clevedon-Kawakawa Road (1 of 2)	S-F8	Road	Yes
	Clevedon-Kawakawa Road (2 of 2)	S-F9	Road	No
	Clevedon-Takanini Road / Papakura-Clevedon Road junction	S-F10	Road	No

Local Board	Street name	Мар	Location type	V Shape signs allowed?
	Collingwood Road / Kitchener Road junction	S-F11	Road	Yes
	Constable Road	S-F16A	Park	No
	East Street	S-F12	Road	No
	Glenbrook Beach Road	S-F13	Road	Yes
	Great South Road / Mill Road junction	S-F14	Road	Yes
	Hamlin Road	S-F33A	Road	No
	King Street	S-F32	Both	No
	Linwood Road / Dyke Road junction	S-F17	Road	No
	Manukau Road	S-F18	Road	No
	McKenzie Road / Village Fields Road junction	S-F19	Road	No
	Paerata Road	S-F20A	Road	Yes
	Paparimu Road	S-F21	Road	No
	Patumahoe Road	S-F6	Road	No
	Pukekohe East Road	S-F22	Road	No
	Queen Street (1 of 2)	S-F23	Road	No
	Queen Street (2 of 2)	S-F24	Road	Yes
	Sandstone Road	S-F25	Both	Yes
	Stevenson Road / Clarks Beach Road junction	S-F26	Road	No
	Titi Road	S-F27	Road	Yes
	Wades Road / Whitford Road junction	S-F28	Road	No
	Waihoehoe Road	S-F29	Road	No
	West Street	S-F30	Road	No
	Whitford-Maraetai Road	S-F31	Road	No
Great Barrier (Aotea)	Hector Sanderson Road	C-BG1	Park	No
Henderson-	Awaroa Road (1 of 2)	W-HM1	Both	No
Massey	Awaroa Road (2 of 2)	W-HM2	Both	No
	Border Road	W-HM3	Road	No
	Central Park Drive (1 of 2)	W-HM4	Both	No
	Central Park Drive (2 of 2)	W-HM5	Road	No
	Corban Avenue	W-HM6	Road	Yes
	Don Buck Road	W-HM8	Road	No
	Don Buck Road / Glen Road / Woodside junction	W-HM9	Both	No
	Glen Road (1 of 2)	W-HM12	Both	No
	Glen Road (2 of 2)	W-HM13	Road	No
	Glendene Avenue	W-HM14	Both	No
	Great North Road (1 of 2)	W-HM16	Road	No
	Great North Road (2 of 2)	W-HM61	Both	No
	Gunner Drive	W-HM18	Road	No
	Harvest Drive	W-HM19	Both	No
	Henderson Valley Road (1 of 2)	W-HM20	Park	No
	Henderson Valley Road (2 of 2)	W-HM21	Park	No

Local Board	Street name	Мар	Location type	V Shape signs allowed?
	Hillwell Drive	W-HM22	Park	No
	Hobsonville Road	W-HM23	Road	No
	Keegan Drive	W-HM24	Road	No
	Lincoln Road	W-HM25	Road	No
	Luckens Road / Moire Road junction	W-HM26	Road	No
	Matipo Road	W-HM27	Road	No
	Metcalf Road / Munroe Road junction	W-HM29	Road	Yes
	Millbrook Road (1 of 2)	W-HM30	Road	No
	Millbrook Road (2 of 2)	W-HM62	Road	No
	Millbrook Road / Awaroa Road junction	W-HM63	Road	No
	Moire Road (1 of 2)	W-HM32	Road	No
	Moire Road (2 of 2)	W-HM64	Road	No
	Neil Avenue	W-HM65	Road	No
	Oreil Avenue	W-HM34	Road	No
	Pooks Road	W-HM35	Both	No
	Railside Avenue	W-HM36	Road	No
	San Bernadino Drive	W-HM38	Both	No
	Seymour Road / Rangeview Road junction	W-HM39	Park	No
	Spargo Road	W-HM40	Park	No
	Summerland Drive (1 of 2)	W-HM41	Both	No
	Summerland Drive (2 of 2)	W-HM42	Both	No
	Swanson Road	W-HM72	Road	No
	Taikata Road	W-HM68	Both	No
	Te Atatu Road (1 of 3)	W-HM44	Road	No
	Te Atatu Road (2 of 3)	W-HM46	Park	No
	Te Atatu Road (3 of 3)	W-HM69	Park	No
	Te Atatu Road / Gloria Avenue junction	W-HM47	Road	No
	Triangle Road	W-HM49	Road	No
	Universal Drive	W-HM71	Both	No
	Universal Drive / Rathgar Road junction	W-HM50	Both	No
	Vitasovich Avenue	W-HM51	Park	No
	Vitasovich Avenue / View Road junction	W-HM52	Park	No
	Waimanu Bay Drive	W-HM53	Both	No
	Waitemata Drive	W-HM54	Both	No
	West Harbour Drive	W-HM55	Both	No
	Westgate Drive (1 of 2)	W-HM56	Park	No
	Westgate Drive (2 of 2)	W-HM57	Road	No
	Zita Maria Avenue	W-HM58	Road	No
Hibiscus and	Beach Road	N-HB1	Road	No
Bays	East Coast Road (1 of 2)	N-HB3	Road	Yes
	East Coast Road (2 of 2)	N-HB4	Road	Yes
	Hibiscus Coast Highway (1 of 2)	N-HB6	Road	Yes

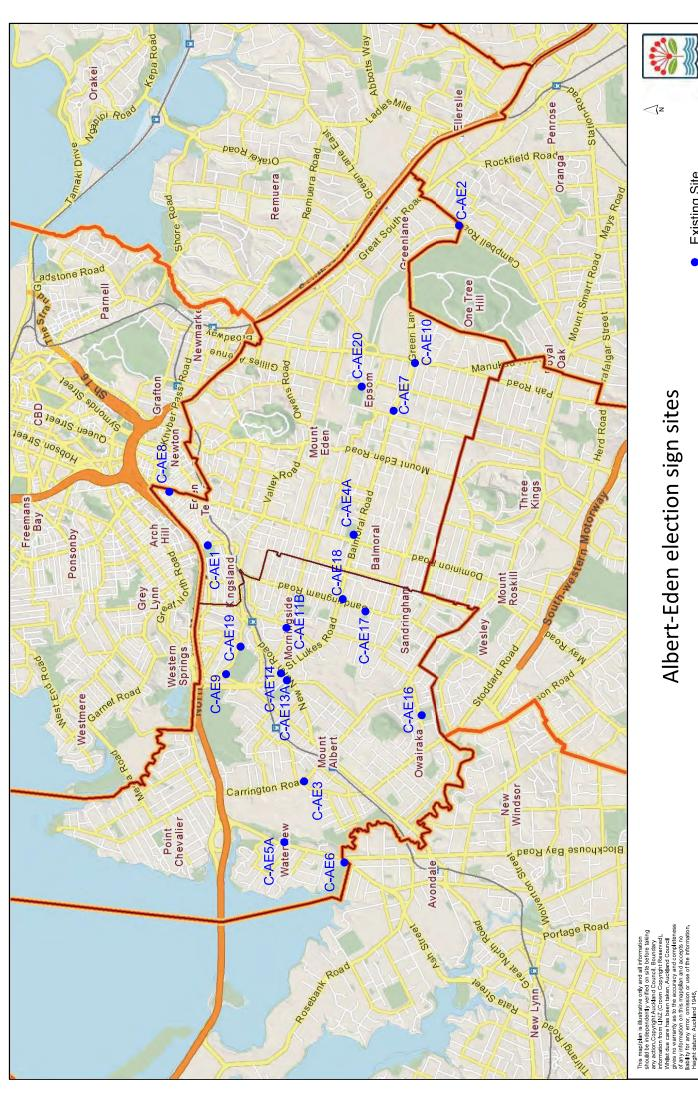
Local Board	Street name	Мар	Location type	V Shape signs allowed?
	Hibiscus Coast Highway (2 of 2)	N-HB7	Road	Yes
	Whangaparaoa Road (1 of 2)	N-HB8	Road	No
	Whangaparaoa Road (2 of 2)	N-HB9	Road	Yes
Howick	Buckland Beach Road / Gills Road junction	S-H1	Road	Yes
	Cascades Road	S-H2	Road	Yes
	Harris Road	S-H3	Road	Yes
	Somerville Road	S-H5	Road	No
Kaipātiki	Akoranga Drive	N-K1	Road	No
	Archers Road (1 of 2)	N-K2	Park	No
	Archers Road (2 of 2)	N-K3	Both	Yes
	Diana Drive	N-K4	Both	No
	Eskdale Road (1 of 2)	N-K5	Road	No
	Eskdale Road (2 of 2)	N-K6	Road	No
	Glenfield Road (1 of 2)	N-K7	Park	No
	Glenfield Road (2 of 2)	N-K8	Road	Yes
	Kaipatiki Road (1 of 2)	N-K11	Road	No
	Kaipatiki Road (2 of 2)	N-K12	Road	No
	Lake Road	N-K13	Road	Yes
	Leigh Terrace	N-K15	Road	No
	Morriggia Place	N-K16	Road	No
	Ocean View Road	N-K17	Road	No
	Rangatira Road / Tramway Road junction	N-K18	Road	No
	Sunnybrae Road	N-K19	Park	No
	Sunset Road / Target Road junction	N-K20	Road	No
	Waipa Street	N-K21	Road	No
Māngere-	Coronation Road	S-MO1	Park	Yes
Ōtāhuhu	Favona Road	S-MO2	Park	No
	Massey Road	S-MO3A	Road	No
Manurewa	Etherton Drive	S-M1	Road	No
	Great South Road	S-M3	Road	No
	Selwyn Road	S-M6	Road	No
	Weymouth Road	S-M7	Road	Yes
Maungakiekie-	Almond Place / Panorama Road junction	C-MT1	Park	Yes
Tāmaki	Apirana Avenue / Merton Road / Line Road / Pt			
	England Road junction	C-MT2	Road	Yes
	Beachcroft Avenue / Normans Hill Road junction	C-MT3	Park	No
	Captain Springs Road	C-MT4A	Park	No
	Great South Road	C-MT5	Road	No
	Hillside Road	C-MT6	Park	Yes
	Line Road / Farringdon Road junction	C-MT8	Park	No
	Mount Wellington Highway	C-MT9	Road	No
	Neilson Street	C-MT10	Park	No

Local Board	Street name	Мар	Location type	V Shape signs allowed?
	St Heliers Bay Road	C-MT7A	Park	No
	Tripoli Road	C-MT13	Park	No
	West Tamaki Road	C-MT14	Park	No
Ōrākei	Abbotts Way / Koraha Street junction	C-01	Park	No
Note: 4-week	Baddeley Avenue	C-O2	Road	No
limit on sites in	Kepa Road (adjacent to Nehu Reserve)	C-O4	Park	Yes
parks for local elections.	Ngahue Drive	C-O5	Road	No
ordenerie.	Reihana Street	C-06	Road	No
	Reihana Street / Tautari junction	C-07	Road	No
	Riddell Road	C-08	Park	No
	Shore Road	C-09	Park	Yes
	Upland Road / Ōrākei Road	C-011	Park	No
Ōtara-	Grange Road / Great South Road junction	S-OP2A	Road	No
Papatoetoe	Hollyford Drive	S-OP3	Road	Yes
	Portage Road	S-OP4	Road	No
	Puhinui Road	S-OP5	Road	Yes
	Reagan Road	S-OP6	Road	Yes
Papakura	Airfield Road / Porchester Road junction	S-P21	Road	No
·	Alfriston Road	S-P1	Road	Yes
	Elliot Street	S-P2	Park	Yes
	Great South Road (1 of 6)	S-P3	Both	No
	Great South Road (2 of 6)	S-P4	Road	No
	Great South Road (3 of 6)	S-P5	Both	No
	Great South Road (4 of 6)	S-P6	Park	No
	Great South Road (5 of 6)	S-P7	Road	No
	Great South Road (6 of 6)	S-P8	Road	No
	Hingaia Road	S-P10A	Park	Yes
	Hingaia Road / Oakland Road junction	S-P11	Road	No
	Marne Road	S-P13	Road	No
	Mill Road / Walters Road / Cosgrove Road	S-P14	Road	No
	Onslow Road	S-P15	Road	No
	Porchester Road	S-P16	Road	No
	Settlement Road	S-P17	Park	No
	Settlement Road / Dominion Road junction	S-P18	Both	No
	Short Street	S-P19	Road	No
	Walter Strevens Drive / Emory Drive junction	S-P20	Road	No
Puketāpapa	Duke Street / Rewa Road / Mount Eden Road junction	C-PU1A	Road	No
	Griffen Park Road	C-PU2	Park	Yes
	Hillsborough Road	C-PU3	Road	No
	May Road	C-PU4	Park	No
	Mount Eden Road	C-PU5	Park	No

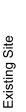
Local Board	Street name	Мар	Location type	V Shape signs allowed?
	Sandringham Road Extension (1 of 2)	C-PU8	Park	No
	Sandringham Road Extension (2 of 2)	C-PU9	Park	No
	The Avenue	C-PU10	Park	No
Rodney	Brown Road	N-R1	Road	No
	Coatesville-Riverhead Highway	N-R2	Park	Yes
	Hauraki Road	N-R3	Road	No
	Kaipara Coast Highway	N-R4	Park	No
	Mahurangi East Road	N-R5	Road	No
	Main Road	N-R6	Both	No
	Matakana Road	N-R7	Road	No
	Mill Road	N-R8	Road	No
Upper	Brigham Creek Road / Kauri Road junction	W-UH2	Road	No
Harbour	Brigham Creek Road / Trig Road junction	W-UH3	Road	No
	Kingsway Road	W-UH5	Road	No
	Luckens Road	W-UH6	Both	No
	Marina View Drive (1 of 3)	W-UH7	Park	No
	Marina View Drive (2 of 3)	W-UH8	Park	Yes
	Marina View Drive (3 of 3)	W-UH9	Both	No
Waiheke	Causeway Road	C-WI1	Road	No
	Ostend Road	C-WI4	Park	Yes
	Surfdale Road	C-WI5	Road	No
Waitākere	Atkinson Road	W-WR1	Road	No
Ranges	Forest Hill Road	W-WR2	Road	No
	Glendale Road (1 of 2)	W-WR4	Park	No
	Glendale Road (2 of 2)	W-WR5	Road	No
	Glenview Road	W-WR6	Road	No
	Holdens Road	W-WR7	Road	No
	Huia Road	W-WR8A	Road	No
	Parrs Cross Road / West Coast Road junction	W-WR9	Park	No
	Pleasant Road	W-WR10	Road	No
	Scenic Drive	W-WR11	Road	No
	Swanson Road (1 of 3)	W-WR12	Park	No
	Swanson Road (2 of 3)	W-WR13	Both	No
	Swanson Road (3 of 3)	W-WR14	Road	No
	Te Henga Road	W-WR16	Road	No
	Township Road	W-WR17	Road	Yes
	Waitakere Road / Northfield Road junction	W-WR18	Road	No
	West Coast Road (1 of 3)	W-WR19	Both	No
	West Coast Road (2 of 3)	W-WR20	Road	No
	West Coast Road (3 of 3)	W-WR21	Road	No
	Withers Road	W-WR22	Both	No
	Woodlands Park Road	W-WR23	Road	No

Local Board	Street name	Мар	Location type	V Shape signs allowed?
Waitematā	Gladstone Road	C-WA1	Park	No
	Grafton Road	C-WA2	Road	No
	Great North Road	C-WA3	Both	No
	Ian McKinnon Drive / Newton Road junction	C-WA4	Park	No
	Ponsonby Road / Hopetoun Street junction	C-WA6	Park	Yes
	Quay Street	C-WA7	Road	No
	Victoria Park	C-WA8	Park	No
	West End Road	C-WA9	Both	Yes
Whau	Ash Street / Great North Road junction	C-W1	Road	No
	Eastdale Road	C-W2	Park	No
	Gilfillan Street	C-W3	Road	No
	Godley Road	W-W4	Road	No
	Godley Road / Vardon Road junction	W-W5	Park	No
	Kinross Street	W-W7	Park	No
	Margan Ave (1 of 2)	W-W8	Road	No
	Margan Ave (2 of 2)	W-W9A	Both	No
	Portage Road	W-W10	Park	Yes
	Rankin Ave (1 of 2)	W-W12	Road	No
	Rankin Ave (2 of 2)	W-W13	Road	No
	Rata Street (1 of 3)	W-W14	Road	No
	Rata Street (2 of 3)	W-W15A	Road	No
	Rata Street (3 of 3)	W-W16	Park	No
	Riversdale Road	C-W17	Park	No
	Rosebank Road	C-W18	Park	No
	Terry Street	C-W20	Park	No
	Titirangi Road	W-W21	Road	No
	Todd Triangle	W-W24A	Park	No
	West Coast Road	W-W22	Road	No

Maps for the specific locations can be found below. Maps can also be viewed on <u>Auckland Transport's website</u> at https://at.govt.nz/about-us/bylaws/election-signs-bylaw/#list



Albert-Eden election sign sites

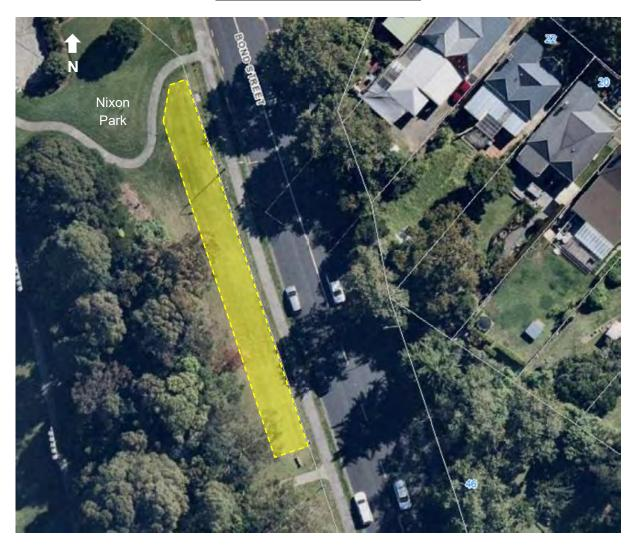


Scale @ A4 1:50000



Created: Friday, 18 December 2015,3:28:56 p.m.

(C-AE1) Bond Street



(C-AE2) Campbell Road / Wheturangi Road junction



(C-AE3) Carrington Road



(C-AE4A) Dominion Road / Balmoral Road



(C-AE5A) Great North Road (1 of 2)



(C-AE6) Great North Road (2 of 2)



This aerial photograph identifies a location which is specified as a Council-controlled place available for the display of election signs. Irrespective of any changes since the photo was taken, the yellow zone is a general indication where the signs can be placed subject to the controls of the Auckland Council and Auckland Transport <u>Te Ture ā-Rohe mo nga Tohu 2022</u> / Signs Bylaw 2022.

Conditions:

This site has been identified as a V-shaped sign site.

(C-AE7) Green Lane West



(C-AE8) Ian McKinnon Drive / Devon Street junction



This aerial photograph identifies a location which is specified as a Council-controlled place available for the display of election signs. Irrespective of any changes since the photo was taken, the yellow zone is a general indication where the signs can be placed subject to the controls of the Auckland Council and Auckland Transport <u>Te Ture ā-Rohe mo nga Tohu 2022</u> / Signs Bylaw 2022.

Condition:

Signs must not obstruct the Advance Direction Sign.

(C-AE9) Malvern Road



This aerial photograph identifies a location which is specified as a Council-controlled place available for the display of election signs. Irrespective of any changes since the photo was taken, the yellow zone is a general indication where the signs can be placed subject to the controls of the Auckland Council and Auckland Transport <u>Te Ture ā-Rohe mo nga Tohu 2022</u> / Signs Bylaw 2022.

Condition:

 This site has been identified as a closed landfill or potential closed landfill. Refer to the protocol for sign installation and removal in potentially contaminated sites, available on the website.

.

(C-AE10) Manukau Road



(C-AE11B) Morningside Drive



(C-AE13) New North Road




This aerial photograph identifies a location which is specified as a Council-controlled place available for the display of election signs. Irrespective of any changes since the photo was taken, the yellow zone is a general indication where the signs can be placed subject to the controls of the Auckland Council and Auckland Transport <u>Te Ture ā-Rohe mo nga Tohu 2022</u> / Signs Bylaw 2022.

Conditions:

 This site has been identified as a closed landfill or potential closed landfill. Refer to the protocol for sign installation and removal in potentially contaminated sites, available on the website.

(C-AE14) New North Road / St Lukes Road junction



(C-AE16) Owairaka Avenue



(C-AE17) Sandringham Road



(C-AE18) Sandringham Road / Balmoral Road junction



This aerial photograph identifies a location which is specified as a Council-controlled place available for the display of election signs. Irrespective of any changes since the photo was taken, the yellow zone is a general indication where the signs can be placed subject to the controls of the Auckland Council and Auckland Transport <u>Te Ture ā-Rohe mo nga Tohu 2022</u> / Signs Bylaw 2022.

Conditions:

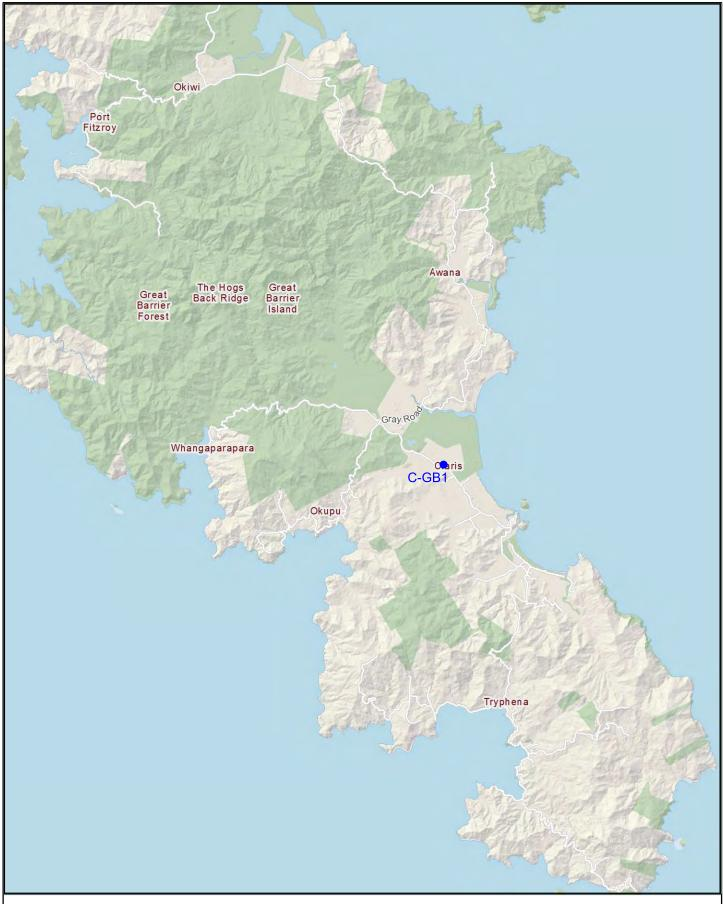
• Signs should be placed north-west of the inner diagonal footpath.

(C-AE19) Western Springs Road



(C-AE20) Gillies Avenue





This map/plan is illustrative only and all information should be independently verified on site before taking any action. Copyright Auckland Council. Boundary information from LINZ (Crown Copyright Reserved). Whilst due care has been taken, Auckland Council gives no warranty as to the accuracy and completeness of any information on this map/plan and accepts no liability for any error, omission or use of the information. Height datum: Auckland 1946.

Great Barrier election sites

Existing Site



Scale @ A4 1:100000

(C-GB1) Hector Sanderson Road





This map/plan is illustrative only and all information should be independently verified on site before taking any action. Copyright Auckland Council. Boundary information from LINZ (Crown Copyright Reserved). Whilst due care has been taken, Auckland Council gives no warranty as to the accuracy and completeness of any information on this map/plan and accepts no liability for any error, omission or use of the information. Height datum: Auckland 1946.

Devonport-Takapuna election site

Existing Site



Scale @ A4 1:50000

(N-DT1) Esmonde Road



This aerial photograph identifies a location which is specified as a Council-controlled place available for the display of election signs. Irrespective of any changes since the photo was taken, the yellow zone is a general indication where the signs can be placed subject to the controls of the Auckland Council and Auckland Transport <u>Te Ture ā-Rohe mo nga Tohu 2022 / Signs Bylaw 2022</u>.


Conditions:

• Signs must be placed at least 2m from the kerb block.

(N-DT2) Seabreeze Road / Lake Road junction



(N-DT3) Sunset Road



This aerial photograph identifies a location which is specified as a Council-controlled place available for the display of election signs. Irrespective of any changes since the photo was taken, the yellow zone is a general indication where the signs can be placed subject to the controls of the Auckland Council and Auckland Transport <u>Te Ture ā-Rohe mo nga Tohu 2022 / Signs Bylaw 2022</u>.

Conditions:

• Signs must be placed at least 2m from the kerb block.

Franklin election sign sites

Existing Site

Auckland Council

Scale @ A3 1:250000

Created: Tuesday, 19 January 2016,11:18:09 a.m.

(S-F1) Awhitu Road



This aerial photograph identifies a location which is specified as a Council-controlled place available for the display of election signs. Irrespective of any changes since the photo was taken, the yellow zone is a general indication where the signs can be placed subject to the controls of the Auckland Council and Auckland Transport <u>Te Ture ā-Rohe mo nga Tohu 2022 / Signs Bylaw 2022</u>.

Conditions:

• Signs must be placed at least 5m from the edge of the road seal.

(S-F2) Beach Road



This aerial photograph identifies a location which is specified as a Council-controlled place available for the display of election signs. Irrespective of any changes since the photo was taken, the yellow zone is a general indication where the signs can be placed subject to the controls of the Auckland Council and Auckland Transport <u>Te Ture ā-Rohe mo nga Tohu 2022 / Signs Bylaw 2022</u>.

Conditions:

• This site has been identified as a V-shaped sign site.

(S-F3A) Buckland Road



(S-F6) Patumahoe Road



This aerial photograph identifies a location which is specified as a Council-controlled place available for the display of election signs. Irrespective of any changes since the photo was taken, the yellow zone is a general indication where the signs can be placed subject to the controls of the Auckland Council and Auckland Transport <u>Te Ture ā-Rohe mo nga Tohu 2022 / Signs Bylaw 2022</u>.

Conditions:

• Signs must be placed at least 5m from the edge of the road seal.

(S-F7A) Clarks Beach Road



This aerial photograph identifies a location which is specified as a Council-controlled place available for the display of election signs. Irrespective of any changes since the photo was taken, the yellow zone is a general indication where the signs can be placed subject to the controls of the Auckland Council and Auckland Transport <u>Te Ture ā-Rohe mo nga Tohu 2022 / Signs Bylaw 2022</u>.

Condition:

Signs must be placed at least 5m from the formed roadway edge.

(S-F8) Clevedon-Kawakawa Road (1 of 2)



This aerial photograph identifies a location which is specified as a Council-controlled place available for the display of election signs. Irrespective of any changes since the photo was taken, the yellow zone is a general indication where the signs can be placed subject to the controls of the Auckland Council and Auckland Transport <u>Te Ture ā-Rohe mo nga Tohu 2022 / Signs Bylaw 2022</u>.

Conditions:

• This site has been identified as a V-shaped sign site.

(S-F9) Clevedon-Kawakawa Road (2 of 2)



(S-F10) Clevedon-Takanini Road / Papakura-Clevedon Road junction



(S-F11) Collingwood Road / Kitchener Road junction




This aerial photograph identifies a location which is specified as a Council-controlled place available for the display of election signs. Irrespective of any changes since the photo was taken, the yellow zone is a general indication where the signs can be placed subject to the controls of the Auckland Council and Auckland Transport <u>Te Ture ā-Rohe mo nga Tohu 2022 / Signs Bylaw 2022</u>.

Conditions:

• This site has been identified as a V-shaped sign site.

(S-F12) East Street



(S-F13) Glenbrook Beach Road




This aerial photograph identifies a location which is specified as a Council-controlled place available for the display of election signs. Irrespective of any changes since the photo was taken, the yellow zone is a general indication where the signs can be placed subject to the controls of the Auckland Council and Auckland Transport <u>Te Ture ā-Rohe mo nga Tohu 2022 / Signs Bylaw 2022</u>.

Conditions:

- This site has been identified as a V-shaped sign site.
- Signs must be placed at least 5m from the edge of the road seal.

(S-F14) Great South Road / Mill Road roundabout

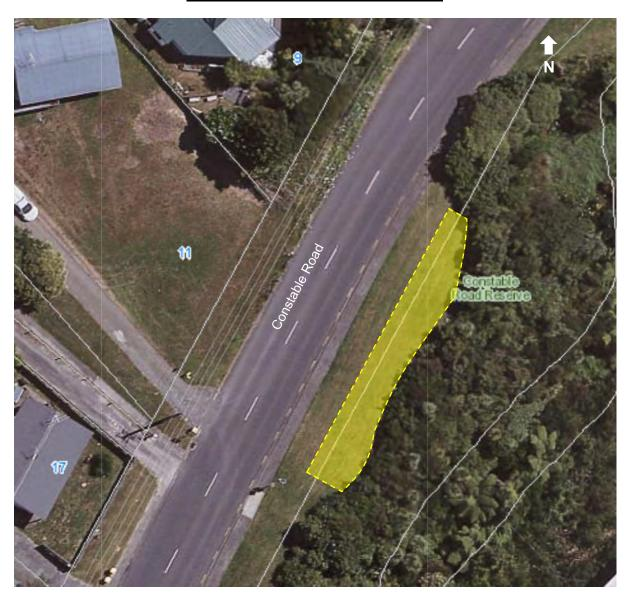


This aerial photograph identifies a location which is specified as a Council-controlled place available for the display of election signs. Irrespective of any changes since the photo was taken, the yellow zone is a general indication where the signs can be placed subject to the controls of the Auckland Council and Auckland Transport <u>Te Ture ā-Rohe mo nga Tohu 2022 / Signs Bylaw 2022</u>.

Conditions:

• This site has been identified as a V-shaped sign site.

(S-F16A) Constable Road



(S-F17) Linwood Road / Dyke Road junction



(S-F18) Manukau Road



(S-F19) McKenzie Road / Village Fields Road junction



(S-F20A) Paerata Road




This aerial photograph identifies a location which is specified as a Council-controlled place available for the display of election signs. Irrespective of any changes since the photo was taken, the yellow zone is a general indication where the signs can be placed subject to the controls of the Auckland Council and Auckland Transport <u>Te Ture ā-Rohe mo nga Tohu 2022 / Signs Bylaw 2022</u>.

Conditions:

- Signs must be placed at least 5m from the State Highway carriageway.
- Signs must be placed at least 10m from the rail line.

(S-F21) Paparimu Road




This aerial photograph identifies a location which is specified as a Council-controlled place available for the display of election signs. Irrespective of any changes since the photo was taken, the yellow zone is a general indication where the signs can be placed subject to the controls of the Auckland Council and Auckland Transport <u>Te Ture ā-Rohe mo nga Tohu 2022 / Signs Bylaw 2022</u>.


Note:

• The site covers only the northern half of the property at 314 Paparimu Road.

(S-F22) Pukekohe East Road



(S-F23) Queen Street (1 of 2)



(S-F24) Queen Street (2 of 2)




This aerial photograph identifies a location which is specified as a Council-controlled place available for the display of election signs. Irrespective of any changes since the photo was taken, the yellow zone is a general indication where the signs can be placed subject to the controls of the Auckland Council and Auckland Transport <u>Te Ture ā-Rohe mo nga Tohu 2022 / Signs Bylaw 2022</u>.

Conditions:

- This site has been identified as a V-shaped sign site.
- Signs must be placed at least 2m from the edge of the kerb block.

(S-F25) Sandstone Road



This aerial photograph identifies a location which is specified as a Council-controlled place available for the display of election signs. Irrespective of any changes since the photo was taken, the yellow zone is a general indication where the signs can be placed subject to the controls of the Auckland Council and Auckland Transport <u>Te Ture ā-Rohe mo nga Tohu</u> 2022 / Signs Bylaw 2022.

Conditions:

- This site has been identified as a V-shaped sign site.
- Signs must be placed at least 5m from the edge of the road seal.
- The area starts opposite 14 Sandstone Road to the beginning of the trees in the east opposite 50 Sandstone Road.

(S-F26) Stevenson Road / Clarks Beach Road junction

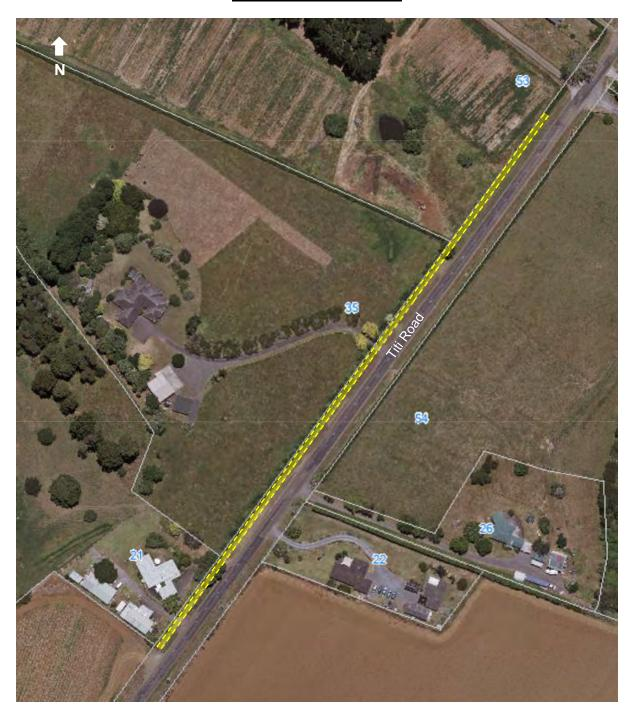


This aerial photograph identifies a location which is specified as a Council-controlled place available for the display of election signs. Irrespective of any changes since the photo was taken, the yellow zone is a general indication where the signs can be placed subject to the controls of the Auckland Council and Auckland Transport <u>Te Ture ā-Rohe mo nga Tohu 2022 / Signs Bylaw 2022</u>.

Conditions:

• Signs must be placed at least 5m from the edge of the road seal.

(S-F27) Titi Road



This aerial photograph identifies a location which is specified as a Council-controlled place available for the display of election signs. Irrespective of any changes since the photo was taken, the yellow zone is a general indication where the signs can be placed subject to the controls of the Auckland Council and Auckland Transport <u>Te Ture ā-Rohe mo nga Tohu 2022 / Signs Bylaw 2022</u>.

Conditions:

- This site has been identified as a V-shaped sign site.
- Signs must be placed at least 5m from the edge of the road seal.

(S-F28) Wades Road / Whitford Road junction




(S-F29) Waihoehoe Road



(S-F30) West Street



(S-F31) Whitford-Maraetai Road



This aerial photograph identifies a location which is specified as a Council-controlled place available for the display of election signs. Irrespective of any changes since the photo was taken, the yellow zone is a general indication where the signs can be placed subject to the controls of the Auckland Council and Auckland Transport <u>Te Ture ā-Rohe mo nga Tohu 2022 / Signs Bylaw 2022</u>.

Note:

The site is between the bridge and the car park access.

(S-F32) King Street



This aerial photograph identifies a location which is specified as a Council-controlled place available for the display of election signs. Irrespective of any changes since the photo was taken, the yellow zone is a general indication where the signs can be placed subject to the controls of the Auckland Council and Auckland Transport <u>Te Ture ā-Rohe mo nga Tohu 2022 / Signs Bylaw 2022</u>.

Condition:

• Signs must be placed at least 5m from the formed roadway edge.

(S-F33A) Hamlin Road

