







Cour



Scale @ A4 1:50000

## (W-HM1) Awaroa Road (1 of 2)



## (W-HM2) Awaroa Road (2 of 2)




### (W-HM3) Border Road



### (W-HM4) Central Park Drive (1 of 2)



# (W-HM5) Central Park Drive (2 of 2)



### (W-HM6) Corban Avenue



This aerial photograph identifies a location which is specified as a Council-controlled place available for the display of election signs. Irrespective of any changes since the photo was taken, the yellow zone is a general indication where the signs can be placed subject to the controls of the Auckland Council and Auckland Transport <u>Te Ture ā-Rohe mo nga Tohu</u> 2022 / Signs Bylaw 2022.

Conditions:

- This site has been identified as a V-shaped sign site.
- Signs must be placed a minimum of 10m from the Enterprise Drive intersection.

### (W-HM8) Don Buck Road



# (W-HM9) Don Buck Road / Glen Road / Woodside Road junction



This aerial photograph identifies a location which is specified as a Council-controlled place available for the display of election signs. Irrespective of any changes since the photo was taken, the yellow zone is a general indication where the signs can be placed subject to the controls of the Auckland Council and Auckland Transport <u>Te Ture ā-Rohe mo nga Tohu</u> 2022 / Signs Bylaw 2022.

Conditions:

• There must be a minimum of 5 metres clearance from the kerb on Don Buck Road.

### (W-HM12) Glen Road (1 of 2)



### (W-HM13) Glen Road (2 of 2)



This aerial photograph identifies a location which is specified as a Council-controlled place available for the display of election signs. Irrespective of any changes since the photo was taken, the yellow zone is a general indication where the signs can be placed subject to the controls of the Auckland Council and Auckland Transport <u>Te Ture ā-Rohe mo nga Tohu</u> 2022 / Signs Bylaw 2022.

Condition:

• Signs must be placed at least 2m from the kerb block.

### (W-HM14) Glendene Avenue



## (W-HM16) Great North Road (1 of 2)



### (W-HM18) Gunner Drive



### (W-HM19) Harvest Drive



### (W-HM20) Henderson Valley Road (1 of 2)



This aerial photograph identifies a location which is specified as a Council-controlled place available for the display of election signs. Irrespective of any changes since the photo was taken, the yellow zone is a general indication where the signs can be placed subject to the controls of the Auckland Council and Auckland Transport <u>Te Ture ā-Rohe mo nga Tohu</u> 2022 / Signs Bylaw 2022.

### Condition:

• This site has been identified as a closed landfill or potential closed landfill. Refer to the protocol for sign installation and removal in potentially contaminated sites, available on the website.

### (W-HM21) Henderson Valley Road (2 of 2)

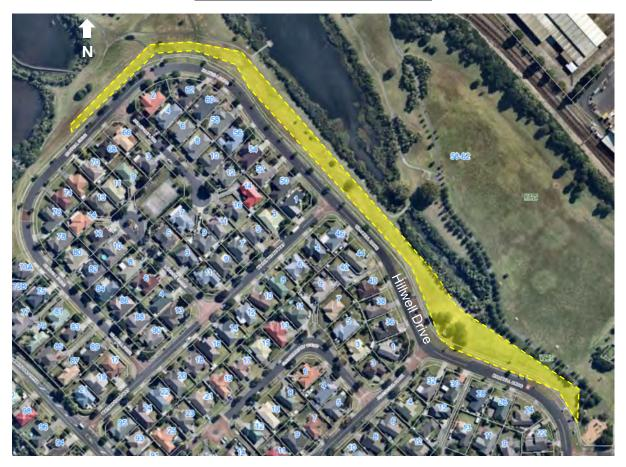


This aerial photograph identifies a location which is specified as a Council-controlled place available for the display of election signs. Irrespective of any changes since the photo was taken, the yellow zone is a general indication where the signs can be placed subject to the controls of the Auckland Council and Auckland Transport <u>Te Ture ā-Rohe mo nga Tohu</u> 2022 / Signs Bylaw 2022.

Condition:

• This site has been identified as a closed landfill or potential closed landfill. Refer to the protocol for sign installation and removal in potentially contaminated sites, available on the website.

### (W-HM22) Hillwell Drive



### (W-HM23) Hobsonville Road



This aerial photograph identifies a location which is specified as a Council-controlled place available for the display of election signs. Irrespective of any changes since the photo was taken, the yellow zone is a general indication where the signs can be placed subject to the controls of the Auckland Council and Auckland Transport <u>Te Ture ā-Rohe mo nga Tohu</u> 2022 / Signs Bylaw 2022.

Condition:

• Signs must be placed at least 3m from the edge of the kerb block and from the driveway.

### (W-HM24) Keegan Drive



### (W-HM25) Lincoln Road





# (W-HM26) Luckens Road / Moire Road junction

This aerial photograph identifies a location which is specified as a Council-controlled place available for the display of election signs. Irrespective of any changes since the photo was taken, the yellow zone is a general indication where the signs can be placed subject to the controls of the Auckland Council and Auckland Transport <u>Te Ture ā-Rohe mo nga Tohu</u> 2022 / Signs Bylaw 2022.

Condition:

• A clear zone of 5 metres minimum must be kept from the kerb on Luckens Road.

### (W-HM27) Matipo Road



# 

(W-HM29) Metcalfe Road / Munroe Road junction

This aerial photograph identifies a location which is specified as a Council-controlled place available for the display of election signs. Irrespective of any changes since the photo was taken, the yellow zone is a general indication where the signs can be placed subject to the controls of the Auckland Council and Auckland Transport <u>Te Ture ā-Rohe mo nga Tohu</u> 2022 / Signs Bylaw 2022.


Condition:

- There must be a minimum of 8 metres clearance from the kerb on Metcalfe Road.
- This site has been identified as a V-shaped sign site.

### (W-HM30) Millbrook Road (1 of 2)



### (W-HM32) Moire Road (1 of 2)



### (W-HM34) Oreil Avenue



# (W-HM35) Pooks Road



### (W-HM36) Railside Avenue



This aerial photograph identifies a location which is specified as a Council-controlled place available for the display of election signs. Irrespective of any changes since the photo was taken, the yellow zone is a general indication where the signs can be placed subject to the controls of the Auckland Council and Auckland Transport <u>Te Ture ā-Rohe mo nga Tohu</u> 2022 / Signs Bylaw 2022.

Conditions:

- No signage may encroach on Railway land, which is approximately 3.4m from the road edge.
- Signs must be placed at least 2m from the kerb block.

# (W-HM38) San Bernadino Drive



### (W-HM39) Seymour Road / Rangeview Road junction



### (W-HM40) Spargo Road



### (W-HM41) Summerland Drive (1 of 2)




This aerial photograph identifies a location which is specified as a Council-controlled place available for the display of election signs. Irrespective of any changes since the photo was taken, the yellow zone is a general indication where the signs can be placed subject to the controls of the Auckland Council and Auckland Transport <u>Te Ture ā-Rohe mo nga Tohu</u> 2022 / Signs Bylaw 2022.

Condition:

• Signs should not block visibility of the yellow chevron board located in the area marked red.

# (W-HM42) Summerland Drive (2 of 2)



### (W-HM44) Te Atatu Road (1 of 3)



This aerial photograph identifies a location which is specified as a Council-controlled place available for the display of election signs. Irrespective of any changes since the photo was taken, the yellow zone is a general indication where the signs can be placed subject to the controls of the Auckland Council and Auckland Transport <u>Te Ture ā-Rohe mo nga Tohu</u> 2022 / Signs Bylaw 2022.

Condition:

• Signs should be kept well clear of the 50km/h sign in the north.


# (W-HM46) Te Atatu Road (2 of 3)



This aerial photograph identifies a location which is specified as a Council-controlled place available for the display of election signs. Irrespective of any changes since the photo was taken, the yellow zone is a general indication where the signs can be placed subject to the controls of the Auckland Council and Auckland Transport <u>Te Ture ā-Rohe mo nga Tohu</u> 2022 / Signs Bylaw 2022.

Condition:

• This site has been identified as a closed landfill or potential closed landfill. Refer to the protocol for sign installation and removal in potentially contaminated sites, available on the website.




#### (W-HM47) Te Atatu Road / Gloria Avenue Junction

This aerial photograph identifies a location which is specified as a Council-controlled place available for the display of election signs. Irrespective of any changes since the photo was taken, the yellow zone is a general indication where the signs can be placed subject to the controls of the Auckland Council and Auckland Transport <u>Te Ture ā-Rohe mo nga Tohu</u> 2022 / Signs Bylaw 2022.

Condition:

• Election signs must not obstruct visibility of other lawful signage.

# (W-HM49) Triangle Road



# (W-HM50) Universal Drive / Rathgar Road – SUSPENDED



This site has been suspended for the Local Body Election in 2022 due to intersection upgrade works currently occurring here.

### (W-HM51) Vitasovich Avenue



This aerial photograph identifies a location which is specified as a Council-controlled place available for the display of election signs. Irrespective of any changes since the photo was taken, the yellow zone is a general indication where the signs can be placed subject to the controls of the Auckland Council and Auckland Transport <u>Te Ture ā-Rohe mo nga Tohu</u> 2022 / Signs Bylaw 2022.

Condition:

• The site starts 10 metres south of the Bullocks Sculpture Garden.

### (W-HM52) Vitasovich Avenue / View Road junction



### (W-HM53) Waimanu Bay Drive



# (W-HM54) Waitemata Drive




This aerial photograph identifies a location which is specified as a Council-controlled place available for the display of election signs. Irrespective of any changes since the photo was taken, the yellow zone is a general indication where the signs can be placed subject to the controls of the Auckland Council and Auckland Transport <u>Te Ture ā-Rohe mo nga Tohu</u> 2022 / Signs Bylaw 2022.

Condition:

• Signs must be placed at least 2m from the kerb block.


# (W-HM55) West Harbour Drive



# (W-HM56) Westgate Drive (1 of 2)



# (W-HM57) Westgate Drive (2 of 2)



### (W-HM58) Zita Maria Drive



# (W-HM61) Great North Road (2 of 2)



This aerial photograph identifies a location which is specified as a Council-controlled place available for the display of election signs. Irrespective of any changes since the photo was taken, the yellow zone is a general indication where the signs can be placed subject to the controls of the Auckland Council and Auckland Transport <u>Te Ture ā-Rohe mo nga Tohu</u> 2022 / Signs Bylaw 2022.

Condition:

• Signs must be kept clear of the Community Notice Board at the southern end of the park.

### (W-HM62) Millbrook Road (2 of 2)





(W-HM63) Millbrook Road / Awaroa Road junction

### (W-HM64) Moire Road (2 of 2)



This aerial photograph identifies a location which is specified as a Council-controlled place available for the display of election signs. Irrespective of any changes since the photo was taken, the yellow zone is a general indication where the signs can be placed subject to the controls of the Auckland Council and Auckland Transport <u>Te Ture ā-Rohe mo nga Tohu</u> 2022 / Signs Bylaw 2022.

Condition:

• Signs must be placed at least 5m from the kerb block on Luckens Road.

#### (W-HM65) Neil Avenue



### (W-HM68) Taikata Road



## (W-HM69) Te Atatu Road (3 of 3)



### (W-HM71) Universal Drive



#### (W-HM72) Swanson Road



This aerial photograph identifies a location which is specified as a Council-controlled place available for the display of election signs. Irrespective of any changes since the photo was taken, the yellow zone is a general indication where the signs can be placed subject to the controls of the Auckland Council and Auckland Transport <u>Te Ture ā-Rohe mo nga Tohu</u> 2022 / Signs Bylaw 2022.

Conditions:

- This site has been identified as a V-shaped sign site.
- Signs must be placed at least 3m from the road to avoid obstructing visibility.