

This map/plan is illustrative only and all information should be independently verified on site before taking any action. Copyright Auckland Council. Boundary information from LINZ (Crown Copyright Reserved). Whilst due care has been taken, Auckland Council gives no warranty as to the accuracy and completeness of any information on this map/plan and accepts no liability for any error, omission or use of the information. Height datum: Auckland 1946.

Hibiscus and Bays election sites

Existing Site



Created: Monday, 18 April 2016,5:43:33 p.m.

Scale @ A4 1:100000

(N-HB1) Beach Road




This aerial photograph identifies a location which is specified as a Council-controlled place available for the display of election signs. Irrespective of any changes since the photo was taken, the yellow zone is a general indication where the signs can be placed subject to the controls of the Auckland Council and Auckland Transport <u>Te Ture ā-Rohe mo nga Tohu 2022 / Signs Bylaw 2022</u>.

Condition:

Signs must be placed at least 2m from the kerb face.

(N-HB3) East Coast Road (1 of 2)



This aerial photograph identifies a location which is specified as a Council-controlled place available for the display of election signs. Irrespective of any changes since the photo was taken, the yellow zone is a general indication where the signs can be placed subject to the controls of the Auckland Council and Auckland Transport <u>Te Ture ā-Rohe mo nga Tohu 2022 / Signs Bylaw 2022</u>.

Conditions:

• This site has been identified as a V-shaped sign site.

(N-HB4) East Coast Road (2 of 2)




This aerial photograph identifies a location which is specified as a Council-controlled place available for the display of election signs. Irrespective of any changes since the photo was taken, the yellow zone is a general indication where the signs can be placed subject to the controls of the Auckland Council and Auckland Transport <u>Te Ture ā-Rohe mo nga Tohu 2022 / Signs Bylaw 2022</u>.


Conditions:

- This site has been identified as a V-Shaped sign site.
- Signs must be placed at least 2m from the kerb block.

(N-HB6) Hibiscus Coast Highway (1 of 2)



(N-HB7) Hibiscus Coast Highway (2 of 2)



This aerial photograph identifies a location which is specified as a Council-controlled place available for the display of election signs. Irrespective of any changes since the photo was taken, the yellow zone is a general indication where the signs can be placed subject to the controls of the Auckland Council and Auckland Transport <u>Te Ture ā-Rohe mo nga Tohu 2022 / Signs Bylaw 2022</u>.

Conditions:

• This site has been identified as a V-shaped sign site.

(N-HB8) Whangaparaoa Road (1 of 2)



(N-HB9) Whangaparaoa Road (2 of 2)



This aerial photograph identifies a location which is specified as a Council-controlled place available for the display of election signs. Irrespective of any changes since the photo was taken, the yellow zone is a general indication where the signs can be placed subject to the controls of the Auckland Council and Auckland Transport <u>Te Ture ā-Rohe mo nga Tohu 2022 / Signs Bylaw 2022</u>.

Conditions:

• This site has been identified as a V-shaped sign site.



This map/plan is illustrative only and all information should be independently verified on site before taking any action. Copyright Auckland Council. Boundary information from LINZ (Crown Copyright Reserved). Whilst due care has been taken, Auckland Council gives no warranty as to the accuracy and completeness of any information on this map/plan and accepts no liability for any error, omission or use of the information. Height datum: Auckland 1946.

Howick election sites

Existing Site



Created: Monday, 18 April 2016,5:51:16 p.m.

Scale @ A4 1:50000

(S-H1) Bucklands Beach Road / Gills Road junction



This aerial photograph identifies a location which is specified as a Council-controlled place available for the display of election signs. Irrespective of any changes since the photo was taken, the yellow zone is a general indication where the signs can be placed subject to the controls of the Auckland Council and Auckland Transport <u>Te Ture ā-Rohe mo nga Tohu 2022 / Signs Bylaw 2022</u>.

Conditions:

• This site has been identified as a V-shaped sign site.

(S-H2) Cascades Road




This aerial photograph identifies a location which is specified as a Council-controlled place available for the display of election signs. Irrespective of any changes since the photo was taken, the yellow zone is a general indication where the signs can be placed subject to the controls of the Auckland Council and Auckland Transport <u>Te Ture ā-Rohe mo nga Tohu 2022 / Signs Bylaw 2022</u>.

Conditions:

This site has been identified as a V-shaped sign site.

(S-H3) Harris Road



This aerial photograph identifies a location which is specified as a Council-controlled place available for the display of election signs. Irrespective of any changes since the photo was taken, the yellow zone is a general indication where the signs can be placed subject to the controls of the Auckland Council and Auckland Transport <u>Te Ture ā-Rohe mo nga Tohu 2022 / Signs Bylaw 2022</u>.

Conditions:

This site has been identified as a V-shaped sign site.

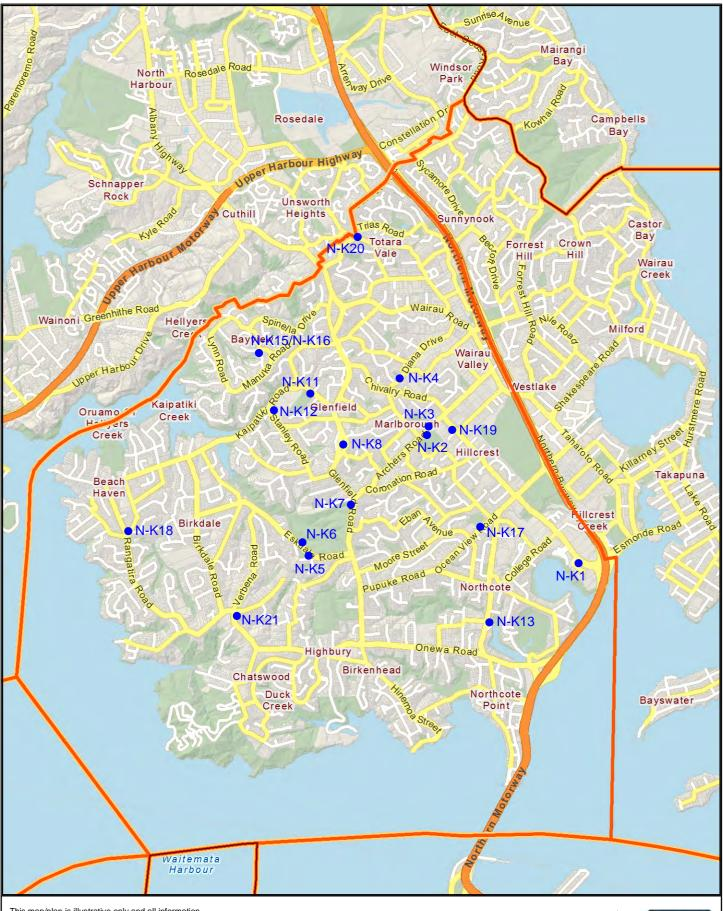
(S-H5) Somerville Road



This aerial photograph identifies a location which is specified as a Council-controlled place available for the display of election signs. Irrespective of any changes since the photo was taken, the yellow zone is a general indication where the signs can be placed subject to the controls of the Auckland Council and Auckland Transport <u>Te Ture ā-Rohe mo nga Tohu 2022 / Signs Bylaw 2022</u>.

Conditions:

• Signs must be placed at least 2m from the kerb block or the edge of the road seal.



This map/plan is illustrative only and all information should be independently verified on site before taking any action. Copyright Auckland Council. Boundary information from LINZ (Crown Copyright Reserved). Whilst due care has been taken, Auckland Council gives no warranty as to the accuracy and completeness of any information on this map/plan and accepts no liability for any error, omission or use of the information. Height datum: Auckland 1946.


Kaipatiki Election Sites

Existing Site



Scale @ A4 1:50000

(N-K1) Akoranga Drive




This aerial photograph identifies a location which is specified as a Council-controlled place available for the display of election signs. Irrespective of any changes since the photo was taken, the yellow zone is a general indication where the signs can be placed subject to the controls of the Auckland Council and Auckland Transport <u>Te Ture ā-Rohe mo nga Tohu 2022 / Signs Bylaw 2022</u>.

Conditions:

• Signs must be placed at least 2m from the kerb block.

(N-K2) Archers Road (1 of 2)



(N-K3) Archers Road (2 of 2)



This aerial photograph identifies a location which is specified as a Council-controlled place available for the display of election signs. Irrespective of any changes since the photo was taken, the yellow zone is a general indication where the signs can be placed subject to the controls of the Auckland Council and Auckland Transport <u>Te Ture ā-Rohe mo nga Tohu 2022 / Signs Bylaw 2022</u>.

Condition:

This site has been identified as a V-shaped sign site.

(N-K4) Diana Drive



(N-K5) Eskdale Road (1 of 2)



(N-K6) Eskdale Road (2 of 2)



(N-K7) Glenfield Road (1 of 2)



(N-K8) Glenfield Road (2 of 2)



This aerial photograph identifies a location which is specified as a Council-controlled place available for the display of election signs. Irrespective of any changes since the photo was taken, the yellow zone is a general indication where the signs can be placed subject to the controls of the Auckland Council and Auckland Transport <u>Te Ture ā-Rohe mo nga Tohu 2022 / Signs Bylaw 2022</u>.

Conditions:

- This site has been identified as a V-shaped sign site.
- Signs must be placed at least 2m from the kerb block.

(N-K11) Kaipatiki Road (1 of 2)



(N-K12) Kaipatiki Road (2 of 2)



(N-K13) Lake Road



This aerial photograph identifies a location which is specified as a Council-controlled place available for the display of election signs. Irrespective of any changes since the photo was taken, the yellow zone is a general indication where the signs can be placed subject to the controls of the Auckland Council and Auckland Transport <u>Te Ture ā-Rohe mo nga Tohu 2022 / Signs Bylaw 2022</u>.

Conditions:

• This site has been identified as a V-shaped sign site.

(N-K15) Leigh Terrace



(N-K16) Morriggia Place



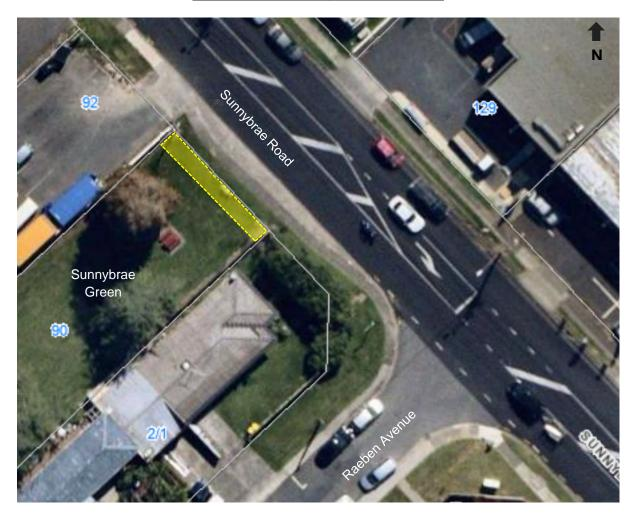
(N-K17) Ocean View Road



(N-K18) Rangatira Road / Tramway Road junction



(N-K19) Sunnybrae Road



(N-K20) Sunset Road / Target Road junction



This aerial photograph identifies a location which is specified as a Council-controlled place available for the display of election signs. Irrespective of any changes since the photo was taken, the yellow zone is a general indication where the signs can be placed subject to the controls of the Auckland Council and Auckland Transport <u>Te Ture ā-Rohe mo nga Tohu 2022 / Signs Bylaw 2022</u>.

Conditions:

• Signs must be placed at least 5m from the carriageway.

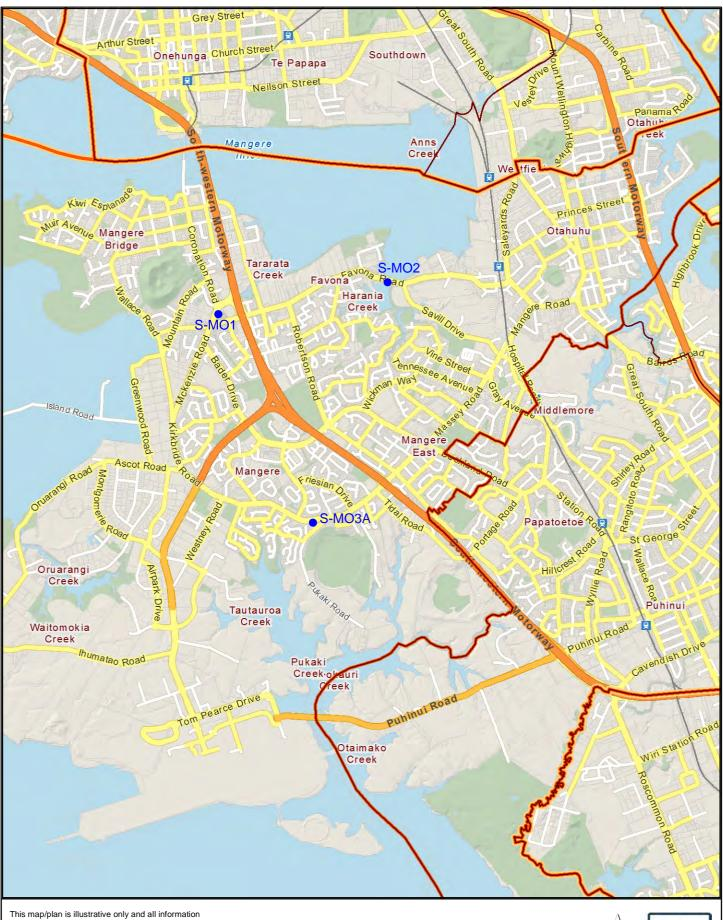
(N-K21) Waipa Street



This aerial photograph identifies a location which is specified as a Council-controlled place available for the display of election signs. Irrespective of any changes since the photo was taken, the yellow zone is a general indication where the signs can be placed subject to the controls of the Auckland Council and Auckland Transport <u>Te Ture ā-Rohe mo nga Tohu 2022 / Signs Bylaw 2022</u>.

Conditions:

Signs must be placed at least 2m from the kerb block.



This map/plan is illustrative only and all information should be independently verified on site before taking any action. Copyright Auckland Council. Boundary information from LINZ (Crown Copyright Reserved). Whilst due care has been taken, Auckland Council gives no warranty as to the accuracy and completeness of any information on this map/plan and accepts no liability for any error, omission or use of the information. Height datum: Auckland 1946.

Mangere-Otahuhu Election Sites




Existing Site

Scale @ A4 1:50000

Created: Tuesday, 19 April 2016,2:21:31 p.m.

(S-MO1) Coronation Road



This aerial photograph identifies a location which is specified as a Council-controlled place available for the display of election signs. Irrespective of any changes since the photo was taken, the yellow zone is a general indication where the signs can be placed subject to the controls of the Auckland Council and Auckland Transport <u>Te Ture ā-Rohe mo nga Tohu</u> 2022 / Signs Bylaw 2022.

Conditions:

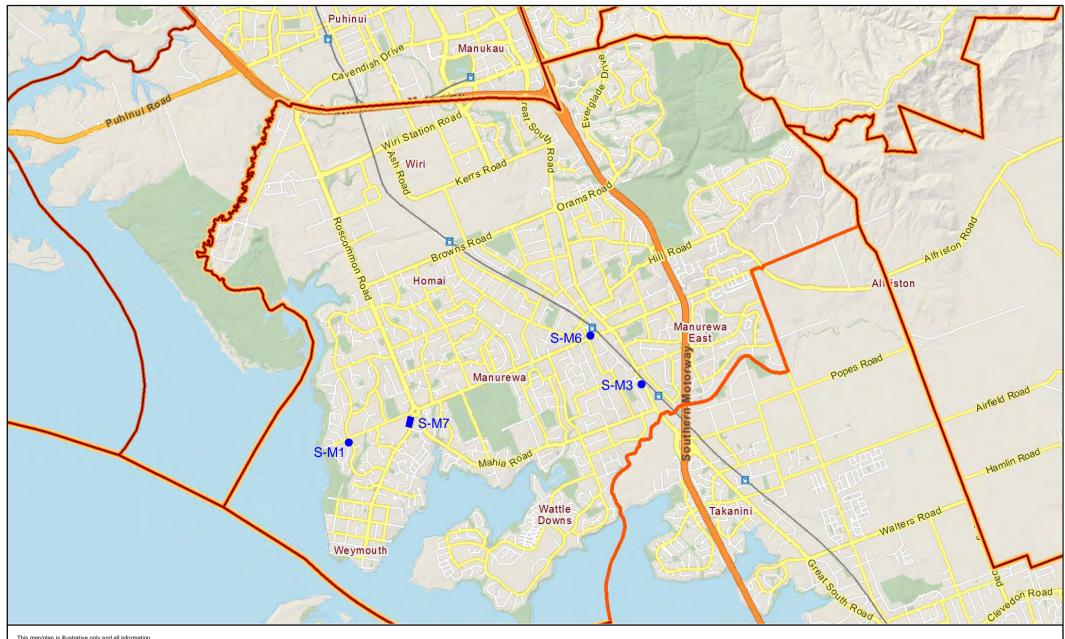
- This site has been identified as a V-shaped sign site.
- This site has been identified as a closed landfill or potential closed landfill. Refer to the protocol for sign installation and removal in potentially contaminated sites, available on the website.

(S-MO2) Favona Road



(S-MO3A) Massey Road





This map/plan is illustrative only and all information should be independently verified on site before taking any action. Copyright Auckland Council. Boundary information from LINZ (Crown Copyright Reserved). Whilst due care has been taken, Auckland Council willist due care has been taken, Auckania Council
gives no warranty as to the accuracy and completeness
of any information on this map/plan and accepts no
liability for any error, omission or use of the information.
Height datum: Auckland 1946.

Manurewa Election Sites

Existing Site

Auckland Council Re Kaunters or Marches Markeyers Scale @ A4 1:50000

(S-M1) Etherton Drive



(S-M3) Great South Road



(S-M6) Selwyn Road



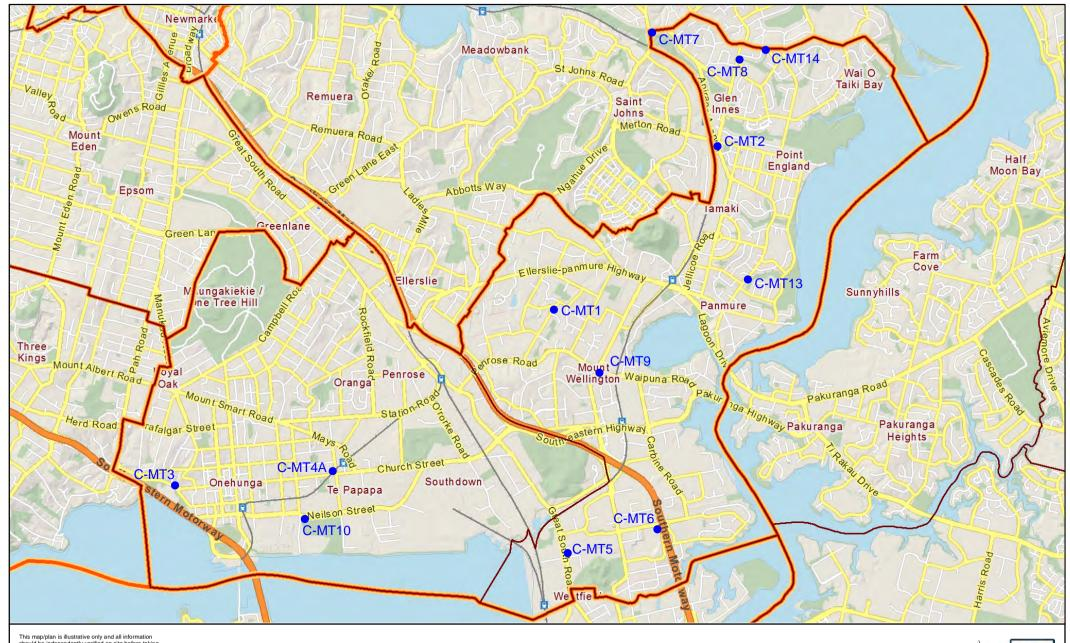
(S-M7) Weymouth Road



This aerial photograph identifies a location which is specified as a Council-controlled place available for the display of election signs. Irrespective of any changes since the photo was taken, the yellow zone is a general indication where the signs can be placed subject to the controls of the Auckland Council and Auckland Transport <u>Te Ture ā-Rohe mo nga Tohu</u> 2022 / Signs Bylaw 2022.

Conditions:

• This site has been identified as a V-shaped sign site



This may/plan is illustrative only and all information should be independently verified on site before taking any action. Copyright Auckland Council. Boundary information from LINZ (Crown Copyright Reserved). Whilst due care has been taken, Auckland Council gives no warranty as to the accuracy and completeness of any information on this map/plan and accepts no liability for any error, omission or use of the information. Height datum: Auckland 1946.

Maungakiekie-Tamaki Election Sites


Existing Site

Scale @ A4 1:50000



Created: Tuesday, 19 April 2016,3:11:19 p.m.

(C-MT1) Almond Place / Panorama Road junction



This aerial photograph identifies a location which is specified as a Council-controlled place available for the display of election signs. Irrespective of any changes since the photo was taken, the yellow zone is a general indication where the signs can be placed subject to the controls of the Auckland Council and Auckland Transport <u>Te Ture ā-Rohe mo nga Tohu 2022</u> / Signs Bylaw 2022.

Conditions:

- This site has been identified as a closed landfill or potential closed landfill. Refer to the protocol for sign installation and removal in potentially contaminated sites, available on the website.
- This site has been identified as a V-Shaped sign site.

(C-MT2) Apirana Avenue / Merton Road / Line Road / Pt England Road junction




This aerial photograph identifies a location which is specified as a Council-controlled place available for the display of election signs. Irrespective of any changes since the photo was taken, the yellow zone is a general indication where the signs can be placed subject to the controls of the Auckland Council and Auckland Transport <u>Te Ture ā-Rohe mo nga Tohu 2022</u> / Signs Bylaw 2022.

Conditions:

- This site has been identified as a closed landfill or potential closed landfill. Refer to the protocol for sign installation and removal in potentially contaminated sites, available on the website.
- This site has been identified as a V-Shaped sign site in the south-western corner of the junction.
- Signs must be placed at least 3m from the kerb block.


(C-MT3) Beachcroft Avenue / Normans Hill Road junction




(C-MT4A) Captain Springs Road



(C-MT5) Great South Road



(C-MT6) Hillside Road



This aerial photograph identifies a location which is specified as a Council-controlled place available for the display of election signs. Irrespective of any changes since the photo was taken, the yellow zone is a general indication where the signs can be placed subject to the controls of the Auckland Council and Auckland Transport <u>Te Ture ā-Rohe mo nga Tohu 2022</u> / Signs Bylaw 2022.

Condition:

• This site has been identified as a V-Shaped sign site.

(C-MT7) St Heliers Bay Road



This aerial photograph identifies a location which is specified as a Council-controlled place available for the display of election signs. Irrespective of any changes since the photo was taken, the yellow zone is a general indication where the signs can be placed subject to the controls of the Auckland Council and Auckland Transport <u>Te Ture ā-Rohe mo nga Tohu 2022</u> / Signs Bylaw 2022.

Conditions:

This site has been identified as a V-Shaped sign site.

(C-MT8) Line Road / Farringdon Street junction



(C-MT9) Mount Wellington Highway



(C-MT10) Neilson Street



This aerial photograph identifies a location which is specified as a Council-controlled place available for the display of election signs. Irrespective of any changes since the photo was taken, the yellow zone is a general indication where the signs can be placed subject to the controls of the Auckland Council and Auckland Transport <u>Te Ture ā-Rohe mo nga Tohu 2022</u> / Signs Bylaw 2022.


Condition:

 This site has been identified as a closed landfill or potential closed landfill. Refer to the protocol for sign installation and removal in potentially contaminated sites, available on the website.

Note:

• There is no on-street parking in the immediate vicinity of this site.

(C-MT13) Tripoli Road



(C-MT14) West Tamaki Road

