

(C-O1) Abbotts Way / Koraha Street junction



This aerial photograph identifies a location which is specified as a Council-controlled place available for the display of election signs. Irrespective of any changes since the photo was taken, the yellow zone is a general indication where the signs can be placed subject to the controls of the Auckland Council and Auckland Transport <u>Te Ture ā-Rohe mo nga Tohu 2022</u> / Signs Bylaw 2022.

Conditions:

• This site has been identified as a closed landfill or potential closed landfill. Refer to the protocol for sign installation and removal in potentially contaminated sites, available on the website.

(C-O2) Baddeley Avenue



(C-O4) Kepa Road



This aerial photograph identifies a location which is specified as a Council-controlled place available for the display of election signs. Irrespective of any changes since the photo was taken, the yellow zone is a general indication where the signs can be placed subject to the controls of the Auckland Council and Auckland Transport <u>Te Ture ā-Rohe mo nga Tohu 2022</u> / Signs Bylaw 2022.

Conditions:

• This site has been identified as a V-Shaped sign site.

(C-O5) Ngahue Drive



This aerial photograph identifies a location which is specified as a Council-controlled place available for the display of election signs. Irrespective of any changes since the photo was taken, the yellow zone is a general indication where the signs can be placed subject to the controls of the Auckland Council and Auckland Transport <u>Te Ture ā-Rohe mo nga Tohu 2022</u> / Signs Bylaw 2022.

Conditions:

- Signs must be placed at least 2m from the kerb block.
- The yellow area starts 100 metres east of Abbotts Road / Lunn Avenue and extends to the western terminus of Magma Crescent.

(C-O6) Reihana Street



This aerial photograph identifies a location which is specified as a Council-controlled place available for the display of election signs. Irrespective of any changes since the photo was taken, the yellow zone is a general indication where the signs can be placed subject to the controls of the Auckland Council and Auckland Transport <u>Te Ture ā-Rohe mo nga Tohu 2022</u> / Signs Bylaw 2022.

Conditions:

• Signs must be placed at least 2m from the kerb block.



(C-O7) Reihana Street / Tautari Street junction

(C-O8) Riddell Road



This aerial photograph identifies a location which is specified as a Council-controlled place available for the display of election signs. Irrespective of any changes since the photo was taken, the yellow zone is a general indication where the signs can be placed subject to the controls of the Auckland Council and Auckland Transport <u>Te Ture ā-Rohe mo nga Tohu 2022</u> / Signs Bylaw 2022.

Conditions:

• This site has been identified as a closed landfill or potential closed landfill. Refer to the protocol for sign installation and removal in potentially contaminated sites, available on the website.

(C-O9) Shore Road



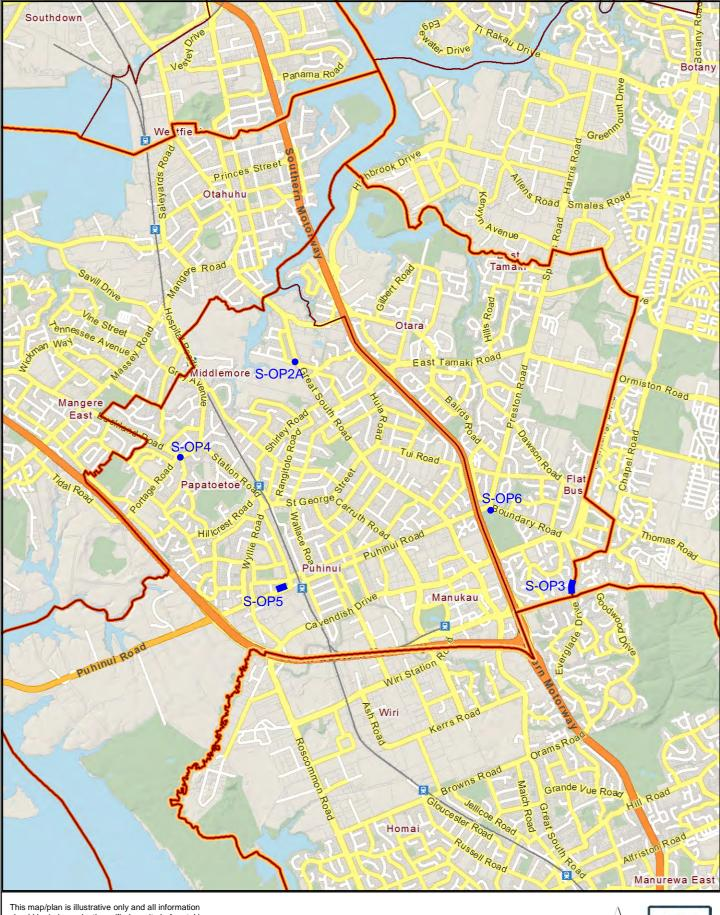
This aerial photograph identifies a location which is specified as a Council-controlled place available for the display of election signs. Irrespective of any changes since the photo was taken, the yellow zone is a general indication where the signs can be placed subject to the controls of the Auckland Council and Auckland Transport <u>Te Ture ā-Rohe mo nga Tohu 2022</u> / Signs Bylaw 2022.

Conditions:

- This site has been identified as a closed landfill or potential closed landfill. Refer to the protocol for sign installation and removal in potentially contaminated sites, available on the website.
- This site has been identified as a V-Shaped sign site.

(C-O11) Upland Road / Orakei Road





I his map/pian is illustrative only and all information should be independently verified on site before taking any action.Copyright Auckland Council. Boundary information from LINZ (Crown Copyright Reserved). Whilst due care has been taken, Auckland Council gives no warranty as to the accuracy and completeness of any information on this map/plan and accepts no liability for any error, omission or use of the information. Height datum: Auckland 1946.

Otara-Papatoetoe election sites



Scale @ A4 1:50000

Existing Site

Created: Monday, 25 January 2016,3:45:23 p.m.



(S-OP2A) Grange Road / Great South Road junction

(S-OP3) Hollyford Drive




This aerial photograph identifies a location which is specified as a Council-controlled place available for the display of election signs. Irrespective of any changes since the photo was taken, the yellow zone is a general indication where the signs can be placed subject to the controls of the Auckland Council and Auckland Transport <u>Te Ture ā-Rohe mo nga Tohu</u> 2022 / Signs Bylaw 2022.


Conditions:

- This site has been identified as a V-shaped sign site.
- Signs must be placed at least 2m from the kerb block.

(S-OP4) Portage Road



(S-OP5) Puhinui Road



This aerial photograph identifies a location which is specified as a Council-controlled place available for the display of election signs. Irrespective of any changes since the photo was taken, the yellow zone is a general indication where the signs can be placed subject to the controls of the Auckland Council and Auckland Transport <u>Te Ture ā-Rohe mo nga Tohu</u> 2022 / Signs Bylaw 2022.

Conditions:

• This site has been identified as a V-shaped sign site.

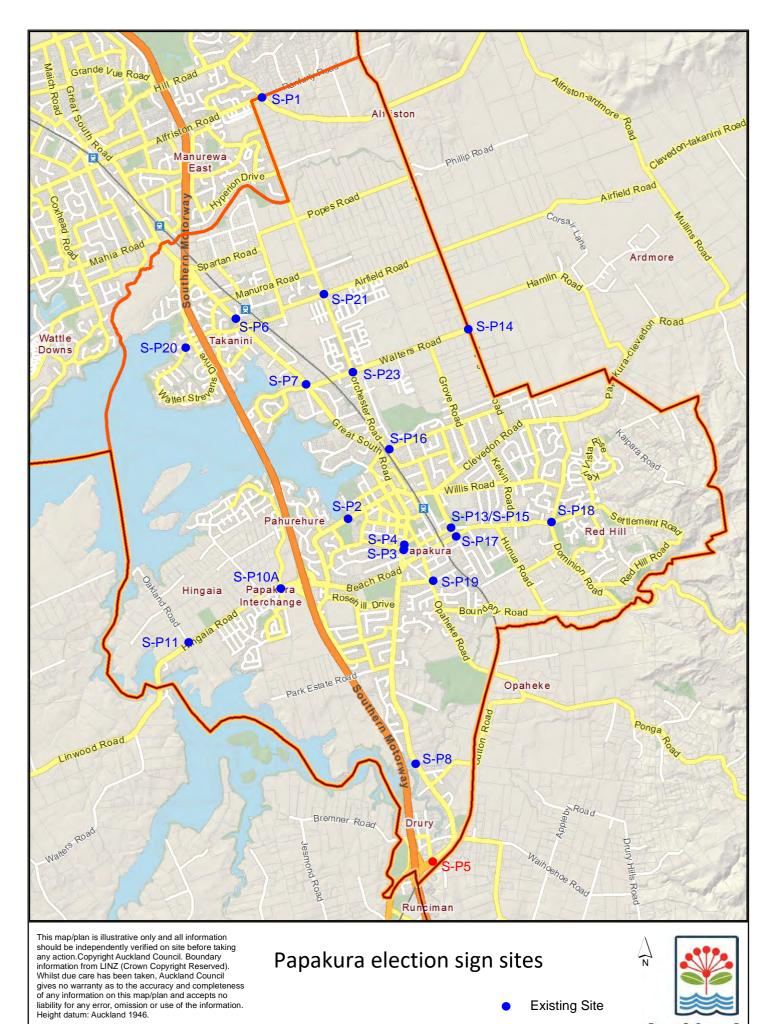
(S-OP6) Reagan Road



This aerial photograph identifies a location which is specified as a Council-controlled place available for the display of election signs. Irrespective of any changes since the photo was taken, the yellow zone is a general indication where the signs can be placed subject to the controls of the Auckland Council and Auckland Transport <u>Te Ture ā-Rohe mo nga Tohu</u> 2022 / Signs Bylaw 2022.

Conditions:

- This site has been identified as a V-shaped sign site.
- Signs must be placed as to avoid obstruction with the Parks sign located in the gap between the two yellow zones.



Scale @ A4 1:50000

Suspended Site Auckland Council

Created: Thursday, 24 December 2015,10:21:01 a.m.

(S-P1) Alfriston Road



This aerial photograph identifies a location which is specified as a Council-controlled place available for the display of election signs. Irrespective of any changes since the photo was taken, the yellow zone is a general indication where the signs can be placed subject to the controls of the Auckland Council and Auckland Transport <u>Te Ture ā-Rohe mo nga Tohu</u> 2022 / Signs Bylaw 2022.

Conditions:

• This site has been identified as a V-shaped sign site.

(S-P2) Elliot Street




This aerial photograph identifies a location which is specified as a Council-controlled place available for the display of election signs. Irrespective of any changes since the photo was taken, the yellow zone is a general indication where the signs can be placed subject to the controls of the Auckland Council and Auckland Transport <u>Te Ture ā-Rohe mo nga Tohu</u> 2022 / Signs Bylaw 2022.

Conditions:

- This site has been identified as a closed landfill or potential closed landfill. Refer to the protocol for sign installation and removal in potentially contaminated sites, available on the website.
- This site has been identified as a V-shaped sign site.

(S-P3) Great South Road (1 of 6)




This aerial photograph identifies a location which is specified as a Council-controlled place available for the display of election signs. Irrespective of any changes since the photo was taken, the yellow zone is a general indication where the signs can be placed subject to the controls of the Auckland Council and Auckland Transport <u>Te Ture ā-Rohe mo nga Tohu</u> 2022 / Signs Bylaw 2022.

Conditions:

• Signs must be placed to face eastbound traffic exiting South Street.

(S-P4) Great South Road (2 of 6)






(S-P5) Great South Road (3 of 6) – SUSPENDED

This site has been suspended for the Local Body Election in 2022 due to the location being used for the storage of construction materials.

(S-P6) Great South Road (4 of 6)



(S-P7) Great South Road (5 of 6)



(S-P8) Great South Road (6 of 6)



(S-P10A) Hingaia Road



This aerial photograph identifies a location which is specified as a Council-controlled place available for the display of election signs. Irrespective of any changes since the photo was taken, the yellow zone is a general indication where the signs can be placed subject to the controls of the Auckland Council and Auckland Transport <u>Te Ture ā-Rohe mo nga Tohu</u> 2022 / Signs Bylaw 2022.

Conditions:

- Signs must be placed at least 3 m adjacent from footpath so that it's not blocking the existing sign.
- Signs must not be similar to or the same as any traffic control device in its shape and colour, or liable to be mistaken for a traffic control device.
- Signs must be at least 20m from the intersection
- Signs must not exceed 3m from ground level and the bottom edge must not be less than 0.5m from ground level.




(S-P11) Hingaia Road / Oakland Road junction

This aerial photograph identifies a location which is specified as a Council-controlled place available for the display of election signs. Irrespective of any changes since the photo was taken, the yellow zone is a general indication where the signs can be placed subject to the controls of the Auckland Council and Auckland Transport <u>Te Ture ā-Rohe mo nga Tohu</u> 2022 / Signs Bylaw 2022.

Conditions:

• Signs must be placed at least 5m from the carriageway.

(S-P13) Marne Road





(S-P14) Mill Road / Walters Road / Cosgrave Road junction

(S-P15) Onslow Road



(S-P16) Porchester Road



(S-P17) Settlement Road





(S-P18) Settlement Road / Dominion Road junction

(S-P19) Short Street



(S-P20) Walter Strevens Drive / Emory Drive junction



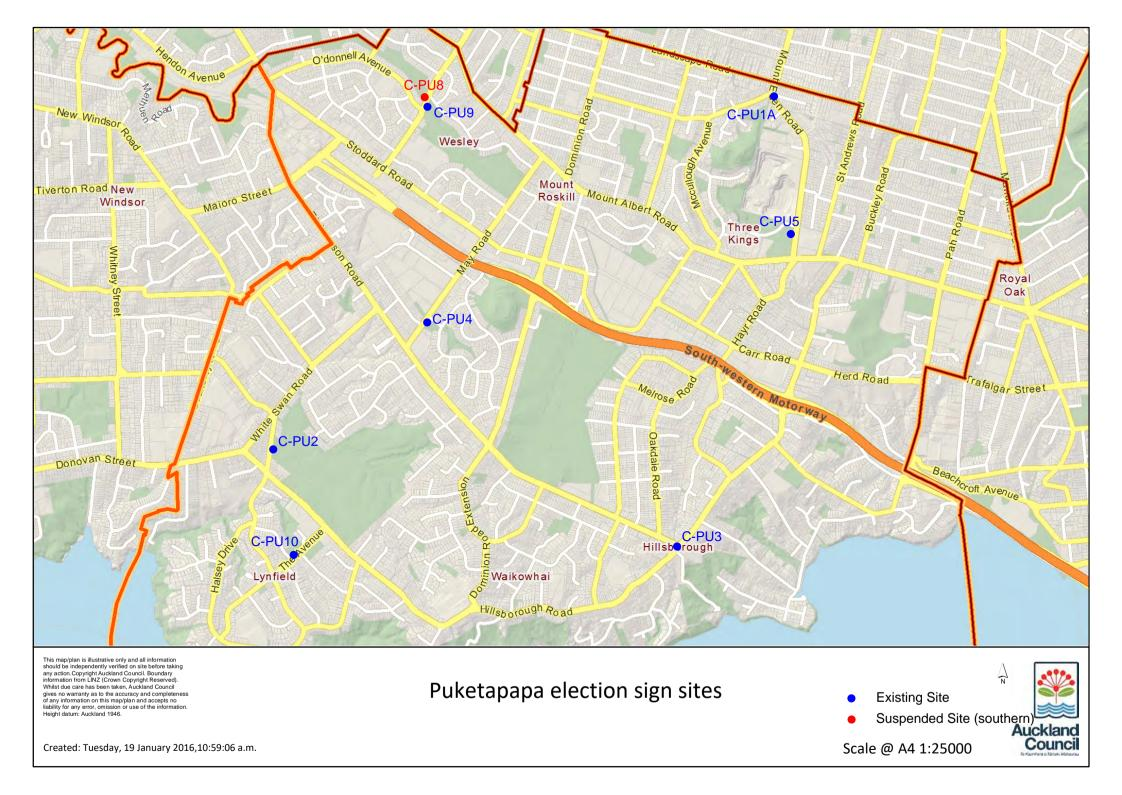
(S-P21) Airfield Road / Porchester Road junction



This aerial photograph identifies a location which is specified as a Council-controlled place available for the display of election signs. Irrespective of any changes since the photo was taken, the yellow zone is a general indication where the signs can be placed subject to the controls of the Auckland Council and Auckland Transport <u>Te Ture ā-Rohe mo nga Tohu</u> 2022 / Signs Bylaw 2022.

Condition:

• Signs must be placed at least 5m away from the road seal.



(C-PU1A) Duke Street / Rewa Road / Mount Eden Road junction



(C-PU2) Griffen Park Road



This aerial photograph identifies a location which is specified as a Council-controlled place available for the display of election signs. Irrespective of any changes since the photo was taken, the yellow zone is a general indication where the signs can be placed subject to the controls of the Auckland Council and Auckland Transport <u>Te Ture ā-Rohe mo nga Tohu 2022</u> / Signs Bylaw 2022.

Conditions:

• This site has been identified as a V-Shaped sign site.


(C-PU3) Hillsborough Road




(C-PU4) May Road



(C-PU5) Mount Eden Road





(C-PU8) Sandringham Road Extension (1 of 2)

(C-PU8) Sandringham Road Extension (1 of 2) – southern area SUSPENDED



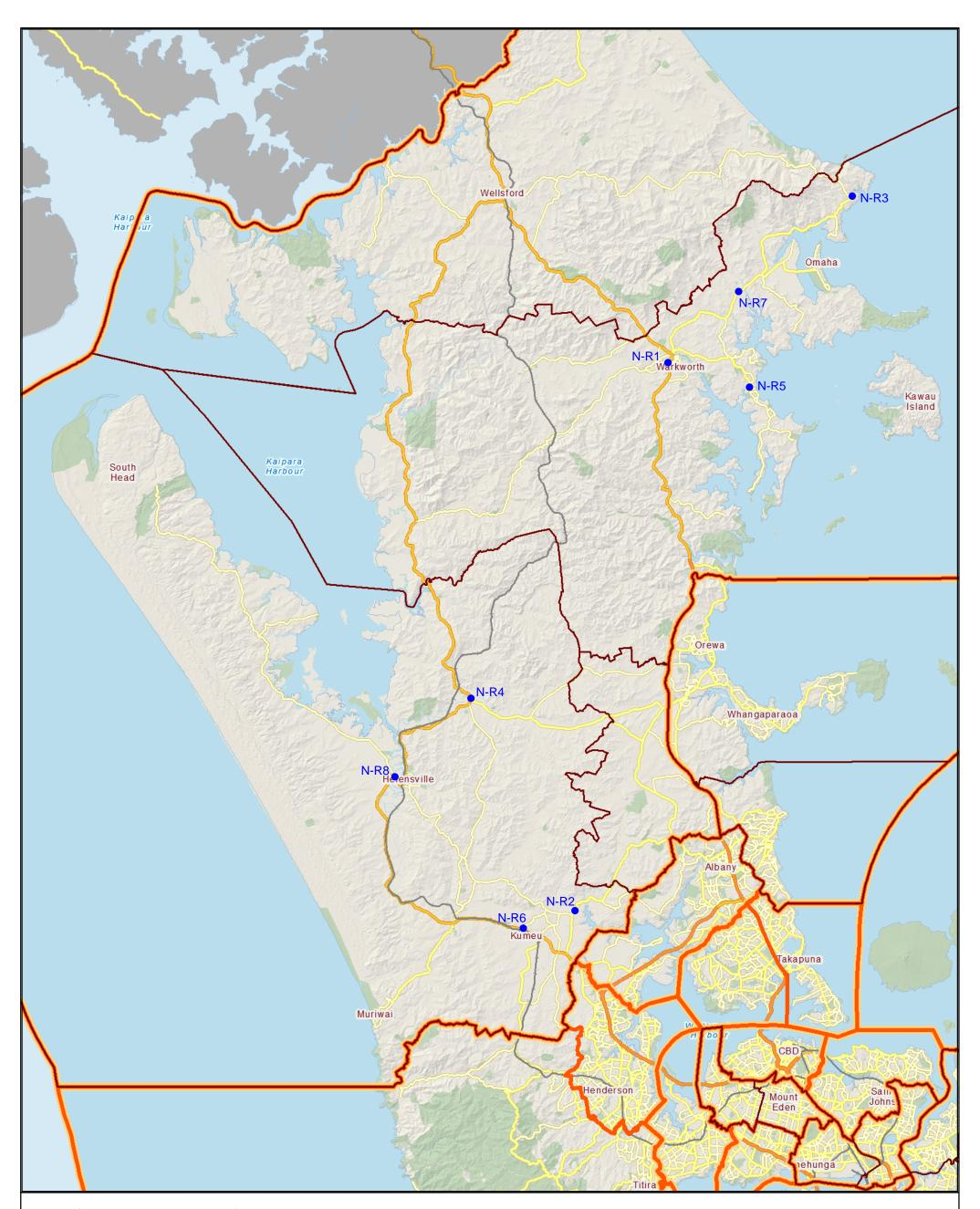
The southern yellow area has been suspended for the Local Government Election in 2022 due to construction occurring on the site.



(C-PU9) Sandringham Road Extension (2 of 2)

(C-PU10) The Avenue





This map/plan is illustrative only and all information should be independently verified on site before taking any action.Copyright Auckland Council. Boundary information from LINZ (Crown Copyright Reserved). Whilst due care has been taken, Auckland Council gives no warranty as to the accuracy and completeness of any information on this map/plan and accepts no liability for any error, omission or use of the information. Height datum: Auckland 1946.

Rodney election sign sites

• Existing Site




 \bigcap_{N}

Scale @ A3 1:250000

Created: Tuesday, 19 April 2016,5:20:03 p.m.

(N-R1) Brown Road



(N-R2) Coatesville-Riverhead Highway



This aerial photograph identifies a location which is specified as a Council-controlled place available for the display of election signs. Irrespective of any changes since the photo was taken, the yellow zone is a general indication where the signs can be placed subject to the controls of the Auckland Council and Auckland Transport <u>Te Ture ā-Rohe mo nga Tohu</u> 2022 / Signs Bylaw 2022.

Conditions:

• This site has been identified as a V-shaped sign site.

(N-R3) Hauraki Road



(N-R4) Kaipara Coast Highway



(N-R5) Mahurangi East Road



(N-R6) Main Road



(N-R7) Matakana Road



(N-R8) Mill Road

