11 Aronga / Definitions

Unless the context clearly indicates otherwise, the following terms, as used in the plan, have the meanings set out below.

Abandon	Means to cease to support or to give up completely.
Animal	Any mammal, bird, fish, reptile or other vertebrate; any insect or other invertebrate. Any living organism, except a plant, microorganism or a human being. Includes any egg, larva, pupa or other reproductive material.
Animal pest	An animal declared a pest in a national or regional pest management plan.
Biodiversity	The variability among living organisms from all habitats, including terrestrial, marine and other aquatic ecosystems and the ecological systems of which they are part of. This includes diversity within species, between species and of ecosystems.
Biodiversity focus area	Biodiversity focus areas are specific sites or spatial areas that have been identified by Auckland Council's Biodiversity Group to assist in conserving examples of the full range of indigenous ecosystems and species that are found in the region. Biodiversity focus areas are non-statutory, but enable Council to prioritise its effort and spend on ecosystem management activities to retain a representative range of the region's ecosystems.
Breed	For the purposes of this plan, means to breed, propagate or otherwise multiply the pest.
Building	A temporary or permanent movable or immovable structure (including a structure intended for occupation by people, animals, machinery, or chattels) and includes a vehicle or motor vehicle (including a vehicle or motor vehicle as defined in section 2(1) of the Land Transport Act 1998) that is immovable and is occupied by people on a permanent or long-term basis (Building Act 2004).
Biological control	Applying a natural enemy that will prey upon or adversely affect a pest with the intention of reducing the level of infestation of the pest.
Commercial transport operator	Commercial transport operators moving goods or people to or among islands in the Hauraki Gulf Controlled Area. Includes, but is not limited to, operators transporting by ferry, commercial ship, aircraft, or hirage of kayaks or other recreational craft.
Communicate	For the purposes of this plan, means to move from one location to another.
Container	For the purposes of this plan, container includes but is not limited to any kayak, chilli bin, bucket or other vessel in which sea water may be transported.

Costs and benefits	Costs and benefits of any kind, whether monetary or non-monetary, and whether quantifiable or non-quantifiable.
Craft	For the purposes of this plan, craft means (i) an aircraft, ship, boat, or other machine or vessel used or able to be used for the transport of people or goods, or both, by air or sea; and (ii) an oil rig; and (iii) a structure or installation that is transported by being towed through the sea.
Critically endangered	For the purposes of this plan, means any species classified as nationally or regionally 'Critical' according to New Zealand Threat Classification System criteria.
Destroy	For the purposes of the rules in this plan, means to kill or dispose of in a manner that will not allow the pest to reinfest an area.
Disease	A disease is an impairment of the normal state of an organism that interrupts or modifies its vital functions. All species of plants, wild and cultivated alike are subject to disease.
Distribute	To propagate, offer for sale or sell, transport, release or in any way spread a pest, whether for commercial gain or not. Distribution has a corresponding meaning.
Ecosystem	A dynamic complex of plant, animal and microorganism communities and their non-living environment, interacting as a functional unit.
Effective containment	Conditions under which the subject would not reasonably be expected to escape into a wild state.
Effects	Unless the context otherwise requires, the term 'effects' (a) includes the following, regardless of scale, intensity, duration or frequency: (i) a positive or adverse effect; and (ii) a temporary or permanent effect; and (iii) a past, present or future effect; and (iv) a cumulative effect that arises over time or in combination with other effects; and (b) also includes the following: (i) a potential effect of high probability; and (ii) a potential effect of low probability that has a high potential impact.

Enclosed water body	For the purposes of this plan, means a water body that is entirely separated from any other water body, such that any contents of the water body would not reasonably be expected to reach any other water body without human assistance. For completeness, this means there must not be any water courses entering or exiting the water body, and the water body must be situated in such a position that inundation by flooding of nearby water bodies would not reasonably be expected.
Environment	Includes:
	(a) ecosystems and their constituent parts, including people and their communities; and
	(b) all natural and physical resources; and
	(c) amenity values; and
	(d) the aesthetic, cultural, economic and social conditions that affect or are affected by any matter referred to in paragraphs(a) to (c).
Eradication	To reduce the infestation level of a pest to zero levels in an area in the short to medium term.
Exclusion	To prevent the establishment of a pest or group of pests.
Exotic plant	Introduced plants that are not native to New Zealand.
Fish (v)	For the purpose of rules in Section 7.7.3 to fish means to catch, take or harvest any pest fish and includes:
	(a) any other activity that may reasonably be expected to result in the catching, taking or harvesting of any pest fish; or
	(b) any attempt to catch, take or harvest any pest fish.
Hauraki Gulf Controlled Area	That part of the Hauraki Gulf Controlled Area within the Auckland region.
Incursion	A recent occurrence of a plant or animal species previously unknown in the given area. Usually refers to highly invasive species.
Management agency	The body specified as the management agency in a pest management plan or a pathway management plan.
National Pest Plant Accord	A cooperative agreement between Nursery and Garden Industry New Zealand, regional councils and government departments with biosecurity responsibilities, to prevent the sale and/or distribution of specified pest plants where horticultural trade is the most significant way of spreading the plant in New Zealand.

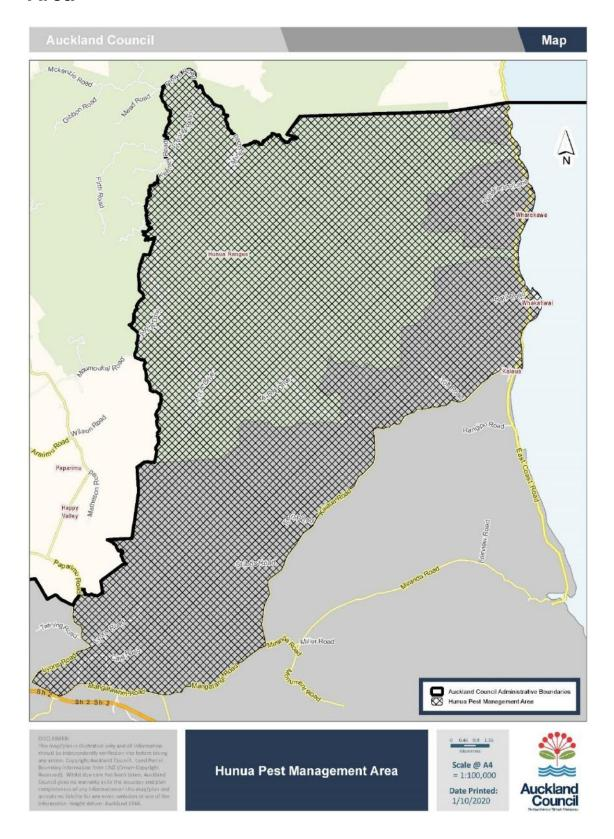
National Policy Direction	The direction approved under section 57 of the Biosecurity Act 1993. Its purpose is to ensure pest management plans provide the best use of available resources and align with one another, when necessary. See section 2 and Part 5 of that Act.
Occupier	(a) in relation to any place physically occupied by any person, means that person; and(b) in relation to any other place, means the owner of the place; and
	(c) in relation to any place, includes any agent, employee, or other person, acting or apparently acting in the general management or control of the place.
Organism	Organism:
	(a) does not include a human being or a genetic structure derived from a human being;
	(b) includes a microorganism;
	(c) subject to paragraph (a), includes a genetic structure that is capable of replicating itself (whether that structure comprises all or only part of an entity, and whether it comprises all or only part of the total genetic structure of an entity);
	 (d) includes an entity (other than a human being) declared by the Governor-General by Order in Council to be an organism for the purposes of the Biosecurity Act 1993;
	(e) includes a reproductive cell or developmental stage of an organism;
	(f) includes any particle that is a prion.
Pathogen	An infectious agent such as a virus, bacterium, prion, fungus, viroid or parasite that causes disease in its host. The host may be an animal, a plant, a fungus or even another microorganism.
Pest	An organism specified as a pest in a national or regional pest management plan.
Pest plant	A plant that has been declared a pest in a national or regional pest management plan.
Priority lake	Sites included in the statutory programmes set out in section Error! Reference source not found. of this plan, namely Rototoa and Tomarata.
Progressive containment	To contain or reduce the geographic distribution of a pest to an area over time.

Propagation	To grow new plants from seeds or from pieces cut from an existing plant, or to make a plant produce more plants.
Plant	Any grass, tree, shrub, herb, flower, nursery stock, culture, vegetable, or other vegetation, and also includes the fruit, seed, spore, portion or product of any plant. Includes all aquatic plants.
Rail	Any rail corridor, whether in active use or not, as defined by the parcel boundary.
Region	As determined by the Local Government Act 2002: (a) means the region of a regional council; (b) includes the district of a territorial authority, if the territorial authority is a unitary authority.
Regional Pathway Management Plan	A plan for the prevention or management of the spread of harmful organisms made under Part 5 of the Biosecurity Act 1993. See the interpretation and Part 5 of that Act.
Regional Pest Management Plan	A regional plan for the eradication or effective management of a particular pest or pests made under Part 5 of the Biosecurity Act 1993. See the interpretation and Part 5 of that Act.
Release	For the purpose of this plan, means to set at liberty or allow to go at large, whether or not the act is deliberate or is a result of negligence or lack of care by the person having the pest organism in his ownership or care.
Rule	A rule included in a pest management plan in accordance with section 73 of the Biosecurity Act 1993. A breach of a rule constitutes an offence under the Biosecurity Act 1993.
Rural Auckland	For the purpose of this plan, means that part of the region designated rural by the Rural Urban Boundary as mapped in the Auckland Unitary Plan https://unitaryplanmaps.aucklandcouncil.govt.nz/upviewer/.
Rural Urban Boundary	The boundary which defines the extent of urban development and the areas to be kept as rural areas in the Auckland region, as mapped in the Auckland Unitary Plan: https://unitaryplanmaps.aucklandcouncil.govt.nz/upviewer/.
Secure containment	Means to keep an organism in a facility or structure that effectively prevents the escape or passage of that organism.

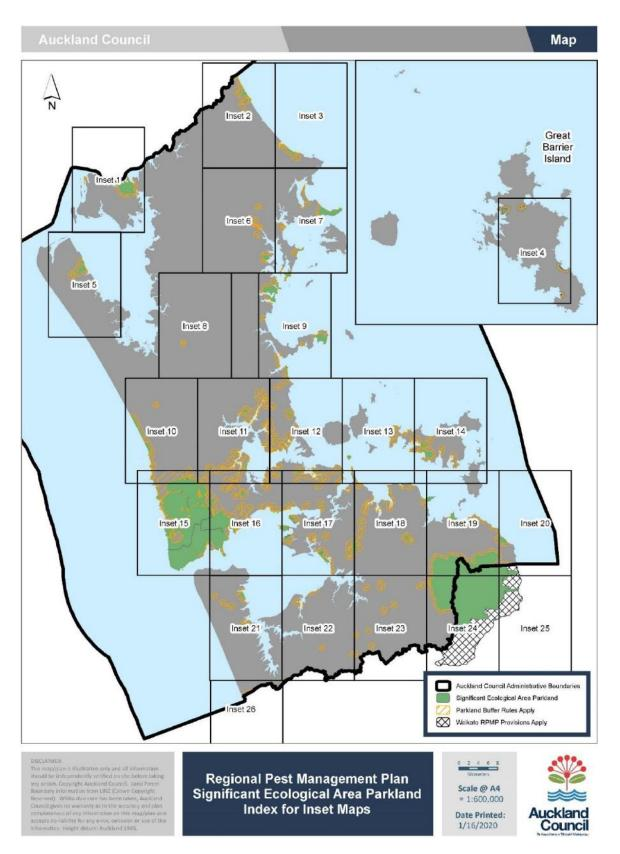
Sell	Includes barter; and also includes offering, exposing, or attempting to sell, or having in possession for sale, or sending or delivery for sale, causing or allowing to be sold, offered, or exposed for sale, and also includes any disposal whether for valuable consideration or not. 'Sale' has a corresponding meaning.
Significant Ecological Area	Areas of significant indigenous vegetation or significant habitats of indigenous fauna located either on land or in freshwater environments. In order to maintain indigenous biodiversity these areas are protected from the adverse effects of subdivision, use and development under the Unitary Plan https://unitaryplanmaps.aucklandcouncil.govt.nz/upviewer/. https://unitaryplanmaps.aucklandcouncil.govt.nz/upviewer/.
Site-led pest programme	A pest programme that contains, reduces or controls the pest(s) within a place to an extent that protects the values of that place.
Species	For the purpose of this plan, a species includes all cultivars, varieties and forms of that species, unless otherwise stated; but excludes any hybrids of that species with another species, unless otherwise stated.
Sustained control	To provide for the ongoing control of a pest to reduce its impacts on values and its spread to other properties.
Threatened	For the purposes of this plan, means any species classified as nationally or regionally 'Threatened' according to New Zealand Threat Classification System criteria. For completeness, this includes sub-categories 'Critical', 'Endangered' and 'Vulnerable'.
Transport corridor	Any road or rail corridor, as defined above.
Untreated kauri plant material	Any part of any living kauri plant including but not limited to wood, bark, leaves, seeds, or any part of any dead kauri plant that has not been subject to timber processing. Untreated timber also includes woodchips and sawdust.
Urban Auckland	Means that part of the region designated urban by the Rural Urban Boundary as mapped in the Auckland Unitary Plan maps https://unitaryplanmaps.aucklandcouncil.govt.nz/upviewer/.

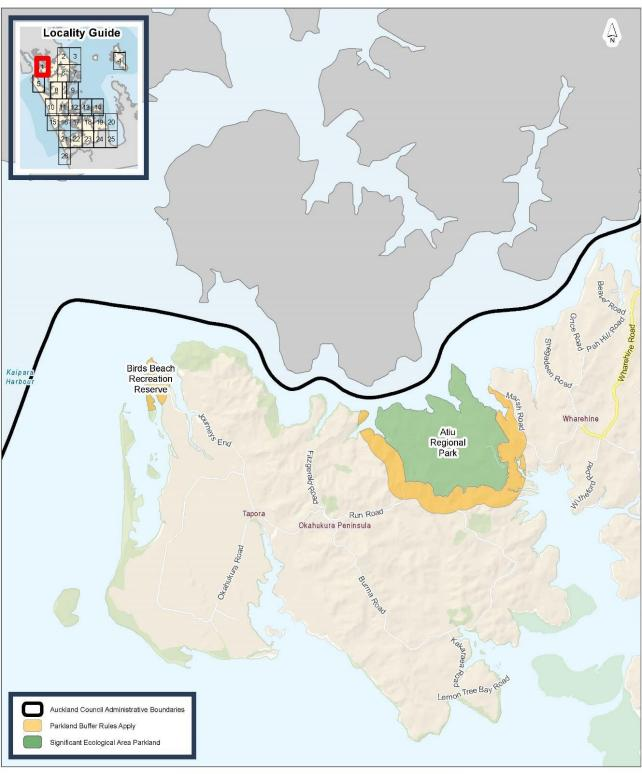


Āpitihanga 1 Te Takiwā o Kohukohunui m₅ te whakahaere kaupapa koiora orotā / Appendix 1 Hunua Pest Management Area



Āpitihanga 2 Whenua Papa Rēhia me ōna Rohe Hauropi Hiranga / Appendix 2 Parkland with Significant Ecological Areas

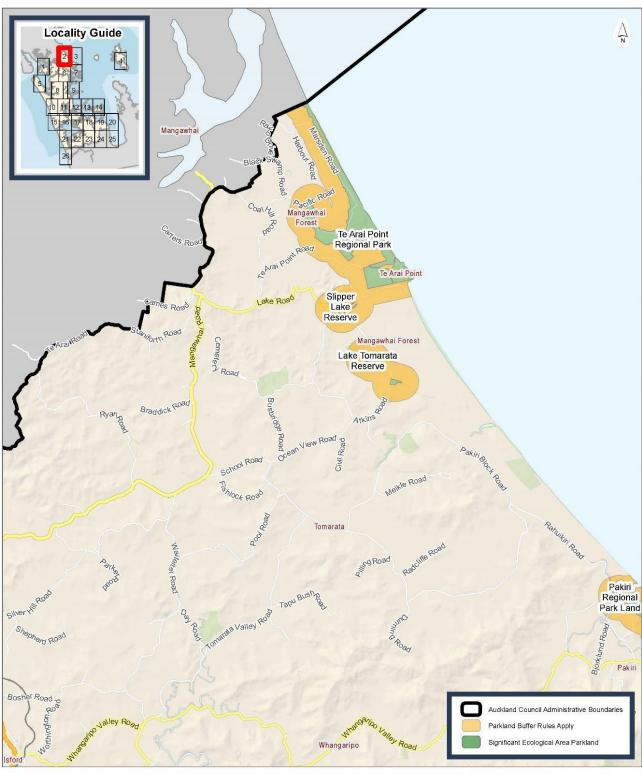




DISCLAIMER:
This map/plan is illustrative only and all information should be independently verified on site before taking any action. Copyright Auckland Council. Land Parcel Boundary information from LINZ (Crown Copyright Reserved). Whilst due care has been taken, Auckland Council gives no warranty as to the accuracy and plan completeness of any information on this map/plan and accepts no liability for any error, omission or use of the information. Height datum: Auckland 1946.



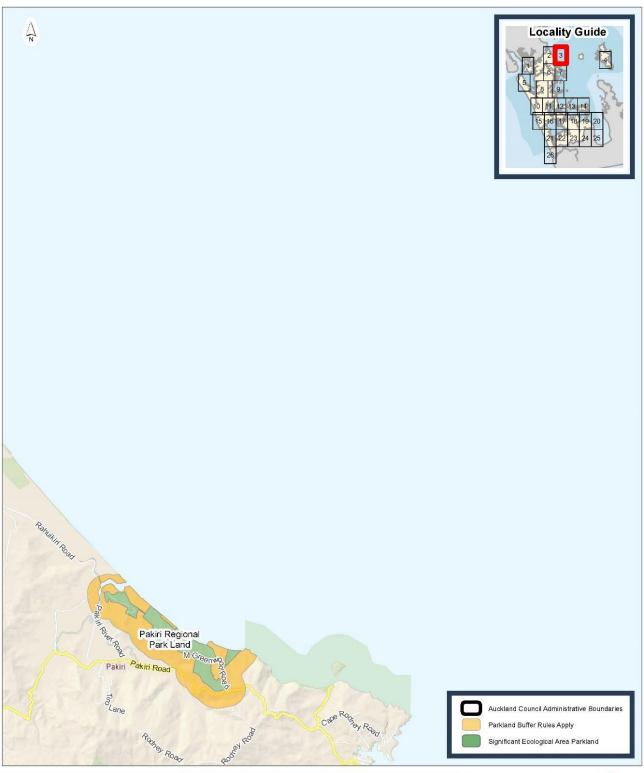




DISCLAIMER:
This map/plan is illustrative only and all information should be independently verified on site before taking any action. Copyright Auckland Council. Land Parcel Boundary information from LINZ (Crown Copyright Reserved). Whilst due care has been taken, Auckland Council gives no warranty as to the accuracy and plan completeness of any information on this map/plan and accepts no liability for any error, omission or use of the information. Height datum: Auckland 1946.



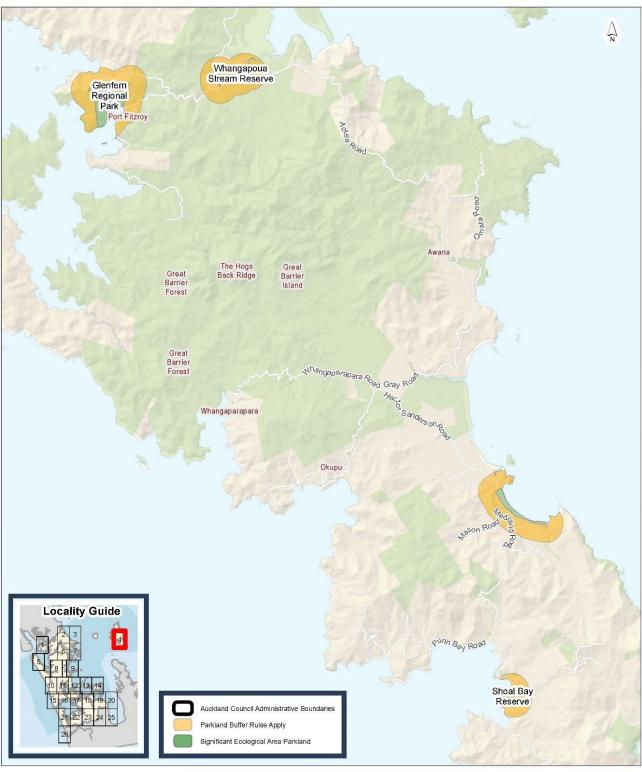




DISCLAIMER:
This map/plan is illustrative only and all information should be independently verified on site before taking any action. Copyright Auckland Council. Land Parcel Boundary information from LINZ (Crown Copyright Reserved). Whilst due care has been taken, Auckland Council gives no warranty as to the accuracy and plan completeness of any information on this map/plan and accepts no liability for any error, omission or use of the information. Height datum: Auckland 1946.







DISCLAIMER:
This map/plan is illustrative only and all information should be independently verified on site before taking any action. Copyright Auckland Council. Land Parcel Boundary information from LINZ (Crown Copyright Reserved). Whilst due care has been taken, Auckland Council gives no warranty as to the accuracy and plan completeness of any information on this map/plan and accepts no liability for any error, omission or use of the information. Height datum: Auckland 1946.



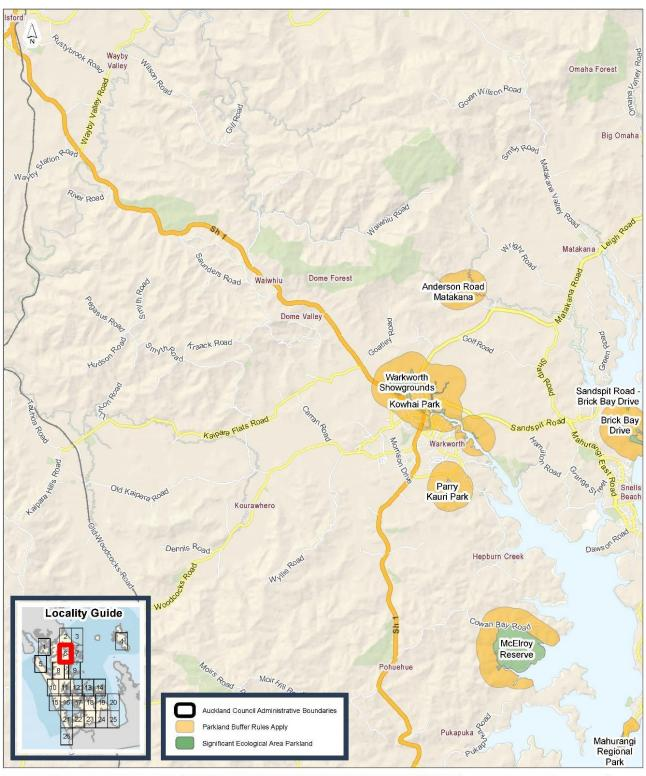




DISCLAIMER:
This map/plan is illustrative only and all information should be independently verified on site before taking any action. Copyright Auckland Council. Land Parcel Boundary information from LINZ (Crown Copyright Reserved). Whilst due care has been taken, Auckland Council gives no warranty as to the accuracy and plan completeness of any information on this map/plan and accepts no liability for any error, omission or use of the information. Height datum: Auckland 1946.



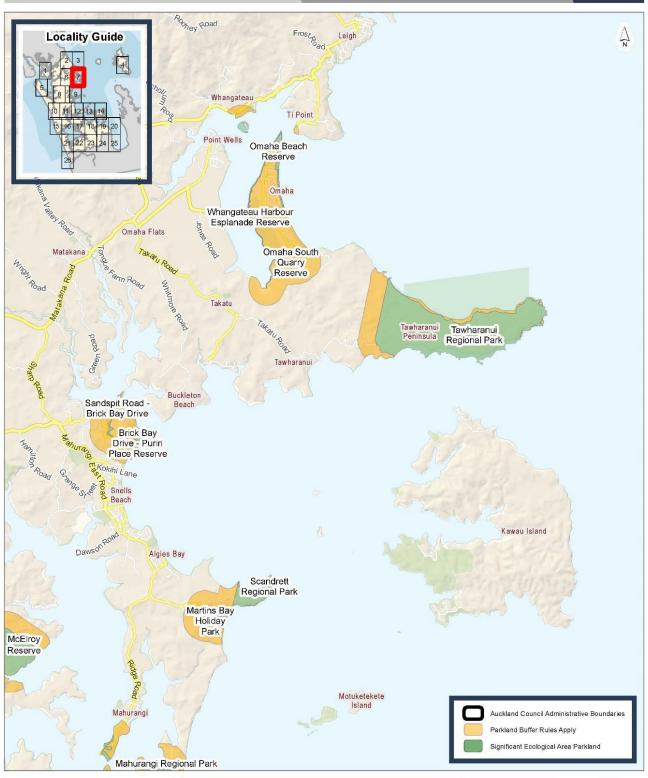




DISCLAIMER:
This map/plan is illustrative only and all information should be independently verified on site before taking any action. Copyright Auckland Council. Land Parcel Boundary information from LINZ (Crown Copyright Reserved). Whilst due care has been taken, Auckland Council gives no warranty as to the accuracy and plan completeness of any information on this map/plan and accepts no liability for any error, omission or use of the information. Height datum: Auckland 1946.



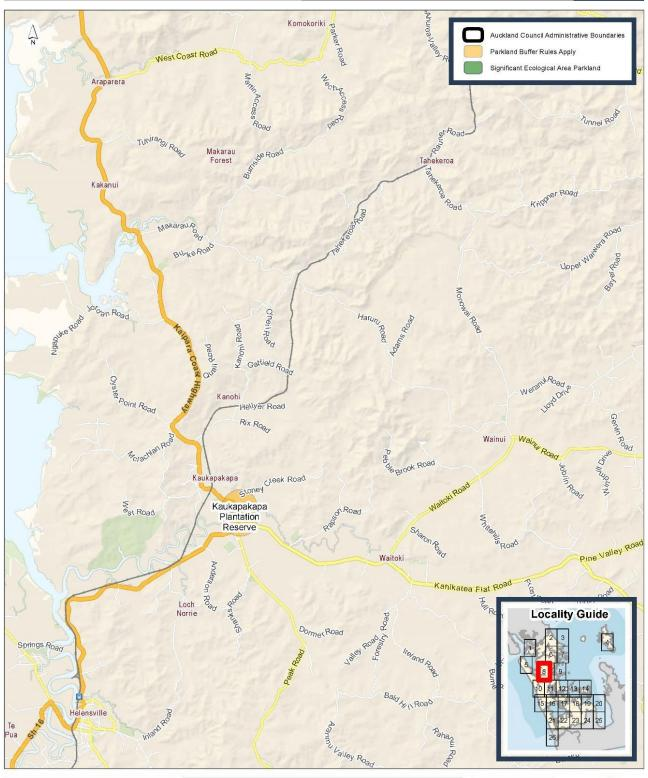




DISCLAIMER:
This map/plan is illustrative only and all information should be independently verified on site before taking any action. Copyright Auckland Council. Land Parcel Boundary information from LINZ (Crown Copyright Reserved). Whilst due care has been taken, Auckland Council gives no warranty as to the accuracy and plan completeness of any information on this map/plan and accepts no liability for any error, omission or use of the information. Height datum: Auckland 1946.







DISCLAIMER:
This map/plan is illustrative only and all information should be independently verified on site before taking any action. Copyright Auckland Council. Land Parcel Boundary information from LINZ (Crown Copyright Reserved). Whilst due care has been taken, Auckland Council gives no warranty as to the accuracy and plan completeness of any information on this map/plan and accepts no liability for any error, omission or use of the information. Height datum: Auckland 1946.



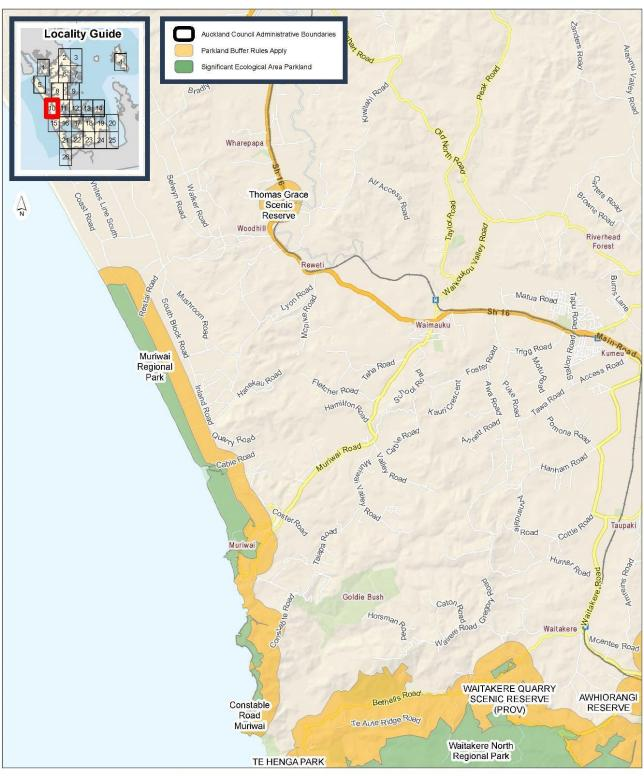




DISCLAIMER:
This map/plan is illustrative only and all information should be independently verified on site before taking any action. Copyright Auckland Council. Land Parcel Boundary information from LINZ (Crown Copyright Reserved). Whilst due care has been taken, Auckland Council gives no warranty as to the accuracy and plan completeness of any information on this map/plan and accepts no liability for any error, omission or use of the information. Height datum: Auckland 1946.







DISCLAIMER:
This map/plan is illustrative only and all information should be independently verified on site before taking any action. Copyright Auckland Council. Land Parcel Boundary information from LINZ (Crown Copyright Reserved). Whilst due care has been taken, Auckland Council gives no warranty as to the accuracy and plan completeness of any information on this map/plan and accepts no liability for any error, omission or use of the information. Height datum: Auckland 1946.





Map



DISCLAIMER:
This map/plan is illustrative only and all information should be independently verified on site before taking any action. Copyright Auckland Council. Land Parcel Boundary information from LINZ (Crown Copyright Reserved). Whilst due care has been taken, Auckland Council gives no warranty as to the accuracy and plan completeness of any information on this map/plan and accepts no liability for any error, omission or use of the information. Height datum: Auckland 1946.



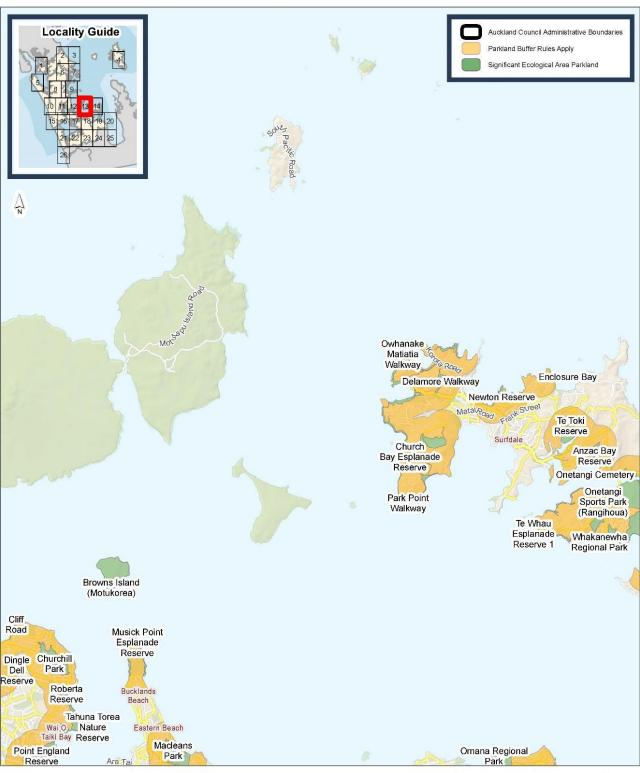




DISCLAIMER:
This map/plan is illustrative only and all information should be independently verified on site before taking any action. Copyright Auckland Council. Land Parcel Boundary information from LIV2 (Crown Copyright Reserved). Whilst due care has been taken, Auckland Council gives no warranty as to the accuracy and plan completeness of any information on this map/plan and accepts no liability for any error, omission or use of the information. Height datum: Auckland 1946.







DISCLAIMER:
This map/plan is illustrative only and all information should be independently verified on site before taking any action. Copyright Auckland Council. Land Parcel Boundary information from LINZ (Crown Copyright Reserved). Whilst due care has been taken, Auckland Council gives no warrantly as to the accuracy and plan completeness of any information on this map/plan and accepts no liability for any error, omission or use of the information. Height datum: Auckland 1946.



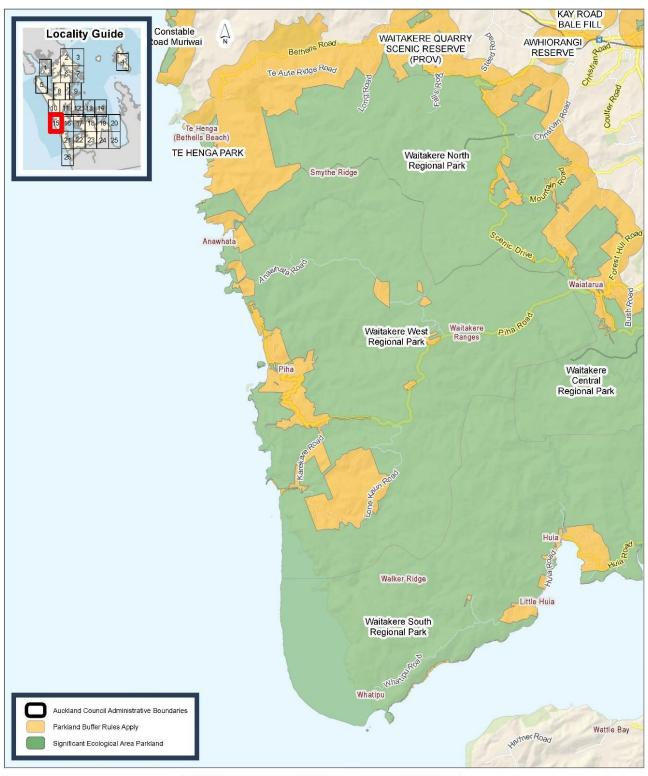




DISCLAIMER:
This map/plan is illustrative only and all information should be independently verified on site before taking any action, Copyright Auckland Council. Land Parcel Boundary information from LINZ (Crown Copyright Reserved). Whilst due care has been taken, Auckland Council gives no warranty as to the accuracy and plan completeness of any information on this map/plan and accepts no liability for any error, omission or use of the information. Height datum: Auckland 1946.





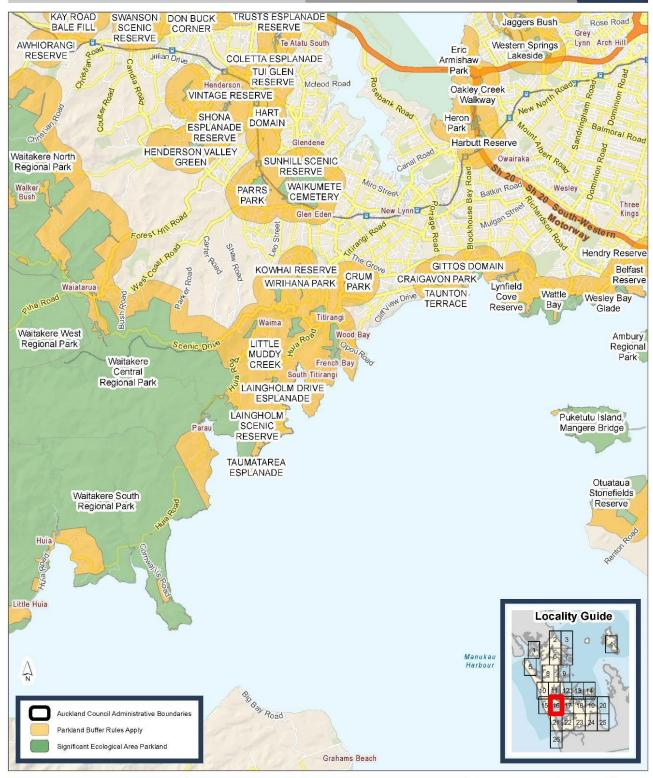


DISCLAIMER:
This map/plan is illustrative only and all information should be independently verified on site before taking any action. Copyright Auckland Council. Land Parcel Boundary information from LINZ (Crown Copyright Reserved). Whilst due care has been taken, Auckland Council gives no warrantly as to the accuracy and plan completeness of any information on this map/plan and accepts no liability for any error, omission or use of the information. Height datum: Auckland 1946.





Map



DISCLAIMER:
This map/plan is illustrative only and all information should be independently verified on site before taking any action. Copyright Auckland Council. Land Parcel Boundary information from LINZ (Crown Copyright Reserved). Whilst due care has been taken, Auckland Council gives no warranty as to the accuracy and plan completeness of any information on this map/plan and accepts no liability for any error, omission or use of the information. Height datum: Auckland 1946.



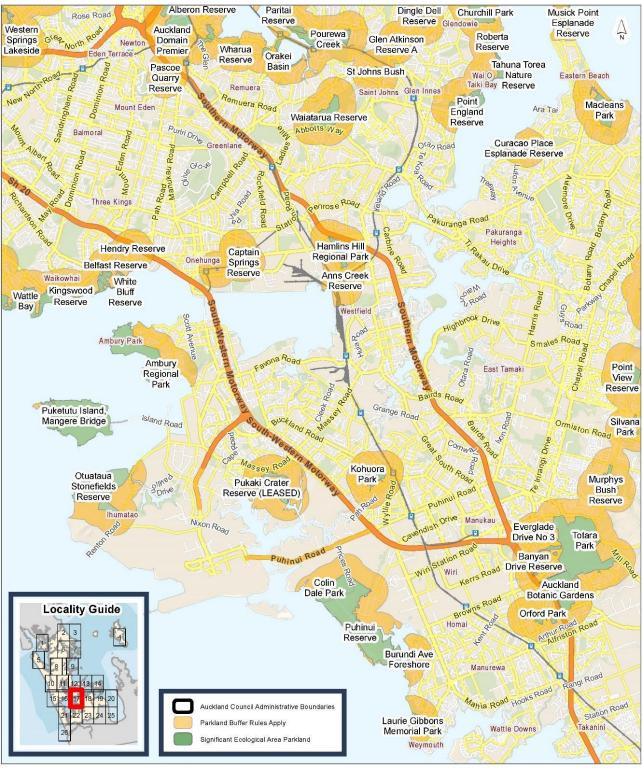


Auckland Council

Map

Alberon Reserve
Paritai

Dingle Dell
Churchill Park
Musick Point



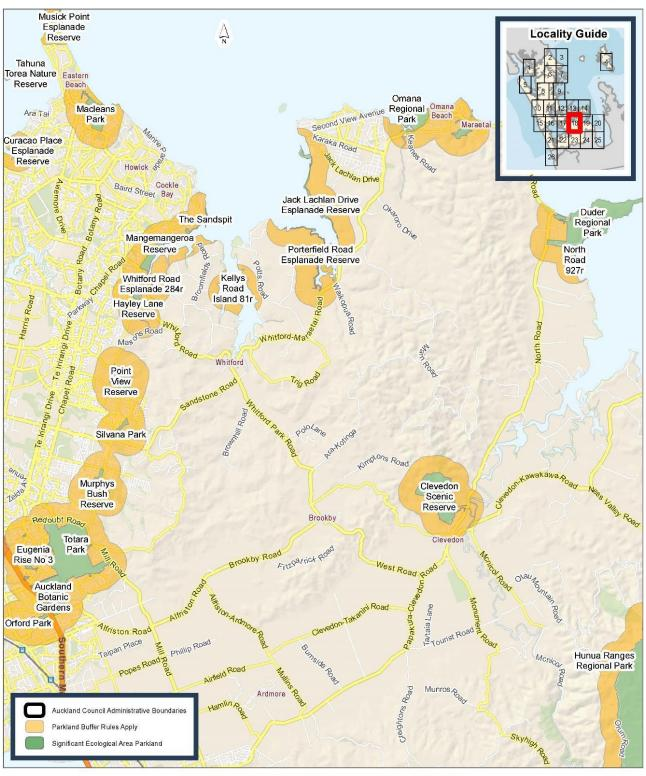
DISCLAUVIER

This map/plan is illustrative only and all information should be independently verified on site before taking any action. Copyright Auckland Council. Land Parcel Boundary information from LINZ (Crown Copyright Reserved). Whilst due care has been taken, Auckland Council gives no warranty as to the accuracy and plan completeness of any information on this map/plan and accepts no liability for any error, omission or use of the information. Height datum: Auckland 1946.





Auckland Council Map

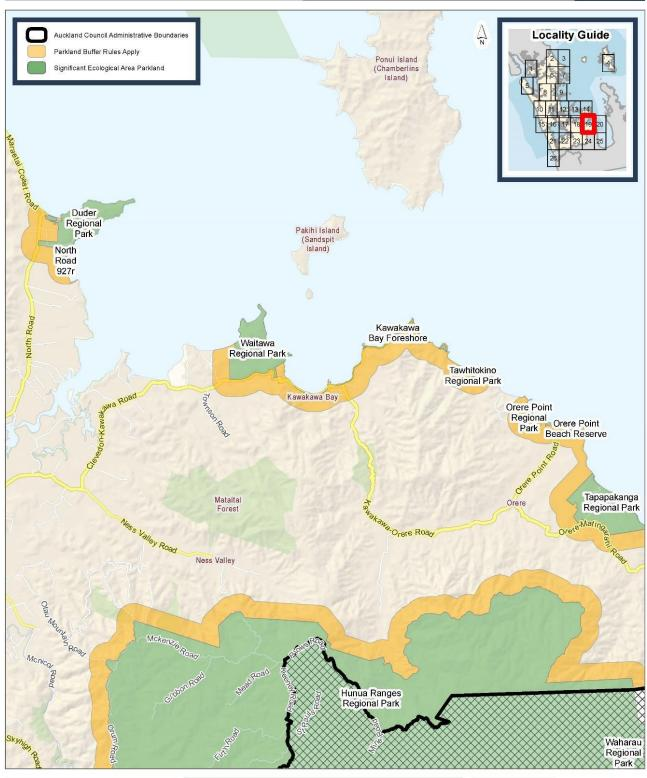


DISCLAIMER

This map/plan is Illustrative only and all information should be independently verified on site before taking any action. Copyright Auckland Council. Land Parcel Boundary information from LINZ (Crown Copyright Reserved). Whils due care has been taken, Auckland Council gives no warranty as to the accuracy and plan completeness of any information on this map/plan and accepts no illability for any error, omission or use of the information. Height datum: Auckland 1946.



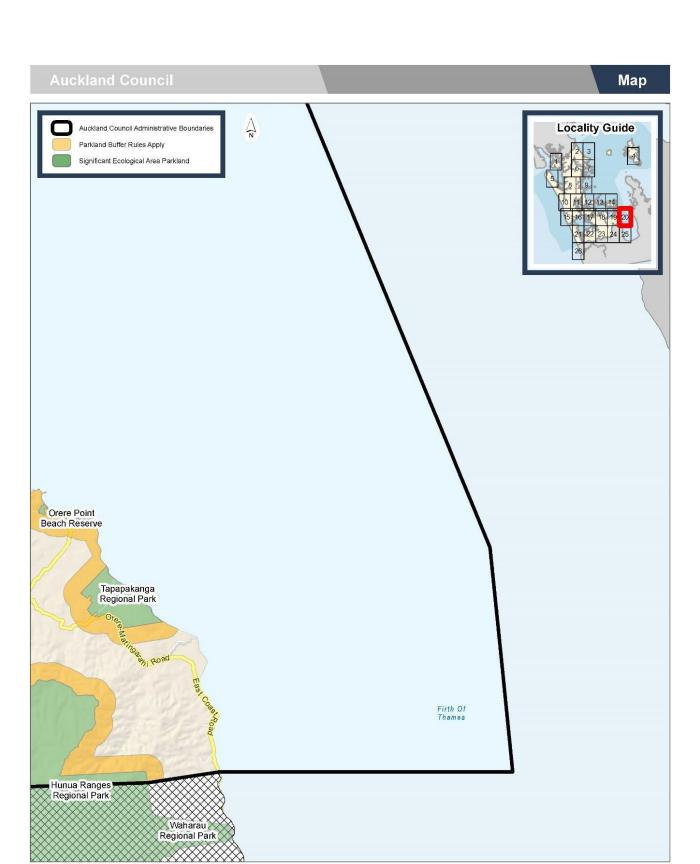




DISCLAIMER:
This map/plan is illustrative only and all information should be independently verified on site before taking any action, Copyright Auckland Council. Land Parcel Boundary information from LINZ (Crown Copyright Reserved). Whilst due care has been taken, Auckland Council gives no warranty as to the accuracy and plan completeness of any information on this map/plan and accepts no liability for any error, omission or use of the information. Height datum: Auckland 1946.







DISCLAIMER:
This map/plan is illustrative only and all information should be independently verified on site before taking any action. Copyright Auckland Council. Land Parcel Boundary information from LINZ (Crown Copyright Reserved). Whilst due care has been taken, Auckland Council gives no warranty as to the accuracy and plan completeness of any information on this map/plan and accepts no liability for any error, omission or use of the information. Height datum: Auckland 1946.





Auckland Council Map



DISCLAIMER

DISCLAIMER:
This map/plan is illustrative only and all information should be independently verified on site before taking any action. Copyright Auckland Council. Land Parcel Boundary information from LINZ (crown Copyright Reserved). Whilst due care has been taken, Auckland Council gives no warranty as to the accuracy and plan completeness of any information on this map/plan and accepts no liability for any error, omission or use of the information. Height datum: Auckland 1946.



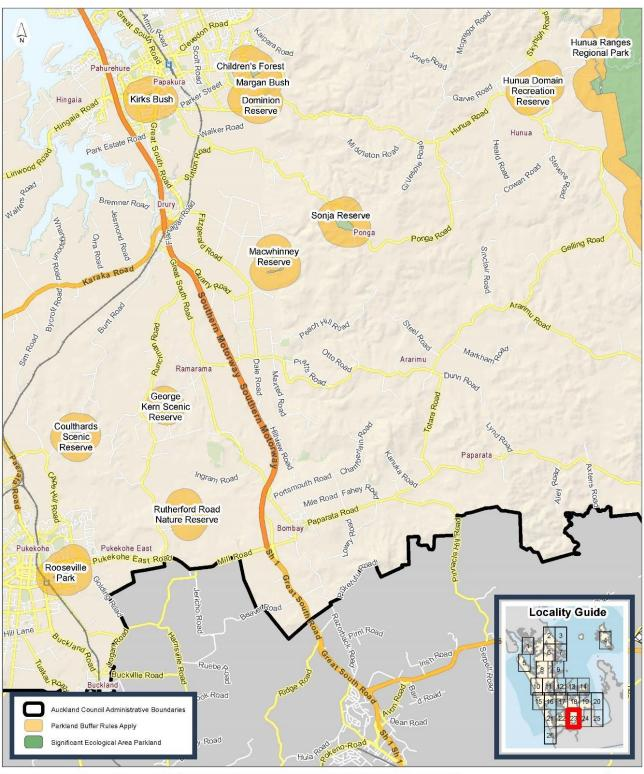




DISCLAMER:
This map/plan is illustrative only and all information should be independently verified on site before taking any action. Copyright Auckland Council. Land Parcel Boundary information from LINZ (Crown Copyright Reserved). Whilst due care has been taken, Auckland Council gives no warrantly as to the accuracy and plan completeness of any information on this map/plan and accepts no liability for any error, omission or use of the information. Height datum: Auckland 1946.







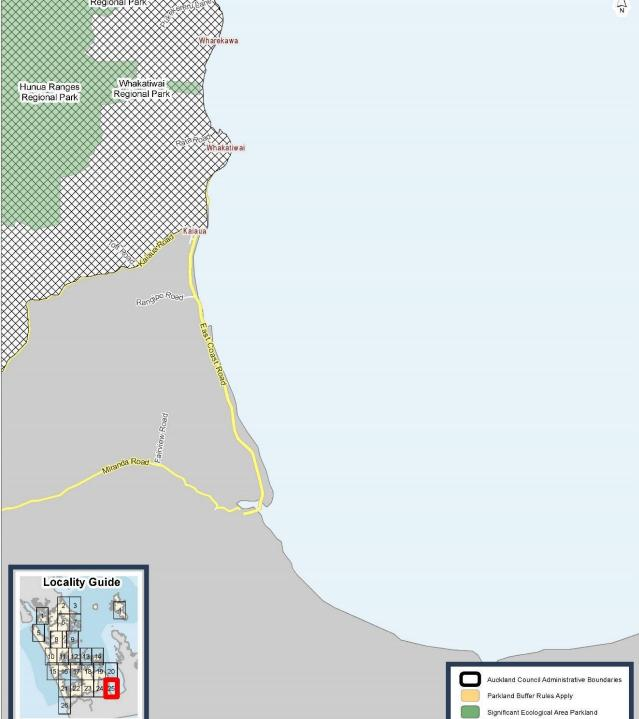
DISCLAIMER:
This map/plan is illustrative only and all information should be independently verified on site before taking any action. Copyright Auckland Council. Land Parcel Boundary information from LINZ (Crown Copyright Reserved). Whilst due care has been taken, Auckland Council gives no warranty as to the accuracy and plan completeness of any information on this map/plan and accepts no liability for any error, omission or use of the information. Height datum: Auckland 1946.





Map War Hunua Domain Recreation Reserve Whakatiwai Regional X Hunua Ranges Regional Park Gelling Road Moumoukai Rd Esplanade Reserve Wilson Road Aranmu Road Нарру Paparata Road Miranda Road Miller Road **Locality Guide** Sonument Road Auckland Council Administrative Boundaries Parkland Buffer Rules Apply Significant Ecological Area Parkland DISCLAIMER:
This map/plan is illustrative only and all information should be independently verified on site before taking any action. Copyright Auckland Council. Land Parcel Boundary information from LINZ (Crown Copyright Reserved). Whilst due care has been taken, Auckland Council gives no warranty as to the accuracy and plan completeness of any information on this map/plan and accepts no liability for any error, omission or use of the information. Height datum: Auckland 1946. Regional Pest Management Plan Significant Ecological Area Parkland Scale @ A4 = 1:94,275 Inset 24 Auckland Date Printed: Council 1/16/2020

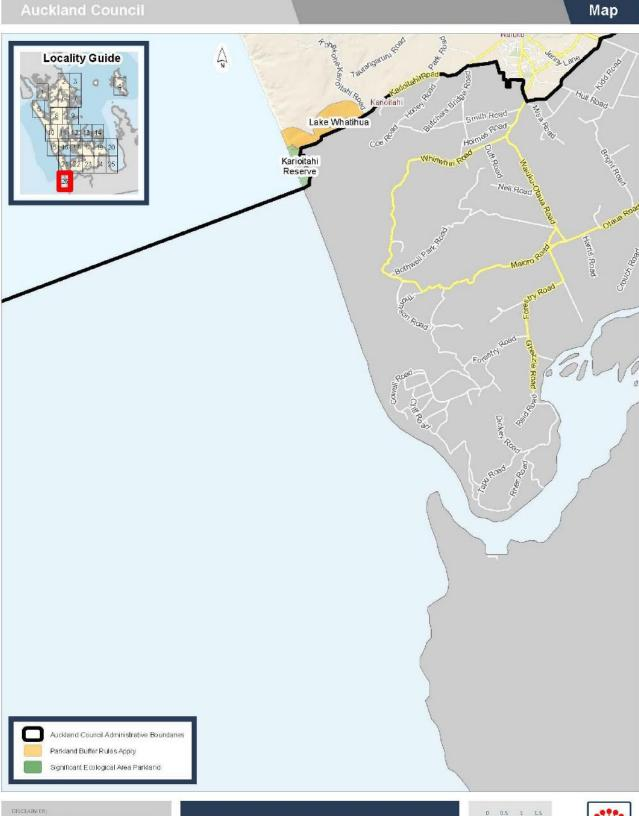
Мар Waharau Regional Park



DISCLAIMER:
This map/plan is illustrative only and all information should be independently verified on site before taking any action. Copyright Auckland Council. Land Parcel Boundary information from LINZ (Crown Copyright Reserved). Whilst due care has been taken, Auckland Council gives no warranty as to the accuracy and plan completeness of any information on this map/plan and accepts no liability for any error, omission or use of the information. Height datum: Auckland 1946.







DISCIAIM ER:
This map/plan is illustrative only and all information should be independently verified on site before taking any action. Copyright Auckland Council. Land Parcel Boundary information from LIMZ (crown Copyright Reserved). Whilst due care has been taken, Auckland Council gives no warranty as to the acturacy and plan completeness of any information on this map/plan and accepts no liability for any error, omission or use of the information. Height datum: Auckland 1945.





Parks included in Significant Ecological Areas on parkland site-led programme

29 Heretaunga Avenue Brick Bay Drive - Pūriri Place Reserve

Albacore Reserve Browns Island (Motukorea)

Albany Heights Reserve Burnside Escarpment
Albany Heights west Reserve Burundi Ave Foreshore

Alberon Reserve Butterworth Block
Albert Crescent Wharf Road Walkway Bycroft Reserve

Aldersgate Reserve Captain Springs Reserve

Alice Eaves Scenic Reserve Captain's Bush
Almorah Road Rock Forest Cartmel Reserve

Ambury Regional Park Centennial Park - Campbells Bay

Anderson Road Matakana Chapman Strand

Anns Creek Reserve Charles Prevost Drive Reserve

Anzac Bay Reserve Chatswood Reserve

Aronia Way no. 2 Reserve Chelsea Estate Heritage Park

Ātiu Regional Park Children's Forest

Attwood Reserve Chisbury Terrace Reserve

Auckland Botanic Gardens Chorley Reserve

Auckland Domain Premier Church Bay Esplanade Reserve

Awaawaroa Esplanade Reserve Churchill Park
Awaawaroa Wetland Reserve City View Reserve

Awaruku Reserve Clark Road Esplanade Reserve Awhiorangi Reserve Clevedon Scenic Reserve

Āwhitu Central Recreation res (leased) Cliff Road

Āwhitu Regional Park Clifton Road Esplanade 339r

Ayr Reserve Coletta Esplanade

Banyan Drive Reserve Colin Dale Park
Bayfield Park Colwill Esplanade

Beaufort Reserve Constable Road Muriwai
Belfast Reserve Coulthards Scenic Reserve

Belle Terrace Foreshore Reserve Cox's Bay Reserve
Birds Beach Recreation Reserve Craigavon Park

Birdwood Park Cranwell Esplanade

Birkenhead War Memorial Park

Bishop Park

Blockhouse Bay Beach Reserve

Cranwell Park

Crows Park

Crum Park

Border Road Esplanade Curação Place Esplanade Reserve

Brick Bay Drive Dacre Historic & Esplanade Reserve

David Nathan Park Hayley Lane Reserve

Dawnhaven Esplanade Helena Park

Daytona Strand Henderson Creek Esplanade Delamore Walkway Henderson Park - Henderson Dingle Dell Reserve Henderson Valley Green

Dominion Reserve Hendry Reserve

Don Buck Corner Henry's Scenic Reserve

Duder Regional Park Heron Park

Eastern Beach caravan Park Hibiscus Reserve

Ellet Road Esplanade Reserve Hillcrest Grove Reserve

Enclosure Bay Hillsborough Reserve 1

Eric Armishaw Reserve Hillsdale Reserve Eskdale Reserve Himalaya Reserve Eugenia Rise no 2 Hinemoa Park

Eugenia Rise no 3 Hochstetter Pond (The Grotto Wetland)

Everglade Drive no 3 Homewood Reserve Everglade Drive no 5 Hukanui Reserve

Fairlands Reserve Esplanade Hunterville Reserve

Falls Park Hunua Domain Recreation Reserve

Fernhill Escarpment Hunua Ranges Regional Park

Flanshaw Esplanade Reserve Jack Colvin Park

Fred Andersen Reserve Jack Lachlan Drive Esplanade Reserve

George Kern Scenic Reserve Jaggers Bush

George Pannill Reserve Kaipātiki Esplanade Reserve Gills Reserve Kānuka Reserve (Albany)

Gittos Domain Karioitahi Reserve

Glen Atkinson Reserve a Kaukapakapa Plantation Reserve

Glen Brook Reserve Kauri Glen Reserve

Glenfern Regional Park Kauri Park

Glenmary Place Reserve Kauri Park extn

Gloria Park Kauri Point Centennial Park

Gordons Road Esplanade Reserve Kauri Point Domain

Grannys Bay Reserve Kawakawa Bay Foreshore

Gulf Harbour to Matakatia Esplanade Kawakawa Coast Road Esplanade 193r

Halsey Esplanade Reserve Kay Road Bale Fill Hamlins Hill Regional Park Kellys Road Island 81r

Harbourview - Orangihina Kemp Road Scenic Reserve

Harbutt Reserve Kepa Bush Reserve Hart Domain Kererū Reserve

Kingswood Reserve

Kirks Bush

Kirks Bush - Butterworth House

Kitewao Street Esplanade Reserve

Kohuora Park Kowhai Park

Kowhai Reserve

Kuakarau Bay Forest

Laingholm Drive Esplanade
Laingholm Scenic Reserve
Lake Tomarata Reserve

Lake Whatihua

Laurie Gibbons Memorial Park

Le Roy's Bush Reserve Leigh Scenic Reserve

Lees Gully Road Local Purpose

Reserve

Lemington Reserve Little Muddy Creek

Little Shoal Bay Reserve - Northcote

Point

Long Bay Regional Park

Lowtherhurst Reserve

Lucas Creek Scenic Reserve Lucas Esplanade Reserve Lynfield Cove Reserve

Macleans Park

MacPherson Reserve

MacWhinney Reserve

Mahurangi Regional Park

Mahurangi River Sandspit Road

Mangemangeroa Reserve

Manuka Reserve Manukau Domain

Maraetai Library Reserve

Margan Bush

Martins Bay Holiday Park

Martins Bay Recreation Reserve

Martyn Wilson Fields & Sonia Reserve

Matakatia Scenic reserve

Matakawau Recreation & Plantation

Reserve

McElroy Reserve

McLeods Farm

Millbrook Road Reserve

Moire Park

Moumoukai Road Esplanade Reserve

Muriel Fisher Reserve Muriwai Regional Park Murphy's Bush Reserve

Musick Point Esplanade Reserve

Newey's Corner Newmarket Park Newton Reserve

Ngapipi Cliff Reserve North Road 927r

Norwood Estate Park
Oakley Creek Walkway
Odin Place Reserve

Okiwi Park

Omaha Beach Reserve

Omaha South Quarry Reserve

Ōmana Regional Park Omiha Beach Reserve

Onepoto Domain
Onetangi Cemetery

Onetangi Sports Park (Rangihoua)

Onewa Domain

Opanuku Marginal Strip Reserve

Opanuku Reserve

Opanuku Stream Reserve

Ōrakei Basin

Orere Point Beach Reserve
Orere Point Regional Park

Orford Park

Ōtuataua Stonefields Reserve Owhanake Matiatia Walkway

Owhanake Reserve

Sherrybrooke Esplanade Pakiri Regional Park land

Palomino Esplanade Sherwood Park

Paremoremo Scenic Reserve Shoal Bay Reserve

Paremuka Esplanade Shona Esplanade Reserve

Paritai Reserve Silvana Park Park Point Walkway Singer Park

Parrs Park Slipper Lake Reserve

Smith's Bush Scenic Reserve Parry Kauri Park

Sonja Reserve Pascoe Quarry Reserve

Soldiers Bay Reserve Penfold Park

Southern Park Phyllis Reserve

Spinnaker Strand Pigeonwood Reserve

Springbank Esplanade Piha Domain

Squirells Reserve Platts Mills Reserve St Johns Bush Plumer Domain Standish Reserve

Pōhutukawa Avenue Esplanade

Reserve Sunhill Scenic Reserve Point England Reserve Sunline Esplanade

Point View Reserve Sunline Park

Porterfield Road Esplanade Reserve Swanson Scenic Reserve

Pourewa Creek Sylvan Park

Puhinui Reserve Sylvania Crescent Esplanade Reserve Pūkaki Crater Reserve (leased) Tahuna Torea Nature Reserve

Puketutu Island, Mangere Bridge Taitapu Park Railside Esplanade Reserve

Tāpapakanga Regional Park Rayner Road / Sylvan Glade Reserve Taumatarea Esplanade

Realm Esplanade **Taunton Terrace** Redfern Nature Reserve Tawa Esplanade

Ridgewood Reserve Tawaipareira Reserve River Park Reserve Tāwharanui Regional Park Roberta Reserve Tawhitokino Regional Park

Rooseville Park Te Ārai Point Regional Park Rutherford Road Nature Reserve Te Henga Park

Sandspit Road - Brick Bay Drive Te Matuku Bay Esplanade res 1

Sandys Parade Te Matuku Stockyard Reserve

Scandrett Regional Park Te Muri Regional Park

Serenity Reserve Te Rangi Hiroa/Birdwood Winery Shakespear Regional Park Te Rau Pūriri Regional Park

Shays Reserve Te Toki Reserve Te Uri Karaka te Waera Reserve

Te Wharau Reserve

Te Whau Esplanade Reserve 1

Thatcher Street Reserve

The Avenue Esplanade Reserve

The sandspit
Third Reserve

Thomas Grace Scenic Reserve

Three Streams Reserve

Torbay Heights Tōtara Park

Trading Esplanade

Trusts Esplanade Reserve

Tuff Crater

Tui Glen Esplanade Tui Glen Reserve

Urlich Esplanade Reserve

Verran Gully Reserve

Victoria Reserve Vintage Reserve

Vitasovich Esplanade Waharau Regional Park

Waiatarua Reserve

Waiheke Cemetery Reserve

Waiheke Island Reserve

Waikōwhai Park

Waikumete Cemetery Waimanu Bay Reserve

Wai-o-taiki Nature Reserve

Wairaki Stream Reserve

Waitākere Central Regional Park

Waitākere North Regional Park

Waitākere Quarry Scenic Reserve

(prov)

Waitākere South Regional Park Waitākere West Regional Park

Waitaramoa Reserve Waitawa Regional Park

Waiti Bay Reserve

Walpole Avenue Reserve Warkworth Showgrounds

Wattle Bay

Wenderholm Regional Park

Wesley Bay Glade

Western Springs lakeside

Westmere Lemington Esplanade Whakanewha Regional Park Whakatīwai Regional Park Whangapoua Stream Reserve Whangateau Harbour Esplanade

Reserve

Whangateau Recreation Reserve

Islands

Wharua Reserve
White Bluff Reserve

Whitford Road Esplanade 284r

Wickstead Strand Wirihana Park

Witheford Scenic Reserve

Withiel Thomas
Woodside Reserve

Wright Road Esplanade Reserve

Āpitihanga 3 Ngā tino roto / Appendix 3 High Conservation Value Waterbodies

