

Office of Hon Gerry Brownlee

MP for Ilam

Leader of the House Minister of Defence Minister Responsible for the Earthquake Commission Minister supporting Greater Christchurch Regeneration

Auckland Council Private Bag 92300 AUCKLAND 1142

Attention: Mr Stephen Town

Chief Executive

stephen.town@aucklandcouncil.govt.nz

Dear Mr Town

NOTICE OF DECISION TO ACCEPT WITH MODIFICATIONS AUCKLAND COUNCIL RECOMMENDATIONS ON DEFENCE PURPOSE DESIGNATIONS UNDER THE PROPOSED AUCKLAND UNITARY PLAN

In accordance with Section 151 of the Local Government (Auckland Transitional Provisions) Act 2010, I hereby give written notice that I accept with modifications the Auckland Council's recommendations on the Minister of Defence designations in the Proposed Auckland Unitary Plan.

As neither the Independent Hearings Panel nor Auckland Council has issued a complete set of revised designation texts, I confirm the location descriptions as provided in the original notices of requirement given in 2013.

Details of the modifications and the reasons for them are provided in Enclosure 1 to this letter. As requested by Auckland Council, Enclosure 2 sets out the full text for each designation as a "clean version" and Enclosure 3 sets out a track change version showing modifications.

Yours singerely

21 SEP 16

Hon Gerry Brownlee Minister of Defence

Enclosures:

- 1. Schedule of designations including modifications
- 2. Designations clean version
- 3. Track change version

Designation 4300: Ardmore Military Training Area		
Minister's Decision: Accept Auckland Council recommendation on designation with modifications		
Modification(s)	Reason	
Alter 'utitlised' to 'utilised' in the purpose of the designation.	To correct a minor typographical error in accordance with Clause 16(2) of the First Schedule of the Resource Management Act 1991.	

Designation 4301: Papakura Military Camp	
Minister's Decision: Accept Auckland Council recommendation on designation with modifications	
Modification(s)	Reason
Alter 'utitlised' to 'utilised' in the purpose of the designation.	To correct a minor typographical error in accordance with Clause 16(2) of the First Schedule of the Resource Management Act 1991.

Designation 4302: Arch Hill Army Centre		
Minister's Decision: Accept Auckland Council recommendation on designation with modifications		
Modification(s)	Reason	
Alter 'utitlised' to 'utilised' in the purpose of the designation.	To correct a minor typographical error in accordance with Clause 16(2) of the First Schedule of the Resource Management Act 1991.	

Designation 4303: Whangaparaoa Military Camp		
Minister's Decision: Accept Auckland Council recommendation on designation with modifications		
Modification(s)	Reason	
Alter 'utitlised' to 'utilised' in the purpose of the designation.	To correct a minor typographical error in accordance with Clause 16(2) of the First Schedule of the Resource Management Act 1991.	

Designation 4305: Kauri Point Ammunition Depot	
Minister's Decision: Accept Auckland Council recommendation on designation with modifications	
Modification(s)	Reason
Alter 'utitlised' to 'utilised' in the purpose of the designation.	To correct a minor typographical error in accordance with Clause 16(2) of the First Schedule of the Resource Management Act 1991.
Add a note at the end of the conditions regarding the Ministerial Certificate under Section 4 of the RMA.	This note is included for the avoidance of doubt only. The modification is not inconsistent with the requirement as notified which specifically addressed the Ministerial Certificate in the rollover notice and corresponding Assessment of Environmental Effects. The area covered by the Ministerial Certificate is also shown on Figure 5 - Designation NZDF Kauri Point Site Plan.

Designation 4306: Devonport Naval Base (Narrow Neck)	
Minister's Decision: Accept Auckland Council recommendation on designation with modifications	
Modification(s)	Reason
Alter 'utitlised' to 'utilised' in the purpose of the designation.	To correct a minor typographical error in accordance with Clause 16(2) of the First Schedule of the Resource Management Act 1991.

Designation 4307: Devonport Naval Base (Torpedo Bay)	
Minister's Decision: Accept Auckland Council recommendation on designation with modifications	
Modification(s)	Reason
Alter 'utitlised' to 'utilised' in the purpose of the designation.	To correct a minor typographical error in accordance with Clause 16(2) of the First Schedule of the Resource Management Act 1991.
Under condition 1 alter the 'Exceptions and notes for conditions 1:' to 'Exceptions and notes for condition 1'.	To correct a minor typographical error in accordance with Clause 16(2) of the First Schedule of the Resource Management Act 1991.
Amend the heritage condition by the addition of the word 'avoid'.	The modification reflects the correct wording agreed to between NZDF and the New Zealand Historic Places Trust (Heritage New Zealand) Pouhere Taonga.
	The modification is recommended by the IHP and by the Auckland Council (but has not been correctly reflected in Attachment 1 of the IHP Report to AC).

Designation 4308: Devonport Naval Base (South Yard)	
Minister's Decision: Accept Auckland Council recommendation on designation with modifications	
Modification(s)	Reason
Alter 'utitlised' to 'utilised' in the purpose of the designation.	To correct a minor typographical error in accordance with Clause 16(2) of the First Schedule of the Resource Management Act 1991.
Amend the heritage condition by the addition of the word 'avoid'.	The modification reflects the correct wording agreed to between NZDF and the New Zealand Historic Places Trust (Heritage New Zealand) Pouhere Taonga.
	The modification is recommended by the IHP and by the Auckland Council (but has not been correctly reflected in Attachment 1 of the IHP Report to AC).

Designation 4309: Devonport Naval Base (North Yard)	
Minister's Decision: Accept Auckland Council recommendation on designation with modifications	
Modification(s)	Reason
Alter 'utitlised' to 'utilised' in the purpose of the designation.	To correct a minor typographical error in accordance with Clause 16(2) of the First Schedule of the Resource Management Act 1991.

Designation 4310: Whenuapai Air Base	
Minister's Decision: Accept Auckland Council recommendation on designation with modifications	
Modification(s)	Reason
Alter 'utitlised' to 'utilised' in the purpose of the designation.	To correct a minor typographical error in accordance with Clause 16(2) of the First Schedule of the Resource Management Act 1991.
Amend the heritage condition by the addition of the word 'avoid'.	The modification reflects the correct wording agreed to between NZDF and the New Zealand Historic Places Trust (Heritage New Zealand) Pouhere Taonga.
	The modification is recommended by the IHP and by the Auckland Council (but has not been correctly reflected in Attachment 1 of the IHP Report to AC).

Designation 4311: Whenuapai Air Base Approach and Departure Path Protection	
Minister's Decision: Accept Auckland Council recommendation on designation with modifications	
Modification(s)	Reason
Alter 'utitlised' to 'utilised' in the purpose of the designation.	To correct a minor typographical error in accordance with Clause 16(2) of the First Schedule of the Resource Management Act 1991.

Designation 4312: South Head Air Weapons Range Danger Template		
Minister's Decision: Accept Auckland Council recommendation on designation with modifications		
Modification(s)	Reason	
Alter 'utitlised' to 'utilised' in the purpose of the designation.	To correct a minor typographical error in accordance with Clause 16(2) of the First Schedule of the Resource Management Act 1991.	

Designation 4313: Hobsonville Administration and Operations Base		
Minister's Decision: Accept Auckland Council recommendation on designation with modifications		
Modification(s) Reason		
Insert revised Figure 11.	The Minister of Defence gave written notice of the partial withdrawal of the notice to include Designation 4313 in the Proposed Auckland Unitary Plan in accordance with Clause 4(9) of Schedule 1 and Section 168(4) of the Resource Management Act 1991. Specifically the land described as Part Sec 1 SO 70623 is to be withdrawn from the designation.	
	The modification is recommended by the IHP and by the Auckland Council. It is included here for the avoidance of doubt only. A track change version of the full text of the designation(s) and associated figures has not been made available by the IHP or Auckland Council and it is therefore not clear if this modification has been adequately reflected in Designation 4313.	
Alter 'utitlised' to 'utilised' in the purpose of the designation.	To correct a minor typographical error in accordance with Clause 16(2) of the First Schedule of the Resource Management Act 1991.	
Amend the heritage condition by the addition of the word 'avoid'.	The modification reflects the correct wording agreed to between NZDF and the New Zealand Historic Places Trust (Heritage New Zealand) Pouhere Taonga.	
	The modification is recommended by the IHP and by the Auckland Council (but has not been correctly reflected in Attachment 1 of the IHP Report to AC).	

ATTACHMENT 2 – DESIGNATIONS CLEAN VERSION

Designation Schedule - Minister of Defence

Number	Description	Location
4300	Defence purposes (as defined by section 5 of the Defence Act 1990) - military training area	Approximately 720ha of land bound by Ardmore Quarry Road to the northeast and Hunua Road to the south, Ardmore, as shown on Figure 1.
4301	Defence purposes (as defined by section 5 of the Defence Act 1990) - military camp	Two blocks of land covering approximately 36 ha, located at the corners of Walters & Grove Roads, and Russell Ave & Porchester Rd respectively, as shown on Figure 2.
4302	Defence purposes (as defined by section 5 of the Defence Act 1990) - army centre (administration and operational)	204-234 Great North Road, Arch Hill, as shown on Figure 3.
4303	Defence purposes (as defined by section 5 of the Defence Act 1990) - military camp	Whangaparaoa Road, Whangaparoa Peninsula as shown on Figure 4.
4305	Defence purposes (as defined by section 5 of the Defence Act 1990) - ammunition depot	Lying between Onetaunga Bay (on the western side) and Onetaunga Road (on the eastern side), as shown on Figure 5.
4306	Defence purposes (as defined by section 5 of the Defence Act 1990) - naval base	Vauxhall Road, Narrow Neck as shown on Figure 6.
4307	Defence purposes (as defined by section 5 of the Defence Act 1990) - naval base	Torpedo Bay, Devonport as shown on Figure 7.
4308	Defence purposes (as defined by section 5 of the Defence Act 1990) - naval base	South of Calliope Road, and west of Spring Street, Devonport. All that area of land depicted on Figure 8 labelled "South Yard".
4309	Defence purposes (as defined by section 5 of the Defence Act 1990) - naval base	West of Jim Titchener Parade and Cautley Street, Devonport. All that area of land depicted on Figure 8 labelled "North Yard".
4310	Defence purposes (as defined by section 5 of the Defence Act 1990) - air base	Brigham Creek Road, Kowhai Road, Kauri Road and Bristol Road, Whenuapai as shown on Figure 9A-1.
4311	Defence purposes (as defined by section 5 of the Defence Act 1990) - protection of approach and departure paths	Airspace in the vicinity of Whenuapai Airfield, as shown on the attached maps.
4312	Defence purposes (as defined by section 5 of the Defence Act 1990) - air weapons range danger template	Kaipara Harbour – South Head, as shown on Figure 10.
4313	Defence purposes (as defined by section 5 of the Defence Act 1990) - administration and operations	Clark Road, Hobsonville as shown on Figure 11.

ATTACHMENT 2 – DESIGNATIONS CLEAN VERSION

4300 Ardmore Training Area

Designation Number	4300
Requiring Authority	Minister of Defence
Location	Approximately 720ha of land bound by Ardmore Quarry Road to the northeast and Hunua Road to the south, Ardmore, as shown on Figure 1.
Rollover Designation	Yes
Legacy Reference	Designation 1, Auckland Council District Plan (Papakura Rural Section) 1999
Lapse Date	Given effect to (i.e. no lapse date)

Purpose

Defence purposes (as defined by section 5 of the Defence Act 1990) - military training area.

The Defence Areas are administered by the New Zealand Defence Force (NZDF) and are currently occupied by NZDF, its contractors and licensees. The Areas are a Defence Work and may be utilised for any or every purpose required by section 5 of the Defence Act 1990, which are as follows:

- a. The defence of New Zealand, and of any area for the defence of which New Zealand is responsible under any Act;
- b. The protection of the interests of New Zealand, whether in New Zealand or elsewhere;
- c. The contribution of forces under collective security treaties, agreements or arrangements;
- d. The contribution of forces to, or for any of the purposes of, the United Nations, or in association with other organisations or States and in accordance with the principles of the Charter of the United Nations;
- e. The provision of assistance to the civil power either in New Zealand or elsewhere in time of emergency; and
- f. The provision of any public service.

The Governor-General of New Zealand, continues to raise and maintain Armed Forces on behalf of Her Majesty the Queen. Given the obligations placed on the New Zealand Defence Force by the Crown to meet the Crown's military defence needs, including those imposed by any enactment or by the policies of the government, the function of the Defence Areas include, at all times, to provide for the following functions of the New Zealand Defence Force (including visiting forces and third parties contracted to the New Zealand Defence Force):

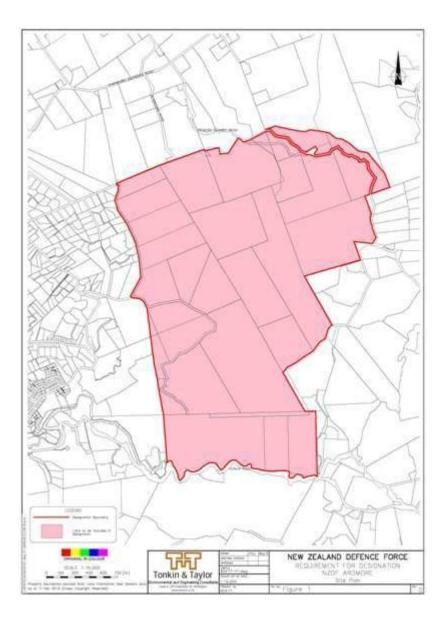
- i. Defence Force command, land operations, sea operations, air operations, training, logistic support, ship berthing and docking, construction, repair, maintenance, munitions handling and storage, administration, and communication, and for the acquisition and improvement of the skills necessary for such functions;
- ii. Resources, accommodation and facilities for these functions;
- iii. Accommodation for members of the New Zealand Defence Force and any visiting force, training, recreational, welfare and medical facilities for them:
- iv. Facilities for the storage of matériel, food and fuel, and the conservation and display of historic material;
- v. Facilities for the construction, repair and maintenance of vessels, aircraft, vehicles and other equipment, including the vessels, aircraft, vehicles and equipment of forces of other nations;
- vi. To provide for the rapid and efficient deployment of the New Zealand Defence Force; and
- vii. Any other activity required in the delivery of New Zealand Defence Force outputs as described annually in the Departmental Forecast Report: New Zealand Defence Force.

ATTACHMENT 2 - DESIGNATIONS CLEAN VERSION

Conditions

- 1. Works and projects that comply with the permitted activity rules of the underlying zoning are incorporated into this designation and, in accordance with section 176A(2)(b) of the Resource Management Act 1991, no outline plan is required for those activities.
- 2. For the avoidance of doubt, maintenance activities do not require an outline plan.

Figure 1 - Designation NZDF Ardmore Site Plan



ATTACHMENT 2 – DESIGNATIONS CLEAN VERSION

4301 Papakura Military Camp

Designation Number	4301
Requiring Authority	Minister of Defence
Location	Two blocks of land covering approximately 36 ha, located at the corners of Walters & Grove Roads, and Russell Ave & Porchester Rd respectively, as shown on Figure 2.
Rollover Designation	Yes
Legacy Reference	Designation 205, Auckland Council District Plan (Papakura Urban Section) 1999
Lapse Date	Given effect to (i.e. no lapse date)

Purpose

Defence purposes (as defined by section 5 of the Defence Act 1990) - military training area.

The Defence Areas are administered by the New Zealand Defence Force (NZDF) and are currently occupied by NZDF, its contractors and licensees. The Areas are a Defence Work and may be utilised for any or every purpose required by section 5 of the Defence Act 1990, which are as follows:

- a. The defence of New Zealand, and of any area for the defence of which New Zealand is responsible under any Act;
- b. The protection of the interests of New Zealand, whether in New Zealand or elsewhere;
- c. The contribution of forces under collective security treaties, agreements or arrangements;
- d. The contribution of forces to, or for any of the purposes of, the United Nations, or in association with other organisations or States and in accordance with the principles of the Charter of the United Nations;
- e. The provision of assistance to the civil power either in New Zealand or elsewhere in time of emergency; and
- f. The provision of any public service.

The Governor-General of New Zealand, continues to raise and maintain Armed Forces on behalf of Her Majesty the Queen. Given the obligations placed on the New Zealand Defence Force by the Crown to meet the Crown's military defence needs, including those imposed by any enactment or by the policies of the government, the function of the Defence Areas include, at all times, to provide for the following functions of the New Zealand Defence Force (including visiting forces and third parties contracted to the New Zealand Defence Force):

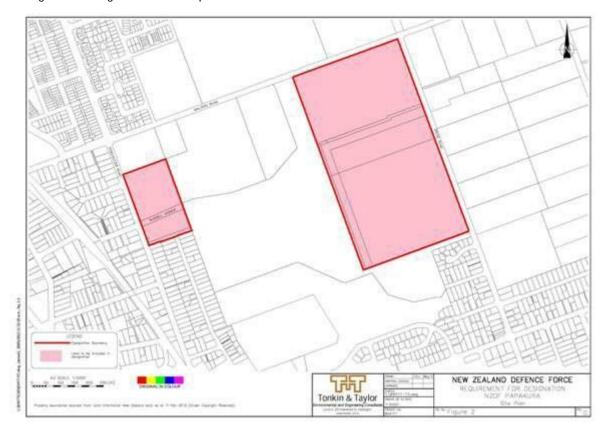
- i. Defence Force command, land operations, sea operations, air operations, training, logistic support, ship berthing and docking, construction, repair, maintenance, munitions handling and storage, administration, and communication, and for the acquisition and improvement of the skills necessary for such functions;
- ii. Resources, accommodation and facilities for these functions;
- iii. Accommodation for members of the New Zealand Defence Force and any visiting force, training, recreational, welfare and medical facilities for them:
- iv. Facilities for the storage of matériel, food and fuel, and the conservation and display of historic material;
- v. Facilities for the construction, repair and maintenance of vessels, aircraft, vehicles and other equipment, including the vessels, aircraft, vehicles and equipment of forces of other nations;
- vi. To provide for the rapid and efficient deployment of the New Zealand Defence Force; and
- vii. Any other activity required in the delivery of New Zealand Defence Force outputs as described annually in the Departmental Forecast Report: New Zealand Defence Force.

ATTACHMENT 2 - DESIGNATIONS CLEAN VERSION

Conditions

- 1. Works and projects that comply with the permitted activity rules of the underlying zoning are incorporated into this designation and, in accordance with section 176A(2)(b) of the Resource Management Act 1991, no outline plan is required for those activities.
- 2. For the avoidance of doubt, maintenance activities do not require an outline plan.

Figure 2 - Designation NZDF Papakura Site Plan



ATTACHMENT 2 – DESIGNATIONS CLEAN VERSION

4302 Arch Hill Centre

Designation Number	4302	
Requiring Authority	Minister of Defence	
Location	204-234 Great North Road, Arch Hill, as shown on Figure 3.	
Rollover Designation	Yes	
Legacy Reference	Designation C07-16, Auckland Council District Plan (Isthmus Section) 1999	
Lapse Date	Given effect to (i.e. no lapse date)	

Purpose

Defence purposes (as defined by section 5 of the Defence Act 1990) - army centre (administration and operational).

The Defence Areas are administered by the New Zealand Defence Force (NZDF) and are currently occupied by NZDF, its contractors and licensees. The Areas are a Defence Work and may be utilised for any or every purpose required by section 5 of the Defence Act 1990, which are as follows:

- a. The defence of New Zealand, and of any area for the defence of which New Zealand is responsible under any Act;
- b. The protection of the interests of New Zealand, whether in New Zealand or elsewhere;
- c. The contribution of forces under collective security treaties, agreements or arrangements;
- d. The contribution of forces to, or for any of the purposes of, the United Nations, or in association with other organisations or States and in accordance with the principles of the Charter of the United Nations;
- e. The provision of assistance to the civil power either in New Zealand or elsewhere in time of emergency; and
- f. The provision of any public service.

The Governor-General of New Zealand, continues to raise and maintain Armed Forces on behalf of Her Majesty the Queen. Given the obligations placed on the New Zealand Defence Force by the Crown to meet the Crown's military defence needs, including those imposed by any enactment or by the policies of the government, the function of the Defence Areas include, at all times, to provide for the following functions of the New Zealand Defence Force (including visiting forces and third parties contracted to the New Zealand Defence Force):

- i. Defence Force command, land operations, sea operations, air operations, training, logistic support, ship berthing and docking, construction, repair, maintenance, munitions handling and storage, administration, and communication, and for the acquisition and improvement of the skills necessary for such functions;
- ii. Resources, accommodation and facilities for these functions;
- iii. Accommodation for members of the New Zealand Defence Force and any visiting force, training, recreational, welfare and medical facilities for them;
- iv. Facilities for the storage of matériel, food and fuel, and the conservation and display of historic material;
- v. Facilities for the construction, repair and maintenance of vessels, aircraft, vehicles and other equipment, including the vessels, aircraft, vehicles and equipment of forces of other nations;
- vi. To provide for the rapid and efficient deployment of the New Zealand Defence Force; and
- vii. Any other activity required in the delivery of New Zealand Defence Force outputs as described annually in the Departmental Forecast Report: New Zealand Defence Force.

ATTACHMENT 2 - DESIGNATIONS CLEAN VERSION

Conditions

- 1. Works and projects that comply with the permitted activity rules of the underlying zoning are incorporated into this designation and, in accordance with section 176A(2)(b) of the Resource Management Act 1991, no outline plan is required for those activities.
- 2. For the avoidance of doubt, maintenance activities do not require an outline plan.

Figure 3 - Designation NZDF Arch Hill Site Plan



ATTACHMENT 2 – DESIGNATIONS CLEAN VERSION

4303 Whangaparaoa Training Camp

Designation Number	4303
Requiring Authority	Minister of Defence
Location	Whangaparaoa Road, Whangaparoa Peninsula as shown on Figure 4.
Rollover Designation	Yes
Legacy Reference	Designation 922, Auckland Council District Plan (Rodney Section) 2011
Lapse Date	Given effect to (i.e. no lapse date)

Purpose

Defence purposes (as defined by section 5 of the Defence Act 1990) - military camp.

The Defence Areas are administered by the New Zealand Defence Force (NZDF) and are currently occupied by NZDF, its contractors and licensees. The Areas are a Defence Work and may be utilised for any or every purpose required by section 5 of the Defence Act 1990, which are as follows:

- a. The defence of New Zealand, and of any area for the defence of which New Zealand is responsible under any Act;
- b. The protection of the interests of New Zealand, whether in New Zealand or elsewhere;
- c. The contribution of forces under collective security treaties, agreements or arrangements;
- d. The contribution of forces to, or for any of the purposes of, the United Nations, or in association with other organisations or States and in accordance with the principles of the Charter of the United Nations;
- e. The provision of assistance to the civil power either in New Zealand or elsewhere in time of emergency; and
- f. The provision of any public service.

The Governor-General of New Zealand, continues to raise and maintain Armed Forces on behalf of Her Majesty the Queen. Given the obligations placed on the New Zealand Defence Force by the Crown to meet the Crown's military defence needs, including those imposed by any enactment or by the policies of the government, the function of the Defence Areas include, at all times, to provide for the following functions of the New Zealand Defence Force (including visiting forces and third parties contracted to the New Zealand Defence Force):

- i. Defence Force command, land operations, sea operations, air operations, training, logistic support, ship berthing and docking, construction, repair, maintenance, munitions handling and storage, administration, and communication, and for the acquisition and improvement of the skills necessary for such functions;
- ii. Resources, accommodation and facilities for these functions;
- iii. Accommodation for members of the New Zealand Defence Force and any visiting force, training, recreational, welfare and medical facilities for them:
- iv. Facilities for the storage of matériel, food and fuel, and the conservation and display of historic material;
- v. Facilities for the construction, repair and maintenance of vessels, aircraft, vehicles and other equipment, including the vessels, aircraft, vehicles and equipment of forces of other nations;
- vi. To provide for the rapid and efficient deployment of the New Zealand Defence Force; and
- vii. Any other activity required in the delivery of New Zealand Defence Force outputs as described annually in the Departmental Forecast Report: New Zealand Defence Force.

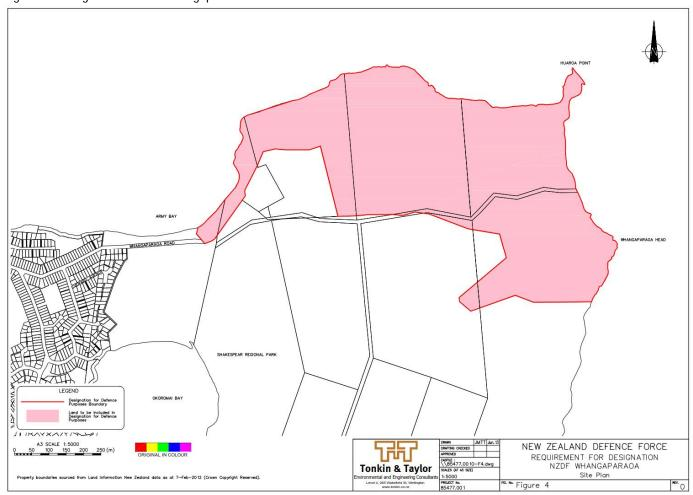
Conditions

1. Works and projects that comply with the permitted activity rules of the underlying zoning are incorporated into this designation and, in accordance with s176A(2)(b) of the Resource Management Act 1991, no outline plan is required for those activities.

ATTACHMENT 2 - DESIGNATIONS CLEAN VERSION

2. For the avoidance of doubt, maintenance activities do not require an outline plan.

Figure 4 - Designation NZDF Whangaparaoa Site Plan



ATTACHMENT 2 – DESIGNATIONS CLEAN VERSION

4305 Kauri Point Storage Facility

Designation Number	4305
Requiring Authority	Minister of Defence
Location	Lying between Onetaunga Bay (on the western side) and Onetaunga Road (on the eastern side), as shown on Figure 5.
Rollover Designation	Yes
Legacy Reference	Designation 90, Auckland Council District Plan (North Shore Section) 2002
Lapse Date	Given effect to (i.e. no lapse date)

Purpose

Defence purposes (as defined by section 5 of the Defence Act 1990) - ammunition depot.

The Defence Areas are administered by the New Zealand Defence Force (NZDF) and are currently occupied by NZDF, its contractors and licensees. The Areas are a Defence Work and may be utilised for any or every purpose required by section 5 of the Defence Act 1990, which are as follows:

- a. The defence of New Zealand, and of any area for the defence of which New Zealand is responsible under any Act;
- b. The protection of the interests of New Zealand, whether in New Zealand or elsewhere;
- c. The contribution of forces under collective security treaties, agreements or arrangements;
- d. The contribution of forces to, or for any of the purposes of, the United Nations, or in association with other organisations or States and in accordance with the principles of the Charter of the United Nations;
- e. The provision of assistance to the civil power either in New Zealand or elsewhere in time of emergency; and
- f. The provision of any public service.

The Governor-General of New Zealand, continues to raise and maintain Armed Forces on behalf of Her Majesty the Queen. Given the obligations placed on the New Zealand Defence Force by the Crown to meet the Crown's military defence needs, including those imposed by any enactment or by the policies of the government, the function of the Defence Areas include, at all times, to provide for the following functions of the New Zealand Defence Force (including visiting forces and third parties contracted to the New Zealand Defence Force):

- i. Defence Force command, land operations, sea operations, air operations, training, logistic support, ship berthing and docking, construction, repair, maintenance, munitions handling and storage, administration, and communication, and for the acquisition and improvement of the skills necessary for such functions;
- ii. Resources, accommodation and facilities for these functions;
- iii. Accommodation for members of the New Zealand Defence Force and any visiting force, training, recreational, welfare and medical facilities for them;
- iv. Facilities for the storage of matériel, food and fuel, and the conservation and display of historic material;
- v. Facilities for the construction, repair and maintenance of vessels, aircraft, vehicles and other equipment, including the vessels, aircraft, vehicles and equipment of forces of other nations;
- vi. To provide for the rapid and efficient deployment of the New Zealand Defence Force; and
- vii. Any other activity required in the delivery of New Zealand Defence Force outputs as described annually in the Departmental Forecast Report: New Zealand Defence Force.

ATTACHMENT 2 – DESIGNATIONS CLEAN VERSION

Conditions

Yards

1. The following yards shall apply in respect of designation boundaries except the boundary with the Coastal Marine Area (where no yard shall apply):

All boundaries: 3m

Building height

2. 9m

Height in Relation to Boundary

3. Buildings must not project beyond a 45 degree recession plane measured from a point 2.5 m vertically above ground level where the designation boundary adjoins a residential zoned site.

Building length

4. Where sites adjoining the designation boundary are zoned residential, those parts of any building which exceed a height of 5 metres and are within 10 metres of the designation boundary are to be wholly confined within the arms of a 130 degree angle formed by two lines intersecting any point on an adjacent residential boundary such that each line forms an angle of 25 degrees with that boundary.

Exceptions and notes for conditions 1-4:

Building height, bulk and location controls apply only in respect of new buildings and additions to existing buildings. The following structures are excluded from all building height, bulk and location controls:

- a. Perimeter security fencing up to a height of 4m;
- b. Flagpoles; and
- c. Lighting standards up to a maximum height of 12.5m, and lighting standards exceeding a height of 12.5m subject to an outline plan.

Noise limits

5. The LAeq(15 min) noise level and maximum noise level (LAFmax) arising from any activity within the designated area, other than noise from construction, demolition or maintenance, measured at or within the boundary of a property in the residential zones outside the designated area, must not exceed the following limits:

Monday to Saturday 7am-10pm	LAeq(15 min) 55dB
Sunday 9am-6pm	LAeq(15 min) 55dB
All other times	LAeq(15 min) 45dB
	Leq(15 min) 60dB at 63 Hz
	Leq(15 min) 55dB at 125 Hz
	LAFmax 75dB

Construction, demolition and maintenance noise limits

6. Noise from construction and demolition activities must meet the requirements of Tables 2 and 3 of New Zealand Standard on Acoustics – Construction Noise (NZS 6803: 1999). The measurement and assessment of construction noise must be in accordance with New Zealand Standard on Acoustics – Construction Noise (NZS 6803: 1999) and the requirements of annex A of New Zealand Standard on Acoustics – Construction Noise (NZS 6803: 1999) must be used if it is necessary to assess the measured Leq levels in high background noise areas.

Exceptions to noise limits:

a. Military helicopter operations except that:

ATTACHMENT 2 – DESIGNATIONS CLEAN VERSION

- i. There shall not be more than 50 landings and 50 take-offs per calendar year;
- ii. Over-flying of dwellings by landing helicopters is to be avoided;
- iii. Military helicopter landings and take-offs will be limited to between the hours of 0700 2200; and
- iv. Landing shall take place at the maximum practical distance from nearby residences (this will be dependent upon ground conditions).
- b. Emergency helicopter operations;
- c. Parade ground activities, gun salutes and other activities for ceremonial occasions, including preparation for such occasions:
- d. Noise from safety signals, warning devices or emergency pressure relief valves, provided they do not sound for more than a reasonable period; and
- e. Noise associated with outdoor recreational activities and sporting events.

Lighting

- 7. Lighting in all areas shall conform to the following:
 - a At no time between the hours of 10pm and 7am shall any outdoor lighting be used in a manner that the use of such lighting causes an added illuminance in excess of 20 lux measured horizontally or vertically at any point along any boundary of any adjoining site which is zoned Residential (and outside the designated area); and
 - b All outdoor lighting shall be shielded in such a manner that light emitted by the fixture is projected below a horizontal plane running through the lowest point in the fixture where that light is emitted, or is shielded in such a manner that the lowest edge of the shield is at or below the centre line of the light source.

Aerials and Antennae

8. Telecommunication and radio communication aerials and antennae that comply with the limits prescribed in NZS 2772.1 (1999) New Zealand Standard for radiofrequency fields – maximum exposure levels between 3 kHz and 300 GHz shall be permitted in all parts of the designated area. Where aerials and antennae are attached to buildings, their height plus that of any support structure shall not exceed the height limit of the area by more than five metres.

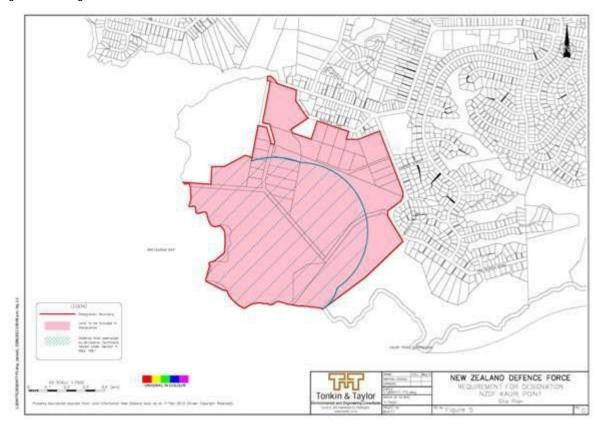
Administration

- 9. Works and projects that comply with the permitted activity rules of the underlying zoning are incorporated into this designation and, in accordance with section 176A(2)(b) of the Resource Management Act 1991, no outline plan is required for those activities.
- 10. For the avoidance of doubt, maintenance activities do not require an outline plan.

Note: A large part of the Kauri Point storage facilities has been exempted from the Resource Management Act 1991 (RMA) as the result of the serving of a Ministerial Certificate under Section 4 of the RMA. This enables specific works or activities of the Crown that have been certified as necessary for reasons of national security pursuant to Section 4(2) of the RMA to be undertaken without regard to land use controls under Section 9 of the RMA.

ATTACHMENT 2 - DESIGNATIONS CLEAN VERSION

Figure 5 - Designation NZDF Kauri Point Site Plan



ATTACHMENT 2 – DESIGNATIONS CLEAN VERSION

4306 Narrow Neck Facility

Designation Number	4306	
Requiring Authority	Minister of Defence	
Location	Vauxhall Road, Narrow Neck as shown on Figure 6.	
Rollover Designation	Yes	
Legacy Reference	Designation 88, Auckland Council District Plan (North Shore Section) 2002	
Lapse Date	Given effect to (i.e. no lapse date)	

Purpose

Defence purposes (as defined by section 5 of the Defence Act 1990) - naval base.

The Defence Areas are administered by the New Zealand Defence Force (NZDF) and are currently occupied by NZDF, its contractors and licensees. The Areas are a Defence Work and may be utilised for any or every purpose required by section 5 of the Defence Act 1990, which are as follows:

- a. The defence of New Zealand, and of any area for the defence of which New Zealand is responsible under any Act;
- b. The protection of the interests of New Zealand, whether in New Zealand or elsewhere;
- c. The contribution of forces under collective security treaties, agreements or arrangements;
- d. The contribution of forces to, or for any of the purposes of, the United Nations, or in association with other organisations or States and in accordance with the principles of the Charter of the United Nations;
- e. The provision of assistance to the civil power either in New Zealand or elsewhere in time of emergency; and
- f. The provision of any public service.

The Governor-General of New Zealand, continues to raise and maintain Armed Forces on behalf of Her Majesty the Queen. Given the obligations placed on the New Zealand Defence Force by the Crown to meet the Crown's military defence needs, including those imposed by any enactment or by the policies of the government, the function of the Defence Areas include, at all times, to provide for the following functions of the New Zealand Defence Force (including visiting forces and third parties contracted to the New Zealand Defence Force):

- i. Defence Force command, land operations, sea operations, air operations, training, logistic support, ship berthing and docking, construction, repair, maintenance, munitions handling and storage, administration, and communication, and for the acquisition and improvement of the skills necessary for such functions;
- ii. Resources, accommodation and facilities for these functions;
- iii. Accommodation for members of the New Zealand Defence Force and any visiting force, training, recreational, welfare and medical facilities for them;
- iv. Facilities for the storage of matériel, food and fuel, and the conservation and display of historic material;
- v. Facilities for the construction, repair and maintenance of vessels, aircraft, vehicles and other equipment, including the vessels, aircraft, vehicles and equipment of forces of other nations;
- vi. To provide for the rapid and efficient deployment of the New Zealand Defence Force; and
- vii. Any other activity required in the delivery of New Zealand Defence Force outputs as described annually in the Departmental Forecast Report: New Zealand Defence Force.

Conditions

Yards

1. The following yards shall apply in respect of designation boundaries except the boundary with the Coastal Marine Area (where no yard shall apply):

ATTACHMENT 2 – DESIGNATIONS CLEAN VERSION

All boundaries: 3m

Building height

2. 9m

Height in Relation to Boundary

3. Buildings must not project beyond a 45 degree recession plane measured from a point 2.5 m vertically above ground level where the designation boundary adjoins a residential zoned site.

Building length

4. Where sites adjoining the designation boundary are zoned residential, those parts of any building which exceed a height of 5 metres and are within 10 metres of the designation boundary are to be wholly confined within the arms of a 130 degree angle formed by two lines intersecting any point on an adjacent residential boundary such that each line forms an angle of 25 degrees with that boundary.

Exceptions and notes for conditions 1-4:

Building height, bulk and location controls apply only in respect of new buildings and additions to existing buildings.

The following structures are exempt from the following building height, bulk and location controls:

- a. Perimeter security fencing up to a height of 3m is exempt from all height, bulk and location controls.
- b. Flagpoles are exempt from building height and height in relation to boundary controls.
- c. Lighting standards up to a maximum height of 12.5m, and lighting standards exceeding a height of 12.5m subject to an outline plan are exempt from all height, bulk and location controls.

Noise limits

5. The LAeq(15 min) noise level and maximum noise level (LAFmax) arising from any activity within the designated area, other than noise from construction, demolition or maintenance, measured at or within the boundary of a property in the residential zones outside the designated area, must not exceed the following limits:

Monday to Saturday 7am-10pm	LA _{eq} (15 min) 55dB
Sunday 9am-6pm	LA _{eq} (15 min) 55dB
All other times	LA _{eq} (15 min) 45dB
	L _{eq} (15 min) 60dB at 63 Hz
	L _{eq} (15 min) 55dB at 125 Hz
	LAF _{max} 75dB

Construction, demolition and maintenance noise limits

6. Noise from construction and demolition activities must meet the requirements of Tables 2 and 3 of New Zealand Standard on Acoustics – Construction Noise (NZS 6803: 1999). The measurement and assessment of construction noise must be in accordance with New Zealand Standard on Acoustics – Construction Noise (NZS 6803: 1999) and the requirements of annex A of New Zealand Standard on Acoustics – Construction Noise (NZS 6803: 1999) must be used if it is necessary to assess the measured L_{eq} levels in high background noise areas.

Exceptions to noise limits:

- a. Military helicopter operations except that:
 - i. There shall not be more than 50 landings and 50 take-offs per calendar year;
 - ii. Over-flying of dwellings by landing helicopters is to be avoided;

ATTACHMENT 2 – DESIGNATIONS CLEAN VERSION

- iii. Military helicopter landings and take-offs will be limited to between the hours of 0700 2200; and
- iv. Landing shall take place at the maximum practical distance from nearby residences (this will be dependent upon ground conditions).
- b. Emergency helicopter operations;
- c. Parade ground activities, gun salutes and other activities for ceremonial occasions, including preparation for such occasions;
- d. Noise from safety signals, warning devices or emergency pressure relief valves, provided they do not sound for more than a reasonable period; and
- e. Noise associated with outdoor recreational activities and sporting events.

Tree Protection

- 7. Pohutukawa trees over 3m in height shall be removed or pruned only for the reasons of:
 - a. Adverse tree health;
 - b. Human safety; and
 - c. Risk of property damage, including to buildings, vehicles, roads, and underground services.
- 8. Trimming and maintenance of pohutukawa trees over 3 m in height is to be undertaken by a qualified arborist.

Lighting

- 9. Lighting in all areas shall conform to the following:
 - a At no time between the hours of 10pm and 7am shall any outdoor lighting be used in a manner that the use of such lighting causes an added illuminance in excess of 20 lux measured horizontally or vertically at any point along any boundary of any adjoining site which is zoned Residential (and outside the designated area); and
 - b All outdoor lighting shall be shielded in such a manner that light emitted by the fixture is projected below a horizontal plane running through the lowest point in the fixture where that light is emitted, or is shielded in such a manner that the lowest edge of the shield is at or below the centre line of the light source.

Aerials and Antennae

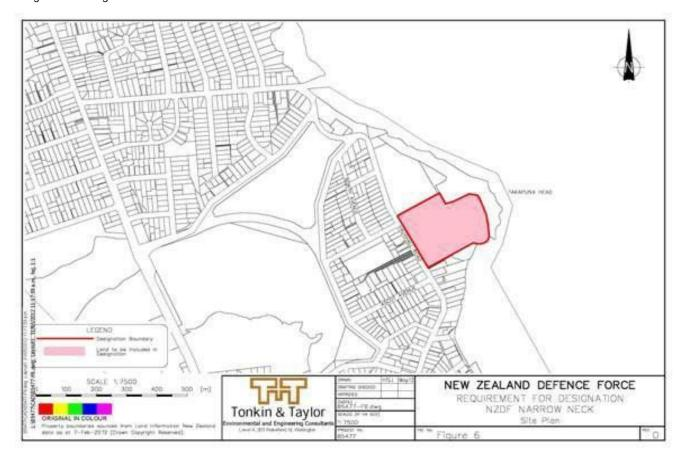
10. Telecommunication and radio communication aerials and antennae that comply with the limits prescribed in NZS2772.1 (1999) New Zealand Standard for radiofrequency fields – maximum exposure levels between 3 kHz and 300 GHz shall be permitted in all parts of the designated area. Where aerials and antennae are attached to buildings, their height plus that of any support structure shall not exceed the height limit of the area by more than 5m.

Administration

- 11. Works and projects that comply with the permitted activity rules of the underlying zoning are incorporated into this designation and, in accordance with section 176A(2)(b) of the Resource Management Act 1991, no outline plan is required for those activities.
- 12. For the avoidance of doubt, maintenance activities do not require an outline plan.

ATTACHMENT 2 - DESIGNATIONS CLEAN VERSION

Figure 6 - Designation NZDF Narrow Neck Site Plan



ATTACHMENT 2 – DESIGNATIONS CLEAN VERSION

4307 Torpedo Bay Facility

Designation Number	4307	
Requiring Authority	Minister of Defence	
Location	Torpedo Bay, Devonport, as shown on Figure 7.	
Rollover Designation	Yes	
Legacy Reference	Designation 89, Auckland Council District Plan (North Shore Section) 2002	
Lapse Date	Given effect to (i.e. no lapse date)	

Purpose

Defence purposes (as defined by section 5 of the Defence Act 1990) - naval base.

The Defence Areas are administered by the New Zealand Defence Force (NZDF) and are currently occupied by NZDF, its contractors and licensees. The Areas are a Defence Work and may be utilised for any or every purpose required by section 5 of the Defence Act 1990, which are as follows:

- a. The defence of New Zealand, and of any area for the defence of which New Zealand is responsible under any Act;
- b. The protection of the interests of New Zealand, whether in New Zealand or elsewhere;
- c. The contribution of forces under collective security treaties, agreements or arrangements;
- d. The contribution of forces to, or for any of the purposes of, the United Nations, or in association with other organisations or States and in accordance with the principles of the Charter of the United Nations;
- e. The provision of assistance to the civil power either in New Zealand or elsewhere in time of emergency; and
- f. The provision of any public service.

The Governor-General of New Zealand, continues to raise and maintain Armed Forces on behalf of Her Majesty the Queen. Given the obligations placed on the New Zealand Defence Force by the Crown to meet the Crown's military defence needs, including those imposed by any enactment or by the policies of the government, the function of the Defence Areas include, at all times, to provide for the following functions of the New Zealand Defence Force (including visiting forces and third parties contracted to the New Zealand Defence Force):

- Defence Force command, land operations, sea operations, air operations, training, logistic support, ship berthing and docking, construction, repair, maintenance, munitions handling and storage, administration, and communication, and for the acquisition and improvement of the skills necessary for such functions;
- ii. Resources, accommodation and facilities for these functions;
- iii. Accommodation for members of the New Zealand Defence Force and any visiting force, training, recreational, welfare and medical facilities for them:
- iv. Facilities for the storage of matériel, food and fuel, and the conservation and display of historic material;
- v. Facilities for the construction, repair and maintenance of vessels, aircraft, vehicles and other equipment, including the vessels, aircraft, vehicles and equipment of forces of other nations;
- vi. To provide for the rapid and efficient deployment of the New Zealand Defence Force; and
- vii. Any other activity required in the delivery of New Zealand Defence Force outputs as described annually in the Departmental Forecast Report: New Zealand Defence Force.

Conditions

Building height

1. 9m

Exceptions and notes for condition 1:

ATTACHMENT 2 – DESIGNATIONS CLEAN VERSION

Building height, bulk and location controls apply only in respect of new buildings and additions to existing buildings. The following structures are excluded from all building height, bulk and location controls:

- a. Flagpoles; and
- b. Lighting standards up to a maximum height of 12.5m, and lighting standards exceeding a height of 12.5m subject to an outline plan.

Noise limits

2. The LAeq(15 min) noise level and maximum noise level (LAFmax) arising from any activity within the designated area, other than noise from construction, demolition or maintenance, measured at or within the boundary of a property in the residential zones outside the designated area, must not exceed the following limits:

Monday to Saturday 7am-10pm	LAeq(15 min) 55dB
Sunday 9am-6pm	LAeq(15 min) 55dB
All other times	LAeq(15 min) 45dB
	Leq(15 min) 60dB at 63 Hz
	Leq(15 min) 55dB at 125 Hz
	LAFmax 75dB

Construction, demolition and maintenance noise limits

3. Noise from construction and demolition activities must meet the requirements of Tables 2 and 3 of New Zealand Standard on Acoustics – Construction Noise (NZS 6803: 1999). The measurement and assessment of construction noise must be in accordance with New Zealand Standard on Acoustics – Construction Noise (NZS 6803: 1999) and the requirements of annex A of New Zealand Standard on Acoustics – Construction Noise (NZS 6803: 1999) must be used if it is necessary to assess the measured Leg levels in high background noise areas.

Exceptions to noise limits:

- a. Military helicopter operations except that:
 - i. There shall not be more than 50 landings and 50 take-offs per calendar year;
 - ii. Over-flying of dwellings by landing helicopters is to be avoided;
 - iii. Military helicopter landings and take-offs will be limited to between the hours of 0700 2200; and
 - iv. Landing shall take place at the maximum practical distance from nearby residences (this will be dependent upon ground conditions).
- b. Emergency helicopter operations;
- c. Parade ground activities, gun salutes and other activities for ceremonial occasions, including preparation for such occasions;
- d. Noise from safety signals, warning devices or emergency pressure relief valves, provided they do not sound for more than a reasonable period; and
- e. Noise associated with outdoor recreational activities and sporting events.

Lighting

- 4. Lighting in all areas shall conform to the following:
 - a. At no time between the hours of 10pm and 7am shall any outdoor lighting be used in a manner that the use of such lighting causes an added illuminance in excess of 20 lux measured horizontally or vertically at any point along any boundary of any adjoining site which is zoned Residential (and outside the designated area); and
 - b. All outdoor lighting shall be shielded in such a manner that light emitted by the fixture is projected below a horizontal plane running through the lowest point in the fixture where that light is emitted, or is shielded in such a manner that the lowest edge of the shield is at or below the centre line of the light source.

ATTACHMENT 2 – DESIGNATIONS CLEAN VERSION

Aerials and Antennae

5. Telecommunication and radio communication aerials and antennae that comply with the limits prescribed in NZS2772.1 (1999) New Zealand Standard for radiofrequency fields – maximum exposure levels between 3 kHz and 300 GHz shall be permitted in all parts of the designated area. Where aerials and antennae are attached to buildings, their height plus that of any support structure shall not exceed the height limit of the area by more than five metres.

Administration

- 6. Works and projects that comply with the permitted activity rules of the underlying zoning are incorporated into this designation and, in accordance with section 176A(2)(b) of the Resource Management Act 1991, no outline plan is required for those activities.
- 7. For the avoidance of doubt, maintenance activities do not require an outline plan.

Heritage

- 8. Where any construction works for a project involve the total or substantial demolition of, or modifications to, a scheduled historic heritage place, any outline plan that is required shall, pursuant to s176A(3)(f), include:
 - a. an assessment of the effects on the historic heritage values of the place;
 - b. a consideration of alternative methods and/or appropriate mitigation to prevent or avoid damage, loss or destruction of the values of the scheduled historic heritage place.

This condition shall not apply in respect of repair or maintenance of the scheduled historic heritage place.

This condition shall not apply where there is a conservation plan or similar plan (such as a NZDF Heritage Management Plan) for the management of the scheduled historic heritage place and the proposed construction works are in accordance with this plan.

ATTACHMENT 2 – DESIGNATIONS CLEAN VERSION

Figure 7 - Designation NZDF Torpedo Bay Site Plan



ATTACHMENT 2 – DESIGNATIONS CLEAN VERSION

4308 Devonport Naval Base - South Yard

Designation Number	4308
Requiring Authority	Minister of Defence
Location	South of Calliope Road, and west of Spring Street, Devonport. All that area of land depicted on Figure 8 labelled "South Yard".
Rollover Designation	Yes
Legacy Reference	Designation 91, Auckland Council District Plan (North Shore Section) 2002
Lapse Date	Given effect to (i.e. no lapse date)

Purpose

Defence purposes (as defined by section 5 of the Defence Act 1990) - naval base.

The Defence Areas are administered by the New Zealand Defence Force (NZDF) and are currently occupied by NZDF, its contractors and licensees. The Areas are a Defence Work and may be utilised for any or every purpose required by section 5 of the Defence Act 1990, which are as follows:

- a. The defence of New Zealand, and of any area for the defence of which New Zealand is responsible under any Act;
- b. The protection of the interests of New Zealand, whether in New Zealand or elsewhere;
- c. The contribution of forces under collective security treaties, agreements or arrangements;
- d. The contribution of forces to, or for any of the purposes of, the United Nations, or in association with other organisations or States and in accordance with the principles of the Charter of the United Nations;
- e. The provision of assistance to the civil power either in New Zealand or elsewhere in time of emergency; and
- f. The provision of any public service.

The Governor-General of New Zealand, continues to raise and maintain Armed Forces on behalf of Her Majesty the Queen. Given the obligations placed on the New Zealand Defence Force by the Crown to meet the Crown's military defence needs, including those imposed by any enactment or by the policies of the government, the function of the Defence Areas include, at all times, to provide for the following functions of the New Zealand Defence Force (including visiting forces and third parties contracted to the New Zealand Defence Force):

- Defence Force command, land operations, sea operations, air operations, training, logistic support, ship berthing and docking, construction, repair, maintenance, munitions handling and storage, administration, and communication, and for the acquisition and improvement of the skills necessary for such functions;
- ii. Resources, accommodation and facilities for these functions;
- iii. Accommodation for members of the New Zealand Defence Force and any visiting force, training, recreational, welfare and medical facilities for them;
- iv. Facilities for the storage of matériel, food and fuel, and the conservation and display of historic material;
- v. Facilities for the construction, repair and maintenance of vessels, aircraft, vehicles and other equipment, including the vessels, aircraft, vehicles and equipment of forces of other nations;
- vi. To provide for the rapid and efficient deployment of the New Zealand Defence Force; and
- vii. Any other activity required in the delivery of New Zealand Defence Force outputs as described annually in the Departmental Forecast Report: New Zealand Defence Force.

ATTACHMENT 2 – DESIGNATIONS CLEAN VERSION

Conditions

Yards

- 1. DNB South Yard: Calliope Road
 - a. The following yards shall apply in respect of designation boundaries except the boundary with the Coastal Marine Area (where no yard shall apply):

Calliope Road and Spring Street: 3m

All other boundaries: 1.2m.

b. The following yard shall apply in respect of the cliff top: 10m

For the purposes of this control, cliff top is defined as the point at which the gradient of the slope (as approached from the top of the slope) reaches a gradient steeper than 1 in 0.5.

2. DNB - South Yard: Philomel

The following yard shall apply in respect of the designation boundary with Spring Street: 5m

Building height

3. DNB - South Yard: Calliope Road

9m

4. DNB - South Yard: Philomel and DNB - South Yard: Dockyard

18m

Height in Relation to Boundary

5. DNB - South Yard: Calliope Road and DNB - South Yard: Philomel: Buildings must not project beyond a 45 degree recession plane measured from a point 2.5 m vertically above ground level where the designation boundary adjoins a residential zoned site.

Building length

6. DNB - South Yard: Calliope Road: Where sites adjoining the designation boundary are zoned residential, those parts of any building which exceed a height of 5 metres and are within 10 metres of the designation boundary are to be wholly confined within the arms of a 130 degree angle formed by two lines intersecting any point on an adjacent residential boundary such that each line forms an angle of 25 degrees with that boundary.

Exceptions and notes for conditions 1-6:

Building height, bulk and location controls apply only in respect of new buildings and additions to existing buildings.

The following structures are exempt from the following building height, bulk and location controls:

- a. Perimeter security fencing up to a height of 3 m is exempt from all height, bulk and location controls. Flagpoles are exempt from:
 - i. yard control at DNB South Yard: Philomel
 - ii. building height control at DNB South Yard: Calliope Road, Philomel, and Dockyard; and
 - iii. height in relation to boundary at DNB South Yard: Calliope Road and Philomel;
- b. Lighting standards up to a maximum height of 12.5m, and lighting standards exceeding a height of 12.5m subject to an outline plan, are exempt from:
 - i. yard control at DNB South Yard: Calliope Road and Philomel;
 - ii. building height control at DNB South Yard: Calliope Road, Philomel, and Dockyard;
 - iii. height in relation to boundary control at DNB South Yard: Calliope Road, and Philomel; and
 - iv. building length at DNB South Yard: Calliope Road;

ATTACHMENT 2 – DESIGNATIONS CLEAN VERSION

- c. Structures in the DNB South Yard: Calliope Road that provide pedestrian or vehicular access to or from the cliff are exempt from yard and building height controls;
- d. Structures associated with the operation of any Main Gate at DNB South Yard: Philomel, including but not limited to offices and security features, are exempt from yard and height controls;
- e. Lift motors, fly towers, machinery rooms, water towers, towers, turrets, provided they do not exceed 3m above permitted height and do not exceed 10% of the area of the roof to the storey below are exempt from all building height, bulk and location controls at DNB South Yard: Philomel and Dockyard;
- f. Cranes and derricks, and structures necessary to accommodate cranes and derricks and ship superstructures, up to 25m are exempt from building height control at DNB South Yard: Dockyard; and
- g. Structures that are necessary to provide for access from the cliff top to buildings below, in not more than three locations, are exempt from the building height control at DNB South Yard: Philomel.

Noise limits

7. The LAeq(15 min) noise level and maximum noise level (LAFmax) arising from any activity within the designated area, other than noise from construction, demolition or maintenance, measured at or within the boundary of a property in the residential zones outside the designated area, must not exceed the following limits:

Monday to Saturday 7am-10pm	LAeq(15 min) 55dB
Sunday 9am-6pm	LAeq(15 min) 55dB
All other times	LAeq(15 min) 45dB
	Leq(15 min) 60dB at 63 Hz
	Leq(15 min) 55dB at 125 Hz
	LAFmax 75dB

Construction, demolition and maintenance noise limits

8. Noise from construction and demolition activities must meet the requirements of Tables 2 and 3 of New Zealand Standard on Acoustics – Construction Noise (NZS 6803: 1999). The measurement and assessment of construction noise must be in accordance with New Zealand Standard on Acoustics – Construction Noise (NZS 6803: 1999) and the requirements of annex A of New Zealand Standard on Acoustics – Construction Noise (NZS 6803: 1999) must be used if it is necessary to assess the measured Leq levels in high background noise areas.

Exceptions to noise limits:

- a. Military helicopter operations except that:
 - a. There shall not be more than 50 landings and 50 take-offs per calendar year;
 - b. Over-flying of dwellings by landing helicopters is to be avoided;
 - c. Military helicopter landings and take-offs will be limited to between the hours of 0700 2200; and
 - d. Landing shall take place at the maximum practical distance from nearby residences (this will be dependent upon ground conditions).
- b. Emergency helicopter operations;
- c. Parade ground activities, gun salutes and other activities for ceremonial occasions, including preparation for such occasions;
- d. Noise from safety signals, warning devices or emergency pressure relief valves, provided they do not sound for more than a reasonable period; and
- e. Noise associated with outdoor recreational activities and sporting events.

Tree Protection

DNB - South Yard: Calliope Road
 Pohutukawa trees over 3 m in height on the cliff top shall be removed or pruned only for the reasons of:

ATTACHMENT 2 – DESIGNATIONS CLEAN VERSION

- a. Adverse tree health;
- b. Human safety;
- c. Cliff stability; and
- d. Risk of property damage, including to buildings, vehicles, roads, and underground services.
- 10. Trimming and maintenance of all native trees on the cliff top is to be undertaken by a qualified arborist.

For the purposes of this control, cliff top is defined as the point at which the gradient of the slope (as approached from the top of the slope) reaches a gradient steeper than 1 in 0.5, plus the first 10m back from the top of the cliff top.

Lighting

- 11. Lighting in all areas shall conform to the following:
 - a. At no time between the hours of 10pm and 7am shall any outdoor lighting be used in a manner that the use of such lighting causes an added illuminance in excess of 20 lux measured horizontally or vertically at any point along any boundary of any adjoining site which is zoned Residential (and outside the designated area); and
 - b. All outdoor lighting shall be shielded in such a manner that light emitted by the fixture is projected below a horizontal plane running through the lowest point in the fixture where that light is emitted, or is shielded in such a manner that the lowest edge of the shield is at or below the centre line of the light source.

Aerials and Antennae

12. Telecommunication and radio communication aerials and antennae that comply with the limits prescribed in NZS 2772.1 (1999) New Zealand Standard for radiofrequency fields – maximum exposure levels between 3 kHz and 300 GHz shall be permitted in all parts of the designated area. Where aerials and antennae are attached to buildings, their height plus that of any support structure shall not exceed the height limit of the area by more than 5m.

Administration

- 13. Works and projects that comply with the permitted activity rules of the underlying zoning are incorporated into this designation and, in accordance with section 176A(2)(b) of the Resource Management Act 1991, no outline plan is required for those activities.
- 14. For the avoidance of doubt, maintenance activities do not require an outline plan.

Historic Heritage

- 15. Where any construction works for a project involve the total or substantial demolition of, or modifications to, a scheduled historic heritage place, any outline plan that is required shall, pursuant to s176A(3)(f), include:
 - a. an assessment of the effects on the historic heritage values of the place;
 - b. a consideration of alternative methods and/or appropriate mitigation to prevent or avoid damage, loss or destruction of the values of the scheduled historic heritage place.

This condition shall not apply in respect of repair or maintenance of the scheduled historic heritage place.

This condition shall not apply where there is a conservation plan or similar plan (such as a NZDF Heritage Management Plan) for the management of the scheduled historic heritage place and the proposed construction works are in accordance with this plan.

ATTACHMENT 2 - DESIGNATIONS CLEAN VERSION

Figure 8 - Designation NZDF Devonport Site Plan

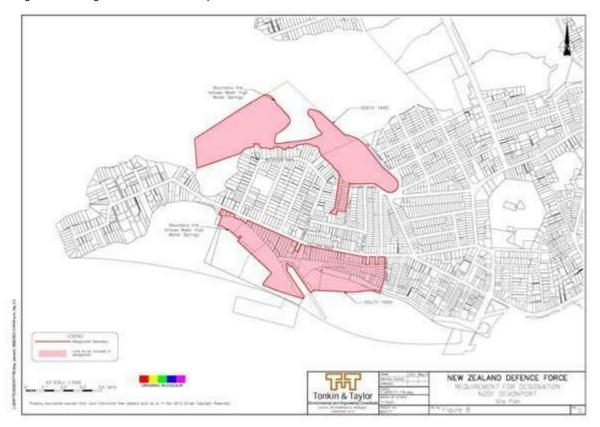
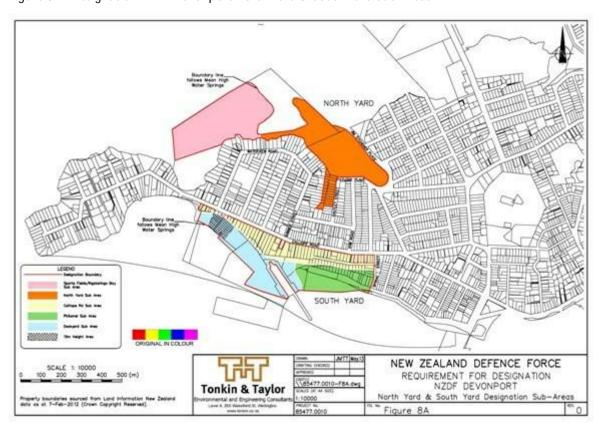


Figure 8A - Designation NZDF Devonport North Yard & South Yard Sub-Areas



ATTACHMENT 2 – DESIGNATIONS CLEAN VERSION

4309 Devonport Naval Base - North Yard

Designation Number	4309
Requiring Authority	Minister of Defence
Location	West of Jim Titchener Parade and Cautley Street, Devonport. All that area of land depicted on Figure 8 labelled "North Yard".
Rollover Designation	Yes
Legacy Reference	Designation 92, Auckland Council District Plan (North Shore Section) 2002
Lapse Date	Given effect to (i.e. no lapse date)

Purpose

Defence purposes (as defined by section 5 of the Defence Act 1990) - naval base.

The Defence Areas are administered by the New Zealand Defence Force (NZDF) and are currently occupied by NZDF, its contractors and licensees. The Areas are a Defence Work and may be utilised for any or every purpose required by section 5 of the Defence Act 1990, which are as follows:

- a. The defence of New Zealand, and of any area for the defence of which New Zealand is responsible under any Act;
- b. The protection of the interests of New Zealand, whether in New Zealand or elsewhere;
- c. The contribution of forces under collective security treaties, agreements or arrangements;
- d. The contribution of forces to, or for any of the purposes of, the United Nations, or in association with other organisations or States and in accordance with the principles of the Charter of the United Nations;
- e. The provision of assistance to the civil power either in New Zealand or elsewhere in time of emergency; and
- f. The provision of any public service.

The Governor-General of New Zealand, continues to raise and maintain Armed Forces on behalf of Her Majesty the Queen. Given the obligations placed on the New Zealand Defence Force by the Crown to meet the Crown's military defence needs, including those imposed by any enactment or by the policies of the government, the function of the Defence Areas include, at all times, to provide for the following functions of the New Zealand Defence Force (including visiting forces and third parties contracted to the New Zealand Defence Force):

- i. Defence Force command, land operations, sea operations, air operations, training, logistic support, ship berthing and docking, construction, repair, maintenance, munitions handling and storage, administration, and communication, and for the acquisition and improvement of the skills necessary for such functions;
- ii. Resources, accommodation and facilities for these functions;
- iii. Accommodation for members of the New Zealand Defence Force and any visiting force, training, recreational, welfare and medical facilities for them;
- iv. Facilities for the storage of matériel, food and fuel, and the conservation and display of historic material;
- v. Facilities for the construction, repair and maintenance of vessels, aircraft, vehicles and other equipment, including the vessels, aircraft, vehicles and equipment of forces of other nations;
- vi. To provide for the rapid and efficient deployment of the New Zealand Defence Force; and
- vii. Any other activity required in the delivery of New Zealand Defence Force outputs as described annually in the Departmental Forecast Report: New Zealand Defence Force.

ATTACHMENT 2 – DESIGNATIONS CLEAN VERSION

Conditions

Yards

1. The following yards shall apply in respect of designation boundaries except the boundary with the Coastal Marine Area (where no yard shall apply):

All boundaries: 3m

Building height

2. 12.5m

Height in Relation to Boundary

3. Buildings must not project beyond a 45 degree recession plane measured from a point 2.5 m vertically above ground level where the designation boundary adjoins a residential zoned site.

Building length

4. Where sites adjoining the designation boundary are zoned residential, those parts of any building which exceed a height of 5 metres and are within 10 metres of the designation boundary are to be wholly confined within the arms of a 130 degree angle formed by two lines intersecting any point on an adjacent residential boundary such that each line forms an angle of 25 degrees with that boundary.

Maximum site coverage

DNB - North Yard: Sports fields
 The maximum permitted site coverage or cumulative total area of buildings must not exceed 35%.

Minimum permeable area

DNB - North Yard: Sports fields
 The minimum permeable area must not be less than 25%.

Exceptions and notes for conditions 1-6:

Building height, bulk and location controls apply only in respect of new buildings and additions to existing buildings.

The following structures are exempt from the following building height, bulk and location controls:

- a. Perimeter security fencing up to a height of 3m is exempt from all height, bulk and location controls.;
- b. Flagpoles are exempt from building height and height in relation to boundary controls. Additionally flagpoles at DNB North Yard: Sports fields are exempt from building length controls.
- c. Lighting standards up to a maximum height of 12.5m, and lighting standards exceeding a height of 12.5m subject to an outline plan, are exempt from all height, bulk and location controls.

Noise limits

7. The LAeq(15 min) noise level and maximum noise level (LAFmax) arising from any activity within the designated area, other than noise from construction, demolition or maintenance, measured at or within the boundary of a property in the residential zones outside the designated area, must not exceed the following limits:

ATTACHMENT 2 - DESIGNATIONS CLEAN VERSION

Monday to Saturday 7am-10pm	LAeq(15 min) 55dB
Sunday 9am-6pm	LAeq(15 min) 55dB
All other times	LAeq(15 min) 45dB
	Leq(15 min) 60dB at 63 Hz
	Leq(15 min) 55dB at 125 Hz
	LAFmax 75dB

Construction, demolition and maintenance noise limits

8. Noise from construction and demolition activities must meet the requirements of Tables 2 and 3 of New Zealand Standard on Acoustics – Construction Noise (NZS 6803: 1999). The measurement and assessment of construction noise must be in accordance with New Zealand Standard on Acoustics – Construction Noise (NZS 6803: 1999) and the requirements of annex A of New Zealand Standard on Acoustics – Construction Noise (NZS 6803: 1999) must be used if it is necessary to assess the measured Leq levels in high background noise areas.

Exceptions to noise limits:

- a. Military helicopter operations except that:
 - i. There shall not be more than 50 landings and 50 take-offs per calendar year;
 - ii. Over-flying of dwellings by landing helicopters is to be avoided;
 - iii. Military helicopter landings and take-offs will be limited to between the hours of 0700 2200; and
 - iv. Landing shall take place at the maximum practical distance from nearby residences (this will be dependent upon ground conditions).
- b. Emergency helicopter operations;
- c. Parade ground activities, gun salutes and other activities for ceremonial occasions, including preparation for such occasions;
- d. Noise from safety signals, warning devices or emergency pressure relief valves, provided they do not sound for more than a reasonable period; and
- e. Noise associated with outdoor recreational activities and sporting events.

Lighting

- 9. Lighting in all areas shall conform to the following:
 - a. At no time between the hours of 10pm and 7am shall any outdoor lighting be used in a manner that the use of such lighting causes an added illuminance in excess of 20 lux measured horizontally or vertically at any point along any boundary of any adjoining site which is zoned Residential (and outside the designated area); and
 - b. All outdoor lighting shall be shielded in such a manner that light emitted by the fixture is projected below a horizontal plane running through the lowest point in the fixture where that light is emitted, or is shielded in such a manner that the lowest edge of the shield is at or below the centre line of the light source.

Aerials and Antennae

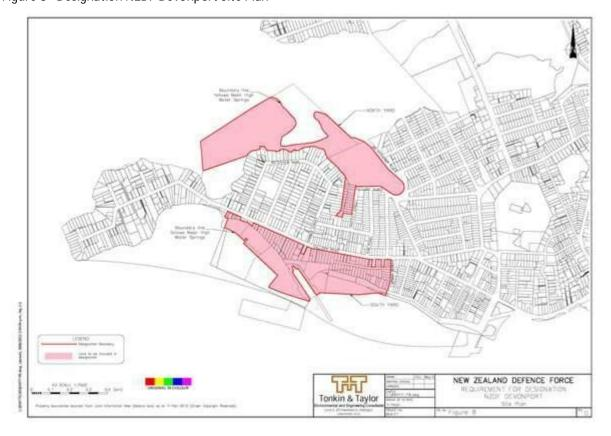
- 10. Telecommunication and radio communication aerials and antennae that comply with the limits prescribed in NZS
- 11. 2772.1 (1999) New Zealand Standard for radiofrequency fields maximum exposure levels between 3 kHz and 300 GHz shall be permitted in all parts of the designated area. Where aerials and antennae are attached to buildings, their height plus that of any support structure shall not exceed the height limit of the area by more than 5m.

ATTACHMENT 2 - DESIGNATIONS CLEAN VERSION

Administration

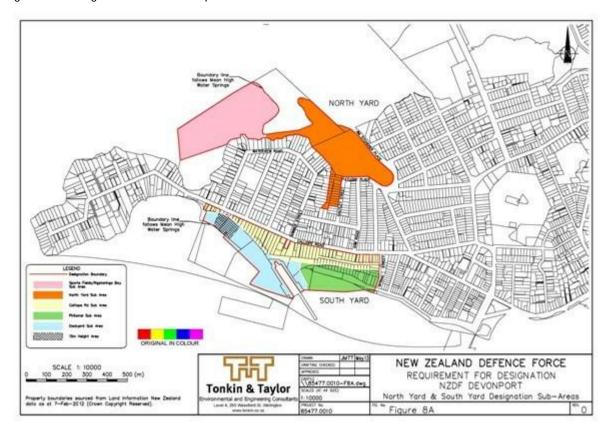
- 12. Works and projects that comply with the permitted activity rules of the underlying zoning are incorporated into this designation and, in accordance with section 176A(2)(b) of the Resource Management Act 1991, no outline plan is required for those activities.
- 13. For the avoidance of doubt, maintenance activities do not require an outline plan.

Figure 8 - Designation NZDF Devonport Site Plan



ATTACHMENT 2 - DESIGNATIONS CLEAN VERSION

Figure 8A - Designation NZDF Devonport North Yard & South Yard Sub-Areas



ATTACHMENT 2 – DESIGNATIONS CLEAN VERSION

4310 Whenuapai Airbase

Designation Number	4310
Requiring Authority	Minister of Defence
Location	Brigham Creek Road, Kowhai Road, Kauri Road and Bristol Road, Whenuapai as shown on Figure 9A-1.
Rollover Designation	Yes
Legacy Reference	Designation MD1, Auckland Council District Plan (Waitakere Section) 2003
Lapse Date	Given effect to (i.e. no lapse date)

Purpose

Defence purposes (as defined by section 5 of the Defence Act 1990) - air base.

The Defence Areas are administered by the New Zealand Defence Force (NZDF) and are currently occupied by NZDF, its contractors and licensees. The Areas are a Defence Work and may be utilised for any or every purpose required by section 5 of the Defence Act 1990, which are as follows:

- a. The defence of New Zealand, and of any area for the defence of which New Zealand is responsible under any Act;
- b. The protection of the interests of New Zealand, whether in New Zealand or elsewhere;
- c. The contribution of forces under collective security treaties, agreements or arrangements;
- d. The contribution of forces to, or for any of the purposes of, the United Nations, or in association with other organisations or States and in accordance with the principles of the Charter of the United Nations;
- e. The provision of assistance to the civil power either in New Zealand or elsewhere in time of emergency; and
- f. The provision of any public service.

The Governor-General of New Zealand, continues to raise and maintain Armed Forces on behalf of Her Majesty the Queen. Given the obligations placed on the New Zealand Defence Force by the Crown to meet the Crown's military defence needs, including those imposed by any enactment or by the policies of the government, the function of the Defence Areas include, at all times, to provide for the following functions of the New Zealand Defence Force (including visiting forces and third parties contracted to the New Zealand Defence Force):

- i. Defence Force command, land operations, sea operations, air operations, training, logistic support, ship berthing and docking, construction, repair, maintenance, munitions handling and storage, administration, and communication, and for the acquisition and improvement of the skills necessary for such functions;
- ii. Resources, accommodation and facilities for these functions;
- iii. Accommodation for members of the New Zealand Defence Force and any visiting force, training, recreational, welfare and medical facilities for them;
- iv. Facilities for the storage of matériel, food and fuel, and the conservation and display of historic material;
- v. Facilities for the construction, repair and maintenance of vessels, aircraft, vehicles and other equipment, including the vessels, aircraft, vehicles and equipment of forces of other nations;
- vi. To provide for the rapid and efficient deployment of the New Zealand Defence Force; and
- vii. Any other activity required in the delivery of New Zealand Defence Force outputs as described annually in the Departmental Forecast Report: New Zealand Defence Force.

Conditions

Aircraft Noise

1. Aircraft operations on the RNZAF Airbase shall not exceed a day/night (Ldn) level of:

ATTACHMENT 2 – DESIGNATIONS CLEAN VERSION

- a. 65dBA outside the Airnoise Boundary (Ldn 65 dBA Contour) shown on the Airbase Noise map; and
- b. 55dBA outside the Outer Control Boundary (Ldn 55 dBA Contour) shown on the Airbase Noise map.

For the purpose of this control noise will be measured in accordance with the NZS 6805:1992 and calculated, as stated in NZS 6805:1992, using FAA Integrated Noise Model (INM) and records of actual aircraft operations and calculated as a 90 day rolling logarithmic average.

Exceptions to noise limits:

- a. The aircraft is landing in an emergency;
- b. The aircraft is landing at the Airbase as an alternative in adverse weather conditions; or
- c. The aircraft is using the airfield as part of a search and rescue operation or civil emergency.

Administration

- Works and projects that comply with the permitted activity rules of the underlying zoning are incorporated into
 this designation and, in accordance with section 176A(2)(b) of the Resource Management Act 1991, no outline
 plan is required for those activities.
- 3. For the avoidance of doubt, maintenance activities do not require an outline plan.

Historic Heritage

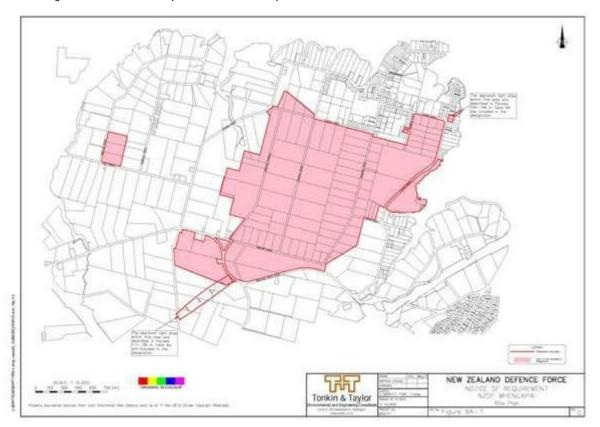
- 4. Where any construction works for a project involve the total or substantial demolition of, or modifications to, a scheduled historic heritage place, any outline plan that is required shall, pursuant to s176A(3)(f), include:
 - a. an assessment of the effects on the historic heritage values of the place;
 - b. a consideration of alternative methods and/or appropriate mitigation to prevent or avoid damage, loss or destruction of the values of the scheduled historic heritage place.

This condition shall not apply in respect of repair or maintenance of the scheduled historic heritage place.

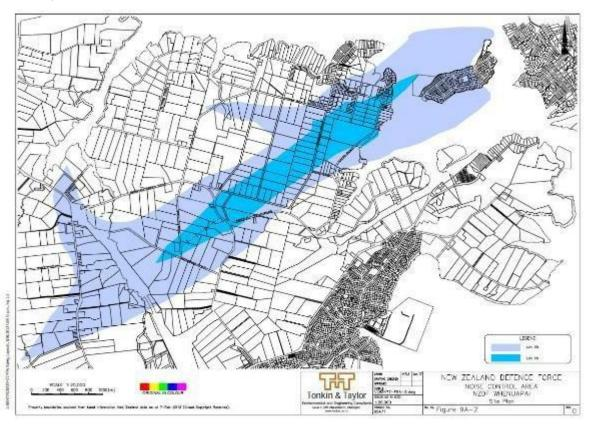
This condition shall not apply where there is a conservation plan or similar plan (such as a NZDF Heritage Management Plan) for the management of the scheduled historic heritage place and the proposed construction works are in accordance with this plan.

ATTACHMENT 2 - DESIGNATIONS CLEAN VERSION

Drawing 9A-1 - Notice of Requirement Whenuapai Site Plan



Drawing 9A-2 - Noise Control Area Whenuapai Site Plan



ATTACHMENT 2 – DESIGNATIONS CLEAN VERSION

4311 Whenuapai Airfield Approach and Departure Path Protection

Designation Number	4311
Requiring Authority	Minister of Defence
Location	Airspace in the vicinity of Whenuapai Airfield, as shown on the attached maps.
Rollover Designation	Yes
Legacy Reference	Auckland Council District Plan (Waitakere Section) 2003; and Auckland Council District Plan (North Shore Section) 2002
Lapse Date	Given effect to (i.e. no lapse date)

Purpose

Defence purposes (as defined by section 5 of the Defence Act 1990) - protection of approach and departure paths.

The Defence Areas are administered by the New Zealand Defence Force (NZDF) and are currently occupied by NZDF, its contractors and licensees. The Areas are a Defence Work and may be utilised for any or every purpose required by section 5 of the Defence Act 1990, which are as follows:

- a. The defence of New Zealand, and of any area for the defence of which New Zealand is responsible under any Act;
- b. The protection of the interests of New Zealand, whether in New Zealand or elsewhere;
- c. The contribution of forces under collective security treaties, agreements or arrangements;
- d. The contribution of forces to, or for any of the purposes of, the United Nations, or in association with other organisations or States and in accordance with the principles of the Charter of the United Nations;
- e. The provision of assistance to the civil power either in New Zealand or elsewhere in time of emergency; and
- f. The provision of any public service.

The Governor-General of New Zealand, continues to raise and maintain Armed Forces on behalf of Her Majesty the Queen. Given the obligations placed on the New Zealand Defence Force by the Crown to meet the Crown's military defence needs, including those imposed by any enactment or by the policies of the government, the function of the Defence Areas include, at all times, to provide for the following functions of the New Zealand Defence Force (including visiting forces and third parties contracted to the New Zealand Defence Force):

- i. Defence Force command, land operations, sea operations, air operations, training, logistic support, ship berthing and docking, construction, repair, maintenance, munitions handling and storage, administration, and communication, and for the acquisition and improvement of the skills necessary for such functions;
- ii. Resources, accommodation and facilities for these functions;
- iii. Accommodation for members of the New Zealand Defence Force and any visiting force, training, recreational, welfare and medical facilities for them;
- iv. Facilities for the storage of matériel, food and fuel, and the conservation and display of historic material;
- v. Facilities for the construction, repair and maintenance of vessels, aircraft, vehicles and other equipment, including the vessels, aircraft, vehicles and equipment of forces of other nations;
- vi. To provide for the rapid and efficient deployment of the New Zealand Defence Force; and
- vii. Any other activity required in the delivery of New Zealand Defence Force outputs as described annually in the Departmental Forecast Report: New Zealand Defence Force.

ATTACHMENT 2 – DESIGNATIONS CLEAN VERSION

Conditions

Restrictions Relating to Approach Paths

- 1. The approval in writing of the New Zealand Defence Force is required prior to the erection of any building, change in use of any land or building, or any subdivision of land, and prior to any building or resource consent application for such works/activities, within the areas of the designation shown on the planning maps as 'land use and subdivision subject to NZDF approval'. These areas are generally within 1,000 metres of the runways.
- 2. No obstacle shall penetrate the approach and departure path obstacle limitation surfaces shown on the planning maps and explained by the text "Explanation of Protection Surfaces Whenuapai Airfield" and Diagram MD1A below without the prior approval in writing of the New Zealand Defence Force. This restriction shall not apply to any building being erected which has a height of not more than 9.0 metres above natural ground level.

Explanation of Surfaces

The protection surfaces have been developed in accordance with NZ Civil Aviation Circulars (AC) 139-6 and AC 13910. Where two or more surfaces (whether take off, approach, transitional, horizontal or conical surfaces) coincide, the lower shall apply.

1. Takeoff, Approach and Transitional Surfaces

The Takeoff and Approach surfaces coincide and commence at 60 metres from the end of the runway threshold. The width of the start of the surface is 300 metres for Runways 03 and 21 and 180 metres for Runways 08 and 26. Each surface diverges in width each side at a rate of 1:6.6 (15%) and extends at a gradient of 1 in 50 (2%) for a total distance of 15 kilometres. As a result, maximum permitted building altitude increases with distance from the Airfield.

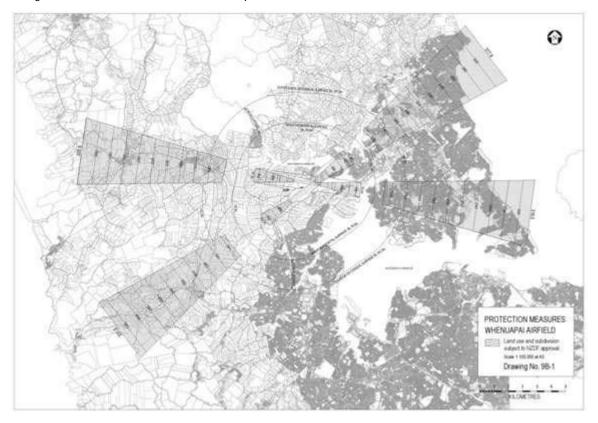
The Transitional Side Surfaces, which restrict building altitudes either side of the runway, are imposed either side of the aerodrome strip. The Transitional Side Surface slopes upward from the edge of the aerodrome strip at a gradient of 1:7 (14.3%) to the inner edge of the Inner Horizontal Surface at a height of 45 metres above the Aerodrome Elevation and at an elevation of 76.3 metres above mean sea level (AMSL). The effect of these surfaces on maximum building altitude is illustrated in Diagram MD1A.

2. Inner Horizontal and Conical Surfaces.

The Inner Horizontal Surface is a horizontal "near circular" plane extending 4000 metres out from the edge of the aerodrome strip at a height of 45 metres above the Aerodrome Elevation and at an elevation of 76.3 metres above mean sea level (AMSL). The Conical Surface is an upward sloping surface that extends outwards from the outer edge of the Inner Horizontal Surface at a gradient of 5% to an elevation of 150m above the Aerodrome Elevation and at an elevation of 181.3 metres above mean sea level (AMSL). The effect of these surfaces on maximum permitted altitude of buildings and other objects is illustrated in Diagram MD1A.

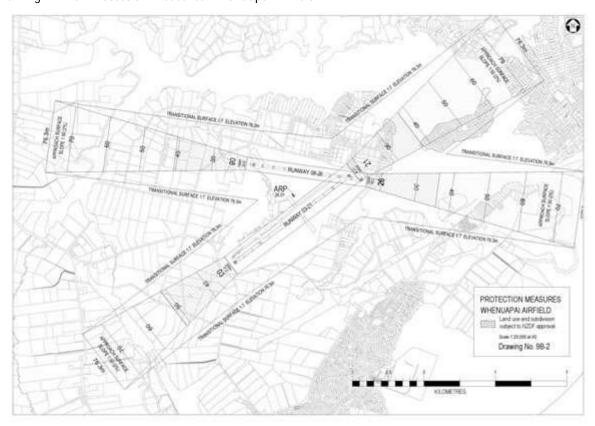
ATTACHMENT 2 – DESIGNATIONS CLEAN VERSION

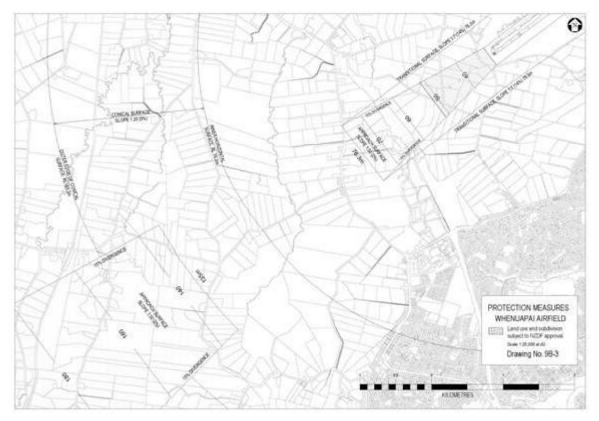
Drawing 9B-1 - Protection Measures Whenuapai Airfield



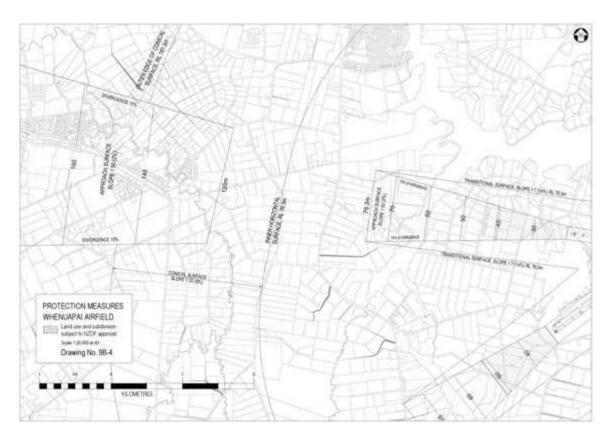
ATTACHMENT 2 - DESIGNATIONS CLEAN VERSION

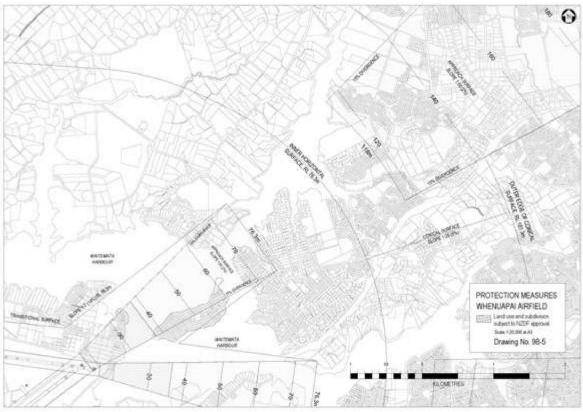
Drawing 9B-2-6 - Protection Measures Whenuapai Airfield





ATTACHMENT 2 – DESIGNATIONS CLEAN VERSION





ATTACHMENT 2 - DESIGNATIONS CLEAN VERSION

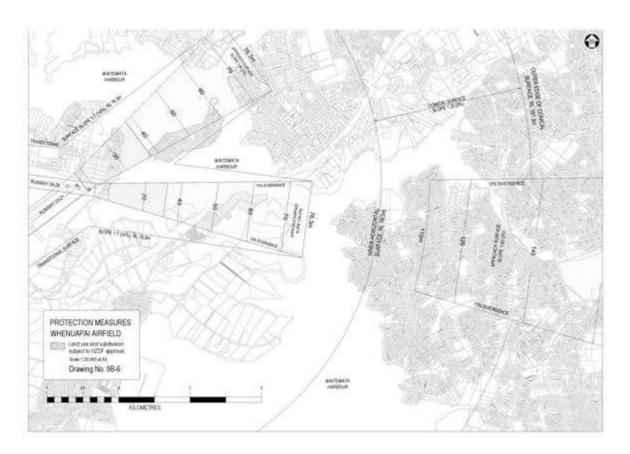
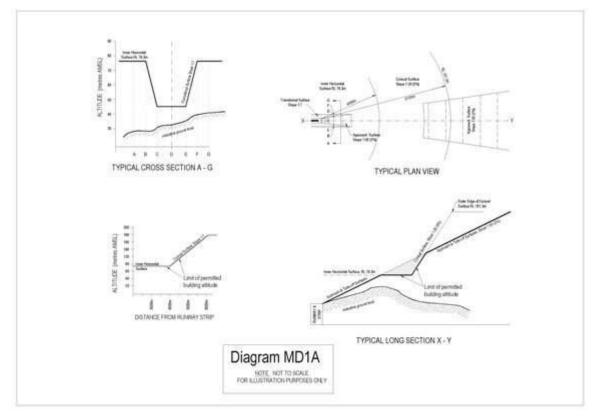


Diagram MD1A - Typical Cross Sections and Plan view



ATTACHMENT 2 – DESIGNATIONS CLEAN VERSION

4312 South Head Weapons Range

Designation Number	4312
Requiring Authority	Minister of Defence
Location	Kaipara Harbour – South Head, as shown on Figure 10.
Rollover Designation	Yes
Legacy Reference	Designation 920, Auckland Council District Plan (Rodney Section) 2011
Lapse Date	Given effect to (i.e. no lapse date)

Purpose

Defence purposes (as defined by section 5 of the Defence Act 1990) - air weapons range danger template.

The Defence Areas are administered by the New Zealand Defence Force (NZDF) and are currently occupied by NZDF, its contractors and licensees. The Areas are a Defence Work and may be utilised for any or every purpose required by section 5 of the Defence Act 1990, which are as follows:

- a. The defence of New Zealand, and of any area for the defence of which New Zealand is responsible under any Act;
- b. The protection of the interests of New Zealand, whether in New Zealand or elsewhere;
- c. The contribution of forces under collective security treaties, agreements or arrangements;
- d. The contribution of forces to, or for any of the purposes of, the United Nations, or in association with other organisations or States and in accordance with the principles of the Charter of the United Nations;
- e. The provision of assistance to the civil power either in New Zealand or elsewhere in time of emergency; and
- f. The provision of any public service.

The Governor-General of New Zealand, continues to raise and maintain Armed Forces on behalf of Her Majesty the Queen. Given the obligations placed on the New Zealand Defence Force by the Crown to meet the Crown's military defence needs, including those imposed by any enactment or by the policies of the government, the function of the Defence Areas include, at all times, to provide for the following functions of the New Zealand Defence Force (including visiting forces and third parties contracted to the New Zealand Defence Force):

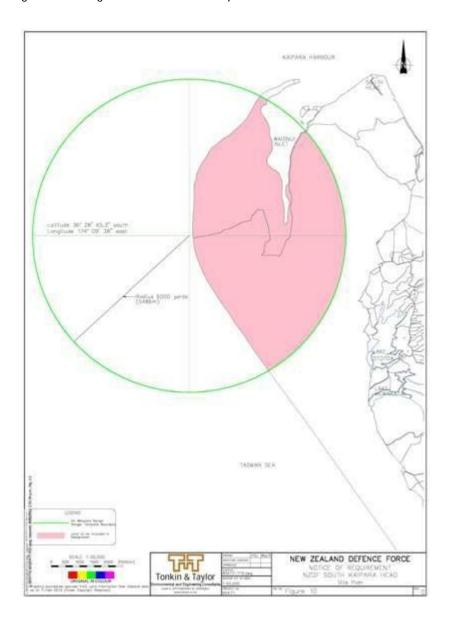
- i. Defence Force command, land operations, sea operations, air operations, training, logistic support, ship berthing and docking, construction, repair, maintenance, munitions handling and storage, administration, and communication, and for the acquisition and improvement of the skills necessary for such functions;
- ii. Resources, accommodation and facilities for these functions;
- iii. Accommodation for members of the New Zealand Defence Force and any visiting force, training, recreational, welfare and medical facilities for them;
- iv. Facilities for the storage of matériel, food and fuel, and the conservation and display of historic material;
- v. Facilities for the construction, repair and maintenance of vessels, aircraft, vehicles and other equipment, including the vessels, aircraft, vehicles and equipment of forces of other nations;
- vi. To provide for the rapid and efficient deployment of the New Zealand Defence Force; and
- vii. Any other activity required in the delivery of New Zealand Defence Force outputs as described annually in the Departmental Forecast Report: New Zealand Defence Force.

ATTACHMENT 2 - DESIGNATIONS CLEAN VERSION

Conditions

No conditions

Figure 10 - Designation NZDF South Kaipara Head Site Plan



ATTACHMENT 2 – DESIGNATIONS CLEAN VERSION

4313 Hobsonville Base

Designation Number	4313
Requiring Authority	Minister of Defence
Location	Clark Road, Hobsonville as shown in Figure 11 below.
Rollover Designation	Yes
Legacy Reference	Designation MD1, Auckland Council District Plan (Waitakere Section) 2003
Lapse Date	Given effect to (i.e. no lapse date)

Purpose

Defence purposes (as defined by section 5 of the Defence Act 1990) - administration and operations.

The Defence Areas are administered by the New Zealand Defence Force (NZDF) and are currently occupied by NZDF, its contractors and licensees. The Areas are a Defence Work and may be utilised for any or every purpose required by section 5 of the Defence Act 1990, which are as follows:

- a. The defence of New Zealand, and of any area for the defence of which New Zealand is responsible under any Act;
- b. The protection of the interests of New Zealand, whether in New Zealand or elsewhere;
- c. The contribution of forces under collective security treaties, agreements or arrangements;
- d. The contribution of forces to, or for any of the purposes of, the United Nations, or in association with other organisations or States and in accordance with the principles of the Charter of the United Nations;
- e. The provision of assistance to the civil power either in New Zealand or elsewhere in time of emergency; and
- f. The provision of any public service.

The Governor-General of New Zealand, continues to raise and maintain Armed Forces on behalf of Her Majesty the Queen. Given the obligations placed on the New Zealand Defence Force by the Crown to meet the Crown's military defence needs, including those imposed by any enactment or by the policies of the government, the function of the Defence Areas include, at all times, to provide for the following functions of the New Zealand Defence Force (including visiting forces and third parties contracted to the New Zealand Defence Force):

- i. Defence Force command, land operations, sea operations, air operations, training, logistic support, ship berthing and docking, construction, repair, maintenance, munitions handling and storage, administration, and communication, and for the acquisition and improvement of the skills necessary for such functions;
- ii. Resources, accommodation and facilities for these functions;
- iii. Accommodation for members of the New Zealand Defence Force and any visiting force, training, recreational, welfare and medical facilities for them;
- iv. Facilities for the storage of matériel, food and fuel, and the conservation and display of historic material;
- v. Facilities for the construction, repair and maintenance of vessels, aircraft, vehicles and other equipment, including the vessels, aircraft, vehicles and equipment of forces of other nations;
- vi. To provide for the rapid and efficient deployment of the New Zealand Defence Force; and
- vii. Any other activity required in the delivery of New Zealand Defence Force outputs as described annually in the Departmental Forecast Report: New Zealand Defence Force.

Conditions

1. Works and projects that comply with the permitted activity rules of the underlying zoning are incorporated into this designation and, in accordance with section 176A(2)(b) of the Resource Management Act 1991, no outline plan is required for those activities.

ATTACHMENT 2 - DESIGNATIONS CLEAN VERSION

2. For the avoidance of doubt, maintenance activities do not require an outline plan.

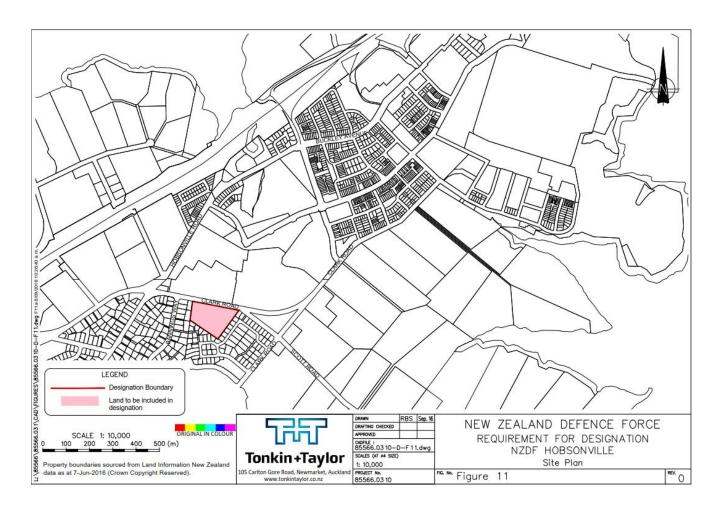
Historic Heritage

- 3. Where any construction works for a project involve the total or substantial demolition of, or modifications to, a scheduled historic heritage place, any outline plan that is required shall, pursuant to s176A(3)(f), include:
 - a. an assessment of the effects on the historic heritage values of the place;
 - b. a consideration of alternative methods and/or appropriate mitigation to prevent or avoid damage, loss or destruction of the values of the scheduled historic heritage place.

This condition shall not apply in respect of repair or maintenance of the scheduled historic heritage place.

This condition shall not apply where there is a conservation plan or similar plan (such as a NZDF Heritage Management Plan) for the management of the scheduled historic heritage place and the proposed construction works are in accordance with this plan

Figure 11 - Designation NZDF Hobsonville Site Plan



ATTACHMENT 3 - TRACK CHANGE VERSION

Modification 1 – Correction of typographical error

Applies to: All Minister of Defence designations (4300, 4301, 4302, 4303, 4305, 4306, 4307, 4308, 4309, 4310, 4311, 4312 and 4313).

Description of modification: Alter 'utitlised' to 'utilised' in the purpose of the designation.

Reason for modification: To correct a minor typographical error in accordance with Clause 16(2) of the First Schedule of the Resource Management Act 1991.

Full track change text:

Purpose

Defence purposes (as defined by section 5 of the Defence Act 1990) - [specific to each designation]

The Defence Areas are administered by the New Zealand Defence Force (NZDF) and are currently occupied by NZDF, its contractors and licensees. The Areas are a Defence Work and may be utilised for any or every purpose required by section 5 of the Defence Act 1990, which are as follows:

- a. The defence of New Zealand, and of any area for the defence of which New Zealand is responsible under any Act;
- b. The protection of the interests of New Zealand, whether in New Zealand or elsewhere;
- c. The contribution of forces under collective security treaties, agreements or arrangements;
- d. The contribution of forces to, or for any of the purposes of, the United Nations, or in association with other organisations or States and in accordance with the principles of the Charter of the United Nations;
- e. The provision of assistance to the civil power either in New Zealand or elsewhere in time of emergency; and
- f. The provision of any public service.

. . .

ATTACHMENT 3 - TRACK CHANGE VERSION

Modification 2 – Correction of agreed heritage condition

Applies to: Designation 4307 Devonport Naval Base (Torpedo Bay); Designation 4308 Devonport Naval Base (South Yard); Designation 4310 Whenuapai Air Base; and Designation 4313 Hobsonville Administration and Operations Base

Description of modification: Minor amendment (correction) to the wording of the heritage condition on the designations identified above.

Reason for modification: The modification reflects the correct wording agreed to between NZDF and the New Zealand Historic Places Trust (Heritage New Zealand) Pouhere Taonga. The modification is recommended by the IHP and by the Auckland Council (but has not been correctly reflected in Attachment 1 of the IHP Report to AC).

Full track change text:

Heritage

Where any construction works for a project involve the total or substantial demolition of, or modifications to, a scheduled historic heritage place, any outline plan that is required shall, pursuant to s176A(3)(f), include:

- a. an assessment of the effects on the historic heritage values of the place;
- b. a consideration of alternative methods and/or appropriate mitigation to prevent or <u>avoid</u> damage, loss or destruction of the values of the scheduled historic heritage place.

This condition shall not apply in respect of repair or maintenance of the scheduled historic heritage place.

This condition shall not apply where there is a conservation plan or similar plan (such as a NZDF Heritage Management Plan) for the management of the scheduled historic heritage place and the proposed construction works are in accordance with this plan.

Modification 3

Applies to: Designation 4307 Devonport Naval Base (Torpedo Bay)

Description of modification: Under condition 1 alter the 'Exceptions and notes for conditions 1:' to 'Exceptions and notes for condition 1'.

Reason for modification: To correct a minor typographical error in accordance with Clause 16(2) of the First Schedule of the Resource Management Act 1991.

Full track change text:

Exceptions and notes for conditions 1

ATTACHMENT 3 - TRACK CHANGE VERSION

Modification 4

Applies to: Designation 4305 Kauri Point Ammunition Depot

Description of modification: Add a note at the end of the conditions regarding the Ministerial Certificate under Section 4 of the RMA.

Reason for modification: This note is included for the avoidance of doubt only.

The modification is not inconsistent with the requirement as notified which specifically addressed the Ministerial Certificate in the rollover notice and corresponding Assessment of Environmental Effects. The area covered by the Ministerial Certificate is also shown on Figure 5 - Designation NZDF Kauri Point Site Plan.

Full track change text:

Note: A large part of the Kauri Point storage facilities has been exempted from the Resource Management Act 1991 (RMA) as the result of the serving of a Ministerial Certificate under Section 4 of the RMA. This enables specific works or activities of the Crown that have been certified as necessary for reasons of national security pursuant to Section 4(2) of the RMA to be undertaken without regard to land use controls under Section 9 of the RMA.