

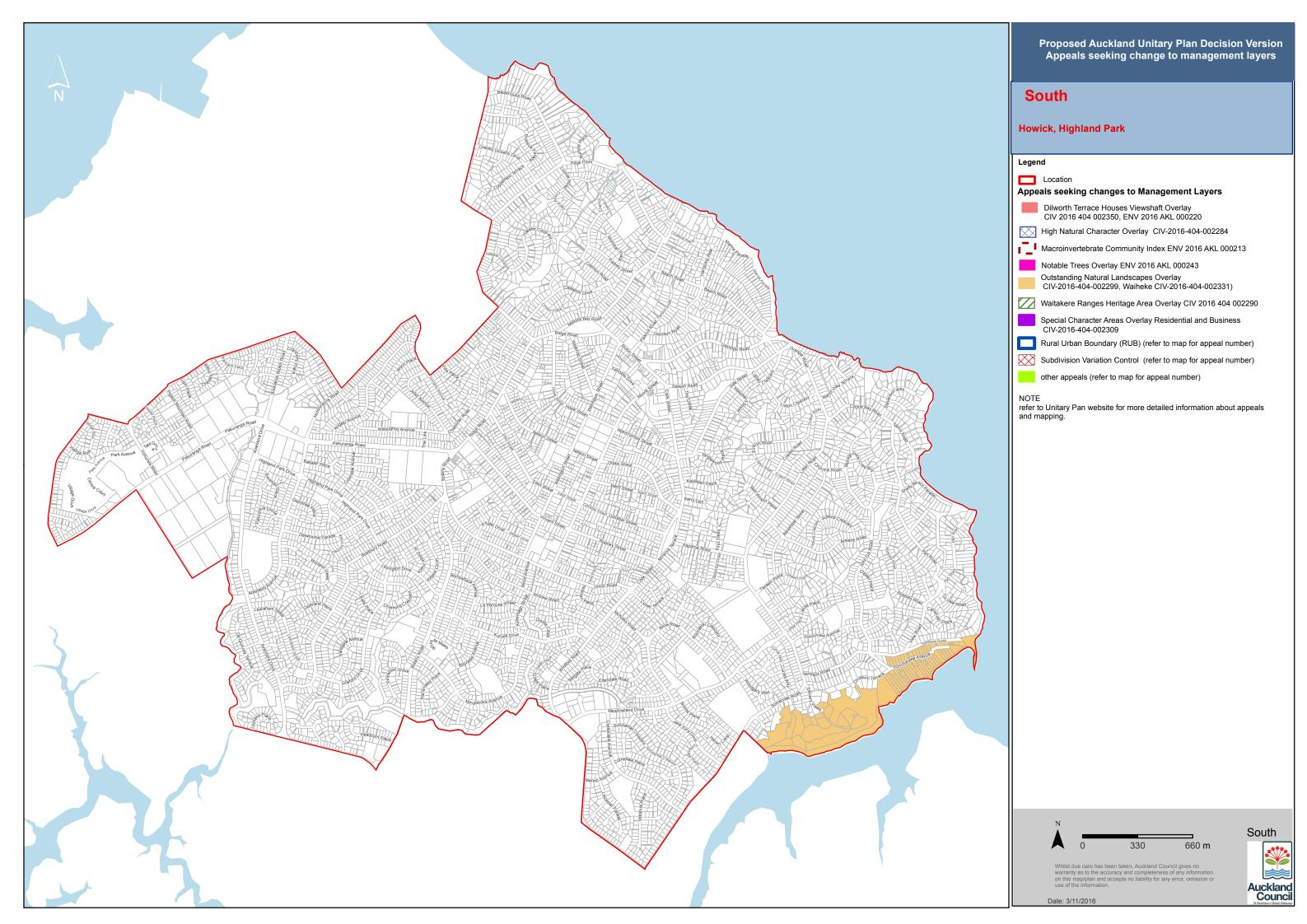
Proposed Auckland Unitary Plan Decision Version Appeals seeking change to management layers

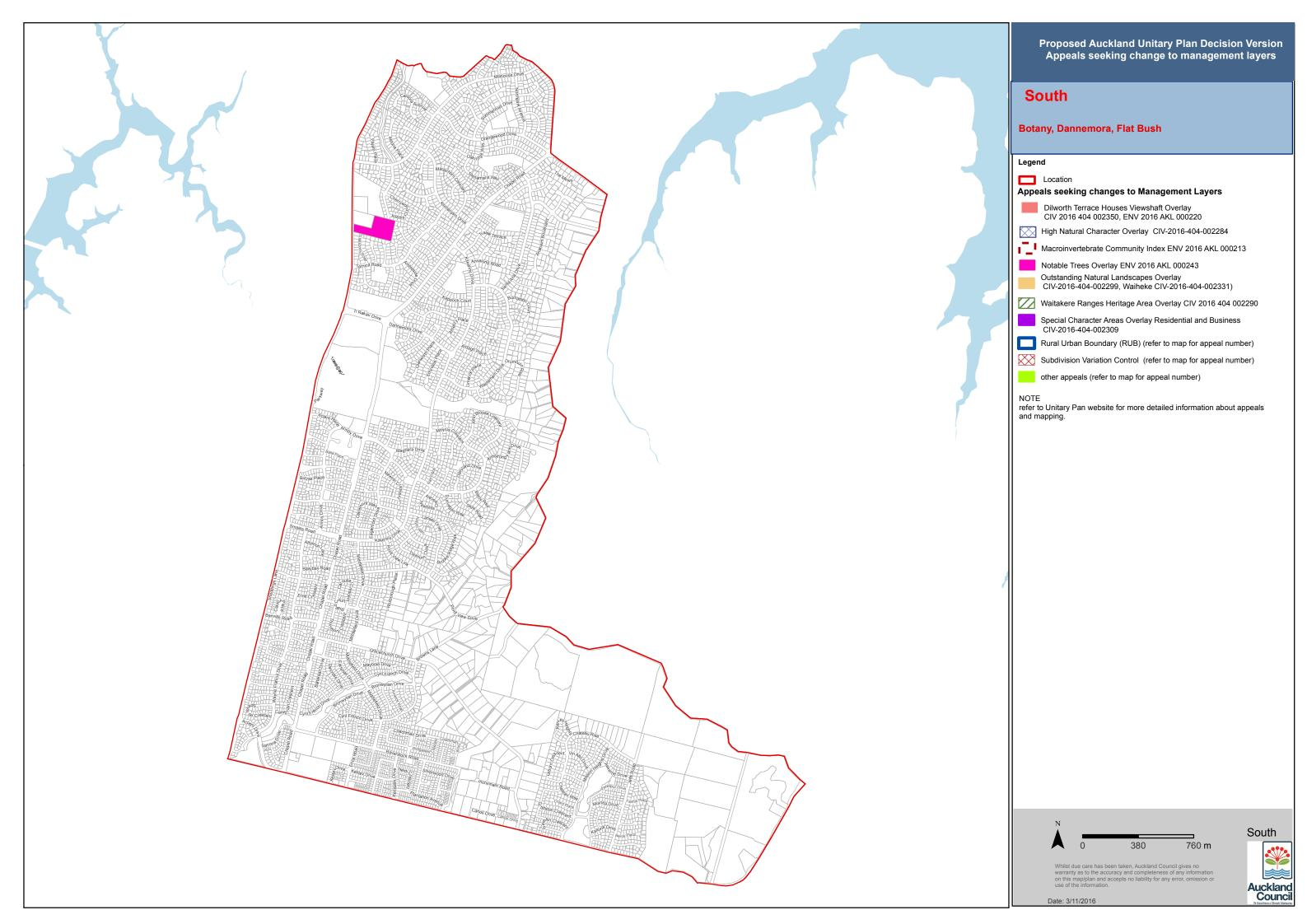
Rural Urban Boundary (RUB) (refer to map for appeal number)

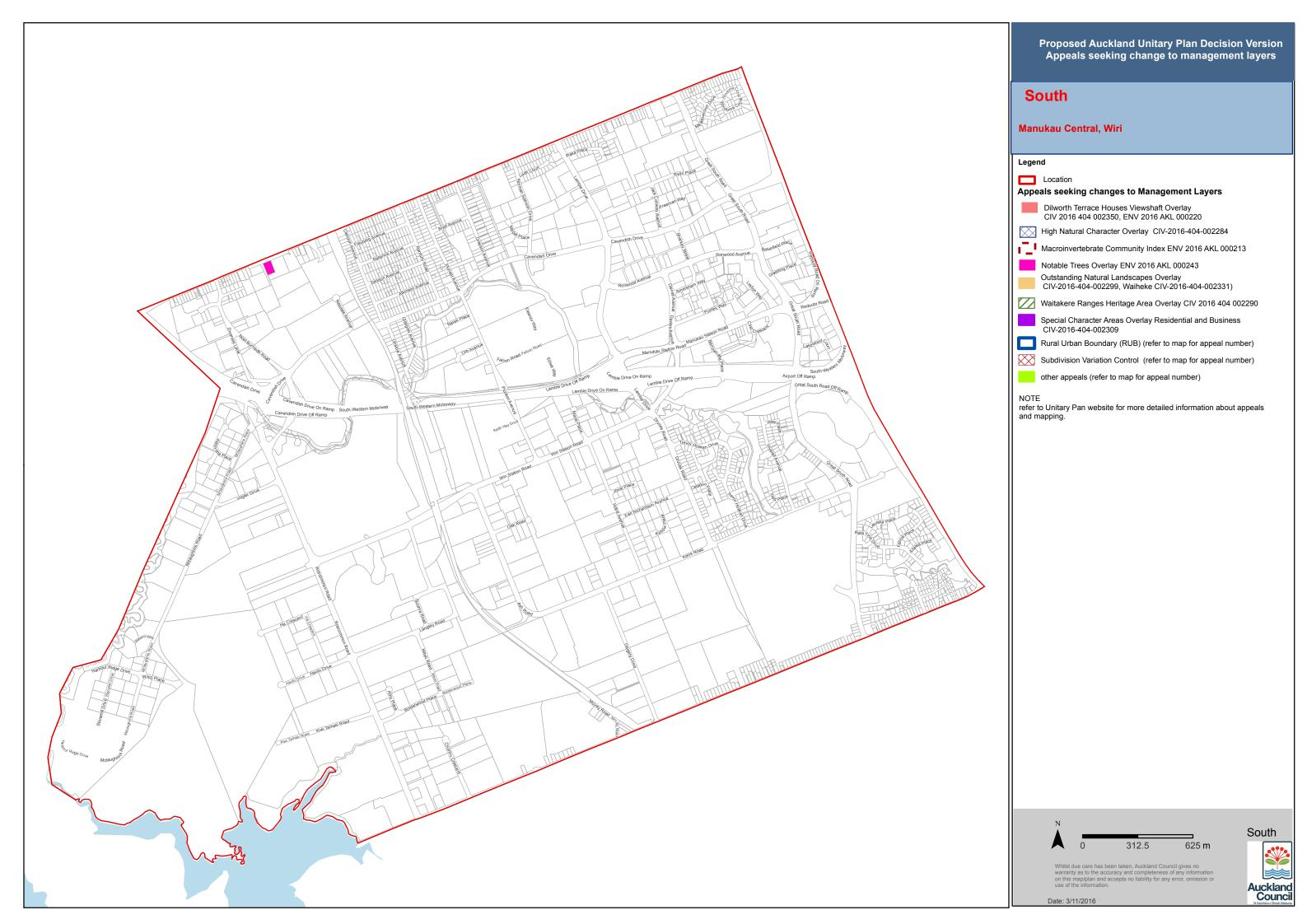
Subdivision Variation Control (refer to map for appeal number)

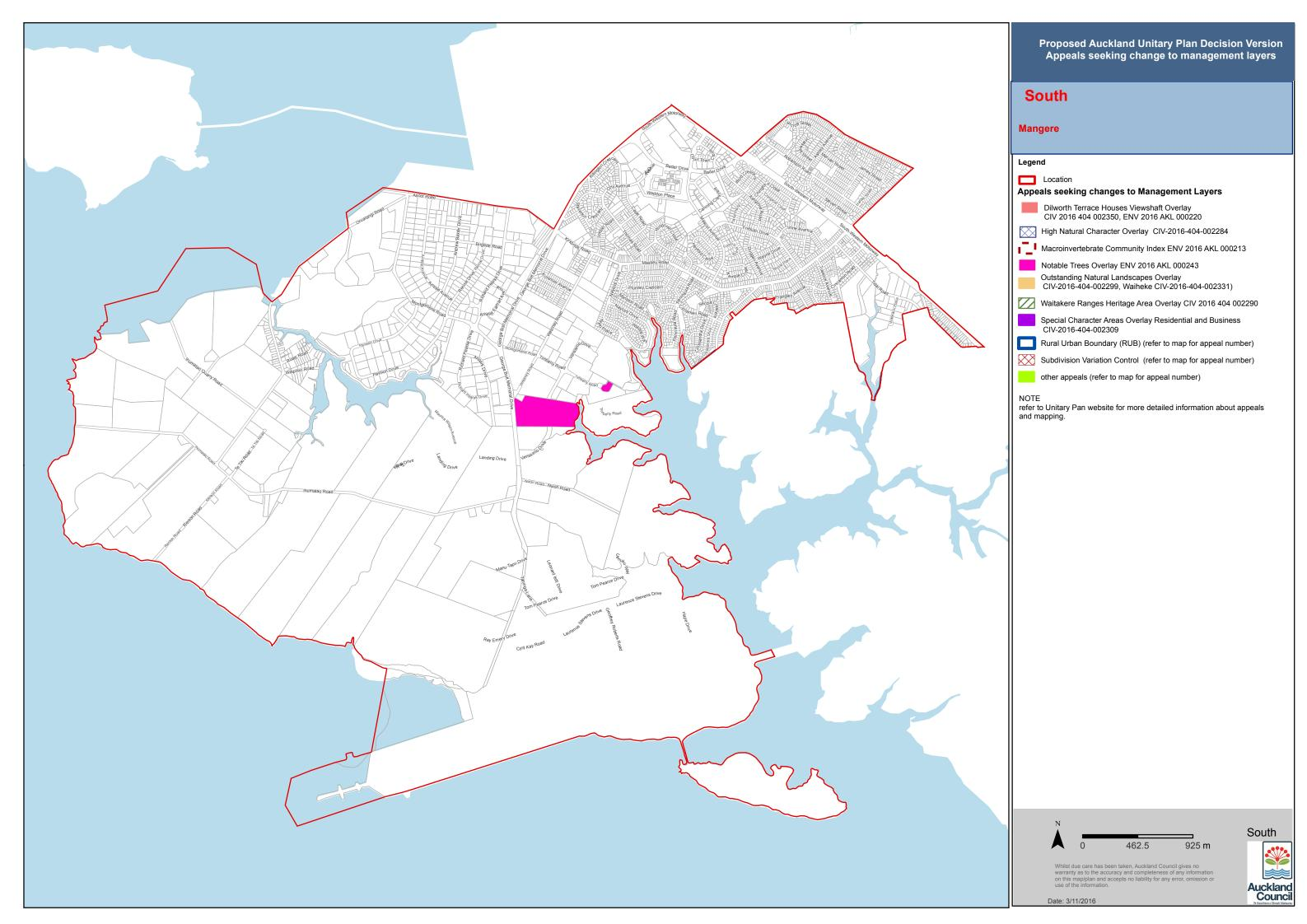
680 m

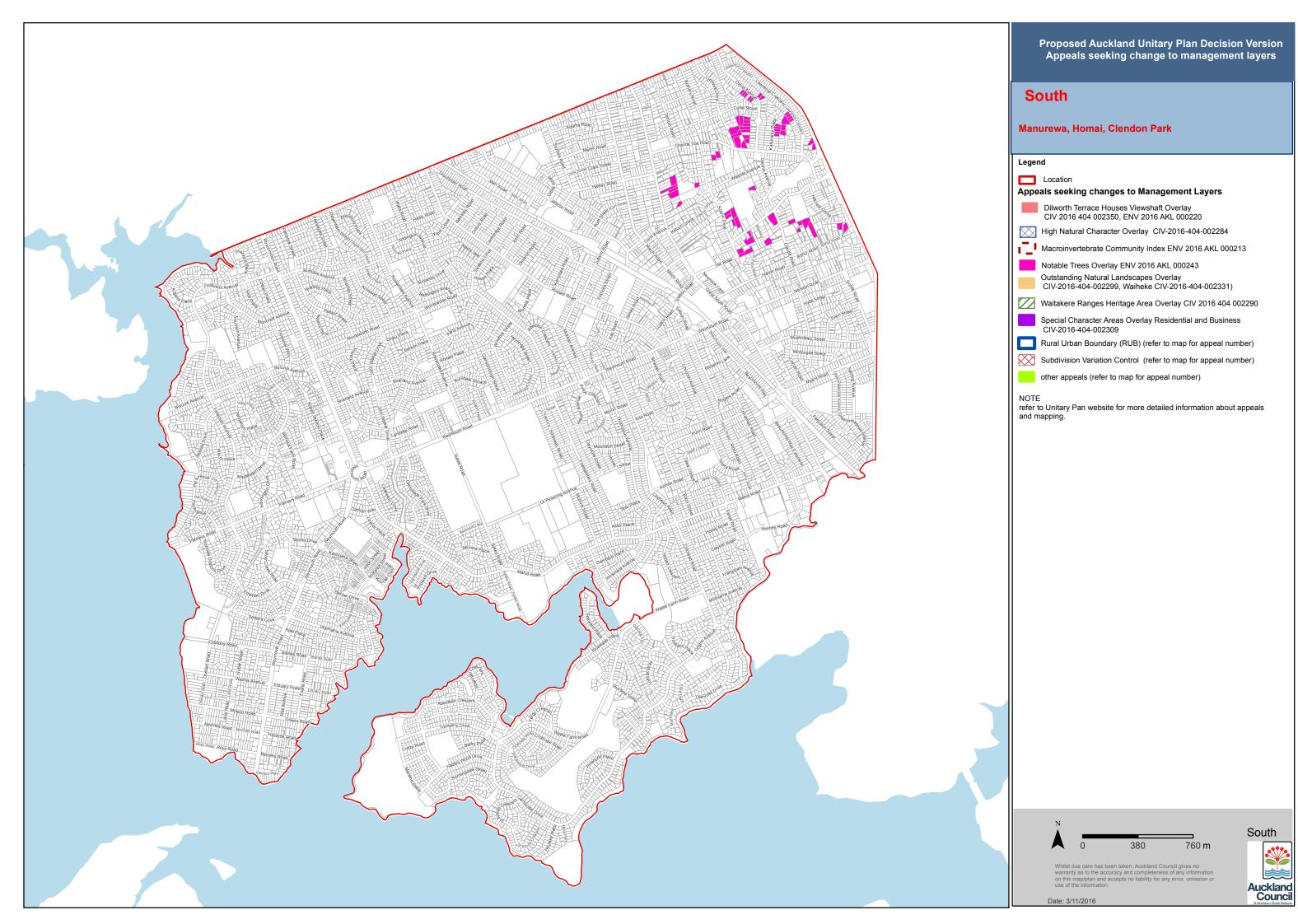


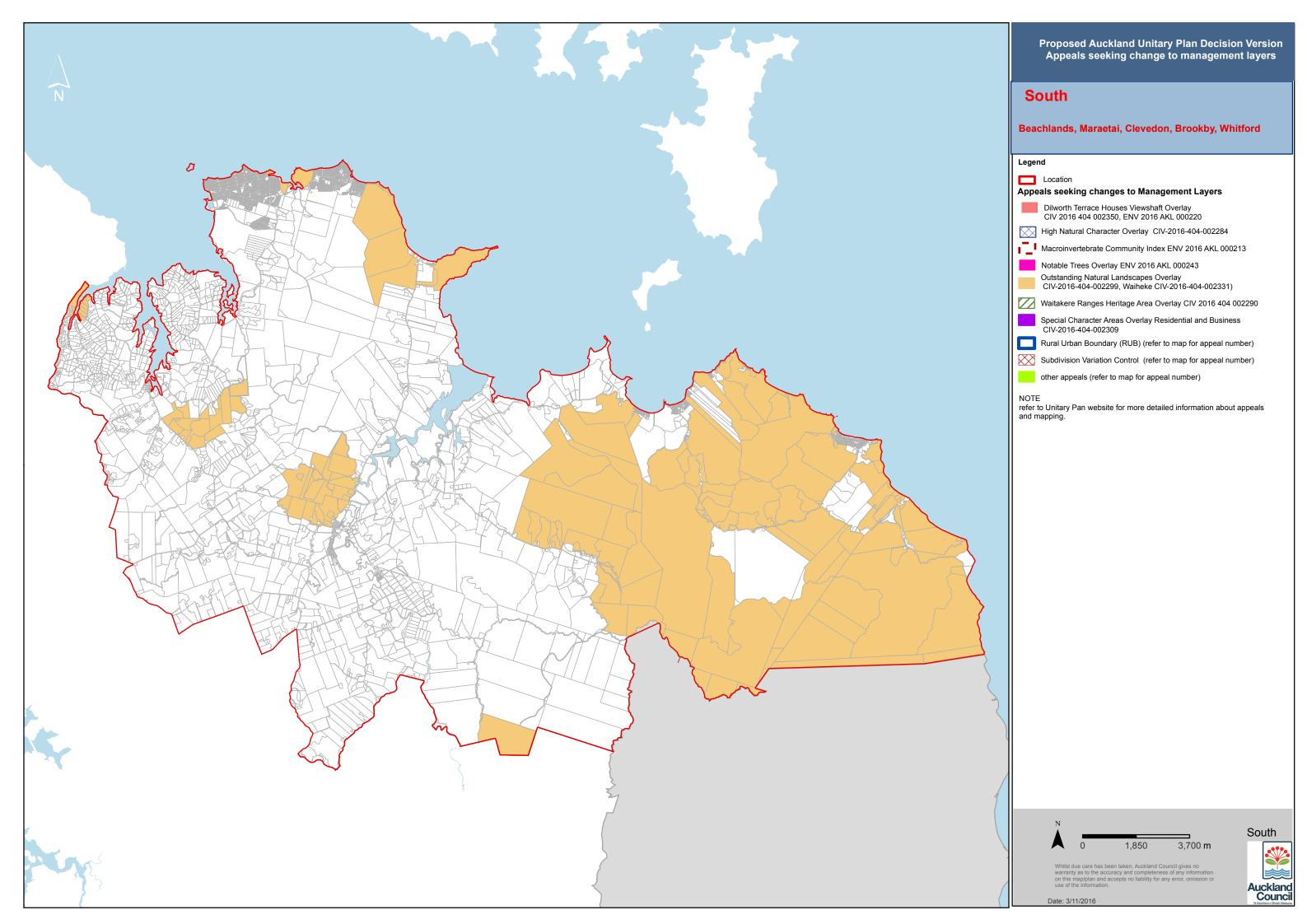


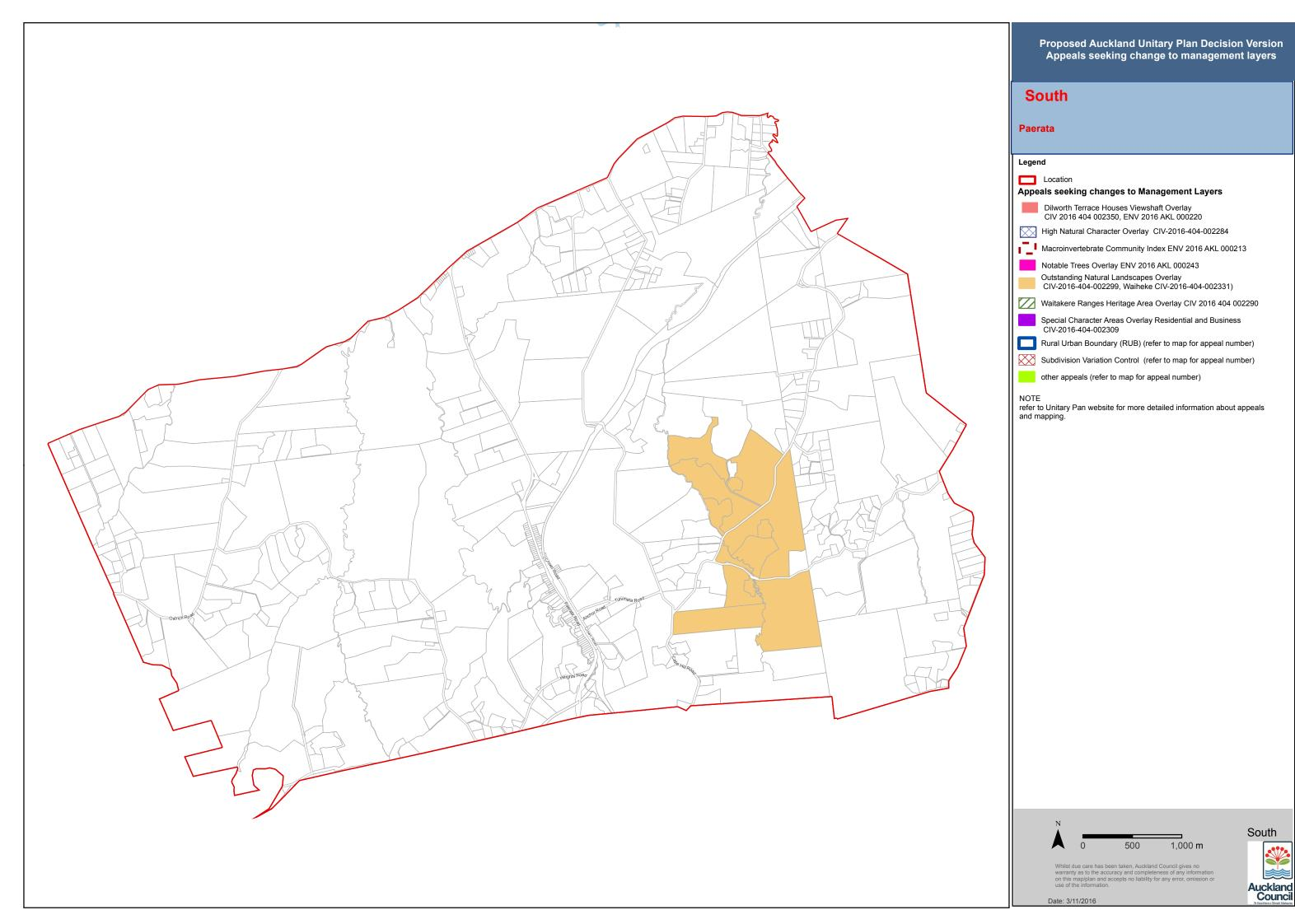


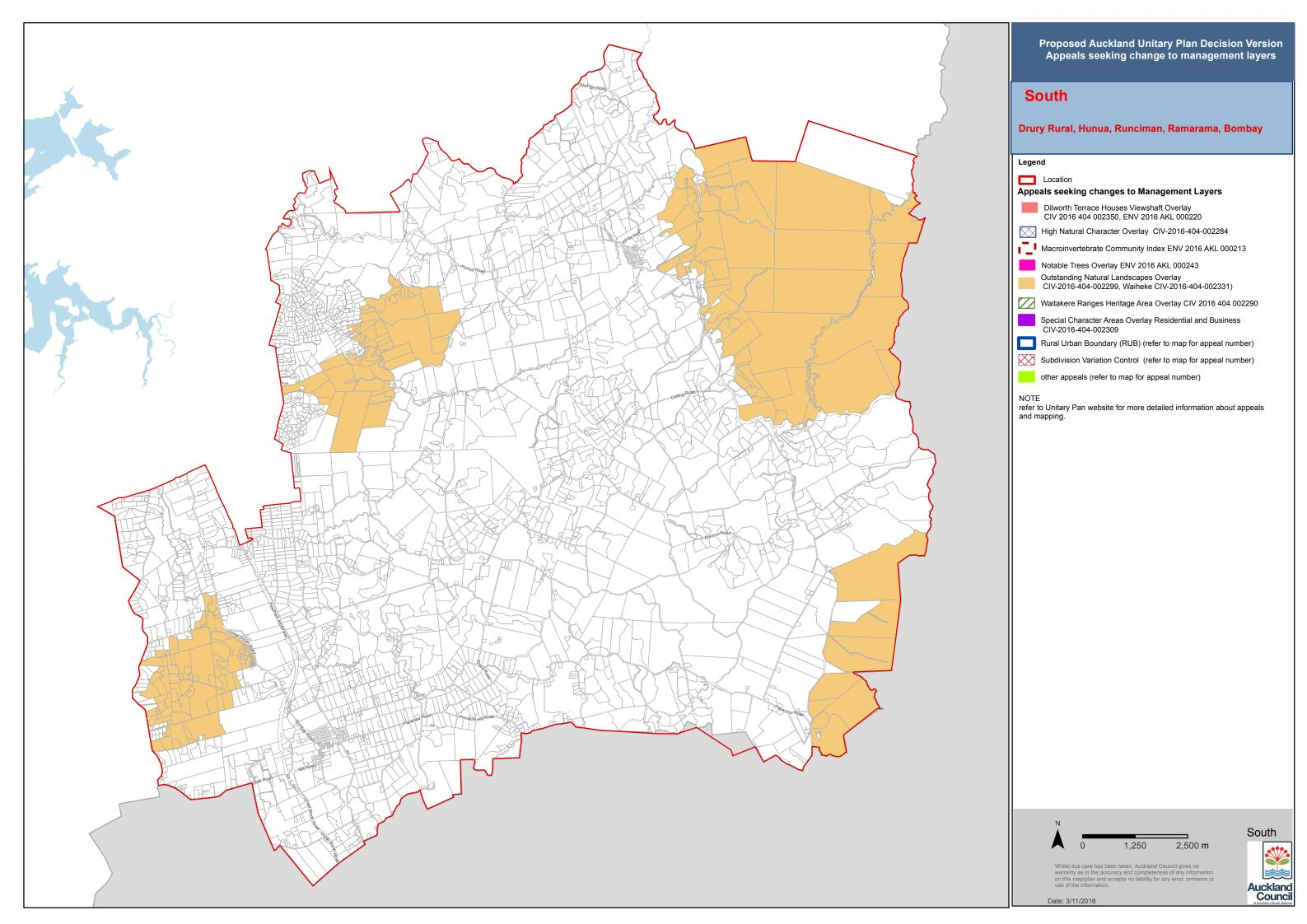


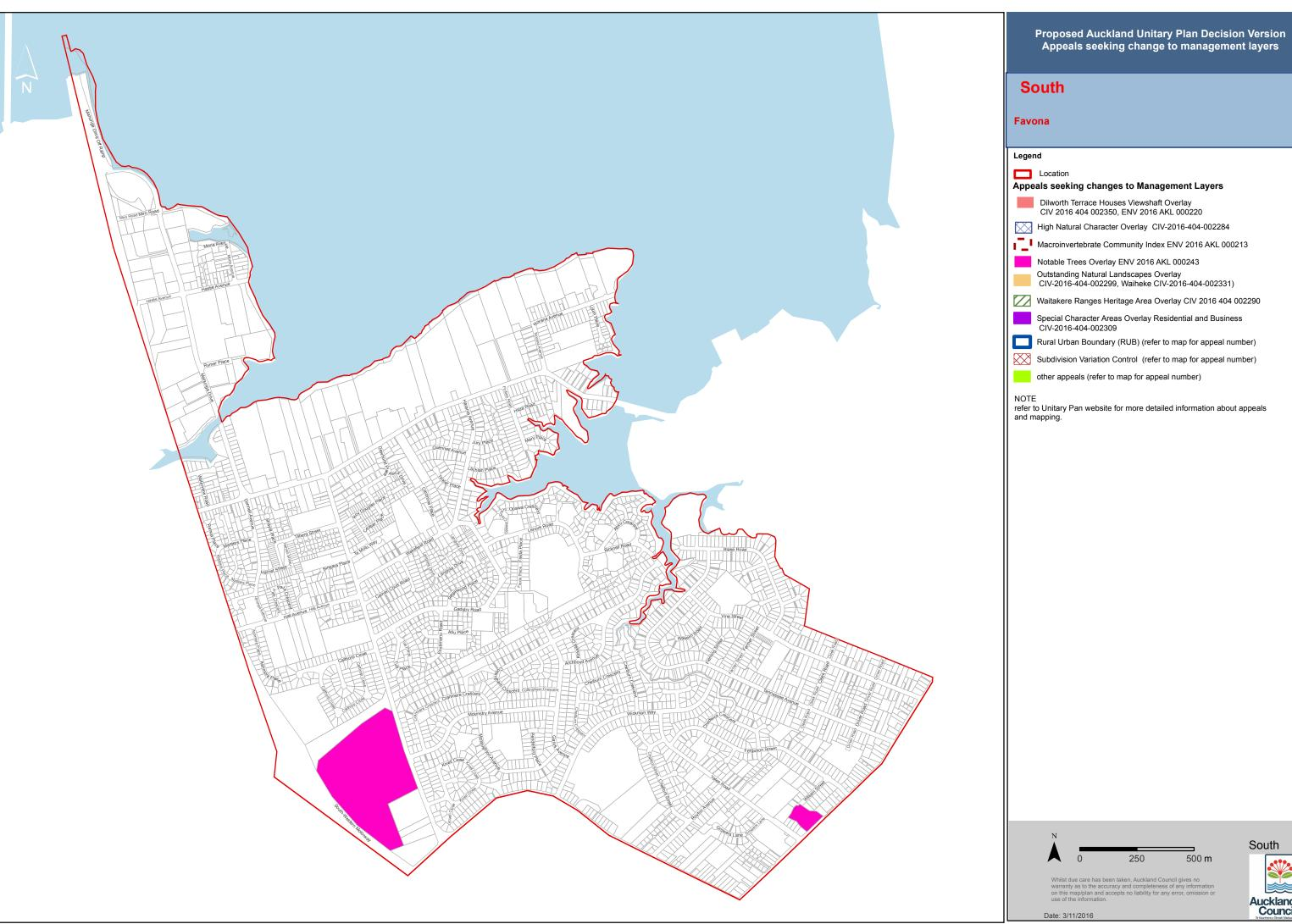




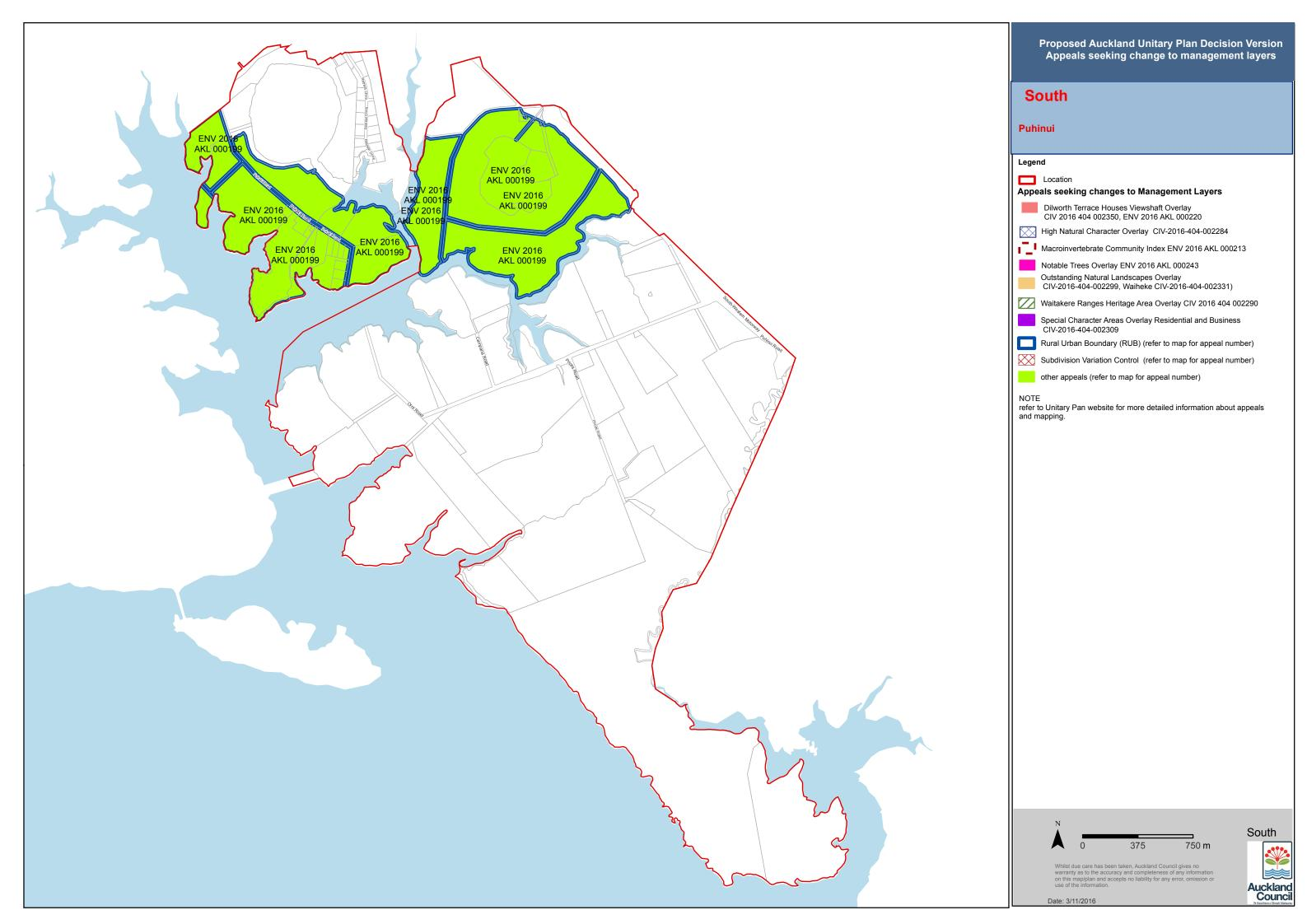


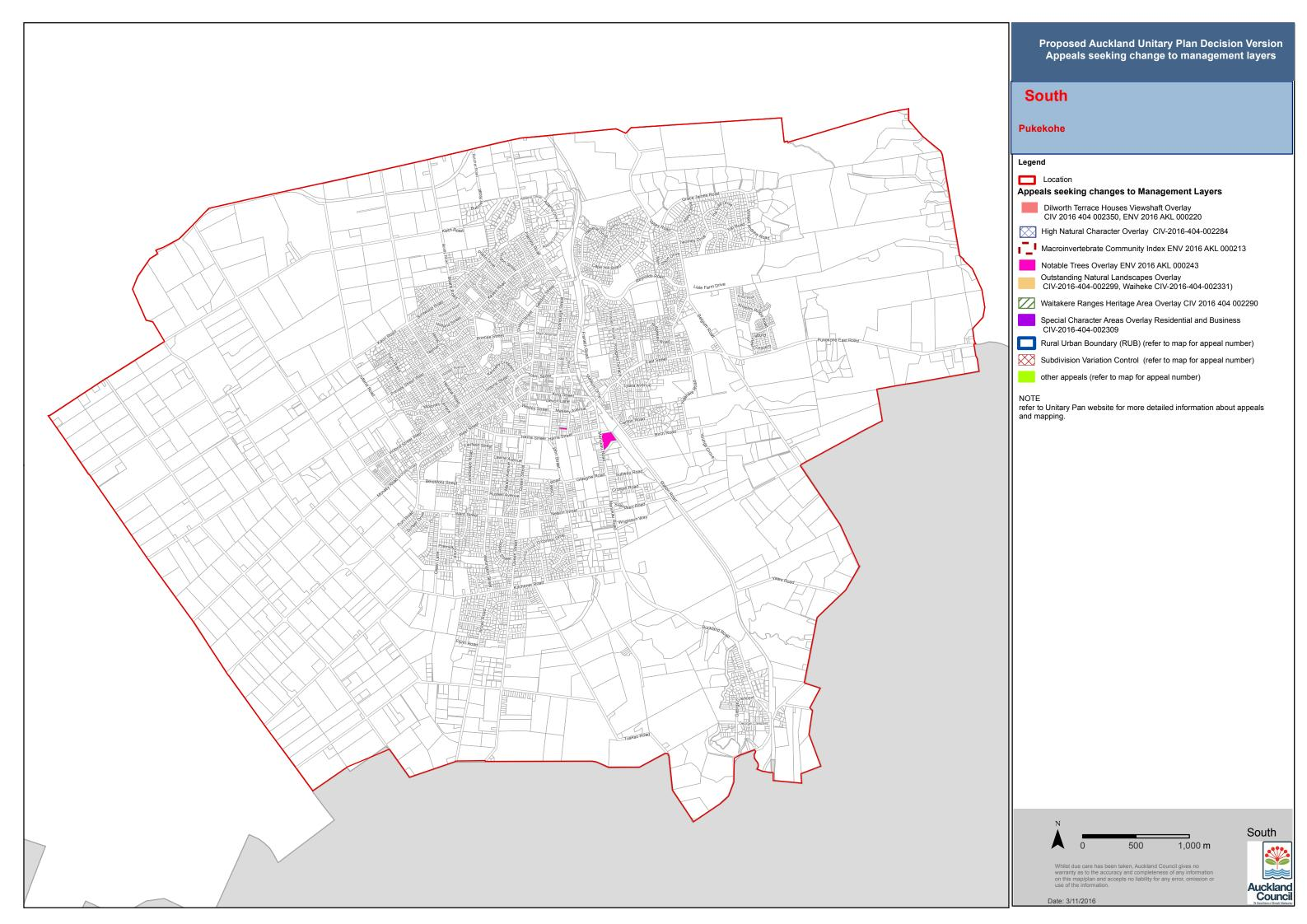


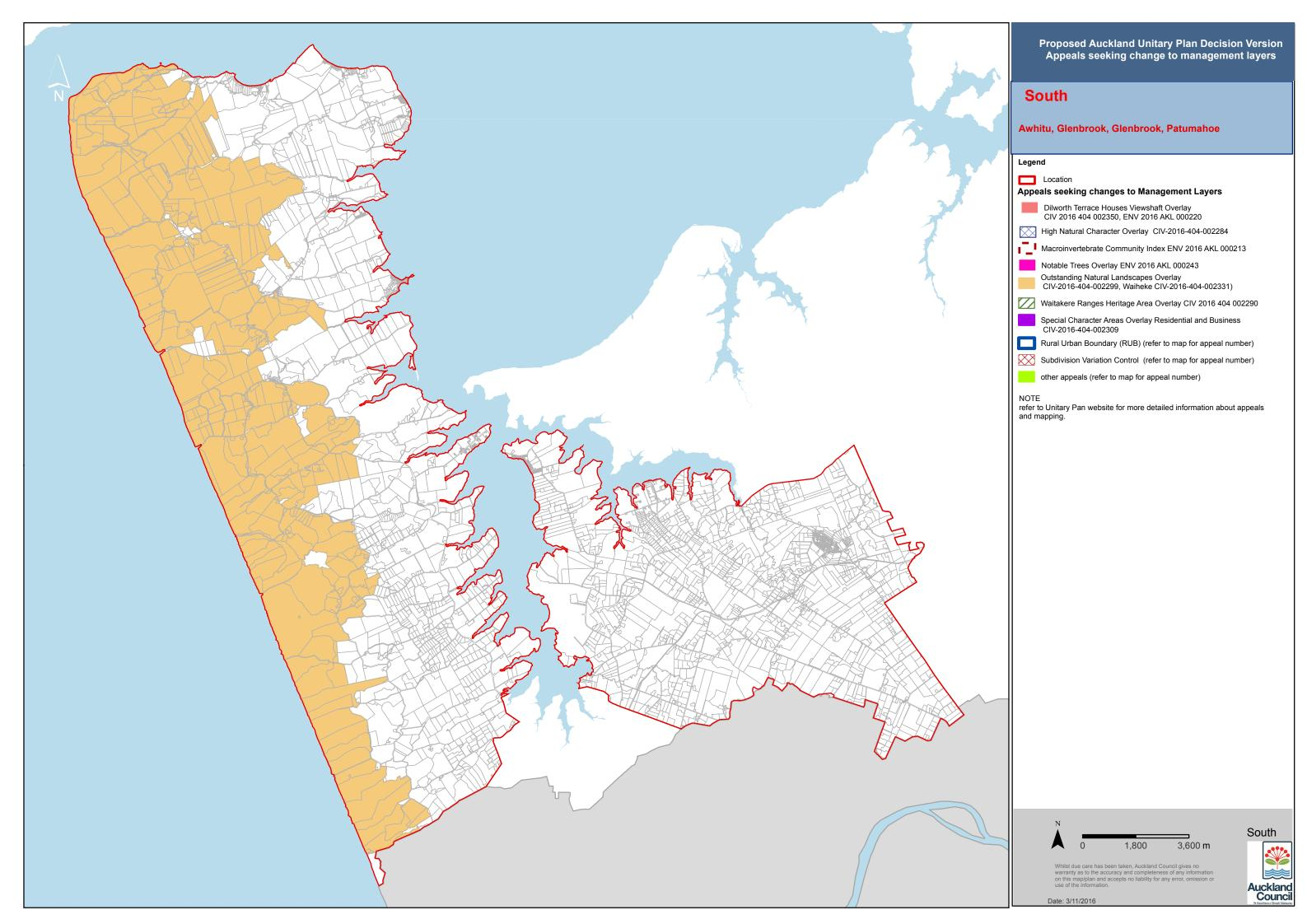


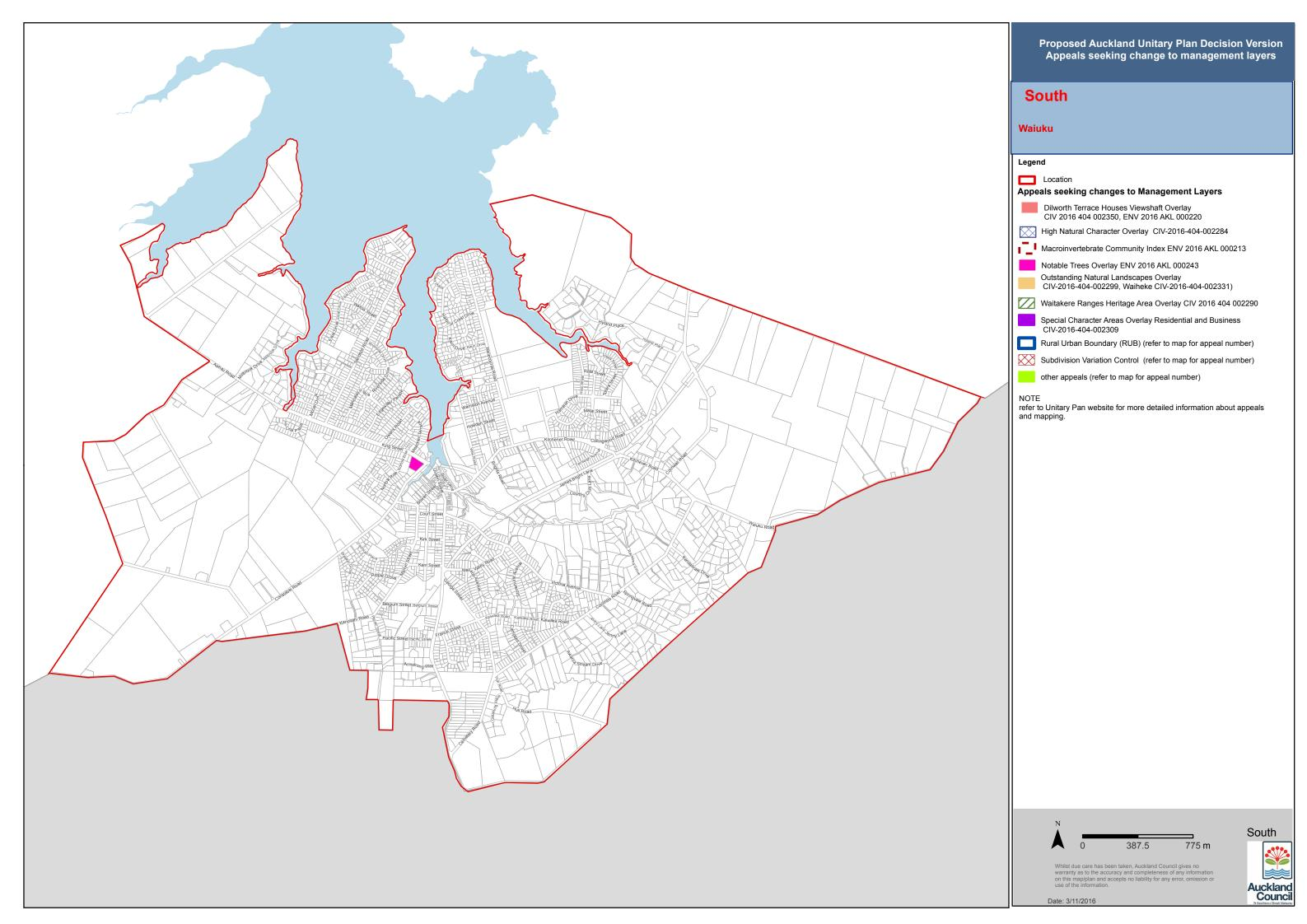


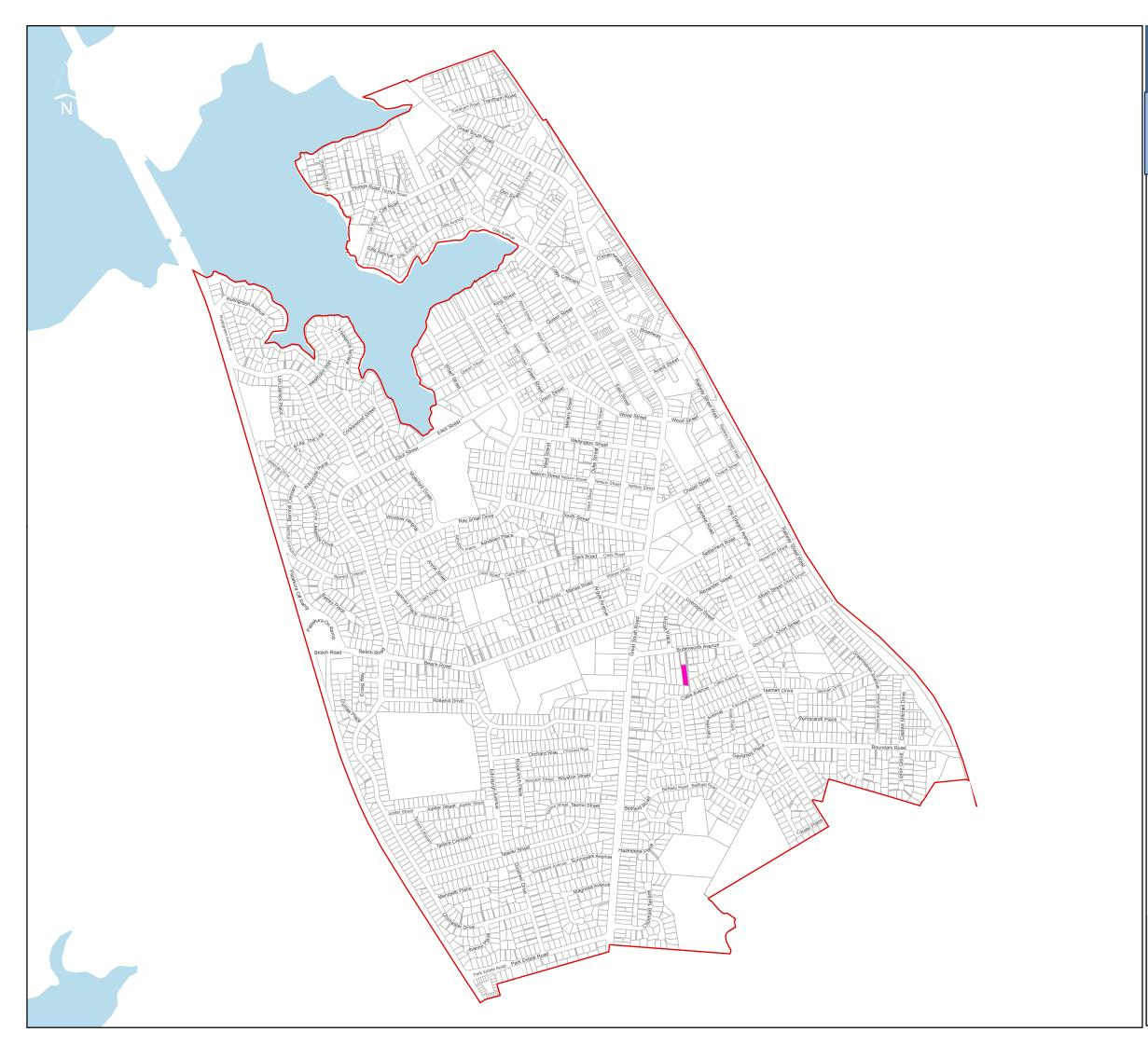












Proposed Auckland Unitary Plan Decision Version Appeals seeking change to management layers

## South

## Papakura Urban West

Legend

Location

Appeals seeking changes to Management Layers

Dilworth Terrace Houses Viewshaft Overlay CIV 2016 404 002350, ENV 2016 AKL 000220

High Natural Character Overlay CIV-2016-404-002284

Macroinvertebrate Community Index ENV 2016 AKL 000213

Notable Trees Overlay ENV 2016 AKL 000243

Outstanding Natural Landscapes Overlay CIV-2016-404-002299, Waiheke CIV-2016-404-002331)

Waitakere Ranges Heritage Area Overlay CIV 2016 404 002290

Special Character Areas Overlay Residential and Business CIV-2016-404-002309

Rural Urban Boundary (RUB) (refer to map for appeal number)

Subdivision Variation Control (refer to map for appeal number)

other appeals (refer to map for appeal number)

refer to Unitary Pan website for more detailed information about appeals and mapping.

475 m

Whilst due care has been taken, Auckland Council gives no warranty as to the accuracy and completeness of any information on this map/plan and accepts no liability for any error, omission or use of the information.

Date: 3/11/2016

