

Date: October 2013

SEA_T_4402A

Changes to SEA Overlay

A4 @ 1:2,232

Parcel Boundaries

SEA Overlay - Notified Version

Proposed revised SEA boundary

SEA area recommended for exclusion





Date: October 2013

SEA_T_4405

Changes to SEA Overlay

A4 @ 1:1,054

Parcel Boundaries

SEA Overlay - Notified Version

Proposed revised SEA boundary

SEA area recommended for exclusion





Date: October 2013

SEA_T_4409

Changes to SEA Overlay

A4 @ 1:1,722

SEA Overlay - Notified Version

Proposed revised SEA boundary

SEA area recommended for exclusion





Date: October 2013

Changes to SEA Overlay

A4 @ 1:1,541

SEA Overlay - Notified Version

Proposed revised SEA boundary

SEA area recommended for exclusion





Date: October 2013

SEA_T_4415

Changes to SEA Overlay

A4 @ 1:1,812

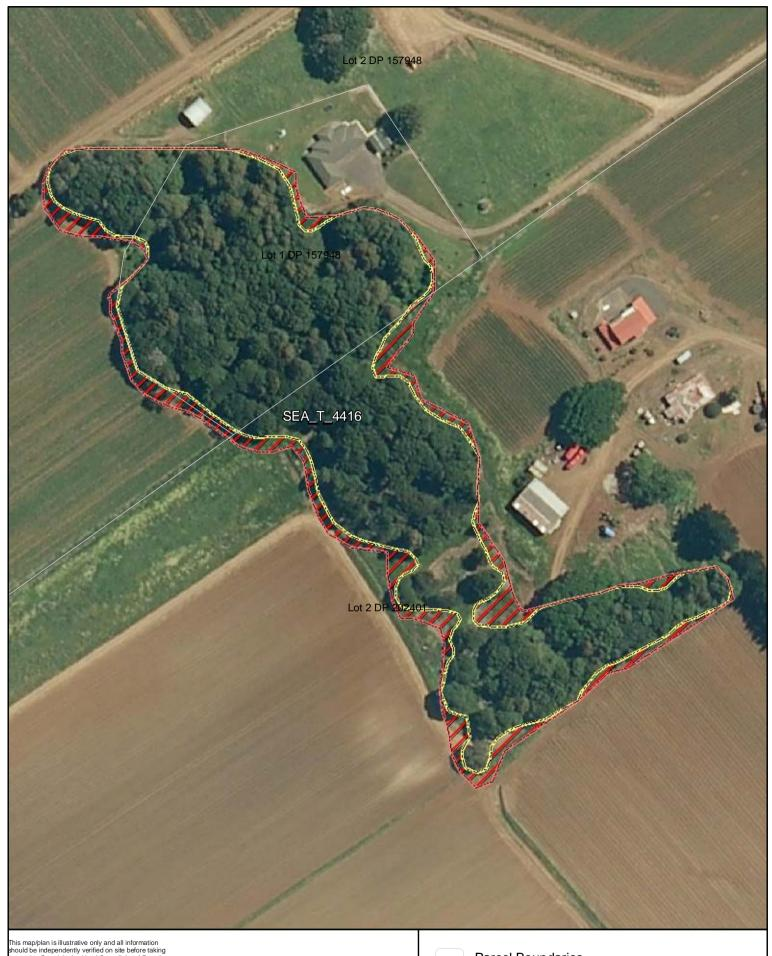
Parcel Boundaries

SEA Overlay - Notified Version

Proposed revised SEA boundary

SEA area recommended for exclusion





Date: October 2013

SEA_T_4416

Changes to SEA Overlay

A4 @ 1:1,556

Parcel Boundaries

SEA Overlay - Notified Version

Proposed revised SEA boundary

SEA area recommended for exclusion





Date: October 2013

SEA_T_4420

Changes to SEA Overlay

A4 @ 1:1,077

SEA Overlay - Notified Version

Proposed revised SEA boundary

SEA area recommended for exclusion





Date: October 2013

SEA_T_4421

Changes to SEA Overlay

A4 @ 1:1,675

SEA Overlay - Notified Version

Proposed revised SEA boundary

SEA area recommended for exclusion





Date: October 2013

SEA_T_4422

Changes to SEA Overlay

A4 @ 1:1,146

SEA Overlay - Notified Version

Proposed revised SEA boundary

SEA area recommended for exclusion





SEA_T_4425

Changes to SEA Overlay

A4 @ 1:1,182

Parcel Boundaries

SEA Overlay - Notified Version

Proposed revised SEA boundary

SEA area recommended for exclusion

Coast Boundary MHWS10



Date: October 2013



Date: October 2013

Changes to SEA Overlay

A4 @ 1:2,911

SEA Overlay - Notified Version

Proposed revised SEA boundary

SEA area recommended for exclusion





Date: October 2013

SEA_T_4429

Changes to SEA Overlay

A4 @ 1:2,449

Parcel Boundaries

SEA Overlay - Notified Version

Proposed revised SEA boundary

SEA area recommended for exclusion

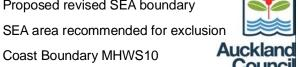




Overlay

A4 @ 1:4,638

Date: October 2013





SEA_T_4432

Changes to SEA Overlay

A4 @ 1:1,703

Parcel Boundaries

SEA Overlay - Notified Version

Proposed revised SEA boundary

, Troposed revised CE/Countairy

SEA area recommended for exclusion

Coast Boundary MHWS10

Auckland
Council





Date: October 2013

SEA_T_4435

Changes to SEA Overlay

A4 @ 1:2,490

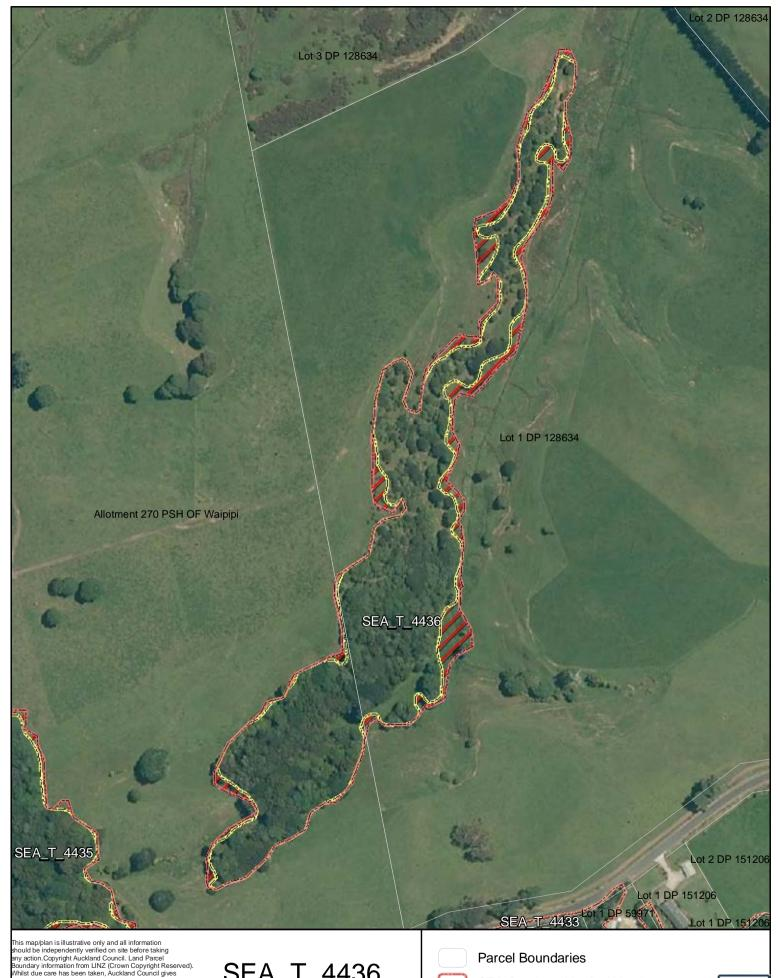
Parcel Boundaries

SEA Overlay - Notified Version

Proposed revised SEA boundary

SEA area recommended for exclusion





Date: October 2013

SEA_T_4436

Changes to SEA Overlay

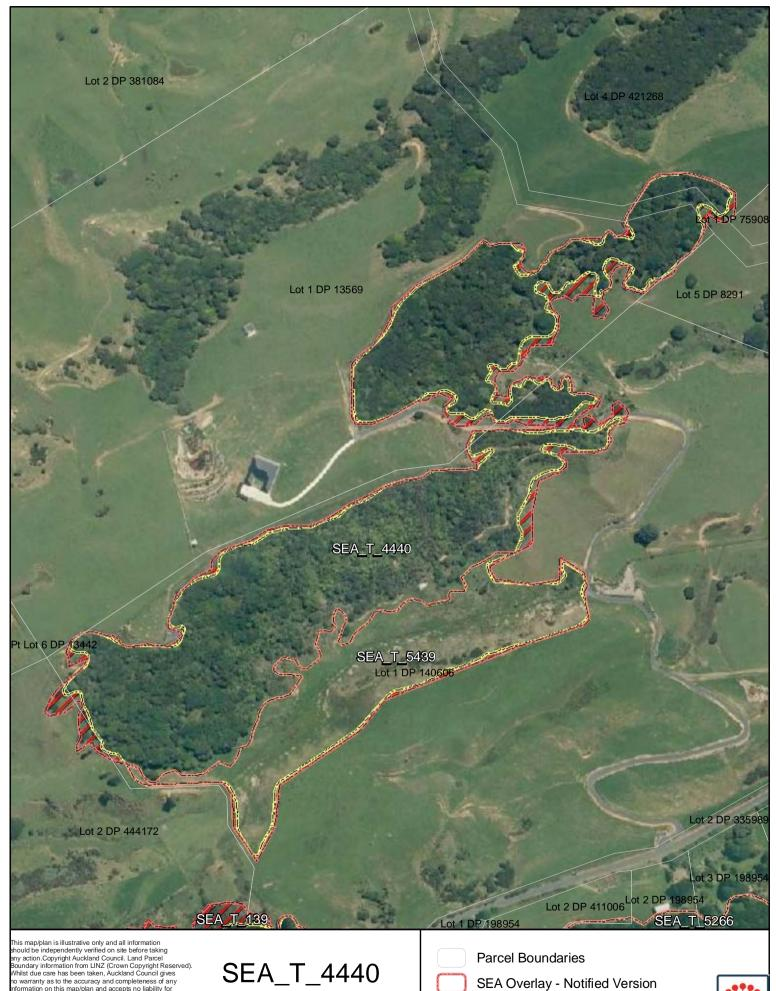
A4 @ 1:2,528

SEA Overlay - Notified Version

Proposed revised SEA boundary

SEA area recommended for exclusion





Date: October 2013

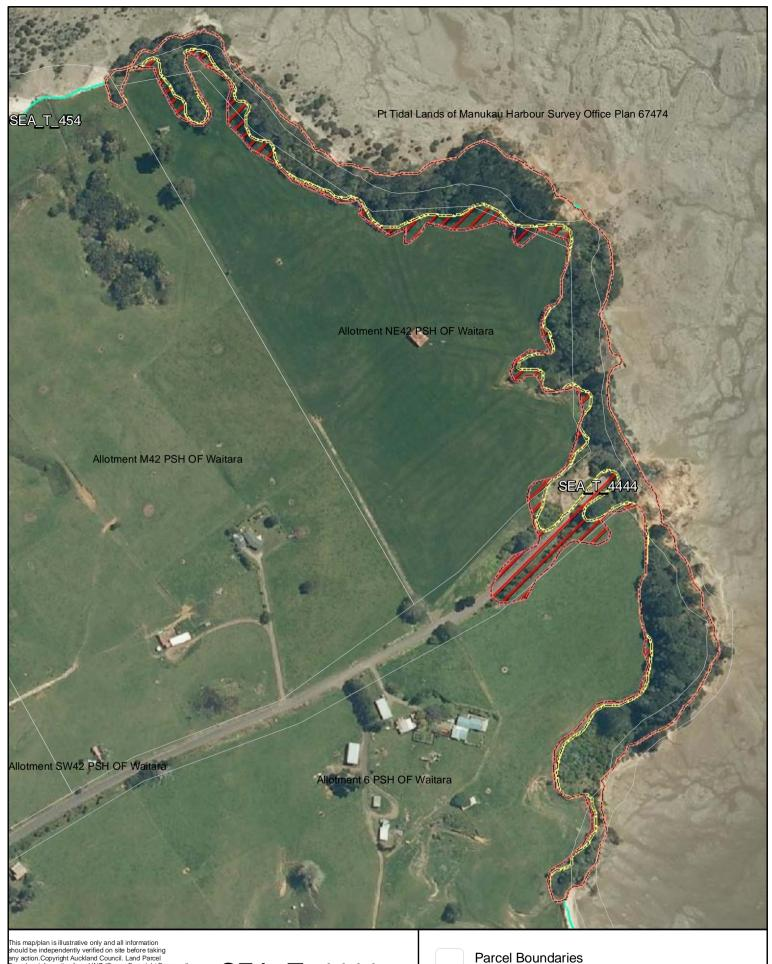
Changes to SEA Overlay

A4 @ 1:3,970

Proposed revised SEA boundary

SEA area recommended for exclusion





Date: October 2013

SEA_T_4444

Changes to SEA Overlay

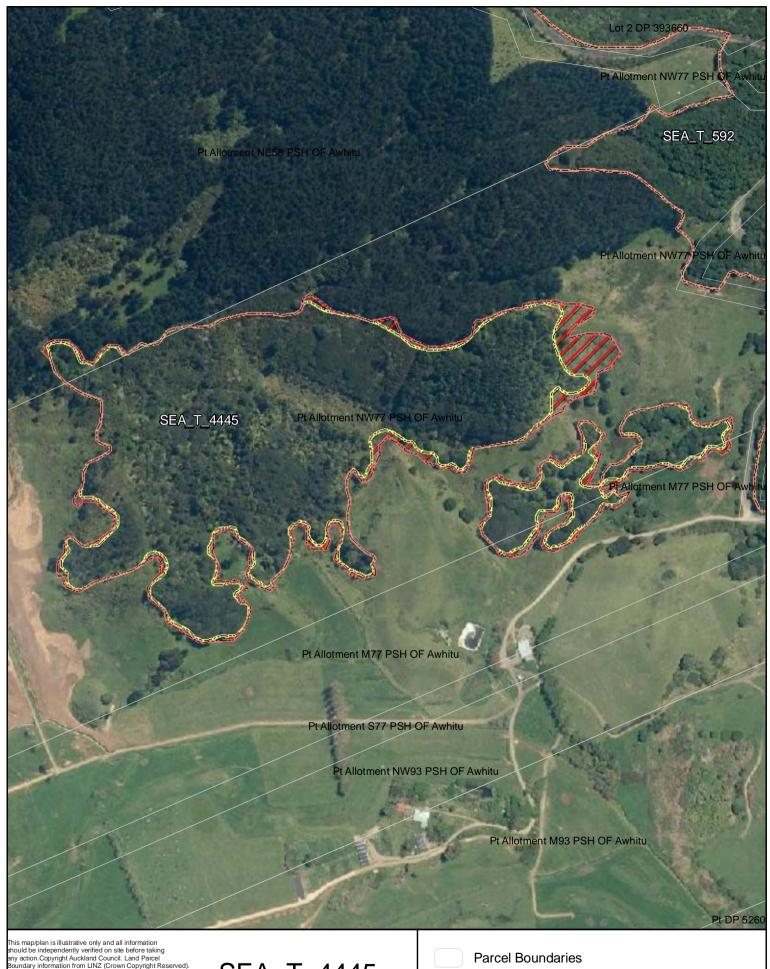
A4 @ 1:3,028

SEA Overlay - Notified Version

Proposed revised SEA boundary

SEA area recommended for exclusion





Date: October 2013

SEA_T_4445

Changes to SEA Overlay

A4 @ 1:4,208

SEA Overlay - Notified Version

Proposed revised SEA boundary

SEA area recommended for exclusion





Date: October 2013

SEA_T_4447

Changes to SEA Overlay

A4 @ 1:1,564

Parcel Boundaries

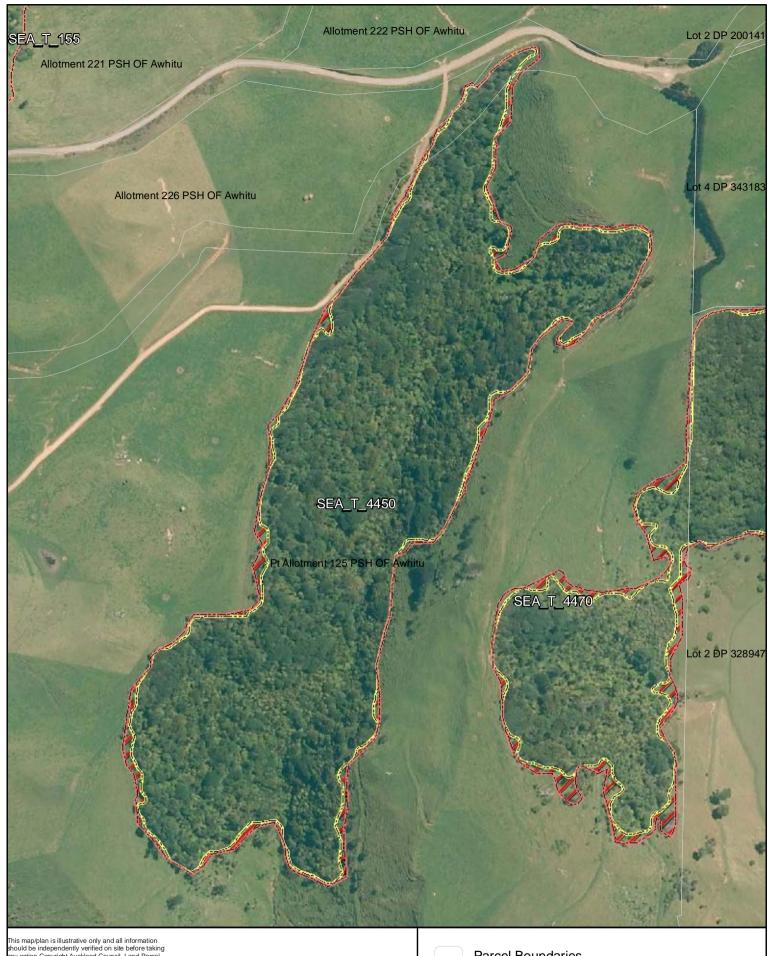
SEA Overlay - Notified Version

Proposed revised SEA boundary

SEA area recommended for exclusion







Date: October 2013

SEA_T_4450

Changes to SEA Overlay

A4 @ 1:3,320

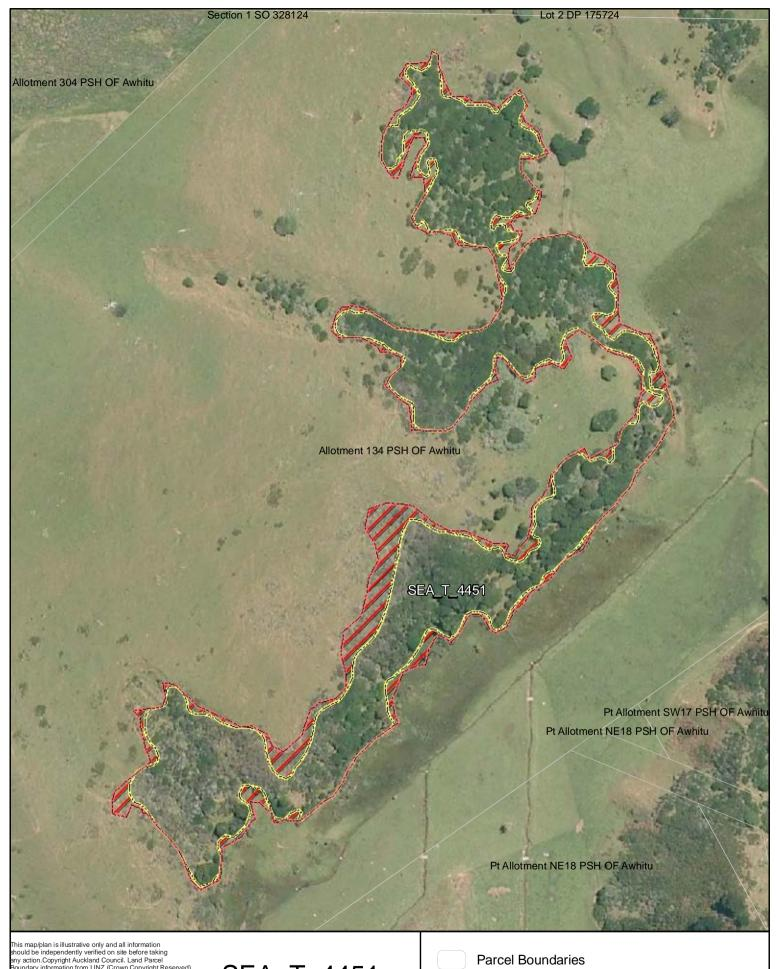
Parcel Boundaries

SEA Overlay - Notified Version

Proposed revised SEA boundary

SEA area recommended for exclusion





Date: October 2013

SEA_T_4451

Changes to SEA Overlay

A4 @ 1:2,717

SEA Overlay - Notified Version

Proposed revised SEA boundary

SEA area recommended for exclusion





Date: October 2013

SEA_T_4452

Changes to SEA Overlay

A4 @ 1:879

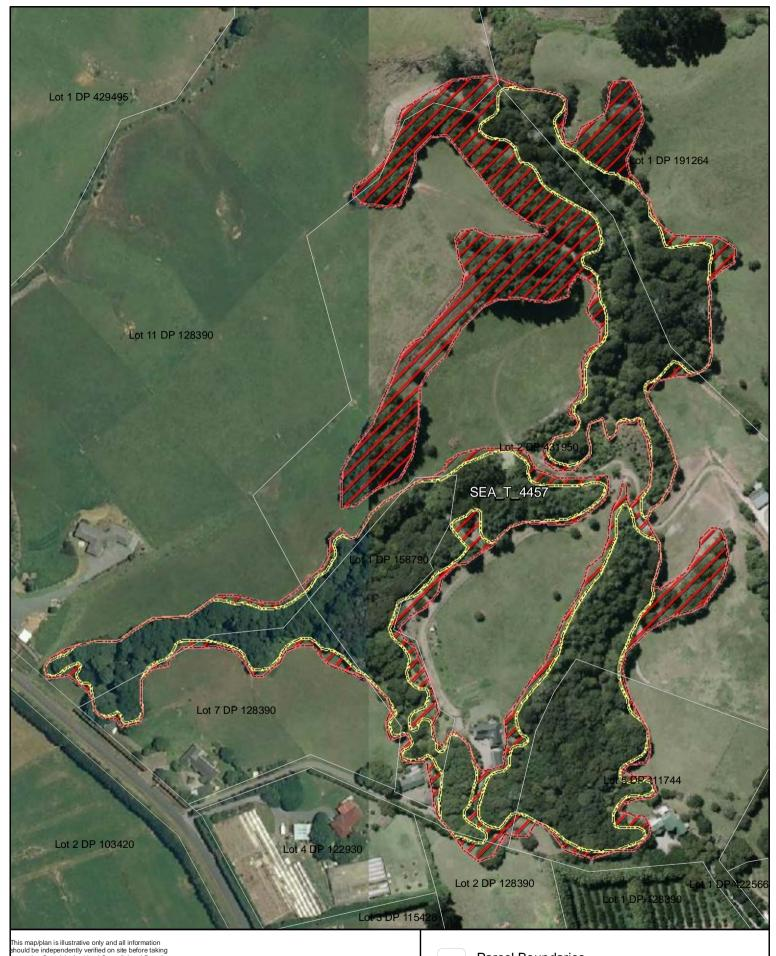
Parcel Boundaries

SEA Overlay - Notified Version

Proposed revised SEA boundary

SEA area recommended for exclusion





Date: October 2013

SEA_T_4457

Changes to SEA Overlay

A4 @ 1:2,487

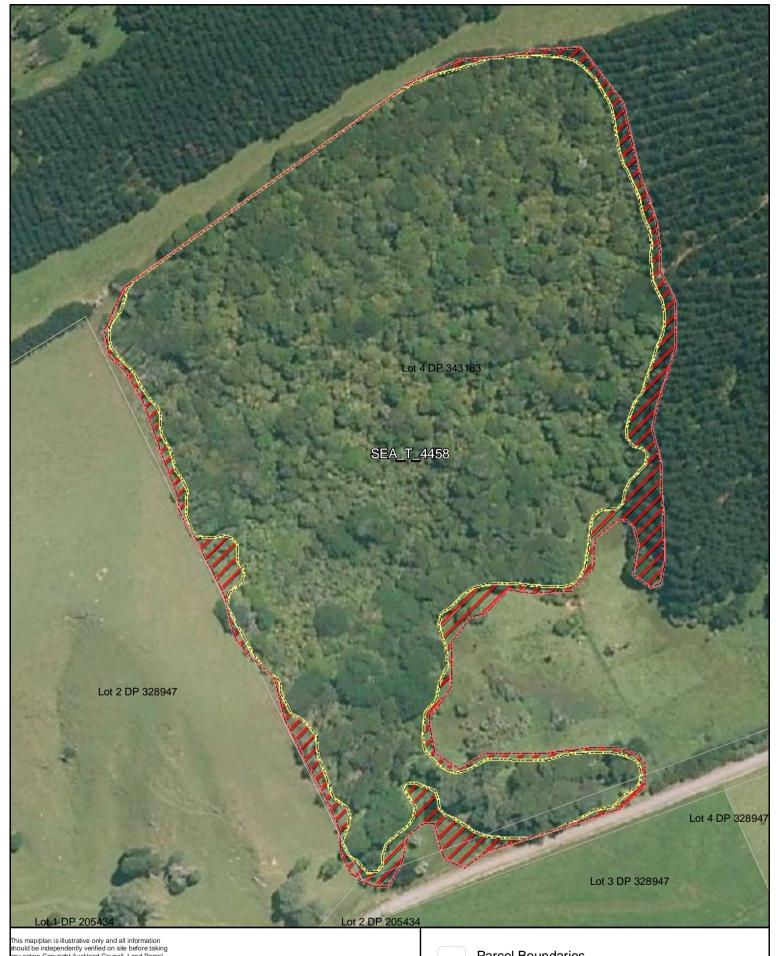
Parcel Boundaries

SEA Overlay - Notified Version

Proposed revised SEA boundary

SEA area recommended for exclusion Coast Boundary MHWS10





Date: October 2013

SEA_T_4458

Changes to SEA Overlay

A4 @ 1:1,794

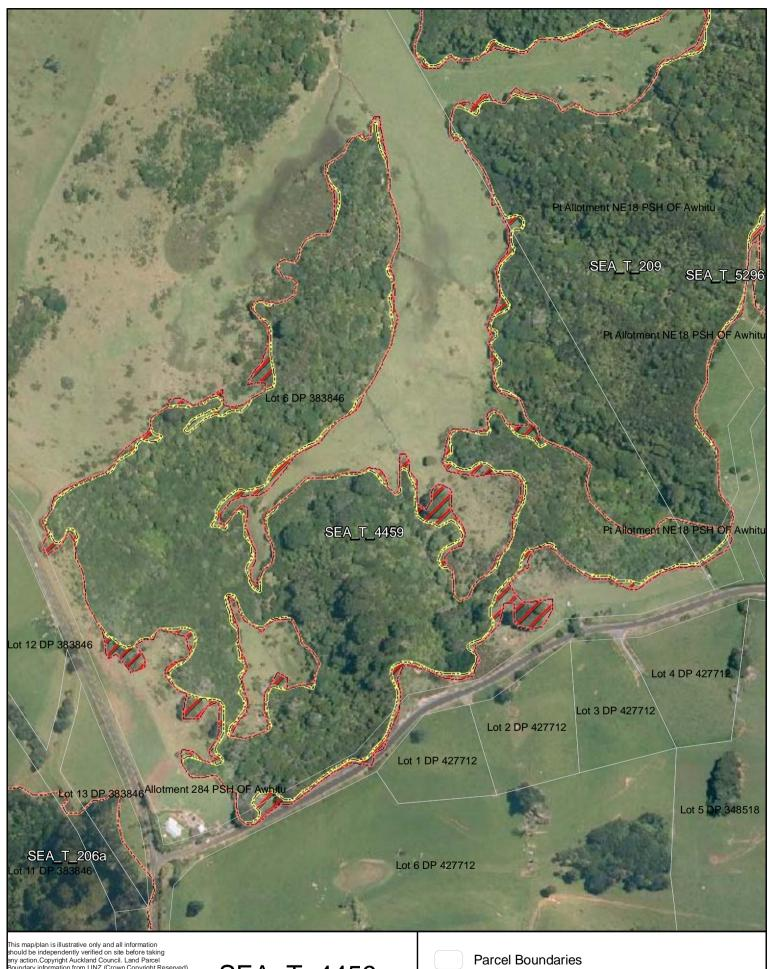
Parcel Boundaries

SEA Overlay - Notified Version

Proposed revised SEA boundary

SEA area recommended for exclusion





Date: October 2013

SEA_T_4459

Changes to SEA Overlay

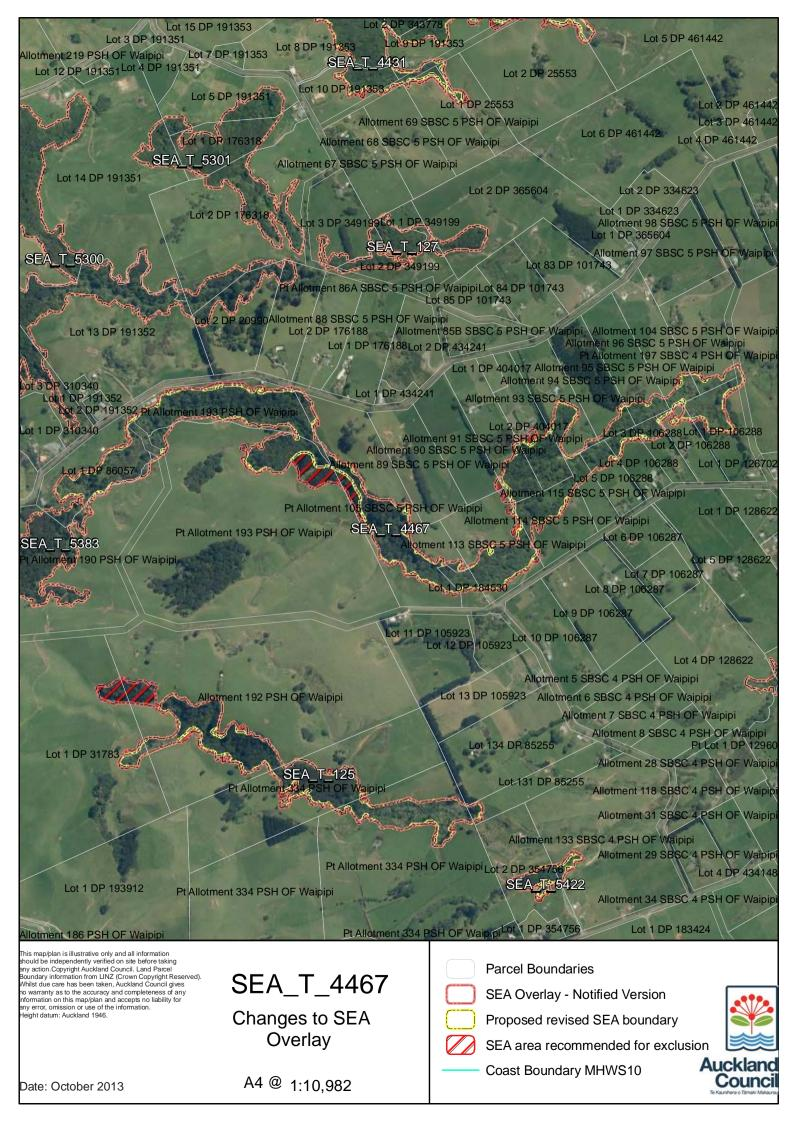
A4 @ 1:4,043

SEA Overlay - Notified Version

Proposed revised SEA boundary

SEA area recommended for exclusion







Date: October 2013

SEA_T_4468

Changes to SEA Overlay

A4 @ 1:1,353

SEA Overlay - Notified Version

Proposed revised SEA boundary

SEA area recommended for exclusion





Date: October 2013

SEA_T_4470

Changes to SEA Overlay

A4 @ 1:2,638

Parcel Boundaries

SEA Overlay - Notified Version

Proposed revised SEA boundary

SEA area recommended for exclusion





Date: October 2013

SEA_T_4473

Changes to SEA Overlay

A4 @ 1:2,139

SEA Overlay - Notified Version

Proposed revised SEA boundary

SEA area recommended for exclusion





Date: October 2013

SEA_T_4480

Changes to SEA Overlay

A4 @ 1:653

Parcel Boundaries

SEA Overlay - Notified Version

Proposed revised SEA boundary

SEA area recommended for exclusion





Date: October 2013

SEA_T_4481

Changes to SEA Overlay

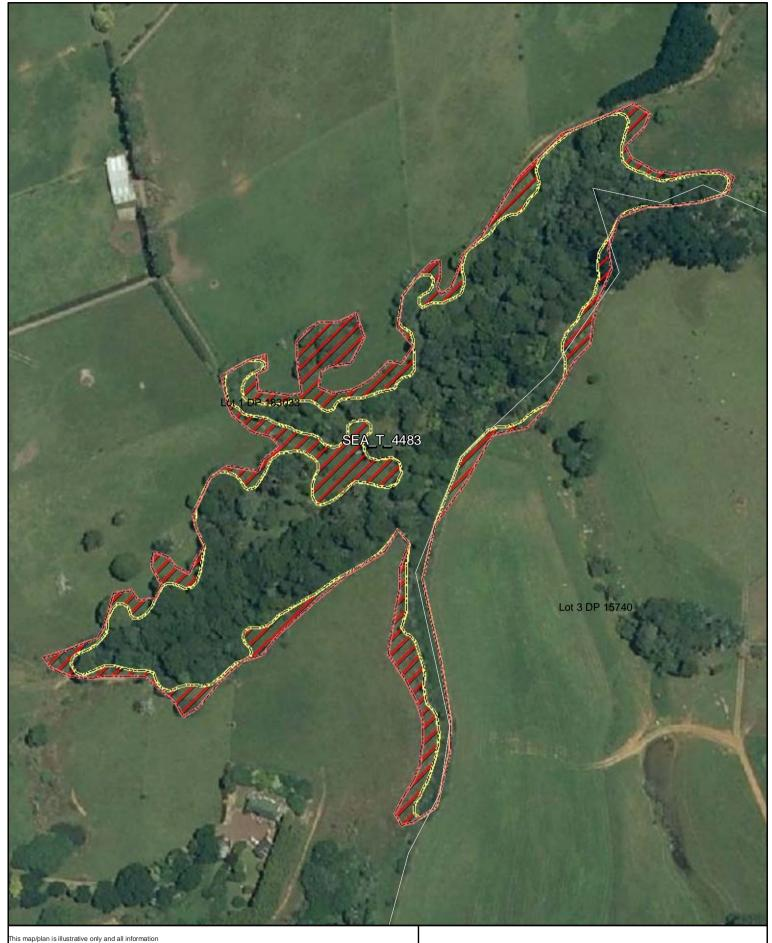
A4 @ 1:2,651

SEA Overlay - Notified Version

Proposed revised SEA boundary

SEA area recommended for exclusion





Date: October 2013

SEA_T_4483
Changes to SEA
Overlay

A4 @ 1:1,886

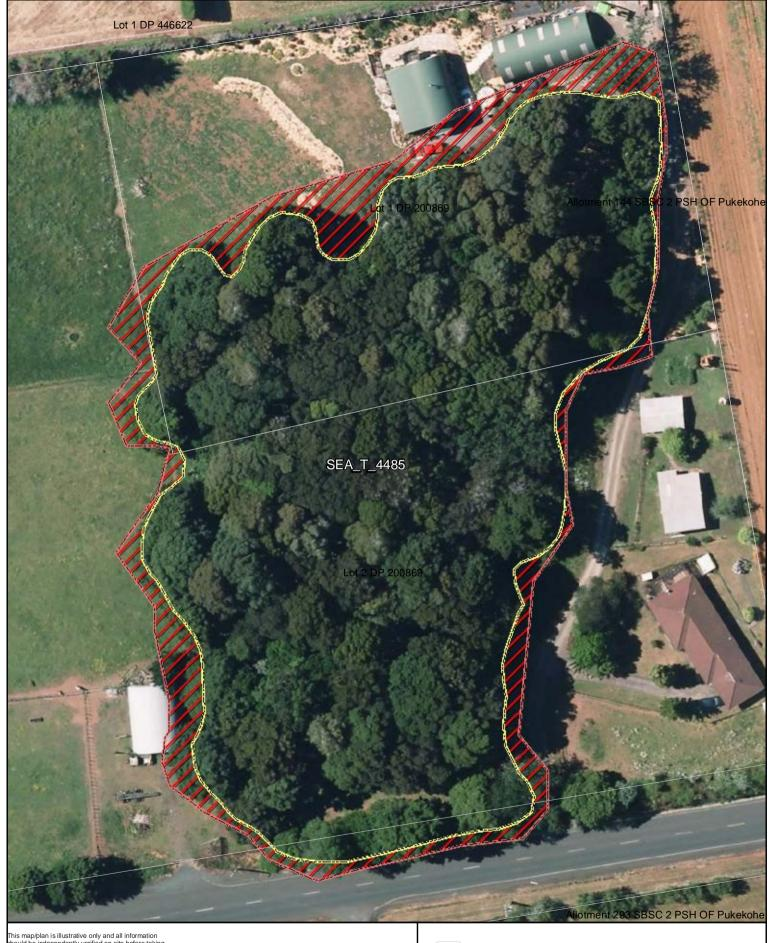
Parcel Boundaries

SEA Overlay - Notified Version

Proposed revised SEA boundary

SEA area recommended for exclusion





Date: October 2013

SEA_T_4485

Changes to SEA Overlay

A4 @ 1:702

Parcel Boundaries

SEA Overlay - Notified Version

Proposed revised SEA boundary

SEA area recommended for exclusion





Date: October 2013

SEA_T_4486

Changes to SEA Overlay

A4 @ 1:961

SEA Overlay - Notified Version

Proposed revised SEA boundary

SEA area recommended for exclusion





Date: October 2013

SEA_T_4488

Changes to SEA Overlay

A4 @ 1:787

SEA Overlay - Notified Version

Proposed revised SEA boundary

SEA area recommended for exclusion





Date: October 2013

SEA_T_4489

Changes to SEA Overlay

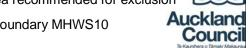
A4 @ 1:1,188

Parcel Boundaries

SEA Overlay - Notified Version

Proposed revised SEA boundary

SEA area recommended for exclusion





Date: October 2013

SEA_T_4493

Changes to SEA Overlay

A4 @ 1:794

Parcel Boundaries

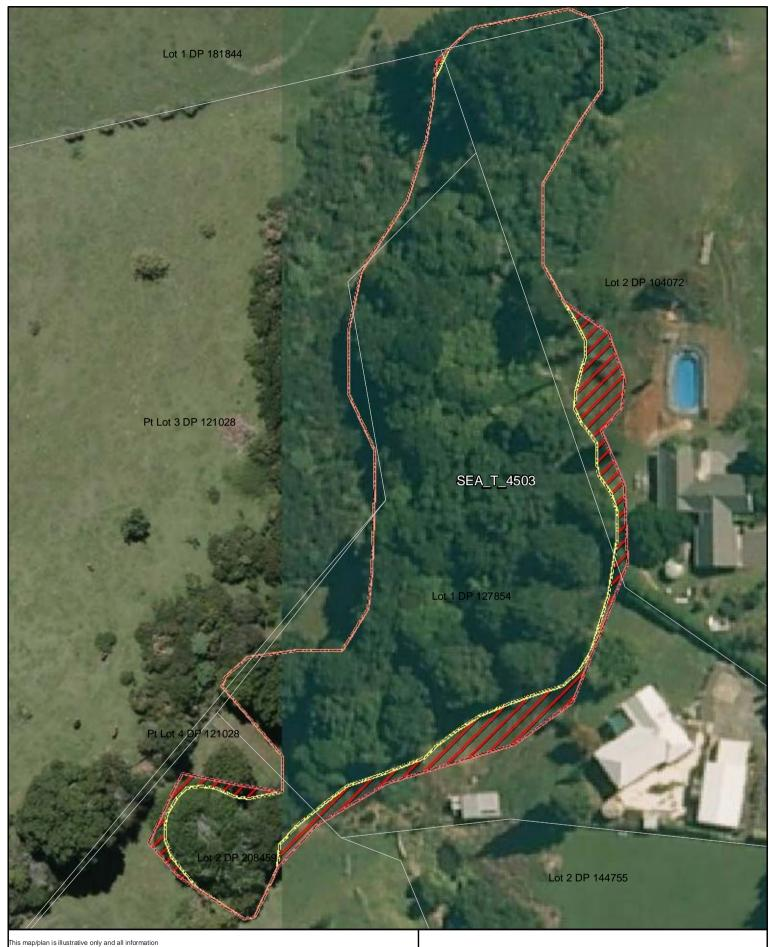
SEA Overlay - Notified Version

Proposed revised SEA boundary

SEA area recommended for exclusion







Date: October 2013

SEA_T_4503

Changes to SEA Overlay

A4 @ 1:772

Parcel Boundaries

SEA Overlay - Notified Version

Proposed revised SEA boundary

SEA area recommended for exclusion

Coast Boundary MHWS10

Auckland
Council



Date: October 2013

SEA_T_4504 Changes to SEA Overlay

A4 @ 1:566

Parcel Boundaries

SEA Overlay - Notified Version

Proposed revised SEA boundary

SEA area recommended for exclusion





Date: October 2013

SEA_T_4507

Changes to SEA Overlay

A4 @ 1:903

Parcel Boundaries

SEA Overlay - Notified Version

Proposed revised SEA boundary

SEA area recommended for exclusion





Date: October 2013

SEA_T_4513

Changes to SEA Overlay

A4 @ 1:916

Parcel Boundaries

SEA Overlay - Notified Version

Proposed revised SEA boundary

SEA area recommended for exclusion





Date: October 2013

SEA_T_4528

Changes to SEA Overlay

A4 @ 1:2,002

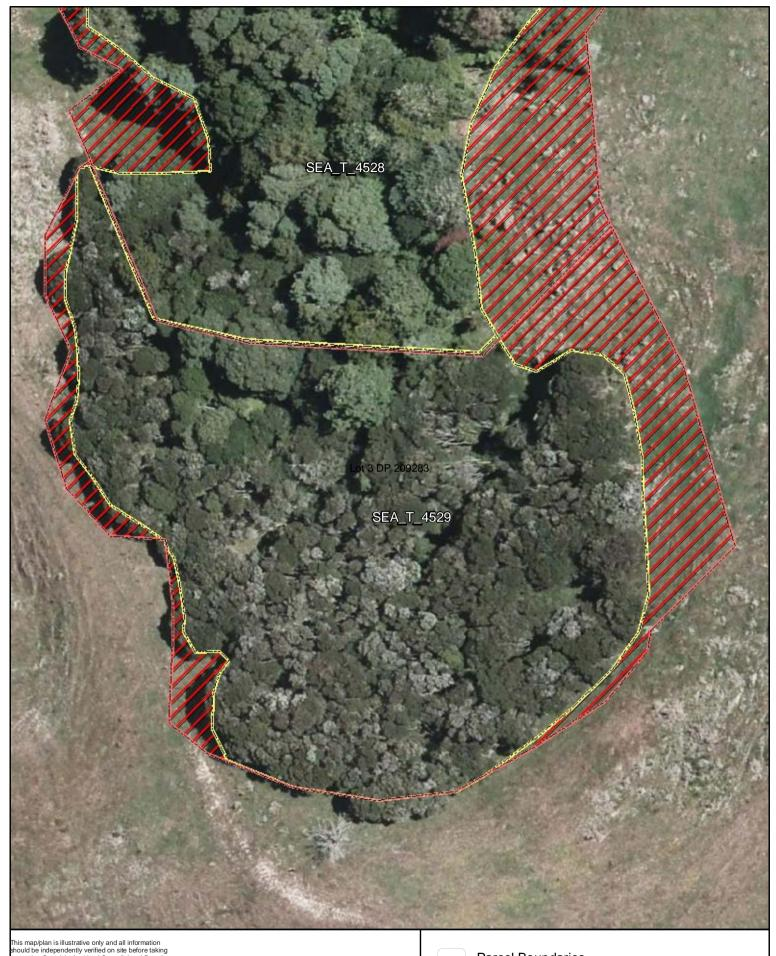
Parcel Boundaries

SEA Overlay - Notified Version

Proposed revised SEA boundary

SEA area recommended for exclusion





Date: October 2013

SEA_T_4529

Changes to SEA Overlay

A4 @ 1:585

Parcel Boundaries

SEA Overlay - Notified Version

Proposed revised SEA boundary

SEA area recommended for exclusion





Date: October 2013

SEA_T_4532

Changes to SEA Overlay


A4 @ 1:2,736

SEA Overlay - Notified Version

Proposed revised SEA boundary

SEA area recommended for exclusion





Changes to SEA Overlay

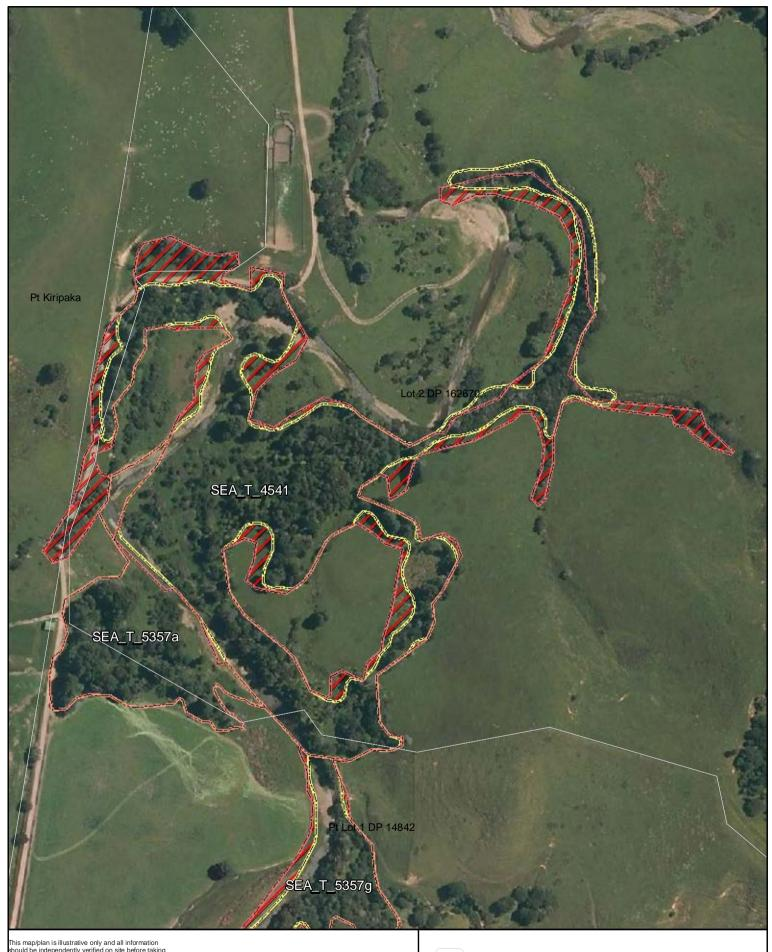
A4 @ 1:4,625

Date: October 2013

Proposed revised SEA boundary

SEA area recommended for exclusion





SEA_T_4541

Changes to SEA Overlay

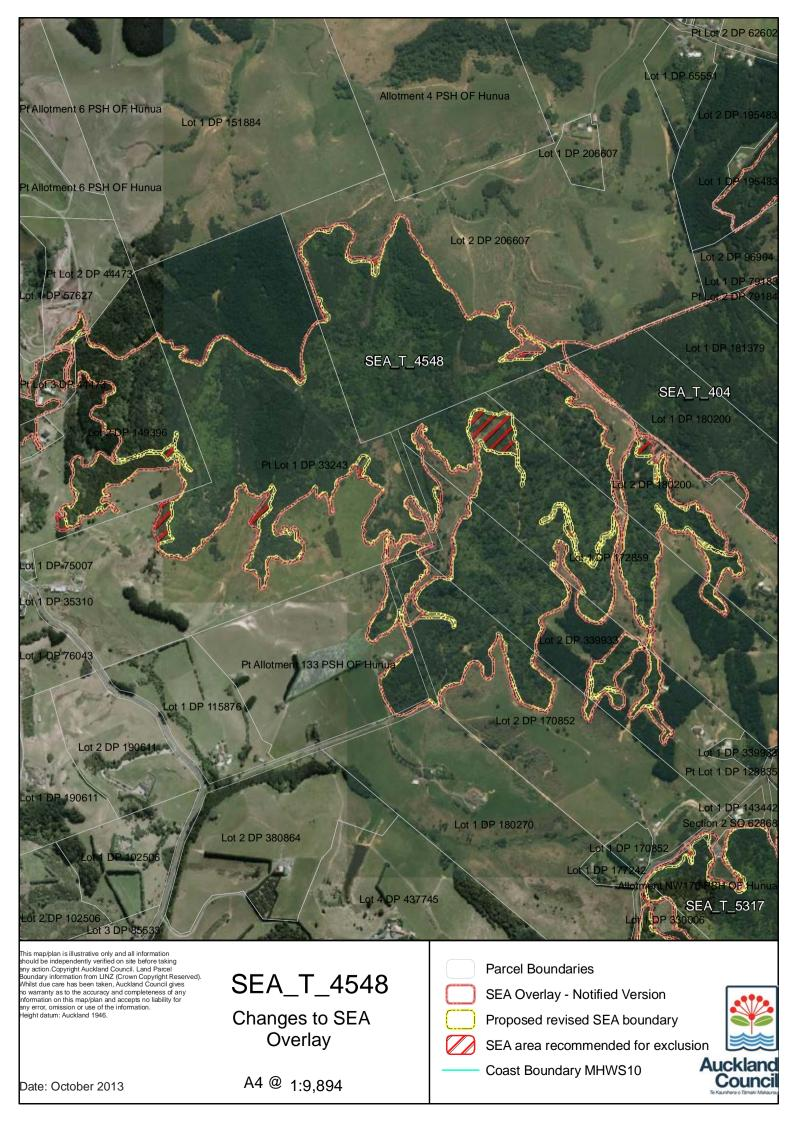
A4 @ 1:2,717

Parcel Boundaries

SEA Overlay - Notified Version

Proposed revised SEA boundary

SEA area recommended for exclusion





Date: October 2013

SEA_T_4550

Changes to SEA Overlay

A4 @ 1:83

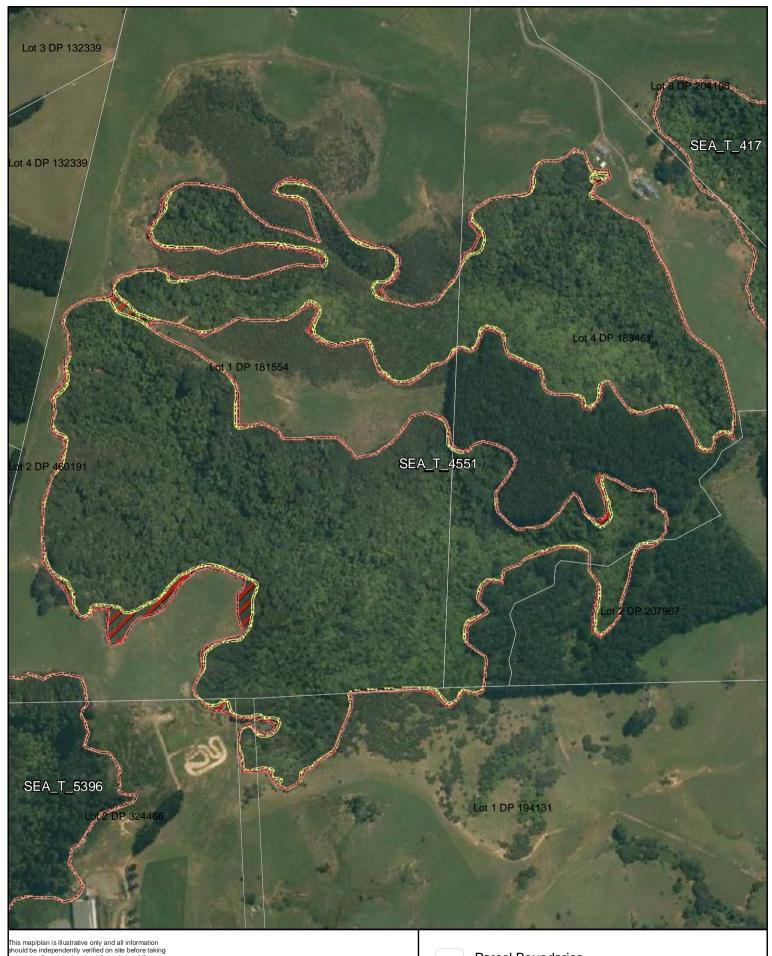
Parcel Boundaries

SEA Overlay - Notified Version

Proposed revised SEA boundary

SEA area recommended for exclusion





SEA_T_4551

Changes to SEA Overlay

A4 @ 1:4,430

Parcel Boundaries

SEA Overlay - Notified Version

Proposed revised SEA boundary

SEA area recommended for exclusion

Coast Boundary MHWS10



Date: October 2013



SEA_T_4554c

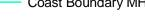
Changes to SEA Overlay

A4 @ 1:1,097

SEA Overlay - Notified Version

Proposed revised SEA boundary

SEA area recommended for exclusion





Date: October 2013

Changes to SEA Overlay

A4 @ 1:7,005

Proposed revised SEA boundary

SEA area recommended for exclusion

