

This map/plan is illustrative only and all information should be independently verified on site before taking any action. Capyright Auckland Council. Land Parcel Boundary information from UNZ (Crown Copyright Reserved). Whilst due care has been taken, Auckland Council gives no warranty as to the accuracy and completeness of any information on this map/plan and accepts no liability for any error, omission or use of the information. Height datum: Auckland 1946.

SEA\_T\_4874

Changes to SEA Overlay

SEA Overlay - Notified Version

Proposed revised SEA boundary

SEA area recommended for exclusion

Coast Boundary MHWS10



Date: October 2013



This map/plan is illustrative only and all information should be independently verified on site before taking any action. Copyright Auckland Council, Land Parcel Boundary information from LINZ (Crown Copyright Reserved). Whilst due care has been taken, Auckland Council gives no warranty as to the accuracy and completeness of any information on this map/plan and accepts no liability for any error, omission or use of the information. Height datum: Auckland 1946.

SEA\_T\_4875 Changes to SEA

Overlay



Parcel Boundaries

SEA Overlay - Notified Version Proposed revised SEA boundary

SEA area recommended for exclusion

Coast Boundary MHWS10



Date: October 2013

33437 82 DP 206683 Lot 98 DP 206683Lot 26 DP Lot 60 DP 206683Lot 102 DP 334371 Lot 17 D DF 6683 Lot 61 DP 206683

1 of

103 DF

6650Lot 166 DP 2 SEA\_T\_4874

Lot 168 DP 2 2066

DP 206650

90 DP 20665

ot 187 DP 2066

8 DP 2066

Lot 165 DP 2

Lot 62 DP 206683 ot 28 DP Lot 63 DP 206683Lot Lot 29 DP 4 Lot 23 DP 334371 Lot

668.

Lot 30 DP 458545 30 DP 458545

32 DP 458545 33 DP 458545 ot 1003 DP 458545

Lot 65 DP 2

SEA\_T\_4877

Pt Lot 1 DP 193584

16543 Lot 1 DP 208394 Lot 95 DP 20217 Lot 96 DP 20217

Section 2 SO 453850

SO 453850

Section 1 SO 453850

This map/plan is illustrative only and all information should be independently verified on site before taking any action.Copyright Auckland Council. Land Parcel Soundary information from UN2 (Grown Copyright Reserved). Whilst due care has been taken, Auckland Council gives to warranty as to the accuracy and completeness of any nformation on this map/plan and accepts no liability for any error, omission or use of the information. Height datum: Auckland 1946.

ot 2 DP 19157

Pt Lot 1 DP 15929

DP 203751 Lot 97 DP 2021 Lot 90 DP 202171 Lot 98 DP 20217 Lot 89 DP 202171 Lot 99/DP 202 Lot 17 DP 203751Lot 88 DP 202171 Lot 18 DP 203751Lot 1 DP 308507Lot 87 DP 20217 Lot 2 DP 308507 Lot 3 DP 308507 14 DP 203751

Lor 5 DP 30850 Lot 13 DP 203751 Lot 58 DP 203445 Lot 6 DP 308507 Lot 12 DP 203751 203443Lot 60 DP 203443Lot 11 DP 203751Lot 8 DP 308507

69 DP 203443L0162 DP 203443L0t 10 DP 203751 Lot.9 DP 203751 Lot 23 DP 203751 Lot 104 DP 203443 Lot 61 DP 203443Lot 64 DP 203443 Lot 61 DP 203443Lot 64 DP 203443 Lot 8 DP 203751 Lot 28 DP 20375

Lot 63 DP 203443Lot 66 DP 203448Lot 7 DP 20375 P 203443Lot 103 DP 203443 Lot 2 DP 3 Lot 29 DP 20375 Lot 54 Lot 65 DP 203443Lot 66 DP 203443Lot 6 DP 203751 Lot 5 DP 203751

Lot 96 DP 316640 Lot 67 DP 203443Lot 70 DP 203443 2P 330966 Lot 94 DP 3 Lot 53 DP 203443 Lot 2 DP 211018L0 205607 Lot 69 DP 203443 607 Lot 4 DP 330966 Lot 503 Lot 090Lot 51 DP 203443 0090Lot 50 DP 203443 0090Lot 50 DP 203443 005607 Lot 49 DP 203443 Lot 5 DP 211018Lot 05607 Lot 49 DP 203443 015 DP 2140 ot 114 DP 316640 Lot 98 DP 316640Lot 112 DP 205607 Lot 98 DP 316640Lot 112 DP 205607 Lot 118 DP 316640 Lot 92 DP 208607 Lot . 48 DP 197350

25 Lot 91 DP 2056 Lot 99 DP 316640Lot 1 DP 2P 346640Lot 2 DP 421825 Lot 11 DP 205607Lot 90 DP 205607 Lot 47 DP 197350 Kot 102 DP 316640 Lot 110 DP 205607 Lot 46 DP 197350 Lot 46 DP 197350 Lot 102 DP 316640 Lot 101-DP 316640Lot 109 DP 205607 3 DP 316640 Lot 107 DP 205607 Lot 116 DP 203629Lot 88 DP 205607 Lot Lot 126 DP 203629 Lot 104 DP 316640 Lot 104 DP 316640 Lot 116 DP 203629 Lot 87 DP 205607 Lot 43 1/DP\_19735

Lot 105 DP 205607 Lot 117 DP 203629 Lot 125 DP 203629 Lot 106 DP 205607 Lot 124 DP 203629 Lot 2 DP

Parcel Boundaries

SEA Overlay - Notified Version Proposed revised SEA boundary

SEA area recommended for exclusion

Coast Boundary MHWS10



Date: October 2013

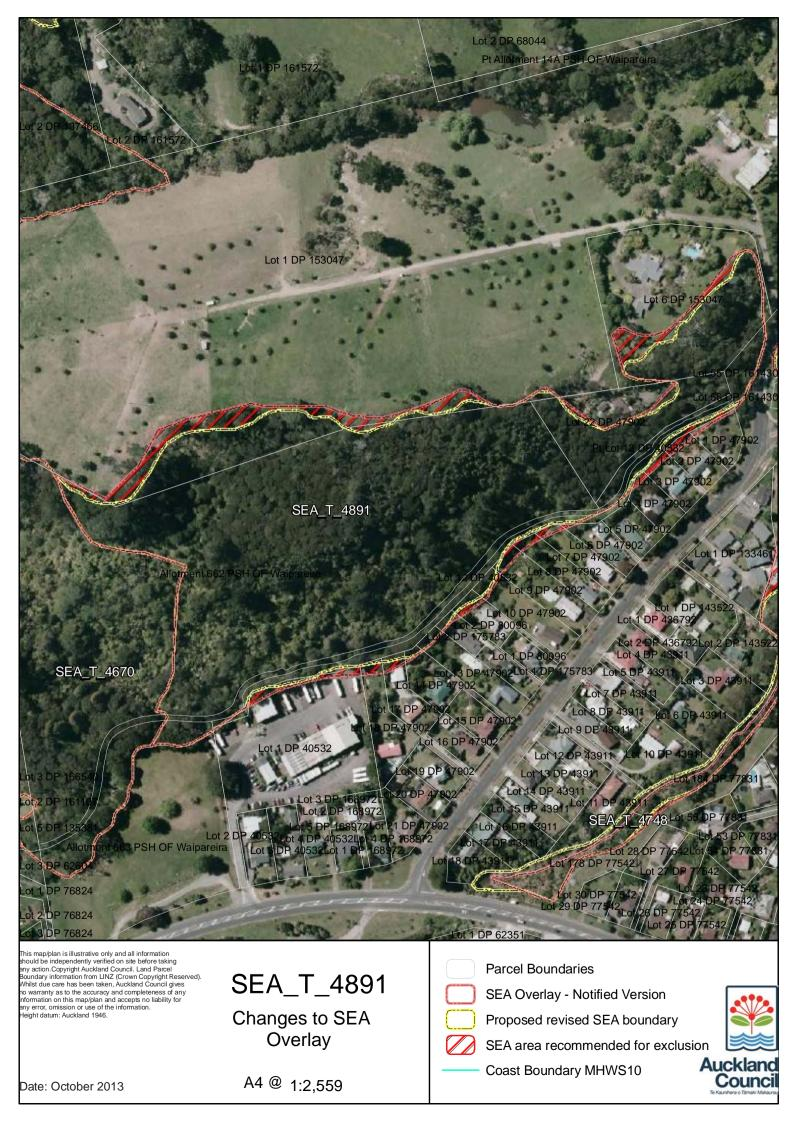
A4 @ 1:2,802


SEA\_T\_4877

Changes to SEA

Overlay





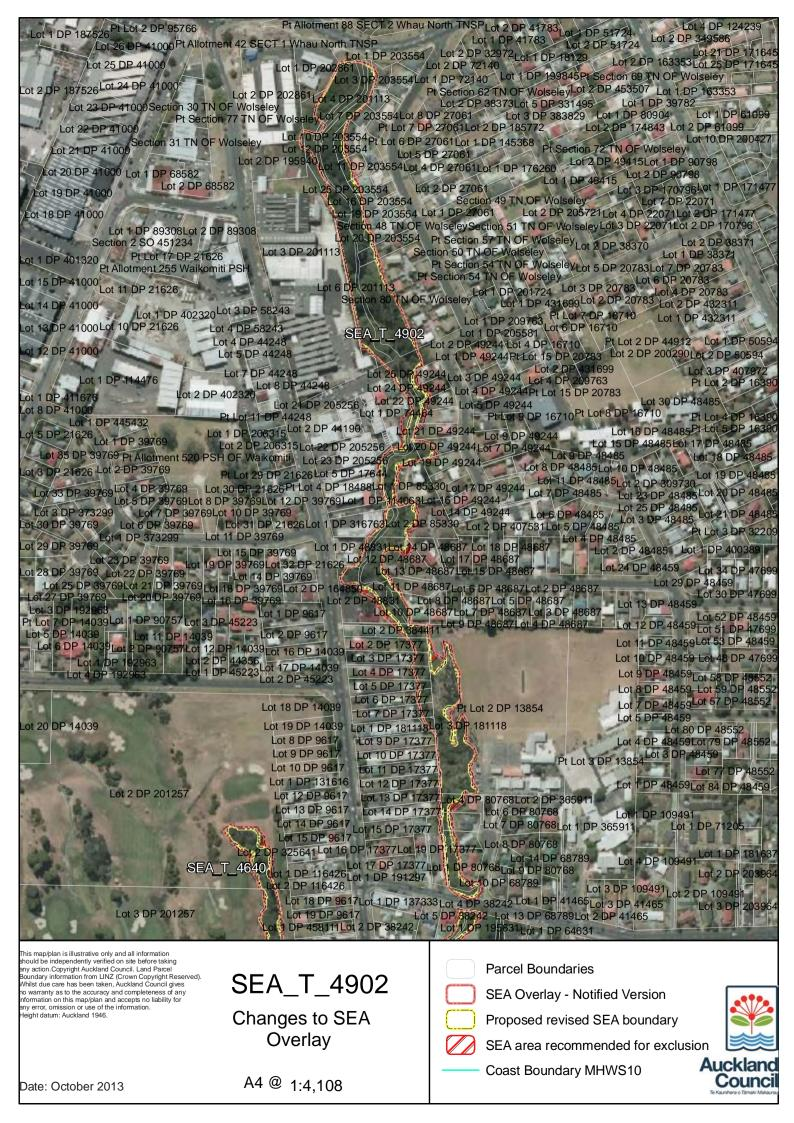




Date:	October	2013
-------	---------	------

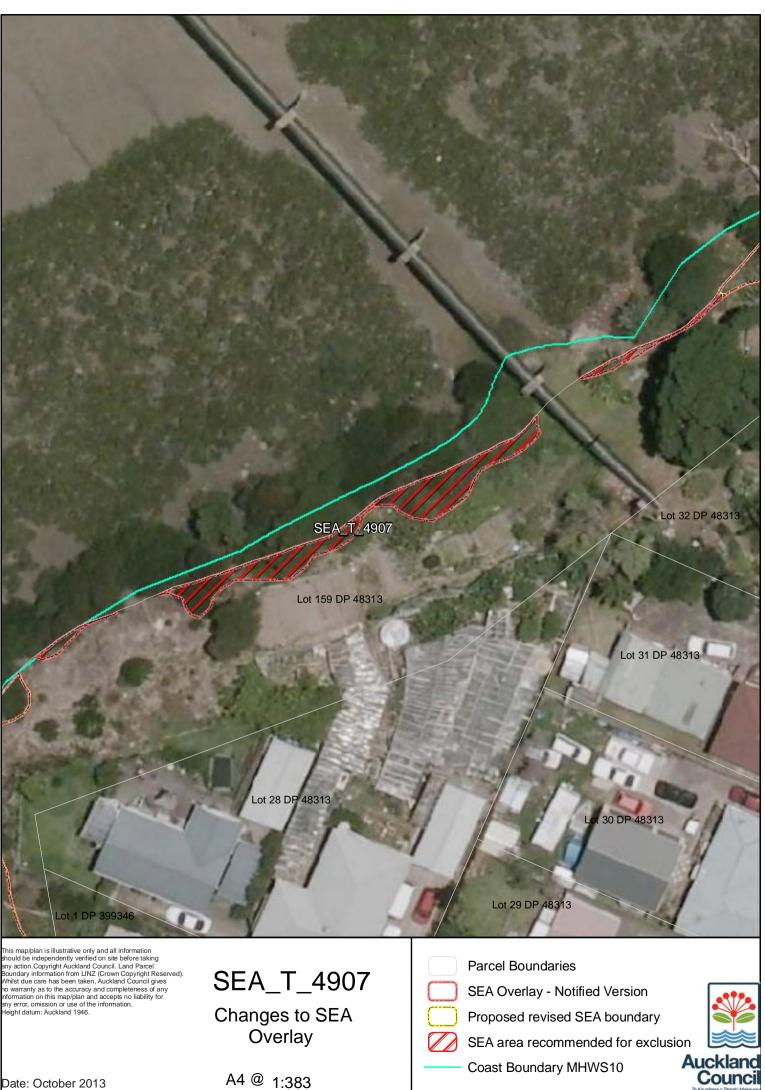
A4 @ 1:2,862







Date: October 2013

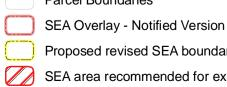


Date:	October	2013
-------	---------	------



This map/plan is illustrative only and all information should be independently verified on site before taking any action. Copyright Auckland Council. Land Parcel Boundary information from LINZ (Crown Copyright Reserved). Whilst due care has been taken, Auckland Council gives no warranty as to the accuracy and completeness of any information on this map/plan and accepts no liability for any error, omission or use of the information. Height datum: Auckland 1946.

SEA\_T\_4913 Changes to SEA Overlay



Proposed revised SEA boundary

SEA area recommended for exclusion

Coast Boundary MHWS10



Date: October 2013

<form><form>

	This map/plan is illustrative only and all information should be independently verified on site before taking any action.Copyright Auckland Council. Land Parcel Boundary information from IINZ (Crown Copyright Reserved). Whilst due care has been taken, Auckland Council gives no warranty as to the accuracy and completeness of any information on this map/plan and accepts no liability for any error, omission or use of the information. Height datum: Auckland 1946.	SEA_T_4919 Changes to SEA Overlay	<ul> <li>Parcel Boundaries</li> <li>SEA Overlay - Notified Version</li> <li>Proposed revised SEA boundary</li> <li>SEA area recommended for exclusion</li> </ul>	
[	Date: October 2013	A4 @ 1:3,946	Coast Boundary MHWS10	



This map/plan is illustrative only and all information should be independently verified on site before taking any action. Capyright Auckland Council. Land Parcel Boundary information from UNZ (Crown Copyright Reserved). Whilst due care has been taken, Auckland Council gives no warranty as to the accuracy and completeness of any information on this map/plan and accepts no liability for any error, omission or use of the information. Height datum: Auckland 1946.

SEA\_T\_4946 Changes to SEA Overlay



**Parcel Boundaries** 

SEA Overlay - Notified Version Proposed revised SEA boundary

SEA area recommended for exclusion

Coast Boundary MHWS10



Date: October 2013



This map/plan is illustrative only and all information should be independently verified on site before taking any action. Copyright Auckland Council. Land Parcel Boundary information from LINZ (Crown Copyright Reserved). Whilst due care has been taken, Auckland Council gives no warranty as to the accuracy and completeness of any information on this map/plan and accepts no liability for any error, omission or use of the information. Height datum: Auckland 1946.

SEA\_T\_4950 Changes to SEA Overlay

	1
$\bigcirc$	S
$\Box$	F
	S

SEA Overlay - Notified Version

Proposed revised SEA boundary

SEA area recommended for exclusion

Coast Boundary MHWS10



Date: October 2013



This map/plan is illustrative only and all information
should be independently verified on site before taking
any action.Copyright Auckland Council. Land Parcel
Boundary information from LINZ (Crown Copyright Reserved).
Whilst due care has been taken, Auckland Council gives
no warranty as to the accuracy and completeness of any
nformation on this map/plan and accepts no liability for
any error, omission or use of the information.
Height datum: Auckland 1946.

SEA\_T\_4951 Changes to SEA Overlay



Parcel Boundaries SEA Overlay - Notified Version

Proposed revised SEA boundary

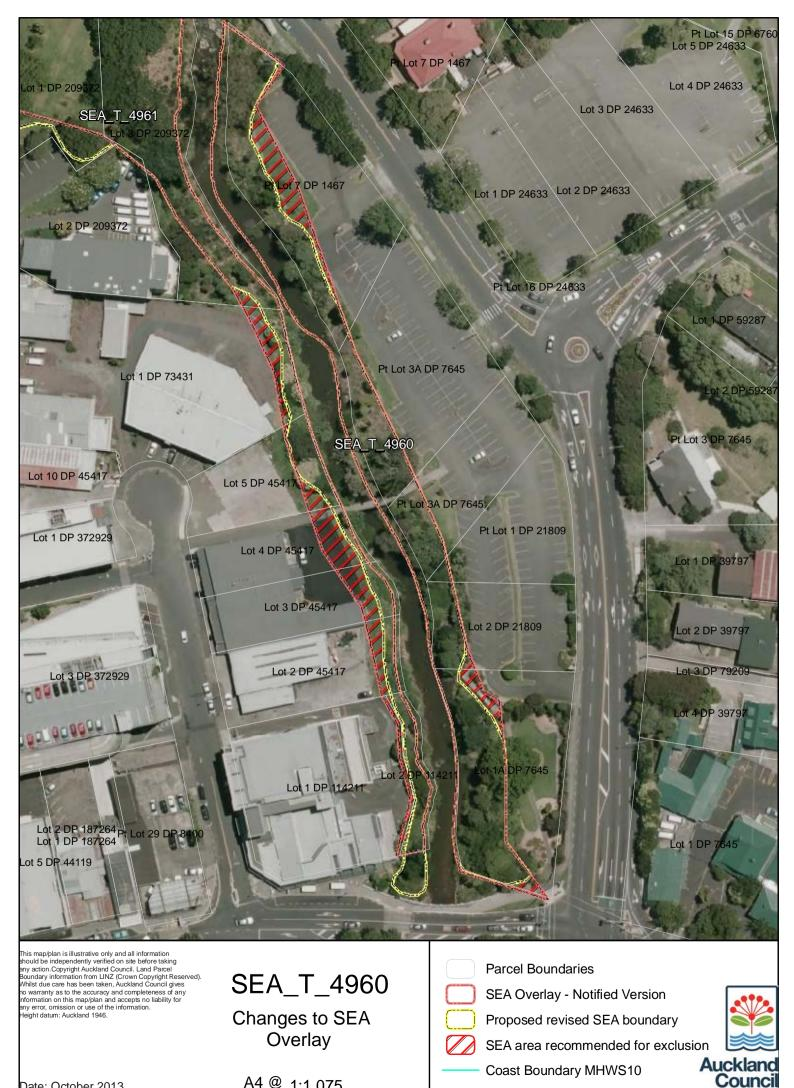
SEA area recommended for exclusion

Coast Boundary MHWS10

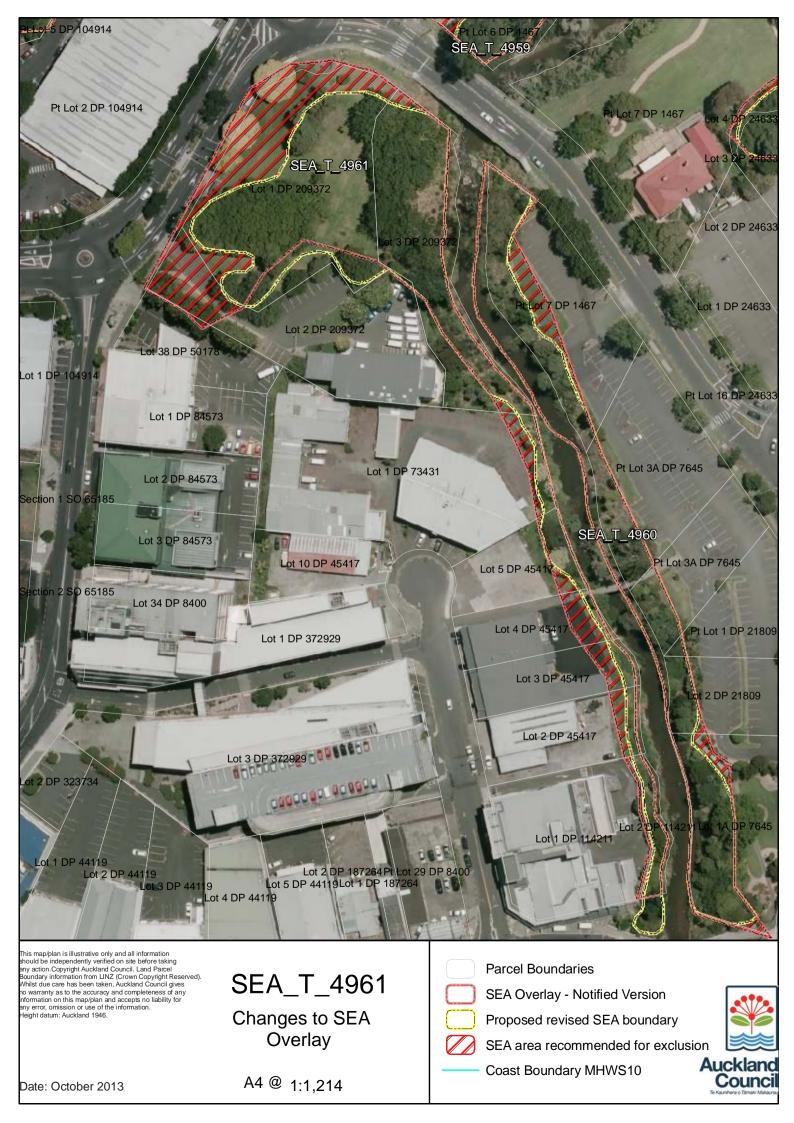


Date: October 2013





Date:	October	2013
-------	---------	------





This map/plan is illustrative only and all information should be independently verified on site before taking any action. Copyright Auckland Council. Land Parcel Boundary information from LINZ (Crown Copyright Reserved). Whilst due care has been taken, Auckland Council gives no warranty as to the accuracy and completeness of any information on this map/plan and accepts no liability for any error, omission or use of the information. Height datum: Auckland 1946.

SEA\_T\_4963 Changes to SEA Overlay

**Parcel Boundaries** SEA Overlay - Notified Version

Proposed revised SEA boundary

SEA area recommended for exclusion

Coast Boundary MHWS10



Date: October 2013



Changes to SEA Overlay

Proposed revised SEA boundary

SEA area recommended for exclusion

Coast Boundary MHWS10



Date: October 2013



Date:	October	2013
-------	---------	------


A4 @ 1:52

Overlay



SEA area recommended for exclusion

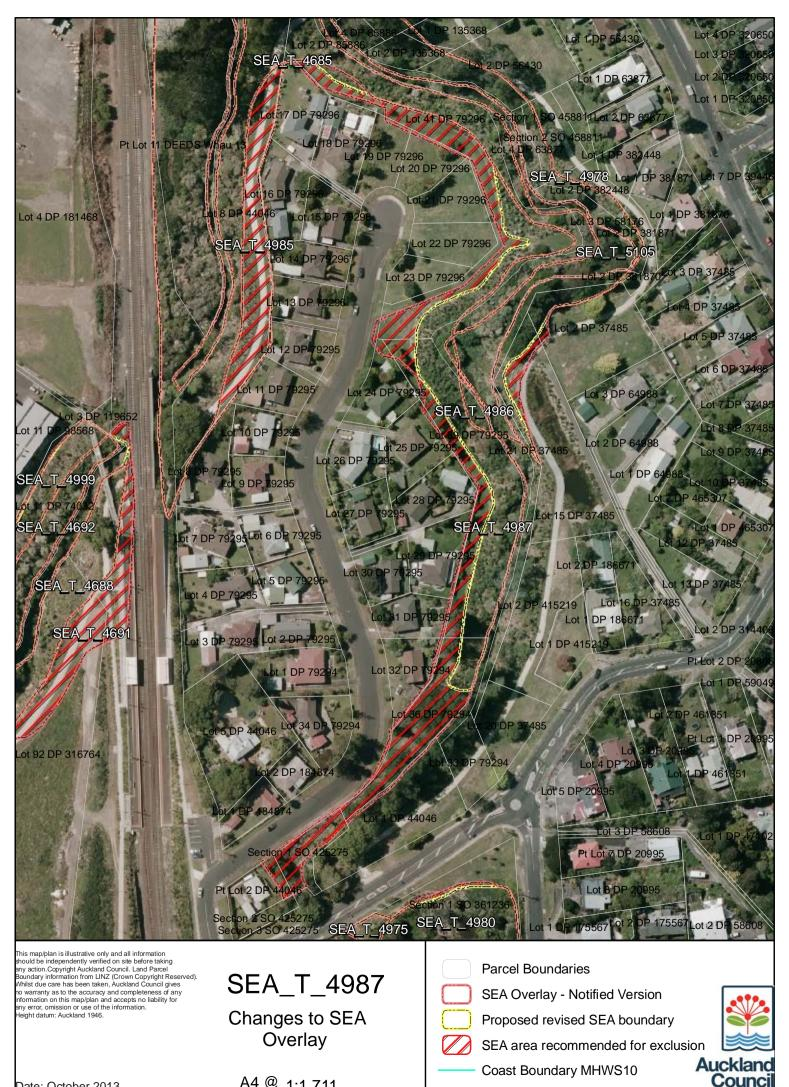






Date: October 2013





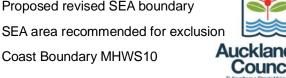
Date:	October	2013
-------	---------	------

79126Lot 26 DP 791 Lot 36 DP 31676 4690 Lot 30 DP 14206Lot 44 DP 114207 Lot 49 DP 79192 Lot 32 DP 3167 Lot 43 DP 11420 4 DP 14206 Lot 55 DP 326123 01 31 DP Lot 5 D Lot 40 DP t 104 DP 316764Lot 91 DP 316764 DP 79/26 26123 OP . Lot 35 DE Lot 53 DP Lot 28 DP 79126 38 DP 114206 93 DP 316764 9127 Lot 51 DP Lot 52 DF Lot 27 DP 79126 Lot 33 DF Lot 28 DP 326123Lot 30 DP 326123 30 DP 79 Lot 88 DP 3 36 DP 114206 Lot 2 DP 382542 Lot 1 DP 390917 Lot 29 DP 326123 Lot 1 DP 187493 Lot 26 DP ot 87 D Lot 81 DF 34 DF 14206 Lot 47 DP 81475 Lot 27 DP 326123 Lot 77 DR 326 ot 2 DP 390917 Lot 26. DP 32612 DP 3825 2 Lot 9 DP ot 22 DP 79 Lot 21 DP 79127 Lot 24 DP 791 /Lot 75 DP 326/23 Lot 12 DP 791 TLot 10 DP 79127 DP Lot 23 DP 79127 13 DP DP 326123 Lot 72 DP Lot 20 DP 79127 Lot 15 DP 79127 3 DP 102694 Lot 56 DP 1026 Lot 5 22 DP 326 Lot 55 DP 102 Lot 16 DR 79127Lot 14 DF 79127 Lot 64 DP 107 Lot 16 DP 102694 20 DP 326123 of 19 DP 79127 9 DP 76748 ot 52 DP 102694 17 DP 79 DP 107723 Lot 17 DP 102 51 DP 102694 DP 7 SEA T 4997 2 10772 Lot 48 DP 104608 10 Lot 18 DP 102694 67 DP 107723 Lot 25 DP 1026 Pt Allotment 5 PSH OF Waikomiti 69 DP 107723 Lot 26 DP 104608 ot 20 DP Lot 72 DP 107723 Lot 29 DP 104608 Lot 21 DP 10269 ot 75 DP 10772 SEA T 5001 Lot 27 DP 104608 Lot 30 DP 104608 Lot 31 DP 104608 DP 107723 Lot 101 DP 107723 Lot 23 DP 102694 24 DP t 77 DP 107723 Lot 100 DP 107723 Lot 47 DP 104608 107 DP 104608 Lot 46 DP 104608Lot 32 D \_ot 18 DP 125568 04608Lot 3-35 DP 104608 Lot 34 DP 104 ot 82 DP 107724Lot 80 DF 107724 Lot 99 DP 107724 ot 7 DR 86396 8 DP 107724Lot 44 DP 104 ot 20 DP 12 Lot 4 Lot 81 DI 107 t 43 DP 104608 Lot 36 DP 104608 Lot 5 DP Lot 97 DP 10775 4 DP 107724 t 21 DP 12 ot 86 DP 107 Lot 42 DP 104608 Lot 16 DP 405 Lot 37 DP 104608Lot 4 DP 86396 ot 87 DP 107 Lot 40 DP 104608 Lot 15 DP 40 Lot/93 DP 107724 24 Lot 9-DP 107724Lot 4 10/4608 23 I Lot 14 DP 4052 Lot 2 DP 2 DF 107724 Lot 89 DP 104608 Lot 1 DP 86396 ot 13 DP 40521 43 DP 12 Lot 26 DF 12556 Lot 12 DP 4052 89 DP 107724Lot 91 DP t 1 DP 74 Lot 11 DP 40 t 51 DP 122927 Lot 10 DP 405 12556 Lot 9 DP 4052 568 Lot 42 DP 121634 Lot 8 DP 12075 2 DP 194998 8 DP 4052 Lot 26 DP 121634 20750 Lot 1 DP 186818 3 DP 194998 DP 1 7 DP 12075 Lot 7 D 635Lot 5 DP ot 74 DP 194998 Pt Lot 1 DR 40079 ot 3 DP 12075 Lot 6 DP 40521 1216 23 DF 121635Lot 37 DP 12 8 DP 194998 Lot 5 DF 4052 50kot 2 DP 120750 ot 4 DP 1207 69 DP 194998 21 DP 121635 2 DP 40079 1 DP 120750 Lot 80 DP 194998 4 DP 40521 Lot 15 DP 121635 Lot 3 DP 328432 Lot 3 DP Lot 17 DP 12/ Lot 2 DE 21636Lot 11 DP 121635 Lot 1 DP 40521 2163 Lot 14 DF 121635 Lot 3 DP 7359 21635 12 DP 12 DP 3751 This map/plan is illustrative only and all information should be independently verified on site before taking any action.Copyright Auckland Council. Land Parcel Soundary information from UN2 (Grown Copyright Reserved). Whilst due care has been taken, Auckland Council gives to warranty as to the accuracy and completeness of any nformation on this map/plan and accepts no liability for any error, omission or use of the information. Height datum: Auckland 1946. Parcel Boundaries SEA\_T\_4997 SEA Overlay - Notified Version Changes to SEA Proposed revised SEA boundary

Date: October 2013

A4 @ 1:2.563


Overlay





Date:	October	201	З

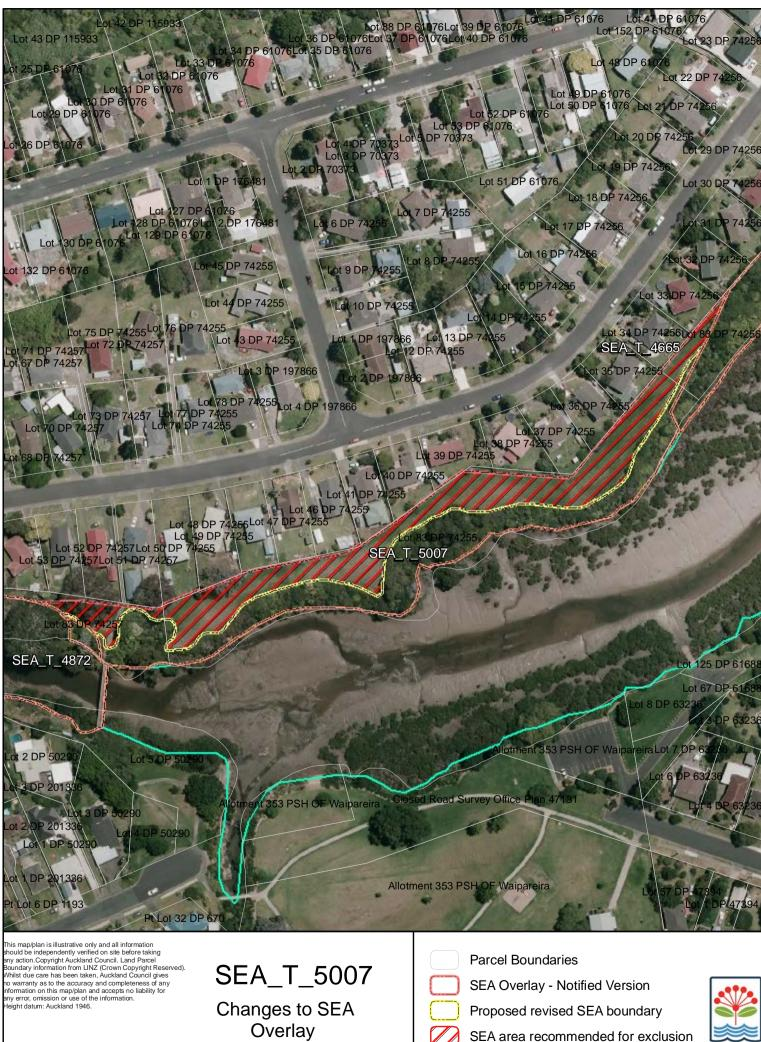
A4 @ 1:614



Date: October 2013

A4 @ 1:368






Date: October 2013

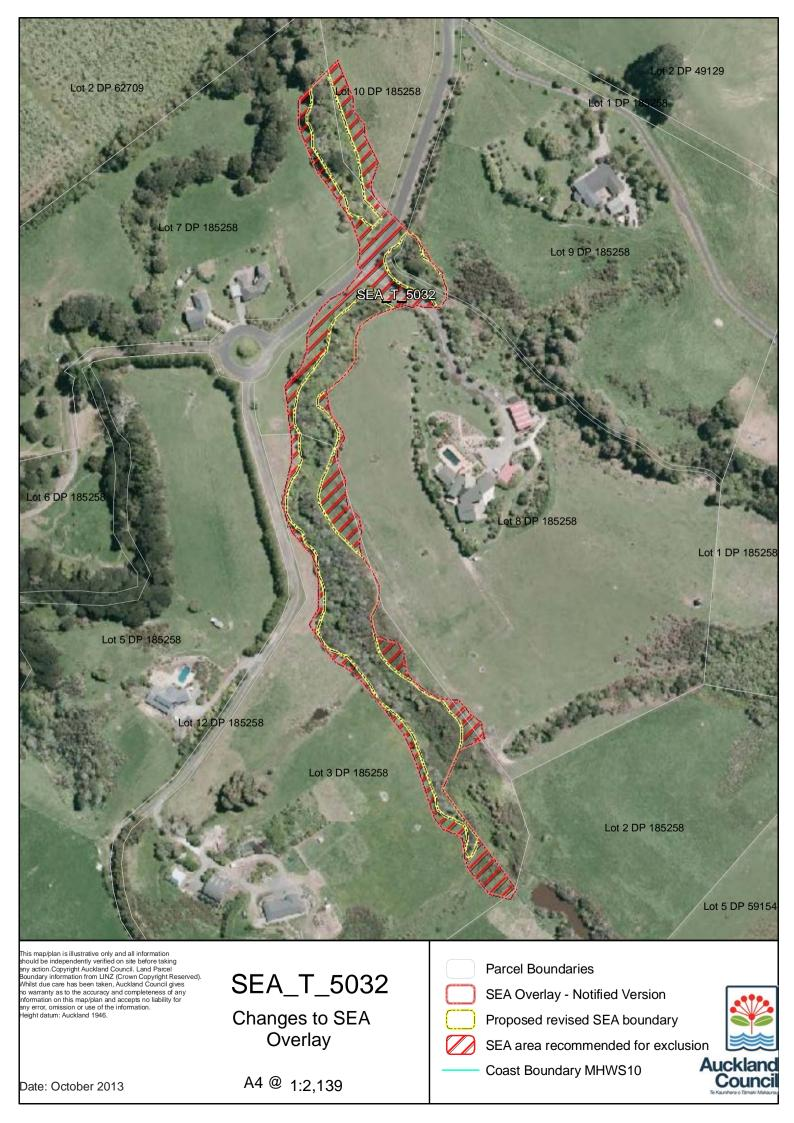
A4 @ 1:1,670






Date:	October	2013
-------	---------	------









This map/plan is illustrative only and all information should be independently verified on site before taking any action. Copyright Auckland Council. Land Parcel Boundary information from LINZ (Crown Copyright Reserved). Whilst due care has been taken, Auckland Council gives no warranty as to the accuracy and completeness of any information on this map/plan and accepts no liability for any error, omission or use of the information. Height datum: Auckland 1946.

SEA\_T\_5049 Changes to SEA Overlay



Parcel Boundaries

SEA Overlay - Notified Version Proposed revised SEA boundary

SEA area recommended for exclusion

Coast Boundary MHWS10



Date: October 2013

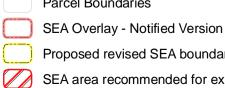






This map/plan is illustrative only and all information should be independently verified on site before taking any action. Copyright Auckland Council. Land Parcel Boundary information from LINZ (Crown Copyright Reserved). Whilst due care has been taken, Auckland Council gives no warranty as to the accuracy and completeness of any information on this map/plan and accepts no liability for any error, omission or use of the information. Height datum: Auckland 1946.

SEA\_T\_5103 Changes to SEA Overlay



**Parcel Boundaries** 

Proposed revised SEA boundary

SEA area recommended for exclusion

Coast Boundary MHWS10



Date: October 2013

A4 @ 1:129





Date: October 2013

A4 @ 1:1,916

Coast Boundary MHWS10

SEA area recommended for exclusion Auckla Counc



should be independently verified on site before taking
any action.Copyright Auckland Council. Land Parcel
Boundary information from LINZ (Crown Copyright Reserv
Whilst due care has been taken, Auckland Council gives
no warranty as to the accuracy and completeness of any information on this map/plan and accepts no liability for any error, omission or use of the information. Height datum: Auckland 1946.

SEA\_T\_5242 Changes to SEA Overlay



SEA Overlay - Notified Version

Proposed revised SEA boundary

SEA area recommended for exclusion

Coast Boundary MHWS10




Date: October 2013

A4 @ 1:207

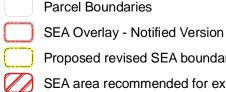
Lot 64 DP 155303 Lot 48 DP 15500 Lot 66 DP 155303 Lot 15 DP 164005 Lot 66 DP 155303 Lot 15 DP 164005 Lot 228 DP 156628 Lot 15 DP 164005 Lot 1DP 157481 Lot 75 DP 1500 Section 1 SO 70779Lot 2 DP 157481 Lot 1DP 157481 Lot 75 DP 1500 Section 1 SO 70779Lot 2 DP 157481 Lot 1DP 157342 Lot 40 DP 139784 Lot Lot 30 DP 155342 Lot 40 DP 139784 Lot Lot 30 DP 155342 Lot 40 DP 139784 Lot Lot 30 DP 155342 Lot 40 DP 155342 Lot 75 DP 166910 Lot 70 DP 164786 Lot 7 DP 166835 Lot 70 DP 164786 Lot 7 DP 166835 Lot 70 DP 169581 Lot 70 DP 169581 Lot 70 DP 159581 Lot 20 Lot 102 DP 159581 Lot 80 DP 136315 Lot 120 DP 162750 Lot 20 DP 163915 Lot 120 DP 162750 Lot 20 DP 136315 Lot 120 DP 162750 Lot 20 DP 136316 Lot 100 DP 151226 SE CTION 1 SO 447617 Lot 30 DP 157104 Lot 30 DP 157104 Lot 30 DP 157104 Lot 30 DP 15726	Lui S De Vision S	Single Line of De 17300       Loi 1740 PP 74680       Loi 140 PP 4000       Loi 140 PP 4000         Single Line of De 17300       Loi 140 PP 4000       Loi 140 PP 4000       Loi 140 PP 4000         Single Line of De 17300       Loi 140 PP 4000       Loi 2000 PP 4000       Loi 100 PP 4000         Single Line of De 17300       Loi 100 PP 4000       Loi 2000 PP 4000       Loi 100 PP 4000         Single Line of De 17300       Loi 100 PP 4000       Loi 100 PP 4000       Loi 100 PP 4000         Single Line of De 17300       Loi 100 PP 4000       Loi 100 PP 4000       Loi 100 PP 4000         Single Line of PP 4000       Loi 100 PP 4000       Loi 100 PP 4000       Loi 100 PP 4000         Single Line of PP 4000       Loi 100 PP 4000       Loi 100 PP 4000       Loi 100 PP 4000         Single Line of PP 4000       Loi 100 PP 4000       Loi 100 PP 4000       Loi 100 PP 4000         Single Line of PP 4000       Loi 100 PP 4000       Loi 100 PP 4000       Loi 100 PP 4000         Single Line of PP 4000       Loi 100 PP 4000       Loi 100 PP 4000       Loi 100 PP 4000         Single Line of PP 4000       Loi 100 PP 4000       Loi 100 PP 4000       Loi 100 PP 4000         Single Line of PP 4000       Loi 100 PP 4000       Loi 100 PP 4000       Loi 100 PP 4000         Single PP 4000       Loi 100 PP 4000
Lot 1 DP 18-5 Section 1 20 417508 This map/plan is illustrative only and all information	Lot DP 185196	Lot 3 DP 157748 Lot 2 DP 157748
This frappinal is insistative organization information should be independently verified on site before taking any action. Copyright Auckland Council. Land Parcel Boundary information from UIAV (Crown Copyright Reserved). Whilst due care has been taken, Auckland Council gives no warranty as to the accuracy and completeness of any information on this map/glan and accepts no liability for any error, omission or use of the information. Height datum: Auckland 1946.	SEA_T_5246 Changes to SEA Overlay	<ul> <li>Parcel Boundaries</li> <li>SEA Overlay - Notified Version</li> <li>Proposed revised SEA boundary</li> <li>SEA area recommended for exclusion</li> <li>Coast Boundary MHWS10</li> </ul>
Date: October 2013	A4 @ 1:8,084	Counci Te Kaunhera o Talmaki Makau





This map/plan is illustrative only and all information should be independently verified on site before taking any action. Copyright Auckland Council. Land Parcel Boundary information from LINZ (Crown Copyright Reserved). Whilst due care has been taken, Auckland Council gives no warranty as to the accuracy and completeness of any information on this map/plan and accepts no liability for any error, omission or use of the information. Height datum: Auckland 1946.

SEA\_T\_5258 Changes to SEA Overlay



**Parcel Boundaries** 

Proposed revised SEA boundary

SEA area recommended for exclusion

Coast Boundary MHWS10



Date: October 2013

A4 @ 1:889





Date: October 2013

A4 @ 1:4,803



Date:	October	201	3
-------	---------	-----	---

A4 @ 1:1,928



Date:	October	2013	3

A4 @ 1:2,749

