



Proposed revised SEA boundary

Coast Boundary MHWS10

SEA area recommended for exclusion

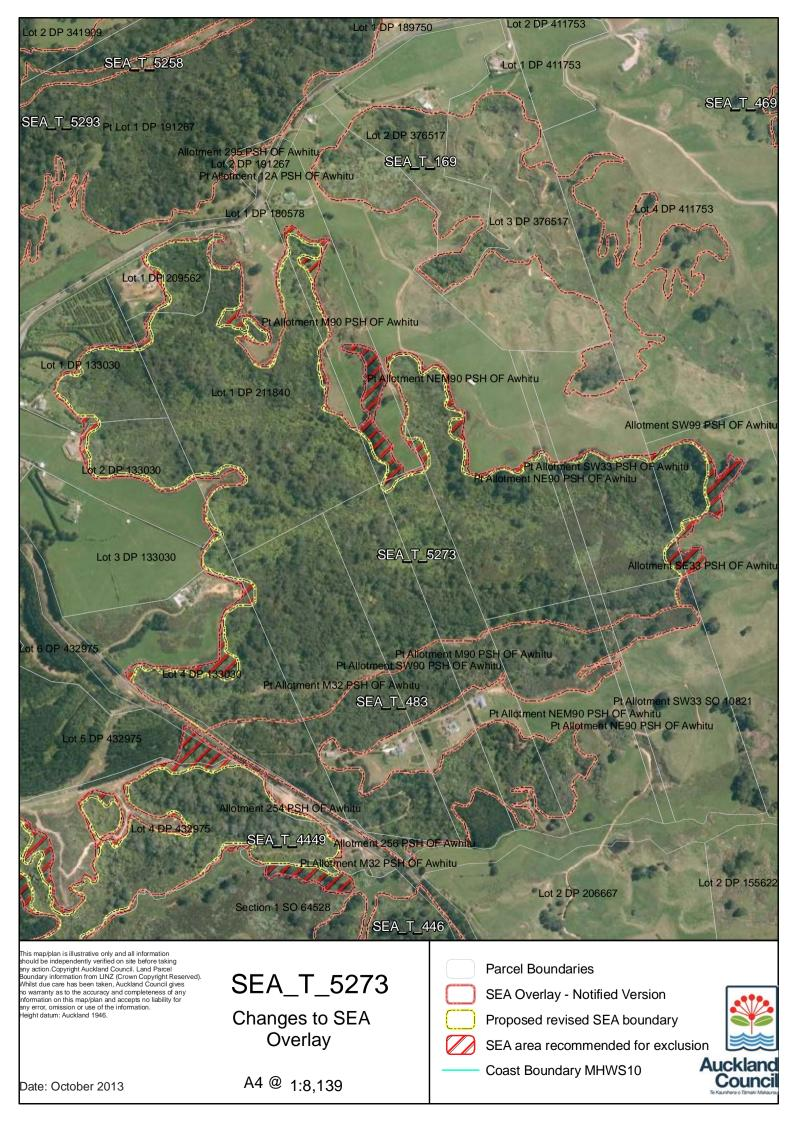
Auckland

Changes to SEA

Date: October 2013

A4 @ 1:8,006

Overlay









Date:	October	2013

A4 @ 1:4,540



A4 @ 1:2,334

Auckland

Coast Boundary MHWS10

Lot 1 DP 44365 ot 2 DP 169537 Lot 1 DP 44440 Lot 1 DP 169537 Lot 1 DP 172006 Pt Lot 4 DP 30852 Lot 1 DP 433822 Lot 1 DP 161179DP Lot 3 DP 40237 Lot 1 DP 57925 Lot 9 DP 19028 Lot 2 DP 444095	Lot 1 DP 148752         Lot 3 DP 7           Lot 1 DP 43256         Lot 1 DP 130001           PLot 15 DP 7190         Lot 3 DP 71283           Lot 3 DP 71283         Lot 4 DP           Lot 3 DP 71283         Lot 4 DP           Lot 3 DP 71283         Lot 4 DP           Lot 4 DP 24057         Lot 6 DP 7           Lot 1 DP 70402Lot 4 DP 83492         Lot 2 DP 83492           Lot 1 DP 172824         Lot 5 DP 63492	bit 153 DP 69156Lot 4 DP 83666Lot 54 DP 167351       Lot 15 DP 89204         Lot 1 DP 182825       Lot 7 DP 89204         Lot 6 DP 83666       Lot 6 DP 83204Lot 16 DP 89204         49 DP 69156       Lot 8 DP 83667         Lot 9 DP 83666       Lot 4 DP 89204         Lot 9 DP 83667       Lot 4 DP 89204         Lot 9 DP 83667       Lot 4 DP 89204         Lot 2 DP 112584       Lot 4 DP 89204         Lot 3 DP 89204       Lot 4 DP 89204         Lot 4 DP 89204       Lot 5 DP 69156         Lot 5 DP 69157       Lot 6 DP 69156
Lot 1 DP 56004 Lot 1 DP 56004 Lot 3 DP 13390Lot 6 DP 57879 Lot 15 DF Lot 2 DP 56004Lot 1 DP 209204 Lot 1 DP 118747Lot 1 DP 167496	14314 Lot 2 DP 39627 Lot 134 DP 6 142Lot 1 DP 140438 Lot 1 DP 121620 Lot 138 Lot 1 DP 140438 Lot 1 DP 121620 Lot 138 Lot 1 DP 83696Lot 132 DP 69157 Lo	DP 69157 Lot 66 DP 69156 139 DP 69157 Lot 64 DP 69156 DP 69157 Lot 63 DP 69156 DP 69157 Lot 63 DP 69156
Lot 2 DP 84008Lot 97 DP 69157	Lot 187 DP 69157 Lot 27 DP 69157 Lot 46 D t 198 DP 69157 Lot 29 DP 69157 Lot 46 D t 199 DP 69157 Lot 29 DP 69157 Lot 32 t 168 DP 69157 Lot 32 DP 69157 Lot 35 D 200 DP 69157 Lot 24 DP 92278 Lot 34 DP 7 ot 2 DP 211100 Lot 23 DP 92278 Lot 23 DP 92278	P 69157
Lot 103 DP 69158 Lot 110 DP 69 Lot 110 DP 69 Lot 110 DP 69 Lot 108 DP 69158 Lot 108 DP 69158 Lot 107 DP 69158 Lot 107 DP 69158 Lot 85 DP 69158 Lot 81 DP 69158 Lot 82 DP 69158 Lot 82 DP 69158 Lot 80 DP 69158 Lot 80 DP 69158 Lot 80 DP 69158 Lot 80 DP 69158 Lot 11 DP 92276 Lot 75 DP 69158 Lot 77 DP 69158Lot 9 DP 92276 Lot 74 DP 69168Lot 9 DP 92276	157Lot 19.DP 92277 09 DP 69157 8 DP 92277 ot 17 DP 92277 0 2 DP 383850 14 DP 92277	SEA_T_5287 Pt Lot 3 DP 68674
Lot 2 DP 148533Lot 6 DP 92276 Lot 5 DP 92276 Lot 5 DP 92276 Lot 3 DP 92276 Lot 2 DP 92276 Lot 2 DP 92276 Lot 4 DP 92276 Lot 4 DP 92276 Lot 4 DP 92276 Lot 4 DP 92276 Lot 16 DP 41897 Lot 15 DP 41897 Lot 10 DP 59647 Lot 13 DP 41897		PtLot 2 DP 68674
Lot 3 DP 42429Lot 6 DP 42429Lot 11 Lot 1 DP 42429Lot 4 DP 42429Lot 10 DP	Lot 16 DP 42429Lot 19 DP 42429Lot 2 DP 7 Lot 17 DP 42429 Lot 2 DP 86966 Lot 2 T DP 42429 Lot 18 DP 42429 42429 Lot 18 DP 42429 42429 Lot 148 DP 56995Lot 3 DP 86966 ot 4 DP 56995Lot 1 DP 56995 Lot / DP 1	24858 Lot 5 DP 86362 24858 Lot 5 DP 86362 Lot 8 DP 86362 Lot 8 DP 86362 Lot 51 DP 134861
any action.Copyright Auckland Council. Land Parcel Boundary information from LINZ (Crown Copyright Reserved). Whilst due care has been taken, Auckland Council gives no warranty as to the accuracy and completeness of any information on this map/plan and accepts no liability for any error, omission or use of the information. Height datum: Auckland 1946.	SEA_T_5287 Changes to SEA Overlay	<ul> <li>Parcel Boundaries</li> <li>SEA Overlay - Notified Version</li> <li>Proposed revised SEA boundary</li> <li>SEA area recommended for exclusion</li> <li>Coast Boundary MHWS10</li> </ul>
Date: October 2013	A4 @ 1:4,597	Te Kaunihera o Tamaki Makauna

A4 @ 1:4,597



Date:	October	2013
-------	---------	------

A4 @ 1:5,023



This map/plan is illustrative only and all information should be independently verified on site before taking any action. Copyright Auckland Council, Land Parcel Boundary information from LINZ (Crown Copyright Reserved). Whilst due care has been taken, Auckland Council gives no warranty as to the accuracy and completeness of any information on this map/plan and accepts no liability for any error, omission or use of the information. Height datum: Auckland 1946.

SEA\_T\_5293 Changes to SEA Overlay

Ρ	
S	
Ρ	$\square$
S	

arcel Boundaries

SEA Overlay - Notified Version
 Proposed revised SEA boundary

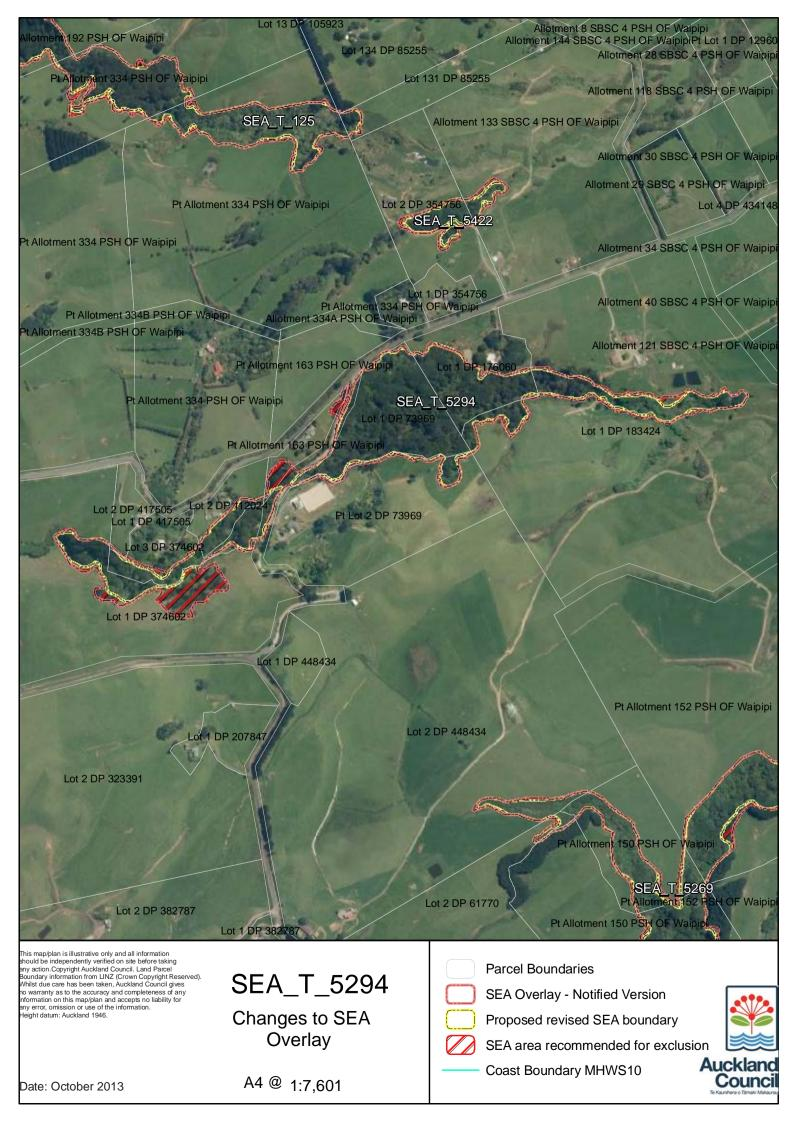
SEA area recommended for exclusion

Coast Boundary MHWS10



Date: October 2013

A4 @ 1:941





Date:	October	20	1	3

A4 @ 1:2,123





This map/plan is illustrative only and all information should be independently verified on site before taking any action. Copyright Auckland Council. Land Parcel Boundary information from UNZ (Crown Copyright Reserved). Whilst due care has been taken, Auckland Council gives no warranty as to the accuracy and completeness of any nformation on this map/plan and accepts no liability for any error, omission or use of the information. Height datum: Auckland 1946.

SEA\_T\_5305 Changes to SEA Overlay

Faile
SEA
 Dron

SEA Overlay - Notified Version

Proposed revised SEA boundary

SEA area recommended for exclusion

Coast Boundary MHWS10



Date: October 2013

A4 @ 1:346



curacy and completeness of any plan and accepts no liability for	<b>U</b> L
se of the information. 1946.	Cha

anges to SEA Overlay

SEA Overlay - Notified Version

Proposed revised SEA boundary

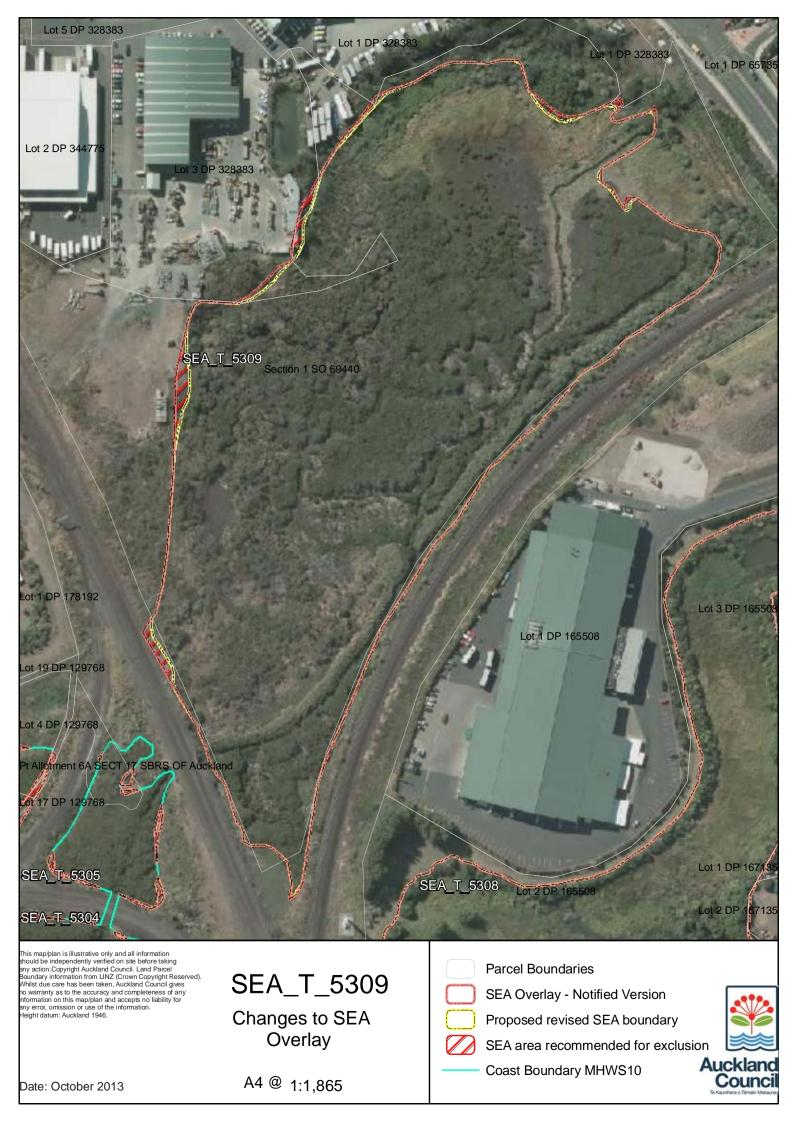
SEA area recommended for exclusion

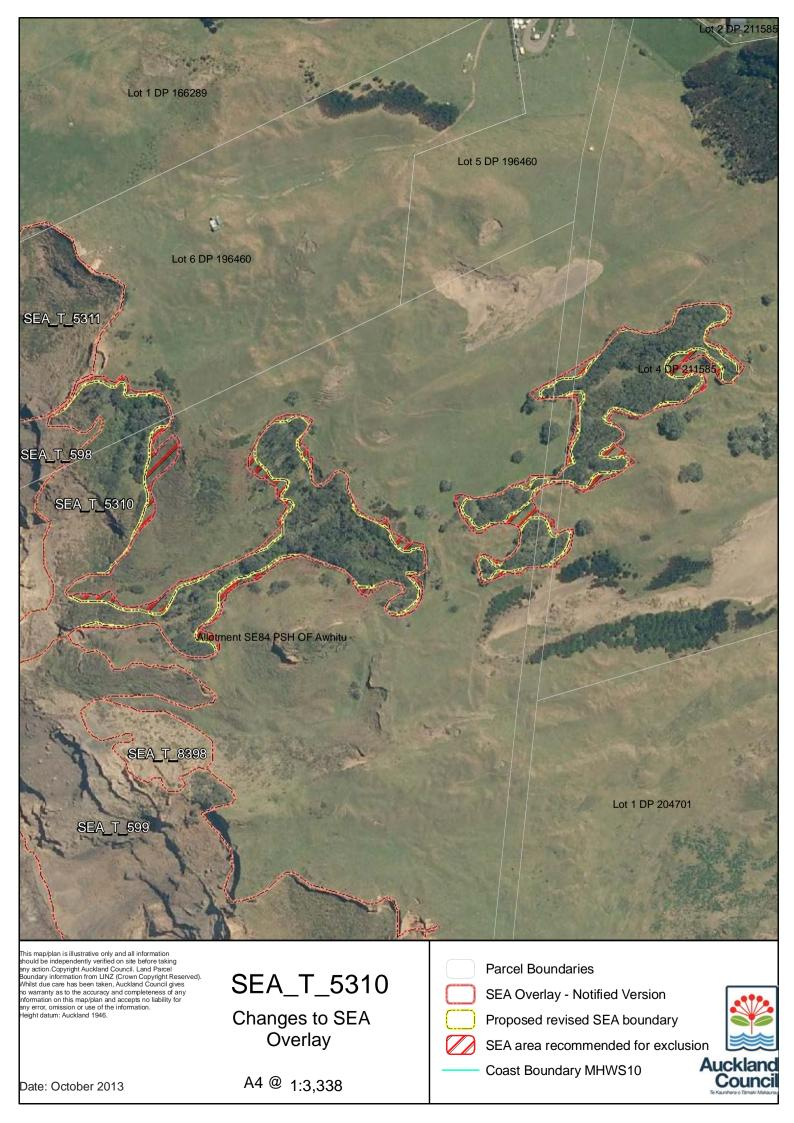
Coast Boundary MHWS10



Date: October 2013

A4 @ 1:1,070







This map/plan is illustrative only and all information should be independently verified on site before taking any action. Copyright Auckland Council. Land Parcel Boundary information from LINZ (Crown Copyright Reserved). Whilst due care has been taken, Auckland Council gives no warranty as to the accuracy and completeness of any information on this map/plan and accepts no liability for any error, omission or use of the information. Height datum: Auckland 1946.

SEA\_T\_5316 Changes to SEA Overlay



Parcel Boundaries

SEA Overlay - Notified Version Proposed revised SEA boundary

SEA area recommended for exclusion

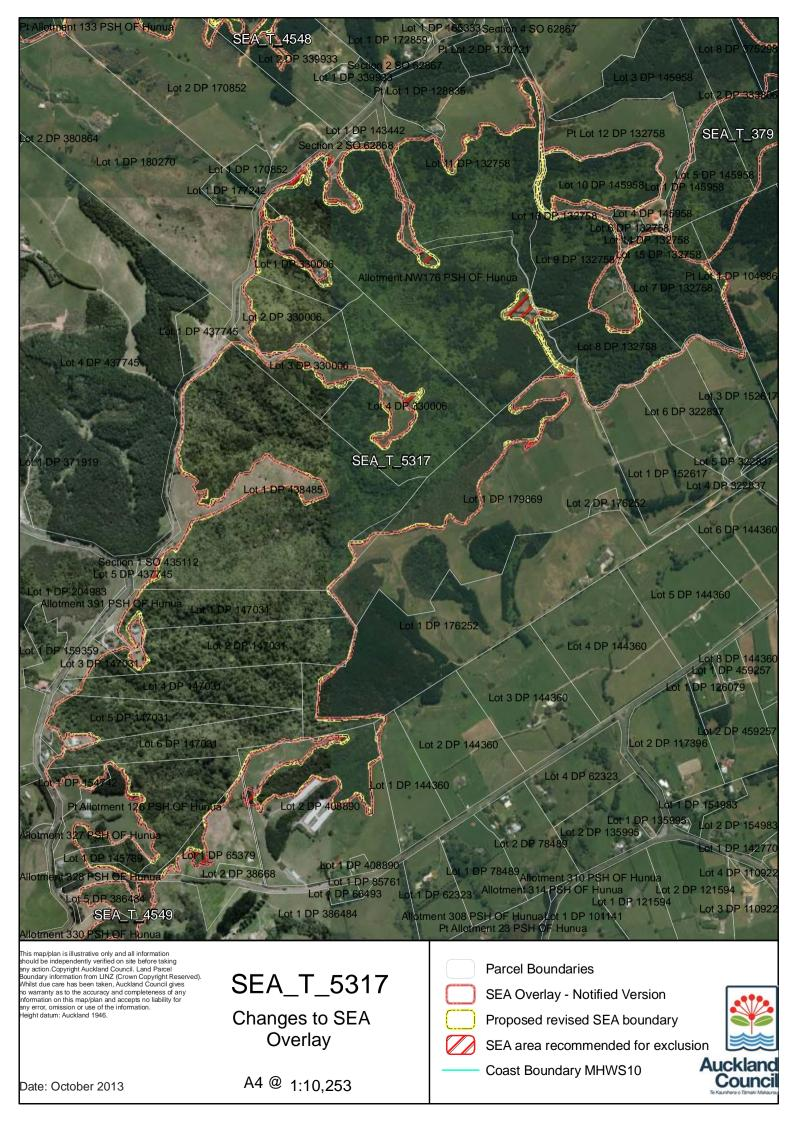
SEA area recommended for exclusio

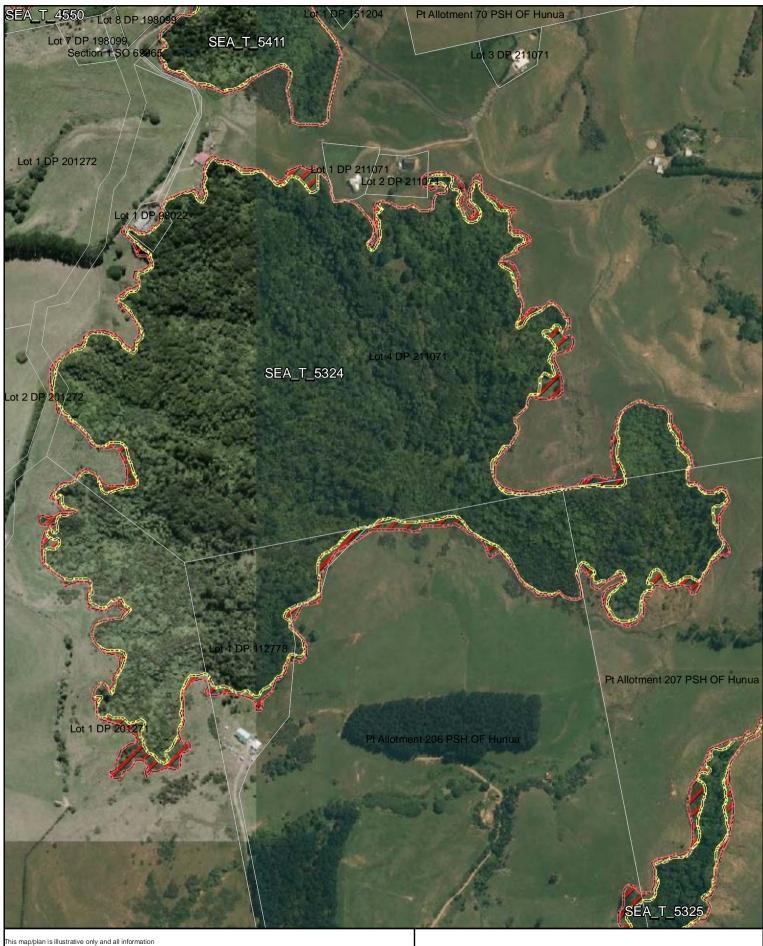
Coast Boundary MHWS10



Date: October 2013

A4 @ 1:910





This map/plan is illustrative only and all information should be independently verified on site before taking any action. Copyright Auckland Council. Land Parcel Boundary information from LINZ (Crown Copyright Reserved). Whilst due care has been taken, Auckland Council gives no warranty as to the accuracy and completeness of any information on this map/plan and accepts no liability for any error, omission or use of the information. Height datum: Auckland 1946.

SEA\_T\_5324 Changes to SEA Overlay



Parcel Boundaries

SEA Overlay - Notified Version Proposed revised SEA boundary

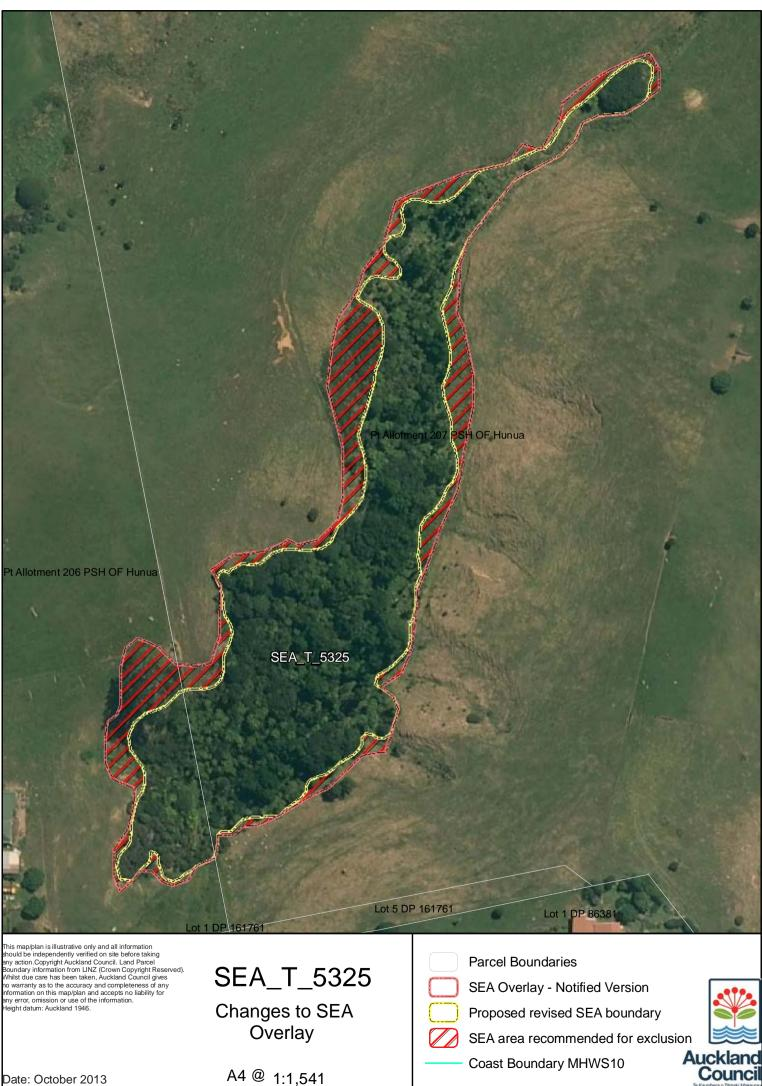
SEA area recommended for exclusion

Coast Boundary MHWS10



Date: October 2013

A4 @ 1:4,975



44	@	1:1	,54
74	w.	1:1	,54



A4 @ 1:1,513



Allotment 440 PSH OF Waikomiti Lot 1 DP 29585 Allotment 440 PSH OF Waikomiti

Pt Allotment 328 PSH OF Waikomiti

## Pt Lot 1 DP 27118 Lot 1 DP 27118 Lot 1 DP 183147 Lot 2 DP 27118Lot 2 DP 18

Lot 1 DP 138388

Lot 1 DP 4442 Lot 3 DP 18314

Lot 2 DP 4442 Lot 1 DP 177704 2 DP 177704

Lot 2 DP 35740 Lot 1 DP 186340 Lot 2 DP 186340

Lot 1 DP 5141 Lot 3 DP 14916

Lot 1 DP 192195 \_ot 2 DP 51414

Lot 7 DP 14916Lot 2 DP 1921 ot 2 DP 10301/ ot 6 DP 14916

DP 103012 Lot 5 DP 14916

1 DP 324958

DP 20399 DP 324958 Lot 2 DP 20399 Lot 3 DP 20399 Lot 3 DP 20 Lot 4 DP 20399 Lot 5 DP 20399 6 DP 20399 DP 2039

Lot 12 DP 20399 11 DP 20399

ot 8 DP 20399

Allotment 610 PSH OF Waikomiti 9 DP 20399 0 DP

t Allotment 324 PSH OF Waikor

OF Waikomiti lotment 324 PS

ot 1 DP 28779

Pt Tidal Lands of Manukau Harbour Survey Office Plan 67474

Pt Allotment 361 PSH OF Waikomiti

SEA\_T\_5335

t Lot 2 DP 28779

**P 148263** 

t 1 DP 95921

Allotment 276 Whau South TNSP

This map/plan is illustrative only and all information should be independently verified on site before taking any action.Copyright Auckland Council. Land Parcel Boundary information from LIN2 (Crown Copyright Reserved). Whilst due care has been taken, Auckland Council gives no warranty as to the accuracy and completeness of any information on this map/plan and accepts no liability for any error, omission or use of the information. Height datum: Auckland 1946.

SEA\_T\_5335 Changes to SEA Overlay

**Parcel Boundaries** 

SEA Overlay - Notified Version

Proposed revised SEA boundary

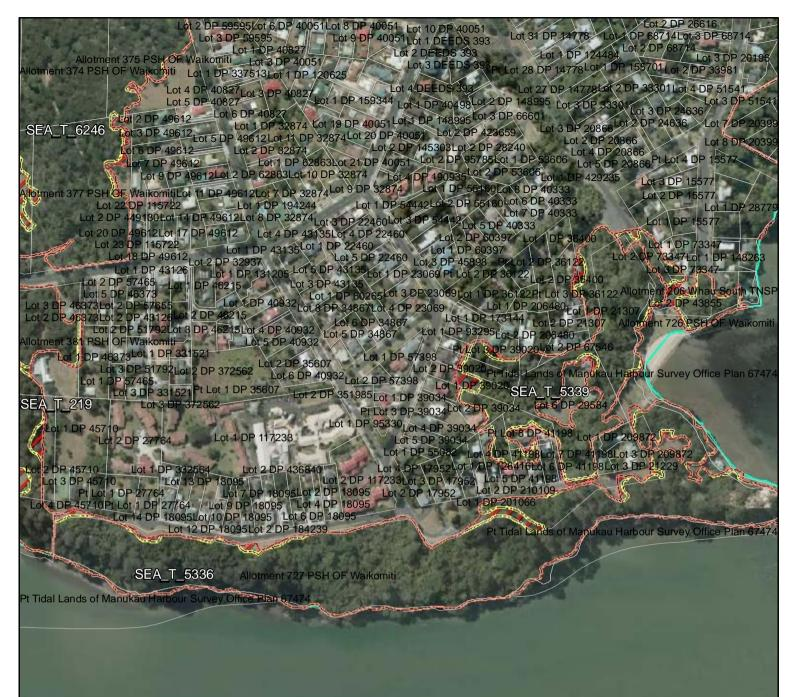
SEA area recommended for exclusion

Coast Boundary MHWS10



Date: October 2013

A4 @ 1:2,233



Pt Tidal Lands of Manukau Harbour Survey Office Plan 67474

This map/plan is illustrative only and all information should be independently verified on site before taking any action.Copyright Auckland Council. Land Parcel Soundary information from UN2 (Grown Copyright Reserved). Whilst due care has been taken, Auckland Council gives to warranty as to the accuracy and completeness of any nformation on this map/plan and accepts no liability for any error, omission or use of the information. Height datum: Auckland 1946.

SEA\_T\_5336 Changes to SEA

Overlay

**Parcel Boundaries** 

SEA Overlay - Notified Version

Proposed revised SEA boundary

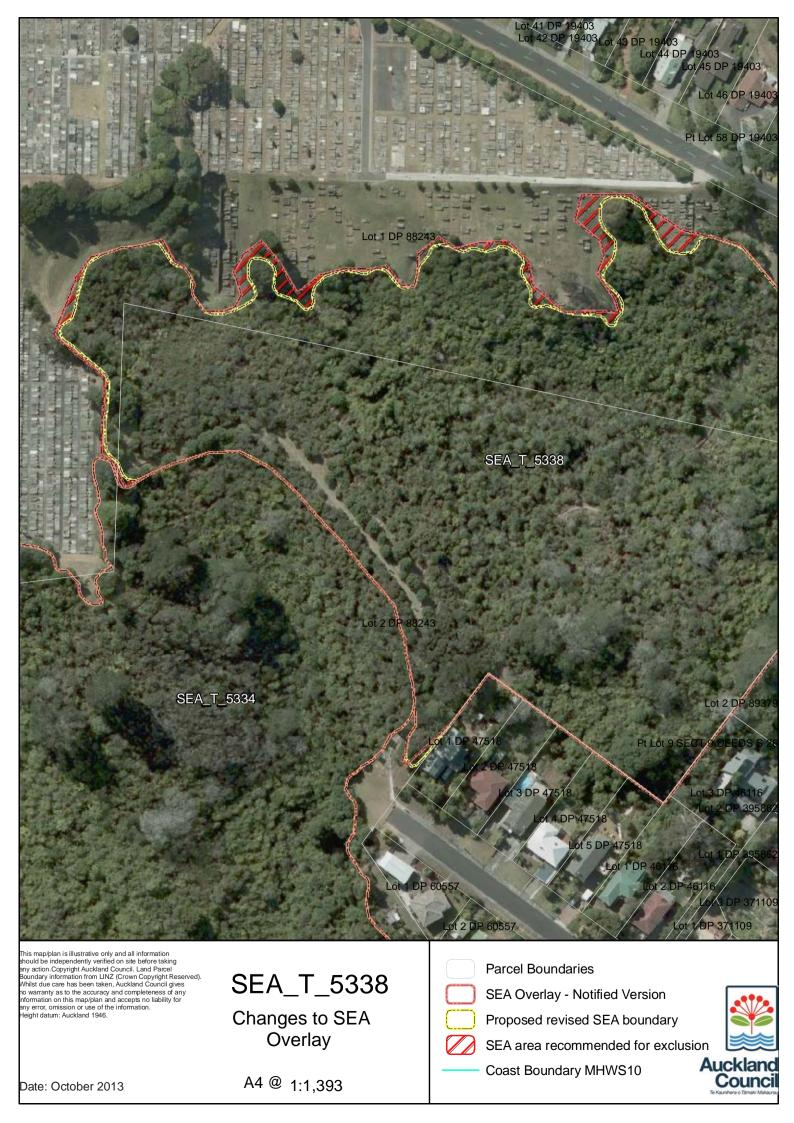
SEA area recommended for exclusion

Coast Boundary MHWS10



Date: October 2013

A4 @ 1:4,532



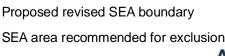


A4 @ 1:1,374


Changes to SEA

Overlay

Coast Boundary MHWS10









A4 @ 1:4,226



This map/plan is illustrative only and all information
should be independently verified on site before taking
any action.Copyright Auckland Council. Land Parcel
Boundary information from LINZ (Crown Copyright Reserved).
Whilst due care has been taken, Auckland Council gives
no warranty as to the accuracy and completeness of any
nformation on this map/plan and accepts no liability for
any error, omission or use of the information.
Height datum: Auckland 1946.

SEA\_T\_5349 Changes to SEA Overlay

Parcel Boundaries SEA Overlay - Notified Version

Proposed revised SEA boundary

SEA area recommended for exclusion

Coast Boundary MHWS10



Date: October 2013

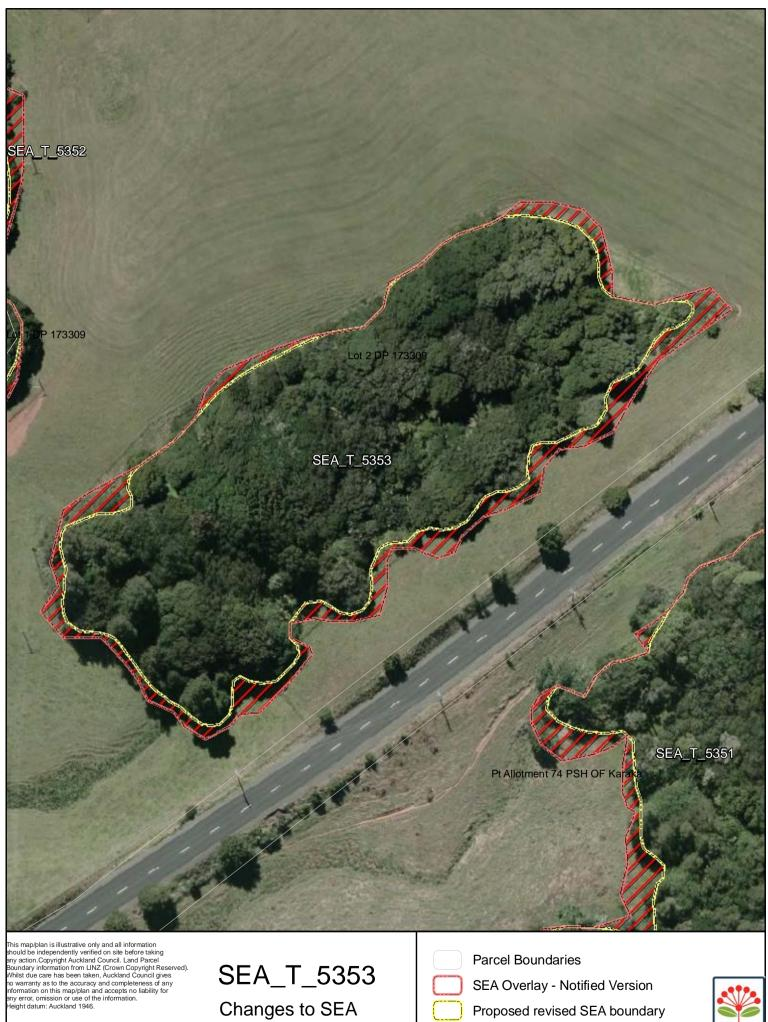
A4 @ 1:3,513



Date:	October	2013
-------	---------	------

A4 @ 1:2,755

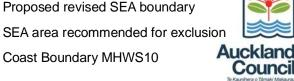




A4 @ 1:1,035

Overlay

Coast Boundary MHWS10





This map/plan is illustrative only and all information should be independently verified on site before taking any action. Copyright Auckland Council. Land Parcel Boundary information from LINZ (Crown Copyright Reserved). Whilst due care has been taken, Auckland Council gives no warranty as to the accuracy and completeness of any information on this map/plan and accepts no liability for any error, omission or use of the information. Height datum: Auckland 1946.

SEA\_T\_5357g Changes to SEA Overlay



Parcel Boundaries

SEA Overlay - Notified Version Proposed revised SEA boundary

SEA area recommended for exclusion

Coast Boundary MHWS10



Date: October 2013

A4 @ 1:2,892



This map/plan is illustrative only and all information should be independently verified on site before taking any action. Copyright Auckland Council. Land Parcel Boundary information from LINZ (Crown Copyright Reserved). Whilst due care has been taken, Auckland Council gives no warranty as to the accuracy and completeness of any information on this map/plan and accepts no liability for any error, omission or use of the information. Height datum: Auckland 1946.

SEA\_T\_5380 Changes to SEA Overlay



SEA Overlay - Notified Version

Proposed revised SEA boundary

SEA area recommended for exclusion

Coast Boundary MHWS10



Date: October 2013

A4 @ 1:1,920





<sup></sup> SEA_T_5404	
Changes to SEA Overlay	
- · · · · · · · · · · · · · · · · · · ·	4



SEA Overlay - Notified Version

Proposed revised SEA boundary

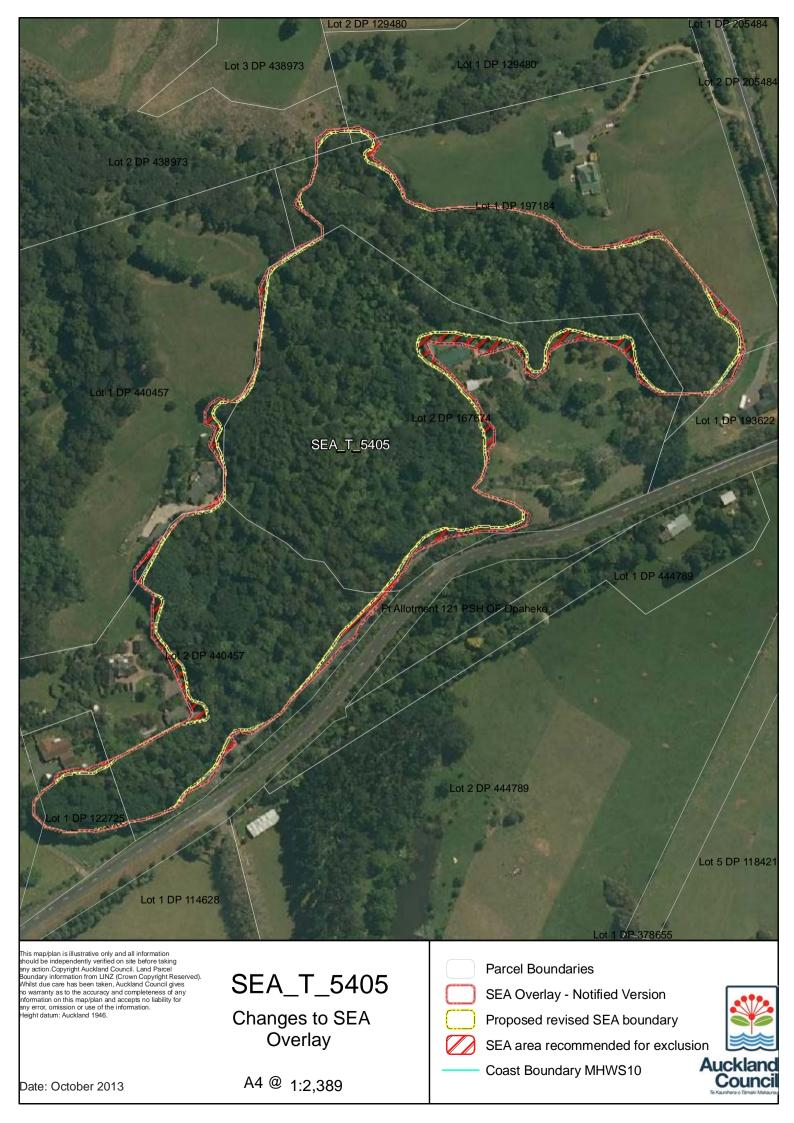
SEA area recommended for exclusion

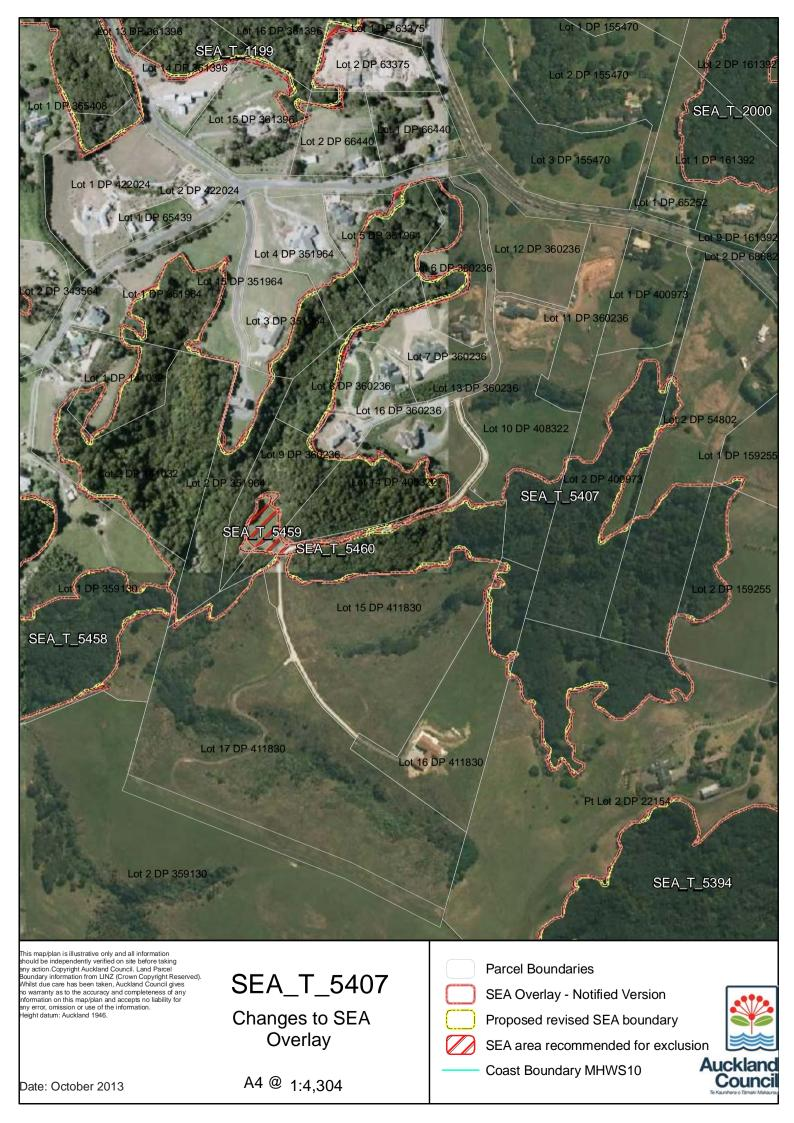
Coast Boundary MHWS10



Date: October 2013

A4 @ 1:445







This map/plan is illustrative only and all information should be independently verified on site before taking any action. Copyright Auckland Council. Land Parcel Boundary information from LINZ (Crown Copyright Reserved). Whilst due care has been taken, Auckland Council gives no warranty as to the accuracy and completeness of any information on this map/plan and accepts no liability for any error, omission or use of the information. Height datum: Auckland 1946.

SEA\_T\_5408 Changes to SEA

Changes to SEA Overlay Parcel Boundaries

SEA Overlay - Notified Version

Proposed revised SEA boundary

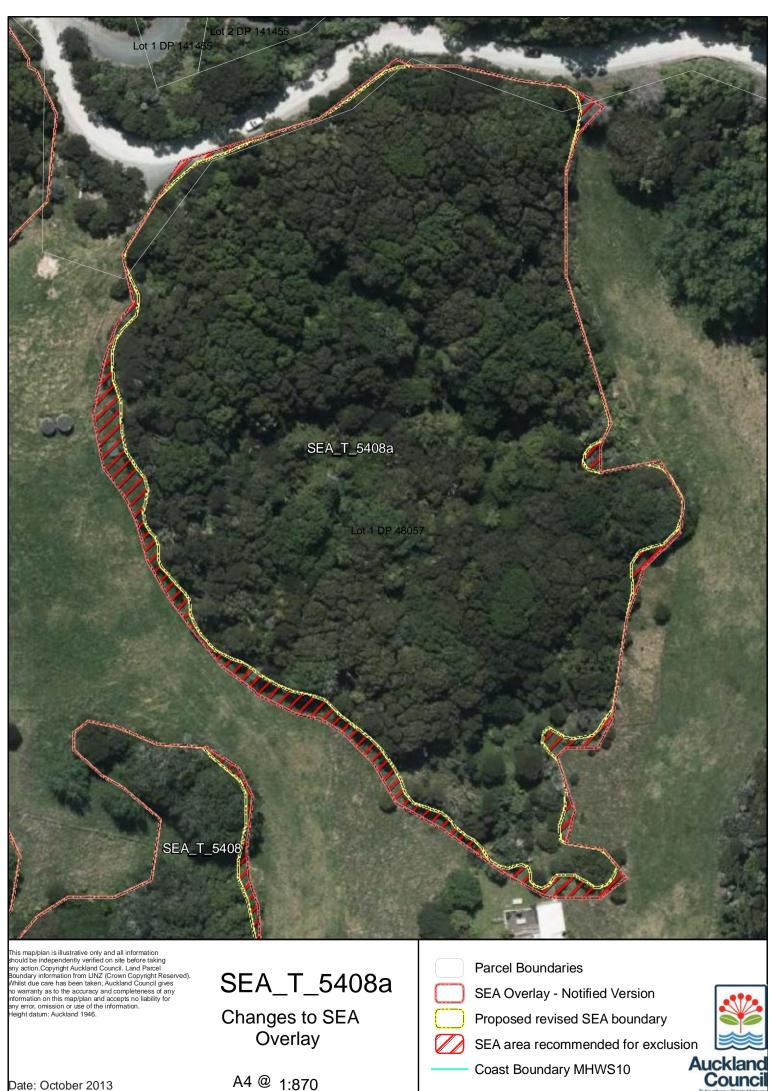
SEA area recommended for exclusion

Coast Boundary MHWS10



Date: October 2013

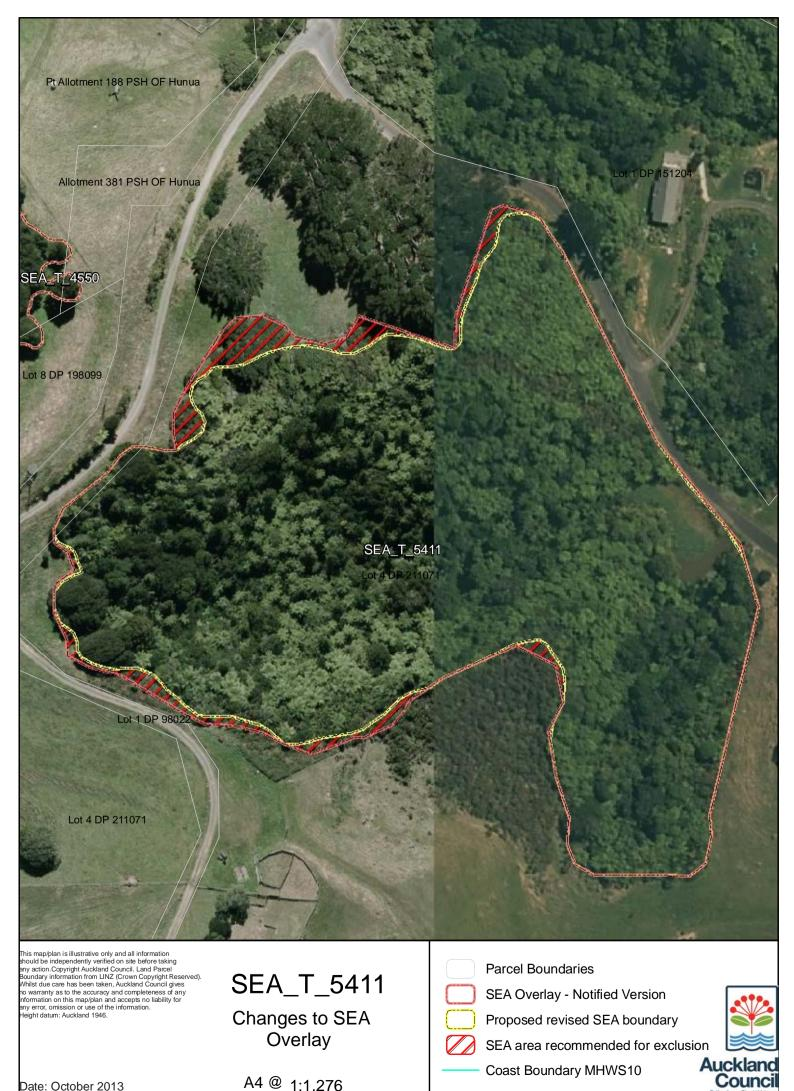
A4 @ 1:833



Date:	October	201	3

A4 @ 1:870





Date: October 2013

A4 @ 1:1,276



Changes	to	SEA
Over	lay	



Proposed revised SEA boundary

SEA area recommended for exclusion

Coast Boundary MHWS10



Date: October 2013

A4 @ 1:1,656







Changes to SEA Overlay

Proposed revised SEA boundary

SEA area recommended for exclusion

Coast Boundary MHWS10



Date: October 2013

A4 @ 1:1,229



