



This map/plan is illustrative only and all information should be independently verified on site before taking any action. Copyright Auckland Council. Land Parcel Boundary information from LINZ (Crown Copyright Reserved). Whilst due care has been taken, Auckland Council gives no warranty as to the accuracy and completeness of any information on this map/plan and accepts no liability for any error, omission or use of the information. Height datum: Auckland 1946.

SEA_T_5729 Changes to SEA Overlay

SI

SEA Overlay - Notified Version

Proposed revised SEA boundary

SEA area recommended for exclusion

Coast Boundary MHWS10



Date: October 2013

A4 @ 1:212



This map/plan is illustrative only and all information
should be independently verified on site before taking
any action.Copyright Auckland Council. Land Parcel
Boundary information from LINZ (Crown Copyright Reserved).
Whilst due care has been taken, Auckland Council gives
no warranty as to the accuracy and completeness of any
nformation on this map/plan and accepts no liability for
any error, omission or use of the information.
Height datum: Auckland 1946.

SEA_T_5733 Changes to SEA Overlay

	Parcel Boundaries
	SEA Overlay - Notified Version
\square	Proposed revised SEA bounda
	SEA area recommended for ex

Parcel Boundaries

Proposed revised SEA boundary

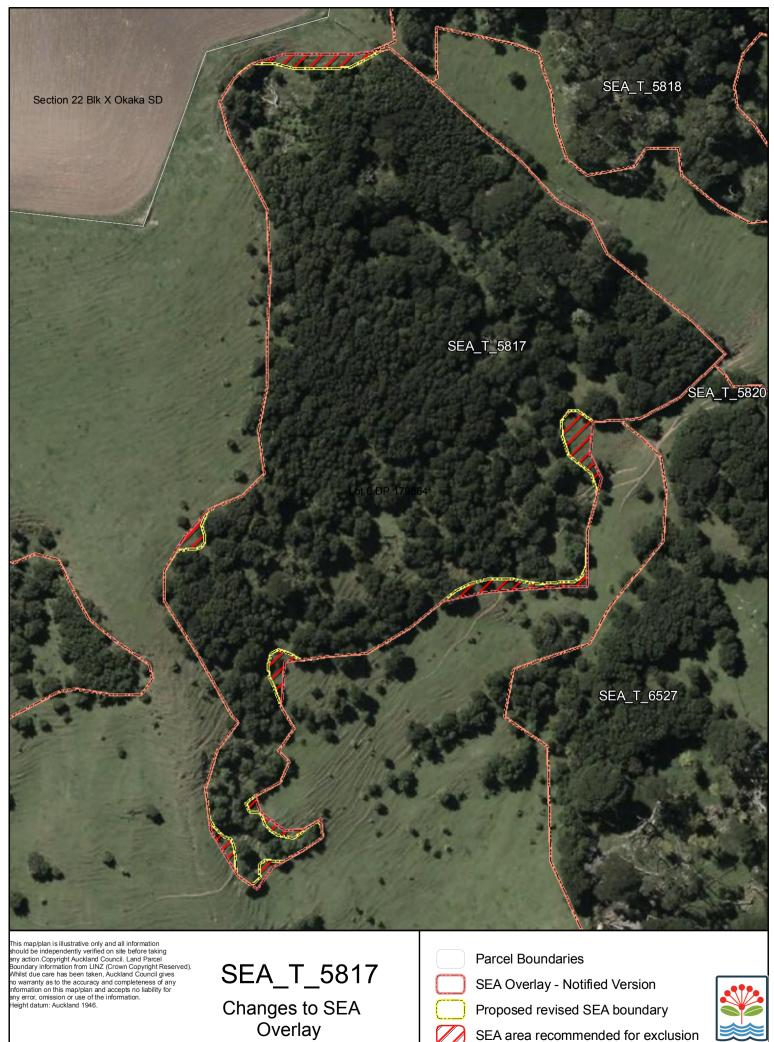
EA area recommended for exclusion

Coast Boundary MHWS10



Date: October 2013

A4 @ 1:865



Date: October 2013

A4 @ 1:853

Coast Boundary MHWS10





This map/plan is illustrative only and all information should be independently verified on site before taking any action. Copyright Auckland Council. Land Parcel Boundary information from UN2 (Crown Copyright Reserved). Whilst due care has been taken, Auckland Council gives no warranty as to the accuracy and completeness of any information on this map/plan and accepts no liability for any error, omission or use of the information. Height datum: Auckland 1946.

SEA_T_5821 Changes to SEA Overlay

	Parcel Boundaries
	SEA Overlay - Notified Version
\bigcirc	Proposed revised SEA bounda
	SEA area recommended for ex

Parcel Boundaries

Proposed revised SEA boundary


EA area recommended for exclusion

Coast Boundary MHWS10



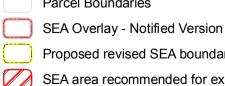
Date: October 2013

A4 @ 1:638



This map/plan is illustrative only and all information should be independently verified on site before taking any action. Copyright Auckland Council. Land Parcel Boundary information from UN2 (Crown Copyright Reserved). Whilst due care has been taken, Auckland Council gives no warranty as to the accuracy and completeness of any information on this map/plan and accepts no liability for any error, omission or use of the information. Height datum: Auckland 1946.

SEA_T_5831 Changes to SEA Overlay



Parcel Boundaries

Proposed revised SEA boundary

SEA area recommended for exclusion

Coast Boundary MHWS10



Date: October 2013

A4 @ 1:1,082