

Date: October 2013

SEA\_T\_197

Changes to SEA Overlay

A4 @ 1:890

Parcel Boundaries

SEA Overlay - Notified Version

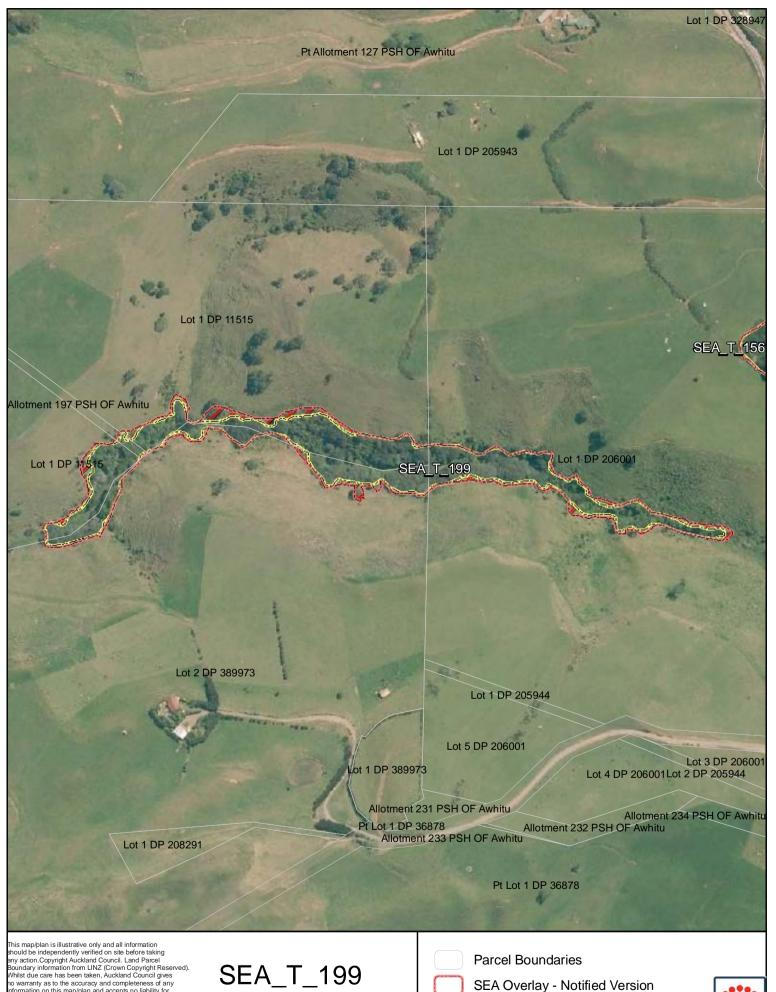
Proposed revised SEA boundary

, ..., ..., ..., ..., ..., ..., ...,

SEA area recommended for exclusion

Coast Boundary MHWS10

Auckl
Cou



Date: October 2013

Changes to SEA Overlay

A4 @ 1:4,317

Proposed revised SEA boundary

SEA area recommended for exclusion





Date: October 2013

SEA\_T\_201

Changes to SEA Overlay

A4 @ 1:3,910

Parcel Boundaries

SEA Overlay - Notified Version

Proposed revised SEA boundary

SEA area recommended for exclusion





Date: October 2013

SEA\_T\_202

Changes to SEA Overlay

A4 @ 1:639

Parcel Boundaries

SEA Overlay - Notified Version

Proposed revised SEA boundary

SEA area recommended for exclusion





Changes to SEA Overlay

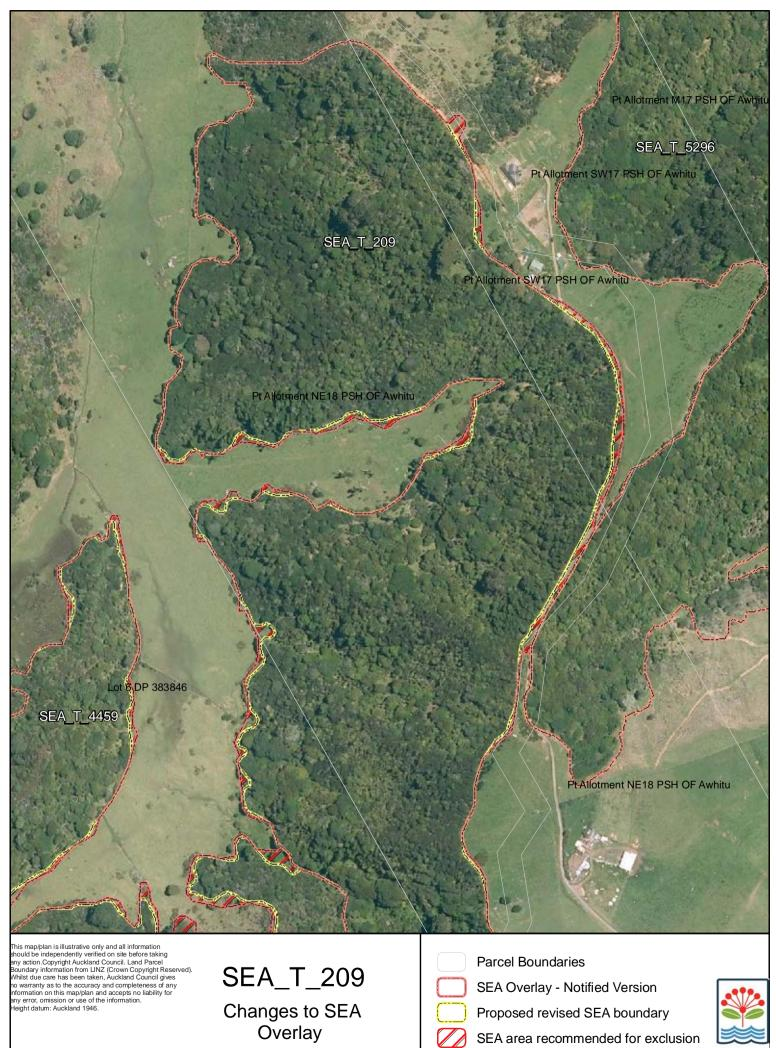
A4 @ 1:8,409

Date: October 2013

Proposed revised SEA boundary

SEA area recommended for exclusion





A4 @ 1:3,717

Date: October 2013





Date: October 2013

SEA\_T\_210

Changes to SEA Overlay

A4 @ 1:1,497

SEA Overlay - Notified Version

Proposed revised SEA boundary

SEA area recommended for exclusion





Date: October 2013

SEA\_T\_213

Changes to SEA Overlay

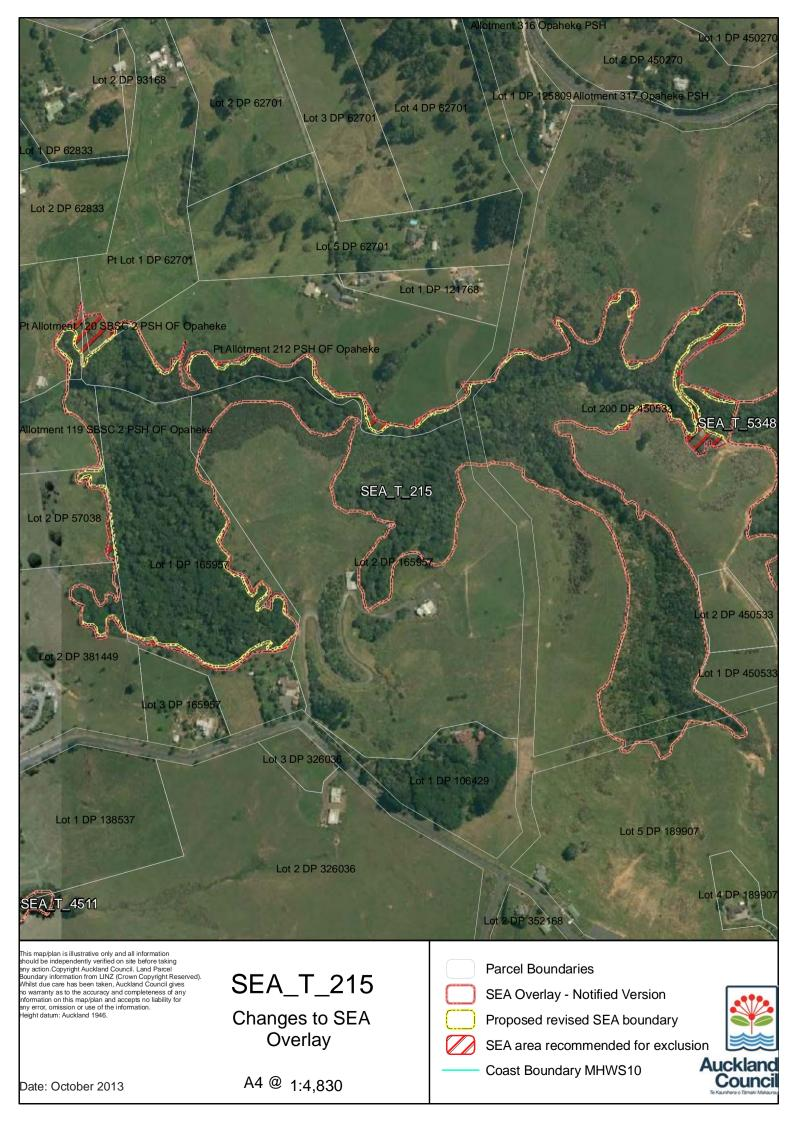
A4 @ 1:3,264

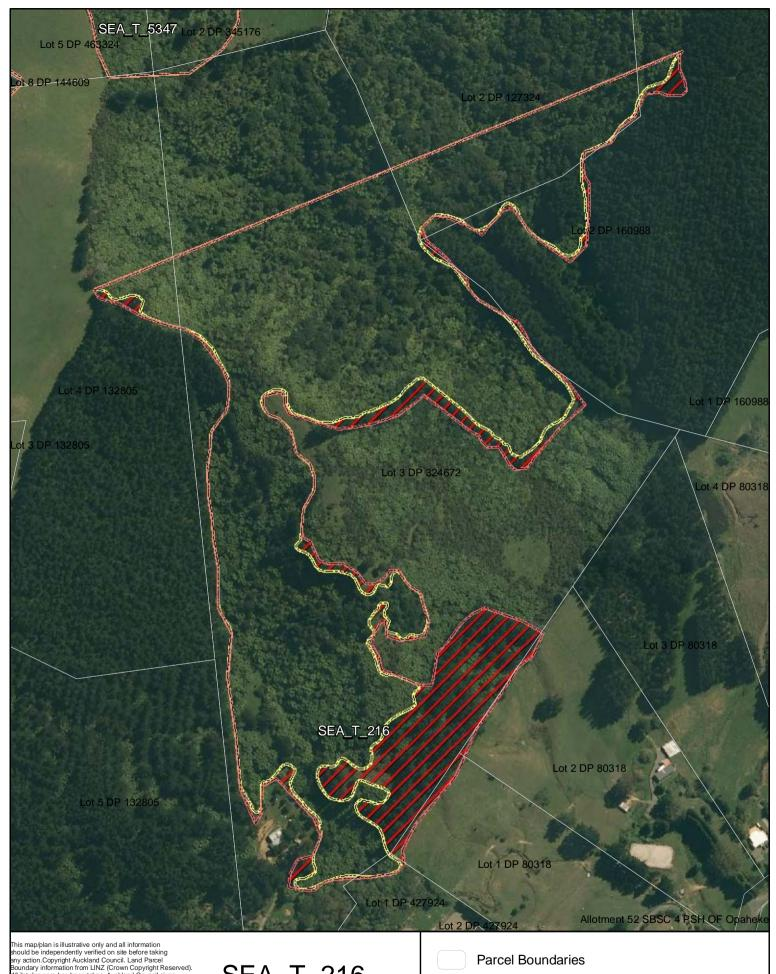
SEA Overlay - Notified Version

Proposed revised SEA boundary

SEA area recommended for exclusion







Date: October 2013

SEA\_T\_216

Changes to SEA Overlay

A4 @ 1:3,706

SEA Overlay - Notified Version

Proposed revised SEA boundary

SEA area recommended for exclusion





Date: October 2013

SEA\_T\_219

Changes to SEA Overlay

A4 @ 1:1,718

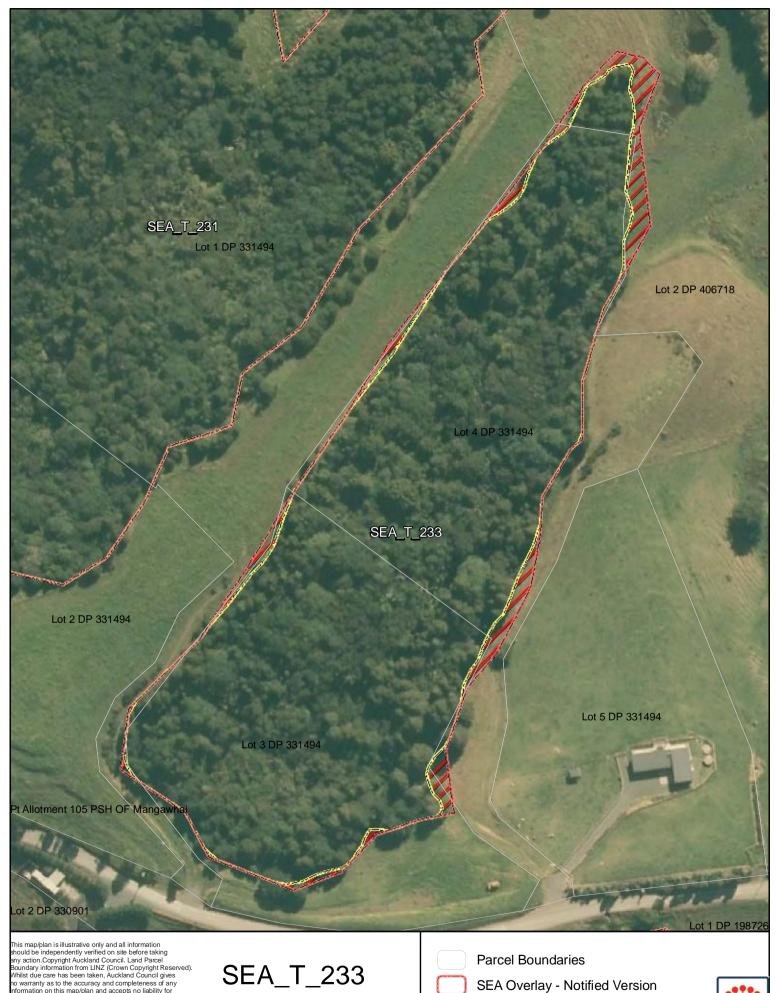
**Parcel Boundaries** 

SEA Overlay - Notified Version

Proposed revised SEA boundary

SEA area recommended for exclusion





Date: October 2013

Changes to SEA Overlay

A4 @ 1:1,496

Proposed revised SEA boundary

SEA area recommended for exclusion





Date: October 2013

SEA\_T\_248

Changes to SEA Overlay

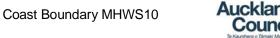
A4 @ 1:2,044

SEA Overlay - Notified Version

Proposed revised SEA boundary

, Troposou rovisou oznisounum

SEA area recommended for exclusion





Date: October 2013

SEA\_T\_249

Changes to SEA Overlay

A4 @ 1:626

Parcel Boundaries

SEA Overlay - Notified Version

Proposed revised SEA boundary

SEA area recommended for exclusion





Date: October 2013

SEA\_T\_266

Changes to SEA Overlay

A4 @ 1:4,496

Parcel Boundaries

SEA Overlay - Notified Version

Proposed revised SEA boundary

SEA area recommended for exclusion





Date: October 2013

SEA\_T\_267

Changes to SEA Overlay

A4 @ 1:898

Parcel Boundaries

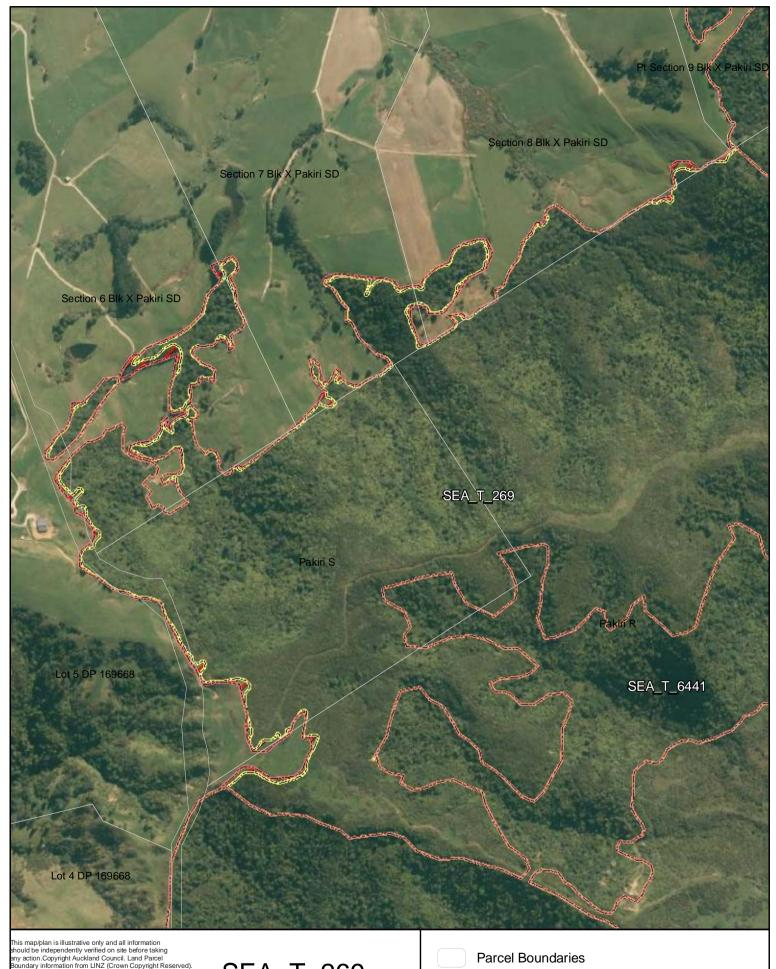
SEA Overlay - Notified Version

Proposed revised SEA boundary

, ..., ..., ..., ..., ..., ..., ...,

SEA area recommended for exclusion





Date: October 2013

SEA\_T\_269

Changes to SEA Overlay

A4 @ 1:7,467

SEA Overlay - Notified Version

Proposed revised SEA boundary

SEA area recommended for exclusion





Date: October 2013

SEA\_T\_276

Changes to SEA Overlay


A4 @ 1:1,171

SEA Overlay - Notified Version

Proposed revised SEA boundary

SEA area recommended for exclusion Coast Boundary MHWS10





Date: October 2013

SEA\_T\_280

Changes to SEA Overlay

A4 @ 1:1,681

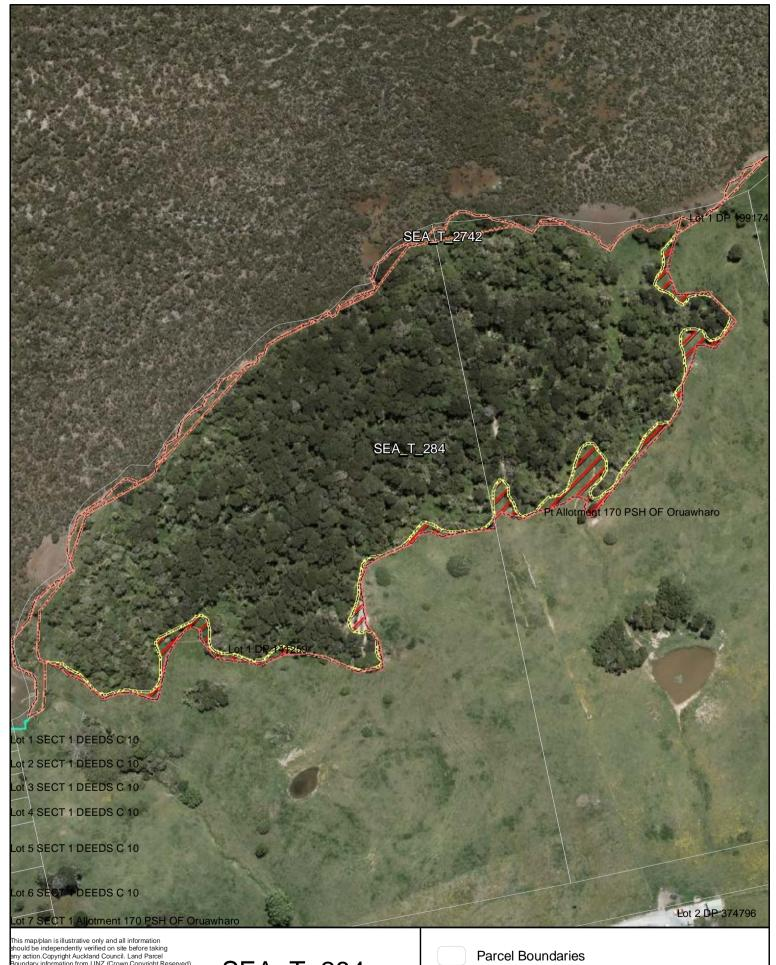
Parcel Boundaries

SEA Overlay - Notified Version

Proposed revised SEA boundary

SEA area recommended for exclusion





Date: October 2013

SEA\_T\_284

Changes to SEA Overlay

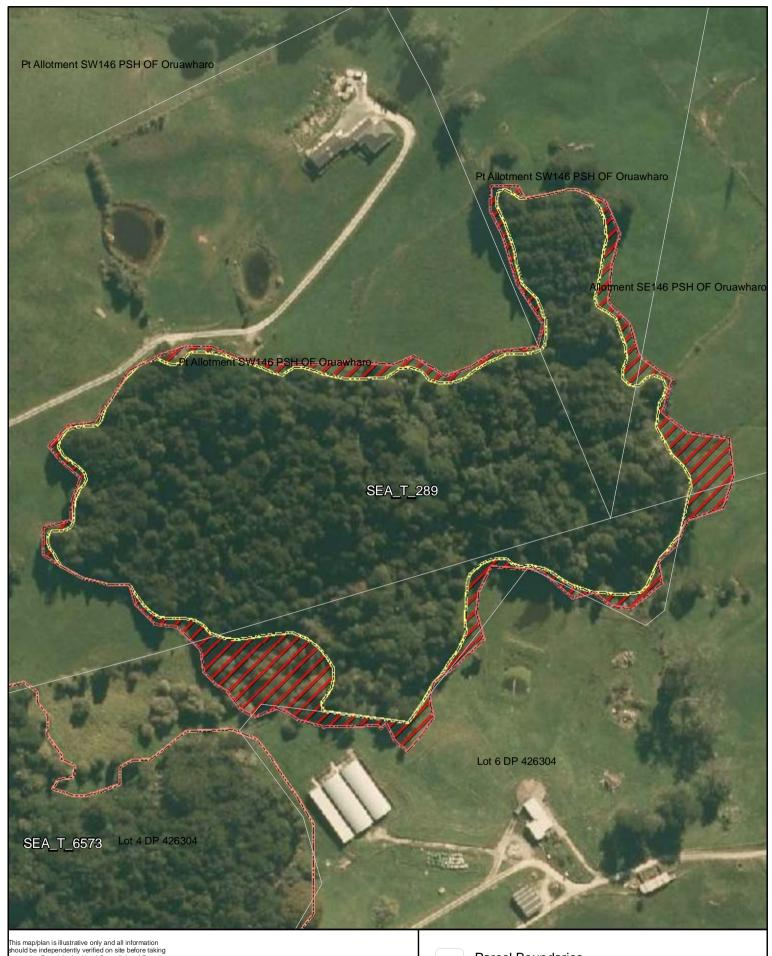
A4 @ 1:1,660

SEA Overlay - Notified Version

Proposed revised SEA boundary

SEA area recommended for exclusion





Date: October 2013

SEA\_T\_289

Changes to SEA Overlay

A4 @ 1:1,900

Parcel Boundaries

SEA Overlay - Notified Version

Proposed revised SEA boundary

SEA area recommended for exclusion





Date: October 2013

Changes to SEA Overlay

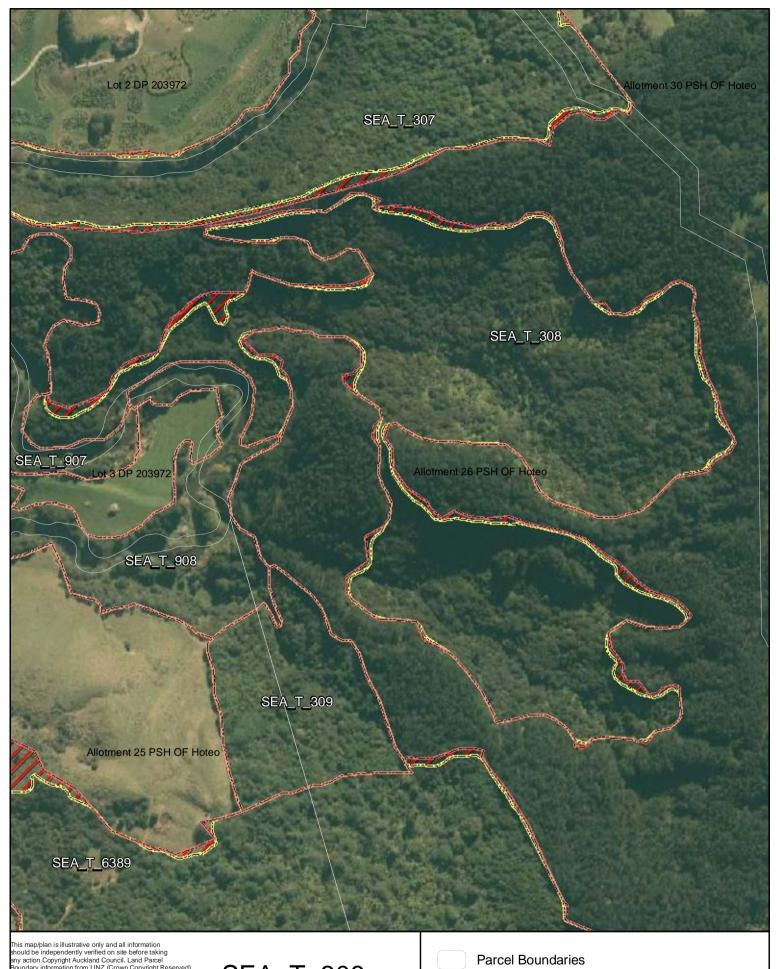
A4 @ 1:5,910

SEA Overlay - Notified Version

Proposed revised SEA boundary

SEA area recommended for exclusion





Date: October 2013

SEA\_T\_308

Changes to SEA Overlay

A4 @ 1:4,047

SEA Overlay - Notified Version

Proposed revised SEA boundary

SEA area recommended for exclusion





Date: October 2013

SEA\_T\_310

Changes to SEA Overlay

A4 @ 1:1,738

SEA Overlay - Notified Version

Proposed revised SEA boundary

SEA area recommended for exclusion





Date: October 2013

SEA\_T\_325

Changes to SEA Overlay

A4 @ 1:4,575

SEA Overlay - Notified Version

Proposed revised SEA boundary

SEA area recommended for exclusion





Date: October 2013

SEA\_T\_326

Changes to SEA Overlay

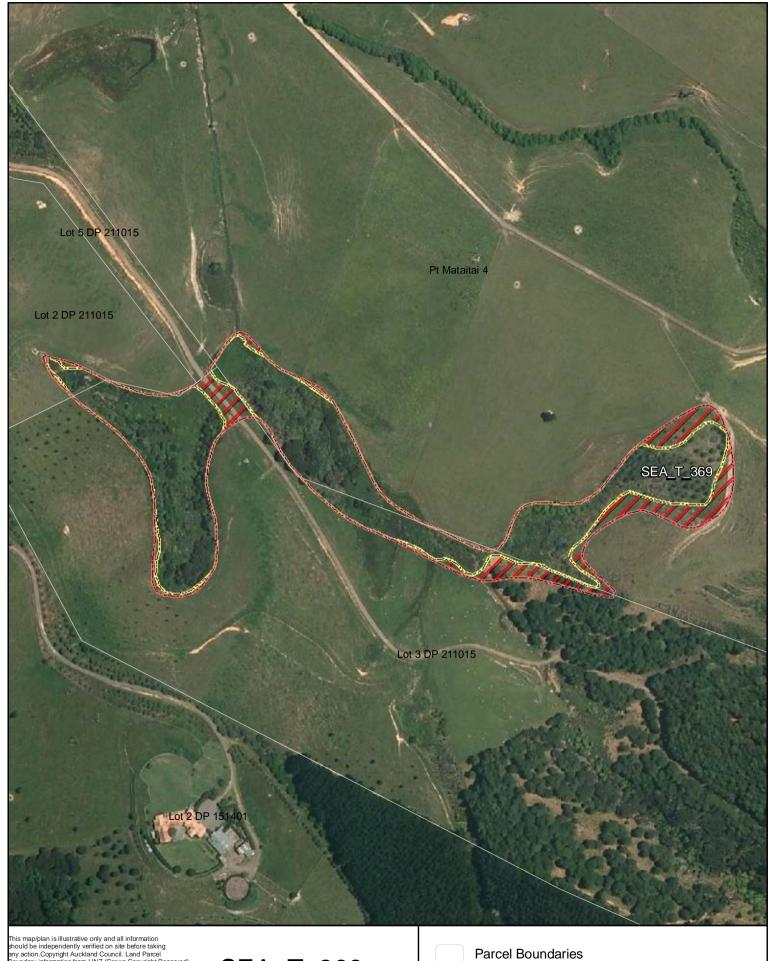
A4 @ 1:2,590

SEA Overlay - Notified Version

Proposed revised SEA boundary

SEA area recommended for exclusion





Date: October 2013

SEA\_T\_369

Changes to SEA Overlay

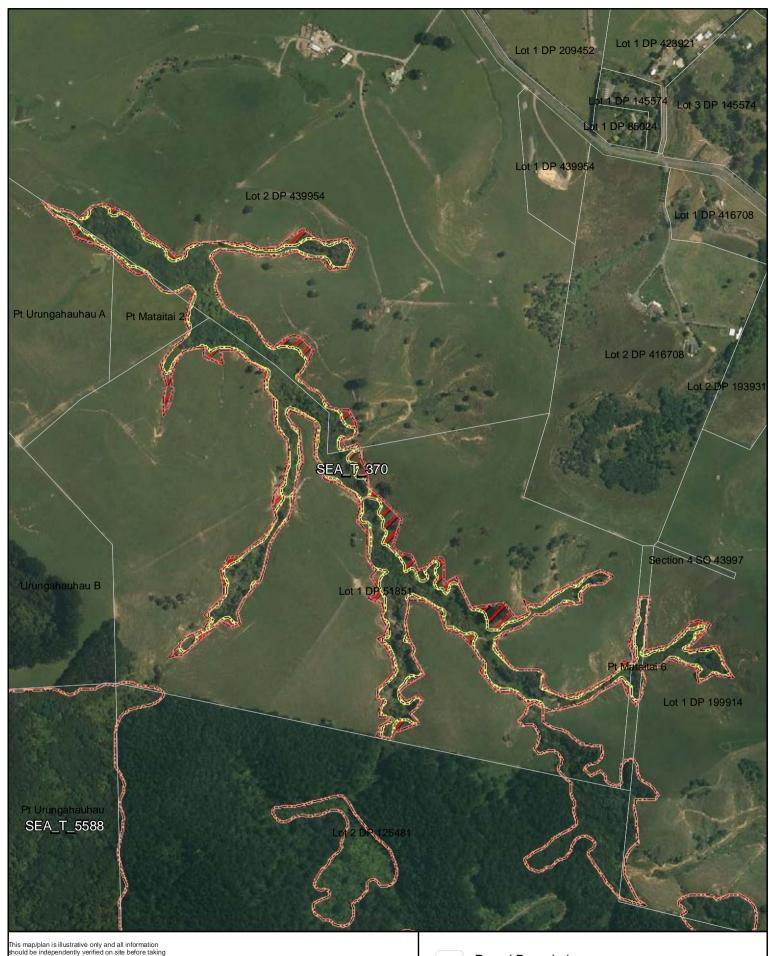
A4 @ 1:3,059

SEA Overlay - Notified Version

Proposed revised SEA boundary

SEA area recommended for exclusion





Date: October 2013

SEA\_T\_370

Changes to SEA Overlay

A4 @ 1:6,338

Parcel Boundaries

SEA Overlay - Notified Version

Proposed revised SEA boundary

SEA area recommended for exclusion





Date: October 2013

SEA\_T\_371

Changes to SEA Overlay

A4 @ 1:3,447

Parcel Boundaries

SEA Overlay - Notified Version

Proposed revised SEA boundary

SEA area recommended for exclusion





Date: October 2013

SEA\_T\_372

Changes to SEA Overlay

A4 @ 1:2,697

Parcel Boundaries

SEA Overlay - Notified Version

Proposed revised SEA boundary

SEA area recommended for exclusion





Date: October 2013

SEA\_T\_377

Changes to SEA Overlay

A4 @ 1:1,395

Parcel Boundaries

SEA Overlay - Notified Version

Proposed revised SEA boundary

SEA area recommended for exclusion





Date: October 2013

SEA\_T\_389

Changes to SEA Overlay

A4 @ 1:2,587

Parcel Boundaries

SEA Overlay - Notified Version

Proposed revised SEA boundary

SEA area recommended for exclusion





Date: October 2013

SEA\_T\_391

Changes to SEA Overlay

A4 @ 1:4,728

SEA Overlay - Notified Version

Proposed revised SEA boundary

SEA area recommended for exclusion





Date: October 2013

SEA\_T\_403

Changes to SEA Overlay

A4 @ 1:169

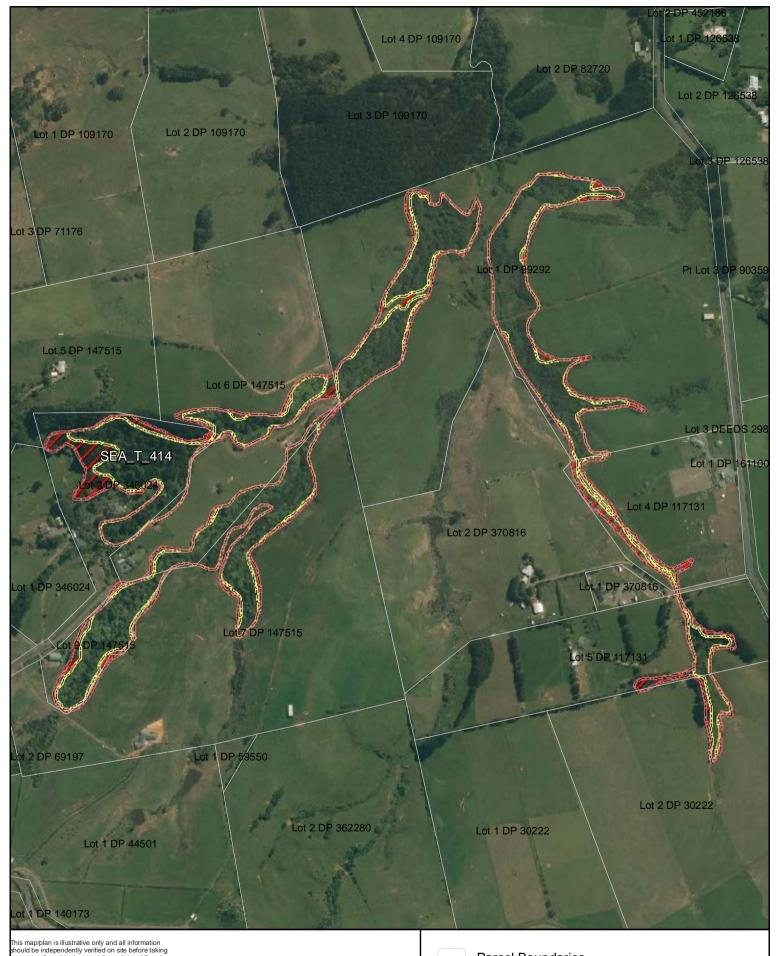
Parcel Boundaries

SEA Overlay - Notified Version

Proposed revised SEA boundary SEA area recommended for exclusion







Date: October 2013

SEA\_T\_414

Changes to SEA Overlay

A4 @ 1:5,817

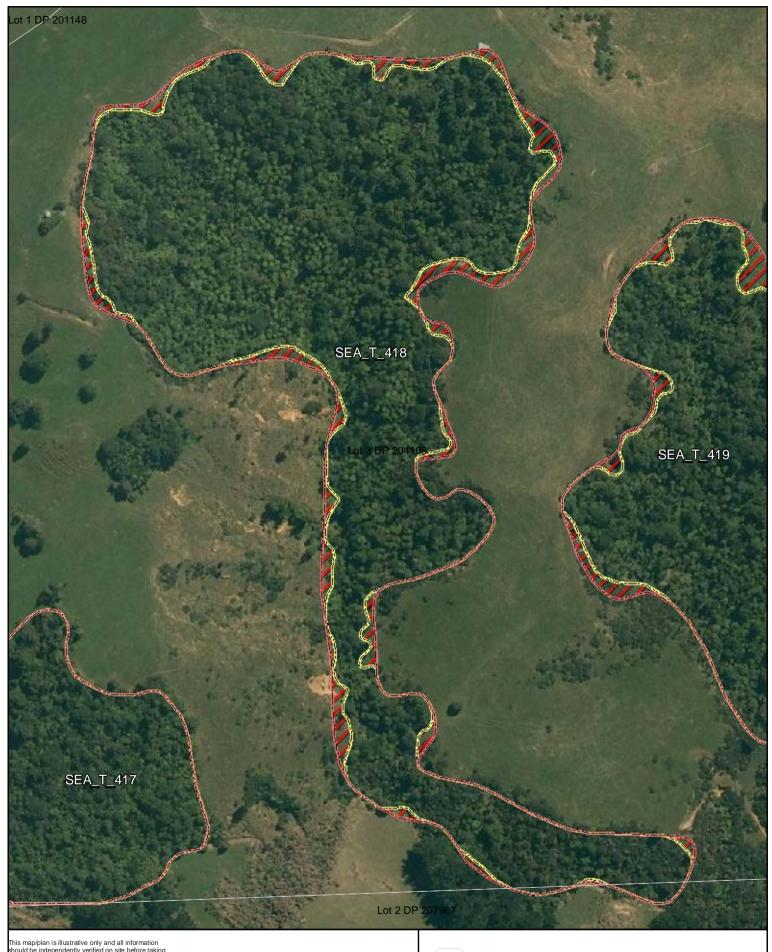
Parcel Boundaries

SEA Overlay - Notified Version

Proposed revised SEA boundary

SEA area recommended for exclusion





Date: October 2013

SEA\_T\_418

Changes to SEA Overlay

A4 @ 1:2,311

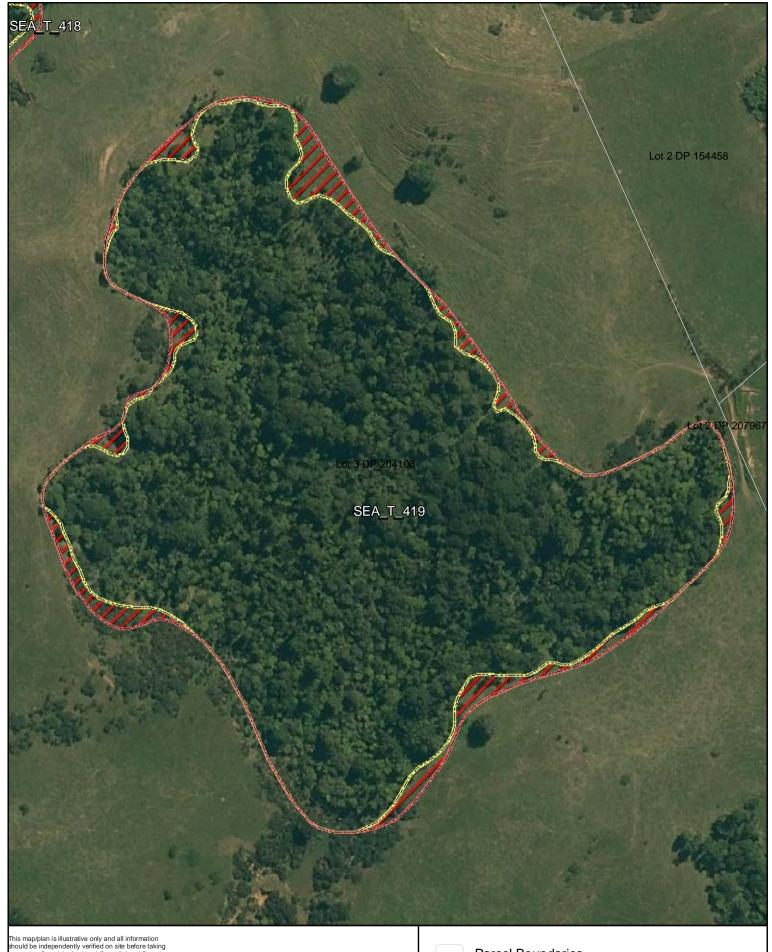
Parcel Boundaries

SEA Overlay - Notified Version

Proposed revised SEA boundary

SEA area recommended for exclusion





Date: October 2013

SEA\_T\_419

Changes to SEA Overlay

A4 @ 1:1,655

Parcel Boundaries

SEA Overlay - Notified Version

Proposed revised SEA boundary

SEA area recommended for exclusion





Date: October 2013

SEA\_T\_421

Changes to SEA Overlay

A4 @ 1:592

Parcel Boundaries

SEA Overlay - Notified Version

Proposed revised SEA boundary

SEA area recommended for exclusion





Overlay

A4 @ 1:10,868

Date: October 2013

SEA area recommended for exclusion





Date: October 2013

SEA\_T\_427

Changes to SEA Overlay

A4 @ 1:2,805

Parcel Boundaries

SEA Overlay - Notified Version

Proposed revised SEA boundary

SEA area recommended for exclusion



Date: October 2013

Changes to SEA Overlay

A4 @ 1:6,141

Proposed revised SEA boundary

SEA area recommended for exclusion





Date: October 2013

SEA\_T\_435 Changes to SEA

Overlay

A4 @ 1:636


Parcel Boundaries

SEA Overlay - Notified Version

Proposed revised SEA boundary

SEA area recommended for exclusion





Date: October 2013

SEA\_T\_437

Changes to SEA Overlay

A4 @ 1:3,180

SEA Overlay - Notified Version

Proposed revised SEA boundary

SEA area recommended for exclusion

Coast Boundary MHWS10



Counci



Date: October 2013

SEA\_T\_448

Changes to SEA Overlay

A4 @ 1:1,720

Parcel Boundaries

SEA Overlay - Notified Version

Proposed revised SEA boundary

SEA area recommended for exclusion





Date: October 2013

SEA\_T\_451

Changes to SEA Overlay

A4 @ 1:1,512

Parcel Boundaries

SEA Overlay - Notified Version

Proposed revised SEA boundary

SEA area recommended for exclusion





Date: October 2013

SEA\_T\_453

Changes to SEA Overlay

A4 @ 1:2,469

Parcel Boundaries

SEA Overlay - Notified Version

Proposed revised SEA boundary

SEA area recommended for exclusion





Date: October 2013

SEA\_T\_456

Changes to SEA Overlay

A4 @ 1:1,436

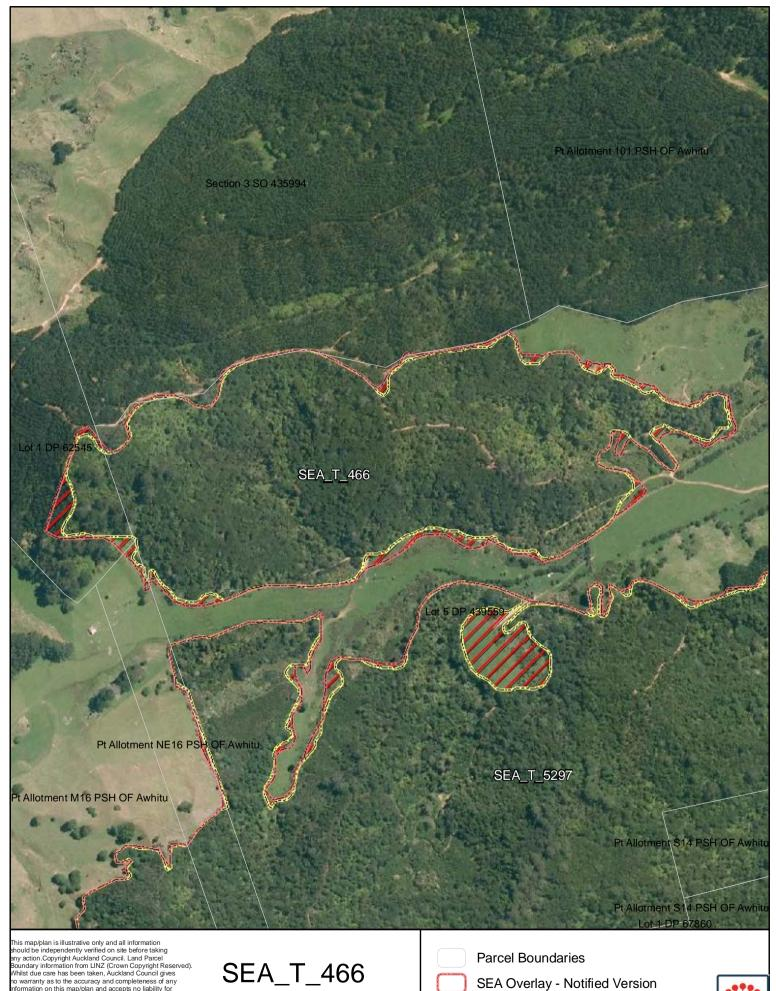
Parcel Boundaries

SEA Overlay - Notified Version

Proposed revised SEA boundary

SEA area recommended for exclusion





Date: October 2013

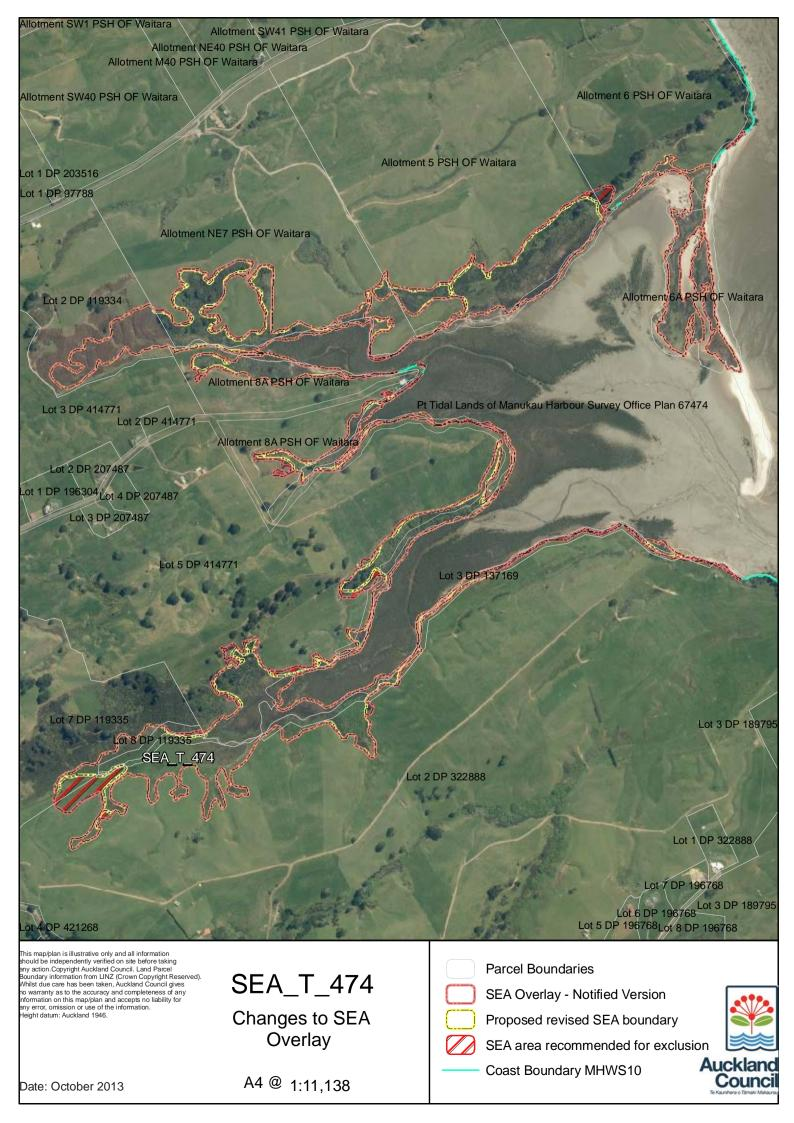
Changes to SEA Overlay

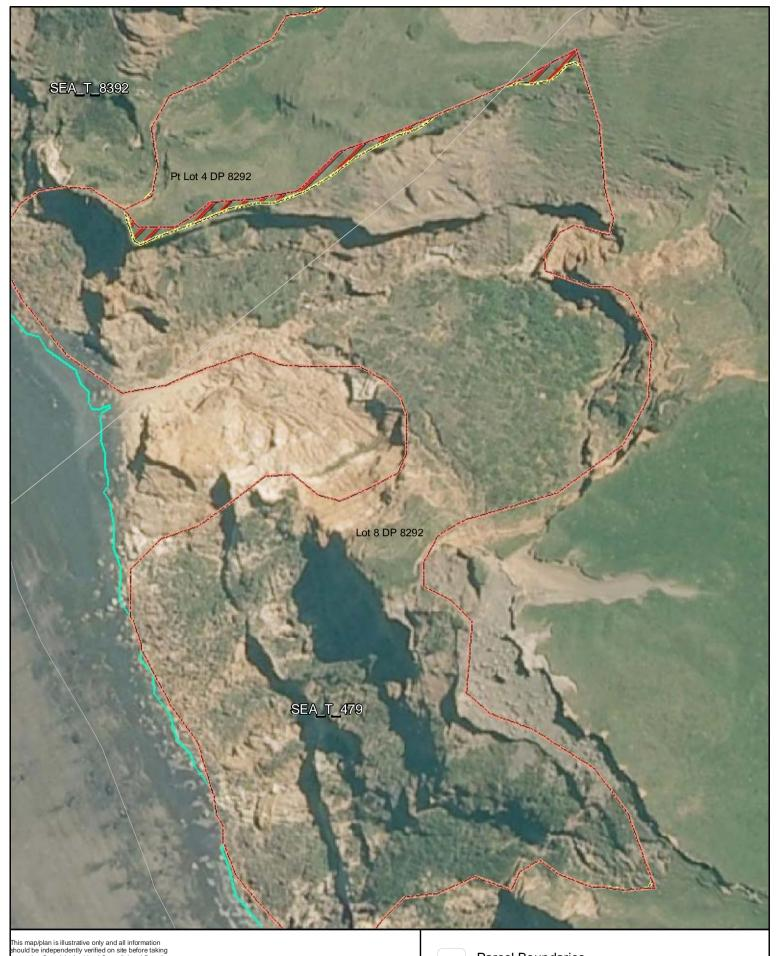
A4 @ 1:5,369

Proposed revised SEA boundary

SEA area recommended for exclusion







Date: October 2013

SEA\_T\_479

Changes to SEA Overlay

A4 @ 1:1,296

Parcel Boundaries

SEA Overlay - Notified Version

Proposed revised SEA boundary

SEA area recommended for exclusion





Date: October 2013

SEA\_T\_480

Changes to SEA Overlay

A4 @ 1:1,256

Parcel Boundaries

SEA Overlay - Notified Version

Durant and and OFA have down

Proposed revised SEA boundary

SEA area recommended for exclusion



Date: October 2013

SEA\_T\_492

Changes to SEA Overlay

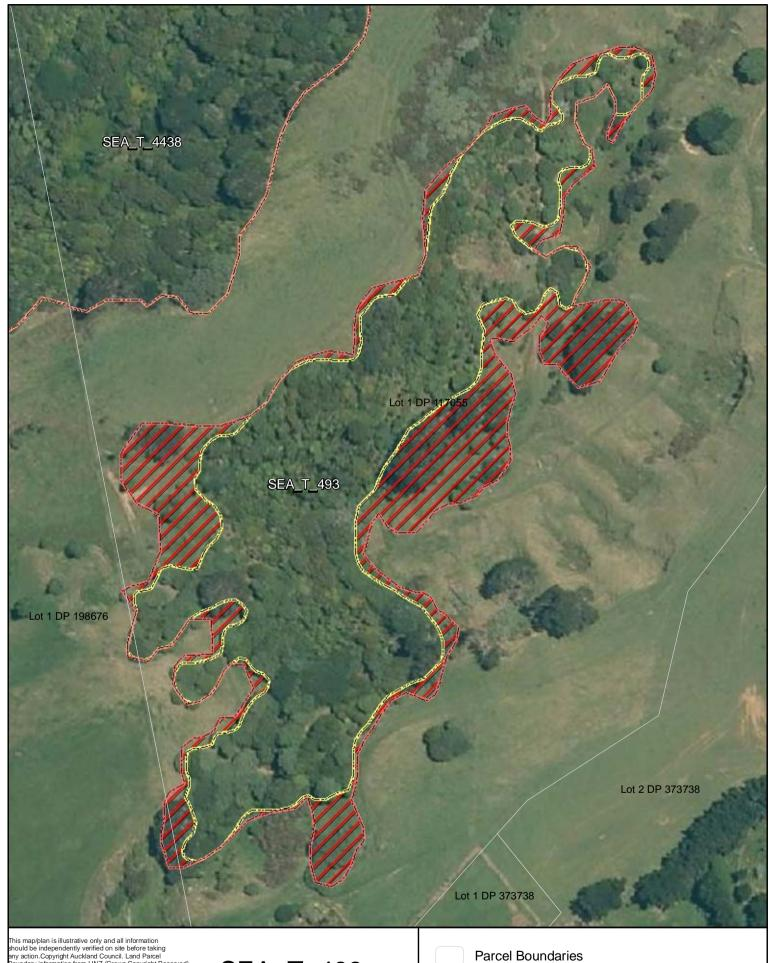
A4 @ 1:5,185

SEA Overlay - Notified Version

Proposed revised SEA boundary

SEA area recommended for exclusion





Date: October 2013

SEA\_T\_493

Changes to SEA Overlay

A4 @ 1:1,791

SEA Overlay - Notified Version

Proposed revised SEA boundary

SEA area recommended for exclusion



Date: October 2013

SEA\_T\_504
Changes to SEA
Overlay

A4 @ 1:1,004

Parcel Boundaries

SEA Overlay - Notified Version

Proposed revised SEA boundary

SEA area recommended for exclusion

