

Date: October 2013

Changes to SEA Overlay

A4 @ 1:3,049

Proposed revised SEA boundary

SEA area recommended for exclusion





Date: October 2013

SEA_T_531

Changes to SEA Overlay

A4 @ 1:2,665

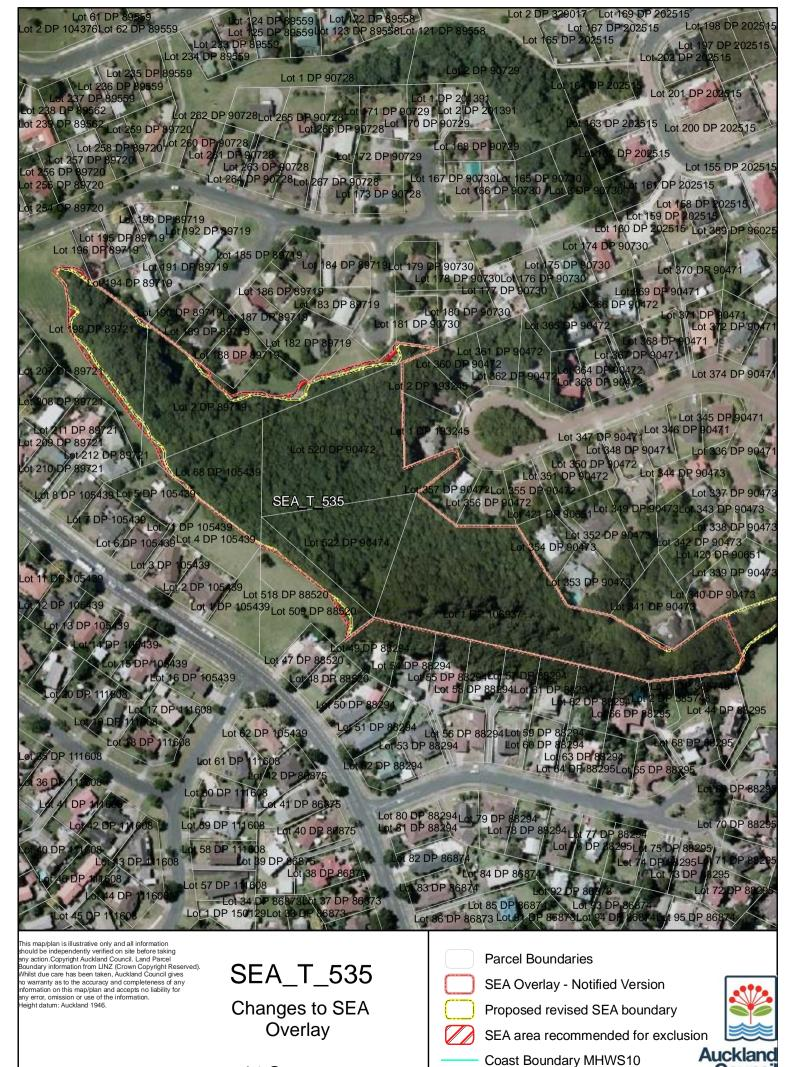
Parcel Boundaries

SEA Overlay - Notified Version

Proposed revised SEA boundary

SEA area recommended for exclusion





Date: October 2013 A4 @ 1:2,234



Date: October 2013

SEA_T_536

Changes to SEA Overlay

A4 @ 1:690

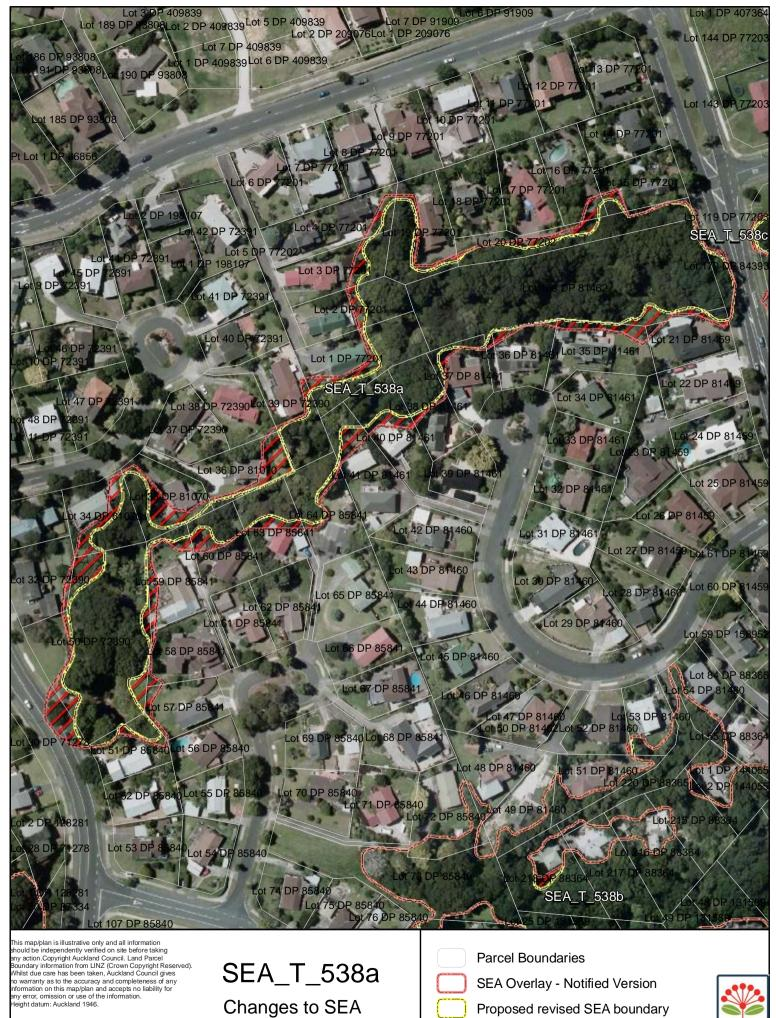
Parcel Boundaries

SEA Overlay - Notified Version

Proposed revised SEA boundary

SEA area recommended for exclusion





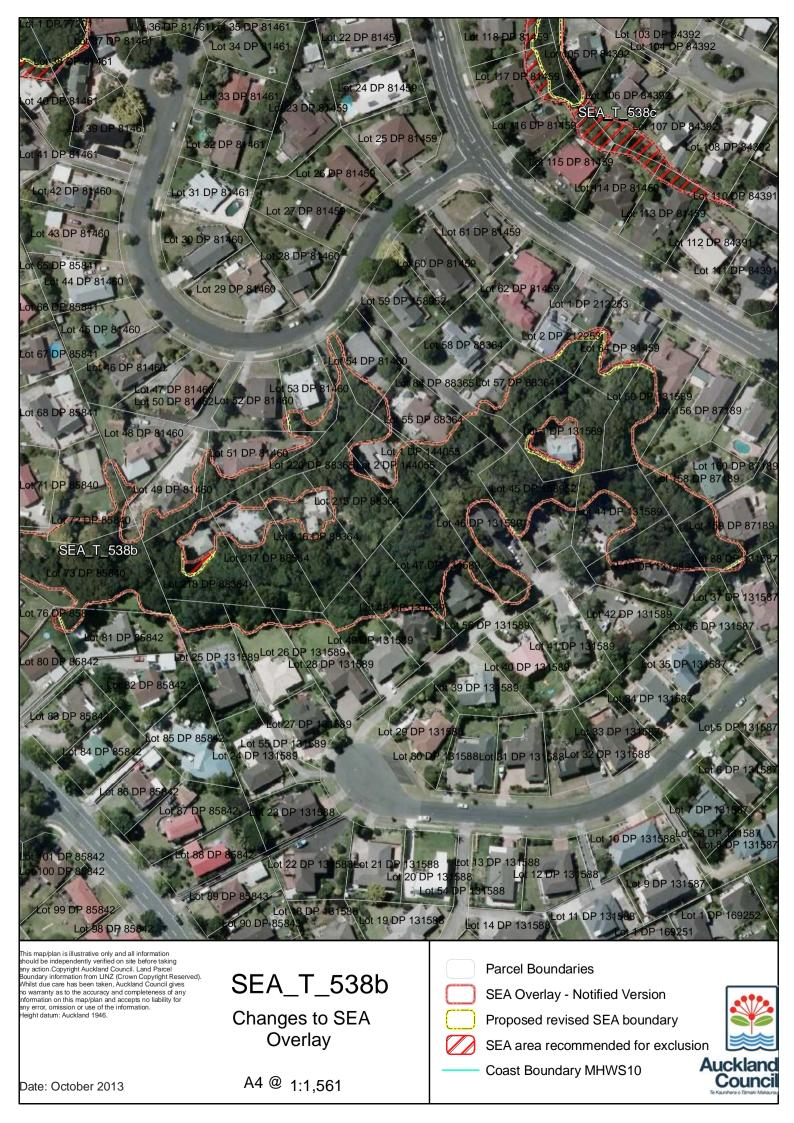
Overlay

A4 @ 1:1,682

Date: October 2013

SEA area recommended for exclusion







Date: October 2013

Changes to SEA Overlay

A4 @ 1:1,041

Proposed revised SEA boundary

SEA area recommended for exclusion





Date: October 2013

SEA_T_540

Changes to SEA Overlay

A4 @ 1:935

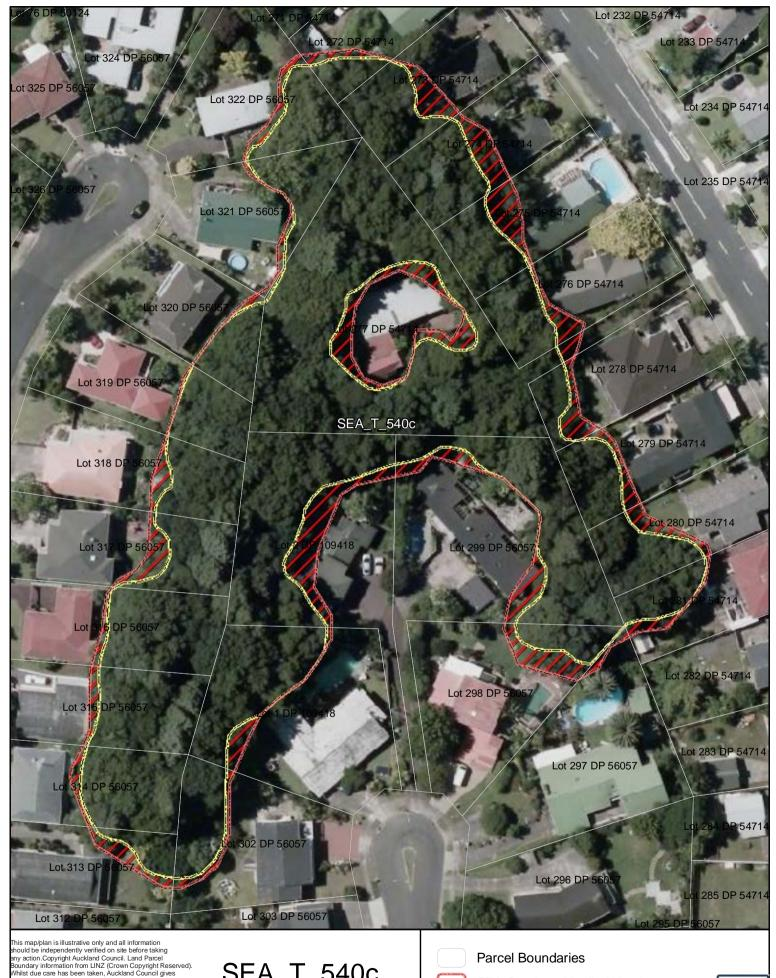
Parcel Boundaries

SEA Overlay - Notified Version

Proposed revised SEA boundary

SEA area recommended for exclusion





Date: October 2013

SEA_T_540c

Changes to SEA Overlay

A4 @ 1:789

SEA Overlay - Notified Version

Proposed revised SEA boundary

SEA area recommended for exclusion





Date: October 2013

SEA_T_540d

Changes to SEA Overlay

A4 @ 1:879

SEA Overlay - Notified Version

Proposed revised SEA boundary

SEA area recommended for exclusion





Date: October 2013

SEA_T_596

Changes to SEA Overlay

A4 @ 1:2,351

Parcel Boundaries

SEA Overlay - Notified Version

Proposed revised SEA boundary

SEA area recommended for exclusion





Date: October 2013

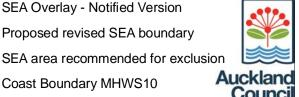
SEA_T_600

Changes to SEA Overlay

A4 @ 1:1,262

SEA Overlay - Notified Version

Proposed revised SEA boundary





Date: October 2013

SEA_T_611 Changes to SEA Overlay

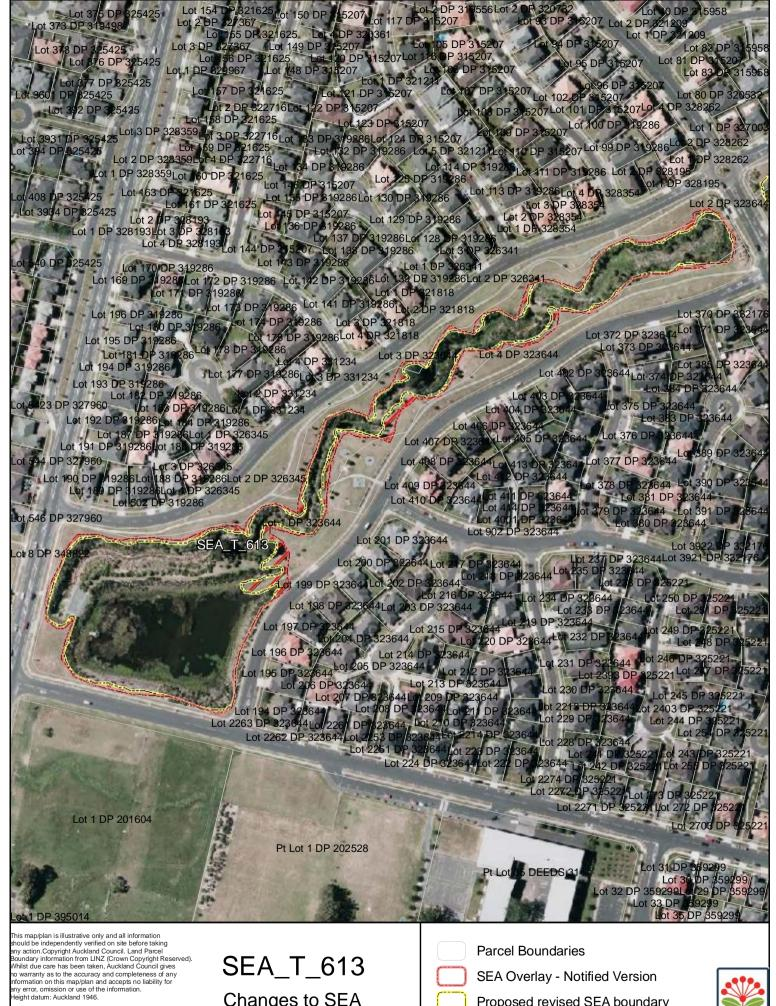
A4 @ 1:3,287

SEA Overlay - Notified Version

Proposed revised SEA boundary

SEA area recommended for exclusion





Date: October 2013

Changes to SEA Overlay

A4 @ 1:2,506

Proposed revised SEA boundary

SEA area recommended for exclusion





Date: October 2013

SEA_T_622

Changes to SEA Overlay

A4 @ 1:466

SEA Overlay - Notified Version

Proposed revised SEA boundary

SEA area recommended for exclusion





Date: October 2013

SEA_T_626

Changes to SEA Overlay

A4 @ 1:2,735

Parcel Boundaries

SEA Overlay - Notified Version

Proposed revised SEA boundary

SEA area recommended for exclusion







Date: October 2013

SEA_T_632

Changes to SEA Overlay

A4 @ 1:837

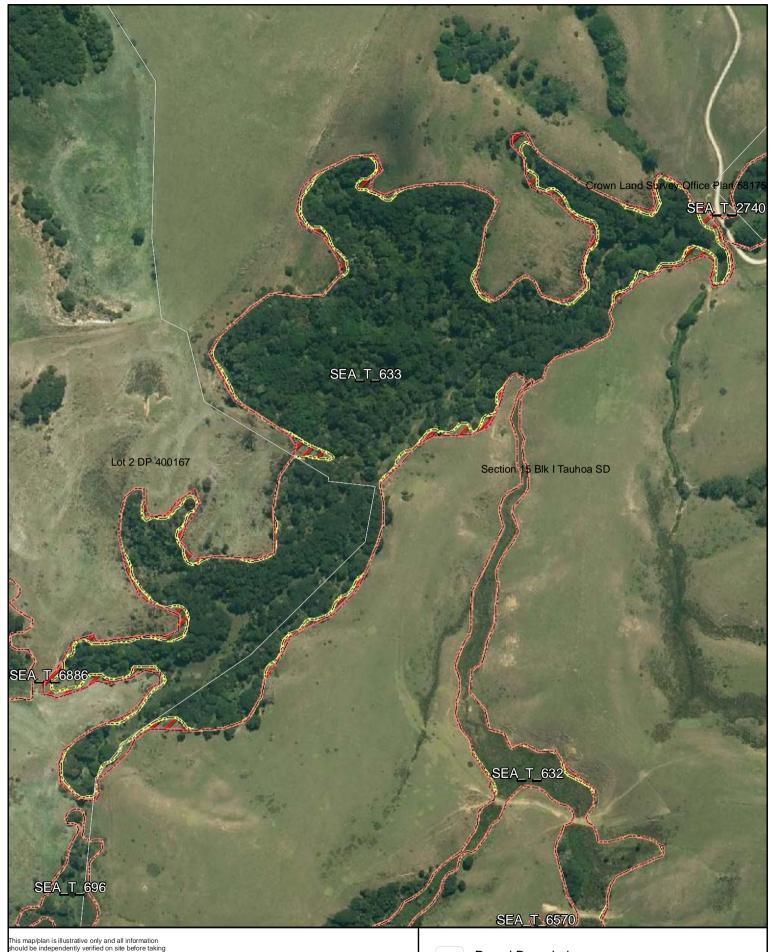
Parcel Boundaries

SEA Overlay - Notified Version

Proposed revised SEA boundary

SEA area recommended for exclusion





Date: October 2013

SEA_T_633

Changes to SEA Overlay

A4 @ 1:3,017

Parcel Boundaries

SEA Overlay - Notified Version

Proposed revised SEA boundary

SEA area recommended for exclusion





Date: October 2013

SEA_T_639

Changes to SEA Overlay

A4 @ 1:728

Parcel Boundaries

SEA Overlay - Notified Version

Proposed revised SEA boundary

SEA area recommended for exclusion





SEA_T_1010

Changes to SEA Overlay

A4 @ 1:1,879

SEA Overlay - Notified Version

Proposed revised SEA boundary

SEA area recommended for exclusion

Coast Boundary MHWS10



Date: October 2013



Date: October 2013

SEA_T_1011

Changes to SEA Overlay

A4 @ 1:2,815

Parcel Boundaries

SEA Overlay - Notified Version

Proposed revised SEA boundary

SEA area recommended for exclusion





Date: October 2013

SEA_T_1015

Changes to SEA Overlay

A4 @ 1:2,088

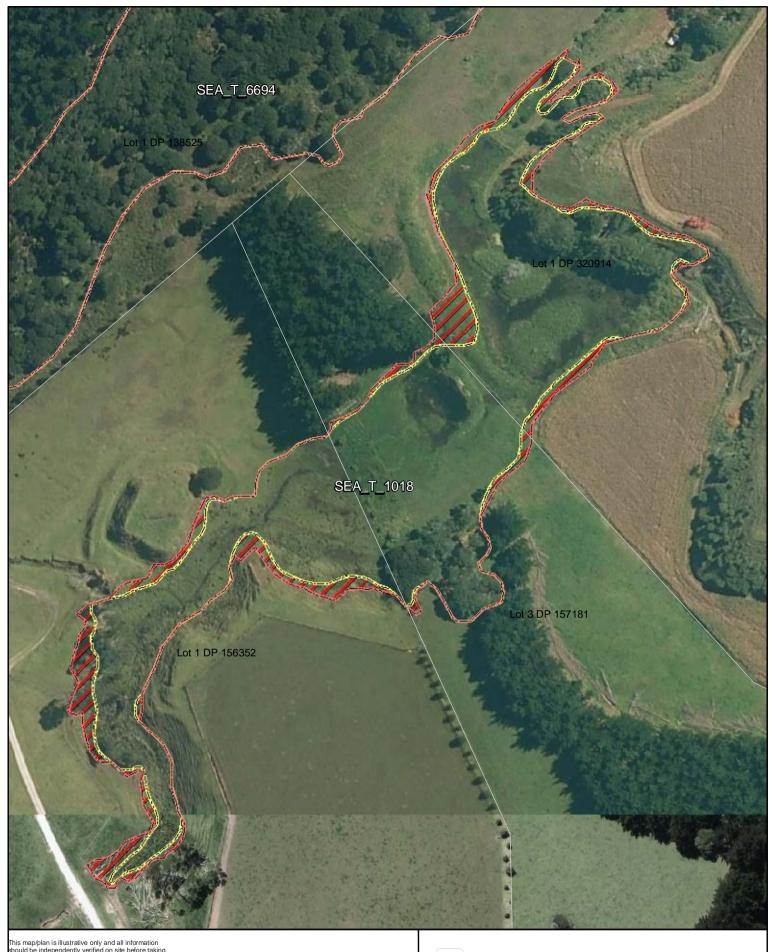
Parcel Boundaries

SEA Overlay - Notified Version

Proposed revised SEA boundary

SEA area recommended for exclusion





Date: October 2013

SEA_T_1018

Changes to SEA Overlay

A4 @ 1:1,700

Parcel Boundaries

SEA Overlay - Notified Version

Proposed revised SEA boundary

SEA area recommended for exclusion





Date: October 2013

SEA_T_1026

Changes to SEA Overlay

A4 @ 1:2,977

Parcel Boundaries

SEA Overlay - Notified Version

Proposed revised SEA boundary

SEA area recommended for exclusion





Date: October 2013

SEA_T_1032

Changes to SEA Overlay

A4 @ 1:7,927

SEA Overlay - Notified Version

Proposed revised SEA boundary

SEA area recommended for exclusion





Date: October 2013

SEA_T_1039

Changes to SEA Overlay

A4 @ 1:880

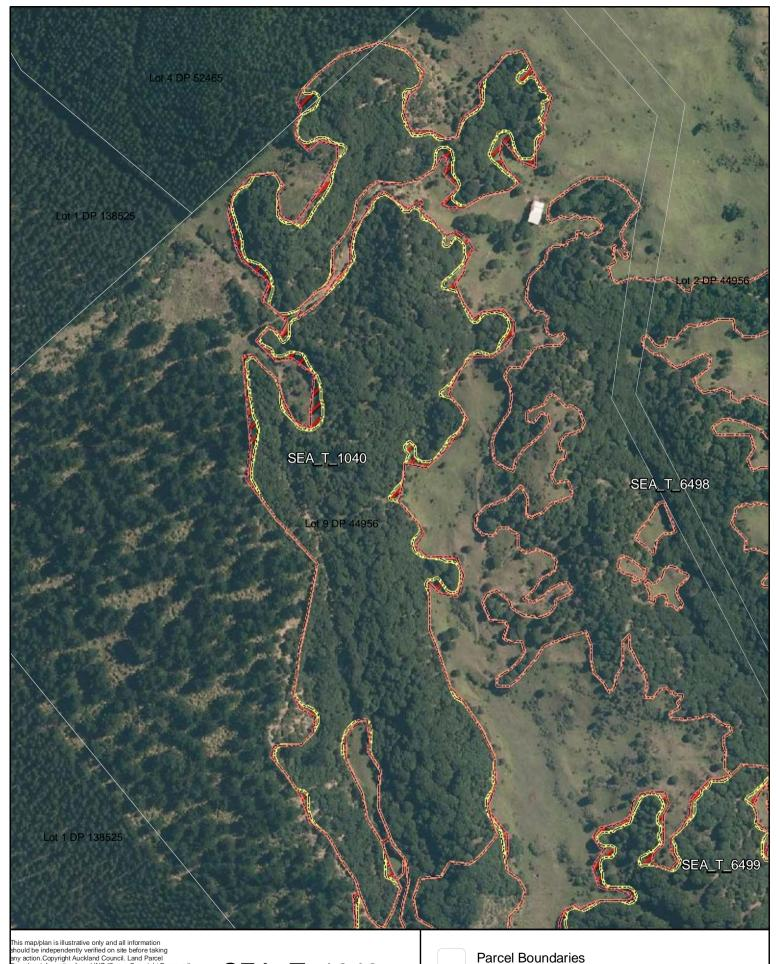
Parcel Boundaries

SEA Overlay - Notified Version

Proposed revised SEA boundary

SEA area recommended for exclusion





Date: October 2013

SEA_T_1040

Changes to SEA Overlay

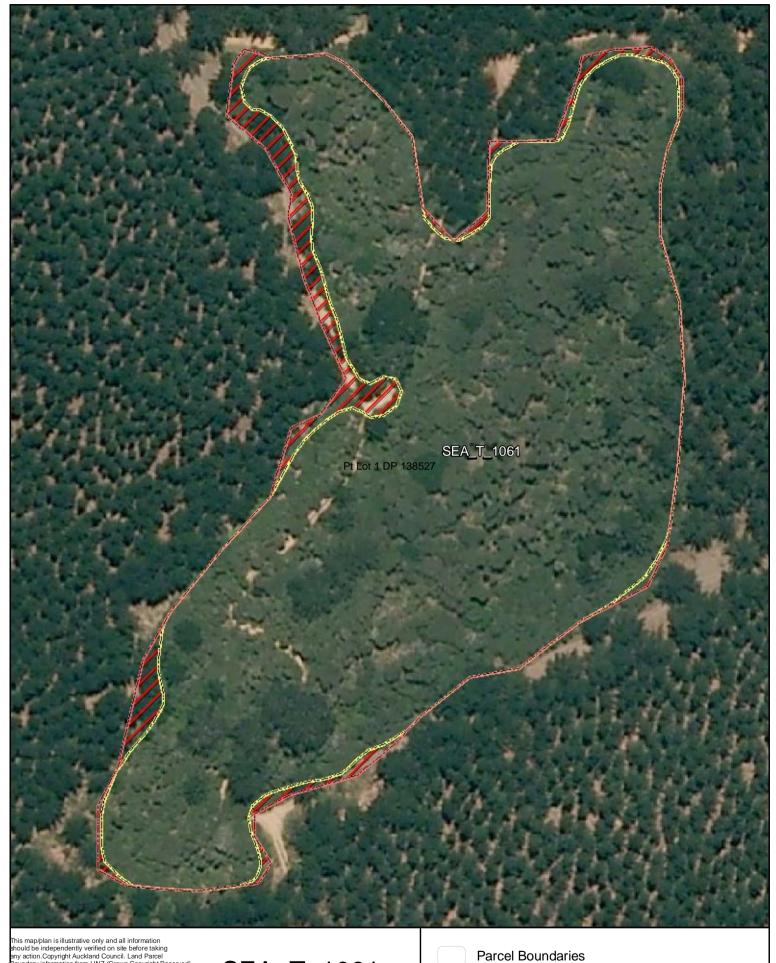
A4 @ 1:3,281

SEA Overlay - Notified Version

Proposed revised SEA boundary

SEA area recommended for exclusion





Date: October 2013

SEA_T_1061

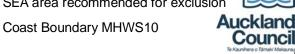
Changes to SEA Overlay

A4 @ 1:1,228

SEA Overlay - Notified Version

Proposed revised SEA boundary

SEA area recommended for exclusion





Date: October 2013

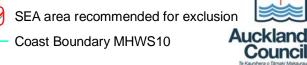
SEA_T_1062 Changes to SEA Overlay

A4 @ 1:1,980

Parcel Boundaries

SEA Overlay - Notified Version

Proposed revised SEA boundary





Date: October 2013

SEA_T_1070

Changes to SEA Overlay

A4 @ 1:1,159

Parcel Boundaries

SEA Overlay - Notified Version

Proposed revised SEA boundary

SEA area recommended for exclusion





Date: October 2013

SEA_T_1074b

Changes to SEA Overlay

A4 @ 1:2,178

Parcel Boundaries

SEA Overlay - Notified Version

Proposed revised SEA boundary

SEA area recommended for exclusion





Date: October 2013

SEA_T_1078

Changes to SEA Overlay

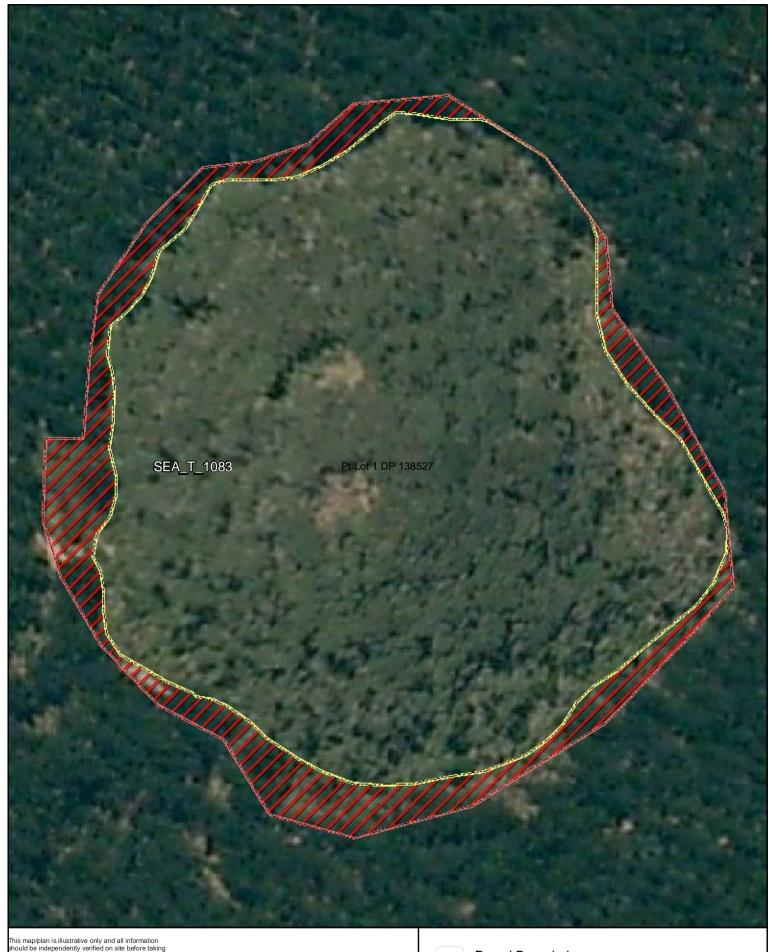
A4 @ 1:3,695

SEA Overlay - Notified Version

Proposed revised SEA boundary

SEA area recommended for exclusion





Date: October 2013

SEA_T_1083

Changes to SEA Overlay

A4 @ 1:756

Parcel Boundaries

SEA Overlay - Notified Version

Proposed revised SEA boundary

SEA area recommended for exclusion





Date: October 2013

SEA_T_1085

Changes to SEA Overlay

A4 @ 1:1,572

SEA Overlay - Notified Version

Proposed revised SEA boundary

SEA area recommended for exclusion





Date: October 2013

SEA_T_1087a

Changes to SEA Overlay

A4 @ 1:795

Parcel Boundaries

SEA Overlay - Notified Version

Proposed revised SEA boundary

SEA area recommended for exclusion





Date: October 2013

SEA_T_1088

Changes to SEA Overlay

A4 @ 1:2,313

Parcel Boundaries

SEA Overlay - Notified Version

_ _ . . .

Proposed revised SEA boundary

SEA area recommended for exclusion





Date: October 2013

SEA_T_1089

Changes to SEA Overlay

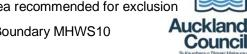
A4 @ 1:1,120

Parcel Boundaries

SEA Overlay - Notified Version

Proposed revised SEA boundary

SEA area recommended for exclusion





Date: October 2013

SEA_T_1097

Changes to SEA Overlay

A4 @ 1:1,079

Parcel Boundaries

SEA Overlay - Notified Version

Proposed revised SEA boundary

SEA area recommended for exclusion





Date: October 2013

SEA_T_1109

Changes to SEA Overlay

A4 @ 1:1,767

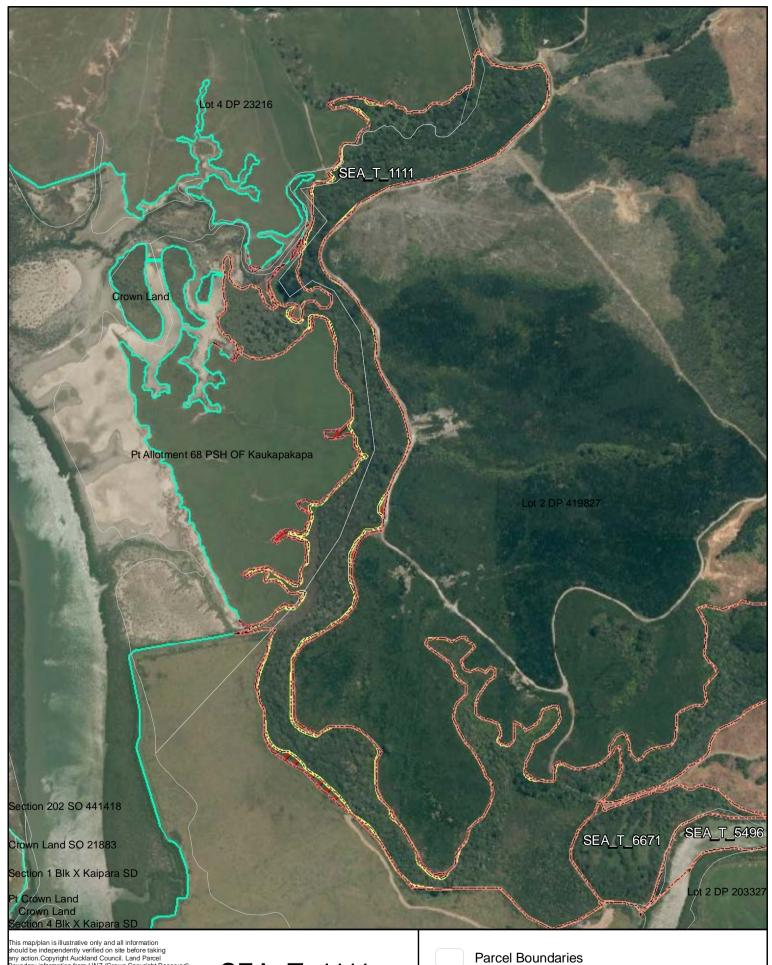
Parcel Boundaries

SEA Overlay - Notified Version

Proposed revised SEA boundary

SEA area recommended for exclusion





Date: October 2013

SEA_T_1111

Changes to SEA Overlay

A4 @ 1:7,097

SEA Overlay - Notified Version

Proposed revised SEA boundary

SEA area recommended for exclusion





Date: October 2013

SEA_T_1112

Changes to SEA Overlay

A4 @ 1:1,988

SEA Overlay - Notified Version

Proposed revised SEA boundary

SEA area recommended for exclusion





Date: October 2013

SEA_T_1115

Changes to SEA Overlay

A4 @ 1:3,066

Parcel Boundaries

SEA Overlay - Notified Version

Proposed revised SEA boundary

SEA area recommended for exclusion





Date: October 2013

SEA_T_1116

Changes to SEA Overlay

A4 @ 1:6,779

Parcel Boundaries

SEA Overlay - Notified Version

Proposed revised SEA boundary

SEA area recommended for exclusion





Date: October 2013

SEA_T_1117

Changes to SEA Overlay

A4 @ 1:616

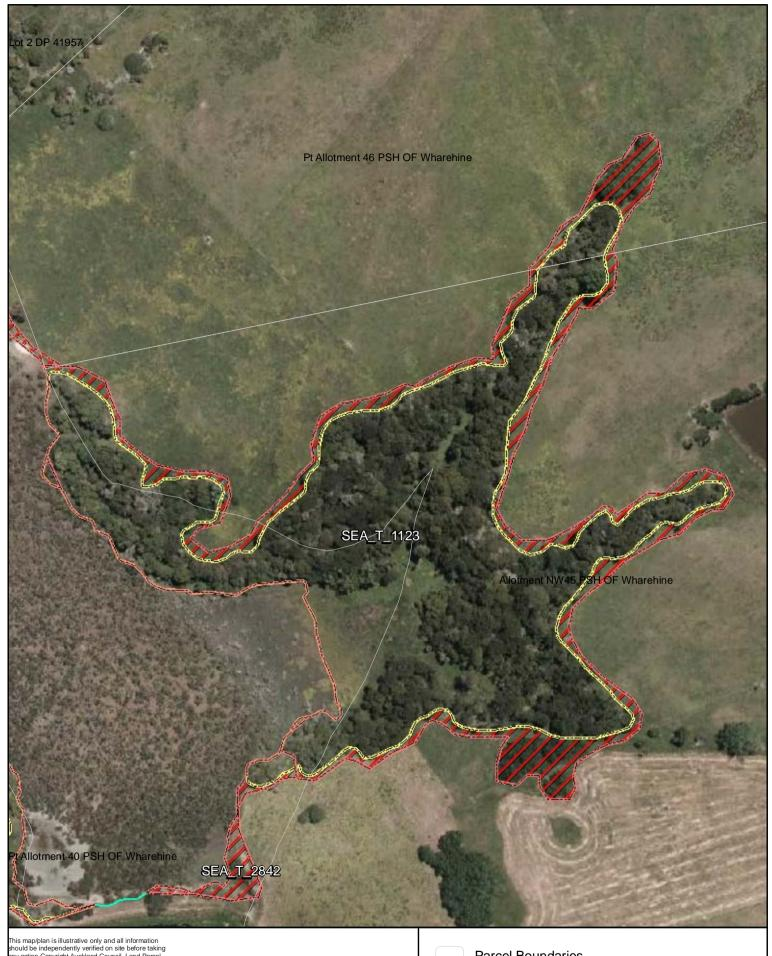
Parcel Boundaries

SEA Overlay - Notified Version

Proposed revised SEA boundary

SEA area recommended for exclusion





Date: October 2013

SEA_T_1123

Changes to SEA Overlay

A4 @ 1:1,834

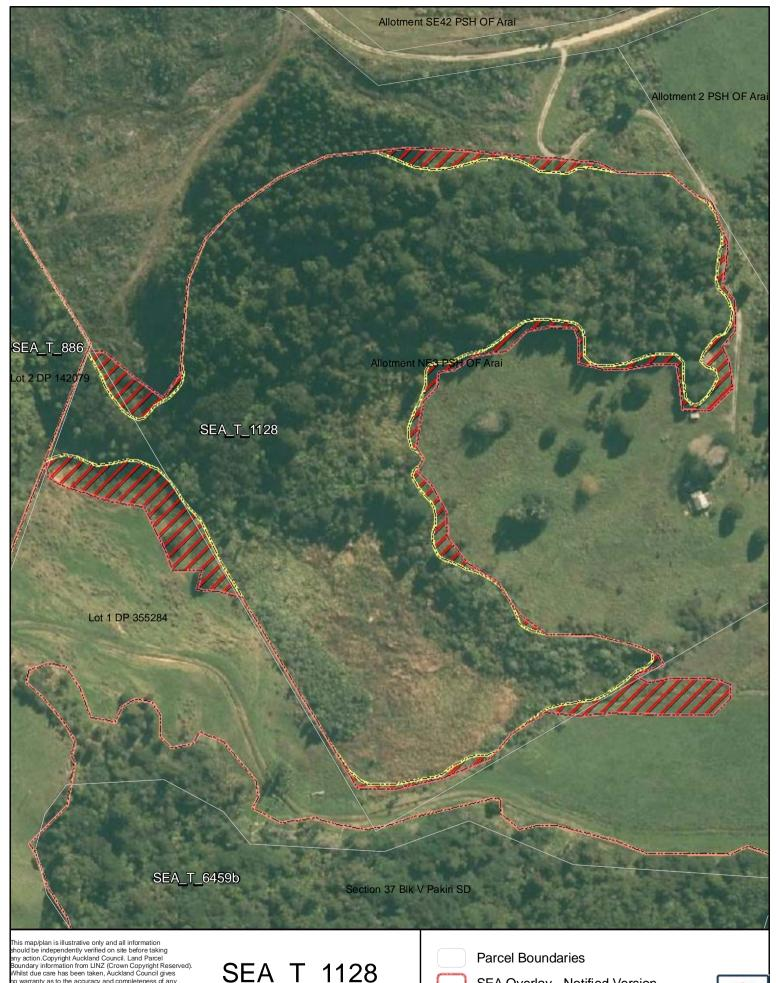
Parcel Boundaries

SEA Overlay - Notified Version

Proposed revised SEA boundary

SEA area recommended for exclusion





Date: October 2013

SEA_T_1128

Changes to SEA Overlay

A4 @ 1:2,222

SEA Overlay - Notified Version

Proposed revised SEA boundary

SEA area recommended for exclusion





Date: October 2013

SEA_T_1130

Changes to SEA Overlay

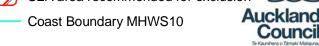
A4 @ 1:3,792

Parcel Boundaries

SEA Overlay - Notified Version

Proposed revised SEA boundary

SEA area recommended for exclusion





Date: October 2013

SEA_T_1130a

Changes to SEA Overlay

A4 @ 1:1,624

Parcel Boundaries

SEA Overlay - Notified Version

Proposed revised SEA boundary

SEA area recommended for exclusion





Date: October 2013

SEA_T_1131

Changes to SEA Overlay

A4 @ 1:2,075

Parcel Boundaries

SEA Overlay - Notified Version

Proposed revised SEA boundary

SEA area recommended for exclusion





Date: October 2013

SEA_T_1136

Changes to SEA Overlay

A4 @ 1:1,443

Parcel Boundaries

SEA Overlay - Notified Version

_

Proposed revised SEA boundary

SEA area recommended for exclusion





Date: October 2013

SEA_T_1141

Changes to SEA Overlay

A4 @ 1:3,761

SEA Overlay - Notified Version

Proposed revised SEA boundary

SEA area recommended for exclusion