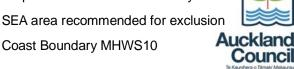


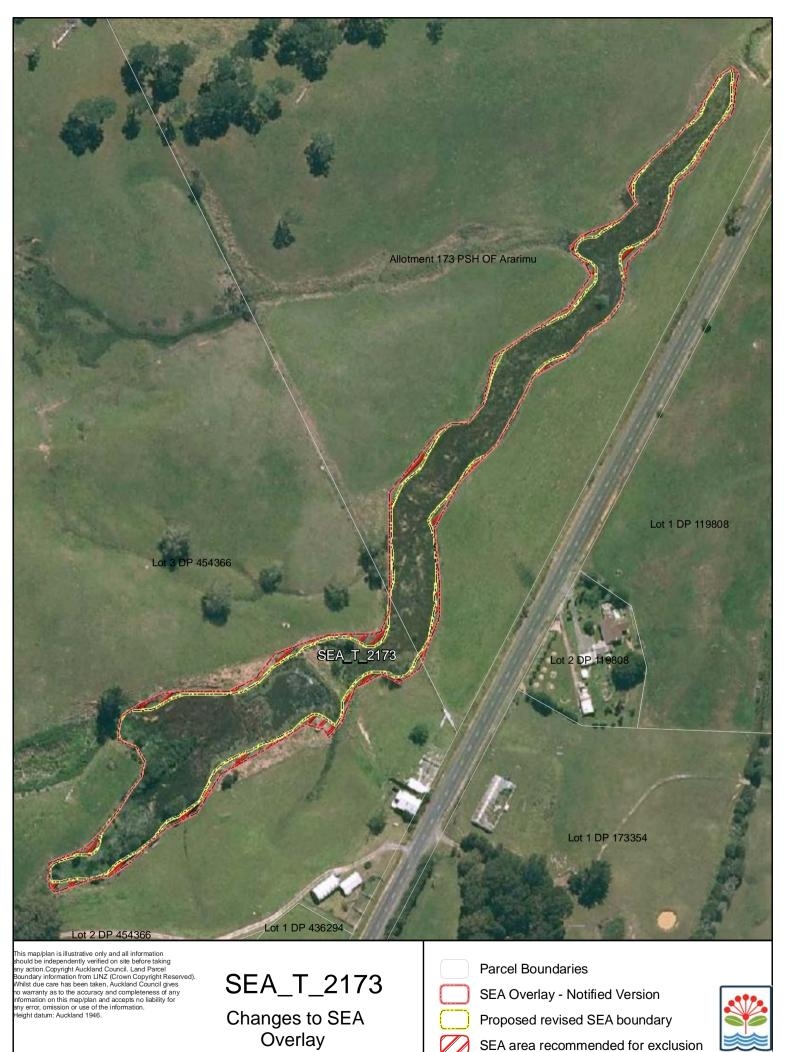
A4 @ 1:802



A4 @ 1:1,938

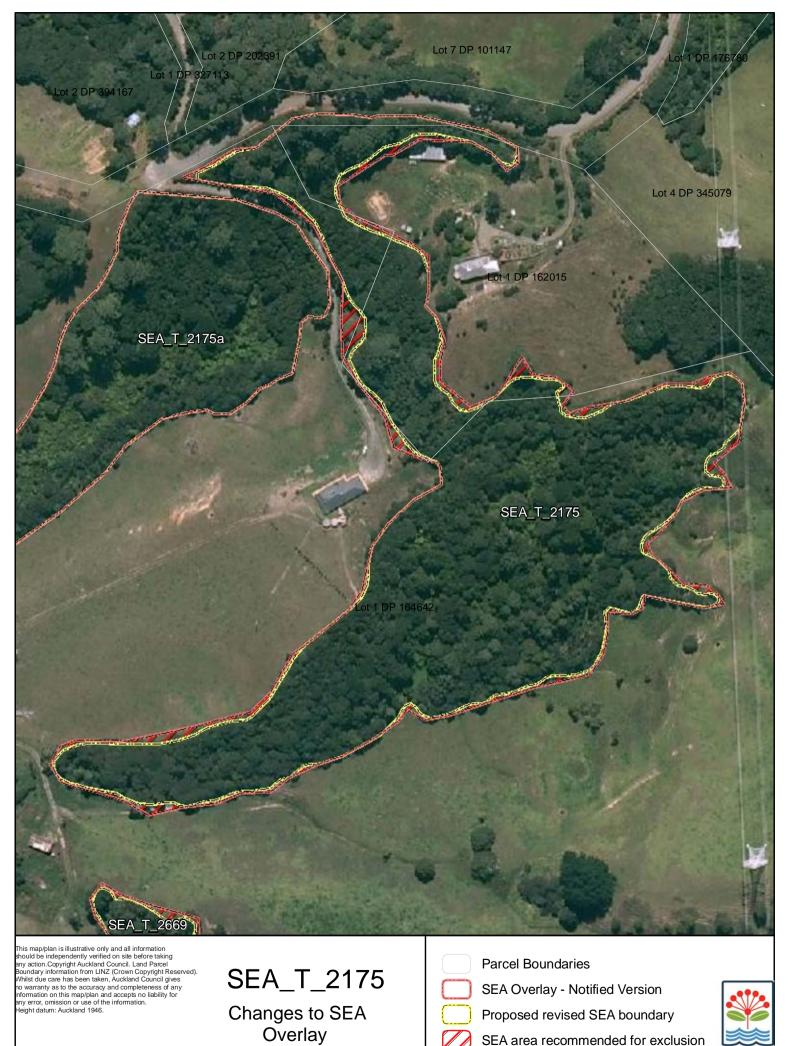
Overlay



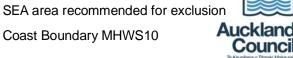


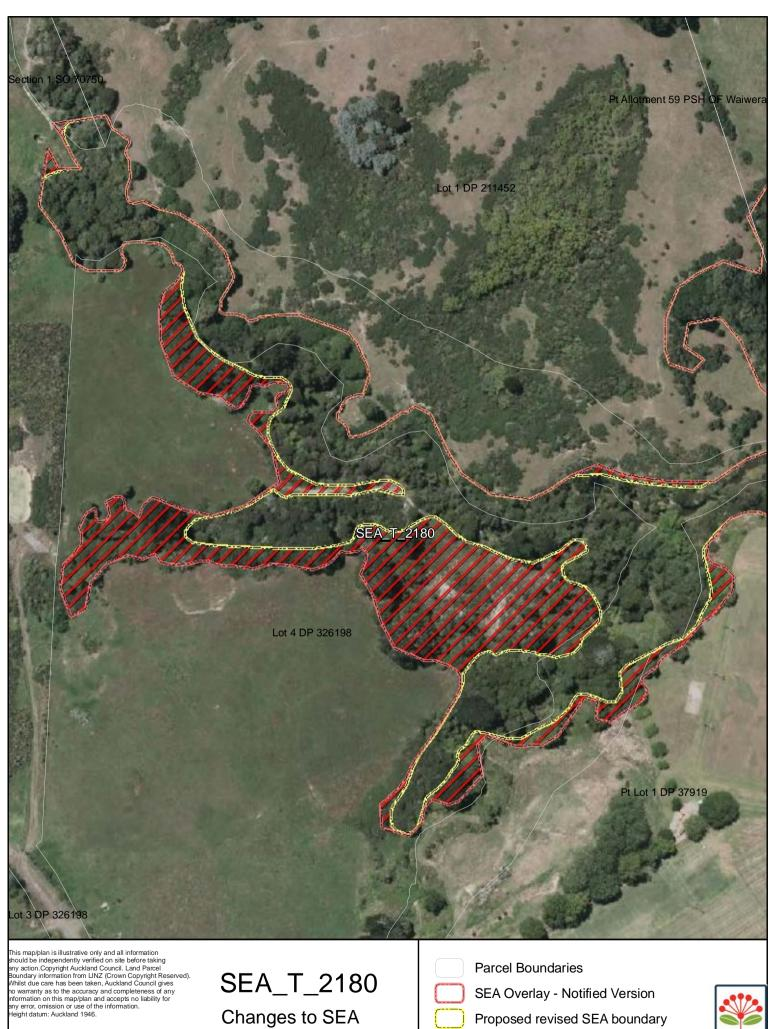
A4 @ 1:2,259





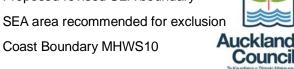
A4 @ 1:1,925





A4 @ 1:2,123

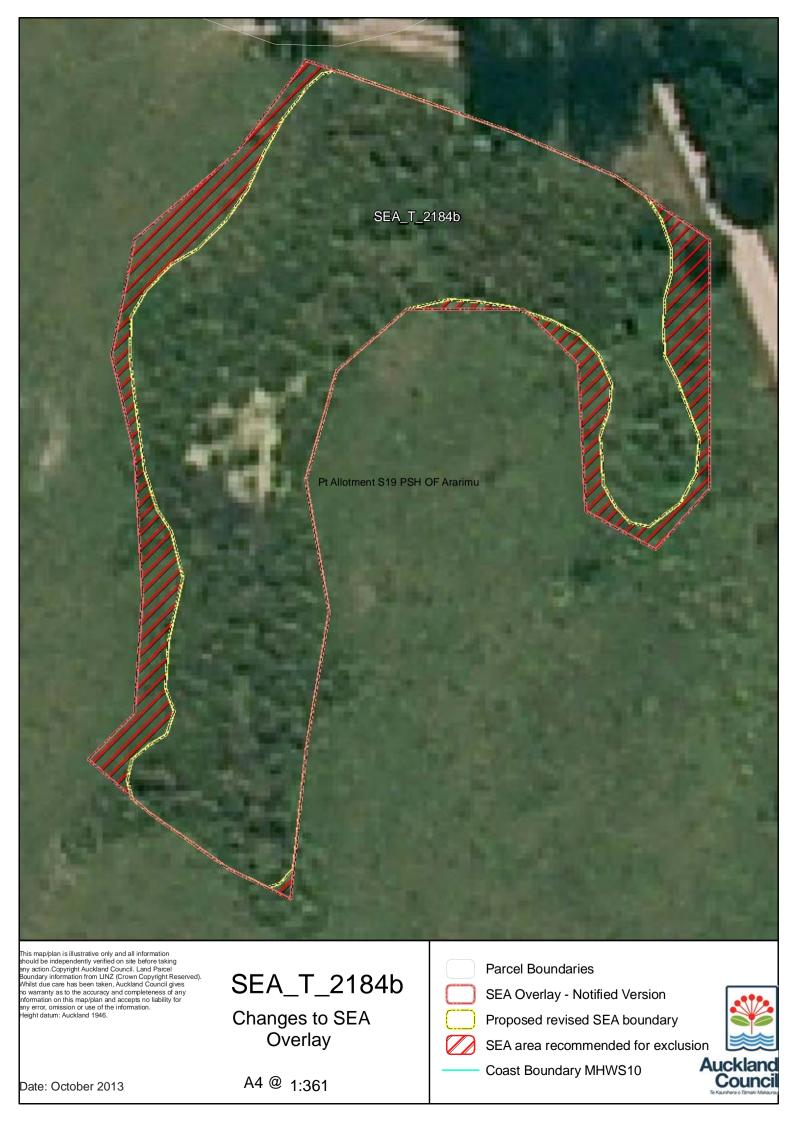
Overlay

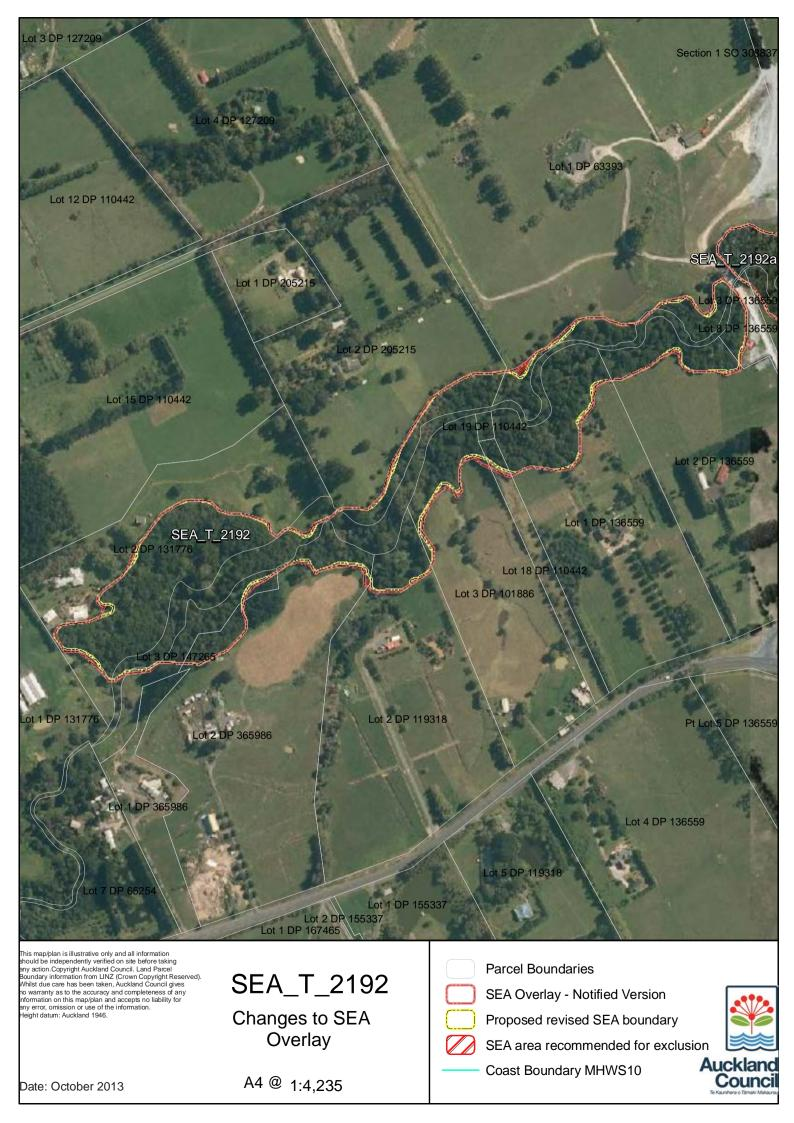


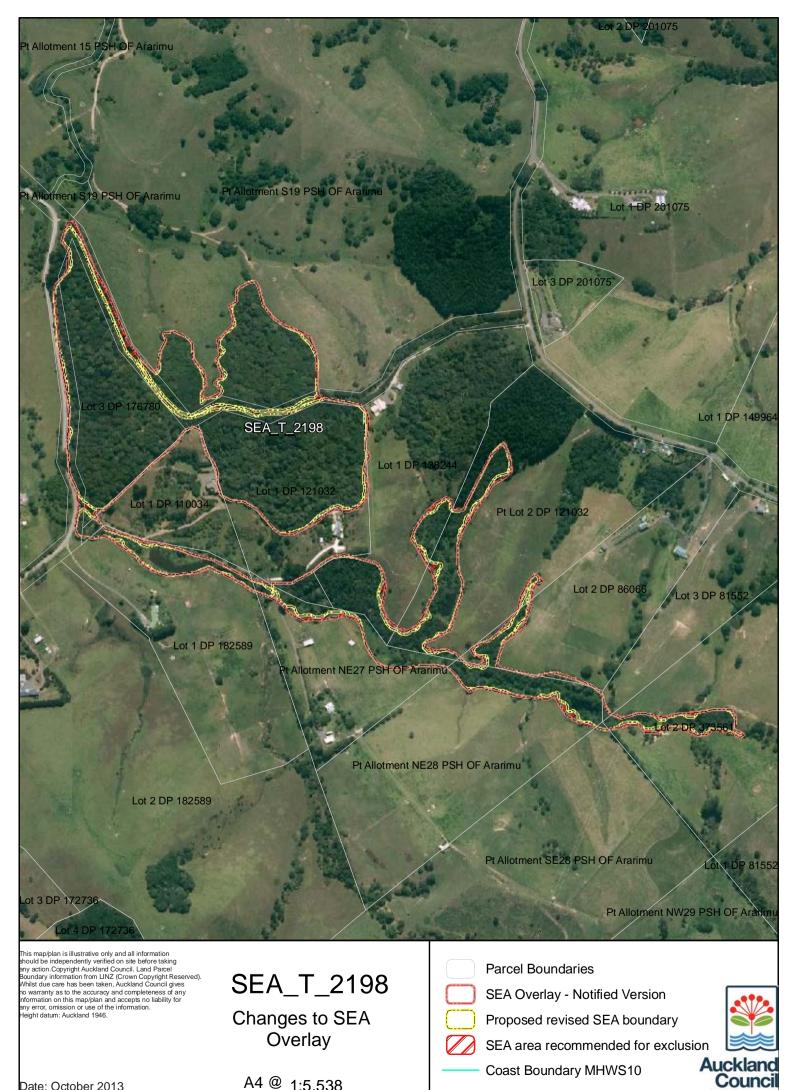


Date:	October	2013
Duito.	000000	2010

A4 @ 1:1,133



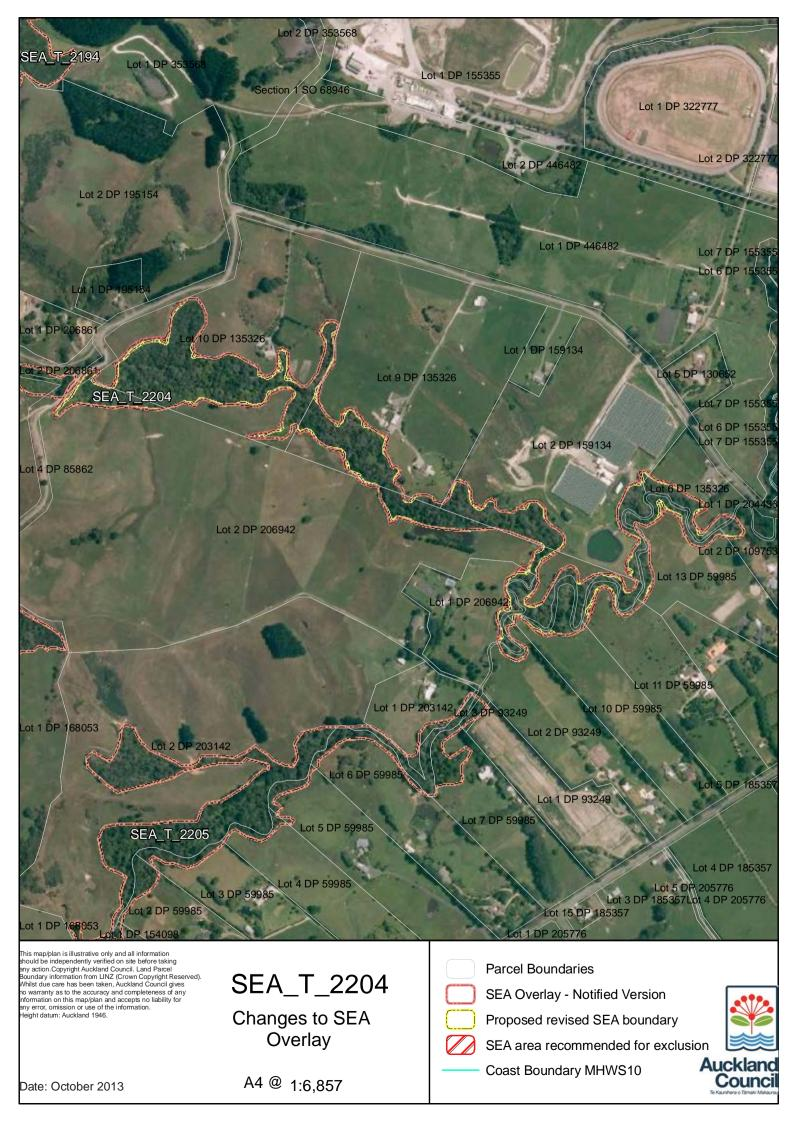




Date.	October	2013	2
Dale.	Ociopei	2010)

A4 @ 1:5,538

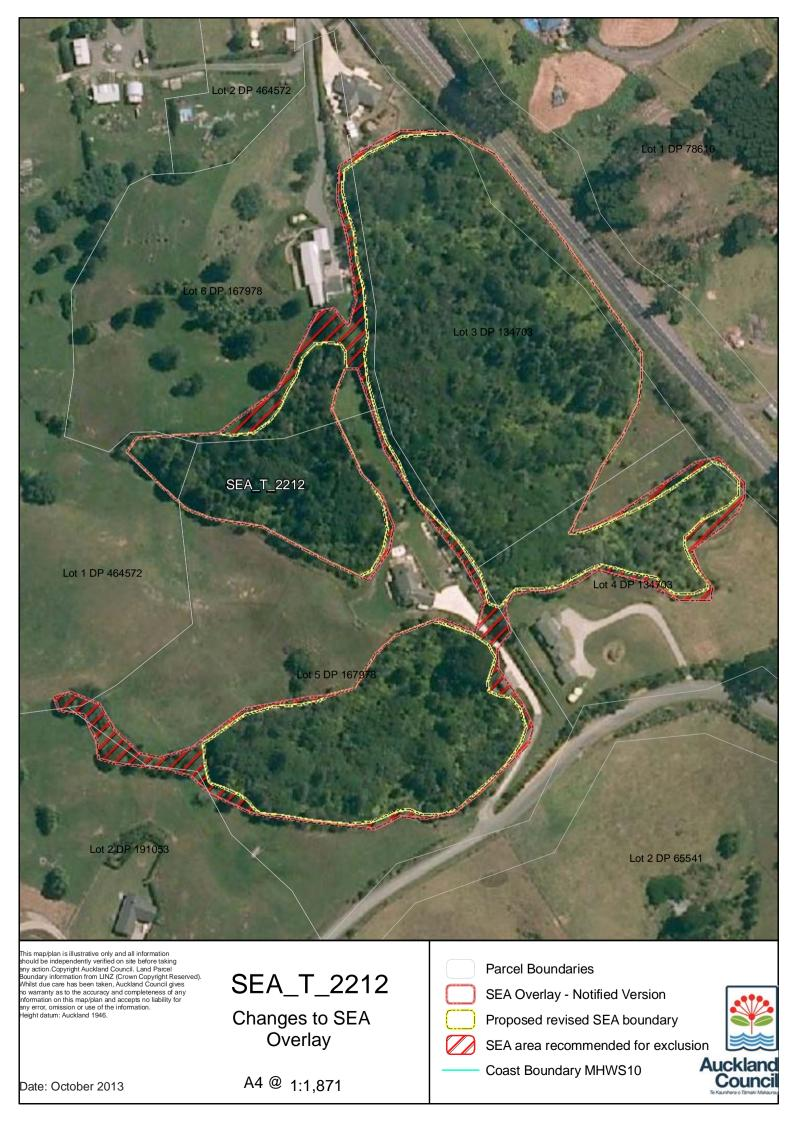


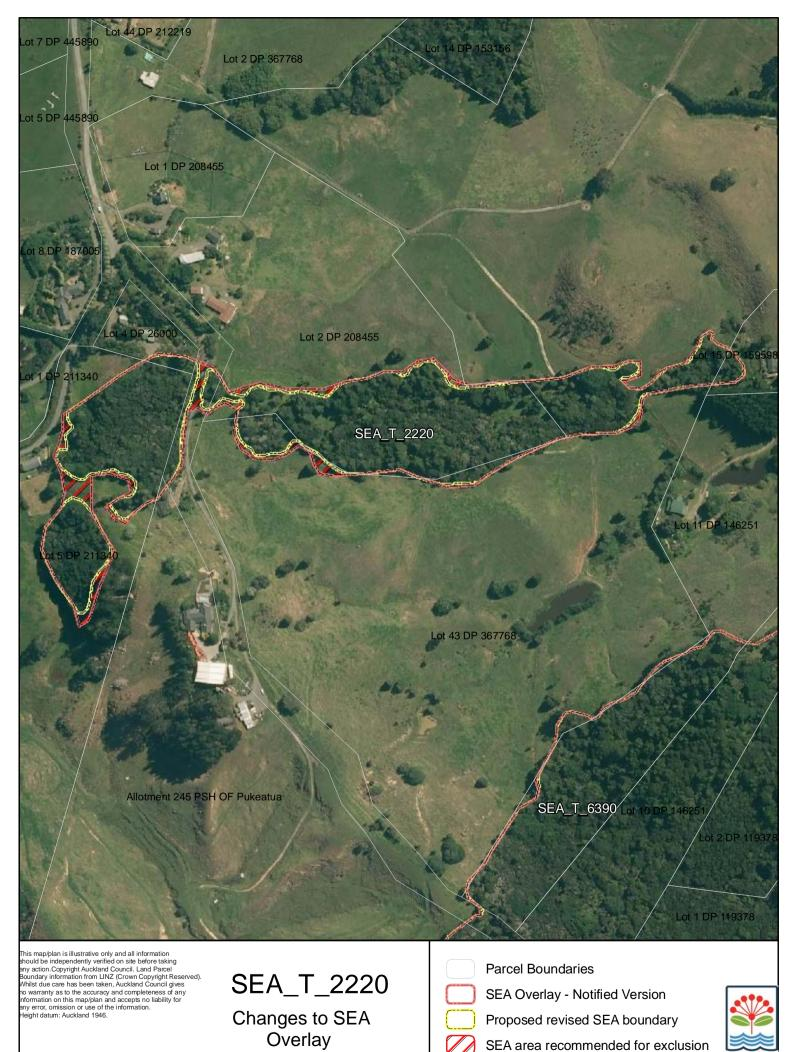




A4 @ 1:2,324

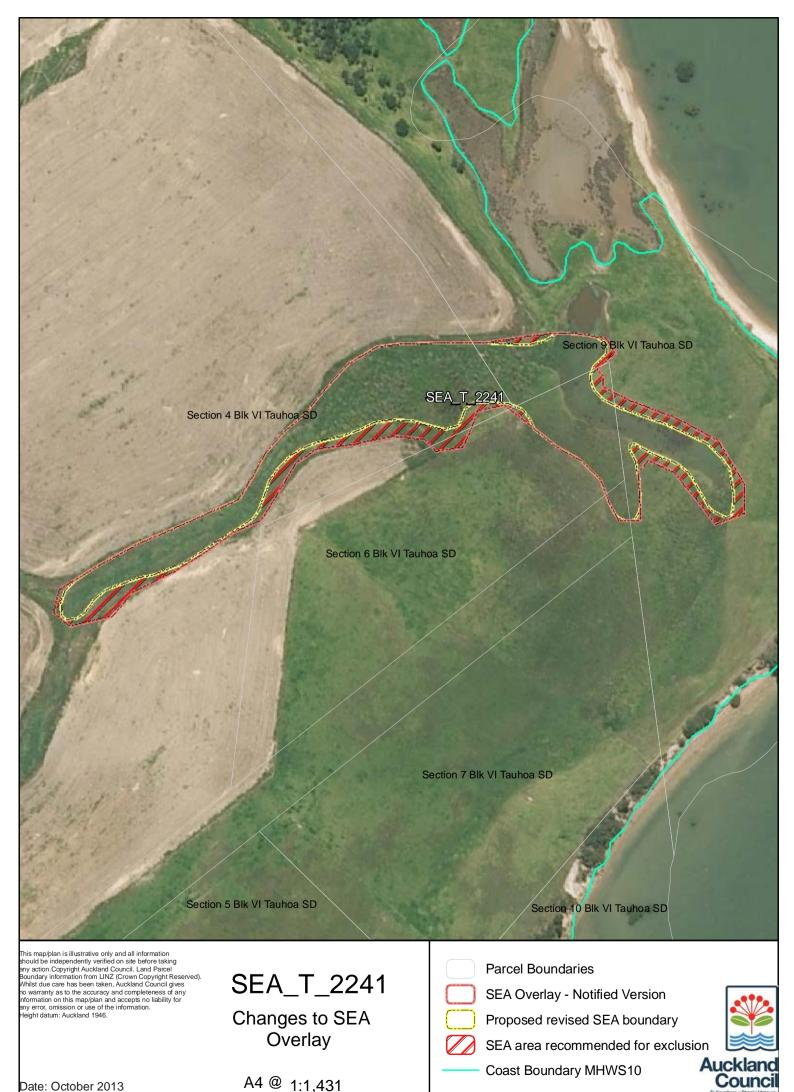






A4 @ 1:3,292





A4 @ 1:1,431



A4 @ 1:2,643



This map/plan is illustrative only and all information should be independently verified on site before taking any action. Copyright Auckland Council. Land Parcel Boundary information from LINZ (Crown Copyright Reserved). Whilst due care has been taken, Auckland Council gives no warranty as to the accuracy and completeness of any information on this map/plan and accepts no liability for any error, omission or use of the information. Height datum: Auckland 1946.

Changes to SEA Overlay

SEA Overlay - Notified Version

Proposed revised SEA boundary

SEA area recommended for exclusion

Coast Boundary MHWS10



Date: October 2013

A4 @ 1:1,291



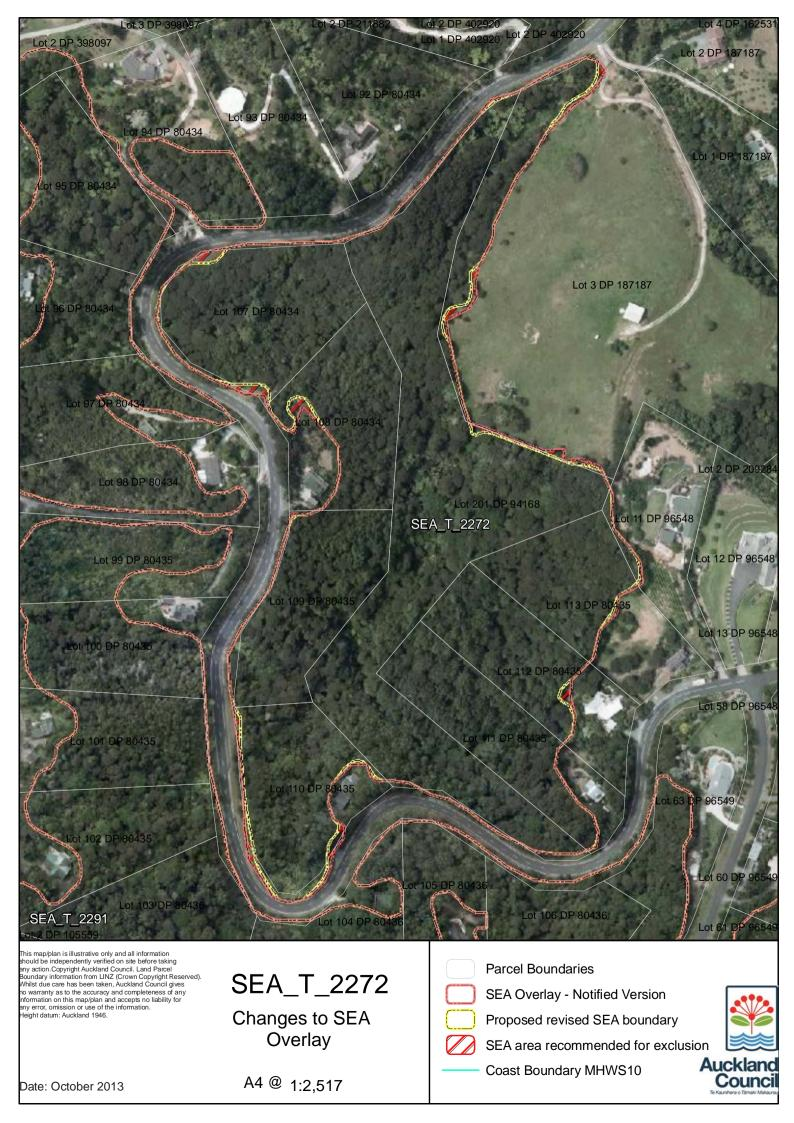


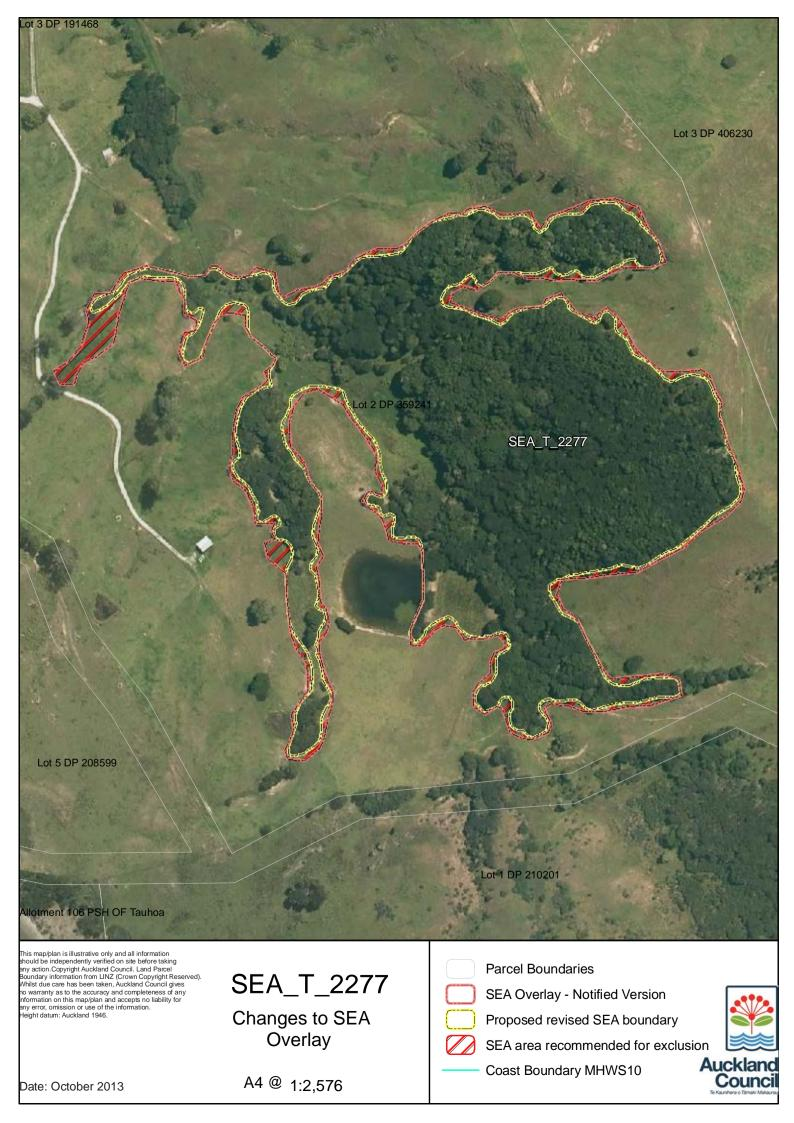
A4 @ 1:1,893

Coast Boundary MHWS10

Counci

	5EA_T_2267		
This map/plan is illustrative only and all information should be independently verified on site before taking any action. Copyright Auckland Council. Land Parcel Boundary information from LINZ (Grown Copyright Reserved). Whilst due care has been taken, Auckland Council gives no warranty as to the accuracy and completeness of any information on this map/plan and accepts no liability for any error, ornission or use of the information. Height datum: Auckland 1946.	SEA_T_2267 Changes to SEA Overlay A4 @ 1:168	 Parcel Boundaries SEA Overlay - Notified Version Proposed revised SEA boundary SEA area recommended for exclusion Coast Boundary MHWS10 	n Auckland Council







A4 @ 1:1,128

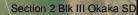


Section 5 Blk XVI Hukatere SD Crown Land

> SEA_T_2739 Crown Land

Section 4 Blk XVI Hukatere SD

rown Land Survey Office Plan 40487



Section 55 Blk III Okaka SD

SEA_T_2281

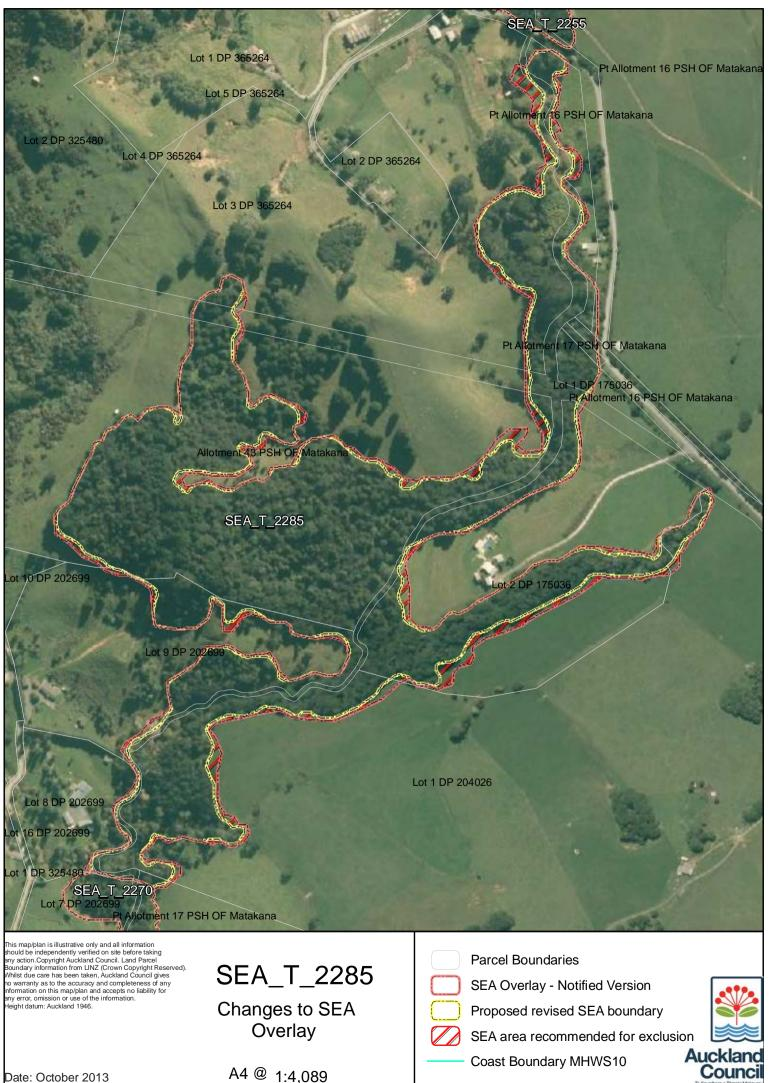
Section 56 Blk III Okaka SD

Section 35 Blk III Okaka SD

Section 57 Blk III Okaka SD

Section 58 Bik II Okaka SD

	CARRY CONTRACTOR	
This map/plan is illustrative only and all information should be independently verified on site before taking any action. Copyright Auckland Council. Land Parcel Soundary information from LINZ (Crown Copyright Reserved). Whilst due care has been taken, Auckland Council gives to warrantly as to the accuracy and completeness of any information on this map/plan and accepts no liability for any error, omission or use of the information. Height datum: Auckland 1946.	SEA_T_2281 Changes to SEA Overlay	 Parcel Boundaries SEA Overlay - Notified Version Proposed revised SEA boundary SEA area recommended for exclusion Coast Boundary MHWS10
Date: October 2013	A4 @ 1:4,635	Coast Boundary MHWS10 Auckland Council Texanica o Ternail Malauree



A4 @ 1:4,089

Auckland



This map/plan is illustrative only and all information should be independently verified on site before taking any action.Copyright Auckland Council. Land Parcel Boundary information from LINZ (Crown Copyright Reserved). Whilst due care has been taken, Auckland Council gives no warranty as to the accuracy and completeness of any information on this map/plan and accepts no liability for any error, omission or use of the information. Height datum: Auckland 1946.

SEA_T_2289 Changes to SEA Overlay

SEA Overlay - Notified Version

Proposed revised SEA boundary

SEA area recommended for exclusion

Coast Boundary MHWS10



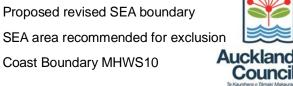
Date: October 2013

A4 @ 1:3,889



A4 @ 1:5,048

Overlay





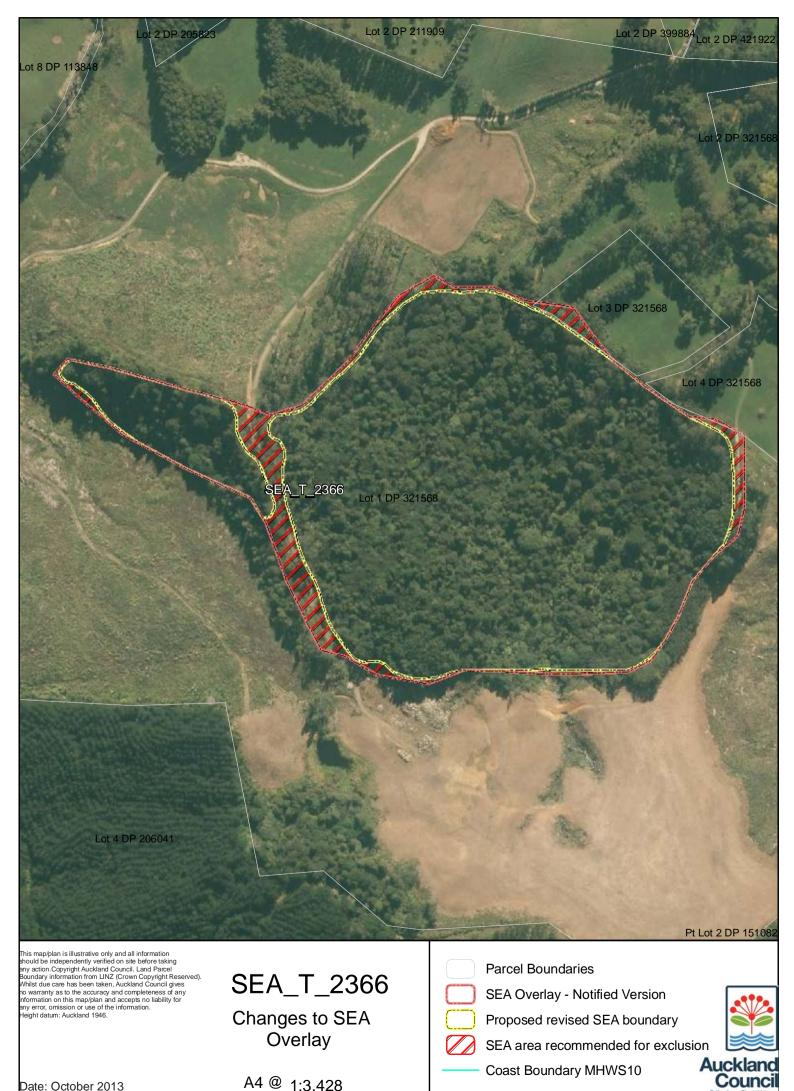




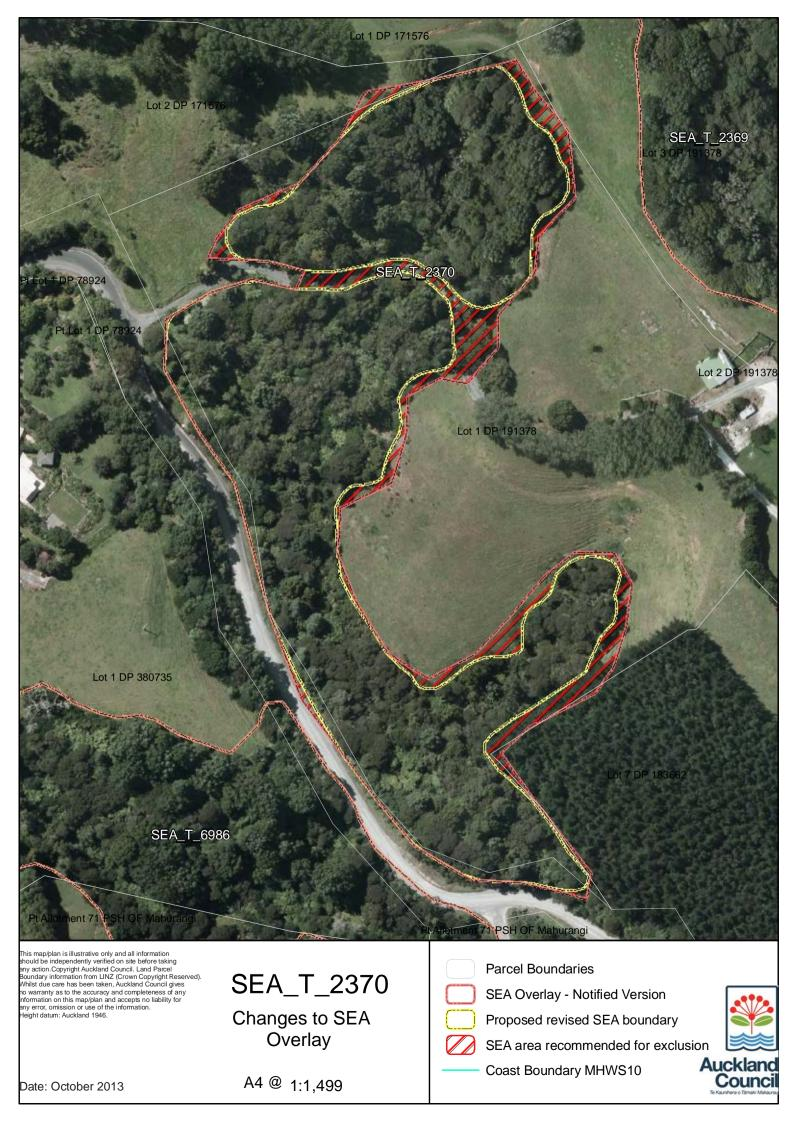
Date: October 2013

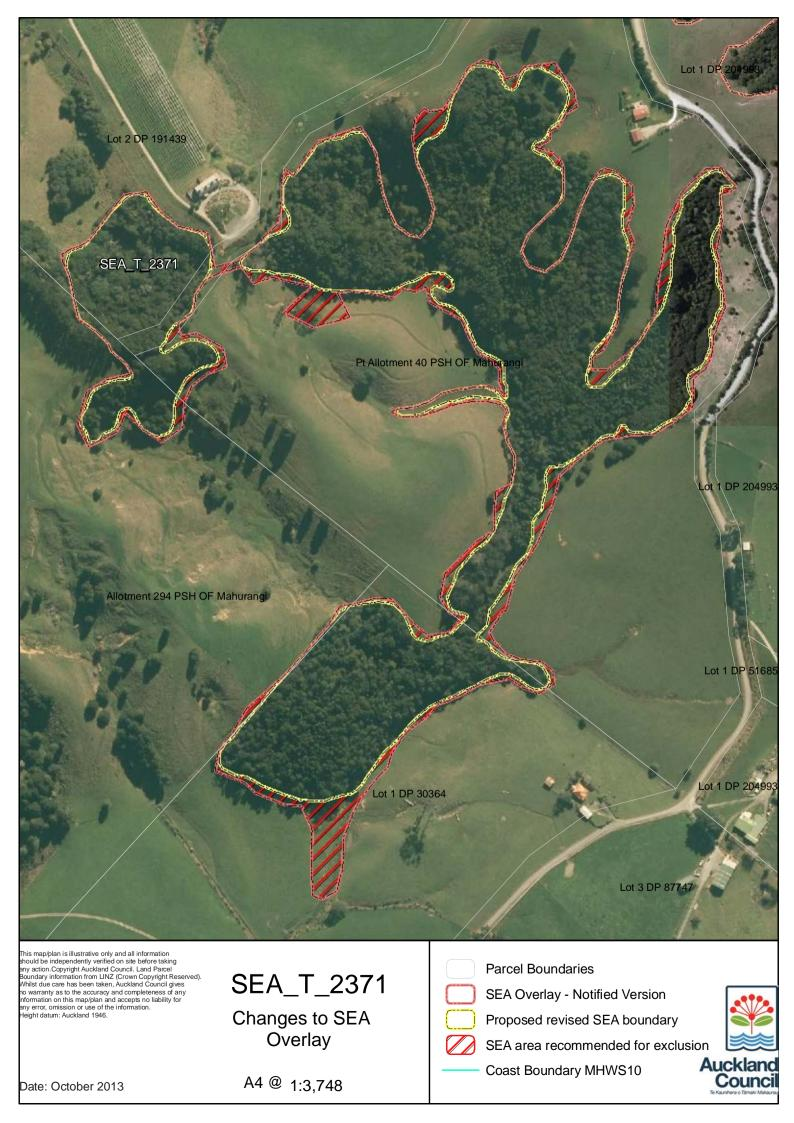
A4 @ 1:1,145





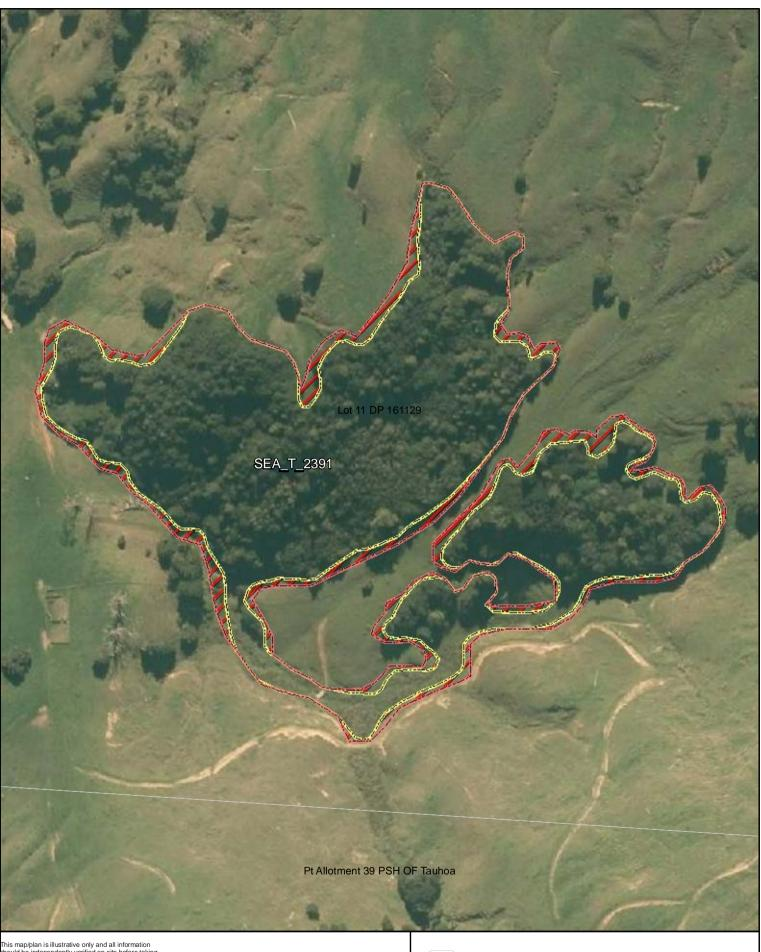
A4 @ 1:3,428



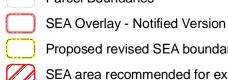








SEA_T_2391 Changes to SEA Overlay



Parcel Boundaries

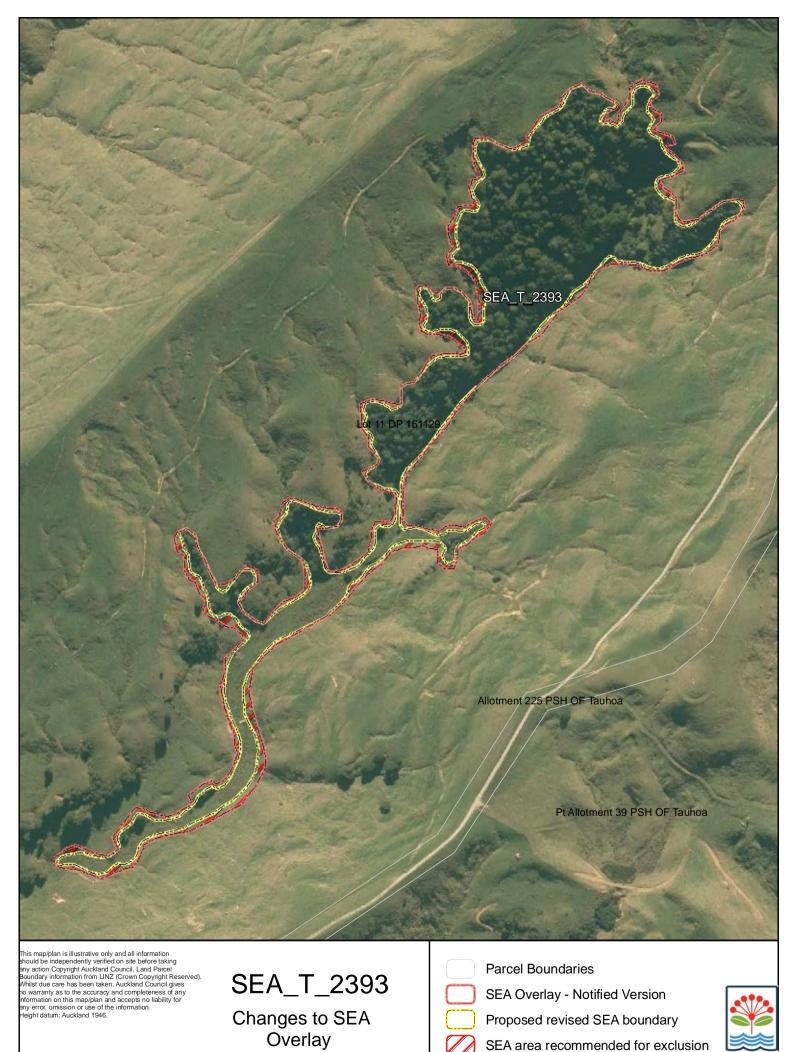
Proposed revised SEA boundary

SEA area recommended for exclusion

Coast Boundary MHWS10



Date: October 2013



Date: October 2013

A4 @ 1:3,536

Auckland

Coast Boundary MHWS10

SEA_T_2396

SEA_T_2395

Pt Allotment 43 PSH OF Tauhoa

Pt Allotment 135 PSH OF Tauhoa

Pt Allotment 53 PSH OF Tauhoa

Pt Allotment 43 PSH OF Tauhoa

Eot 2 DP 338503

Pt Allotment 136 PSH OF Tauhoa

SEA_T_2405

SEA_T_2398

Lot 1 DP 338503

Pt Section 168A Blk VIII Tauhoa SD

Allotment 39 PSH OF Tauhoa

SEA_T_2426 Section 168B Blk VIII Tauhoa SD

Pt Allotment 212A PSH OF Tauhoa Pt Allotment 212A PSH OF Tauhoa

54

This map/plan is illustrative only and all information should be independently verified on site before taking any action. Copyright Auckland Council. Land Parcel Boundary information from LIN2 (Crown Copyright Reserved). Whilst due care has been taken, Auckland Council gives no warranty as to the accuracy and completeness of any information on this map/plan and accepts no liability for any error, omission or use of the information. Height datum: Auckland 1946.

Section 168A Blk VIII Taul

SEA_T_2398 Changes to SEA

Allotment 275 PSH OF Tauhoa

Overlay

Lot 2 DP 166594

Pt Allotment 182 PSH OF Tauhoa

Pt Allotment 173 PSH OF Tauho

SEA Overlay - Notified Version

Proposed revised SEA boundary

Parcel Boundaries

SEA area recommended for exclusion

Coast Boundary MHWS10



Lot 1 DP 311225

Date: October 2013

A4 @ 1:8,696



SEA_T_2400

Changes to SEA Overlay



Parcel Boundaries

SEA Overlay - Notified Version Proposed revised SEA boundary

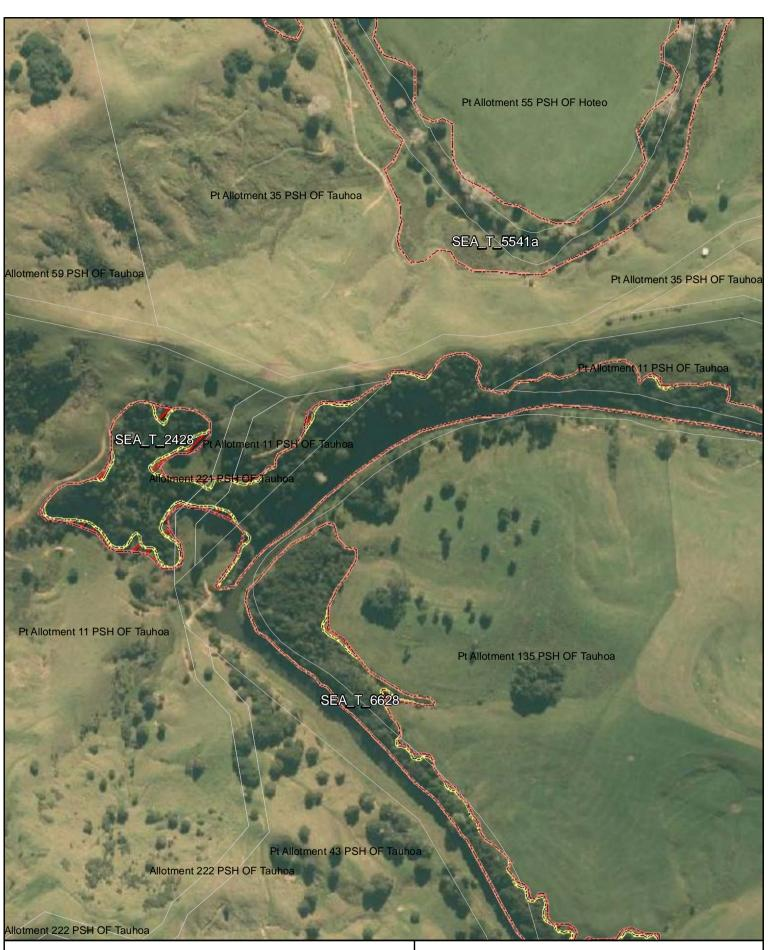
SEA area recommended for exclusion

Coast Boundary MHWS10



Date: October 2013

A4 @ 1:2,324



SEA_T_2428

Changes to SEA Overlay

Parcel Boundaries

SEA Overlay - Notified Version

Proposed revised SEA boundary

SEA area recommended for exclusion

Coast Boundary MHWS10

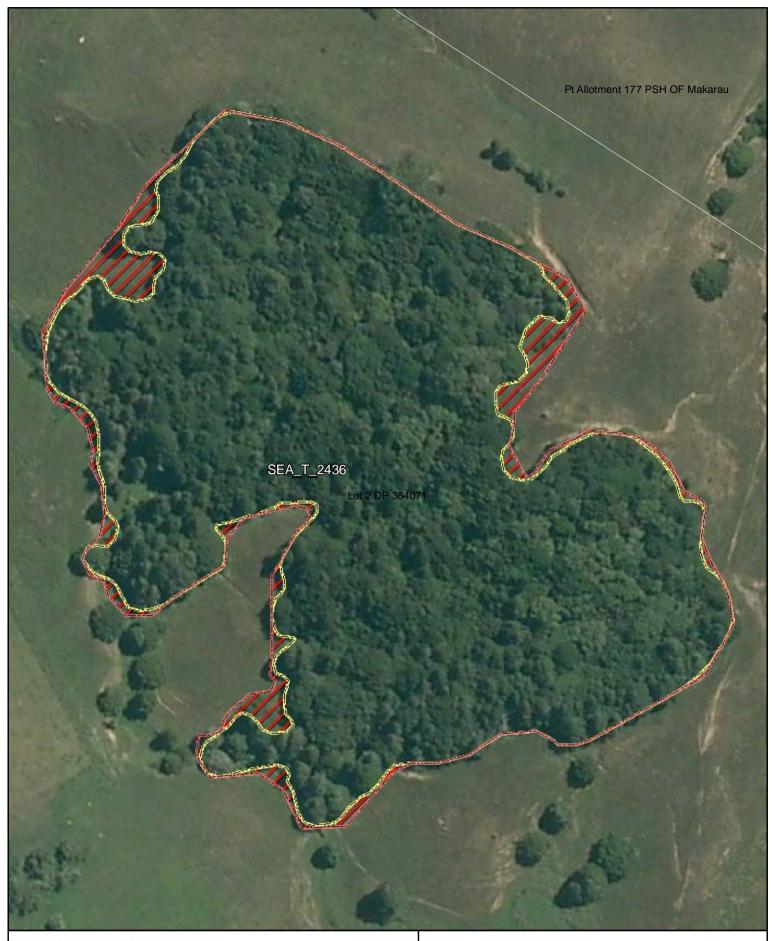


Date: October 2013

A4 @ 1:3,915



A4 @ 1:979



SEA_T_2436 Changes to SEA

Overlay

Parcel Boundaries

SEA Overlay - Notified Version

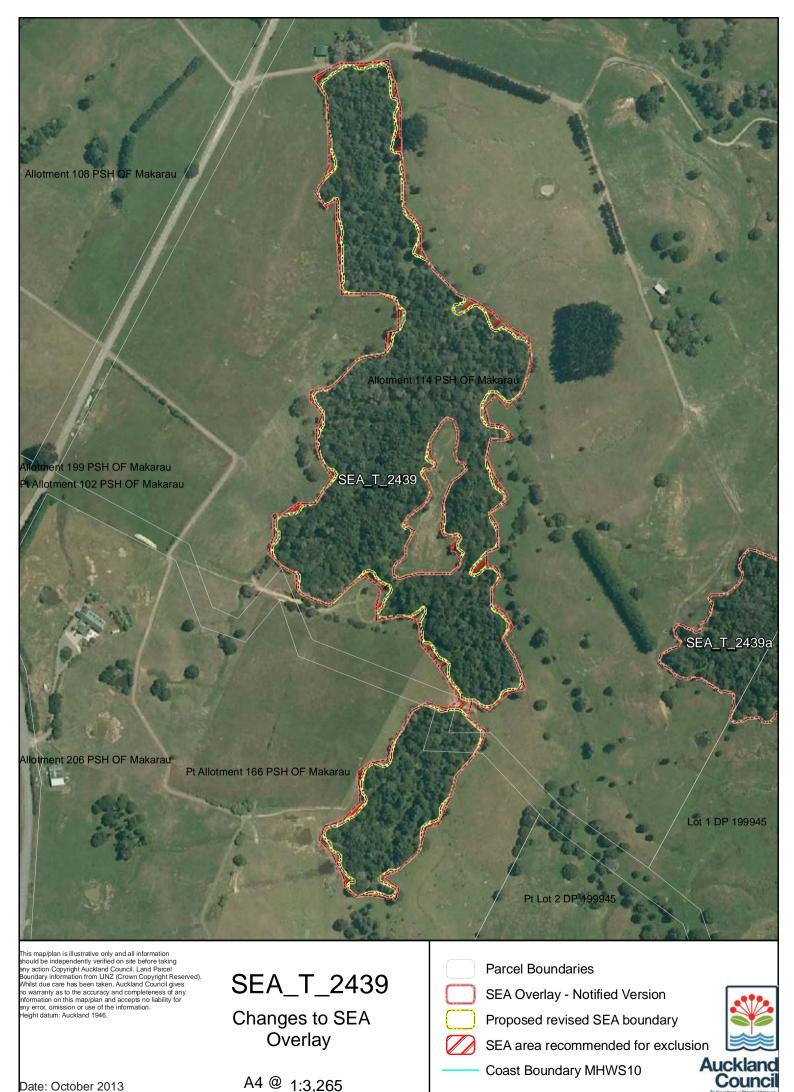
Proposed revised SEA boundary

SEA area recommended for exclusion

Coast Boundary MHWS10



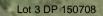
Date: October 2013



Date: Oo	tober	201	3
----------	-------	-----	---

A4 @ 1:3,265







SEA_T_	_2440A
--------	--------

Changes to SEA Overlay



Parcel Boundaries

SEA Overlay - Notified Version

Proposed revised SEA boundary

SEA area recommended for exclusion

Coast Boundary MHWS10



Date: October 2013





Date:	October	2013



Changes to SEA Overlay



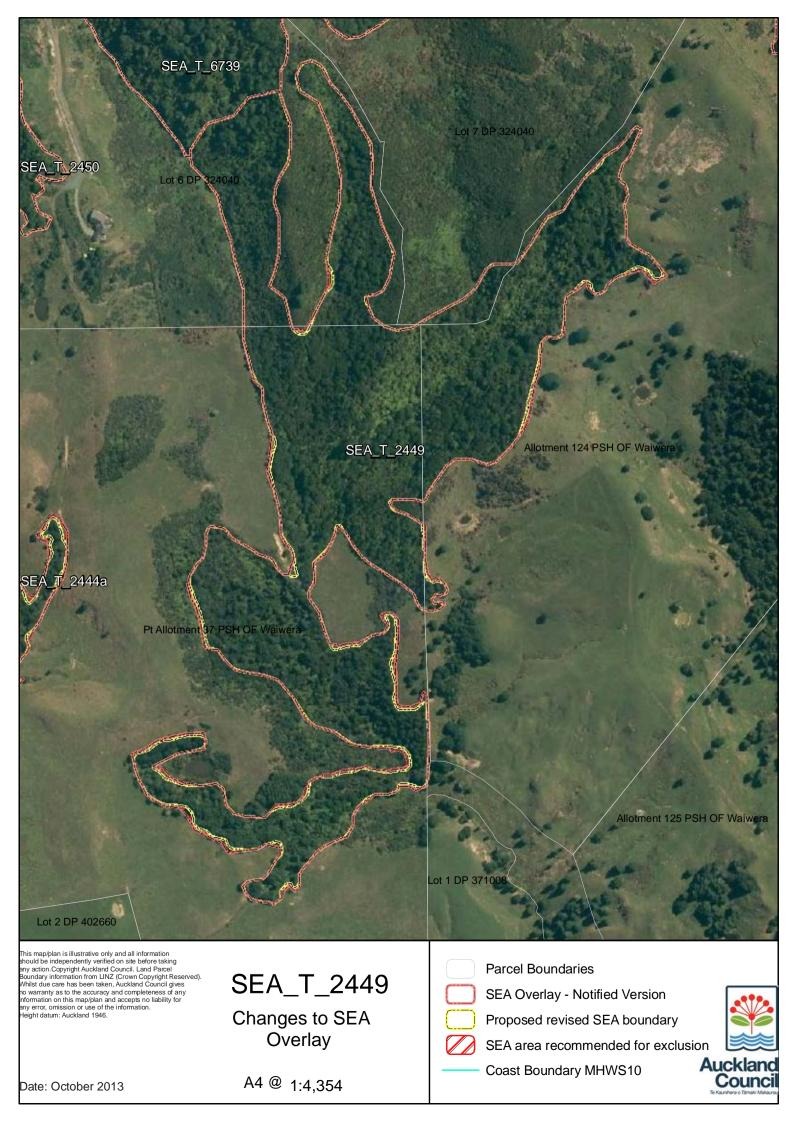
Proposed revised SEA boundary

SEA area recommended for exclusion

Coast Boundary MHWS10



Date: October 2013





SEA_T_2452 Changes to SEA Overlay P S P S S

SEA Overlay - Notified Version

Proposed revised SEA boundary

SEA area recommended for exclusion

Coast Boundary MHWS10



Date: October 2013

A4 @ 1:2,546



Pt Allotment 129 PSH OF Waiwera

ent 129 PSH OF Waiwera

Allotment 129 PSH OF Waiwera

Pt Allotment W139 PSH OF Waiwera

SEA_T_6739

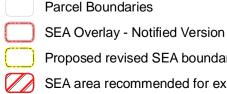
Allotment 125 PSH OF Waiwera



This map/plan is illustrative only and all information should be independently verified on site before taking any action. Copyright Auckland Council. Land Parcel Boundary information from LINZ (Crown Copyright Reserved). Whilst due care has been taken, Auckland Council gives no warranty as to the accuracy and completeness of any information on this map/plan and accepts no liability for any error, omission or use of the information. Height datum: Auckland 1946.

SEA_T_2455 Changes to SEA

Overlay



Parcel Boundaries

Proposed revised SEA boundary

SEA area recommended for exclusion

Coast Boundary MHWS10



Date: October 2013

A4 @ 1:4,572



Changes to SEA Overlay

Proposed revised SEA boundary

SEA area recommended for exclusion

Coast Boundary MHWS10



Date: October 2013

