

Date: October 2013

SEA_T_6664

Changes to SEA Overlay

A4 @ 1:120


Parcel Boundaries

SEA Overlay - Notified Version

Proposed revised SEA boundary

SEA area recommended for exclusion





Date: October 2013

SEA_T_6665

Changes to SEA Overlay

A4 @ 1:5

SEA Overlay - Notified Version

Proposed revised SEA boundary

SEA area recommended for exclusion





Date: October 2013

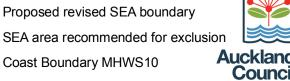
SEA_T_6674

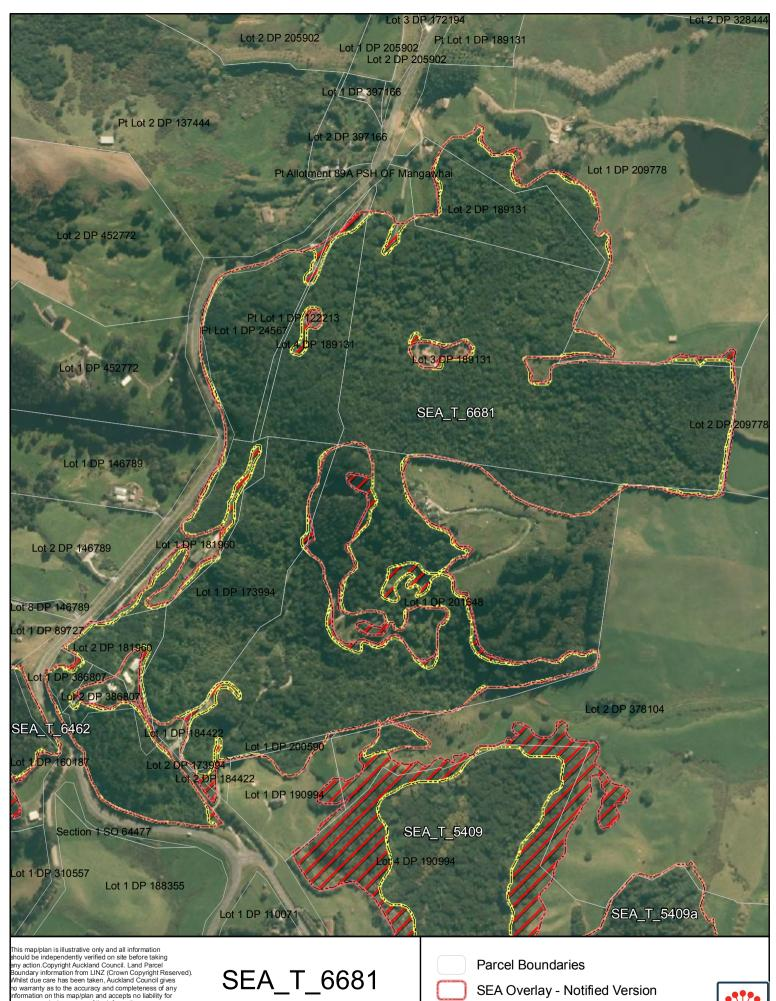
Changes to SEA Overlay

A4 @ 1:86

SEA Overlay - Notified Version

Proposed revised SEA boundary





Date: October 2013

Changes to SEA Overlay

A4 @ 1:5,218

Proposed revised SEA boundary

SEA area recommended for exclusion





Date: October 2013

SEA_T_6689

Changes to SEA Overlay

A4 @ 1:2,786

SEA Overlay - Notified Version

Proposed revised SEA boundary

SEA area recommended for exclusion





Date: October 2013

SEA T 6690

Changes to SEA Overlay

A4 @ 1:135,983

SEA Overlay - Notified Version
Proposed revised SEA boundary

SEA area recommended for exclusion





Date: October 2013

SEA_T_6692

Changes to SEA Overlay

A4 @ 1:1,335

Parcel Boundaries

SEA Overlay - Notified Version

Proposed revised SEA boundary

SEA area recommended for exclusion

